

MEMORANDUM

TO:	MVP Core Team, Uxbridge, MA
FROM:	Julianne Busa, PhD; Rachael Weiter, EIT; Sarah Hayden, MSc Fuss & O'Neill, Inc. 1550 Main Street, Suite 400 Springfield, MA 01103
DATE:	May 11, 2020
RE:	Dams Assessment Integrated Water Infrastructure Vulnerability Assessment and Climate Resiliency Plan MVP Action Grant – Town of Uxbridge

1 Introduction

The Town of Uxbridge was awarded a FY19 EEA Municipal Vulnerability Preparedness (MVP) Program Action Grant to conduct a comprehensive, regional climate change vulnerability assessment and develop an associated management plan that addresses the major types of water infrastructure in the community, including transportation systems (culverts and bridges), dams, water supply infrastructure, and stormwater infrastructure. The project consists of a series of technical assessments focused on each type of water infrastructure and associated climate change vulnerabilities; these assessments inform an integrated plan to improve climate resiliency of local infrastructure. A key goal of this project is to promote resiliency measures that consider both infrastructure and natural system solutions. The integrated plan is intended to help local decision-makers think more strategically about ways to utilize natural systems to provide more effective strategies to reduce flooding, while also benefitting water quality and ecological health.

Based on information available from MassGIS, there are 13 state-registered dams in Uxbridge. An additional 17 unregistered dams have been identified within the town. Of these 30 dams, many are relatively small dams built to power industrial mills of the 17th and 18th centuries, are no longer used for their original purpose, and are in poor condition. Some of these dams could pose upstream flooding hazards by backing up water during floods. Dams also present a hazard to downstream areas in the event of a breach or failure, which can result from aging infrastructure, insufficient maintenance and changes in upstream flow regimes. Dam failure can release large quantities of flow, sediment (sometimes contaminated), and debris and is therefore a threat to property, ecosystems, and public safety. Dams have also fragmented the riverine systems in the watershed, thereby preventing the movement of fish and other aquatic life to feed, spawn, or migrate past the dams.

The objective of the technical assessment described in this memorandum is to assess the structural condition, risk factors, and ecological connectivity potential of 20 dams and evaluate potential management alternatives and to provide recommendations for each dam to increase flood resilience and provide ecological benefits.



2 Dam Assessments

2.1 Selection of Dams for Assessment

The number of dams to be assessed was determined in consultation with members of the Project Steering Committee at the time that the grant proposal was written, and was intended to allow for assessment of registered dams, as well as a subset of the unregistered dams known to exist in the Town. An initial list of thirty-one (31) dams within or on the border of the Town were identified as potential structures for assessment. This included 14 state-registered dams (13 in Uxbridge and 1 in Northbridge) identified based on review of database files provided by the Massachusetts Department of Conservation and Recreation Office of Dam Safety (ODS), 15 unregistered dams identified either by the Town or through visual review of aerial imagery by Fuss & O'Neill staff, and two (2) dams discovered in the field by Fuss & O'Neill staff.

A subset of dams was then selected for vulnerability assessment in the following manner:

- The 14 state-registered dams were selected for assessment, as these dams could reasonably be expected to be the largest dams in the Town, and would likely have the greatest associated risk.
 - The Linwood Pond Dam was included in the assessment because although the dam is located in the Town of Northbridge, the downstream area (hazard area) for this High Hazard dam is located almost entirely within the Town of Uxbridge.
- The unregistered Home Brew Dam was selected for assessment due to the Town's concern over the risk posed by the dam. In addition, as the dam owner, the Town is well-positioned to address any concerns about the dam identified in the vulnerability assessment.
- The West Hill Dam was not selected for assessment because it is owned by the Army Corps of Engineers and is actively operated as a flood control dam.
- Dams identified by Fuss & O'Neill via aerial imagery were considered for assessment based on availability of access (see Section 2.3 regarding access permissions).

As described in Section 2.3, a total of 20 dams were included in the final assessment. Table 1 provides summary information for each of the 20 dams, including hazard classifications for state-registered dams. Figure 1 shows the locations of these dams. The definition of each hazard classification is provided in Table 2.

Of the 20 assessed dams, three (3) are owned by the Town of Uxbridge (including registered and unregistered dams) and four (4) are owned by the Massachusetts Department of Conservation and Recreation (MADCR). The remaining dams are either privately owned or of unknown ownership.

2.2 Office of Dam Safety File Review

Files maintained by the ODS were reviewed to gather available information on each dam selected for assessment. For each state-registered dam, the files requested consisted of the most recent one to two inspection reports, as available, and any follow-up inspection reports.

Hazard classification, flood hazard mapping, upstream and downstream development and infrastructure, and the condition identified in previous dam inspection reports were each considered in the analysis, as described in Section 3.



Site No.	Dam ID Number	Dam Name	Impoundment Name	Stream Name	Ownership	Hazard Class
1	MA00895	Whitin Pond Dam	N/A	Tributary of Mumford River	Mumford River Condominium Trust and John F Baer Jr, Trustee	Significant
2	MA02916	Rivulet Village Pond Dam	Taft Pond	(Cold) Spring Brook	Rivulet, LLC	High
3	MA00898	Rivulet Pond Dam	Rivulet Pond	(Cold) Spring Brook	Fairwoods Christian Recreation Society	Low
4	MA01165	West River Pond Dam		West River	Uxbridge Associates, LLC	Significant
5	MA03216	Hecla Canal Diversion Structure		Hecla Canal	Town of Uxbridge	
6	MA02815	Old Ice Pond Dam	Inman Pond	Wigwam Brook	Margaret & Heywood Leziak	
7	MA00891	Lee Pond Dam		Emerson Brook	Charles & Linda Vacanti	Significant
8	MA00890	Lee Reservoir Dam		Scadden Brook	Uxbridge Rod and Gun Club	Low
9	MA02919	Ironstone Reservoir Dam		Bacon Brook	Flagg Realty, LLC	Significant
10	MA03396	Blackstone Canal East Embankment and Gate		Blackstone River	MADCR	Low
11	MA00937	Blackstone Canal West Embankment & Stanley Gate		Blackstone River Canal at Rice City	MADCR	Low
12	MA00897	Caprons Pond Dam, Canal and Gates		Mumford River	MADCR	Significant
13	MA00935	Rice City Pond Dam		Blackstone River	MADCR	High
14	MA00896	Linwood Pond Dam	Linwood Pond	Mumford River	Linwood Mill, LLC	High
15		371 Aldrich Street			371 Aldrich Street	Significant*
16		Dam on Albee Road			Town of Uxbridge (if considered part of ROW); Frank & Jill Kenrick if considered part of private property; impoundment owned by Kenricks	Significant*
17		Bacon Street Dam			98 Elmdale Road	Significant*
18		Home Brew Dam			Town of Uxbridge	Significant*
19		Dam on Marywood Street			Town of Uxbridge	Low*
20		Albee Road Weir			Unknown	Low*

Table 1. Dams Selected for Assessment

*Hazard potential class estimated by Fuss & O'Neill staff



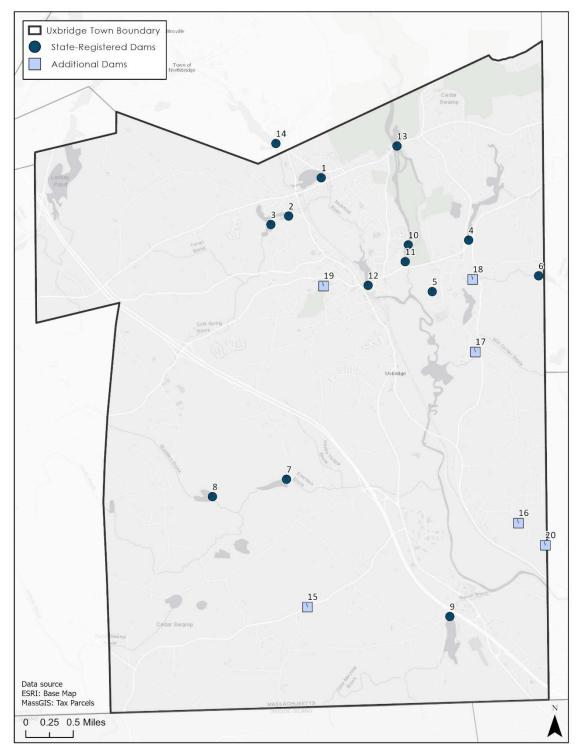


Figure 1. Dams Selected for Assessment in the Town of Uxbridge. (Refer to Site Numbers in Table 1)



Dam Hazard Class	Definition
Low	The dam is located where failure may cause minimal property damage and loss of life is not expected.
Significant	The dam is located where failure may cause loss of life and damage to property.
High	The dam is located where failure will likely cause loss of life and serious damage to property.

Table 2. Dam Hazard Class Definitions

2.3 Field Data Collection

Access to the dams was facilitated by Town staff, who contacted dam owners to secure permission for access. Permission to access could not be secured for three (3) of the state-registered dams and five (5) of the unregistered dams, due to owner refusal, lack of reply from the owner, or lack of information to contact the owner. Permission to access six (6) unregistered dams was granted after field assessments were completed; visits to these dams ultimately could not be scheduled because of weather constraints. Of the 20 dams assessed, 15 dams were visually assessed in the field and five (5) dams were assessed based on ODS Inspection Reports and information provided by Town staff.

Limited visual condition assessments of the 15 visually assessed dams were conducted on August 19, August 21, and October 18, 2019 by a two-person field crew led by a water resources engineer experienced in performing state dam inspections in Massachusetts. During the visual dam assessments, the field crew was accompanied by the Uxbridge Conservation Agent Holly Jones for two field days and Uxbridge Board of Health Member David Tapscott for the third field day. The limited condition visual assessments were completed using field data collection forms adapted from ODS's standard dam inspection forms. A blank copy of the field data collection form is provided in Attachment A. Digital photographs were taken at each site. Following the visual assessments, field data were checked against previous dam inspection reports when available. Completed visual assessment forms are provided in Attachment B.

2.4 Visual Assessment Findings Summary

Table 3 summarizes key field data and findings of the limited visual condition assessments. Dam condition ratings are defined in Table 4.

The following issues were observed at the dams:

- Beaver Activity: Beaver activity was observed at the spillway of Rivulet Village Pond Dam, which is located within a factory complex. This beaver activity requires daily effort on behalf of factory staff to remove debris from the spillway in order to keep it clear and to prevent flooding.
- Trees and Vegetation on the Embankment: Many of the assessed dams have vegetation encroaching or growing directly on the dam embankment. Vegetation, especially large trees, can promote the formation of voids in the dam embankment, leading to seepage and piping through the dam, thereby accelerating the degradation of the dam. Trees and vegetation should be cleared back to a distance of 20 feet from any dam and a cover of healthy grass should be maintained on dam embankments. Note that prior to removal of existing trees and woody



growth from dams, part A of a Chapter 253 Dam Safety Permit Application must be submitted to the Office of Dam Safety, and tree removal should be completed under the supervision of a qualified professional engineer.

 Lack of Operation and Maintenance (O&M) Plans: Previous inspection reports stated that O&M Plans were not in place for the majority of the dams as of their last inspection. Maintenance is critical at dams to prevent small problems from accumulating and leading to failure of the dam. Dam owners should be encouraged to develop and follow O&M plans to maintain the stability and safety of the dam(s) under their care.



Table 3. Summary of Dam Visual Assessment Findings

Site No.	Dam ID Number	Dam Name	Visually Assessed?	Condition	Comments
1	MA00895	Whitin Pond Dam	Yes	Poor	Voids in areas of stone in primary/auxiliary spillway, vegetation overgrowth on training walls, trees growing through training walls and from primary spillway. Assessment of primary spillway was limited due to lack of access.
2	MA02916	Rivulet Village Pond Dam	Yes	Fair	Primary and auxiliary spillway in good condition. Some potential leakage through stones in primary spillway. Vegetative growth and loss of pointing in auxiliary spillway. Flowing and non-flowing seepage through downstream walls.
3	MA00898	Rivulet Pond Dam	Yes	Fair	Holes and gullying along embankment. Mud/debris in discharge area.
4	MA01165	West River Pond Dam	No	Poor	2019 Phase I Inspection report notes woody vegetation on embankment and irregularities in crest width and vertical alignment. Seepage reported at the downstream end of the spillway at the left abutment and at the downstream toe adjacent to the right spillway training wall. Vertical and horizontal cracks in spillway weir near both training walls. Auxiliary outlet in poor condition with no operable controls. No known control device for the low-level outlet. Downstream banks overgrown with trees and vegetation.
5	MA03216	Hecla Canal Diversion Structure	No	Breached	Dam noted as breached in 2006 Verification in field form. Dam location could not be verified by Fuss & O'Neill team and Town staff during field assessments.
6	MA02815	Old Ice Pond Dam	Yes	Unsafe	Limited visibility due to vegetation. Heavy woody vegetation on the downstream embankment, including large trees. Erosion noted at the upstream embankment.
7	MA00891	Lee Pond Dam	Yes	Fair	Downstream embankment heavily vegetated. Tree stumps and root systems observed in upstream and downstream embankments. Inoperable sluiceway facility and potentially inadequate slope protection on upstream embankment face.
8	MA00890	Lee Reservoir Dam	No	Fair	Inspection report listed condition as "good." Condition downgraded to fair in this assessment due to the presence of trees on the downstream embankment in available site photos.
9	MA02919	Ironstone Reservoir Dam	Yes	Poor	Large cracks in training walls with seepage in left training wall and in downstream face of spillway. Scour along right training wall. Sediment accumulation and vegetative growth in spillway approach area. Heavy vegetation on dam embankment. A 3-4 foot deep sinkhole (8" diameter) was observed along the downstream edge of the crest in the area of the auxiliary spillway during the 2019 follow-up inspection.
10	MA03396	Blackstone Canal East Embankment and Gate	Yes	Poor	Downstream embankment heavily vegetated and very steep. Upstream embankment slope heavily vegetated. Minor delamination of concrete at spillway and efflorescent cracks in both training walls. Erosion from foot traffic along embankment slopes. Numerous animal burrows and sparse vegetation on embankment.
11	MA00937	Blackstone Canal West Embankment & Stanley Gate	Yes	Poor	Heavy tree growth on north portion of embankment. Exposed gravel on left side of discharge channel. Lack of stop log structure restricts maintenance. Some erosion of upstream embankment, asphalt path, and embankment crest. Minor voids in training walls. Woody debris (sticks and logs) accumulating in approach area.
12	MA00897	Caprons Pond Dam, Canal and Gates	Yes	Fair	Heavy vegetation on downstream embankment. Two 1-inch cracks in upstream walls. Large crack observed at downstream end of right abutment. Some sediment deposition observed in the approach area of the primary spillway. Cracks and voids observed in both training walls.



Table 3. Summary of Dam Visual Assessment Findings

Site No.	Dam ID Number	Dam Name	Visually Assessed?	Condition	Comments
13	MA00935	Rice City Pond Dam	Yes	Fair	Voids from missing mortar and dislodged stones in primary and auxiliary spillway training walls. Auxiliary spillway concrete cracked and spalled; vegetation growing through joints at crest and training walls of auxiliary spillway; erosion at toe of auxiliary spillway. Misalignment of stone masonry at left end of auxiliary spillway. Debris accumulating at trash rack at outlet works. Trees and woody vegetation growing on embankments.
14	MA00896	Linwood Pond Dam	No	Satisfactory	Minor weed growth in riprap of upstream slope. Several bare areas of exposed turf reinforcement mat on embankment crest and downstream slopes. Some rot on timber spillway apron and sill with some leakage underneath. Missing and displaced chinking stones in spillway training walls. Tree debris on rip rap spillway apron with minor weed growth on training walls.
15		371 Aldrich Street	Yes	Fair	Voids and heavy vegetation growth in stone training walls. Spillway blocked by debris. Medium-sized trees growing on embankment crest.
16		Dam on Albee Road	Yes	Poor	Outlet blocked. Trees and woody vegetation growing on upstream and downstream embankments.
17		Bacon Street Dam	Yes	Fair	Trees and brush growing on crest and downstream embankment. Sloughing at upstream embankment. Unable to observe outlet works due to wooden platform structure built directly above outlet.
18		Home Brew Dam	Yes	Unsafe	Left training wall of auxiliary spillway collapsed due to formation of sinkhole. Concrete block forming right training wall of auxiliary spillway displaced and leaning away from right abutment, allowing erosion of abutment. Auxiliary spillway approach blocked by two metal pipes; debris accumulated against pipes. Large trees growing on embankment and abutments. Voids and cracks in left training wall of primary spillway and 1-foot crack in primary spillway weir. Flowing seepage along right training wall of primary spillway eroding base of wall. Large tree roots and some vertical misalignment observed in embankment crest. Large cracks in central wall with 1-foot void (missing stone at base).
19		Dam on Marywood Street	Yes	Poor	Slight erosion on embankment downstream slope. Portion of upstream embankment masonry collapsed into reservoir with some erosion. Small animal burrows on dam crest. Some debris in approach area.
20		Albee Road Weir	Yes	Poor	Simple boulder weir clogged with debris. Significant gaps.



Dam Condition	Definition
Good	No operational or maintenance deficiencies recognized. Safe performance is expected under all loading conditions.
Satisfactory	Minor operational and maintenance deficiencies. Infrequent hydrologic events would probably result in deficiencies.
Fair	Significant operational and maintenance deficiencies are present, but no structural deficiencies. Potential deficiencies exist under unusual loading conditions. This rating may be used when uncertainties exist as to critical parameters.
Poor	Significant structural, operational, and maintenance deficiencies are clearly recognized under normal operating conditions.
Unsafe	Major structural, operational, and maintenance deficiencies exist under normal operating conditions.

Table 4. Dams Condition Rating Definitions

3 Evaluation and Prioritization of Management Alternatives

3.1 Dam Management Alternatives Evaluation Criteria

Using data from the limited visual condition assessments and available ODS file data, various criteria were evaluated for each dam to identify and prioritize management actions that would enhance flood resiliency and provide ecological benefits. The criteria were assessed qualitatively according to the flowchart in Figure 2 and included current uses and recreational/cultural value of the dam and impoundment, the owner's ability to maintain the dam, failure risk (based on hazard classification and structural condition), flood mitigation potential, and stream continuity and aquatic habitat quality. These criteria are discussed in more detail below.

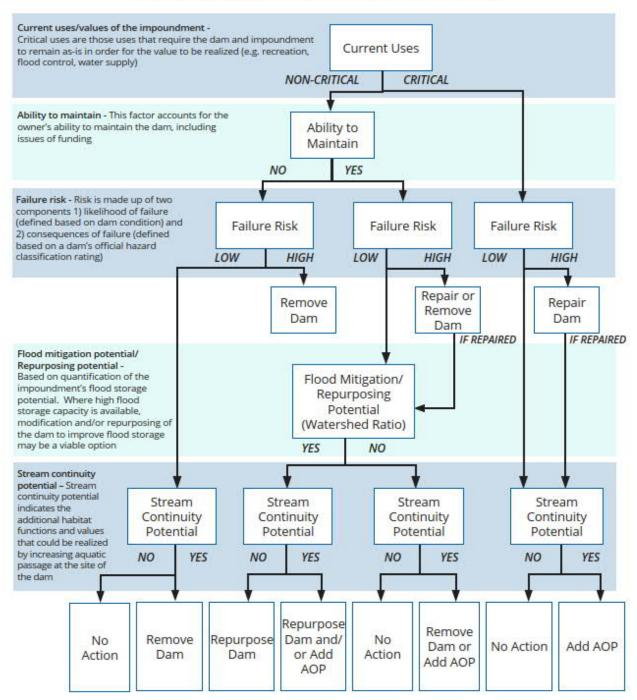
3.1.1 Current Uses/Values of the Impoundment

Uses of impoundments may include flood control, water supply, recreation, conservation, or aesthetic/cultural/historical preservation value. Critical uses are those uses that require the dam and impoundment to remain in place without removal, breaching, or lowering of the dam in order for the value to be realized. Dams may have multiple uses, including multiple critical uses, such as both recreation and flood control.

Thirteen (13) dams retain recreational impoundments and/or have historic preservation or aesthetic value. Two (2) dams are used for both recreation and flood control and one (1) dam is used by the owner to control the level of the impoundment for unstated purposes. Four (4) of the dams have no known use.



Dam Management Alternatives Evaluation Criteria







3.1.2 Ability to Maintain

The ability to maintain a dam was evaluated based on visual evidence of maintenance (or lack thereof) observed during the visual assessments, supplemented with information from previous dam inspection reports. For dams where vegetation consisted of mowed grass and deficiencies were relatively few and minor, and where the dam owner was known, the Ability to Maintain was entered as "Yes." For dams covered in tall grasses, shrubs, and/or trees and/or dams without a known owner, the Ability to Maintain was entered as "No." Where the Ability to Maintain was unclear, the most appropriate answer was entered with supplemental notes.

Visual evidence of maintenance was observed at fewer than half of the dams that were assessed (8 out of 20 dams). These eight (8) dams are either privately owned or owned by MADCR.

3.1.3 Failure Risk

Failure risk was estimated for each dam based on the hazard class of the dam (i.e., a rating system based on the magnitude of potential impacts in the event of dam failure) and the structural condition of the dam (i.e., likelihood of dam failure) based on the limited visual condition assessments and/or dam inspection information from the ODS file review (Figure 3). A dam may present a severe risk if the probability of failure is high, if the consequences of failure are high, or both.

		Good	Satisfactory	Fair	Poor	Unsafe
Dam Hazard Class	Low	Low	Low	Low	Moderate	Moderate
	Significant	Low	Low	Moderate	Moderate	Severe
	High	Low	Moderate	Moderate	Severe	Severe

Dam Condition

Figure 3. Dam Failure Risk Assignment Matrix

One (1) of the 20 dams assessed falls into the Severe Failure Risk category. This dam should be considered among the highest priorities for action, as they are the most likely to fail and/or have significant impacts upon failure.

Thirteen (13) of the 20 dams are considered a Moderate Failure Risk and six (6) are considered a Low Failure Risk.



3.1.4 Flood Mitigation Potential

Dams may provide flood mitigation services if their impoundments have sufficient available volume to attenuate flood flows from upstream and slow their release to downstream areas. The flood mitigation benefits of a dam and associated impoundment can be enhanced by increasing the available storage volume of the impoundment. This can typically be accomplished by: 1) raising the height of the dam, 2) dredging the impoundment, or 3) modifying the dam's low-level outlet structure to reduce the normal impoundment size and normal pool elevation, in order to provide more room for storage in the existing impoundment under flood conditions.

Flood mitigation potential was assessed based on the ratio of the dam's impoundment area to the dam's drainage area. A higher ratio reflects an impoundment that is large in relation to the size of the watershed, and is therefore more likely to provide significant flood protection benefits to downstream properties and infrastructure (assuming adequate freeboard is available above the normal pool elevation). For each dam, the watershed area was obtained from the dam inspection report or the USGS StreamStats web tool, and the impoundment area was obtained from file review information or estimated from aerial imagery in Google Earth. Dams with a watershed ratio greater than 0.1 (i.e., where the impoundment area is 10% or greater of the watershed area) were designated as having flood mitigation potential.

None of the assessed dams were determined to have significant flood mitigation potential, as all have a ratio of watershed area to impoundment area of 0.01 or lower.

3.1.5 Stream Continuity Potential

Stream continuity refers to the connectedness of different reaches of the stream and the ecological benefits associated with that connectedness. Stream Continuity Potential was estimated for each dam using the Restoration Potential Model (RPM) Tool, developed by the Division of Ecological Restoration, MA Department of Fish and Game (MADER). This statewide analysis tool is used to evaluate the ecological benefits of dam removal. The RPM Tool evaluates environmental and stream health data upstream and downstream of a dam in order to assess how its removal may improve habitat in the stream and its local watershed. The result is a percentile ranking (0-100) of ecological benefit potential for the dam if it were removed. The Stream Continuity Potential tool was only applicable for 14 of the 20 dams, as information for the other dams was not available in the RPM Tool.

The RPM Tool relies on three main environmental indicators:

- 1. Watershed Position. The Tool adds a scoring weight for dams located in reaches with unique ecological characteristics that particularly benefit from dam removal (head-of-tide habitats, coastal stream habitats, and headwaters ecosystems).
- 2. Ecological Integrity. The effect of dam removal is measured by four indicators:
 - a. The presence of rare species and aquatic habitat upstream or downstream of a dam. Places of high ecological value and integrity have been designated by BioMap2 (<u>https://www.mass.gov/service-details/biomap2-conserving-the-biodiversity-of-massachusetts-in-a-changing-world</u>), a project of the MassWildlife's Natural Heritage & Endangered Species Program.



- b. The percent cover of impervious surfaces upstream from the dam.
- c. The presence of mapped coldwater habitat upstream or downstream of a dam, indicating suitable year-round habitat for aquatic life such as trout.
- d. The alteration of August stream flow due to water withdrawals, with higher alterations indicating higher stress on the aquatic ecosystem.
- 3. Connectivity. The improvement in stream connectivity (upstream and downstream) that would be gained if the dam were removed.

The data supplied in the tool was last updated on April 28, 2017. For more information about DER's Restoration Potential Model Tool or how these indicators are scored, or to access the interactive map viewer of statewide dam assessments, go to <u>www.mass.gov/service-details/ders-restoration-potential-model-tool-description.</u>

Only three (3) dams are considered to have a high stream continuity potential if removed: the West River Pond Dam, Lee Pond Dam, and the Ironstone Reservoir Dam. One (1) dam (Rivulet Pond Dam) is considered to have moderate/high stream continuity potential and one (1) dam (Lee Reservoir Dam) is considered to have a moderate stream continuity potential. Nine (9) dams are considered to have low stream continuity potential, and six (6) dams were not assessed using the DER Restoration Potential Model.

Of the three major factors considered in the Restoration Potential Model, ecological integrity carries the most weight, followed by connectivity. The high number of dams with a low or moderate Stream Continuity Potential is explained primarily by low ecological integrity scores and low connectivity scores. Low connectivity scores were common due to the large number of dams and culverts within the stream networks in both towns, which limit the length of stream that can be opened through removal of a single structure. Few dams in the Town received points for watershed position, as none are coastal or tidal dams and only a small number are headwaters dams.

Improvements in water quality and habitat connectivity of streams and lakes through other concurrent work by each town (such as green infrastructure, impervious area reduction, and road-stream crossing replacement projects) would generally increase the ecological benefit of dam removal as well as improving aquatic ecosystem health and aquatic organism passage overall.

3.2 Prioritization Method

As human health and safety is the first and foremost concern when it comes to dams, management recommendations for each dam were assigned a relative priority (low, moderate, or high) based on whether the dam is considered a low, moderate, or severe failure risk, respectively (see Section 3.1.3 for information on how failure risk was defined and calculated).



4 Management Recommendations

4.1 Dam Management Recommendations Assessed

A common set of evaluation criteria were considered in determining the most appropriate recommendation(s) for each dam using the flowchart in Figure 2. Feedback from the Town was also considered in developing final management recommendations.

The following dam management alternatives were evaluated based on the factors described in Section 3.1.

- Removal/Breach: Full removal or partial breach of a dam, thereby eliminating or lowering the impoundment, reducing the risk of failure or breach, and restoring free-flowing conditions. Dam removal eliminates flood risk due to failure or breach, potentially reduces flood risk in upstream areas, meets aquatic organism passage objectives, and eliminates significant liability and costly maintenance for dam owners.
- Repair: Repair of structural components of a dam to address existing deficiencies that threaten the structural integrity of the dam, thereby reducing the potential for failure or breach during large storms. The dam repair alternative alone does not eliminate the risk of failure nor does it improve aquatic organism passage. In some cases the repair option, potentially combined with provision of aquatic organism passage, may be the only viable alternative if removal is not feasible. Dam repair involves the up-front cost of the repairs and a long-term financial commitment to inspect and maintain the dam following the initial repairs. It also assumes that the owner has the willingness, ability, and financial resources to adequately maintain the dam.
- Modification/Repurposing: Modification of an existing dam to provide increased storage during floods. For example, repurposing could include increasing the elevation of the dam, dredging of the impoundment, or modification of the outlet structure to significantly reduce the impoundment size and normal pool elevation, allowing the river to flow freely under normal conditions (i.e., a dry impoundment), but allowing the impoundment to fill up and store floodwaters during larger storms. Repurposing of dams for hydropower was not considered because hydropower is generally not economically viable at the scale of the dams located within the Town.
- Aquatic Organism Passage Structure: Construction of an engineered structure at a dam to provide for passage of fish and other aquatic organisms, including fishways such as fish ladders, rock ramps, or bypass channels. This option provides enhanced stream continuity if dam removal is not feasible.
- No Action/Maintain: Maintain the dam in its current condition.



4.2 Recommended Actions

The following is a summary of management recommendations for the 20 dams evaluated.

• Removal is recommended for eight (8) of the twenty (20) dams assessed, due to their moderate or severe failure risk and/or lack of ability to maintain these structures, as well as the potential gains in aquatic connectivity upon removal.

Two dams (the dam at 371 Aldrich Street and the dam on Albee Road) should be removed in conjunction with the replacement of the culvert under each road, respectively.

• Repair and maintenance is recommended for nine (9) dams. These dams are structures with intrinsic cultural and historic value, or that retain recreational impoundments, but that also require some repair work and maintenance to correct structural deficiencies.

Repair and maintenance is recommended for Lee Pond Dam, although the dam was not assessed in the field by Fuss & O'Neill staff (permission to access was not granted). It could also be a potential candidate for removal. Follow-up coordination with the property owners is recommended to conduct a visual assessment.

- Addition of aquatic organism passage (AOP) (e.g., fishways–a fish ladder, eel ladder, rock ramp, and/or nature-like fishway) is recommended for two (2) dams (Lee Pond Dam and Rivulet Pond Dam).
- The No Action alternative is recommended for three (3) dams (the Hecla Canal Diversion Structure, the Albee Road Weir, and the dam on Bacon Street).
- Dam Registration with ODS should be encouraged for all unregistered dams. Dam owners are responsible for registration of their dam(s) but may be unaware of this requirement.

Five dams were determined to be high priority dams: Whitin Pond Dam, Rivulet Village Pond Dam, Ironstone Reservoir Dam, the dam on 371 Aldrich Street, and Home Brew Dam. Removal is recommended for all of these dams. Only one of these dams is owned by the Town (Home Brew Dam). Although the remaining four are privately owned, municipalities can play a role in contacting the dam owners and helping connect them with funding and technical resources for removal. More detailed sitespecific recommendations were developed for these five dams in order to provide a blueprint for future work. These detailed recommendations are provided in Section 4.4.

4.3 Assessment and Prioritization Results

Table 5 summarizes the Ability to Maintain, Failure Risk, Flood Mitigation Potential, and Stream Continuity Potential criteria, as well as the management recommendations and relative priority, for each dam. The dam assessment and prioritization worksheet is provided in Attachment C. High priority dams are shaded in gray.



Dam ID Number	Dam Name	Current Use(s)	Failure Risk	Priority	Ability to Maintain	Flood Mitigation Potential*	Stream Continuity Potential	Management Recommendations
MA00895	Whitin Pond Dam	Flood control and recreation	Moderate	High	No	No	Low	Removal
MA02916	Rivulet Village Pond Dam	Recreation	Severe	High	Yes	No	Low	Consider removal
MA00898	Rivulet Pond Dam	Recreation	Low	Low	Yes	No	Moderate/ High	Repair and maintain; consider adding AOP. Could be a candidate for removal but owner did not allow access.
MA01165	West River Pond Dam	Recreation	Moderate	Medium	No	No	High	Consider removal
MA03216	Hecla Canal Diversion Structure		Low	Low	No	No	Low	No action
MA02815	Old Ice Pond Dam	Recreational and environmental resource	Low	Low	No	No	Low	Consider removal
MA00891	Lee Pond Dam	Recreation	Moderate	Medium	Yes	No	High	Repair and maintain; consider adding AOP. Could be a candidate for removal but owner did not allow access.
MA00890	Lee Reservoir Dam	Recreation and aesthetic	Low	Low	Yes	No	Moderate	Repair and maintain
MA02919	Ironstone Reservoir Dam	Recreation	Moderate	High	No	No	High	Removal
MA03396	Blackstone Canal East Embankment and Gate	Recreation and historic preservation	Moderate	Medium	No	No	Low	Repair and maintain
MA00937	Blackstone Canal West Embankment & Stanley Gate	Recreation and historic preservation	Moderate	Medium	Potentially	No	Low	Repair and maintain
MA00897	Caprons Pond Dam, Canal and Gates	Recreation	Moderate	Medium	Yes	No	Low	Repair and maintain
MA00935	Rice City Pond Dam	Recreation and flood control	Moderate	Medium	Yes	No	Low	Repair and maintain
MA00896	Linwood Pond Dam	Recreation	Moderate	Medium	Yes	No	Low	Repair and maintain
	371 Aldrich Street	Property owner says he uses it to control level of impoundment	Moderate	High	No	No	Not Assessed	Remove in conjunction with culvert replacement.

Table 5. Dam Assessment and Prioritization Results Summary



Dam ID Number	Dam Name	Current Use(s)	Failure Risk	Priority	Ability to Maintain	Flood Mitigation Potential*	Stream Continuity Potential	Management Recommendations
	Dam on Albee Road	Unknown	Moderate	Medium	No	No	Not Assessed	Remove in conjunction with culvert replacement.
	Bacon Street Dam	Aesthetic	Moderate	Medium	Yes	No	Not Assessed	No action. Encourage owner to register with ODS.
	Home Brew Dam	None	Low	High	No	No	Not Assessed	Removal
	Dam on Marywood Street	Recreation and aesthetic	Moderate	Medium	No	No	Not Assessed	Repair and maintain.
	Albee Road Weir	None	Low	Low	No	No	Not Assessed	No action

Table 5. Dam Assessment and Prioritization Results Summary

*High Priority dams shaded in gray.



4.4 High Priority Dam Descriptions

Detailed descriptions of existing conditions and recommended actions are provided in Sections 4.4.1-4.4.5 for dams identified as high priority structures in this analysis.

4.4.1 Whitin Pond Dam (MA#00895)

Existing Conditions

- The structure is currently considered to be in poor condition due to voids in the stone of the primary and auxiliary spillways and vegetation overgrowth on the training walls (with a tree growing through one wall).
- Trees, brush, stumps, and other vegetation are present on the embankment.
- The dam is currently used for flood control and recreation.
- The dam has a low stream continuity potential as measured by DER's Restoration Potential Model tool.
- The dam is classified as Significant hazard potential dam.
- The dam is privately owned by the Mumford River Condominium Trust.



Primary spillway at Whitin Pond Dam. Note the growth of trees and woody vegetation in the spillway.





Auxiliary spillway at Whitin Pond Dam.



Tree growth through a training wall at Whitin Pond Dam.

Recommendations

- Consider removal of Whitin Pond Dam to improve flood resiliency and eliminate the need for maintenance.
 - Contact and coordinate with the dam owner to complete engineering design and permitting and removal of the dam.
 - Leverage grant funding and partnerships with state and federal agencies and non-profit organizations to streamline dam removal.
- Alternatively, repair and maintain the dam if dam owner is not in support of removal.



4.4.2 Rivulet Village Pond Dam (MA#02916)

Existing Conditions

- The structure was determined to be in fair condition due to potential leakage through stones in the primary spillway, stones in need of repointing on the auxiliary spillway, and seepage (flowing and non-flowing) through the downstream walls.
- Small trees, brush, and other vegetation are present on the embankment.
- Beavers regularly build dams on the primary spillway, requiring factory staff to clean out the debris on a near daily basis.
- The impoundment is currently used for recreation. The dam was originally built for water supply for the mill complex.
- The impoundment has a low flood mitigation potential.
- The dam has a low stream continuity potential as measured by DER's Restoration Potential Model tool.
- The dam is classified as High hazard potential dam.



Rivulet Village Pond Dam spillway. Note the vegetation growing through the walls and downstream face of the spillway.





Pile of beaver debris removed from the spillway at Rivulet Village Pond Dam. This was one of multiple piles of debris observed during the assessment.



View facing downstream at the Rivulet Village Pond Dam spillway from the impoundment. The mill building has flooded multiple times during high flow events.

Recommendations

- Consider removal of Rivulet Village Pond Dam to improve flood resiliency and eliminate the need for maintenance.
 - Contact and coordinate with the dam owner to complete engineering design and permitting and removal of the dam.
 - Leverage grant funding and partnerships with state and federal agencies and non-profit organizations to streamline dam removal.
- Alternatively, repair and maintain the dam. Develop a comprehensive beaver management plan to address the issue of beaver activity leading to flooding.



4.4.3 Ironstone Reservoir Dam (MA#02919)

Existing Conditions

- The Ironstone Reservoir dam is considered to be in poor condition due to large cracks in both training walls, seepage through the left training wall downstream face of the spillway, and scouring along the right training wall. The approach area is heavily sedimented, and large woody debris has become trapped downstream of the spillway.
- The impoundment was originally used as an ice pond and is currently used for recreation.
- The impoundment has low flood mitigation potential.
- The dam has a high stream continuity potential as measured by DER's Restoration Potential Model tool.
- The dam is classified as a Significant hazard potential dam.



Left training wall at Ironstone Reservoir Dam. Note the seepage along the training wall just above the spillway.



Spillway at Ironstone Reservoir Dam.



Recommendations

- Coordinate with the dam owner, Flagg Realty LLC., on dam removal.
 - The owner is currently exploring removal options with Pare Corporation. A feasibility study has been submitted to ODS, and conceptual design for removal was completed in June 2019.
 - The owner expressed interest in partnering with the Blackstone River Watershed Association for a Dam and Seawall Grant.
 - The owner has also expressed interest in the potential of applying for an MVP Action Grant for dam removal.
 - Potential barriers to removal include BJ's fire suppression pond, located adjacent to the impoundment, which may or may not rely on the impoundment for water. There is also a known objection from one abutter.

4.4.4 Dam at 371 Aldrich Street

Existing Conditions

- The dam at 371 Aldrich Street was assessed as being in fair condition due to voids in the training walls and heavy vegetation growing in the training walls. The spillway was blocked by debris and broken weir-boards. Medium-sized trees were observed growing on the embankment.
- The owner of the property stated that he uses the dam to control the level of the impoundment. However, the weir boards at the site were broken and would not be usable for water level control. Town staff were not aware of any recreational use of the impoundment.
- The impoundment has low flood mitigation potential.
- The dam does not have a score as measured by DER's Restoration Potential Model tool.
- The dam does not have an official hazard classification, but is estimated to be a Significant hazard potential dam. Although there is little development downstream of the dam, Aldrich Street (Route 98) has flooded in the past, likely due to a combination of the dam and the undersized culvert under Aldrich Street. Jersey barriers have been placed along the upstream side of the crossing in an attempt to prevent flooding of the roadway, according to Town staff. As a result of the potential impact of roadway flooding on Route 98, the dam was determined to be high priority despite its moderate failure risk.






Spillway of dam at 371 Aldrich Street. Note broken weir boards and voids in the spillway and training walls.



Trees growing on the embankment of the dam at 371 Aldrich Street.





Jersey barriers at the crossing upstream of the dam at 371 Aldrich Street.

Recommendations

- Remove the dam in conjunction with replacement of the in-line culvert under Aldrich Street/Route 98 to increase resiliency and reduce the risk of flooding of Aldrich Street/Route 98.
 - Contact and coordinate with the dam owner to complete engineering design and permitting and removal of the dam and replacement of the culvert.
 - Leverage grant funding and partnerships with state and federal agencies and non-profit organizations to streamline dam removal and culvert replacement.
- Alternatively, if the dam cannot be removed, register the dam with ODS and repair and maintain the structure.

4.4.5 Home Brew Dam

Existing Conditions

• The dam was determined to be in unsafe condition due to numerous structural deficiencies, including minor soil loss at the right abutment, vertical misalignment/roots/undulation of the embankment, and large cracks in the central wall with a one-foot void due to a missing stone at the base of the wall. The upstream wall also appears to be undermined. There is a one-inch crack in the primary spillway and sediment deposition at the top of the weir, with water flowing under the right training wall onto the spillway, which is eroding the base of the wall. The left



training wall of the auxiliary spillway has collapsed due to a sinkhole approximately 18-inches in diameter behind the wall. The auxiliary spillway approach area is clogged with debris and sediment. The right abutment is eroding due to the tilting of the concrete block forming the right training wall of the auxiliary spillway and its separation from the dam's right abutment.

- The dam currently has no known purpose, and the original purpose of the dam is unknown. Town staff estimated that the dam was constructed in the 1950s.
- The impoundment has a low flood mitigation potential.
- The dam does not have a score for stream continuity potential as measured by DER's Restoration Potential Model tool.
- The dam has been estimated a Low hazard potential dam due to the lack of development downstream. However, it was noted that should the dam overtop, one or more wells owned and operated by the Uxbridge Water Division may be impacted by flooding.
- Due to the potential impacts to the Uxbridge water supply in the event of flooding, and concerns expressed by Town Staff over the potential impacts to drinking water safety the dam was determined to be high priority.



View of the Home Brew Dam from the right abutment. Note the debris accumulated behind the pipes immediately upstream of the auxiliary spillway and the collapsed left training wall of the auxiliary spillway.





Sinkhole behind the left training wall of the auxiliary spillway at the Home Brew Dam.

Collapsed left training wall of the auxiliary spillway at the Home Brew Dam.





Separation of the right training wall of the auxiliary spillway from the right abutment of the Home Brew Dam.



Location of Home Brew Dam relative to three wells owned and operated by the Uxbridge Water Division. Image credit: Google Earth

Recommendations

- Consider removal of Home Brew Dam to improve resiliency, eliminate the need for maintenance, alleviate public safety concerns, and to protect the nearby wells.
 - o Complete engineering design and permitting and removal of the dam.
 - Leverage grant funding and partnerships with state and federal agencies and non-profit organizations to streamline dam removal.

Attachments: Attachment A: Dam Visual Assessment Field Form (Blank) Attachment B: Dam Visual Assessment Field Forms (Completed) Attachment C: Dam Assessment Scoring and Prioritization Results



Attachment A

Dam Visual Assessment Field Form (Blank)

DAM SAFETY INSPECTION

NAME OF DAM:STATE ID	#:					
AKA NAME:WATERCO	DURSE NAME:					
	TION INFORMATION					
CITY/TOWN:LAT. / LOI	NG.:					
STATE:HAZARD	CLASS:					
GENERAL	DAM INFORMATION					
TYPE OF DAM:						
PURPOSE OF DAM:						
YEAR BUILT:						
INSPEC	CTION SUMMARY					
DATE OF INSPECTION:NAME OF	INSPECTOR:					
TIME OF INSPECTION:OTHER A'	ITENDEES:					
WEATHER CONDITIONS:						
GENE	RAL DAM DATA					
PRIMARY SPILLWAY TYPE:	AUXILIARY SPILLWAY TYPE:					
NUMBER OF OUTLETS:	TYPE OF OUTLETS:					
HAS THE DAM BEEN BREACHED OR OVERTOPPED?						
IS THERE A FISH LADDER? (LIST TYPE IF PRESENT)						
DOES THE CREST SUPPORT A PUBLIC ROAD?						
ROADS/DRIVEWAY IMMEDIATELY DOWNSTREAM OF DAM?						
ACCESS CONDITIONS TO THE SITE:						
SECURITY DEVICES?						

DAM NAME		INSPECTION DATE
		EMBANKMENT (D/S SLOPE)
AREA INSPECTED	CONDITION	OBSERVATIONS
	TYPE (EARTH, CONCRETE, MASONRY)	
	WET AREAS (NO FLOW)	
	SEEPAGE (EARTH) OR LEAKAGE (CONCRETE)	
	SLIDE, SLOUGH, SCARP	
	EMBANKMENT-ABUTMENT CONTACT	
D/S SLOPE	SINKHOLE/ANIMAL BURROWS	
D/S SEOI E	EROSION	
	UNUSUAL MOVEMENT	
	VEGETATION (PRESENCE/CONDITION)	
	CONDITION OF JOINTS (CONCRETE)	
ADDITIONA	L COMMENTS:	

DAM NAM	Ε	INSPECTION DATE
		EMBANKMENT (U/S SLOPE)
AREA INSPECTE	CONDITION	OBSERVATIONS
	TYPE (EARTH, CONCRETE, MASONRY)	
	SLIDE, SLOUGH, SCARP	
	SLOPE PROTECTION TYPE AND COND.	
	SINKHOLE/ANIMAL BURROWS	
	EMBANKMENT-ABUTMENT CONTACT	
U/S SLOPE	EROSION	
	UNUSUAL MOVEMENT	
	VEGETATION (PRESENCE/CONDITION)	
	CONDITION OF JOINTS (CONCRETE)	
ADDITION	AL COMMENTS:	

DAM NAME INSPECTION DATE							
EMBANKMENT (CREST)							
AREA INSPECTED	CONDITION	OBSERVATIONS					
	SURFACE TYPE						
	SURFACE CRACKING						
	SINKHOLES, ANIMAL BURROWS						
	VERTICAL ALIGNMENT (DEPRESSIONS)						
CREST	HORIZONTAL ALIGNMENT						
	RUTS AND/OR PUDDLES						
	VEGETATION (PRESENCE/CONDITION)						
	ABUTMENT CONTACT						
	CONDITION OF JOINTS (CONCRETE)						
ADDITIONAL	COMMENTS:						

DAM NAME		INSPECTION DATE						
	INSTRUMENTATION							
AREA INSPECTED	CONDITION	OBSERVATIONS						
	1. PIEZOMETERS							
	2. OBSERVATION WELLS							
	3. STAFF GAGE AND RECORDER							
	4. WEIRS							
	5. INCLINOMETERS							
INSTR.	6. SURVEY MONUMENTS							
INJIK.	7. DRAINS							
	8. FREQUENCY OF READINGS							
	9. LOCATION OF READINGS							
ADDITIONAL	L COMMENTS:							

DAM NAME		INSPECTION DATE						
DOWNSTREAM WALLS								
AREA INSPECTEI	CONDITION		OBSERVATIONS					
	1. WALL TYPE							
	2. WALL ALIGNMENT							
	3. WALL CONDITION							
	4. HEIGHT: TOP OF WALL TO MUDLINE	min:	max:					
	5. SEEPAGE OR LEAKAGE							
	6. ABUTMENT CONTACT							
D/S WALLS	7. EROSION/SINKHOLES BEHIND WALL							
	8. ANIMAL BURROWS							
	9. UNUSUAL MOVEMENT							
	10. WET AREAS AT TOE OF WALL							
	11. VEGETATION							
	12. SCOUR/EROSION AT BASE OF WALL							
ADDITIONAL COMMENTS:								

DAM NAME			INSPECTION DATE					
UPSTREAM WALLS								
AREA INSPECTE	CONDITION		OBSERVATIONS					
	1. WALL TYPE							
	2. WALL ALIGNMENT							
	3. WALL CONDITION			Γ	Γ			
	4. HEIGHT: TOP OF WALL TO MUDLINE		min:	max:	avg:			
WALLS	5. ABUTMENT CONTACT							
	6. EROSION/SINKHOLES BEHIND WALL							
	7. ANIMAL BURROWS							
	8. UNUSUAL MOVEMENT							
	9. VEGETATION							
	10. SCOUR/EROSION AT BASE OF WALL							
ADDITION	ADDITIONAL COMMENTS:							

DAM NAME INSPECTION DATE				
	DOWNSTREAM AREA			
AREA INSPECTED	CONDITION	OBSERVATIONS		
	ABUTMENT LEAKAGE			
	FOUNDATION SEEPAGE			
	SLIDE, SLOUGH, SCARP			
	WEIRS			
D/S AREA	DRAINAGE SYSTEM			
D/5 AREA	INSTRUMENTATION			
	VEGETATION			
	ACCESSIBILITY			
	DOWNSTREAM HAZARD DESCRIPTION			
ADDITIONAL	COMMENTS:			

DAM NAME INSPECTION DATE				
		PRIMARY SPILLWAY		
AREA INSPECTED	CONDITION	OBSERVATIONS		
	SPILLWAY TYPE			
	WEIR TYPE			
	SPILLWAY CONDITION			
	TRAINING WALLS			
	SPILLWAY CONTROLS AND CONDITION			
	UNUSUAL MOVEMENT			
	APPROACH AREA			
	DISCHARGE AREA			
	DEBRIS			
	WATER LEVEL AT TIME OF INSPECTION			
ADDITIONAL	ADDITIONAL COMMENTS:			

DAM NAME		INSPECTION DATE		
		AUXILIARY SPILLWAY		
AREA INSPECTED	CONDITION	OBSERVATIONS		
	SPILLWAY TYPE			
	WEIR TYPE			
	SPILLWAY CONDITION			
	TRAINING WALLS			
	SPILLWAY CONTROLS AND CONDITION			
SPILLWAY	UNUSUAL MOVEMENT			
51122	APPROACH AREA			
	DISCHARGE AREA			
	DEBRIS			
	WATER LEVEL AT TIME OF INSPECTION			
ADDITIONA	L COMMENTS:			

DAM NAME		INSPECTION DATE	
		OUTLET WORKS	
AREA INSPECTED	CONDITION	OBSERVATIONS	
	ТҮРЕ		
	INTAKE STRUCTURE		
	TRASHRACK		
	PRIMARY CLOSURE		
	SECONDARY CLOSURE		
	CONDUIT		
OUTLET	OUTLET STRUCTURE/HEADWALL		
WORKS	EROSION ALONG TOE OF DAM		
	SEEPAGE/LEAKAGE		
	DEBRIS/BLOCKAGE		
	UNUSUAL MOVEMENT		
	DOWNSTREAM AREA		
	MISCELLANEOUS		
ADDITIONA	L COMMENTS:		

Potential Recommendation Notes

Removal?

Breach/Spillway Adjustments?

Repurposing?

Fish/eel passage?

Notes:

PHOTOS

PHOTOGRAPHS INSTRUCTION PAGE:

All photographs shall be color photographs. Photographs shall be clear and include scale references where applicable. Photographs shall include, but not be limited to the following:

- 1. Overview of dam from upstream
- 2. Overview of dam from downstream
- 3. Overview of upstream face from right abutment
- 4. Overview of upstream face from left abutment
- 5. Overview of dam crest from right abutment
- 6. Overview of dam crest from left abutment
- 7. Overview of downstream face from right abutment
- 8. Overview of downstream face from left abutment
- 9. Overview of spillway from upstream
- 10. Overview of spillway from downstream (tailrace or channel area)
- 11. Overview of right training wall
- 12. Overview of left training wall
- 13. Overview of weir
- 14. Overview of stilling basin
- 15. Overview of downstream channel
- 16. Overview of gatehouse exterior
- 17. Overview of gatehouse interior
- 18. Overview of operators
- **19.** Outlet inlets and discharge points
- 20. Overview of reservoir
- 21. Areas of specific deficiencies (e.g., cracks, erosion, displacement, seeps, deterioration, etc.)

Each photograph shall include a caption indicating the subject of the photograph as well as highlighting any specific deficiencies pictured. All photographs shall be presented with no more than two (2) photos per page. Photo location and orientation shall be indicated on the site plan included in the section entitled "Figures". Alternatively, for clarity, a separate figure can be provided in this appendix to show figure locations.

SKETCH



Attachment B

Dam Visual Assessment Field Forms (Completed)

	DAM SAFETY INSPE	CTION
NAME OF DAM:	Albee Road Weir STATE ID #:	
AKA NAME:	WATERCOURSE NAME:	
	DAM LOCATION INFORM	ATION
CITY/TOWN:	LAT. / LONG.:	3
STATE:	HAZARD CLASS:	
	GENERAL DAM INFORMA	<u>ATION</u>
TYPE OF DAM:	poulder/earth/beaver	g i t
PURPOSE OF DAM		1. 1. 1. 1. 1. 1. 1. 1. 1. 1. 1. 1. 1. 1
YEAR BUILT:	<u></u>	
DATE OF INSPEC TIME OF INSPECT WEATHER CONDI	TION: $\frac{14:00}{270}$ OTHER ATTENDEES:	Rw
	GENERAL DAM DAT	<u>4</u>
PRIMARY SPILLW	WAY TYPE:AUXILIARY	SPILLWAY TYPE:
NUMBER OF OUT	TLETS:TYPE OF OU	TLETS:
HAS THE DAM BE	EEN BREACHED OR OVERTOPPED?	
IS THERE A FISH I	LADDER? (LIST TYPE IF PRESENT)	
DOES THE CREST	T SUPPORT A PUBLIC ROAD?	N
ROADS/DRIVEWA	AY IMMEDIATELY DOWNSTREAM OF DAM?	load - culver
	TONS TO THE SITE: Walk from road	1
SECURITY DEVIC		

DAM NAME Albee Road INSPECTION DATE 8/19/19		
		EMBANKMENT (D/S SLOPE)
AREA INSPECTED	CONDITION	OBSERVATIONS
	TYPE (EARTH, CONCRETE, MASONRY) WET AREAS (NO FLOW)	bourdurs in/ gaps
	SEEPAGE (EARTH) OR LEAKAGE (CONCRETE)	Stop under + through boulders
	SLIDE, SLOUGH, SCARP EMBANKMENT-ABUTMENT CONTACT	N/A poor - erosion
D/S SLOPE	SINKHOLE/ANIMAL BURROWS EROSION	N/A erosion around ends
	UNUSUAL MOVEMENT VEGETATION (PRESENCE/CONDITION)	jeweltweed growing on prosh/boover debris
	CONDITION OF JOINTS (CONCRETE)	NA
ADDITIONA	L COMMENTS:	
-2		

w.

DAM NAM	INSPECTION DATE 5/19/19		
	2	EMBANKMENT (U/S SLOPE) N/A - See D/S enlant	
AREA INSPECTE	CONDITION	OBSERVATIONS	
	TYPE (EARTH, CONCRETE, MASONRY)		
	SLIDE, SLOUGH, SCARP	N/A	
	SLOPE PROTECTION TYPE AND COND.	NA	
	SINKHOLE/ANIMAL BURROWS		
	EMBANKMENT-ABUTMENT CONTACT		
U/S SLOPE	EROSION		
	UNUSUAL MOVEMENT		
	VEGETATION (PRESENCE/CONDITION)		
	CONDITION OF JOINTS (CONCRETE)		
ADDITION	IAL COMMENTS:		
-			
а -	· · · · · · · · · · · · · · · · · · ·		
	- hi ko		

DAM NAME	Albee Road	INSPECTION DATE 8/19/19
		EMBANKMENT (CREST) See D/S enbark
AREA INSPECTED	CONDITION	OBSERVATIONS
	SURFACE TYPE	
~	SURFACE CRACKING	
	SINKHOLES, ANIMAL BURROWS	
	VERTICAL ALIGNMENT (DEPRESSIONS)	Sa a a a a a a a a a a a a a a a a a a
CREST	HORIZONTAL ALIGNMENT	
	RUTS AND/OR PUDDLES	
	VEGETATION (PRESENCE/CONDITION)	· · ·
2	ABUTMENT CONTACT	
10	CONDITION OF JOINTS (CONCRETE)	
ADDITIONAL	COMMENTS:	
		15-3 1
ΞÝ.		
		MK see to a bullie t
P	Palsa Polast	

DAM NAME	Alber Road	 2 2 B	INSPECTION DATE 819	19
		INSTRUMENTATION	NA	
AREA INSPECTED	CONDITION		OBSERVATIONS	
	1. PIEZOMETERS		2	
÷	2. OBSERVATION WELLS	 	2	
	3. STAFF GAGE AND RECORDER	 · ·		
	4. WEIRS	 1		
	5. INCLINOMETERS	 	2	÷
INSTR.	6. SURVEY MONUMENTS	 ······································		9
. <i>E</i>	7. DRAINS	 		
	8. FREQUENCY OF READINGS	 		
	9. LOCATION OF READINGS	 	71	
		 · · · · · · · · · · · · · · · · · · ·		
5				
<u> </u>	l			
ADDITIONA	L COMMENTS:	 - * 2		· · · · · · · · · · · · · · · · · · ·
	-	 		
	(d.)	 		
	e la galer l			

DAM NAM	E Albee Road	INSPECTI	ON DATE 8/19/19
×		DOWNSTREAM WALLS	V/A
AREA INSPECTE	CONDITION	OBSI	ERVATIONS
	1. WALL TYPE		
	2. WALL ALIGNMENT		
	3. WALL CONDITION		
	4. HEIGHT: TOP OF WALL TO MUDLINE	min: max:	
	5. SEEPAGE OR LEAKAGE		
	6. ABUTMENT CONTACT		
D/S WALLS	7. EROSION/SINKHOLES BEHIND WALL	· · · · · · · · · · · · · · · · · · ·	
	8. ANIMAL BURROWS		
	9. UNUSUAL MOVEMENT		
	10. WET AREAS AT TOE OF WALL		
	11. VEGETATION		
	12. SCOUR/EROSION AT BASE OF WALL		
ADDITION	AL COMMENTS:		
	5 (s)	in the	
	Mar Kear		3 12 18

.

DAM NAM	E Albee Road	INSPECTION DATE 81919	
		UPSTREAM WALLS N/A	
AREA INSPECTE	REA SPECTEI CONDITION OBSERVATIONS		
	1. WALL TYPE		
	2. WALL ALIGNMENT		
	3. WALL CONDITION		
	4. HEIGHT: TOP OF WALL TO MUDLINE	min: max: avg:	
	5. ABUTMENT CONTACT		
U/S WALLS	6. EROSION/SINKHOLES BEHIND WALL		
WALLS	7. ANIMAL BURROWS		
	8. UNUSUAL MOVEMENT		
	9. VEGETATION		
	10. SCOUR/EROSION AT BASE OF WALL		
	1. Sec.		
ADDITION	IAL COMMENTS:		
~	JH 1 6		

DAM NAME	Albee Road		INSPECTION DATE	9/19
		DOWNST	REAM AREA	
AREA INSPECTED	CONDITION		OBSERVATIONS	
	ABUTMENT LEAKAGE	shad-		
	FOUNDATION SEEPAGE	NA		
	SLIDE, SLOUGH, SCARP	N/R		
	WEIRS	NO		
D/S AREA	DRAINAGE SYSTEM	N,O	-	321
DIGTILLIT	INSTRUMENTATION	N.A		5 C
1	VEGETATION	softwares,		
	ACCESSIBILITY			
		- -		1
	DOWNSTREAM HAZARD DESCRIPTION			-1
ADDITIONAL	L COMMENTS:		A	
	She	allow Chanel	Werded backs lands	to alfret under
1	Ale	ee Koad (~20	[4 D/S]	S
-	1. 1. 1.			ch L.

DAM NAME	Albee Road	INSPECTION DATE 5/19/19
		PRIMARY SPILLWAY
AREA INSPECTED	CONDITION	OBSERVATIONS
	SPILLWAY TYPE	
	WEIR TYPE	
	SPILLWAY CONDITION	
	TRAINING WALLS	NA
	SPILLWAY CONTROLS AND CONDITION	
	UNUSUAL MOVEMENT	
	APPROACH AREA	
	DISCHARGE AREA	
	DEBRIS	
	WATER LEVEL AT TIME OF INSPECTION	
		H
ADDITIONA	L COMMENTS:	
2		х.
	an Alexandrea and Alexandrea	

DAM NAME	Albee Road	INSPECTION DATE 8/19/19
		AUXILIARY SPILLWAY
AREA INSPECTED	CONDITION	OBSERVATIONS
	SPILLWAY TYPE	
	WEIR TYPE	
	SPILLWAY CONDITION	
	TRAINING WALLS	
	SPILLWAY CONTROLS AND CONDITION	
SPILLWAY	UNUSUAL MOVEMENT	NIA
	APPROACH AREA	
	DISCHARGE AREA	
	DEBRIS	
4	WATER LEVEL AT TIME OF INSPECTION	
ADDITIONA	L COMMENTS:	
	-	
×.	LIPES Kreng	

É.

DAM NAME	INSPECTION DATE 8/19/19			
	OUTLET WORKS			
AREA INSPECTED	CONDITION	OBSERVATIONS		
	ТҮРЕ			
	INTAKE STRUCTURE			
	TRASHRACK			
	PRIMARY CLOSURE			
	SECONDARY CLOSURE			
	CONDUIT			
OUTLET	OUTLET STRUCTURE/HEADWALL		ŝ.	
WORKS	EROSION ALONG TOE OF DAM	3		
	SEEPAGE/LEAKAGE	2		
	DEBRIS/BLOCKAGE	2		
	UNUSUAL MOVEMENT	2		
	DOWNSTREAM AREA	2 to the second se		
			<u>, 1</u>	
	MISCELLANEOUS		- į	
ADDITIONA	L COMMENTS:	4		

Potential Recommendation Notes

Removal? Best option Remove w/ culvert replacement

Breach/Spillway Adjustments?

Repurposing?

Fish/eel passage?

Notes:

Site appears to be a common flooding/washout area (cones, patching, collapsing head wall area) dan may have ple been built to create part for badding, hinting, water supply; NOT a smill dam width of dan > culvert > cent be contributing to culvert prophen:

PHOTOS

PHOTOGRAPHS INSTRUCTION PAGE:

All photographs shall be color photographs. Photographs shall be clear and include scale references where applicable. Photographs shall include, but not be limited to the following:

- 1. Overview of dam from upstream
- 2. Overview of dam from downstream
- 3. Overview of upstream face from right abutment
- 4. Overview of upstream face from left abutment
- 5. Overview of dam crest from right abutment
- 6. *Overview of dam crest from left abutment*
- 7. Overview of downstream face from right abutment
- 8. Overview of downstream face from left abutment
- 9. Overview of spillway from upstream
- 10. Overview of spillway from downstream (tailrace or channel area)
- 11. Overview of right training wall
- 12. Overview of left training wall
- 13. Overview of weir
- 14. Overview of stilling basin
- 15. Overview of downstream channel
- 16. Overview of gatehouse exterior
- 17. Overview of gatehouse interior
- 18. Overview of operators
- 19. Outlet inlets and discharge points
- 20. Overview of reservoir
- 21. Areas of specific deficiencies (e.g., cracks, erosion, displacement, seeps, deterioration, etc.)

Each photograph shall include a caption indicating the subject of the photograph as well as highlighting any specific deficiencies pictured. All photographs shall be presented with no more than two (2) photos per page. Photo location and orientation shall be indicated on the site plan included in the section entitled "Figures". Alternatively, for clarity, a separate figure can be provided in this appendix to show figure locations.

SKETCH

	DAM SAFETY INSPE	CTION
NAME OF DAM:	Albee Road Weir STATE ID #:	
AKA NAME:	WATERCOURSE NAME:	
	DAM LOCATION INFORM	ATION
CITY/TOWN:	LAT. / LONG.:	3
STATE:	HAZARD CLASS:	
	GENERAL DAM INFORMA	<u>ATION</u>
TYPE OF DAM:	poulder/earth/beaver	g i t
PURPOSE OF DAM		1. 1. 1. 1. 1. 1. 1. 1. 1. 1. 1. 1. 1. 1
YEAR BUILT:	<u></u>	
DATE OF INSPEC TIME OF INSPECT WEATHER CONDI	TION: $\frac{14:00}{270}$ OTHER ATTENDEES:	Rw
	GENERAL DAM DAT	<u>4</u>
PRIMARY SPILLW	WAY TYPE:AUXILIARY	SPILLWAY TYPE:
NUMBER OF OUT	TLETS:TYPE OF OU	TLETS:
HAS THE DAM BE	EEN BREACHED OR OVERTOPPED?	
IS THERE A FISH I	LADDER? (LIST TYPE IF PRESENT)	
DOES THE CREST	T SUPPORT A PUBLIC ROAD?	N
ROADS/DRIVEWA	AY IMMEDIATELY DOWNSTREAM OF DAM?	load - culver
	TONS TO THE SITE: Walk from road	1
SECURITY DEVIC		

DAM NAME	INSPECTION DATE 8/19/19		
		EMBANKMENT (D/S SLOPE)	
AREA INSPECTED	CONDITION	OBSERVATIONS	
	TYPE (EARTH, CONCRETE, MASONRY) WET AREAS (NO FLOW)	bourdurs in/ gaps	
	SEEPAGE (EARTH) OR LEAKAGE (CONCRETE)	Stop under + through boulders	
	SLIDE, SLOUGH, SCARP EMBANKMENT-ABUTMENT CONTACT	N/A poor - erosion	
D/S SLOPE	SINKHOLE/ANIMAL BURROWS EROSION	N/A erosion around ends	
	UNUSUAL MOVEMENT VEGETATION (PRESENCE/CONDITION)	jeweltweed growing on prosh/boover debris	
	CONDITION OF JOINTS (CONCRETE)	NA	
ADDITIONA	L COMMENTS:		
-2			

w.

DAM NAM	EAIbee Road	INSPECTION DATE 81919
	2	EMBANKMENT (U/S SLOPE) N/A - See D/S enlant
AREA INSPECTE	CONDITION	OBSERVATIONS
	TYPE (EARTH, CONCRETE, MASONRY)	
	SLIDE, SLOUGH, SCARP	N/A
	SLOPE PROTECTION TYPE AND COND.	NA
	SINKHOLE/ANIMAL BURROWS	
	EMBANKMENT-ABUTMENT CONTACT	
U/S SLOPE	EROSION	
	UNUSUAL MOVEMENT	
	VEGETATION (PRESENCE/CONDITION)	
	CONDITION OF JOINTS (CONCRETE)	
ADDITION	IAL COMMENTS:	
-		
а -	· · · · · · · · · · · · · · · · · · ·	
	- hi ko	

DAM NAME	Albee Road	INSPECTION DATE 8/19/19
		EMBANKMENT (CREST) See D/S enbark
AREA INSPECTED	CONDITION	OBSERVATIONS
	SURFACE TYPE	
~	SURFACE CRACKING	
	SINKHOLES, ANIMAL BURROWS	
	VERTICAL ALIGNMENT (DEPRESSIONS)	Sa a a a a a a a a a a a a a a a a a a
CREST	HORIZONTAL ALIGNMENT	
	RUTS AND/OR PUDDLES	
	VEGETATION (PRESENCE/CONDITION)	· · ·
2	ABUTMENT CONTACT	
10	CONDITION OF JOINTS (CONCRETE)	
ADDITIONAL	COMMENTS:	
		15-3 1
ΞÝ		
		MK see to a bullie t
P	Palsa Polast	

DAM NAME	Albee Road	 2 2 B	INSPECTION DATE 819	19
		INSTRUMENTATION	NA	
AREA INSPECTED	CONDITION		OBSERVATIONS	
	1. PIEZOMETERS		2	
÷	2. OBSERVATION WELLS	 	2	
	3. STAFF GAGE AND RECORDER	 · ·		
	4. WEIRS	 1		
	5. INCLINOMETERS	 	2	÷
INSTR.	6. SURVEY MONUMENTS	 ······································		9
. <i>E</i>	7. DRAINS	 		
	8. FREQUENCY OF READINGS	 		
	9. LOCATION OF READINGS	 	71	
		 · · · · · · · · · · · · · · · · · · ·		
5				
<u> </u>	l			
ADDITIONA	L COMMENTS:	 - * 2		· · · · · · · · · · · · · · · · · · ·
	-	 		
	(d.)	 		
	e la galer l			

DAM NAM	E Albee Road	INSPECTI	ON DATE 8/19/19
×		DOWNSTREAM WALLS	V/A
AREA INSPECTE	CONDITION	OBSI	ERVATIONS
	1. WALL TYPE		
	2. WALL ALIGNMENT		
	3. WALL CONDITION		
	4. HEIGHT: TOP OF WALL TO MUDLINE	min: max:	
	5. SEEPAGE OR LEAKAGE		
	6. ABUTMENT CONTACT		
D/S WALLS	7. EROSION/SINKHOLES BEHIND WALL	· · · · · · · · · · · · · · · · · · ·	
	8. ANIMAL BURROWS		
	9. UNUSUAL MOVEMENT		
	10. WET AREAS AT TOE OF WALL		
	11. VEGETATION		
	12. SCOUR/EROSION AT BASE OF WALL		
ADDITION	AL COMMENTS:		
	5 (s)	in the	
	Mar Kear		3 12 18

.

DAM NAM	E Albee Road	INSPECTION DATE 81919
		UPSTREAM WALLS N/A
AREA INSPECTE	CONDITION	OBSERVATIONS
	1. WALL TYPE	
	2. WALL ALIGNMENT	
	3. WALL CONDITION	
	4. HEIGHT: TOP OF WALL TO MUDLINE	min: max: avg:
	5. ABUTMENT CONTACT	
U/S WALLS	6. EROSION/SINKHOLES BEHIND WALL	
WALLS	7. ANIMAL BURROWS	
	8. UNUSUAL MOVEMENT	
	9. VEGETATION	
	10. SCOUR/EROSION AT BASE OF WALL	
	1. Sec.	
ADDITION	IAL COMMENTS:	
~	JH 1 6	

DAM NAME	Albee Road		INSPECTION DATE	9/19
		DOWNST	REAM AREA	
AREA INSPECTED	CONDITION		OBSERVATIONS	
	ABUTMENT LEAKAGE	shad-		
	FOUNDATION SEEPAGE	NA		
	SLIDE, SLOUGH, SCARP	N/R		
	WEIRS	NO		
D/S AREA	DRAINAGE SYSTEM	N,O	-	321
DIGTILLIT	INSTRUMENTATION	N.A		5 C
1	VEGETATION	solicies,		
	ACCESSIBILITY			
				1
	DOWNSTREAM HAZARD DESCRIPTION			-1
ADDITIONAL	L COMMENTS:		A	
	She	allow Chanel	Werded backs lands	to alfret under
1	Ale	ee Koad (~20	[4 D/S]	S
-	1. 1. 1.			ch L.

DAM NAME	Albee Road	INSPECTION DATE 5/19/19
		PRIMARY SPILLWAY
AREA INSPECTED	CONDITION	OBSERVATIONS
	SPILLWAY TYPE	
	WEIR TYPE	
	SPILLWAY CONDITION	
	TRAINING WALLS	NA
	SPILLWAY CONTROLS AND CONDITION	
	UNUSUAL MOVEMENT	
	APPROACH AREA	
	DISCHARGE AREA	
	DEBRIS	
	WATER LEVEL AT TIME OF INSPECTION	
		N
ADDITIONA	L COMMENTS:	
2		х.
	an Alexandrea and Alexandrea	

DAM NAME	Albee Road	INSPECTION DATE 8/19/19				
	AUXILIARY SPILLWAY					
AREA INSPECTED	CONDITION	OBSERVATIONS				
SPILLWAY	SPILLWAY TYPE					
	WEIR TYPE					
	SPILLWAY CONDITION					
	TRAINING WALLS					
	SPILLWAY CONTROLS AND CONDITION					
	UNUSUAL MOVEMENT	NIA				
	APPROACH AREA					
	DISCHARGE AREA					
	DEBRIS					
	WATER LEVEL AT TIME OF INSPECTION					
ADDITIONAL COMMENTS:						
	-					
×	LIPOS Kreng					

É.

DAM NAME	Albee Road	INSPECTION DATE 8/19/19	
		OUTLET WORKS	
AREA INSPECTED	CONDITION	OBSERVATIONS	
OUTLET WORKS	ТҮРЕ		
	INTAKE STRUCTURE		
	TRASHRACK		
	PRIMARY CLOSURE		
	SECONDARY CLOSURE		
	CONDUIT		
	OUTLET STRUCTURE/HEADWALL		ł.
	EROSION ALONG TOE OF DAM	3	
	SEEPAGE/LEAKAGE	2	
	DEBRIS/BLOCKAGE	2	
	UNUSUAL MOVEMENT	2	
	DOWNSTREAM AREA	2 to the second se	
			, L
	MISCELLANEOUS		- į
ADDITIONA	L COMMENTS:	4	

Potential Recommendation Notes

Removal? Best option Remove w/ culvert replacement

Breach/Spillway Adjustments?

Repurposing?

Fish/eel passage?

Notes:

Site appears to be a common flooding/washout area (cones, patching, collapsing head wall area) dan may have ple been built to create part for badding, hinting, water supply; NOT a smill dam width of dan > culvert > cent be contributing to culvert prophen:

PHOTOS

PHOTOGRAPHS INSTRUCTION PAGE:

All photographs shall be color photographs. Photographs shall be clear and include scale references where applicable. Photographs shall include, but not be limited to the following:

- 1. Overview of dam from upstream
- 2. Overview of dam from downstream
- 3. Overview of upstream face from right abutment
- 4. Overview of upstream face from left abutment
- 5. Overview of dam crest from right abutment
- 6. *Overview of dam crest from left abutment*
- 7. Overview of downstream face from right abutment
- 8. Overview of downstream face from left abutment
- 9. Overview of spillway from upstream
- 10. Overview of spillway from downstream (tailrace or channel area)
- 11. Overview of right training wall
- 12. Overview of left training wall
- 13. Overview of weir
- 14. Overview of stilling basin
- 15. Overview of downstream channel
- 16. Overview of gatehouse exterior
- 17. Overview of gatehouse interior
- 18. Overview of operators
- 19. Outlet inlets and discharge points
- 20. Overview of reservoir
- 21. Areas of specific deficiencies (e.g., cracks, erosion, displacement, seeps, deterioration, etc.)

Each photograph shall include a caption indicating the subject of the photograph as well as highlighting any specific deficiencies pictured. All photographs shall be presented with no more than two (2) photos per page. Photo location and orientation shall be indicated on the site plan included in the section entitled "Figures". Alternatively, for clarity, a separate figure can be provided in this appendix to show figure locations.

SKETCH

DAM SAFETY INSPECTION

NAME OF DAM: Aldrich Street #1 STATE ID #:			
		WAT	TERCOURSE NAME:
		DAM	A LOCATION INFORMATION
Uxbri	.dge	LAT	T. / LONG.:
MA		HAZ	ZARD CLASS:
		GEN	NERAL DAM INFORMATION
Earth	Emban	kment	
Unkno	own		
		<u>II</u>	INSPECTION SUMMARY
ION:	10-18-	-19	ME OF INSPECTOR:
ON:	10:30	AM OTH	HER ATTENDEES: SH, David Topscott
TONS:			
			<u>GENERAL DAM DATA</u>
AY TYPE:	Broad	Crested	Weir _{AUXILIARY SPILLWAY TYPE:} N/A
ETS:	1		TYPE OF OUTLETS:
EN BREAC	HED OR OV	ERTOPPED?	Yes
ADDER? (I	LIST TYPE II	F PRESENT)	No
DOES THE CREST SUPPORT A PUBLIC ROAD?		DAD?	Yes
IMMEDIA	ATELY DOW	NSTREAM OF I	DAM? NO
NS TO TH	E SITE:	Walk do	lown slope from Aldrich street
S?	None		
	Uxbri MA Earth Unkno ON: ON: TONS: TONS: TONS: TONS: ETS: EN BREAC ADDER? (I SUPPORT A CIMMEDIA	Uxbridge MA Earth Emban Unknown Unknown Unknown 10-18- 10-30 10:30 TONS: TONS: TONS: ETS: ETS: EN BREACHED OR OVI ADDER? (LIST TYPE IF SUPPORT A PUBLIC RO (IMMEDIATELY DOW DNS TO THE SITE: None	WA Uxbridge LA' MA HA MA HA GEI Earth Embankment Unknown ION: 10-18-19 NA ON: 10:30 AN OT IONS: AY TYPE: Broad Crested ETS: 1 EN BREACHED OR OVERTOPPED? ADDER? (LIST TYPE IF PRESENT) SUPPORT A PUBLIC ROAD? Y IMMEDIATELY DOWNSTREAM OF NONE

DAM NAME	Aldrich Street #1	INSPECTION DATE 10-18-19
		EMBANKMENT (D/S SLOPE)
AREA INSPECTED	CONDITION	OBSERVATIONS
	TYPE (EARTH, CONCRETE, MASONRY)	Earth
	WET AREAS (NO FLOW)	No
	SEEPAGE (EARTH) OR LEAKAGE (CONCRETE)	None observed
	SLIDE, SLOUGH, SCARP	None observed
	EMBANKMENT-ABUTMENT CONTACT	Good contact
D/S SLOPE	SINKHOLE/ANIMAL BURROWS	None observed
DISSECT	EROSION	None observed
	UNUSUAL MOVEMENT	N/A
	VEGETATION (PRESENCE/CONDITION)	Short grass, two medium sized trees
	CONDITION OF JOINTS (CONCRETE)	N/A
ADDITIONAL	L COMMENTS:	

DAM NAN	1E Aldrich Street #1	INSPECTION DATE 10-18-19	
	EMBANKMENT (U/S SLOPE)		
AREA INSPECTE	CONDITION	OBSERVATIONS	
	TYPE (EARTH, CONCRETE, MASONRY)	Earth Embankment	
	SLIDE, SLOUGH, SCARP	None observed	
	SLOPE PROTECTION TYPE AND COND.		
	SINKHOLE/ANIMAL BURROWS	None observed	
	EMBANKMENT-ABUTMENT CONTACT	Good contact	
U/S SLOPE	EROSION	Some erosion around barriers on dam crest down u/s slope	
	UNUSUAL MOVEMENT	None observed	
	VEGETATION (PRESENCE/CONDITION)	Small trees and vegetation	
	CONDITION OF JOINTS (CONCRETE)	N/A	
ADDITION	JAL COMMENTS:		

DAM NAME	Aldrich Street #1	INSPECTION DATE 10-18-19	
	EMBANKMENT (CREST)		
AREA INSPECTED	CONDITION	OBSERVATIONS	
	SURFACE TYPE	Bituminous roadway	
	SURFACE CRACKING	Minor cracking	
	SINKHOLES, ANIMAL BURROWS	None observed	
	VERTICAL ALIGNMENT (DEPRESSIONS)	None observed	
CREST	HORIZONTAL ALIGNMENT		
	RUTS AND/OR PUDDLES	None observed	
	VEGETATION (PRESENCE/CONDITION)	No	
	ABUTMENT CONTACT	Good	
	CONDITION OF JOINTS (CONCRETE)	N/A	
ADDITIONA	L COMMENTS:		

DAM NAME		INSPECTION DATE
		INSTRUMENTATION
AREA INSPECTED	CONDITION	OBSERVATIONS
	1. PIEZOMETERS	
	2. OBSERVATION WELLS	
	3. STAFF GAGE AND RECORDER	
	4. WEIRS	
	5. INCLINOMETERS	<u> N / A</u>
INSTR.	6. SURVEY MONUMENTS	
1.0110	7. DRAINS	
	8. FREQUENCY OF READINGS	
	9. LOCATION OF READINGS	
ADDITIONAL	L COMMENTS:	

DAM NAME		INSPECTION DATE
		DOWNSTREAM WALLS
AREA INSPECTE	CONDITION	OBSERVATIONS
	1. WALL TYPE	
	2. WALL ALIGNMENT	
	3. WALL CONDITION	
	4. HEIGHT: TOP OF WALL TO MUDLINE	min: max:
	5. SEEPAGE OR LEAKAGE	
	6. ABUTMENT CONTACT	
D/S WALLS	7. EROSION/SINKHOLES BEHIND WALL	\mathbf{N}/\mathbf{A}
	8. ANIMAL BURROWS	
	9. UNUSUAL MOVEMENT	
	10. WET AREAS AT TOE OF WALL	
	11. VEGETATION	
	12. SCOUR/EROSION AT BASE OF WALL	
ADDITION	AL COMMENTS:	

DAM NAM	ΙE	INSPECTION DATE
		UPSTREAM WALLS
AREA INSPECTE	CONDITION	OBSERVATIONS
	1. WALL TYPE	
	2. WALL ALIGNMENT	
	3. WALL CONDITION	
	4. HEIGHT: TOP OF WALL TO MUDLINE	min: avg:
	5. ABUTMENT CONTACT	\mathbf{N}
U/S WALLS	6. EROSION/SINKHOLES BEHIND WALL	
WALLS	7. ANIMAL BURROWS	
	8. UNUSUAL MOVEMENT	
	9. VEGETATION	
	10. SCOUR/EROSION AT BASE OF WALL	
ADDITION	IAL COMMENTS:	

DAM NAME		INSPECTION DATE
		DOWNSTREAM AREA
AREA INSPECTED	CONDITION	OBSERVATIONS
	ABUTMENT LEAKAGE	None observed
	FOUNDATION SEEPAGE	None observed
	SLIDE, SLOUGH, SCARP	N/A
	WEIRS	
D/S AREA	DRAINAGE SYSTEM	Wooded creek
	INSTRUMENTATION	
	VEGETATION	Short grass
	ACCESSIBILITY	Walk down slope from Aldrich STreet
	DOWNSTREAM HAZARD DESCRIPTIO	Ν
ADDITIONAL	L COMMENTS:	

DAM NAME	Aldrich Street	#1 INSPECTION DATE 10-18-19
		PRIMARY SPILLWAY
AREA INSPECTED	CONDITION	OBSERVATIONS
	SPILLWAY TYPE	Stone masonry weir
	WEIR TYPE	Broad Crested Weir
	SPILLWAY CONDITION	Good
	TRAINING WALLS	Stone Masonry
	SPILLWAY CONTROLS AND CON	Cracked weir board in spillway, poor condition
	UNUSUAL MOVEMENT	None observed
	APPROACH AREA	
	DISCHARGE AREA	Wooded Creek
	DEBRIS	Medium sized debris in spillway channel and d/s area
	WATER LEVEL AT TIME OF INSF	2" above spillway cresh
ADDITIONAL	COMMENTS:	It was mentioned that the owner said he has ability to install
		weir boards to control water level. No area to install weir boards was observed.

DAM NAME		INSPECTION DATE
		AUXILIARY SPILLWAY
AREA INSPECTED	CONDITION	OBSERVATIONS
	SPILLWAY TYPE	
	WEIR TYPE	
	SPILLWAY CONDITION	
	TRAINING WALLS	
	SPILLWAY CONTROLS AND CONDITION	
SPILLWAY	UNUSUAL MOVEMENT	N/A
STILL	APPROACH AREA	
	DISCHARGE AREA	
	DEBRIS	
	WATER LEVEL AT TIME OF INSPECTION	
ADDITIONA	L COMMENTS:	

DAM NAME		INSPECTION DATE
		OUTLET WORKS
AREA INSPECTED	CONDITION	OBSERVATIONS
	ТҮРЕ	
	INTAKE STRUCTURE	
	TRASHRACK	
	PRIMARY CLOSURE	
	SECONDARY CLOSURE	
	CONDUIT	$\underline{N}/\underline{A}$
OUTLET	OUTLET STRUCTURE/HEADWALL	
WORKS	EROSION ALONG TOE OF DAM	
	SEEPAGE/LEAKAGE	
	DEBRIS/BLOCKAGE	
	UNUSUAL MOVEMENT	
	DOWNSTREAM AREA	
	MISCELLANEOUS	
ADDITIONA	L COMMENTS:	

Potential Recommendation Notes

Removal?

Breach/Spillway Adjustments?

If the ability to control water level is important at this dam then a more stable area to install weir boards is desirable.

Repurposing?

Fish/eel passage?

Notes:

PHOTOS

PHOTOGRAPHS INSTRUCTION PAGE:

All photographs shall be color photographs. Photographs shall be clear and include scale references where applicable. Photographs shall include, but not be limited to the following:

- 1. Overview of dam from upstream
- 2. Overview of dam from downstream
- 3. Overview of upstream face from right abutment
- 4. Overview of upstream face from left abutment
- 5. Overview of dam crest from right abutment
- 6. Overview of dam crest from left abutment
- 7. Overview of downstream face from right abutment
- 8. Overview of downstream face from left abutment
- 9. Overview of spillway from upstream
- 10. Overview of spillway from downstream (tailrace or channel area)
- 11. Overview of right training wall
- 12. Overview of left training wall
- 13. Overview of weir
- 14. Overview of stilling basin
- 15. Overview of downstream channel
- 16. Overview of gatehouse exterior
- 17. Overview of gatehouse interior
- 18. Overview of operators
- **19.** Outlet inlets and discharge points
- 20. Overview of reservoir
- 21. Areas of specific deficiencies (e.g., cracks, erosion, displacement, seeps, deterioration, etc.)

Each photograph shall include a caption indicating the subject of the photograph as well as highlighting any specific deficiencies pictured. All photographs shall be presented with no more than two (2) photos per page. Photo location and orientation shall be indicated on the site plan included in the section entitled "Figures". Alternatively, for clarity, a separate figure can be provided in this appendix to show figure locations.

SKETCH

	DAM SAFETY INSPECTION
NAME OF DAM:	Becon Street Dam state ID #:
AKA NAME:	WATERCOURSE NAME:
	DAM LOCATION INFORMATION
CITY/TOWN:	Ubridge LAT. / LONG.: MA HAZARD CLASS:
STATE:	MA HAZARD CLASS:
	GENERAL DAM INFORMATION
TYPE OF DAM:	earth
PURPOSE OF DAM:	Rec/acosthetic
YEAR BUILT:	Rec/aesthetic Unknown - 260 yrs
-	
	INSPECTION SUMMARY
DATE OF INSPECTI	ON: <u>8/19/19</u> NAME OF INSPECTOR: /
TIME OF INSPECTION	ON: 11:45 AM OTHER ATTENDEES:
WEATHER CONDIT	IONS: Note, sunny, humid
	<u>GENERAL DAM DATA</u>
PRIMARY SPILLWA	Y TYPE: UNKnown; concrete weir AUXILIARY SPILLWAY TYPE: N/A
NUMBER OF OUTLI	1 7
HAS THE DAM BEE	N BREACHED OR OVERTOPPED? Water on grass if lots of rain
IS THERE A FISH LA	ADDER? (LIST TYPE IF PRESENT)
DOES THE CREST S	UPPORT A PUBLIC ROAD?
ROADS/DRIVEWAY	IMMEDIATELY DOWNSTREAM OF DAM? BICON St - local road
ACCESS CONDITIO	NS TO THE SITE: walk from 78 EIndale Ston Bacon st 2 bridge
SECURITY DEVICES	NS TO THE SITE: walk from 78 Eindale Stor Bacon st @ bridge s? Wooder cover over spillway entrace; former sign new g

was earthen; husband covered of concrete recert beaver problems; had then trapped

Des.

DAM NAME	Bacon street Dam		· · · · · · · · · · · · · · · · · · ·	INSPECTION DATE	119/19	
5	2 2 0	EMBANKME	NT (D/S SLOPE)			
AREA INSPECTED	CONDITION		27 191	OBSERVATIONS	а а	12
2	TYPE (EARTH, CONCRETE, MASONRY)	earth	7			•
	WET AREAS (NO FLOW)	could not	observe - vay			
	SEEPAGE (EARTH) OR LEAKAGE (CONCRETE)	LI				
	SLIDE, SLOUGH, SCARP	11				
	EMBANKMENT-ABUTMENT CONTACT				a.	2
D/S SLOPE	SINKHOLE/ANIMAL BURROWS	11				
DISSECTE	EROSION	U S	E.	т. ⁴		
	UNUSUAL MOVEMENT	กรู	1 m m	-		
	VEGETATION (PRESENCE/CONDITION)	large trees,	brush, vines	2		
	CONDITION OF JOINTS (CONCRETE)	NIA	brush, vines	81 5		3
		Co. Co.				E.
		100	No.		10	
ADDITIONA	L COMMENTS:			and the	-	i de la compañía de la
	2. 3			2 2 6	2.7	3.
	3 th				i.	
		6 F				

DAM NAM	E Bacon St Dam	INSPECTION DATE 8/19/19
8		EMBANKMENT (U/S SLOPE)
AREA INSPECTE	CONDITION	OBSERVATIONS
	TYPE (EARTH, CONCRETE, MASONRY)	earth
	SLIDE, SLOUGH, SCARP	earth sloughty a edge of water to 2 ft into land
	SLOPE PROTECTION TYPE AND COND.	NO
	SINKHOLE/ANIMAL BURROWS	N/0- may be oscerned by reg in places
	EMBANKMENT-ABUTMENT CONTACT	ableft abut. slightly lower than crest
U/S SLOPE	EROSION	No
n	UNUSUAL MOVEMENT	NO
17	VEGETATION (PRESENCE/CONDITION)	mainly moved grass; left of spillway - brush, grass = frees
	CONDITION OF JOINTS (CONCRETE)	t
ADDITION	VAL COMMENTS:	
	· · · · · · · · · · · · · · · · · · ·	
	I TREVEN 15	- italita

£

-

DAM NAME	Bacon St. D	INSPECTION DATE 8/19/19	
		EMBANKMENT (CREST)	
AREA INSPECTED	CONDITION	OBSERVATIONS	= 2
CREST	SURFACE TYPE SURFACE CRACKING SINKHOLES, ANIMAL BURROWS VERTICAL ALIGNMENT (DEPRESSIONS) HORIZONTAL ALIGNMENT RUTS AND/OR PUDDLES VEGETATION (PRESENCE/CONDITION) ABUTMENT CONTACT CONDITION OF JOINTS (CONCRETE)	earth w/ iniform grass NB 1/D small depressions, crest slopes down toward right side stightly cured N/O Maintained grass right of Spillway, trees + brush loft of spillway; st lower on both ends the in middle	rubs + free stimp on u/s Jide
ADDITIONAL	COMMENTS:	with shough that a day of male in the low a	right of SW

DAM NAME	Bacon st. Dam	INSPECTION DATE SIGIP.
	2000 - 2000	INSTRUMENTATION N/D
AREA INSPECTED	CONDITION	OBSERVATIONS
	1. PIEZOMETERS	NB
	2. OBSERVATION WELLS	
ŝ	3. STAFF GAGE AND RECORDER	
а. С	4. WEIRS	
2	5. INCLINOMETERS	
INSTR.	6. SURVEY MONUMENTS	
INSTR.	7. DRAINS	
	8. FREQUENCY OF READINGS	
	9. LOCATION OF READINGS	
8	~ ~ ~ ~ ~ ~ ~ ~ ~ ~ ~ ~ ~ ~ ~ ~ ~ ~ ~ ~	
ADDITIONA	AL COMMENTS:	HUNE THAT I DEPENDED IN THE REPORT OF THE RE
Г. ^с	·	
	1	· · · ·

DAM NAM	INSPECTION DATE 8/19/19					
		DOWNSTREAM WALLS				
AREA INSPECTE	CONDITION	OBSERVATIONS				
2	1. WALL TYPE	right un - concrete; left un masonry				
	2. WALL ALIGNMENT	Grood				
	3. WALL CONDITION	good-? obscured by reget ation				
	4. HEIGHT: TOP OF WALL TO MUDLINE	min: max:				
	5. SEEPAGE OR LEAKAGE	observed by reg				
51 85 T	6. ABUTMENT CONTACT NA	erosion around corner where wingwalls , endwalls meet;				
D/S WALLS	7. EROSION/SINKHOLES BEHIND WALL					
	8. ANIMAL BURROWS	N/0-obscured				
× 3	9. UNUSUAL MOVEMENT	N/a-obscured				
	10. WET AREAS AT TOE OF WALL	unable to access				
	11. VEGETATION	Moss on 1/3 side of concrete induall				
	12. SCOUR/EROSION AT BASE OF WALL					
	D					
ADDITION	AL COMMENTS:					
	Hacen - 1 I see	2101B				

2

DAM NAM	Bacon St. I	lam		INSPECTION DATE	5/19/19	
			UPSTREAM WALL	s N/Q		~
AREA INSPECTEI	CONDITION			OBSERVATIONS		4 5
	1. WALL TYPE					
21	2. WALL ALIGNMENT			· · · · · · · · · · · · · · · · · · ·		-
	3. WALL CONDITION					
	4. HEIGHT: TOP OF WALL TO MUDLINE	min:		max:	avg:	
	5. ABUTMENT CONTACT					
U/S WALLS	6. EROSION/SINKHOLES BEHIND WALL	8	· · · · · · · · · · · · · · · · · · ·			
	7. ANIMAL BURROWS		n ¹⁰			
	8. UNUSUAL MOVEMENT			2		
	9. VEGETATION					
	10. SCOUR/EROSION AT BASE OF WALL					
			- 1		10 - 10 - 10 - 10 - 10 - 10 - 10 - 10 -	
	-					
ADDITION	IAL COMMENTS:		n na historia da na serie de la serie d		0	
	* e	a a			3	
		- 1 S				
		<u>-</u>				

DAM NAME	Focon St T	Dam INSPECTION DATE 8/19/19
		DOWNSTREAM AREA
AREA INSPECTED	CONDITION	OBSERVATIONS
	ABUTMENT LEAKAGE	
	FOUNDATION SEEPAGE	·
	SLIDE, SLOUGH, SCARP	
	WEIRS	· · · · · · · · · · · · · · · · · · ·
D/\$ AREA	DRAINAGE SYSTEM	
	INSTRUMENTATION	
	VEGETATION	
	ACCESSIBILITY	
-	DOWNSTREAM HAZARD DESCRI	PTION
ADDITIONAI	L COMMENTS:	
	a	The second s
	Brief of	196722

REA		T		
SPECTED	CONDITION		OBSERVATIONS	
	SPILLWAY TYPE	can't observe due	e to wooden platform.	above
	WEIR TYPE	11		
	SPILLWAY CONDITION	21	* d	
	TRAINING WALLS	0		
	SPILLWAY CONTROLS AND CONDITION	Ч		
	UNUSUAL MOVEMENT	11	13	2
	APPROACH AREA	clear of debris	2	
	DISCHARGE AREA	outfall to chance	otong bacon Stj Bacon	I retained by stone me
	DEBRIS		0	0
	WATER LEVEL AT TIME OF INSPECTION	4-6" below dan	crest	0
DDITIONAI	L COMMENTS:	·····	- F	

DAM NAME	Bocon St Dam	INSPECTION DATE 31919
		AUXILIARY SPILLWAY
AREA INSPECTED	CONDITION	OBSERVATIONS
3. 10	SPILLWAY TYPE	
	WEIR TYPE	
	SPILLWAY CONDITION	Delaw plan 193
0	TRAINING WALLS	
	SPILLWAY CONTROLS AND CONDITION	in a new his principal of house of the movies praces and the movies and
SPILLWAY	UNUSUAL MOVEMENT	
	APPROACH AREA	
	DISCHARGE AREA	
	DEBRIS	
т. 1	WATER LEVEL AT TIME OF INSPECTION	
		where the a procedure floot and address and
ADDITIONA	L COMMENTS:	
4		
	· · · · · · · · · · · · · · · · · · ·	
4	R. C. 1. 24	/ S/le [le

- 10 C

DAM NAME	Bacon St Do	m	8			INSPECTION DATE	5 19 19		
-		1	5	OUTLET WORKS	N/A/	N/D			
AREA INSPECTED	CONDITION	3 . -E				OBSERVATIONS			
v.	ТҮРЕ	1	3						
	INTAKE STRUCTURE	2	8					-	
	TRASHRACK	line).	5.1			1			
	PRIMARY CLOSURE	ŝ.	ř.					53	
	SECONDARY CLOSURE	de la	÷.						
	CONDUIT		19. 19.						
OUTLET	OUTLET STRUCTURE/HEADWALL	1	3.2						
WORKS	EROSION ALONG TOE OF DAM	<u> </u>	2.3						
	SEEPAGE/LEAKAGE	16- 16-	10.00						
200	DEBRIS/BLOCKAGE	¥ 3	3		<u>, k</u>	2. 1			2
	UNUSUAL MOVEMENT	<u> 1</u>	÷.		×.,	3	-		
	DOWNSTREAM AREA	la b	2		 1117 201 		•		
		. <u>.</u>	. S						
L	MISCELLANEOUS	<u>)</u>	4			4.0			
ADDITION	AL COMMENTS:	1 1	24		5				
		1 - 12	ŝ.	12	8				
		19				÷			

Potential Recommendation Notes

Removal?

Breach/Spillway Adjustments?

Repurposing?

too low for flood control

Fish/eel passage? culvert immed. D/S

Notes: Dan appears to be well maintained; family attachment due to Notes: long presence ownership. Dan likely to be juris dictional if registeral (height >6')

Bacon St Dan

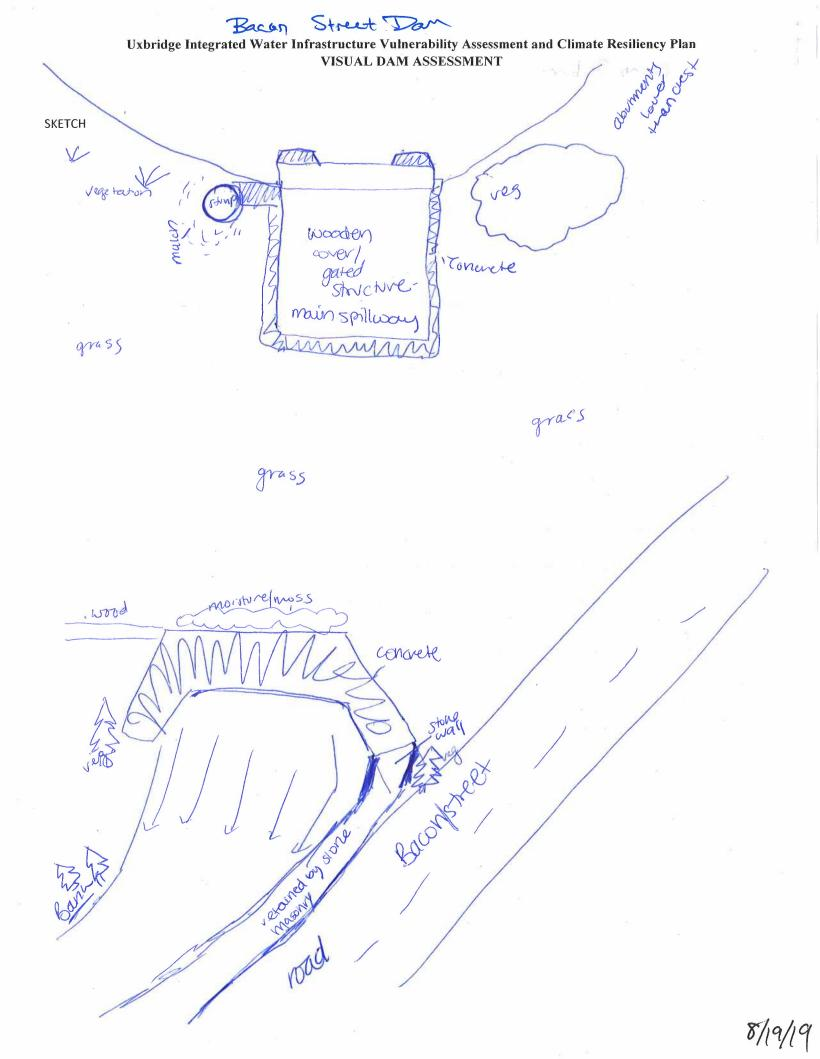
PHOTOS

PHOTOGRAPHS INSTRUCTION PAGE:

All photographs shall be color photographs. Photographs shall be clear and include scale references where applicable. Photographs shall include, but not be limited to the following:

- 1. Overview of dam from upstream
- 2. Overview of dam from downstream
- 3. Overview of upstream face from right abutment
- 4. Overview of upstream face from left abutment
- 5. Overview of dam crest from right abutment
- 6. Overview of dam crest from left abutment
- 7. Overview of downstream face from right abutment
- 8. Overview of downstream face from left abutment
- 9. Overview of spillway from upstream
- 10. Overview of spillway from downstream (tailrace or channel area)
- 11. Overview of right training wall
- 12. Overview of left training wall
- 13. Overview of weir
- 14. Overview of stilling basin
- 15. *Overview of downstream channel*
- 16. Overview of gatehouse exterior
- 17. Overview of gatehouse interior
- 18. Overview of operators
- **19.** *Outlet inlets and discharge points*
- 20. Overview of reservoir
- 21. Areas of specific deficiencies (e.g., cracks, erosion, displacement, seeps, deterioration, etc.)

Each photograph shall include a caption indicating the subject of the photograph as well as highlighting any specific deficiencies pictured. All photographs shall be presented with no more than two (2) photos per page. Photo location and orientation shall be indicated on the site plan included in the section entitled "Figures". Alternatively, for clarity, a separate figure can be provided in this appendix to show figure locations.



DAM SAFETY INSPECTION

larywoo	od Street #1	STATE ID #:
		WATERCOURSE NAME:
		DAM LOCATION INFORMATION
UxBr	idge	LAT. / LONG.:
MA		HAZARD CLASS:
		<u>GENERAL DAM INFORMATION</u>
Eartl	n Embankme	ent
Unkn	own/Recrea	ation
		INSPECTION SUMMARY
DATE OF INSPECTION:		NAME OF INSPECTOR: SAH
DN:	11:00 AM	OTHER ATTENDEES: SH
ONS:		
		CENEDAL DAM DATA
		<u>GENERAL DAM DATA</u>
Y TYPE:	24" RCP	AUXILIARY SPILLWAY TYPE: 12 " RCP
ETS:	2	TYPE OF OUTLETS:
N BREAC	HED OR OVERTOP	PPED?
DDER? (I	LIST TYPE IF PRESE	ENT) NO
UPPORT A	A PUBLIC ROAD?	NO
IMMEDIA	ATELY DOWNSTRE	EAM OF DAM? NO
NS TO TH	e site: Pa	aved path from Marywood Street
5?	NO	
	UxBr MA Earth Unkn ON: ONS: ONS: ONS: ONS: ONS: ONS: ONS:	Earth Embankme Unknown/Recre Unknown/Recre 10-18-19 11:00 AM 0NS: Y TYPE: 24" RCP TS: 2 N BREACHED OR OVERTON DDER? (LIST TYPE IF PRES UPPORT A PUBLIC ROAD? IMMEDIATELY DOWNSTR NO

DAM NAME	Marywood Street #	‡1	INSPECTION DATE 10-18-19		
			EMBANKMENT (D/S SLOPE)		
AREA INSPECTED	CONDITION		OBSERVATIONS		
	TYPE (EARTH, CONCRETE, MASON	NRY)	Earth		
	WET AREAS (NO FLOW)				
	SEEPAGE (EARTH) OR LEAKAGE (CONCRETE)			
	SLIDE, SLOUGH, SCARP				
	EMBANKMENT-ABUTMENT CONT	ACT	Good Contact		
D/S SLOPE	SINKHOLE/ANIMAL BURROWS				
DISIBLOIL	EROSION		Slight erosion on D/s Slope		
	UNUSUAL MOVEMENT				
	VEGETATION (PRESENCE/CONDITION)		Vegetative brush and medium sized trees		
	CONDITION OF JOINTS (CONCRET)	E)			
ADDITIONA	L COMMENTS:				
	_				
	_				

DAM NAME			INSPECTION DATE
			EMBANKMENT (U/S SLOPE)
AREA INSPECTE	CONDITION		OBSERVATIONS
	TYPE (EARTH, CONCRETE, MASONRY)		Stone Masonry
	SLIDE, SLOUGH, SCARP		Portion of upstream masonry has collapsed into reservoir
	SLOPE PROTECTION TYPE AND CC	ND.	
	SINKHOLE/ANIMAL BURROWS		
	EMBANKMENT-ABUTMENT CONTACT		Good Contact
U/S SLOPE	EROSION		Some erosion observed
	UNUSUAL MOVEMENT		
	VEGETATION (PRESENCE/CONDITION)		None
	CONDITION OF JOINTS (CONCRETE)		
			ones in portions of u/s masonry face. Portions of wall are leaning over reservoir.

DAM NAME	Marywood Street #1	INSPECTION DATE 10-18-19	
	EMBANKMENT (CREST)		
AREA INSPECTED	CONDITION	OBSERVATIONS	
	SURFACE TYPE	Earthen Crest with areas of bituminous pavement	
	SURFACE CRACKING	Bituminous pavement has deteriorated	
	SINKHOLES, ANIMAL BURROWS	Small animal burrows on dam crest	
	VERTICAL ALIGNMENT (DEPRESSIONS)	Good	
CREST	HORIZONTAL ALIGNMENT		
Citabi	RUTS AND/OR PUDDLES	None	
	VEGETATION (PRESENCE/CONDITION)	Short grass on crest	
	ABUTMENT CONTACT	Good contact	
	CONDITION OF JOINTS (CONCRETE)	N/A	
ADDITIONAI	COMMENTS:		

DAM NAME		INSPECTION DATE
		INSTRUMENTATION
AREA INSPECTED	CONDITION	OBSERVATIONS
	1. PIEZOMETERS	
	2. OBSERVATION WELLS	
	3. STAFF GAGE AND RECORDER	
	4. WEIRS	
	5. INCLINOMETERS	<u>N/A</u>
INSTR.	6. SURVEY MONUMENTS	
1.0110	7. DRAINS	
	8. FREQUENCY OF READINGS	
	9. LOCATION OF READINGS	
ADDITIONAL	L COMMENTS:	

DAM NAM	Ε	INSPECTION DATE
		DOWNSTREAM WALLS
AREA INSPECTEI	CONDITION	OBSERVATIONS
	1. WALL TYPE	
	2. WALL ALIGNMENT	
	3. WALL CONDITION	
	4. HEIGHT: TOP OF WALL TO MUDLINE	min: max:
	5. SEEPAGE OR LEAKAGE	
	6. ABUTMENT CONTACT	
D/S WALLS	7. EROSION/SINKHOLES BEHIND WALL	
	8. ANIMAL BURROWS	
	9. UNUSUAL MOVEMENT	
	10. WET AREAS AT TOE OF WALL	
	11. VEGETATION	
	12. SCOUR/EROSION AT BASE OF WALL	
ADDITION	AL COMMENTS:	

DAM NAM	E	INSPECTION DATE
		UPSTREAM WALLS
AREA INSPECTE	CONDITION	OBSERVATIONS
	1. WALL TYPE	
	2. WALL ALIGNMENT	
	3. WALL CONDITION	
	4. HEIGHT: TOP OF WALL TO MUDLINE	min: max: avg:
	5. ABUTMENT CONTACT	
U/S WALLS	6. EROSION/SINKHOLES BEHIND WALL	\mathbf{N}/\mathbf{A}
	7. ANIMAL BURROWS	•
	8. UNUSUAL MOVEMENT	
	9. VEGETATION	
	10. SCOUR/EROSION AT BASE OF WALL	
ADDITION	AL COMMENTS:	

DAM NAME		INSPECTION DATE		
	DOWNSTREAM AREA			
AREA INSPECTED	CONDITION	OBSERVATIONS		
	ABUTMENT LEAKAGE	None observed		
	FOUNDATION SEEPAGE	None observed		
	SLIDE, SLOUGH, SCARP	None observed		
	WEIRS	No		
D/S AREA	DRAINAGE SYSTEM	Small Creek		
	INSTRUMENTATION			
	VEGETATION	Heavy vegetation and medium sized trees		
	ACCESSIBILITY	Cleared path		
	DOWNSTREAM HAZARD DESCRIPTION	1		
ADDITIONA	L COMMENTS:			

		PRIMARY SPILLWAY
EA PECTED	CONDITION	OBSERVATIONS
	SPILLWAY TYPE	Concrete Weir
	WEIR TYPE	24" RCP
	SPILLWAY CONDITION	Good
	TRAINING WALLS	Stone masonry, good condition
	SPILLWAY CONTROLS AND CONDITION	N/A
	UNUSUAL MOVEMENT	None observed
	APPROACH AREA	Some debris in approach area
	DISCHARGE AREA	Not observe due to heavy vegetation
	DEBRIS	Some debris in approach area
	WATER LEVEL AT TIME OF INSPECTION	3" above primary spillway invert
DITIONAI	COMMENTS:	

DAM NAME	Marywood Street #1	INSPECTION DATE 10-18-19
		AUXILIARY SPILLWAY
AREA INSPECTED	CONDITION	OBSERVATIONS
	SPILLWAY TYPE	Concrete Weir
	WEIR TYPE	12" RCP
	SPILLWAY CONDITION	Upstream alt spillway is in good condition
	TRAINING WALLS	None
	SPILLWAY CONTROLS AND CONDITION	No controls
SPILLWAY	UNUSUAL MOVEMENT	None observed
SPILLWAY	APPROACH AREA	N/A
	DISCHARGE AREA	Wooded Stream
	DEBRIS	Free of debris
	WATER LEVEL AT TIME OF INSPECTION	6" below spillway invert
ADDITIONA		The downstream outlet of the alt spillway is a concrete RCP and
	· · · · · · · · · · · · · · · · · · ·	is significantly cracking.

DAM NAME		INSPECTION DATE		
	OUTLET WORKS			
AREA INSPECTED	CONDITION	OBSERVATIONS		
	ТҮРЕ			
	INTAKE STRUCTURE			
	TRASHRACK			
	PRIMARY CLOSURE			
	SECONDARY CLOSURE	$\underline{N/A}$		
	CONDUIT			
OUTLET	OUTLET STRUCTURE/HEADWALL			
WORKS	EROSION ALONG TOE OF DAM			
	SEEPAGE/LEAKAGE			
	DEBRIS/BLOCKAGE			
	UNUSUAL MOVEMENT			
	DOWNSTREAM AREA			
	MISCELLANEOUS			
ADDITIONA	L COMMENTS:			

Potential Recommendation Notes

Removal?

Breach/Spillway Adjustments?

Repurposing?

Fish/eel passage?

Notes:

Playground in close proximity to dam. Upstream masonry wall should be repaired to prevent continued erosion and potential dam failure/over-topping.

PHOTOS

PHOTOGRAPHS INSTRUCTION PAGE:

All photographs shall be color photographs. Photographs shall be clear and include scale references where applicable. Photographs shall include, but not be limited to the following:

- 1. Overview of dam from upstream
- 2. Overview of dam from downstream
- 3. Overview of upstream face from right abutment
- 4. Overview of upstream face from left abutment
- 5. Overview of dam crest from right abutment
- 6. Overview of dam crest from left abutment
- 7. Overview of downstream face from right abutment
- 8. Overview of downstream face from left abutment
- 9. Overview of spillway from upstream
- 10. Overview of spillway from downstream (tailrace or channel area)
- 11. Overview of right training wall
- 12. Overview of left training wall
- 13. Overview of weir
- 14. Overview of stilling basin
- 15. Overview of downstream channel
- 16. Overview of gatehouse exterior
- 17. Overview of gatehouse interior
- 18. Overview of operators
- **19.** Outlet inlets and discharge points
- 20. Overview of reservoir
- 21. Areas of specific deficiencies (e.g., cracks, erosion, displacement, seeps, deterioration, etc.)

Each photograph shall include a caption indicating the subject of the photograph as well as highlighting any specific deficiencies pictured. All photographs shall be presented with no more than two (2) photos per page. Photo location and orientation shall be indicated on the site plan included in the section entitled "Figures". Alternatively, for clarity, a separate figure can be provided in this appendix to show figure locations.

SKETCH

	DAM SAFETY INSPECTION
NAME OF DAM:	Home Brew Dan STATE ID #:
AKA NAME:	WATERCOURSE NAME: UNKNOWN) POND - NO NAME
	DAM LOCATION INFORMATION
CITY/TOWN:	LAT. / LONG.:
STATE:	HAZARD CLASS:
C.	GENERAL DAM INFORMATION
TYPE OF DAM:	carth
PURPOSE OF DAM:	1000
YEAR BUILT:	UNKNOWN
	INSPECTION SUMMARY
DATE OF INSPECTI	
TIME OF INSPECTION	IT CH
WEATHER CONDIT	FIONS: SUDDY, hat humid
8	GENERAL DAM DATA
PRIMARY SPILLWA	ay type: <u>concrete</u> AUXILIARY SPILLWAY TYPE: not official; water main p
NUMBER OF OUTL	
HAS THE DAM BEE	EN BREACHED OR OVERTOPPED?
IS THERE A FISH LA	ADDER? (LIST TYPE IF PRESENT)
DOES THE CREST S	SUPPORT A PUBLIC ROAD?
ROADS/DRIVEWAY	Y IMMEDIATELY DOWNSTREAM OF DAM? NO
ACCESS CONDITIO	INSTOTHESITE: Access from water dept (walk or drive)
SECURITY DEVICE	J

Year built unknown Dries up completely during doughts

DAM NAME	Home Brew Dam	INSPECTION DATE 81919	
		EMBANKMENT (D/S SLOPE)	
AREA INSPECTED	CONDITION	OBSERVATIONS	2 2
	TYPE (EARTH, CONCRETE, MASONRY)	earth w/ masony retaining	
	WET AREAS (NO FLOW) SEEPAGE (EARTH) OR LEAKAGE (CONCRETE)	N/O N/O	
	SLIDE, SLOUGH, SCARP	N/6-observed by reg	<u> </u>
D/S SLOPE	EMBANKMENT-ABUTMENT CONTACT SINKHOLE/ANIMAL BURROWS	N/0- observed by reg	
	EROSION UNUSUAL MOVEMENT	N/0 0 0	
	VEGETATION (PRESENCE/CONDITION) CONDITION OF JOINTS (CONCRETE)	large trees, broush	ŝ
			1977 2
ADDITIONA	L COMMENTS:	C 3. C.	78

DAM NAM	E Home Brew Dam	INSPECTION DATE 8199
		EMBANKMENT (U/S SLOPE)
AREA INSPECTE	CONDITION	OBSERVATIONS
	TYPE (EARTH, CONCRETE, MASONRY)	earth except for certral pier (masonry)
	SLIDE, SLOUGH, SCARP	barks nearly vertical
	SLOPE PROTECTION TYPE AND COND.	None present
	SINKHOLE/ANIMAL BURROWS	N/0 - veg-
	EMBANKMENT-ABUTMENT CONTACT	minor soil toss a right abutment
U/S SLOPE	EROSION	bank nearly vertical
	UNUSUAL MOVEMENT	NO-veg
	VEGETATION (PRESENCE/CONDITION)	should & brush core bank-thick + uniform
	CONDITION OF JOINTS (CONCRETE)	N/A
20		
P		
ADDITION	AL COMMENTS:	
·e		
1 · ·	34 34	· · ·

£

DAM NAME	Home Brew Dam	INSPECTION DATE 8/19/19
		EMBANKMENT (CREST)
AREA INSPECTED	CONDITION	OBSERVATIONS
1	SURFACE TYPE	earth, concrete
	SURFACE CRACKING	NO
	SINKHOLES, ANIMAL BURROWS	NO
	VERTICAL ALIGNMENT (DEPRESSIONS)	some vertical misalignment roots, undulation
CREST	HORIZONTAL ALIGNMENT	Good
4	RUTS AND/OR PUDDLES	NO
	VEGETATION (PRESENCE/CONDITION)	grass, moss, large trees, gravel
	ABUTMENT CONTACT	right - a little soil loss
	CONDITION OF JOINTS (CONCRETE)	former and the second sec
ADDITIONAL	COMMENTS:	
	5 · · · · · · · ·	
	÷	

1

1

DAM NAME	Home Brew Dam	INSPECTION DATE 8 1919
		INSTRUMENTATION N/O - see notes on wells a) erd
AREA INSPECTED	CONDITION	OBSERVATIONS
	1. PIEZOMETERS	N/O
	2. OBSERVATION WELLS	
	3. STAFF GAGE AND RECORDER	
e,	4. WEIRS	and a star of the second s
	5. INCLINOMETERS	
INSTR.	6. SURVEY MONUMENTS	
	7. DRAINS	
12 A	8. FREQUENCY OF READINGS	
	9. LOCATION OF READINGS	
* o		
×		
ADDITIONA	L COMMENTS:	
C.	9 B	
Ē		
	1 211-12 192112	.2114/114

DAM NAM	Home Brew Dam	INSPECTION DATE 81919	
		DOWNSTREAM WALLS	14
AREA INSPECTEI	CONDITION	OBSERVATIONS	
	1. WALL TYPE	Stone masory w/ mortar	
	2. WALL ALIGNMENT	good in 10	
	3. WALL CONDITION	good large crack in central wall, void (missing stone a	abase
	4. HEIGHT: TOP OF WALL TO MUDLINE	min: max: $4.5 f f$	
	5. SEEPAGE OR LEAKAGE	No	
	6. ABUTMENT CONTACT	NA	
D/S WALLS	7. EROSION/SINKHOLES BEHIND WALL	N/O	
	8. ANIMAL BURROWS	N/O	
	9. UNUSUAL MOVEMENT	NO	
τ.	10. WET AREAS AT TOE OF WALL	water flowing along bottom of wall	
	11. VEGETATION	3" free growing from wall also small porb- plants + moss	•
	12. SCOUR/EROSION AT BASE OF WALL	yes; stores a bottom cone or loose, missing masonry	
ADDITION	AL COMMENTS:		
		19-6 . 8 1196 13 116. 568 - 568	
	17 - 1.00 - 1.00		

1

.

DAM NAM	Home Brew T	Dam	INSPECTION DATE SI19119	
			UPSTREAM WALLS	
AREA INSPECTEI	CONDITION		OBSERVATIONS	
	1. WALL TYPE		Mixed masonry	
	2. WALL ALIGNMENT		good	
	3. WALL CONDITION	. M.C.	works undermined; hear water that sounds like it is running	the
10	4. HEIGHT: TOP OF WALL TO MUDLINE	Sector	min: max: $2 ff$ avg:	nal
U/S	5. ABUTMENT CONTACT 6. EROSION/SINKHOLES BEHIND WALL	11.03 11.03	observed by veg	
WALLS	7. ANIMAL BURROWS	e j. s	N/O-veg	
2	8. UNUSUAL MOVEMENT	113	<u> </u>	
	9. VEGETATION	4	thick - obscures wall	
	10. SCOUR/EROSION AT BASE OF WALL	25	severe - mortar + stors may be missing	
		11.2	North	
ADDITION	AL COMMENTS:	h		
	21 III.			

DAM NAME	Home Brews. Da	INSPECTION DATE 8/19/19
\$		DOWNSTREAM AREA
AREA NSPECTED	CONDITION	OBSERVATIONS
	ABUTMENT LEAKAGE	N/o-veg
	FOUNDATION SEEPAGE	, v O
	SLIDE, SLOUGH, SCARP	· 1 REALES - WALLES - LEADE WORD FL PORTO O
	WEIRS	NO STORE OPERATION MAY
D/S AREA	DRAINAGE SYSTEM	N/O
	INSTRUMENTATION	NO
	VEGETATION	trees, wetland plants difficult
	ACCESSIBILITY	difficult
	2	
	DOWNSTREAM HAZARD DESCRIPTION	NTO AND ADDRESSION TO A MER AND THE MADE TO ADD TO A D
DITIONAL	L COMMENTS:	S Dector
		h no source in the second second
	p	
	unuis i siges T	Service and the service of the servi

.

Home Brews D	INSPECTION DATE 8/19/19
	PRIMARY SPILLWAY
CONDITION	OBSERVATIONS
SPILLWAY TYPE	Concrete weir constructed of two slabs storight, bud
WEIR TYPE	storight level
SPILLWAY CONDITION	
TRAINING WALLS	misc. masonry (concrete, brief, storn) - cracked, misalighed
SPILLWAY CONTROLS AND CONDITION	NO
UNUSUAL MOVEMENT	Si l'crack between stalls
APPROACH AREA	sediment deposit level w/ top of weir
DISCHARGE AREA	undereloped vectorel
DEBRIS	NO
WATER LEVEL AT TIME OF INSPECTION	2" below top of spilling weir
2	And the second balance building the second
COMMENTS:	5 flowing out from under that training wall lots spilling
	+ disspears under spillnagi, some flow continues along spillur
TW, e	roding base of wall redge of spill way slab
• J • • • · • • • • • • • • • • • • • •	0
	CONDITION SPILLWAY TYPE WEIR TYPE SPILLWAY CONDITION TRAINING WALLS SPILLWAY CONTROLS AND CONDITION UNUSUAL MOVEMENT APPROACH AREA DISCHARGE AREA DEBRIS WATER LEVEL AT TIME OF INSPECTION COMMENTS:

DAM NAME	Home Brew Dam	INSPECTION DATE 81919
	Success	AUXILIARY SPILLWAY
AREA INSPECTED	CONDITION	OBSERVATIONS
	SPILLWAY TYPE	1 2 water main pipes; spillway partially paved w/asp ?
	SPILLWAY CONDITION	unsafe
	TRAINING WALLS	left training wall-vosafe, complete collapse', it to wall see below
	SPILLWAY CONTROLS AND CONDITION	
SPILLWAY	UNUSUAL MOVEMENT APPROACH AREA	LORTWS clugged N/debris + sediment
	DISCHARGE AREA	creek + wetland
	DEBRIS	britt up on pipes à spillway entrance
	WATER LEVEL AT TIME OF INSPECTION	23" below pipe top (D/S);
3	e charter a	
ADDITIONA		dian approx 18"; wall in front completely collapsed concrete block tilted, pulling away from masonry Tw
-	behich; r	nasonry tru abscured but block was placed those
	ave to	poor masonry condition

DAM NAME	Home Brew Dam		INSPECTION DATE 811919	2.
		OUTLET WORKS		×.
AREA INSPECTED	CONDITION	· ·	OBSERVATIONS	
	ТҮРЕ	-		1. 1.v:
	INTAKE STRUCTURE	1	•	1.5%
	TRASHRACK			
	PRIMARY CLOSURE	MA		<u> </u>
	SECONDARY CLOSURE			
	CONDUIT			
OUTLET	OUTLET STRUCTURE/HEADWALL			
WORKS	EROSION ALONG TOE OF DAM			
	SEEPAGE/LEAKAGE			5. E I
	DEBRIS/BLOCKAGE			4 <u>5</u> 3 -
	UNUSUAL MOVEMENT			I I C
	DOWNSTREAM AREA			1. P. 2
				~ T 3
	MISCELLANEOUS			
ADDITIONA	L COMMENTS:			alut 1976
		-		

Potential Recommendation Notes

Removal?

Water dept wants remared; concurred about human safety & impacts on drinking water wells if pund were to flood wetland \$/s - pottential ecological benefit

Breach/Spillway Adjustments?

Repurposing?

Fish/eel passage?

Notes:

PHOTOS

PHOTOGRAPHS INSTRUCTION PAGE:

All photographs shall be color photographs. Photographs shall be clear and include scale references where applicable. Photographs shall include, but not be limited to the following:

- 1. Overview of dam from upstream
- 2. Overview of dam from downstream
- 3. Overview of upstream face from right abutment
- 4. Overview of upstream face from left abutment
- 5. Overview of dam crest from right abutment
- 6. *Overview of dam crest from left abutment*
- 7. Overview of downstream face from right abutment
- 8. Overview of downstream face from left abutment
- 9. Overview of spillway from upstream
- 10. Overview of spillway from downstream (tailrace or channel area)
- 11. Overview of right training wall
- 12. Overview of left training wall
- 13. Overview of weir
- 14. Overview of stilling basin
- 15. Overview of downstream channel
- 16. Overview of gatehouse exterior
- 17. Overview of gatehouse interior
- 18. Overview of operators
- 19. Outlet inlets and discharge points
- 20. Overview of reservoir
- 21. Areas of specific deficiencies (e.g., cracks, erosion, displacement, seeps, deterioration, etc.)

Each photograph shall include a caption indicating the subject of the photograph as well as highlighting any specific deficiencies pictured. All photographs shall be presented with no more than two (2) photos per page. Photo location and orientation shall be indicated on the site plan included in the section entitled "Figures". Alternatively, for clarity, a separate figure can be provided in this appendix to show figure locations.

Home Brew Dan 8/19/19 Uxbridge Integrated Water Infrastructure Vulnerability Assessment and Climate Resiliency Plan VISUAL DAM ASSESSMENT SKETCH 6 "e Sipilliout. aboug rage a base of vel lostalle it Cone block i Held from S 193 the NS

			I	DAM SAFE	TY INSP	ECTION	
NAME OF DAM:	Whiti	n Ponc	d Dam	STATE ID #	ŧ:	MA00895	
AKA NAME:				WATERCO	URSE NAM	IE:	
				DAM LOCAT	ION INFOR	RMATION	
CITY/TOWN:	Uxbri	.dge		LAT. / LON	G.:		
STATE:	MA			HAZARD C	LASS:	Significant	
				<u>GENERAL D</u>	OAM INFORM	MATION	
TYPE OF DAM:	Eart	h and	stone	masonr	.У		
PURPOSE OF DAM:	Floo	od con	trol a	and rec	reatic	onal	
YEAR BUILT:							
				<u>INSPECT</u>	TION SUMM	<i>MARY</i>	
DATE OF INSPECTI	ION:	10-18	-19	NAME OF I	NSPECTOR	R: SAH	
TIME OF INSPECTIO	ON:	8:30		OTHER AT	TENDEES:	SH, David Topscott	
WEATHER CONDIT	TONS:						
				GENER	AL DAM DA	<u>ATA</u>	
PRIMARY SPILLWA	AY TYPE:	Woode	n Wein	r	AUXILIAR	RY SPILLWAY TYPE: 2 sharp crested	weir
NUMBER OF OUTL	ETS:	3			TYPE OF C	OUTLETS:	
HAS THE DAM BEE	EN BREAC	HED OR OV	ERTOPPE	D?	unknov	wn	
IS THERE A FISH L	IS THERE A FISH LADDER? (LIST TYPE IF PRESENT)			T)	No		
DOES THE CREST SUPPORT A PUBLIC ROAD?				No			
ROADS/DRIVEWAY IMMEDIATELY DOWNSTREAM OF DAM?			M OF DAM?	Yes			
ACCESS CONDITIO	NS TO TH	E SITE:	From	behind	Progr	cessive Club	
SECURITY DEVICE	S?	None	obser	ved			

DAM NAME Whitin Pond Dam			INSPECTION DATE 10-18-19
			EMBANKMENT (D/S SLOPE)
AREA INSPECTED	CONDITION	1	OBSERVATIONS
	TYPE (EARTH, CONCRETE, MASC	DNRY)	
	WET AREAS (NO FLOW)		
	SEEPAGE (EARTH) OR LEAKAGE	(CONCRETE)	
	SLIDE, SLOUGH, SCARP		
	EMBANKMENT-ABUTMENT CON	ТАСТ	
D/S SLOPE	SINKHOLE/ANIMAL BURROWS		\square \square \square \square \square
2,5 52012	EROSION		
	UNUSUAL MOVEMENT		
	VEGETATION (PRESENCE/CONDI	TION)	
	CONDITION OF JOINTS (CONCRE	TE)	
ADDITIONAL COMMENTS: Only the 1		Only the le	eft half (facing d/s) of the dam was observed due to
		lacking pro	operty permission

DAM NAME Whitin Pond Dam			INSPECTION DATE 10-18-19
			EMBANKMENT (U/S SLOPE)
AREA INSPECTE	CONDITIO	N	OBSERVATIONS
	TYPE (EARTH, CONCRETE, MAS	ONRY)	
	SLIDE, SLOUGH, SCARP		
	SLOPE PROTECTION TYPE AND	COND.	
	SINKHOLE/ANIMAL BURROWS		
	EMBANKMENT-ABUTMENT CON	NTACT	
U/S SLOPE	EROSION		ΝΤ / Τ
	UNUSUAL MOVEMENT		IN/A
	VEGETATION (PRESENCE/COND	ITION)	
	CONDITION OF JOINTS (CONCRE	ETE)	
ADDITION	AL COMMENTS:		eft half (facing d/s) of the dam was observed due to
		lacking pr	coperty permission

DAM NAME	Whitin Pond Dam	INSPECTION DATE 10-18-19
		EMBANKMENT (CREST)
AREA INSPECTED	CONDITION	OBSERVATIONS
	SURFACE TYPE	Earth
	SURFACE CRACKING	
	SINKHOLES, ANIMAL BURROWS	Some animal burows
	VERTICAL ALIGNMENT (DEPRESSIONS)	
CREST	HORIZONTAL ALIGNMENT	
	RUTS AND/OR PUDDLES	
	VEGETATION (PRESENCE/CONDITION)	Short grass, medium sized brush, small and medium trees
	ABUTMENT CONTACT	
	CONDITION OF JOINTS (CONCRETE)	
ADDITIONAI		left half (facing d/s) of the dam was observed due to
	lacking	property permission

DAM NAME		INSPECTION DATE
		INSTRUMENTATION
AREA INSPECTED	CONDITION	OBSERVATIONS
	1. PIEZOMETERS	
	2. OBSERVATION WELLS	
	3. STAFF GAGE AND RECORDER	
	4. WEIRS	
	5. INCLINOMETERS	
INSTR.	6. SURVEY MONUMENTS	
	7. DRAINS	IN/A
	8. FREQUENCY OF READINGS	
	9. LOCATION OF READINGS	
ADDITIONAL	L COMMENTS:	

DAM NAM	^E Whitin Pond Dam	INSPECTION DATE 10-18-19
		DOWNSTREAM WALLS
AREA INSPECTE	CONDITION	OBSERVATIONS
	1. WALL TYPE	Stone Masonry
	2. WALL ALIGNMENT	
	3. WALL CONDITION	Poor in areas, voids and collapsed portions
	4. HEIGHT: TOP OF WALL TO MUD	INE min: max:
	5. SEEPAGE OR LEAKAGE	None observed
	6. ABUTMENT CONTACT	
D/S WALLS	7. EROSION/SINKHOLES BEHIND W	
	8. ANIMAL BURROWS	Some animal burrows observed
	9. UNUSUAL MOVEMENT	
	10. WET AREAS AT TOE OF WALL	None observed
	11. VEGETATION	Heavy brush
	12. SCOUR/EROSION AT BASE OF V	None obsereved
ADDITION	AL COMMENTS:	Only left d/s masonry wall could be inspected closely. Right
		d/s was viewed from across the d/s channel.
	_	

DAM NAM	^E Whitin Pond Dam	INSPECTION DATE 10-18-19
		UPSTREAM WALLS
AREA INSPECTEI	CONDITION	OBSERVATIONS
	1. WALL TYPE 2. WALL ALIGNMENT	
	3. WALL CONDITION 4. HEIGHT: TOP OF WALL TO MUDLINE	min: max: avg:
U/S WALLS	5. ABUTMENT CONTACT 6. EROSION/SINKHOLES BEHIND WALL	
	7. ANIMAL BURROWS 8. UNUSUAL MOVEMENT	
	9. VEGETATION	
	10. SCOUR/EROSION AT BASE OF WALL	
ADDITION	AL COMMENTS: Not observ	able due to lacking property permission

DAM NAME	Whitin Pond Dam	INSPECTION DATE 10-18-19		
		DOWNSTREAM AREA		
AREA INSPECTED	CONDITION	OBSERVATIONS		
	ABUTMENT LEAKAGE	None observed		
	FOUNDATION SEEPAGE	None observed		
	SLIDE, SLOUGH, SCARP	None observed		
	WEIRS	None observed		
D/S AREA	DRAINAGE SYSTEM	None observed		
	INSTRUMENTATION	None observed		
	VEGETATION	Heavy vegetation brush and trees		
	ACCESSIBILITY	Left side of the dam is accessible from behind		
		Progressive Club		
	DOWNSTREAM HAZARD DESCRIPTION			
ADDITIONAL	L COMMENTS:			

DAM NAME	Whitin Pond Dam	INSPECTION DATE 10-18-19
		PRIMARY SPILLWAY
AREA INSPECTED	CONDITION	OBSERVATIONS
	SPILLWAY TYPE	Stone masonry with wodden crest
	WEIR TYPE	Broad Crested Weir
	SPILLWAY CONDITION	Not observed
	TRAINING WALLS	
	SPILLWAY CONTROLS AND CONDITION	No spillway controls
	UNUSUAL MOVEMENT	Void areas in stones
	APPROACH AREA	Vegetative debris in approach area
	DISCHARGE AREA	Stones, brush and downed trees in discharge area
	DEBRIS	In downstream area
	WATER LEVEL AT TIME OF INSPECTION	1" over spillway crest
ADDITIONAL	COMMENTS:	ary spillway was only observed from left abutment.

DAM NAME Whitin Pond Dam			INSPECTION DATE 10-18-19
			AUXILIARY SPILLWAY
AREA INSPECTED	CONDITI	ON	OBSERVATIONS
	SPILLWAY TYPE		Wooden weir boards in left sluiceway
	WEIR TYPE		Sharp Crested
	SPILLWAY CONDITION		Fair
	TRAINING WALLS		Stone masonry
	SPILLWAY CONTROLS AND CO	NDITION	6 foot tall wooden weir boards, water leaking around edge
SPILI WAY	UNUSUAL MOVEMENT		Collapsed portion of walls, voids in stone masonry
STILLWAT	APPROACH AREA		
	DISCHARGE AREA		Canal that passes under former mill
	DEBRIS		Vegetative debris in channel
	WATER LEVEL AT TIME OF INS	SPECTION	
ADDITIONA	ADDITIONAL COMMENTS: Only left s		sluice way was observable during assessment.
-			
	-		

DAM NAME	Whitin Pond Dam	INSPECTION DATE 10-18-19
		OUTLET WORKS
AREA INSPECTED	CONDITION	OBSERVATIONS
OUTLET WORKS	ТҮРЕ	
	INTAKE STRUCTURE	
	TRASHRACK	
	PRIMARY CLOSURE	
	SECONDARY CLOSURE	
	CONDUIT	
	OUTLET STRUCTURE/HEADWALL	
	EROSION ALONG TOE OF DAM	
	SEEPAGE/LEAKAGE	
	DEBRIS/BLOCKAGE	
	UNUSUAL MOVEMENT	
	DOWNSTREAM AREA	
	MISCELLANEOUS	
ADDITIONA	L COMMENTS:	

Potential Recommendation Notes

Removal?

Breach/Spillway Adjustments?

Repurposing?

Fish/eel passage?

Notes:

PHOTOS

PHOTOGRAPHS INSTRUCTION PAGE:

All photographs shall be color photographs. Photographs shall be clear and include scale references where applicable. Photographs shall include, but not be limited to the following:

- 1. Overview of dam from upstream
- 2. Overview of dam from downstream
- 3. Overview of upstream face from right abutment
- 4. Overview of upstream face from left abutment
- 5. Overview of dam crest from right abutment
- 6. Overview of dam crest from left abutment
- 7. Overview of downstream face from right abutment
- 8. Overview of downstream face from left abutment
- 9. Overview of spillway from upstream
- 10. Overview of spillway from downstream (tailrace or channel area)
- 11. Overview of right training wall
- 12. Overview of left training wall
- 13. Overview of weir
- 14. Overview of stilling basin
- 15. Overview of downstream channel
- 16. Overview of gatehouse exterior
- 17. Overview of gatehouse interior
- 18. Overview of operators
- **19.** Outlet inlets and discharge points
- 20. Overview of reservoir
- 21. Areas of specific deficiencies (e.g., cracks, erosion, displacement, seeps, deterioration, etc.)

Each photograph shall include a caption indicating the subject of the photograph as well as highlighting any specific deficiencies pictured. All photographs shall be presented with no more than two (2) photos per page. Photo location and orientation shall be indicated on the site plan included in the section entitled "Figures". Alternatively, for clarity, a separate figure can be provided in this appendix to show figure locations.

SKETCH

15

1

DAM SAFETY INSPECTION						
	ns Pond Dam STATE	ID#: <u>MA00897</u>				
AKA NAME:	WATER	COURSE NAME: Mumford River				
		CATION INFORMATION				
CITY/TOWN: Uxbadge		.ONG.:				
STATE:		D CLASS:				
42 42	<u>GENER</u> 2	AL DAM INFORMATION				
TYPE OF DAM: EOO H	n embaskment w,	Stone masonry walls				
PURPOSE OF DAM: Aest	retic, Cuttural/1	Istorie, Recreation (Park)				
YEAR BUILT:						
	INSP	ECTION SUMMARY				
DATE OF INSPECTION:	8/21/19 NAME (OF INSPECTOR: $\mathcal{P}\mathcal{W}$				
		ATTENDEES: SH, HJ				
WEATHER CONDITIONS:	Overcast, humin	d, ~				
ч ×						
GENERAL DAM DATA						
PRIMARY SPILLWAY TYPE:	Stone maisonry	AUXILIARY SPILLWAY TYPE: wood structure w/2 metal strice				
NUMBER OF OUTLETS:		AUXILIARY SPILLWAY TYPE: wood structure w/2 metal sluice gates TYPE OF OUTLETS: <u>wood structure w/metal</u> Sluice gates instore channels				
HAS THE DAM BEEN BREACHED OR OVERTOPPED? UNKnown Sluice gates in Store chan						
IS THERE A FISH LADDER? (LIST TYPE IF PRESENT)						
DOES THE CREST SUPPORT A PUBLIC ROAD?						
ROADS/DRIVEWAY IMMEDIATELY DOWNSTREAM OF DAM? Ves - MA 16 immed. D/S; businesses + house actac						
ACCESS CONDITIONS TO THE SITE: Access available that packet park nearby						
security devices? metal force + gate - open to public						

C

DAM NAME	Caprons Pond Dam	INSPECTION DATE 8 21 19			
EMBANKMENT (D/S SLOPE)					
AREA INSPECTED	CONDITION	OBSERVATIONS			
D/S SLOPE	TYPE (EARTH, CONCRETE, MASONRY)	earth In onbankment in/ stone masonry walls			
	WET AREAS (NO FLOW) SEEPAGE (EARTH) OR LEAKAGE (CONCRETE)	NO			
	SLIDE, SLOUGH, SCARP	NCO			
	EMBANKMENT-ABUTMENT CONTACT	good			
	SINKHOLE/ANIMAL BURROWS EROSION	N70 N/6			
	UNUSUAL MOVEMENT	NIO			
	VEGETATION (PRESENCE/CONDITION)	Small trees, Shoulds, herb.			
	CONDITION OF JOINTS (CONCRETE)				
additional comments: heavily veg - difficult to observe					
		· · · · · · · · · · · · · · · · · · ·			

DAM NAME	Caprons Pond Dam	INSPECTION DATE 82119
		INSTRUMENTATION
AREA INSPECTED	CONDITION	OBSERVATIONS
2 ×	1. PIEZOMETERS	
	2. OBSERVATION WELLS	
	3. STAFF GAGE AND RECORDER	$\sqrt{7}$
	4. WEIRS	VX/U
	5. INCLINOMETERS	
INSTR.	6. SURVEY MONUMENTS	
INSTR.	7. DRAINS	
	8. FREQUENCY OF READINGS	
	9. LOCATION OF READINGS	
ADDITIONA	L COMMENTS:	
×		
4		*

DAM NAM	E Caprons Pand Dam		2 1	IN	SPECTION DATE	8/21/19		
		DOV	VNSTREAM WAL	LS				
AREA INSPECTEI	CONDITION				OBSERVATIONS	5		
	1. WALL TYPE							
	2. WALL ALIGNMENT					<u> </u>		
	3. WALL CONDITION					5		
	4. HEIGHT: TOP OF WALL TO MUDLINE	min:		max:	· · · · · · · · · · · · · · · · · · ·			
	5. SEEPAGE OR LEAKAGE				-			
	6. ABUTMENT CONTACT						3	E
D/S WALLS	7. EROSION/SINKHOLES BEHIND WALL	0	f			Ē.		
	8. ANIMAL BURROWS		_					
	9. UNUSUAL MOVEMENT		÷			2		
	10. WET AREAS AT TOE OF WALL					0		
	11. VEGETATION				· ·			
	12. SCOUR/EROSION AT BASE OF WALL		A	4				
ADDITION	AL COMMENTS:							
			*****		u 	¥		
	achett a gradui						1	

DAM NAM	E Carpron's Pord Dam	INSPECTION DATE 82119
		UPSTREAM WALLS
AREA INSPECTE	CONDITION	OBSERVATIONS
	1. WALL TYPE	stone masonry w/ motar
	2. WALL ALIGNMENT	good
	3. WALL CONDITION	dead = two 1" cracks, one mortaved from top only
. 10	4. HEIGHT: TOP OF WALL TO MUDLINE	min: max: avg:
	5. ABUTMENT CONTACT	N/A
U/S WALLS	6. EROSION/SINKHOLES BEHIND WALL	
	7. ANIMAL BURROWS	NO
	8. UNUSUAL MOVEMENT	N/O
	9. VEGETATION	small trees, brush growing along wall
	10. SCOUR/EROSION AT BASE OF WALL	unable to observe
	й	
ADDITION	IAL COMMENTS:	
	sér té presid	

DAM NAME	Captons. Pord Dam	INSPECTION DATE 82119
		DOWNSTREAM AREA
AREA INSPECTED	CONDITION	OBSERVATIONS
	ABUTMENT LEAKAGE	right abitment - large crack where mortar has been lost
	FOUNDATION SEEPAGE	N/O
~	SLIDE, SLOUGH, SCARP	NCO
	WEIRS	N/O
D/S AREA	DRAINAGE SYSTEM	NIO
	INSTRUMENTATION	NTO
	VEGETATION	difficult-access from VS of MAIG bridge + walk u/5 throat
	ACCESSIBILITY	
8	DOWNSTREAM HAZARD DESCRIPTION	MAIG Bridge, homes + businesses (dan located in Downtown Uxb)
ADDITIONAL	COMMENTS:	
	Tree	growing from right abutment
a 12	·	

1

e.

		PRIMARY SPILLWAY
REA ISPECTED	CONDITION	OBSERVATIONS
ja.	SPILLWAY TYPE	stepped Stone masory
	WEIR TYPE	broad-crested
	SPILLWAY CONDITION	appears good-somewhat obscured by flow
	TRAINING WALLS	stone masonry - mortar + surface monterial loss has approal cracks + 1
	SPILLWAY CONTROLS AND CONDITION	weir board Slots present but no weir boards
	UNUSUAL MOVEMENT	N10-
	APPROACH AREA	some sediment deposition, emergent veq.
	DISCHARGE AREA	concrete apront to rocky stream boltom
	DEBRIS	Nore abserved
	WATER LEVEL AT TIME OF INSPECTION	~2-3" above Spillway crest
		' 0
DDITIONA	L COMMENTS:	
2		
	- E	

DAM NAME	Caprons Pond Dam	INSPECTION DATE 52119
		AUXILIARY SPILLWAY
AREA INSPECTED	CONDITION	OBSERVATIONS
-	SPILLWAY TYPE	wooden weir structure w/2 metal sluice godes
	WEIR TYPE	BC?concrete
	SPILLWAY CONDITION	good
	TRAINING WALLS	Store masonry - right wall bulging slightly U/S+D/S of wood? Sluice gastes set into wooden weir; monually op?
	SPILLWAY CONTROLS AND CONDITION	wood? Sluice gastes set into wooden weir ; monually op?
SPILLWAY	UNUSUAL MOVEMENT	NO
	APPROACH AREA	mill race w/ Stone masonry training walls
	DISCHARGE AREA	concrete apron > Coloble apron -> coloble-bottom millrace
+3	DEBRIS	N/O
	WATER LEVEL AT TIME OF INSPECTION	Here 21" over concrete BCW
ADDITIONA	L COMMENTS:	
	fiche is a <u>stair</u>	

5

DAM NAME	Caprons Pond Dam	INSPECTION DATE 8 21 19
		OUTLET WORKS
AREA INSPECTED	CONDITION	OBSERVATIONS
	ТҮРЕ	2 rectangular outlets
51	INTAKE STRUCTURE	unknown
	TRASHRACK	NIO
	PRIMARY CLOSURE	Un Knowni flow appears to be from top - Stop logs?
	SECONDARY CLOSURE	-leaking?,
	CONDUIT	rect channel through storn massorry
OUTLET WORKS	OUTLET STRUCTURE/HEADWALL	stone masonry wall
WURKS	EROSION ALONG TOE OF DAM	NO - passible benereth flow below right-most outlet a rig end of concrete apron
	SEEPAGE/LEAKAGE	end of concrete apron
	DEBRIS/BLOCKAGE	N/O
	UNUSUAL MOVEMENT	NPO
	DOWNSTREAM AREA	left outlet discharges anto apron; right discharges
		to right of apon-possible low flow channel?
	MISCELLANEOUS	wheel stat?
ADDITIONA	L COMMENTS: Access	limited to see from Rte 16 bridge
	·····	

2

Potential Recommendation Notes

Removal?

Breach/Spillway Adjustments?

Repurposing?

Fish/eel passage?

Notes:

Dan seems culturally aesthetically important to town

PHOTOS

PHOTOGRAPHS INSTRUCTION PAGE:

All photographs shall be color photographs. Photographs shall be clear and include scale references where applicable. Photographs shall include, but not be limited to the following:

- 1. Overview of dam from upstream
- 2. Overview of dam from downstream
- 3. Overview of upstream face from right abutment
- 4. Overview of upstream face from left abutment
- 5. Overview of dam crest from right abutment
- 6. Overview of dam crest from left abutment
- 7. Overview of downstream face from right abutment
- 8. Overview of downstream face from left abutment
- 9. Overview of spillway from upstream
- 10. Overview of spillway from downstream (tailrace or channel area)
- 11. *Overview of right training wall*
- 12. Overview of left training wall
- 13. Overview of weir
- 14. Overview of stilling basin
- 15. Overview of downstream channel
- 16. Overview of gatehouse exterior
- 17. Overview of gatehouse interior
- 18. Overview of operators
- **19.** *Outlet inlets and discharge points*
- 20. Overview of reservoir
- 21. Areas of specific deficiencies (e.g., cracks, erosion, displacement, seeps, deterioration, etc.)

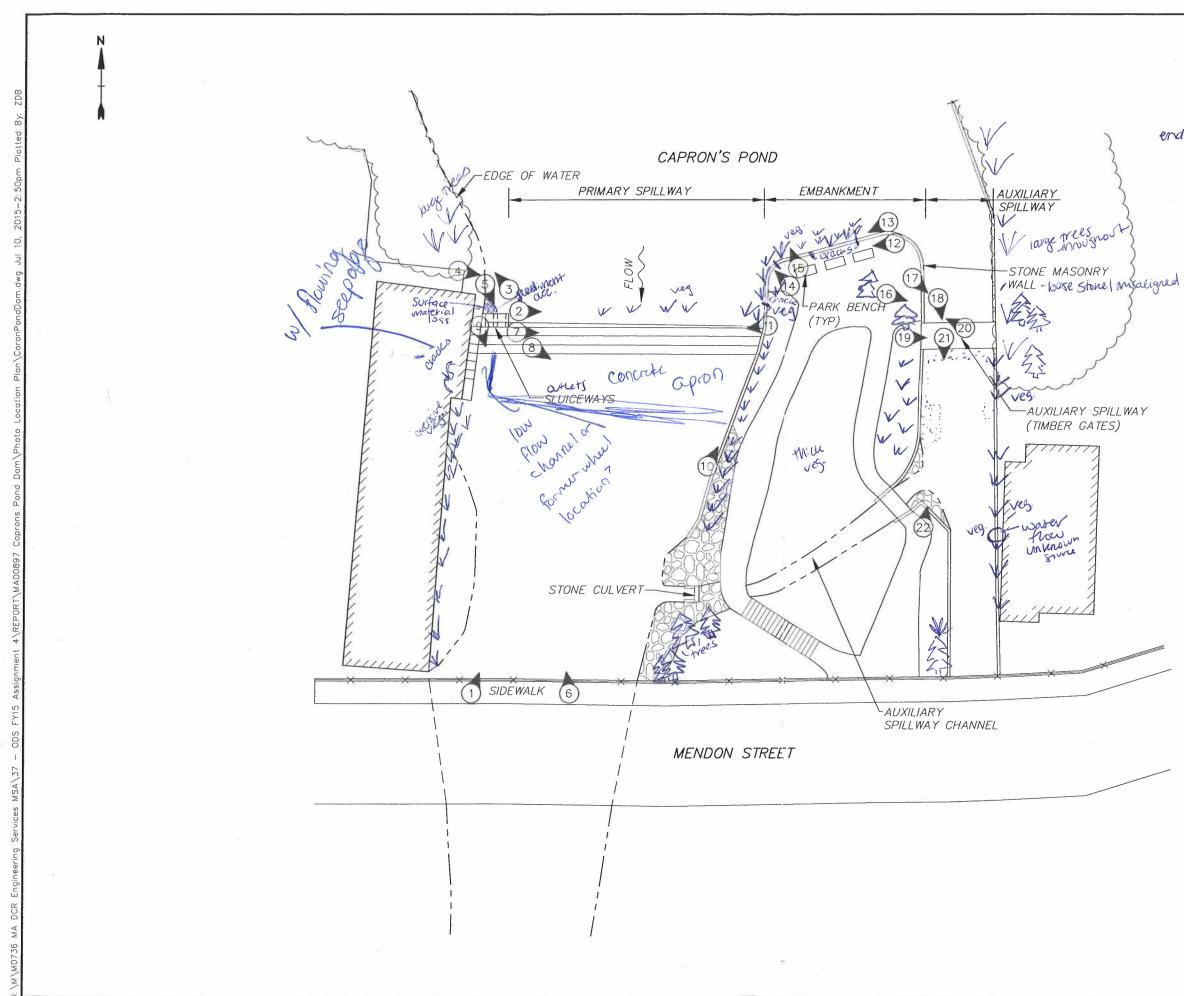
Each photograph shall include a caption indicating the subject of the photograph as well as highlighting any specific deficiencies pictured. All photographs shall be presented with no more than two (2) photos per page. Photo location and orientation shall be indicated on the site plan included in the section entitled "Figures". Alternatively, for clarity, a separate figure can be provided in this appendix to show figure locations.

SKETCH

4

DAM NAM	Caprons Pord Dam	INSPECTION DATE 8/21/19
	v a 30 ²	EMBANKMENT (U/S SLOPE)
AREA INSPECTEI	CONDITION	OBSERVATIONS
	TYPE (EARTH, CONCRETE, MASONRY)	earth emb. w/ stone masonry wall - see U/S walls
	SLIDE, SLOUGH, SCARP	
	SLOPE PROTECTION TYPE AND COND.	
	SINKHOLE/ANIMAL BURROWS	·
	EMBANKMENT-ABUTMENT CONTACT	
U/S SLOPE	EROSION	
	UNUSUAL MOVEMENT	
	VEGETATION (PRESENCE/CONDITION)	
	CONDITION OF JOINTS (CONCRETE)	
ADDITION	AL COMMENTS:	

DAM NAME	Caprons Pond Dam	INSPECTION DATE 8/21/19
		EMBANKMENT (CREST)
AREA INSPECTED	CONDITION	OBSERVATIONS
ir u	SURFACE TYPE SURFACE CRACKING	earth-landscaped as park N/O
CREST	SINKHOLES, ANIMAL BURROWS VERTICAL ALIGNMENT (DEPRESSIONS) HORIZONTAL ALIGNMENT	apod apod apod
	RUTS AND/OR PUDDLES VEGETATION (PRESENCE/CONDITION) ABUTMENT CONTACT	mowed grass g does not connect - see sketth
	CONDITION OF JOINTS (CONCRETE)	
ADDITIONAL	COMMENTS:	



8-21-19 Visival assessment Dam Visival assessment Untonidge MUP

end (:30

LEGEND 4) PHOTO LOCATION AND DIRECTION

PHOTO LOCATION PLAN

CAPRONS POND DAM, CANAL, AND GATES UXBRIDGE, MASSACHUSETTS MA DCR

Tighe&Bond www.tighebond.com

SCALE: NO SCALE

DATE: JULY 2015

1

DAM SAFETY INSPECTION	······································
NAME OF DAM: Rivulet pond ham STATE ID #: MA00898	
AKA NAME:WATERCOURSE NAME:	
DAM LOCATION INFORMATION	
CITY/TOWN: () bridge LAT. / LONG.:	
STATE:HAZARD CLASS:	
GENERAL DAM INFORMATION	
TYPE OF DAM: carth-gravity	
TYPE OF DAM: <u>carth-gravity</u> PURPOSE OF DAM: <u>Recreational</u>	
YEAR BUILT: 7	
INSPECTION SUMMARY	
date of inspection: $\frac{Q}{19}/19$ name of inspector: RW	
TIME OF INSPECTION: $13:60$ Other attendees: SH, HJ	
weather conditions: 87°, sumy, mostly clear, humid	3
<u>GENERAL DAM DATA</u>	3
PRIMARY SPILLWAY TYPE: Conc. weir AUXILIARY SPILLWAY TYPE: N/	A
NUMBER OF OUTLETS: <u>Slot thru Spillwoy</u> Type OF OUTLETS:	
HAS THE DAM BEEN BREACHED OR OVERTOPPED?	-
IS THERE A FISH LADDER? (LIST TYPE IF PRESENT)	2
DOES THE CREST SUPPORT A PUBLIC ROAD? No bridge across Sp	illwan
ROADS/DRIVEWAY IMMEDIATELY DOWNSTREAM OF DAM? No	0
ACCESS CONDITIONS TO THE SITE: wolk drive past public beach	
security devices? bridge + fercing to provent access	to spillway

Freightiner Rails Freightiner Sovice Manual 3 group

,- Ø	i de la companya de l	EMBANKM	ENT (D/S SLOPE)		
EA PECTED	CONDITION			OBSERVATIONS	
2	TYPE (EARTH, CONCRETE, MASONRY)	earth			
ð.	WET AREAS (NO FLOW)	N/0ve			
D/S SLOPE	SEEPAGE (EARTH) OR LEAKAGE (CONCRETE)	N/o-veg	0		3)
	SLIDE, SLOUGH, SCARP	N/O-veg	5		-2 X
	EMBANKMENT-ABUTMENT CONTACT	No-ve	1.80		- H
	SINKHOLE/ANIMAL BURROWS	N/o-veg	E.		-
	EROSION	Erosion a	rea along left.	The pared w/c	concrete; hord path/mi
	UNUSUAL MOVEMENŢ	Nlo	3		erosian aron
	VEGETATION (PRESENCE/CONDITION)	Heavy veg	trees, brush s	shoups	abit Concr
	CONDITION OF JOINTS (CONCRETE)	NIO	(17)		joins to car
	100 m	2	3 6 7	5 . 3	
	2		3. A 5.	1 °10	L A
	L COMMENTS:			L.C.	
DITIONA				1.00	i i i i i i i i i i i i i i i i i i i
DITIONA					

1.1

DAM NAM	Bivulet Pand Daw	1 INSPECTION DATE SIG 19	
3		EMBANKMENT (U/S SLOPE)	
AREA INSPECTE	I CONDITION	OBSERVATIONS	
	TYPE (EARTH, CONCRETE, MASONRY)	earth	
	SLIDE, SLOUGH, SCARP	some sloughing along 3' wide unnowed strip	
	SLOPE PROTECTION TYPE AND COND.	N/O	
	SINKHOLE/ANIMAL BURROWS	15- indes/beginnings-of gullying	
	EMBANKMENT-ABUTMENT CONTACT	Ion a reabut, low sost a left abut. leading to gulling	
U/S SLOPE	EROSION	gully a left abot - grows larger + armored u/ buldes as you mare	0/5
	UNUSUAL MOVEMENT	NIO	l
	VEGETATION (PRESENCE/CONDITION)	Small trees, grass clumps, pickerelweed; 3' strip unnoved	
	CONDITION OF JOINTS (CONCRETE)	NB	
ADDITION	VAL COMMENTS:		
8			
	KING A POINT		

DAM NAME	Rivulet Pond D	INSPECTION DATE 8/19/19
		EMBANKMENT (CREST)
AREA NSPECTED	CONDITION	OBSERVATIONS
	SURFACE TYPE	eath
	SURFACE CRACKING	N/D
	SINKHOLES, ANIMAL BURROWS	N/O
	VERTICAL ALIGNMENT (DEPRESSIONS)	not uniform i highest blan bridge + left abutment
CREST	HORIZONTAL ALIGNMENT	9000
	RUTS AND/OR PUDDLES	NA
	VEGETATION (PRESENCE/CONDITION)	nowed grass
	ABUTMENT CONTACT	excel-rt.
	CONDITION OF JOINTS (CONCRETE)	Nº (A
DDITIONAL	COMMENTS:	Service Brance Million Strate Dilling
	·	
		2
	RULEF K STER	NET STATE

.

DAM NAME	Rivulet Pond Dam	INSPECTION DATE
		INSTRUMENTATION
AREA INSPECTED	CONDITION	OBSERVATIONS
	1. PIEZOMETERS	
	2. OBSERVATION WELLS	
	3. STAFF GAGE AND RECORDER	
	4. WEIRS	
	5. INCLINOMETERS	
INSTR.	6. SURVEY MONUMENTS	
	7. DRAINS	
	8. FREQUENCY OF READINGS	
	9. LOCATION OF READINGS	
ADDITIONA	AL COMMENTS:	
		20 A
	kong say (<u>aga bir</u>	

DAM NAM	· RivuletPond Dam	INSPECTION DATE 8 19 19
		DOWNSTREAM WALLS
AREA INSPECTEI	CONDITION	OBSERVATIONS
	1. WALL TYPE	
	2. WALL ALIGNMENT	
а 1	3. WALL CONDITION	· · · · · · · · · · · · · · · · · · ·
	4. HEIGHT: TOP OF WALL TO MUDLINE	min: max:
	5. SEEPAGE OR LEAKAGE	
	6. ABUTMENT CONTACT	
D/S WALLS	7. EROSION/SINKHOLES BEHIND WALL	
	8. ANIMAL BURROWS	
	9. UNUSUAL MOVEMENT	
	10. WET AREAS AT TOE OF WALL	
	11. VEGETATION	
	12. SCOUR/EROSION AT BASE OF WALL	105
	-	
ADDITION.	AL COMMENTS:	
		Vi y
	Rivelet Bad Da	यो जीवनित्र

Ψ

1

DAM NAM	Rivulet Pond D	im		INSPECTION DATE	8/19/19	•
			UPSTREAM WALLS			
AREA INSPECTEI	CONDITION	2	NA	OBSERVATIONS	3	
	1. WALL TYPE	JAN'S	st			
	2. WALL ALIGNMENT					S
	3. WALL CONDITION	Me.	and I want			
	4. HEIGHT: TOP OF WALL TO MUDLINE	-Is v G	min:	lax:	avg:	
	5. ABUTMENT CONTACT	NAM	a sai i ing um	- Chanal -	ges e ka refig	12 1- 110
U/S WALLS	6. EROSION/SINKHOLES BEHIND WALL	1682	e encon granica da	the hope the light		
	7. ANIMAL BURROWS	M ø			······································	
	8. UNUSUAL MOVEMENT	10 - Sec.				
	9. VEGETATION	<u>Ne a</u>	a			
	10. SCOUR/EROSION AT BASE OF WALL				·	
×		altes.	Stear .	8		
<u> </u>		14	de - x		·····	5)
ADDITION	AL COMMENTS:		3			14
					-	
	Amerika Amerika				4 1 1 1 1 2	

DAM NAME	Rivulet Pond De	INSPECTION DATE 81919
		DOWNSTREAM AREA
AREA INSPECTED	CONDITION	OBSERVATIONS
	ABUTMENT LEAKAGE	NTO-veg
	FOUNDATION SEEPAGE	N/0- veg
	SLIDE, SLOUGH, SCARP	1/
	WEIRS	N/O
D/S AREA	DRAINAGE SYSTEM	N/O
DIS AREA	INSTRUMENTATION	NO
	VEGETATION	frees thush growing close cother side
	ACCESSIBILITY	frees bush growing close cother side eroded gully de near channel outlet, or wally around feree a right abotment
1		ferce à right abotment
	DOWNSTREAM HAZARD DESCRIPTION	Taff Pond Dan (
ADDITIONAI	L COMMENTS:	
		S area is short (~100 ft) rock changed lined as/ Ides either back that flows directly into Taft
	bor	des either back that flows directly into Taft
	- Fac	2d
8		
	1 Wheen & Strugg I N	1
	A THE STREET	

¥.

DAM NAME	Rivelet Pond T)am INSPECTION DATE 8/19/19	
		PRIMARY SPILLWAY	
AREA INSPECTED	CONDITION	OBSERVATIONS	
	SPILLWAY TYPE	concrete weir	
2	WEIR TYPE	broad crested	
	SPILLWAY CONDITION	for - concrete in good shape	
	TRAINING WALLS	good - concrete good - concrete	2
4	SPILLWAY CONTROLS AND CONDITIO		
	UNUSUAL MOVEMENT	NO	
	APPROACH AREA	debris ~ mud buildup channel narrower than dan debris a weir crest, caught & under bridge	
	DISCHARGE AREA	channel narrower than dan	
	DEBRIS	debris a weir crest, caught & under bridge	
	WATER LEVEL AT TIME OF INSPECTIO	DN \$3" above Spillway crest (difficult to measure, increased by	debris Luildug
	6		
ADDITIONAL	L COMMENTS:		
	e a.		
ал. С	SM G R V		

	Rivulet Pond	AUXILIARY SPILLWAY	
AREA INSPECTED	CONDITION	OBSERVATIONS	
	SPILLWAY TYPE		
	WEIR TYPE		
	SPILLWAY CONDITION		Constant of
	TRAINING WALLS	Same and a dame " and marked	
	SPILLWAY CONTROLS AND CONDITION	Charles and and the second	0
SPILLWAY	UNUSUAL MOVEMENT	See 2 March and and a second second second second	
	APPROACH AREA		
	DISCHARGE AREA		
	DEBRIS	ANG , COURSE	10 - C
	WATER LEVEL AT TIME OF INSPECTION		
×			
ADDITIONA	L COMMENTS:		
	· · · · · · · · · · · · · · · · · · ·		
	K MARTHAN RET	Stoll Stoll	

DAM NAME	Rivulet Pord, Dam	INSPECTION DATE 8 1919
		OUTLET WORKS
AREA INSPECTED	CONDITION	OBSERVATIONS
	ТҮРЕ	Narrow Slot three + under Spillway
	INTAKE STRUCTURE	N/O.
	PRIMARY CLOSURE	It could not observe - appears to be removed for inoperable
-	SECONDARY CLOSURE	NIO
	CONDUIT	sto rectangular concrete Slot three Spillnay
OUTLET WORKS	OUTLET STRUCTURE/HEADWALL	ste rectangular concrete slot thru Spilluay vot concrete face of Spilluary
WORKS	EROSION ALONG TOE OF DAM	NO
	SEEPAGE/LEAKAGE	NO
	DEBRIS/BLOCKAGE	Clogged w/ mud + Lebris and upstream side of spillway
	UNUSUAL MOVEMENT	NO
	DOWNSTREAM AREA	same as primary Spillway
	MISCELLANEOUS	
ADDITIONA	al comments: See front	page for brand/manual reference

Potential Recommendation Notes

Removal? Not a good cardidate

Breach/Spillway Adjustments?

Repurposing?

Barks to low?

May be room for fich ladeler, ratuchte fichney Pord appears healthy

Rec dan in fairly good yokeep Beach + pajenic area well maintained, dan crest noved, some rough repairs mede

PHOTOS

PHOTOGRAPHS INSTRUCTION PAGE:

All photographs shall be color photographs. Photographs shall be clear and include scale references where applicable. Photographs shall include, but not be limited to the following:

- 1. Overview of dam from upstream
- 2. Overview of dam from downstream
- 3. Overview of upstream face from right abutment
- 4. Overview of upstream face from left abutment
- 5. Overview of dam crest from right abutment
- 6. Overview of dam crest from left abutment
- 7. Overview of downstream face from right abutment
- 8. Overview of downstream face from left abutment
- 9. Overview of spillway from upstream
- 10. Overview of spillway from downstream (tailrace or channel area)
- 11. Overview of right training wall
- 12. Overview of left training wall
- 13. Overview of weir
- 14. Overview of stilling basin
- 15. Overview of downstream channel
- 16. Overview of gatehouse exterior
- 17. Overview of gatehouse interior
- 18. Overview of operators
- 19. Outlet inlets and discharge points
- 20. Overview of reservoir
- 21. Areas of specific deficiencies (e.g., cracks, erosion, displacement, seeps, deterioration, etc.)

Each photograph shall include a caption indicating the subject of the photograph as well as highlighting any specific deficiencies pictured. All photographs shall be presented with no more than two (2) photos per page. Photo location and orientation shall be indicated on the site plan included in the section entitled "Figures". Alternatively, for clarity, a separate figure can be provided in this appendix to show figure locations.

Rivelet Pord Lam SKETCH Carge Garge Gully Carge £ Setation (and 40 inversion of contracts Carling Carling Ballegert - NOON N. whet tree branches acros restano

8/19/19

DAM SAFETY INSPECTION	-
NAME OF DAM: Rice City Pord Dam STATE ID #:	
AKA NAME: WATERCOURSE NAME:	-
DAM LOCATION INFORMATION	1
CITY/TOWN: Uxbridge MA LAT./LONG.:	
STATE:HAZARD CLASS:	-
GENERAL DAM INFORMATION	×
TYPE OF DAM: earth inbarkment in stone masonry walls	
TYPE OF DAM: earth mbarkment w/ stone masonry walls PURPOSE OF DAM: recreation, direct water to mill race	-
YEAR BUILT:	5
INSPECTION SUMMARY	ļ
DATE OF INSPECTION: 72/19 NAME OF INSPECTOR:	-
TIME OF INSPECTION: (3: 45 OTHER ATTENDEES:	-
WEATHER CONDITIONS: over cast, humid	~
n an	
<u>GENERAL DAM DATA</u>]
PRIMARY SPILLWAY TYPE: CONCrete - ? AUXILIARY SPILLWAY TYPE: CONCrete ogee NUMBER OF OUTLETS: 2 TYPE OF OUTLETS: Wooden Stuice gates	
NUMBER OF OUTLETS: 2 TYPE OF OUTLETS: Wooden stuice gates	to box
HAS THE DAM BEEN BREACHED OR OVERTOPPED?	
IS THERE A FISH LADDER? (LIST TYPE IF PRESENT)	
does the crest support a public road?	Muary
ROADS/DRIVEWAY IMMEDIATELY DOWNSTREAM OF DAM? No - Walking trail	=
ACCESS CONDITIONS TO THE SITE: Walk from Tri Comm. Health, River Bend Park	
SECURITY DEVICES? <u>Sences above outlet structure</u>	

DAM NAME	Rice City Pond Dam	INSPECTION DATE 8/21/19
		EMBANKMENT (D/S SLOPE)
AREA INSPECTED	CONDITION	OBSERVATIONS
	TYPE (EARTH, CONCRETE, MASONRY)	earth w/stone masonry walls
	WET AREAS (NO FLOW)	()
E	SEEPAGE (EARTH) OR LEAKAGE (CONCRETE)	
	SLIDE, SLOUGH, SCARP	
	EMBANKMENT-ABUTMENT CONTACT	
D/S SLOPE	SINKHOLE/ANIMAL BURROWS	
	EROSION	
	UNUSUAL MOVEMENT	
	VEGETATION (PRESENCE/CONDITION)	
	CONDITION OF JOINTS (CONCRETE)	
	<u> </u>	
ADDITIONAL	LCOMMENTS: Unable t	o access safely
	12	

e

E Rice City Port	Dam INSPECTION DATE 8/21/19			
EMBANKMENT (U/S SLOPE)				
CONDITION	OBSERVATIONS			
TYPE (EARTH, CONCRETE, MASONRY)	unable to access safely earth w/store mason walls			
SLIDE, SLOUGH, SCARP	walls (
SLOPE PROTECTION TYPE AND COND.	· · · · · · · · · · · · · · · · · · ·			
SINKHOLE/ANIMAL BURROWS				
EMBANKMENT-ABUTMENT CONTACT				
EROSION				
UNUSUAL MOVEMENT				
VEGETATION (PRESENCE/CONDITION)				
CONDITION OF JOINTS (CONCRETE)				
t				
AL COMMENTS:				
°				
	CONDITION TYPE (EARTH, CONCRETE, MASONRY) SLIDE, SLOUGH, SCARP SLOPE PROTECTION TYPE AND COND. SINKHOLE/ANIMAL BURROWS EMBANKMENT-ABUTMENT CONTACT EROSION UNUSUAL MOVEMENT VEGETATION (PRESENCE/CONDITION)			

DAM NAME	Rice City Pord T	Dam INSPECTION DATE 8/2/19		
		EMBANKMENT (CREST)		
AREA INSPECTED	CONDITION	OBSERVATIONS		
	SURFACE TYPE			
	SURFACE CRACKING			
	SINKHOLES, ANIMAL BURROWS			
	VERTICAL ALIGNMENT (DEPRESSIONS)			
CREST	HORIZONTAL ALIGNMENT			
	RUTS AND/OR PUDDLES			
	VEGETATION (PRESENCE/CONDITION)			
4 ¹¹	ABUTMENT CONTACT			
	CONDITION OF JOINTS (CONCRETE)			
ADDITIONAL	COMMENTS:	~		
22	Highway - unable to access Safely			
x	е С	0		
	e			
	- 1. 1. Q 1. 5. <u>- 7</u> _			

DAM NAME	Rice City Pond D	Cim	INSPECTION DATE 8/21/19
)	INSTRUMENTATION	
AREA INSPECTED	CONDITION		OBSERVATIONS
	1. PIEZOMETERS		
	2. OBSERVATION WELLS		
	3. STAFF GAGE AND RECORDER		
	4. WEIRS		
-	5. INCLINOMETERS	NOC	3
INSTR.	6. SURVEY MONUMENTS		·
	7. DRAINS		
	8. FREQUENCY OF READINGS		
2. K	9. LOCATION OF READINGS		
			-
ADDITIONA	L COMMENTS:		
	·		
7			
		*	
		4- 	

DAM NAM	DAM NAME Rice City Pood Dan			
DOWNSTREAM WALLS				
AREA INSPECTEI	CONDITION	OBSERVATIONS		
	1. WALL TYPE	store masonry		
	2. WALL ALIGNMENT	UNK		
	3. WALL CONDITION	uok		
	4. HEIGHT: TOP OF WALL TO MUDLINE	min: max:		
	5. SEEPAGE OR LEAKAGE	UNK		
	6. ABUTMENT CONTACT	UNKOOW		
D/S WALLS	7. EROSION/SINKHOLES BEHIND WALL	UNKNOWN		
ан сан сан сан сан сан сан сан сан сан с	8. ANIMAL BURROWS	unk		
	9. UNUSUAL MOVEMENT	unk		
	10. WET AREAS AT TOE OF WALL	unk		
	11. VEGETATION	herb, vine, tree		
	12. SCOUR/EROSION AT BASE OF WALL	UNK		
ADDITIONAL COMMENTS: Observed from à distance (across aux Spillway				
	- Was I AN I BAS DOWN			

r -

DAM NAM	E Rice City Pond I	INSPECTION DATE SIZILIG				
	UPSTREAM WALLS					
AREA INSPECTE	CONDITION	OBSERVATIONS				
	1. WALL TYPE					
	2. WALL ALIGNMENT	12				
	3. WALL CONDITION					
	4. HEIGHT: TOP OF WALL TO MUDLINE	min: max: avg:				
	5. ABUTMENT CONTACT					
U/S WALLS	6. EROSION/SINKHOLES BEHIND WALL					
	7. ANIMAL BURROWS					
	8. UNUSUAL MOVEMENT					
	9. VEGETATION					
	10. SCOUR/EROSION AT BASE OF WALL					
ADDITION	AL COMMENTS:					
~	Unable	to observe				
	1 1 <u>1 1 1 1 1 1 1 1 1 1 1 1 1 1 1 1 1 </u>					
L		· · · · · · · · · · · · · · · · · · ·				

DAM NAME	Rice City Por	INSPECTION DATE 8/21/19			
DOWNSTREAM AREA - Canal & river					
AREA INSPECTED	CONDITION	OBSERVATIONS			
	ABUTMENT LEAKAGE	Unk			
	FOUNDATION SEEPAGE	Unk			
	SLIDE, SLOUGH, SCARP	Unk			
	WEIRS	Unk			
D/S AREA	DRAINAGE SYSTEM	Lok upable to observe			
	INSTRUMENTATION	NO			
	VEGETATION	took envoient in water along banks			
	ACCESSIBILITY	not safe			
		Statepark - public walking trail			
	DOWNSTREAM HAZARD DESCRIPTIO	N			
ADDITIONAL COMMENTS:					
	LICE COLD I	5.75° 7°5023			

DAM NAME	Rice City Poo	Dame INSPECTION DATE 8/21/19			
) PRIMARY SPILLWAY					
AREA INSPECTED	CONDITION	OBSERVATIONS			
	SPILLWAY TYPE				
	WEIR TYPE				
	SPILLWAY CONDITION				
	TRAINING WALLS				
	SPILLWAY CONTROLS AND CONDITION	`			
	UNUSUAL MOVEMENT				
	APPROACH AREA				
	DISCHARGE AREA				
	DEBRIS				
	WATER LEVEL AT TIME OF INSPECTION				
	р — Р	· · · · · · · · · · · · · · · · · · ·			
	5				
ADDITIONAL COMMENTS:					
		Unable to observe			
	· · · · · · · · · · · · · · · · · · ·				

DAM NAME	Rice City Pond Daw	INSPECTION DATE 8/2/19	
		AUXILIARY SPILLWAY	
AREA INSPECTED	CONDITION	OBSERVATIONS	
	SPILLWAY TYPE	Concrete	
	WEIR TYPE	ogee	
	SPILLWAY CONDITION	good	
	TRAINING WALLS	store masonry - Some misalignment a left end of da	ari
	SPILLWAY CONTROLS AND CONDITION	Stuice gates - recently replaced but outfall into canall the	act
SPILLWAY	UNUSUAL MOVEMENT	NO	
	APPROACH AREA	clear, in able to observe below water surface for	timet
	DISCHARGE AREA	concrete or stone apron	eler
	DEBRIS	NO	age and
i i	WATER LEVEL AT TIME OF INSPECTION	~ 1 A below crest (not directly no aswed)	
		0	
ADDITIONA	L COMMENTS:		
		*	
		s	

		OUTLET WORKS
AREA NSPECTED	CONDITION	OBSERVATIONS
	ТҮРЕ	sluice gates = wood
	INTAKE STRUCTURE	square conduits
	TRASHRACK	yes - debris caught including large branch
	PRIMARY CLOSURE	shice gates - wood - 2 - recently replaced
	SECONDARY CLOSURE	NO
	CONDUIT	rectargular stone conduits
OUTLET	OUTLET STRUCTURE/HEADWALL	store masonry
WORKS	EROSION ALONG TOE OF DAM	Unk
	SEEPAGE/LEAKAGE	NO
	DEBRIS/BLOCKAGE	NZO
	UNUSUAL MOVEMENT	NO
	DOWNSTREAM AREA	caral
	MISCELLANEOUS	
DDITIONA	L COMMENTS:	

Potential Recommendation Notes

Removal?

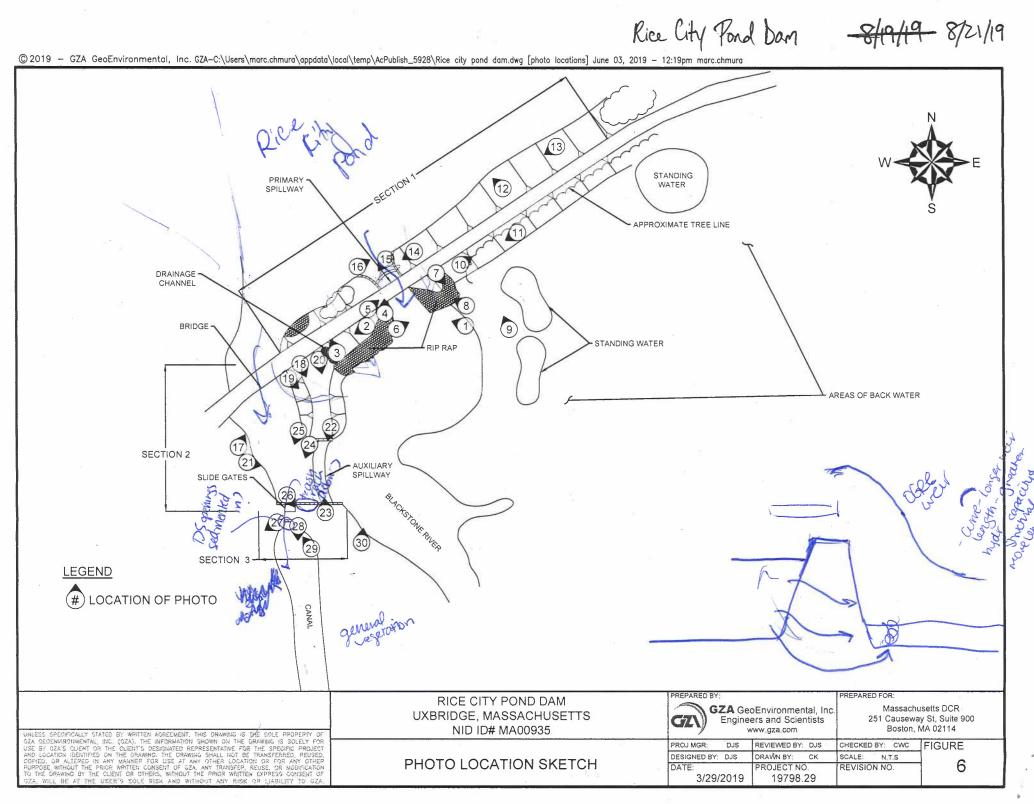
would likely be opposed water rights? ownership issue?

Breach/Spillway Adjustments?

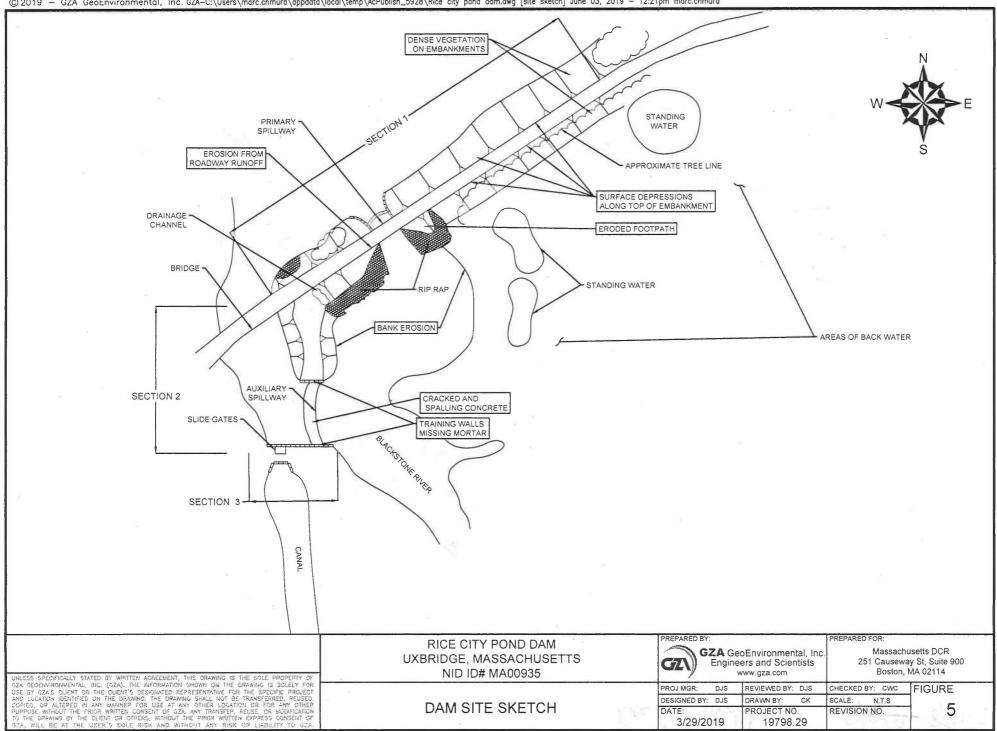
Repurposing?

Fish/eel passage?

Notes:



less in .



© 2019 - GZA GeoEnvironmental, Inc. GZA-C:\Users\marc.chmura\appdata\local\temp\AcPublish_5928\Rice city pond dam.dwg [site sketch] June 03, 2019 - 12:21pm marc.chmura

	AFETY INSPECTION	
NAME OF DAM: Blackston Canal West Embark	ID#:MA00937	
AKA NAME: WATER	RCOURSE NAME:	
<u>DAM LO</u>	CATION INFORMATION	
CITY/TOWN: UxbridgeLAT./I	LONG.:	
0.4.0	RD CLASS:	5 - 10 - 10 5 - 10 - 10 6 - 10 - 10 7
GENER	AL DAM INFORMATION	9
TYPE OF DAM: Historie/Cultural/		· · · · · · · · · · · · · · · · · · ·
URPOSE OF DAM:		
/EAR BUILT:		
		~
	PECTION SUMMARY	
DATE OF INSPECTION: $\frac{\delta 21}{19}$ NAME	of inspector: $\mathcal{R}\mathcal{W}$	2
IME OF INSPECTION:OTHER	ATTENDEES: <u>HJ, SH</u>	<u> </u>
VEATHER CONDITIONS:		
		Č.
	<u>NERAL DAM DATA</u>	1
RIMARY SPILLWAY TYPE: Unable to observ	AUXILIARY SPILLWAY TYPE:	
UMBER OF OUTLETS:	TYPE OF OUTLETS:	
IAS THE DAM BEEN BREACHED OR OVERTOPPED?	Unknown	άČ,
S THERE A FISH LADDER? (LIST TYPE IF PRESENT)	No	
OOES THE CREST SUPPORT A PUBLIC ROAD?	No	
	1? No - mill, Mill parking	

1

DAM NAME	DAM NAME BLACKSTONE CANAL West Emboritment INSPECTION DATE 8/21/19			
	EMBANKMENT (D/S SLOPE)			
AREA INSPECTED	CONDITION	OBSERVATIONS		
	TYPE (EARTH, CONCRETE, MASONRY)	earth		
	WET AREAS (NO FLOW)	N/0 - dud not walk slope		
	SEEPAGE (EARTH) OR LEAKAGE (CONCRETE)			
	SLIDE, SLOUGH, SCARP	Nlo		
	EMBANKMENT-ABUTMENT CONTACT	Good		
D/S SLOPE	SINKHOLE/ANIMAL BURROWS	NO		
	EROSION	NTG		
	UNUSUAL MOVEMENT	NIO		
	VEGETATION (PRESENCE/CONDITION)	morel grass		
	CONDITION OF JOINTS (CONCRETE)	о м		
ADDITIONAI	ADDITIONAL COMMENTS:			
	ە 			

ε

DAM NAM	Blackstone Canal West	Embankment INSPECTION DATE 8/21/19		
	EMBANKMENT (U/S SLOPE)			
AREA INSPECTEI	CONDITION	OBSERVATIONS		
	TYPE (EARTH, CONCRETE, MASONRY)	earth, vetained by masonry 2 base		
	SLIDE, SLOUGH, SCARP	N/0		
	SLOPE PROTECTION TYPE AND COND.	Stone compr/wall 2 base deteriorating		
2	SINKHOLE/ANIMAL BURROWS	NO		
11/6	EMBANKMENT-ABUTMENT CONTACT	900d		
U/S SLOPE	EROSION	some crossion of asphalt path		
	UNUSUAL MOVEMENT	NIO		
	VEGETATION (PRESENCE/CONDITION)	Marcal grass; herbaceous veg		
	CONDITION OF JOINTS (CONCRETE)			
ADDITION	AL COMMENTS:			
		8		
]				
1	· · · ·			
	BUCKERE COUSY M	RET WOODANY RISHIN		

DAM NAME BLACKStore Canal west Embankment INSPECTION DATE 8/21/19				
	EMBANKMENT (CREST)			
AREA INSPECTED	CONDITION	OBSERVATIONS		
	SURFACE TYPE	asphalt + Stone paths		
× _	SURFACE CRACKING	N/O		
	SINKHOLES, ANIMAL BURROWS	NO		
	VERTICAL ALIGNMENT (DEPRESSIONS)	NO		
CREST	HORIZONTAL ALIGNMENT	good		
	RUTS AND/OR PUDDLES	NO		
	VEGETATION (PRESENCE/CONDITION)	Mowed grass Somewhat Sparse		
	ABUTMENT CONTACT	quod		
	CONDITION OF JOINTS (CONCRETE)	0		
ADDITIONAL	COMMENTS:	t of asphalt path erading a end of rails		
		V		
*:				
-	a			
×	s state and the second se			

2

8

DAM NAME	Blackstone Canal West	- Embankment INSPECTION DATE 8/21/19
	x e	INSTRUMENTATION
AREA INSPECTED	CONDITION	OBSERVATIONS
	1. PIEZOMETERS	
	2. OBSERVATION WELLS	1
	3. STAFF GAGE AND RECORDER	
	4. WEIRS	NU
	5. INCLINOMETERS	N
INSTR.	6. SURVEY MONUMENTS	
	7. DRAINS	
	8. FREQUENCY OF READINGS	
د ۱	9. LOCATION OF READINGS	
ADDITIONA	L COMMENTS:	
	·	
		·
5	THURKER CONTRACT	

DAM NAM	DAM NAME BLACKSTOPE Canal West Embankment INSPECTION DATE 8/21/19			
	DOWNSTREAM WALLS			
AREA INSPECTE	CONDITION	OBSERVATIONS		
	1. WALL TYPE			
	2. WALL ALIGNMENT			
	3. WALL CONDITION			
	4. HEIGHT: TOP OF WALL TO MUDLINE	min: max:		
	5. SEEPAGE OR LEAKAGE			
	6. ABUTMENT CONTACT	NU		
D/S WALLS	7. EROSION/SINKHOLES BEHIND WALL			
	8. ANIMAL BURROWS			
	9. UNUSUAL MOVEMENT			
	10. WET AREAS AT TOE OF WALL			
	11. VEGETATION			
	12. SCOUR/EROSION AT BASE OF WALL			
ADDITION	ADDITIONAL COMMENTS:			
	RAD COMPLEX CONCENSION			

æ

2

DAM NAM	Blackstone Canal W	Jest Embankment INSPECTION DATE 8/21/19		
	UPSTREAM WALLS			
AREA INSPECTE	CONDITION	OBSERVATIONS		
	1. WALL TYPE			
	2. WALL ALIGNMENT			
81	3. WALL CONDITION			
	4. HEIGHT: TOP OF WALL TO MUDLINE	min: max:avg:		
	5. ABUTMENT CONTACT	A ~		
U/S WALLS	6. EROSION/SINKHOLES BEHIND WALL			
	7. ANIMAL BURROWS			
	8. UNUSUAL MOVEMENT	/		
	9. VEGETATION			
	10. SCOUR/EROSION AT BASE OF WALL			
ADDITIO	JAL COMMENTS:			
3				
		the second se		

DAM NAME	Blackstone Canal 1	Nest Emboritment Inspection Date -8/21/19		
	DOWNSTREAM AREA			
AREA INSPECTED	CONDITION	OBSERVATIONS		
	ABUTMENT LEAKAGE	N/0		
	FOUNDATION SEEPAGE	NO		
	SLIDE, SLOUGH, SCARP	NO		
	WEIRS	2 weirs/structures in millrace D/S of building		
D/S AREA	DRAINAGE SYSTEM	NIO		
	INSTRUMENTATION	N70		
	VEGETATION	herbaceous vegetation growing in Mill race		
	ACCESSIBILITY	No access to caral except thre mill floor; only minimal		
		security devices around millrace		
	DOWNSTREAM HAZARD DESCRIPTION	/		
ADDITIONAL		lunder building leads to millrace_		
Millrace		<u>e</u>		
	STREETS IN CURRENCE MONTHING & MILL			

a

ń,

DAM NAME	DAM NAME Black Jone Canalizest Embankment 8/21/19		
	PRIMARY SPILLWAY UN able to observe		
AREA INSPECTED	CONDITION	OBSERVATIONS	
	SPILLWAY TYPE		
	WEIR TYPE		
	SPILLWAY CONDITION	o ⁶	
	TRAINING WALLS	stone masonry - good alignment, minor voids	
	SPILLWAY CONTROLS AND CONDITION	sluice gate	
	UNUSUAL MOVEMENT	~	
	APPROACH AREA	· · · · · · · · · · · · · · · · · · ·	
	DISCHARGE AREA	under building	
	DEBRIS	logs & sticks between training walls	
	WATER LEVEL AT TIME OF INSPECTION		
ADDITIONAL COMMENTS: tortles 2 fish living in approach area, tortles use del		s 2 fish living in approach area, turtles use debris for	
	<u></u>	na	
	the const west Empower of Mild		

DAM NAME	Blackstone Canal	West Embankment INSPECTION DATE 8/21/9.
		AUXILIARY SPILLWAY
AREA INSPECTED	CONDITION	OBSERVATIONS
	SPILLWAY TYPE	
	WEIR TYPE	
	SPILLWAY CONDITION	
	TRAINING WALLS	
	SPILLWAY CONTROLS AND CONDITION	M
SPILLWAY	UNUSUAL MOVEMENT	
	APPROACH AREA	
9 1. a	DISCHARGE AREA	
	DEBRIS	
	WATER LEVEL AT TIME OF INSPECTION	
ADDITIONA	L COMMENTS:	
	Blackstock C P.X.9	theatemportant 2/51/12

Blackstone Canal west	Embankment INSPECTION DATE 8/21/19		
OUTLET WORKS			
CONDITION	OBSERVATIONS		
ТҮРЕ			
INTAKE STRUCTURE			
TRASHRACK			
PRIMARY CLOSURE	7		
SECONDARY CLOSURE	$ \sqrt{// () } $		
CONDUIT			
OUTLET STRUCTURE/HEADWALL	/		
EROSION ALONG TOE OF DAM			
SEEPAGE/LEAKAGE	H		
DEBRIS/BLOCKAGE	8 z * *		
UNUSUAL MOVEMENT			
DOWNSTREAM AREA			
MISCELLANEOUS			
L COMMENTS:			
	TYPE INTAKE STRUCTURE INTAKE STRUCTURE TRASHRACK PRIMARY CLOSURE SECONDARY CLOSURE CONDUIT OUTLET STRUCTURE/HEADWALL EROSION ALONG TOE OF DAM SEEPAGE/LEAKAGE DEBRIS/BLOCKAGE UNUSUAL MOVEMENT DOWNSTREAM AREA MISCELLANEOUS		

Potential Recommendation Notes

Removal? - NO

Owner wants to maintain as attraction

Would have to be coordinated w/ remaral/aterations a East Back Gate

+ Rice City Pond Dan Breach/Spillway Adjustments?

Repurposing?

Fish/eel passage?

The the & fish observed in carals

Notes:

Owner concern about inadequate water 10 rana -controlled a Rice City Pond Dan - repairs -> omitted bargeboard hardware - weir too low - too little water to caral if doesn't rain for 3 days, can dat nearly dutes up Has to put sluicegaste down; had interded to use as an attraction Check u/ Riverbank/River Farm DCR welcome center Park Super - Jodi Madden 508-769-1021

Bridge Strip

PHOTOS

PHOTOGRAPHS INSTRUCTION PAGE:

All photographs shall be color photographs. Photographs shall be clear and include scale references where applicable. Photographs shall include, but not be limited to the following:

- 1. Overview of dam from upstream
- 2. Overview of dam from downstream
- 3. Overview of upstream face from right abutment
- 4. Overview of upstream face from left abutment
- 5. Overview of dam crest from right abutment
- 6. Overview of dam crest from left abutment
- 7. Overview of downstream face from right abutment
- 8. Overview of downstream face from left abutment
- 9. Overview of spillway from upstream
- 10. Overview of spillway from downstream (tailrace or channel area)
- 11. Overview of right training wall
- 12. Overview of left training wall
- 13. Overview of weir
- 14. Overview of stilling basin
- 15. *Overview of downstream channel*
- 16. Overview of gatehouse exterior
- 17. Overview of gatehouse interior
- 18. Overview of operators
- 19. Outlet inlets and discharge points
- 20. Overview of reservoir
- 21. Areas of specific deficiencies (e.g., cracks, erosion, displacement, seeps, deterioration, etc.)

Each photograph shall include a caption indicating the subject of the photograph as well as highlighting any specific deficiencies pictured. All photographs shall be presented with no more than two (2) photos per page. Photo location and orientation shall be indicated on the site plan included in the section entitled "Figures". Alternatively, for clarity, a separate figure can be provided in this appendix to show figure locations.

Blackstone Caral West 8/21/19 Uxbridge Integrated Water Infrastructure Vulnerability Assessment and Climate Resiliency Plan VISUAL DAM ASSESSMENT sen ell's gravel other on enterkny 50 - vocus SKETCH too foot -nod mgg 00 asphalt 0 Tebri s Jeni Stone stone BRIDGE Stuice gave gate 1 Building Building -pressigrarss Ň wall in barement asphalt drive asphalt drive concrete stonel Switch on wards concre gras Stone 2 old 1

Rt 16

4

		DAM SAFET	Y INSPECTION		14
NAME OF DAM:	Old Ice Pond Da	∧ STATE ID #:			
AKA NAME:	8	WATERCOU	RSE NAME: Inman Po	nd	0
		DAM LOCATIC	<u>ON INFORMATION</u>		
CITY/TOWN:)xbridge	LAT. / LONG.			- 13
STATE:	~	HAZARD CLA	ASS:		
		GENERAL DA.	M INFORMATION		
TYPE OF DAM:					
PURPOSE OF DAM	Recreation a)		2	5	
YEAR BUILT:					ð
DATE OF INSPECTIC TIME OF INSPECTIO WEATHER CONDITIC	N:	NAME OF INS	on summary spector: Racharl indees: <u>SH, HJ</u> Lar, Humid	'Weiter	
		_	<u>, DAM DATA</u>		
PRIMARY SPILLWAY	(TYPE:	A	UXILIARY SPILLWAY TYPE	3:	
NUMBER OF OUTLE	TS:	_	YPE OF OUTLETS:		
HAS THE DAM BEEN	BREACHED OR OVERTOPP	ED?	s, when beavers a	tanined up + sp.	ring in 1990s
IS THERE A FISH LAI	DDER? (LIST TYPE IF PRESE	T) (TN	Jo		i ije
DOES THE CREST SU	JPPORT A PUBLIC ROAD?	•) 0		
ROADS/DRIVEWAY I	IMMEDIATELY DOWNSTREA	AM OF DAM?	Inknown		÷re:
ACCESS CONDITION	IS TO THE SITE: Dirt	rood beh	ind private how	le	
SECURITY DEVICES	?	4		8	11=

DAM NAME	Old Ice Por	+ Dam	INSPECTION DATE 8/19/19	
		16 N	EMBANKMENT (D/S SLOPE)	
AREA INSPECTED	CONDITION	ke. ek	upable to observe due to free core	
	TYPE (EARTH, CONCRETE, MASO)	NRY)		
	WET AREAS (NO FLOW)			- ×
	SEEPAGE (EARTH) OR LEAKAGE (CONCRETE)	1 6	1
4	SLIDE, SLOUGH, SCARP	2		t i
	EMBANKMENT-ABUTMENT CONT	ACT		
D/S SLOPE	SINKHOLE/ANIMAL BURROWS			
	EROSION	1 2 2 2	k k k k k k k k k k k k k k k k k k k	
	UNUSUAL MOVEMENT			
	VEGETATION (PRESENCE/CONDIT	TON)	Neary shrubs/vines/trees	*
	CONDITION OF JOINTS (CONCRET	E)		2
		0	1 5 <u>1</u>	
ADDITIONA	L COMMENTS:			1.
		4 G		

C ;

2.1

DAM NAM	· Old Ice Pond Dam	INSPECTION DATE 8/19/19
		EMBANKMENT (U/S SLOPE)
AREA INSPECTE	CONDITION	OBSERVATIONS
	TYPE (EARTH, CONCRETE, MASONRY) SLIDE, SLOUGH, SCARP	
	SLOPE PROTECTION TYPE AND COND.	
U/S SLOPE	EMBANKMENT-ABUTMENT CONTACT	
	UNUSUAL MOVEMENT	
	VEGETATION (PRESENCE/CONDITION) CONDITION OF JOINTS (CONCRETE)	grass, some erosion
ADDITION	JAL COMMENTS:	
•		
	qui si s <u>pet pe</u>	

DAM NAME	Old Ice Pond I	Dam INSPECTION DATE 8/19/19.
		EMBANKMENT (CREST)
AREA INSPECTED	CONDITION	OBSERVATIONS
	SURFACE TYPE	
	SURFACE CRACKING	
	SINKHOLES, ANIMAL BURROWS	
	VERTICAL ALIGNMENT (DEPRESSIONS)	
CREST	HORIZONTAL ALIGNMENT	hearst pour april .
	RUTS AND/OR PUDDLES	
	VEGETATION (PRESENCE/CONDITION)	heavy trees + vines
	ABUTMENT CONTACT	
	CONDITION OF JOINTS (CONCRETE)	· · · · · · · · · · · · · · · · · · ·
	*	
ADDITIONAL	COMMENTS:	
	LIV KO HIPPID	n

1.12

€ 1

DAM NAME	Old ICE Pond Dam	INSPECTION DATE 81919
		INSTRUMENTATION $N/0$
AREA INSPECTED	CONDITION	OBSERVATIONS
	1. PIEZOMETERS	
	2. OBSERVATION WELLS	
	3. STAFF GAGE AND RECORDER	
	4. WEIRS	
2	5. INCLINOMETERS	
INSTR.	6. SURVEY MONUMENTS	
	7. DRAINS	
	8. FREQUENCY OF READINGS	
	9. LOCATION OF READINGS	2
		•
	30	
		· · · · · · · · · · · · · · · · · · ·
ADDITIONA	L COMMENTS:	
	19 REAR AND	

DAM NAM	E Old Ke Pond Dan	INSPECTION DATE 8/19/19
		DOWNSTREAM WALLS
AREA INSPECTEI	CONDITION	OBSERVATIONS
	1. WALL TYPE	
	2. WALL ALIGNMENT	
	3. WALL CONDITION	
	4. HEIGHT: TOP OF WALL TO MUDLINE	min: max:
	5. SEEPAGE OR LEAKAGE	
	6. ABUTMENT CONTACT	
D/S WALLS	7. EROSION/SINKHOLES BEHIND WALL	
	8. ANIMAL BURROWS	
	9. UNUSUAL MOVEMENT	
	10. WET AREAS AT TOE OF WALL	
	11. VEGETATION	
	12. SCOUR/EROSION AT BASE OF WALL	
-	*	
ADDITION	AL COMMENTS:	
		19/6
		et stulie

4

à.

DAM NAM	E Old ice Pond Da	INSPECTION DATE 8/19/19
		UPSTREAM WALLS
AREA INSPECTEI	CONDITION	OBSERVATIONS
85 ₁₂	1. WALL TYPE	
2	2. WALL ALIGNMENT	
	3. WALL CONDITION	
	4. HEIGHT: TOP OF WALL TO MUDLINE 5. ABUTMENT CONTACT	min: max: avg:
11/5	6. EROSION/SINKHOLES BEHIND WALL	
	7. ANIMAL BURROWS	·
	8. UNUSUAL MOVEMENT	
	9. VEGETATION	
2	10. SCOUR/EROSION AT BASE OF WALL	
ADDITION	IAL COMMENTS:	
3	·	
	Marker and Taril	

DAM NAME	Old Ice Fond	Dam		INSPECTION DATE 8/19/19	
			DOWNSTREAM AREA	Nhable to observe; c	neck aertal photo
AREA INSPECTED	CONDITION	-		OBSERVATIONS	
	ABUTMENT LEAKAGE				
	FOUNDATION SEEPAGE			5	
	SLIDE, SLOUGH, SCARP				8 8
	WEIRS				14
D/S AREA	DRAINAGE SYSTEM	-	2	h	· · · · ·
2/0111011	INSTRUMENTATION				8 8
	VEGETATION	* 		2	er 4
	ACCESSIBILITY	0	3	а 4 ⁵	4
			,	5	17
	DOWNSTREAM HAZARD DESCRIP	TION	<u>(</u>	2	
ADDITIONAI	L COMMENTS:			5. <u>2</u>	
	· .				· _
	α				
	-				
	2 60 LL 10 C 1		n de la	-717	

DAM NAME	Old 100 Pard Day	INSPECTION DATE XIG/19			
	PRIMARY SPILLWAY				
AREA INSPECTED	CONDITION	OBSERVATIONS			
	SPILLWAY TYPE	concrete? + Stone armor			
	WEIR TYPE SPILLWAY CONDITION	upable to observe; corese by weg			
х х	TRAINING WALLS	N/A?			
	SPILLWAY CONTROLS AND CONDITION	N/A?			
9	APPROACH AREA	clear			
~	DEBRIS	wood debris piled on spillwary			
	WATER LEVEL AT TIME OF INSPECTION	~ (ff below shoreline 0			
ADDITIONAI	L COMMENTS:	ted 8'wide by owner			
	EN IN NO				

€_

-4

DAM NAME	Old Ice Pond De	IM INSPECTION DATE 8/19/19
		AUXILIARY SPILLWAY
AREA INSPECTED	CONDITION	OBSERVATIONS
	SPILLWAY TYPE	
	WEIR TYPE	
	SPILLWAY CONDITION TRAINING WALLS	prove 200 crus de como de como en entre
	SPILLWAY CONTROLS AND CONDITION	ope -jo blogenne
SPILLWAY	UNUSUAL MOVEMENT	
	DISCHARGE AREA	
	DEBRIS	
	WATER LEVEL AT TIME OF INSPECTION	to te observer street street
	- Rides	
ADDITIONA	L COMMENTS: Unable to	ates that spilling is 8' wide
	OW P CSTING	Des Than Spinning 10 0 mille

4

			OUTLET WORKS	
EA SPECTED	CONDITION		OBSERVATIONS	
	ТҮРЕ			
	INTAKE STRUCTURE	in the second		
	TRASHRACK	67		e f. 2
	PRIMARY CLOSURE			
	SECONDARY CLOSURE		3 8 4 - B - C	3 <u>3</u> - ²⁵
	CONDUIT		2 9 3 T 2 1	a a talan ta
UTLET	OUTLET STRUCTURE/HEADWALL	3		4
ORKS	EROSION ALONG TOE OF DAM	2		·
	SEEPAGE/LEAKAGE	-		
	DEBRIS/BLOCKAGE	i ai	<u> </u>	
	UNUSUAL MOVEMENT	-	ġ	
	DOWNSTREAM AREA	63		
	10 S -	5		· ·
	MISCELLANEOUS			

Potential Recommendation Notes

Removal?

Breach/Spillway Adjustments?

Repurposing?

Beaver problems previously; beaver deceiver device still potentially on dom

fores Fishus turkey

Bob's great grandfather oursed the Breach/Spillway Adjustments? Breach/Spillway Adjustments? Acpurposing? Acpurposing?

PHOTOS

PHOTOGRAPHS INSTRUCTION PAGE:

All photographs shall be color photographs. Photographs shall be clear and include scale references where applicable. Photographs shall include, but not be limited to the following:

- 1. Overview of dam from upstream
- 2. Overview of dam from downstream
- 3. Overview of upstream face from right abutment
- 4. Overview of upstream face from left abutment
- 5. *Overview of dam crest from right abutment*
- 6. Overview of dam crest from left abutment
- 7. Overview of downstream face from right abutment
- 8. Overview of downstream face from left abutment
- 9. Overview of spillway from upstream
- 10. Overview of spillway from downstream (tailrace or channel area)
- 11. Overview of right training wall
- 12. Overview of left training wall
- 13. Overview of weir
- 14. Overview of stilling basin
- 15. Overview of downstream channel
- 16. Overview of gatehouse exterior
- 17. Overview of gatehouse interior
- 18. Overview of operators
- 19. Outlet inlets and discharge points
- 20. Overview of reservoir
- 21. Areas of specific deficiencies (e.g., cracks, erosion, displacement, seeps, deterioration, etc.)

Each photograph shall include a caption indicating the subject of the photograph as well as highlighting any specific deficiencies pictured. All photographs shall be presented with no more than two (2) photos per page. Photo location and orientation shall be indicated on the site plan included in the section entitled "Figures". Alternatively, for clarity, a separate figure can be provided in this appendix to show figure locations.

or or or

SKETCH

retaining Fond for Cows U/S?

		DAM SAFETY INSPECTION		
NAME OF DAM:	Rivulet Village Rond D	STATE ID #:	MA 02916	5
AKA NAME:		WATERCOURSE NAME: Taf		ning Brook
	+	DAM LOCATION INFORMATION		1
CITY/TOWN:	Uxbridge	LAT. / LONG.:		
STATE:	MA	HAZARD CLASS:		
		GENERAL DAM INFORMATION		- 1
TYPE OF DAM:	Stone masonr	y (granite bbck) spil reviously powercal M	Iway - earthen	embarkment
PURPOSE OF DAN	Recreation; F	reviously powered M	uil)	<i></i>
YEAR BUILT:		<i>O</i>		
	0	m filled		
DATE OF INSPEC	TION: <u>8/21/19, 008</u>	22/ANAME OF INSPECTOR: RW		
TIME OF INSPECT	TION:	OTHER ATTENDEES: HJ, S.	H	
WEATHER COND	ITIONS: <u>Claudy</u> , 2	over light rain	×	
		GENERAL DAM DATA		
PRIMARY SPILLW	AY TYPE: BC granite	auxiliary spillway	Y TYPE:	
NUMBER OF OUT	2	TYPE OF OUTLETS:	Stached stone le fimes gated out	. culvert @ spill
HAS THE DAM BE	EN BREACHED OR OVERTOF	yes - multip	le times gated out	ut (deke)
IS THERE A FISH I	LADDER? (LIST TYPE IF PRES			
DOES THE CREST	SUPPORT A PUBLIC ROAD?	NO		
ROADS/DRIVEWA	Y IMMEDIATELY DOWNSTR	EAM OF DAM? yes - Rivel	et St	
ACCESS CONDITI	ONS TO THE SITE:	ess via Foam Concep	ots LLC or by F	boat from imp
			U	

or from private parting lot to access dike

DAM NAME	3 ·	in in the second			INSPECTION DATE		<u>-</u>
(B)		EMBA	NKMENT (D/S	SLOPE)	See Pare	Report;	vegetated
AREA INSPECTED	CONDITION	- Store			OBSERVATIONS		
D/S SLOPE	TYPE (EARTH, CONCRETE, MASONRY)	5 c			0.0		
	WET AREAS (NO FLOW)	0.007	-		1		
	SEEPAGE (EARTH) OR LEAKAGE (CONCRETE)						2
	SLIDE, SLOUGH, SCARP		· · · · · · · · · · · · · · · · · · ·	2 6			
	EMBANKMENT-ABUTMENT CONTACT		2	22			- C
	SINKHOLE/ANIMAL BURROWS		9	-4			
	EROSION		- 2	~	1		a.)
	UNUSUAL MOVEMENT	1986	b	12.0		1. IP	
	VEGETATION (PRESENCE/CONDITION)		-	- 19 Es	1.2		
	CONDITION OF JOINTS (CONCRETE)		1	199	2.04		
	3	i and	5	1	19.8	1	2
	5 m 6	20.00	2		1	No. of	
ADDITIONAL COMMENTS:					3		3
	-				la de	<u>z</u> -	1
			b.				

DAM NAM	E	INSPECTION DATE
	7	EMBANKMENT (U/S SLOPE) See Pare report; heavily regetated
AREA INSPECTE	CONDITION	OBSERVATIONS
U/S SLOPE	TYPE (EARTH, CONCRETE, MASONRY)	
	SLIDE, SLOUGH, SCARP	
	SLOPE PROTECTION TYPE AND COND.	
	SINKHOLE/ANIMAL BURROWS	
	EMBANKMENT-ABUTMENT CONTACT	
	EROSION	
	UNUSUAL MOVEMENT	
	VEGETATION (PRESENCE/CONDITION)	4
	CONDITION OF JOINTS (CONCRETE)	
ADDITION	AL COMMENTS:	
	· · · · · · · · · · · · · · · · · · ·	
	· · · · · · · · · · · · · · · · · · ·	

DAM NAME		INSPECTION DATE
		EMBANKMENT (CREST) See Pare Report - heavily regetated
AREA INSPECTED	CONDITION	OBSERVATIONS
	SURFACE TYPE	
	SURFACE CRACKING	
	SINKHOLES, ANIMAL BURROWS	
	VERTICAL ALIGNMENT (DEPRESSIONS)	8
CREST	HORIZONTAL ALIGNMENT	s
	RUTS AND/OR PUDDLES	
	VEGETATION (PRESENCE/CONDITION)	
	ABUTMENT CONTACT	
	CONDITION OF JOINTS (CONCRETE)	
		· · · · · · · · · · · · · · · · · · ·
ADDITIONAL	COMMENTS:	
	-	
		9

DAM NAME		INSPECTION DATE
		INSTRUMENTATION N/O
AREA INSPECTED	CONDITION	OBSERVATIONS
	1. PIEZOMETERS	
	2. OBSERVATION WELLS	
	3. STAFF GAGE AND RECORDER	
	4. WEIRS	
	5. INCLINOMETERS	
INSTR.	6. SURVEY MONUMENTS	
	7. DRAINS	
	8. FREQUENCY OF READINGS	
	9. LOCATION OF READINGS	
å+		
ADDITIONAI	COMMENTS:	

115

DAM NAM	1E	INSPECTION DATE		
	DOWNSTREAM WALLS			
AREA INSPECTE	I CONDITION	OBSERVATIONS		
	1. WALL TYPE	granite block stone masory		
	2. WALL ALIGNMENT 3. WALL CONDITION	good-mortaxe requires repointing		
	4. HEIGHT: TOP OF WALL TO MUDLINE 5. SEEPAGE OR LEAKAGE	min: <u>Seepage (flowing + non-flowing) evident & multiple pts, esp. center o</u>		
D/S WALLS	6. ABUTMENT CONTACT	good		
	7. EROSION/SINKHOLES BEHIND WALL 8. ANIMAL BURROWS	N/O - access limited N/O, but 2 beaver building dams a) + around spilluary		
	9. UNUSUAL MOVEMENT 10. WET AREAS AT TOE OF WALL	Ves-see seepage		
	11. VEGETATION	herbaceous & woody veg growing from wall a multiple pto		
	12. SCOUR/EROSION AT BASE OF WALL	NO-access limited		
ADDITION	JAL COMMENTS:			

DAM NAM	E	INSPECTION DATE
	- 1	UPSTREAM WALLS
AREA INSPECTEI	CONDITION	OBSERVATIONS
2	1. WALL TYPE	Upable to observe granite block Masonry
	2. WALL ALIGNMENT	
	3. WALL CONDITION	
	4. HEIGHT: TOP OF WALL TO MUDLINE	min: max: avg:
	5. ABUTMENT CONTACT	and the stand of the second
U/S WALLS	6. EROSION/SINKHOLES BEHIND WALL	a farme realism a haracter i myreada storend i s
	7. ANIMAL BURROWS	
	8. UNUSUAL MOVEMENT	
	9. VEGETATION	
	10. SCOUR/EROSION AT BASE OF WALL	
	. 4. 12	·
	19 - 12 19 - 12	
ADDITION	AL COMMENTS: Unable	to observe - U/S walls underwater + burted by sediment
	2	

DAM NAME	DAM NAME INSPECTION DATE		
		DOWNSTREAM AREA	1
AREA INSPECTED	CONDITION	OBSERVATIONS	alter a
	ABUTMENT LEAKAGE	NO	-
	FOUNDATION SEEPAGE	NO	-
	SLIDE, SLOUGH, SCARP	N/O	-
	WEIRS	N/0	-
D/S AREA	DRAINAGE SYSTEM	N/D	-
	INSTRUMENTATION	N/D	
	VEGETATION	large patch of sediment w/ herbaceous vegetation deposite	al in "shilling
	ACCESSIBILITY	through Foar Cancepts bldg t/or from east side of Rivelet St	basin'(?) area between Spillway 2
			botwees?
	DOWNSTREAM HAZARD DESCRIPTION	focum concepts building, Rivulet St, water marin, Residential neighbor hood on Elm St, Commercial area + R+122	whent
ADDITIONAL	COMMENTS:	's area consists of granite apron flowing to dry-laid	
stone mas		one masonry culvert that extends beneath Foam Concepts	-
Wat		Iding + Rivblet St.	
		$1 \rightarrow 2$	
		ter main? (large pipe) embedded in Streambed just inside	
D/S end of discharge culvert			-

AM NAME		INSPECTION DATE
	ti internationalista de la constante de la const	PRIMARY SPILLWAY
REA NSPECTED	CONDITION	OBSERVATIONS
	SPILLWAY TYPE	bros granite block
	WEIR TYPE	broad crested weir
	SPILLWAY CONDITION	good-potentially some leakage three stones below
	TRAINING WALLS	stone masorry forming aux. spillway
	SPILLWAY CONTROLS AND CONDITION	NO
	UNUSUAL MOVEMENT	NO
	APPROACH AREA	sediment deposits, herbaceous vegetation
	DISCHARGE AREA	concrete apron + "stilling basin surrounded by bldg on 3 sides
	DEBRIS	N/O-owners clean beaver debris daily
	WATER LEVEL AT TIME OF INSPECTION	≤ l'abore spillway crest
		0
	9 	The second with the second second second
DITIONAL	COMMENTS:	not observe from close distance
	<u> </u>	
· · · · · · · · · · · · · · · · · · ·		

DAM NAME		INSPECTION DATE	
÷	AUXILIARY SPILLWAY		
AREA INSPECTED	CONDITION	OBSERVATIONS	
	SPILLWAY TYPE	gravite block - laid integral to primary spillwary BCW	
	SPILLWAY CONDITION TRAINING WALLS	good-stones require re-pointing ing growing in gaps	
SPILLWAY	SPILLWAY CONTROLS AND CONDITION	red metal weir board channels appear best in places; no weir be NO	wolat
	APPROACH AREA DISCHARGE AREA	sediment deposit w/ energent vegetation growing same as prim. spillway	
ч. П	DEBRIS WATER LEVEL AT TIME OF INSPECTION	N/O ~1-4" below Spillway crest	
×.		. 0	
ADDITIONA	L COMMENTS:		
	<u> </u>		

DAM NAME	2	INSPECTION DATE	
	OUTLET WORKS		
AREA INSPECTED	CONDITION	OBSERVATIONS	
	ТҮРЕ		
7	INTAKE STRUCTURE		
	TRASHRACK	N10	
	PRIMARY CLOSURE		
	SECONDARY CLOSURE		
	CONDUIT		
OUTLET	OUTLET STRUCTURE/HEADWALL		
WORKS	EROSION ALONG TOE OF DAM	N/0	
	SEEPAGE/LEAKAGE	N/O	
	DEBRIS/BLOCKAGE	N/O	
	UNUSUAL MOVEMENT	N/O	
	DOWNSTREAM AREA	same as primary spillway	
	MISCELLANEOUS		
ADDITIONA	ADDITIONAL COMMENTS: Unable to observe closely. Beaver occasionally enter exit (on D/s side)		
	Beaver ou	casionally enter exit (on D/s side)	

Potential Recommendation Notes

Removal?

-Need to address flooding :ssues-could be open to idea of removal??

Breach/Spillway Adjustments?

Repurposing?

Fish/eel passage?

Notes:

-Flooded 2x in building in past 3 years - spring 18 biggest flood Zinches concrete show flood mark -

- Foam concepts/pavent company owns permits

-3 new developments near faility that feed into the pond system

- under building ? goes to divect channel - no mason my - sconcern

-issues of begiver debris blocking spillway - clear out often inigenty - Flooding - affects nearby homes, drains to the

parking lot - backs up water to building

is beaver duriven flooding, sometimes

- Grated I non -operative? ""And opte

-Uses recreation for factory workers rearby residents (fishing)

PHOTOS

PHOTOGRAPHS INSTRUCTION PAGE:

All photographs shall be color photographs. Photographs shall be clear and include scale references where applicable. Photographs shall include, but not be limited to the following:

- 1. Overview of dam from upstream
- 2. Overview of dam from downstream
- 3. Overview of upstream face from right abutment
- 4. Overview of upstream face from left abutment
- 5. Overview of dam crest from right abutment
- 6. Overview of dam crest from left abutment
- 7. Overview of downstream face from right abutment
- 8. Overview of downstream face from left abutment
- 9. Overview of spillway from upstream
- 10. Overview of spillway from downstream (tailrace or channel area)
- 11. Overview of right training wall
- 12. Overview of left training wall
- 13. Overview of weir
- 14. Overview of stilling basin
- 15. *Overview of downstream channel*
- 16. Overview of gatehouse exterior
- 17. Overview of gatehouse interior
- 18. Overview of operators
- 19. *Outlet inlets and discharge points*
- 20. Overview of reservoir
- 21. Areas of specific deficiencies (e.g., cracks, erosion, displacement, seeps, deterioration, etc.)

Each photograph shall include a caption indicating the subject of the photograph as well as highlighting any specific deficiencies pictured. All photographs shall be presented with no more than two (2) photos per page. Photo location and orientation shall be indicated on the site plan included in the section entitled "Figures". Alternatively, for clarity, a separate figure can be provided in this appendix to show figure locations.

SKETCH

	DAM SAFETY INSPECTION
NAME OF DAM: Ironston Reserve	Brod Dan STATE ID #:
AKA NAME:	WATERCOURSE NAME:
	DAM LOCATION INFORMATION
CITY/TOWN:	LAT. / LONG.:
STATE:	HAZARD CLASS:
	GENERAL DAM INFORMATION
TYPE OF DAM: Recreation at	Earth
TYPE OF DAM: <u>Recreation af</u> PURPOSE OF DAM: <u>Rec</u> , forme	rice pond
YEAR BUILT:	· · · · · · · · · · · · · · · · · · ·
	INSPECTION SUMMARY
DATE OF INSPECTION: 8/21/19	NAME OF INSPECTOR: RW
TIME OF INSPECTION: 940	other attendees: HJ, SH, David Tapscott, Steve Flog
WEATHER CONDITIONS:	st, 74°, v. light breeze
i -	
	GENERAL DAM DATA and years ago, c. 2016
PRIMARY SPILLWAY TYPE: Concrete	<u>GENERAL DAM DATA</u> <u><u>p</u>~3 years ago, c. 2016 <u>bcw</u> auxiliary spillway type: <u>filled in stone chainel</u></u>
NUMBER OF OUTLETS:	TYPE OF OUTLETS:
HAS THE DAM BEEN BREACHED OR OVERT	ropped? Voknown, rotsince 2007
IS THERE A FISH LADDER? (LIST TYPE IF PF	RESENT) <u>No</u>
DOES THE CREST SUPPORT A PUBLIC ROAI	D? NO
ROADS/DRIVEWAY IMMEDIATELY DOWNS	TREAM OF DAM?
ACCESS CONDITIONS TO THE SITE:	ally from Flagg RV - only proved partway
SECURITY DEVICES?	
	4
Poor Condition - Work on	r dan
Have started process of a	lan removal - 2 years of investigation + permitting b
	Parr (Alan Orsey)
	- Stove Flagg taresults
"Last hurdle" - RTE has	a fire suppression system in nearby body of
	is it connected to Reservoir
Need \$ for remaral	

DAM NAME	Innstone Reservoir Dam	INSPECTION DATE 8 21 19
		EMBANKMENT (D/S SLOPE)
AREA INSPECTED	CONDITION	OBSERVATIONS
	TYPE (EARTH, CONCRETE, MASONRY)	
	WET AREAS (NO FLOW)	
	SEEPAGE (EARTH) OR LEAKAGE (CONCRETE)	
	SLIDE, SLOUGH, SCARP	
	EMBANKMENT-ABUTMENT CONTACT	
D/S SLOPE	SINKHOLE/ANIMAL BURROWS	
	EROSION	eroded channel on left bank
	UNUSUAL MOVEMENT	
	VEGETATION (PRESENCE/CONDITION)	heavy brush + large trees
	CONDITION OF JOINTS (CONCRETE)	
	*	
ADDITIONA	L COMMENTS: 400 or	ergrown to inspect
		0

100

DAM NAM	Elmonstone Reservoir Da	INSPECTION DATE 8121 2019
	5	EMBANKMENT (U/S SLOPE)
AREA INSPECTEI	CONDITION	OBSERVATIONS
345	TYPE (EARTH, CONCRETE, MASONRY)	
	SLIDE, SLOUGH, SCARP	
	SLOPE PROTECTION TYPE AND COND.	
	SINKHOLE/ANIMAL BURROWS	
	EMBANKMENT-ABUTMENT CONTACT	some erosion along upstream shareline
U/S SLOPE	EROSION	
	UNUSUAL MOVEMENT	
	VEGETATION (PRESENCE/CONDITION)	should - too overgrown to jospect
	CONDITION OF JOINTS (CONCRETE)	<u> </u>
		3
ADDITION	AL COMMENTS:	
	· · · · · · · · · · · · · · · · · · ·	· · · · · · · · · · · · · · · · · · ·
	T WEECINON DEALS	2/30/18

DAM NAME	Inonstone Reservoir Dam	INSPECTION DATE 821/19		
	EMBANKMENT (CREST)			
AREA INSPECTED	CONDITION	OBSERVATIONS		
2	SURFACE TYPE	earth-grass or other near		
	SURFACE CRACKING	NO		
1	SINKHOLES, ANIMAL BURROWS	N/O		
0	VERTICAL ALIGNMENT (DEPRESSIONS)	good		
CREST	HORIZONTAL ALIGNMENT	difficult to observe-veg		
	RUTS AND/OR PUDDLES	NO		
	VEGETATION (PRESENCE/CONDITION)	part-mared grassi rest covered in thick brush		
	ABUTMENT CONTACT	good		
	CONDITION OF JOINTS (CONCRETE)	N/A		
	5			
ADDITIONAL	COMMENTS:			
	2			
	TERRETS BEECHNER	120		

2 *

1

DAM NAME	Ironstone Reservoir Dam	INSPECTION DATE 8/21/19
		INSTRUMENTATION
AREA INSPECTED	CONDITION	OBSERVATIONS
	1. PIEZOMETERS	
	2. OBSERVATION WELLS	
	3. STAFF GAGE AND RECORDER	
	4. WEIRS	
	5. INCLINOMETERS	
INSTR.	6. SURVEY MONUMENTS	
	7. DRAINS	
	8. FREQUENCY OF READINGS	
	9. LOCATION OF READINGS	
ADDITIONA	L COMMENTS:	
	nangyan képun <mark>ci /</mark> xasi	

DAM NAM	E Inunstone Reservoir Dam	INSPECTION DATE 821 19			
		DOWNSTREAM WALLS			
AREA INSPECTE	CONDITION	OBSERVATIONS			
	1. WALL TYPE				
	2. WALL ALIGNMENT				
	3. WALL CONDITION				
	4. HEIGHT: TOP OF WALL TO MUDLINE	min: max:			
	5. SEEPAGE OR LEAKAGE				
с	6. ABUTMENT CONTACT				
D/S WALLS	7. EROSION/SINKHOLES BEHIND WALL				
	8. ANIMAL BURROWS				
-	9. UNUSUAL MOVEMENT				
	10. WET AREAS AT TOE OF WALL				
	11. VEGETATION				
	12. SCOUR/EROSION AT BASE OF WALL				
ADDITIONAL COMMENTS:					
	3				
	1				

DAM NAM	E Inonstone Reservoir Dam	1	INS	PECTION DATE S	21 19	
		UPS	STREAM WALLS		1.6	
AREA INSPECTE	CONDITION			OBSERVATIONS	8	-
	1. WALL TYPE	2)			e	
	2. WALL ALIGNMENT		2			
	3. WALL CONDITION	_	······		1	· · · · · ·
	4. HEIGHT: TOP OF WALL TO MUDLINE	min:	max:		avg:	
11/9	5. ABUTMENT CONTACT		N	G G		
	6. EROSION/SINKHOLES BEHIND WALL		10			
WALLS	7. ANIMAL BURROWS					
	8. UNUSUAL MOVEMENT	0				
	9. VEGETATION					6 2
	10. SCOUR/EROSION AT BASE OF WALL					
						3 1
5						
ADDITION	IAL COMMENTS:					
			· · · · · · · · · · · · · · · · · · ·	·····		
	HER HERE RESERVED DON	/		8]54[10	7,	

.

DAM NAME	Ironstone Reserv	NOIR Dava INSPECTION DATE 8/21/19
		DOWNSTREAM AREA
AREA INSPECTED	CONDITION	OBSERVATIONS
	ABUTMENT LEAKAGE	
	FOUNDATION SEEPAGE	
	SLIDE, SLOUGH, SCARP	
	WEIRS	
D/S AREA	DRAINAGE SYSTEM	
	INSTRUMENTATION	
	VEGETATION	
	ACCESSIBILITY	
	DOWNSTREAM HAZARD DESCRIPTIO	ON
ADDITIONAL	COMMENTS:	
	_	Unable to observe due to thick regutation
	· · · · ·	
		- 1 - 2 - 2 - 2 - 2 - 2 - 2 - 2 - 2 - 2

DAM NAME	Inunstone Reservoir D	um INSPECTION DATE 8/21/19	
		PRIMARY SPILLWAY	
AREA INSPECTED	CONDITION	OBSERVATIONS	
	SPILLWAY TYPE	concrete	-
	WEIR TYPE	broad crested weir	-
	SPILLWAY CONDITION	good-	
	TRAINING WALLS	large (~1") cack w/ seepage in left TW; similar scour alo	ing at TW
	SPILLWAY CONTROLS AND CONDITION	jarge (~1") cack w/ seepage in left TW; similar scour afor Stop log chankes present (metal, somewhat rusted) but no	Aspillinay
	UNUSUAL MOVEMENT	NO StopLogs	joint V
3	APPROACH AREA	sedimented, lilypads + pickerelweed growing in approach	
	DISCHARGE AREA	d/s channel narrows ~10 Ftd/s of wair - botwn I trees	-
30	DEBRIS	tree truck trapped	
	WATER LEVEL AT TIME OF INSPECTION	21 inch aver spillway	
			22
ADDITIONA	L COMMENTS:		
			_
			-
	Manalana Realth	· Ferry · · · · · · · · · · · · · · · · · ·	

DAM NAME	wonstone Rea	servoir Dav	INSPECTION DATE 82119
			AUXILIARY SPILLWAY
AREA INSPECTED	CONDITION	I	OBSERVATIONS
	SPILLWAY TYPE	24	rock-lined earth channel
~	WEIR TYPE		
	SPILLWAY CONDITION		
	TRAINING WALLS		
	SPILLWAY CONTROLS AND CON	DITION	
SPILLWAY	UNUSUAL MOVEMENT	2	
~	APPROACH AREA		
	DISCHARGE AREA		
	DEBRIS		
	WATER LEVEL AT TIME OF INSPI	ECTION	
ADDITIONA	L COMMENTS:	No longe	- present. Filled in with soil c. 2016
		. 0	
			-
	7	10 B. K.	Alsı İtti

DAM NAME	INSPECTION DATE 8/21/19		
		OUTLET WORKS	
AREA INSPECTED	CONDITION	OBSERVATIONS	
	ТҮРЕ		
	INTAKE STRUCTURE		
	TRASHRACK		
	PRIMARY CLOSURE		
× .	SECONDARY CLOSURE		
	CONDUIT		43
OUTLET	OUTLET STRUCTURE/HEADWALL		
WORKS	EROSION ALONG TOE OF DAM		
9	SEEPAGE/LEAKAGE		
	DEBRIS/BLOCKAGE	e	
	UNUSUAL MOVEMENT		
2	DOWNSTREAM AREA		
	MISCELLANEOUS		
ADDITIONA	L COMMENTS:		

Potential Recommendation Notes

Removal?

S. Flagg pursuing remaral w/ Pare

Breach/Spillway Adjustments?

Repurposing?

Fish/eel passage?

Notes:

Blackstone River Watershed Organiz Supports project but no & - same group endorsed Uxbridges

Steve contacted Parn asking them to send us documents

Quined dan since 2007 Pond + for merly used as The pond 2011/2010 Storms diduiovertop

Doc on left abutment + I property visible on shores of impounding

PHOTOS

PHOTOGRAPHS INSTRUCTION PAGE:

All photographs shall be color photographs. Photographs shall be clear and include scale references where applicable. Photographs shall include, but not be limited to the following:

- 1. Overview of dam from upstream
- 2. Overview of dam from downstream
- 3. Overview of upstream face from right abutment
- 4. Overview of upstream face from left abutment
- 5. Overview of dam crest from right abutment
- 6. Overview of dam crest from left abutment
- 7. Overview of downstream face from right abutment
- 8. Overview of downstream face from left abutment
- 9. Overview of spillway from upstream
- 10. Overview of spillway from downstream (tailrace or channel area)
- 11. Overview of right training wall
- 12. Overview of left training wall
- 13. Overview of weir
- 14. *Overview of stilling basin*
- 15. Overview of downstream channel
- 16. Overview of gatehouse exterior
- 17. Overview of gatehouse interior
- 18. Overview of operators
- 19. Outlet inlets and discharge points
- 20. Overview of reservoir
- 21. Areas of specific deficiencies (e.g., cracks, erosion, displacement, seeps, deterioration, etc.)

Each photograph shall include a caption indicating the subject of the photograph as well as highlighting any specific deficiencies pictured. All photographs shall be presented with no more than two (2) photos per page. Photo location and orientation shall be indicated on the site plan included in the section entitled "Figures". Alternatively, for clarity, a separate figure can be provided in this appendix to show figure locations.

anons.

Los

San Drugs

5 ADIO

Nach

B

llon

MUNIT

7

->

concrete

1

ちの

ş 5(ow

São

Fronstone Repervoir Dam 8/21/19

SKETCH

P

	DAM SAFET	Y INSPECTION
NAME OF DAM: Blacksto	ne Caral East Gate STATE ID #:	MA 03396
AKA NAME:	WATERCOUF	SE NAME:
2	DAM LOCATIC	N INFORMATION
CITY/TOWN: Uxb	ridage LAT. / LONG.	
	HAZARD CLA	
		M INFORMATION
TYPE OF DAM: <u>Conc</u>		
PURPOSE OF DAM: reta	in canal -still used? !	formerly mill water supply, now aesthetic/rec
YEAR BUILT: <u>191</u>	7 (stamped in concre	te)
	INSPECTIC	DN SUMMARY
DATE OF INSPECTION:	8/21/19NAME OF INS	PECTOR: RW
TIME OF INSPECTION:	10:30 OTHER ATTE	
WEATHER CONDITIONS:	overcast, 79°	
		i.
	<u>GENERAL</u>	DAM DATA
PRIMARY SPILLWAY TYPE	Concrete BCweir w/ StopA	UXILIARY SPILLWAY TYPE:
NUMBER OF OUTLETS:	<u> </u>	YPE OF OUTLETS:
HAS THE DAM BEEN BREA	CHED OR OVERTOPPED?	inknown
IS THERE A FISH LADDER?	(LIST TYPE IF PRESENT)	No
DOES THE CREST SUPPORT	A PUBLIC ROAD?	00 - supports and
ROADS/DRIVEWAY IMMED	NATELY DOWNSTREAM OF DAM?	No
ACCESS CONDITIONS TO T	HE SITE: Walk on tr	ail
SECURITY DEVICES?	yes-ferreissader	forces

DAM NAME	DAM NAME BLACKSTONE CANAL East Gate INSPECTION DATE 8/21/19				
		EMBANKMENT (D/S SLOPE)			
AREA INSPECTED	CONDITION	OBSERVATIONS			
	TYPE (EARTH, CONCRETE, MASONRY)	earth			
	WET AREAS (NO FLOW)	NO			
	SEEPAGE (EARTH) OR LEAKAGE (CONCRETE)	NO			
	SLIDE, SLOUGH, SCARP	NO			
	EMBANKMENT-ABUTMENT CONTACT	good			
D/S SLOPE	SINKHOLE/ANIMAL BURROWS	NO			
	EROSION	N70			
	UNUSUAL MOVEMENT	NO			
	VEGETATION (PRESENCE/CONDITION)	large trees, brush, herbaceous plants			
	CONDITION OF JOINTS (CONCRETE)				
ADDITIONAI	ADDITIONAL COMMENTS: heavily regetated + V. Steep - difficult to observe closely				
	·•				

- 15

g

DAM NAM	DAM NAME BLACKSTONE CANAL East Gate INSPECTION DATE 8/21/19					
			EMBANKMENT (U/S SLOPE)			
AREA INSPECTE	CONDITION		OBSERVATIONS			
	TYPE (EARTH, CONCRETE, MASON	RY)	earth			
	SLIDE, SLOUGH, SCARP		NO			
	SLOPE PROTECTION TYPE AND CO	ND.	NO			
	SINKHOLE/ANIMAL BURROWS		N/O			
11/0	EMBANKMENT-ABUTMENT CONTA	АСТ	Good			
U/S SLOPE	EROSION		NO			
	UNUSUAL MOVEMENT		N/O			
	VEGETATION (PRESENCE/CONDITI	ON)	Fourbaceous veg, large + small trees			
	CONDITION OF JOINTS (CONCRETE)	, C			
	26	a 9				
ADDITION	IAL COMMENTS:	heavily veg	estated - difficult to observe			
	-					
	-					
	_					
L						

DAM NAME	Blockstone Canal Ea	inspection date 8/21/19				
	EMBANKMENT (CREST)					
AREA INSPECTED	CONDITION	OBSERVATIONS				
	SURFACE TYPE	earth, w/ stone dust trail 25' wide + grass to either sid				
	SURFACE CRACKING	N10				
CREST	SINKHOLES, ANIMAL BURROWS	NTO				
	VERTICAL ALIGNMENT (DEPRESSIONS)	minor dupressions along trail				
	HORIZONTAL ALIGNMENT	fair - difficult to observe due to veg				
	RUTS AND/OR PUDDLES	u minar ruts in trail				
8	VEGETATION (PRESENCE/CONDITION)	mowed grass w/ herbs/brush/small trees slightly er croaching/				
	ABUTMENT CONTACT	good				
	CONDITION OF JOINTS (CONCRETE)					
ADDITIONAI	_ COMMENTS:					
	n					
	Glad the caller of	-m2/ (29/6				

DAM NAME	Blackstone Canal East	Gate		119		
		INSTRUMENTATION				
AREA INSPECTED	CONDITION		OBSERVATIONS			
	1. PIEZOMETERS			2		
	2. OBSERVATION WELLS					
	3. STAFF GAGE AND RECORDER					
	4. WEIRS	170				
-	5. INCLINOMETERS		· · · · ·)+ 		
INSTR.	6. SURVEY MONUMENTS			·····		
	7. DRAINS					
	8. FREQUENCY OF READINGS					
	9. LOCATION OF READINGS		52 14			
			-			
ADDITIONA	L COMMENTS:					
	-					
				1		

DAM NAME BLACKSTONE CANALEAST GATE INSPECTION DATE 8/21/19								
DOWNSTREAM WALLS								
AREA INSPECTE	CONDITION	OBSERVATIONS						
	1. WALL TYPE							
	2. WALL ALIGNMENT							
	3. WALL CONDITION							
	4. HEIGHT: TOP OF WALL TO MUDLINE	min: max:						
	5. SEEPAGE OR LEAKAGE							
	6. ABUTMENT CONTACT							
D/S WALLS	7. EROSION/SINKHOLES BEHIND WALL							
	8. ANIMAL BURROWS							
	9. UNUSUAL MOVEMENT							
	10. WET AREAS AT TOE OF WALL							
	11. VEGETATION							
	12. SCOUR/EROSION AT BASE OF WALL							
	2							
ADDITION	AL COMMENTS:							
2	Reference of the local sector of the							
	There must be shown in the second							

2

2

e

DAM NAM	DAM NAME BLACKSTORE Canal East Gates INSPECTION DATE 8/21/19								
UPSTREAM WALLS									
AREA INSPECTE	CONDITION	OBSERVATIONS							
	1. WALL TYPE								
	2. WALL ALIGNMENT								
	3. WALL CONDITION								
	4. HEIGHT: TOP OF WALL TO MUDLINE	min: max: avg:							
	5. ABUTMENT CONTACT								
U/S WALLS	6. EROSION/SINKHOLES BEHIND WALL								
	7. ANIMAL BURROWS								
	8. UNUSUAL MOVEMENT								
	9. VEGETATION								
	10. SCOUR/EROSION AT BASE OF WALL								
<u> </u>									
ADDITIONAL COMMENTS: <u>Concrete cutoff wall extend out from spillway on U/S</u> <u>side of embaskmut</u> <u>-minor spealling/delanination</u>									
	side of embankment								
	<u> </u>	or speaning/detamination							

DAM NAME	Blackstone Cau	Mal Fast Gate INSPECTION DATE 8/21/19						
DOWNSTREAM AREA								
AREA INSPECTED	CONDITION	OBSERVATIONS						
	ABUTMENT LEAKAGE	NO						
	FOUNDATION SEEPAGE	NO						
	SLIDE, SLOUGH, SCARP	N/O						
	WEIRS	N/O						
D/S AREA	DRAINAGE SYSTEM	N/o						
	INSTRUMENTATION	N70						
	VEGETATION	thick herbaceous veq. observes view						
	ACCESSIBILITY	thick herbaceous veg. observes view steep walk down embarkment - difficult						
	DOWNSTREAM HAZARD DESCRIPTION							
ADDITIONAI	L COMMENTS:	2rains directly into Blackstone R.						
		x = 8						
	9							
		·						
	- All State of	the second se						

.

DAM NAME_	Blackstone Con	al East Gate INSPECTION DATE 8/21/19	
		PRIMARY SPILLWAY	
AREA INSPECTED	CONDITION	OBSERVATIONS	
	SPILLWAY TYPE	concrete BC weir w/ stop logs + 4 gates	
	WEIR TYPE	good-concrete @ gates appears never than surrounding core	rede
	SPILLWAY CONDITION	miner delanination; efforescent cracks both training wal	S
	TRAINING WALLS	gates sunable to observe due to structure of dan	
	SPILLWAY CONTROLS AND CONDITION	gates-unable to observe - those when last operated	
	UNUSUAL MOVEMENT	NO	
	APPROACH AREA	properete appon-herbaceous legencroaching from 0/5 and	9
	DISCHARGE AREA	heavily regetated side channel of Blackstone R.	
	DEBRIS	NIU	
	WATER LEVEL AT TIME OF INSPECTION	~4" below top of stop logs; G#Z" below top of right 7	th
ADDITIONAL	L COMMENTS:	ach - clear of debris but easter apaque - unable to observe	re below
	Wady	veg growing from blun stop logs	Swfac
	Priskatory (and	1 (exet a joint a	r.

DAM NAME BLACKStone Canal East Gate INSPECTION DATE 8/21/19									
AUXILIARY SPILLWAY									
AREA INSPECTED	CONDITION	e e	OBSERVATIONS						
	SPILLWAY TYPE								
	WEIR TYPE SPILLWAY CONDITION	\square							
2	TRAINING WALLS		2 2						
	SPILLWAY CONTROLS AND CONDITION		· · · · · · · · · · · · · · · · · · ·						
SFILLWAT	UNUSUAL MOVEMENT APPROACH AREA								
	DISCHARGE AREA			3					
	DEBRIS WATER LEVEL AT TIME OF INSPECTION								
ADDITIONA	L COMMENTS:								
		e							
	Flandkopenne <u>C.C.C.C.a.</u>	974 (29 <u>4</u>)	: 2/51/1d						

DAM NAME	Blackstone Cenal E	inspection date 8/21/19
		OUTLET WORKS
AREA INSPECTED	CONDITION	OBSERVATIONS
	ТҮРЕ	
	INTAKE STRUCTURE	
	TRASHRACK	\mathbb{N}/\mathbb{N}
	PRIMARY CLOSURE	
	SECONDARY CLOSURE	
	CONDUIT	
OUTLET WORKS	OUTLET STRUCTURE/HEADWALL	
	EROSION ALONG TOE OF DAM	
	SEEPAGE/LEAKAGE	
	DEBRIS/BLOCKAGE	
	UNUSUAL MOVEMENT	
2	DOWNSTREAM AREA	2
		-
	MISCELLANEOUS	
ADDITIONA		

Potential Recommendation Notes

Removal?

cultural/aesthetic/historical significance

Breach/Spillway Adjustments? Repairs nucled - see follow up in Spection + former inspection

Repurposing?

Fish/eel passage?

Notes:

PHOTOS

PHOTOGRAPHS INSTRUCTION PAGE:

All photographs shall be color photographs. Photographs shall be clear and include scale references where applicable. Photographs shall include, but not be limited to the following:

- 1. Overview of dam from upstream
- 2. Overview of dam from downstream
- 3. Overview of upstream face from right abutment
- 4. Overview of upstream face from left abutment
- 5. Overview of dam crest from right abutment
- 6. Overview of dam crest from left abutment
- 7. Overview of downstream face from right abutment
- 8. Overview of downstream face from left abutment
- 9. Overview of spillway from upstream
- 10. Overview of spillway from downstream (tailrace or channel area)
- 11. Overview of right training wall
- 12. Overview of left training wall
- 13. Overview of weir
- 14. Overview of stilling basin
- 15. Overview of downstream channel
- 16. Overview of gatehouse exterior
- 17. Overview of gatehouse interior
- 18. Overview of operators
- 19. Outlet inlets and discharge points
- 20. Overview of reservoir
- 21. Areas of specific deficiencies (e.g., cracks, erosion, displacement, seeps, deterioration, etc.)

Each photograph shall include a caption indicating the subject of the photograph as well as highlighting any specific deficiencies pictured. All photographs shall be presented with no more than two (2) photos per page. Photo location and orientation shall be indicated on the site plan included in the section entitled "Figures". Alternatively, for clarity, a separate figure can be provided in this appendix to show figure locations.

Black Store Canal East Gate 8/21/19 Uxbridge Integrated Water Infrastructure Vulnerability Assessment and Climate Resiliency Plan VISUAL DAM ASSESSMENT 105¢ P. 1230 dono 3 2 mint SKETCH 0 2 there in Canto 5 COURS 2 FERRE WALWA au vegetation widge anunstream Impoundment Fen los 5 0 A vecetador NDD 105 Cantor CONTRACT more the lot more th the 3 5 1 5 4 S. 3 avavel 5555 3 mag emerin " BRONVESCENT UTE COULD



Attachment C

Dam Assessment Scoring and Prioritization Results

Dam ID Number	Dam Name	Impoundment Name	Latitude	Longitude	Current Uses	Ability to Maintain	Failure Risk	Priority	Flood Mitigation Potential	Stream Continuity Potential	Management Recommendations
MA00895	Whitin Pond Dam		42.09341	-71.63780433	Flood control; Recreation	No	Moderate	High	No	Low	Consider removal
MA02916	Rivulet Village Pond Dam	Taft Pond	42.087568	-71.644477	Recreation	Yes	Severe	High	No	Low	Consider removal
MA00898	Rivulet Pond Dam	Rivulet Pond	42.08627	-71.64812	Recreation	Yes	Low	Low	No	Moderate/High	Consider adding AOP; Repair and maintain
MA01165	West River Pond Dam		42.083934	-71.607548	Recreation	No	Moderate	Medium	No	High	Consider removal
MA03216	Hecla Canal Diversion Structure		42.076	-71.615	N/A	No	Low	Low	No	Low	No action
MA02815	Old Ice Pond Dam	Inman Pond	42.07843	-71.59319	Recreational; Environmental resource	No	Low	Low	No	Low	Consider removal
MA00891	Lee Pond Dam		42.04735	-71.64482	Recreation	Yes	Moderate	Medium	No	High	Consider adding AOP; Repair and maintain Could be a candidate for removal but owner did not allow access for assessment.
MA00890	Lee Reservoir Dam		42.0446818	-71.65999207	Recreation; Aesthetic value	Yes	Low	Low	No	Moderate	Repair and maintain
MA02919	Ironstone Reservoir Dam		42.0263793	-71.61130101	Recreation	No	Moderate	High	No	High	Consider removal Owner is interested in potential MVP funding to help finance removal.
MA03396	Blackstone Canal East Embankment and Gate		42.0831907	-71.61993742	Recreation; Historic preservation	No	Moderate	Medium	No	Low	Repair and maintain
MA00937	Blackstone Canal West Embankment & Stanley Gate		42.0805597	-71.62055368	Recreation; Historic preservation	Possibly	Moderate	Medium	No	Low	Repair and maintain
MA00897	Caprons Pond Dam, Canal and Gates		42.076942	-71.628153	Recreation	Yes	Moderate	Medium	No	Low	Repair and Maintain
MA00935	Rice City Pond Dam		42.0982752	-71.62227149	Recreation; Flood control	Yes	Moderate	Medium	No	Low	Repair and Maintain
MA00896	Linwood Pond Dam	Linwood Pond	42.0981258	-71.64737363	Recreation	Yes	Moderate	Medium	No	Low	Repair and maintain
	371 Aldrich Street		42.027802	-71.640815	Property owner stated that he uses it to control level of impoundment	No	Moderate	High	No	Not Assessed	Consider removal in conjunction with culvert replacement
	Dam on Albee Road		42.04074	-71.597227	Unknown	No	Moderate	Medium	No	Not Assessed	Consider removal (replace outlet structure with appropriately sized culvert; maintain road embankment)
	Bacon Street Dam		42.06685	-71.606473	Aesthetic value	Yes	Moderate	Medium	No	Not Assessed	No action
	Home Brew Dam		42.077652	-71.607558	None	No	Low	High	No	Not Assessed	Consider removal
	Dam on Marywood Street		42.076626	-71.637239	Recreation; Aesthetic value	No	Moderate	Medium	No	Not Assessed	Repair and maintain
	Albee Road Weir		42.037248	-71.593672	None	No	Low	Low	No	Not Assessed	No action