



(b) Picture taken in May 2018 during Landscape and Visual Baseline Monitoring

Figure 5.4a

Visual Sensitive Receiver VSR1: Near Asia World Expo






(b) Picture taken in May 2018 during Landscape and Visual Baseline Monitoring

Figure 5.4b

Visual Sensitive Receiver VSR2: East Coast Road

Environmental






(b) Picture taken in May 2018 during Landscape and Visual Baseline Monitoring

Figure 5.4c

Visual Sensitive Receiver VSR3: Near CNAC (Group) Tower





(b) Picture taken in May 2018 during Landscape and Visual Baseline Monitoring

Figure 5.4d

Visual Sensitive Receiver VSR4: Near Sitting Out Area







(b) Picture taken in May 2018 during Landscape and Visual Baseline Monitoring

Figure 5.4e

Visual Sensitive Receiver VSR5: Scenic Hill East

Environmental






(b) Picture taken in May 2018 during Landscape and Visual Baseline Monitoring

Figure 5.4f

Visual Sensitive Receiver VSR12: Near Ying Hei Road



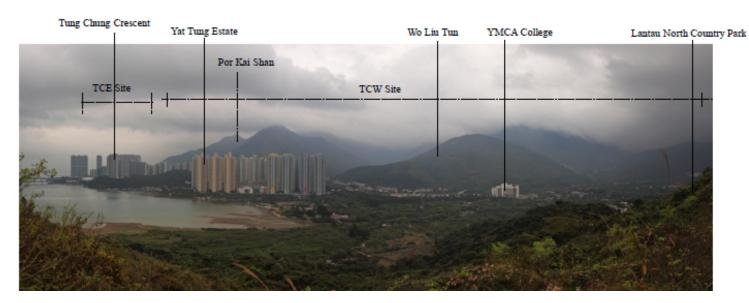




(b) Picture taken in May 2018 during Landscape and Visual Baseline Monitoring

Figure 5.4g

Visual Sensitive Receiver VSR18: Bus Station Near Fu Tung Street **Environmental**





(b) Picture taken in May 2018 during Landscape and Visual Baseline Monitoring

Figure 5.4h

Visual Sensitive Receiver VSR20: Ngong Ping 360 Rescue Trail







(b) Picture taken in May 2018 during Landscape and Visual Baseline Monitoring

Figure 5.4i

Visual Sensitive Receiver VSR26: Tung Chung Ferry Pier








(b) Picture taken in May 2018 during Landscape and Visual Baseline Monitoring

Figure 5.4j

Visual Sensitive Receiver VSR27: Near Yi Tung Road





(b) Picture taken in May 2018 during Landscape and Visual Baseline Monitoring

Figure 5.4k

Visual Sensitive Receiver VSR28: Near Tung Chung North Waterfront








(b) Picture taken in May 2018 during Landscape and Visual Baseline Monitoring

Figure 5.4l

Visual Sensitive Receiver VSR29: Near Tai Ho






(b) Picture taken in May 2018 during Landscape and Visual Baseline Monitoring

Figure 5.4m

Visual Sensitive Receiver VSR33: Ngong Ping 360 Cable Car - Facing Northeast To South







(b) Picture taken in May 2018 during Landscape and Visual Baseline Monitoring

Figure 5.4n

Visual Sensitive Receiver VSR35: Open Sea East To Chek Lap Kok








(b) Picture taken in May 2018 during Landscape and Visual Baseline Monitoring

Figure 5.4o

Visual Sensitive Receiver VSR36: North Lantau Expressway







(b) Picture taken in May 2018 during Landscape and Visual Baseline Monitoring

Figure 5.4p

Visual Sensitive Receiver VSR37: Siu Ho Wan





(b) Picture taken in May 2018 during Landscape and Visual Baseline Monitoring

Figure 5.4q

Visual Sensitive Receiver VSR40: Tuen Mun South Coast







(b) Picture taken in May 2018 during Landscape and Visual Baseline Monitoring

Figure 5.4r

Visual Sensitive Receiver VSR41: Along Tuen Mun Road And Castle Peak Road

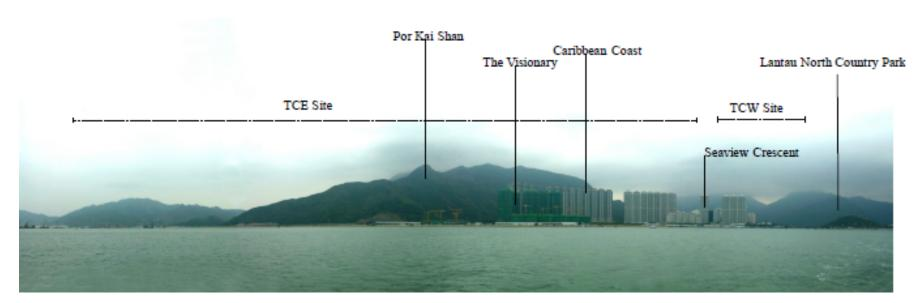




(b) Picture taken in May 2018 during Landscape and Visual Baseline Monitoring

Figure 5.4s

Visual Sensitive Receiver VSR42: Tai Lam Country Park **Environmental**





(b) Picture taken in May 2018 during Landscape and Visual Baseline Monitoring

Figure 5.4t

Visual Sensitive Receiver VSR43: HKBCF







(b) Picture taken in May 2018 during Landscape and Visual Baseline Monitoring

Figure 5.4u

Visual Sensitive Receiver VSR45: TMCLKL

