GIN	NAL NEW APPLICA	\T	ION	E00000 W-01303A-20-0
1 2 3 4	BEFORE THE ARIZONA CORPO <u>COMMISSIONERS</u> ROBERT "BOB" BURNS Chairman BOYD DUNN SANDRA D. KENNEDY JUSTIN OLSON LEA MARQUEZ PETERSON	DR	ATION COMM	ISSION
5 6 7 8 9	IN THE MATTER OF THE APPLICATION OF EPCOR WATER ARIZONA INC., AN ARIZONA CORPORATION, TO EXTEND ITS CERTIFICATE OF CONVENIENCE AND NECESSITY FOR ITS MOHAVE WATER DISTRICT SYSTEM))))))))	EXISTING CH CONVENIEN NECESSITY 7	

In accordance with A.R.S. § 40-282 and A.A.C. R14-2-402, EPCOR Water Arizona Inc., an Arizona corporation, ("Company") requests approval from the Arizona Corporation Commission ("Commission") to extend its existing Certificate of Convenience and Necessity ("CC&N") for its Mohave Water District to allow the Company to serve additional properties in the Laughlin Ranch development located in the City of Bullhead City ("Bullhead City"), Mohave County, Arizona. In support of its Application, the Company states the following:

I. Introduction.

12

13

14

15

16

17

18

19

20

21

22

23

24

25

26

The Company is the largest private water and wastewater utility in Arizona and provides water and wastewater services to approximately 142,000 water customers and 61,000 wastewater customers throughout the state. The Company is a wholly owned subsidiary of EPCOR USA Inc. and was purchased from American Water on February 1, 2012. *See* Decision No. 72668 (November 17, 2011). The Company is in compliance with all applicable Commission orders, rules and regulations.

The Company proposes to extend its certificated service territory to provide water services to a proposed single-family residential subdivision which is immediately adjacent to the Company's existing Mohave Water District service area. The requested extension area is identified as The Summit at Laughlin Ranch Tract 5166, is located in a portion of Section 9, Township 20 North, Range 21 West, and is comprised of 7.27 acres. The legal description is attached hereto as Exhibit 3.

The extension area is owned by two entities, each with a distinct portion. DJL
Summit LLC owns the northern 5.81 acres and Jorde Jeffrey 62.5 owns the southern 1.46
acres. The full subject property has been subdivided into fourteen single-family residential
lots and three common areas as identified in Exhibit 10 attached hereto and as listed below:
Twelve parcels owned by DJL Summit, LLC are defined by Mohave County Assessor
Parcel Numbers ("APN") 815-02-001 and 230-20-001, -002, -003, -004, -005, -006, -

007, -008, -009, -010 and -015. Utilities have been installed in APN 815-02-001; otherwise the properties are undeveloped.

 Six parcels owned by Jorde Jeffrey 62.5 are defined by APN 815-02-002 and 230-20-011, -012, -013, -014 and -016. Utilities have been installed in APN 815-02-002; otherwise the properties are undeveloped.

DJL Summit, LLC is managing the development of all properties located within the requested extension area, including properties owned by Jorde Jeffrey 62.5, and has submitted a request to the Company to provide water service. The Company understands that development of the properties is underway at the time of filing of this Application. The Company believes that approving this Application is in the public interest, as it will facilitate economic development on the subject properties.

Further, the Company is the fit and proper entity to provide service to the properties. As Exhibit 10 shows, the Company is already providing water service to areas adjacent to, and in close proximity to, the requested extension area. Attached hereto as Exhibit 4 is the Preliminary Engineering Report that shows how the Company can provide water service to the properties. No other water provider can extend its service to the properties as

economically as the Company. Future customers located within the properties will be a part
of the Mohave Water District, and will be charged the rates identified in the authorized
tariffs attached hereto as Exhibit 7. Extending service to the properties will provide benefits
to existing customers including economies of scale, with no additional rate impacts to
current customers.

Further, throughout its Mohave Water District, the Company provides safe and reliable water service. Due to the strength of its corporate organization detailed in Decision No. 72668, the Company will be able to make all the investments necessary to ensure safe and reliable water service to future customers, while also maintaining such service to existing customers, at just and reasonable rates. The Company will maintain its ability to attract capital on reasonable terms and to finance day-to-day operations.

II. Application.

The Company submits the following information to further support its Application:1. The legal name of the Company, its mailing address, and telephone number are:

EPCOR Water Arizona Inc. 2355 West Pinnacle Peak Road, Suite 300 Phoenix, Arizona 85027 (623) 445-2455

The Company operates its water utility business under this name.

 The management contact for the Company is Peter M. Ewen, its Director of Regulatory. Mr. Ewen's direct number is (623) 587-5222 and his mailing address is provided in 1, above.

The Company's attorney responsible for this Application is Jason D.
 Gellman. Mr. Gellman's direct number is (623) 445-2442 and his mailing address is provided in 1, above.

1 4. All requests for information should be directed to Mr. Ewen with a copy to 2 Mr. Gellman's attention on behalf of the Company. Their email addresses are 3 pewen@epcor.com and jgellman@epcor.com, respectively. 4 5. The Company's operator for the Mohave Water District certified by the 5 Arizona Department of Environmental Quality ("ADEQ") and currently employed by the 6 Company is Charles D. Evans, whose mailing address is 860 W. Gemstone Avenue, 7 Bullhead City, AZ 86442. Mr. Evans' telephone number is (928) 763-0487, and his 8 Operator ID No. is OP000655. 9 6. The on-site manager for the Company's Mohave Water District is Charles D. 10 Evans, whose mailing address and telephone number are provided in 5, above. 11 7. The Company is an Arizona corporation. For federal tax purposes, the Company is structured as a "C" corporation. 12 8. 13 The names, titles, and mailing addresses of all the Company's officers and directors are attached hereto as Exhibit 1. 14 15 9. A copy of the Company's "Certificate of Good Standing" is attached hereto 16 as Exhibit 2. 17 10. Because the Company is applying for a CC&N extension, its Articles of 18 Incorporation and By-Laws are not required to be provided with this Application. 19 11. The Company is authorized to issue 600,000 shares of stock. As of July 1, 20 2020, 104,576 shares are issued and outstanding. The last issuance date was August 12, 1998. 21 12. 22 The Company does not have an ownership interest in any other utility. 23 13. A legal description of the requested extension area expressed in metes and 24 bounds is attached hereto as Exhibit 3. 25 14. The requested extension area is located entirely within the municipal 26 corporate limits of Bullhead City in Mohave County. 4

15. The facilities proposed for construction include an on-site distribution system; no off-site facilities are proposed. A complete description of the facilities proposed for construction is provided in the Preliminary Engineering Report attached hereto as Exhibit 4.

16. The estimated total construction cost of the proposed facilities is \$39,031.47. Documentation to support the estimate is attached hereto as Exhibit 5. The proposed facilities will be funded through developer advances in aid of construction in accordance with Company's tariffs and A.A.C. R14-2-406.

17. Documentation of the Company's assets and liabilities, an income statement, and the estimated value of the Company's utility plant in service for the first five years following approval of this Application are attached hereto as Exhibit 6.

18. A copy of the Company's currently authorized tariffs for rates and charges for water service in the Mohave Water District, which the Company plans to implement for service to the requested extension area, is the attached hereto as Exhibit 7.

19. A schedule of the Company's estimated annual operating revenues and expenses for the first five years of operation for the requested extension area is attached hereto as Exhibit 8. Also included in Exhibit 8 is a description of each assumption made to derive the estimates.

20. Construction of the water distribution system in the requested extension area was nearly completed as of the date of filing of this Application. No additional on-site or off-site water facilities are required to provide service to the requested extension area.

21. A copy of the request for service letter received from DJL Summit, LLC is attached hereto as Exhibit 9.

22. Maps of the requested extension area, and supporting documentation, are attached hereto as Exhibit 10 and identify the following: (1) boundaries of the area with total acreage; (2) land ownership boundaries of each separately owned parcel within the

area and the acreage of each parcel; (3) the owner of each parcel within the area; (4) the municipal corporate limits that overlap or are within five miles of the area; (5) the service area of the Company's Mohave Water District, which is the only entity providing water service within one mile of the area; (6) the Bullhead City wastewater service area, which is the only entity providing wastewater service within one mile of the area; (7) the location of the proposed residential subdivision within the area, which is the only development proposed for the area; (8) the location of the water system within the area; and (9) the location of all parcels for which a copy of a request for service has been submitted.

23. A copy of the notice of application to be sent to the City Manager of BullheadCity is attached hereto as Exhibit 11.

24. A copy of the notice of application sent to Jorde Jeffrey 62.5 is attached hereto as Exhibit 12.

25. As of the date of filing of this Application, the Company had not received a written response from Jorde Jeffrey 62.5 to the notice of application described in Paragraph 24.

26. Copies of the Approval to Construct and the Company's Bullhead City Franchise Agreement are attached hereto as Exhibit 13. A copy of the Approval of Construction, and copies of all other municipal, county and state agency approvals required to construct or operate water facilities in the requested extension area will be provided to the Commission up receipt.

27. The table, below, identifies the estimated number of residential customers in the requested extension area to be served for each of the first five years of operation. No non-residential customers will be served in the requested extension area. Documentation to support the estimate is provided in the Preliminary Engineering Report attached hereto as Exhibit 4.

Year of	Number of Residential Customers	
Operation	Low	High
	Estimate	Estimate
1	2	3
2	4	6
3	6	9
4	8	12
5	10	14

28. Bullhead City is the wastewater service provider within its municipal corporate limits, and the requested extension area is located entirely within those limits as shown on Exhibit 10 attached hereto.

29. A copy of the letter from the City Manager of Bullhead City confirming that Bullhead City will provide wastewater service to the requested extension area, and a map of its wastewater service area boundaries, are attached hereto as Exhibit 14. Bullhead City is the only entity providing wastewater service within one mile of the requested extension area.

30. The Company has Best Management Practices tariffs for water conservation which describe the implementation of the following water conservation programs and practices that the Company will provide to the public and its customers and are attached as Exhibit 7 to this Application:

- Local Messaging and Advertising promote water conservation through bill inserts, emails and a webpage.
- Youth Education promote water conservation by increasing students' understanding of water resources and the need to conserve.
- New Homeowner Landscape Information promote water conservation by educating new customers about low water use landscaping.

1	• Residential Audits - provide customers with information and kits to identify	
2	water conservation opportunities at their residence.	
3	• Residential Interior Retrofit - provide customers with low water use plumbing	
4	fixtures for their residence.	
5	• Customer High Water Use Inquiry - assist with their inquiries and complaints	
6	regarding high water use.	
7	Customer High Water Use Notification – inform customers of abnormally	
8	high water use and provide information to promote water conservation.	
9	• Leak Detection - identify and repair leaks in the Company's water	
10	distribution system.	
11	• Meter Assessment - identify, repair or replace under-registering meters.	
12	• Water System Tampering – identify and eliminate tampering and	
13	unauthorized connections.	
14	31. In September 1995, Bullhead City and the Company entered into subcontract	
15	agreements that identify specific practices to assist Bullhead City in its efforts to enhance	
16	water conservation and efficiency measures. The programs listed in the subcontracts are as	
17	follows:	
18	• Restriction of the acreage of proposed turf or other intensive landscaping	
19	irrigated with potable water.	
20	• Restrictions on the size of proposed lakes, ponds, and other bodies of potable	
21	water.	
22	• An incentive program to use reclaimed water for turf and landscape irrigation	
23	as well as for lakes, ponds and other bodies of water.	
24	• A program designed to detect and eliminate leakage from the water	
25	distribution system.	
26		
	8	

1 Mandatory installation and use of low flow plumbing fixtures in new 2 residential and commercial construction. 3 An incentive program to retrofit existing homes and commercial buildings 4 with low flow plumbing fixtures. 5 A requirement that withdrawals of water from wells be measured with 6 appropriate devices. 7 32. Development of the requested extension area will not include parks, recreation areas, golf courses, greenbelts, ornamental lakes or other aesthetic water 8 9 features. 33. 10 Bullhead City delivers reclaimed water to the Laughlin Ranch golf course and 11 to several Bullhead City parks for irrigation. Bullhead City also delivers reclaimed water to 12 injection wells for groundwater replenishment. Reclaimed water will not be delivered for 13 use in the requested expansion area. 14 34. The Company has no plans for use of recharge facilities as the Company has 15 no reclaimed or excess water to recharge. 16 35. The Company has no plans to switch from water pumped from wells to direct use surface water. 17 18 36. A Cross Connection Backflow Tariff for the Mohave Water District is 19 attached hereto in Exhibit 7. The tariff is administratively approved for filing and became 20 effective on June 16, 2013. 21 37. A Curtailment Tariff for the Mohave Water District is attached hereto in 22 Exhibit 7. The tariff is administratively approved for filing and became effective on 23 October 24, 2007. 38. 24 The requested extension area is located within the Colorado River contract 25 service area of Bullhead City. For this reason, the Bullhead City 100-year water adequacy 26 designation covers the extension area. Attached hereto as Exhibit 15 is a list of water 9

providers designated by the Arizona Department of Water Resources as having an assured or adequate water supply. The list identifies Bullhead City (which includes the Company) as having an adequate water supply. 39. A copy of a request for a current compliance status report from ADEQ for each water system operated by the Company is attached hereto as Exhibit 16. 40. The Company does not seek to extend the Mohave Water District CC&N into any areas other than the properties identified in this Application. 41. A copy of the water use data sheet for the water system being extended is attached hereto as Exhibit 17. 42. The notarized signature of management contact Peter M. Ewen, signing on behalf of the Company, is attached as Exhibit 18 to this Application.

1	WHEREFORE, the Company respectfully requests that the Commission:		
2	(1) Approve its Application, after notice and opportunity to be heard, in accordance		
3	with A.A.C. R14-2-410(C);		
4	(2) Grant the Company additional relief as the Commission deems just and proper.		
5	RESPECTFULLY SUBMITTED this 14 th day of October, 2020.		
6	EPCOR WATER ARIZONA INC.		
7			
8	Incor D. Collegen M. M.M.		
9	Jason D. Gellman 2355 West Pinnacle Peak Road, Suite 300 Phoenix, AZ 85027		
10	Attorney for EPCOR Water Arizona Inc.		
11	Copies of the foregoing delivered		
12	Electronically this 14 ^h day of October, 2020, with;		
13	Docket Control		
14	Arizona Corporation Commission 1200 W. Washington Street		
15 16	Phoenix, Arizona 85007		
10			
17			
19			
20			
20			
22			
22			
23			
25			
26			
	11		

1	
2	Jane Rodda, Esq. Chief Administrative Law Judge
3	Hearing Division Arizona Corporation Commission
4	1200 W. Washington Street Phoenix, Arizona 85007
5	Robin R. Mitchell, Esq.
6	Legal Division Chief Counsel/Division Director Arizona Corporation Commission 1200 W. Washington Street
7	Phoenix, Arizona 85007
8	Elijah Abinah Director, Utilities Division
9	Arizona Corporation Commission 1200 W. Washington Street
10	Phoenix, Arizona 85007
11	
12	N
13	
14	
15	
16	
17	
18	
19	
20	
21	
22	
23	
24 25	
25 26	
26	12
	.12

1		<u>Exhibits</u>
2	Exhibit 1	Company Officers and Directors
3	Exhibit 2	Certificate of Good Standing
4 5	Exhibit 3	Legal Description – Extension Area
6	Exhibit 4	Preliminary Engineering Report
7	Exhibit 5	Estimated Total Construction Costs
8	Exhibit 6	Financial Statement
9 10	Exhibit 7	Mohave Water District Tariffs
11	Exhibit 8	Estimated Annual Operating Revenue and Expenses
12	Exhibit 9	Request for Service Letter
13	Exhibit 10	Maps of Requested Extension Area
14 15	Exhibit 11	Bullhead City Notice of Application
16	Exhibit 12	Jorde Jeffrey 62.5 Notice of Application
17	Exhibit 13	Agency Approvals
18	Exhibit 14	Bullhead City Wastewater Service Letter
19 20	Exhibit 15	List of Designated Providers
21	Exhibit 16	ADEQ Compliance Status Reports
22	Exhibit 17	Water Use Data Sheet
23	Exhibit 18	Affidavit
24		
25		
26		13
		15

Exhibit 1 Company Officers and Directors

2020 ANNUAL REPORT

ENTITY INFORMATION

ENTITY NAME:	EPCOR WATER ARIZONA INC.
ENTITY ID:	00420990
ENTITY TYPE:	Domestic For-Profit (Business) Corporation
CHARACTER OF BUSINESS:	UTILITIES
AUTHORIZED SHARES:	Share Class: COMMON Share Series: Share Total: 600000
ISSUED SHARES:	Share Class: 104576 Share Series: N/A Share Total: 104576

STATUTORY AGENT INFORMATION

STATUTORY AGENT NAME:	C T CORPORATION SYSTEM
PHYSICAL ADDRESS:	3800 N CENTRAL AVE SUITE 460, PHOENIX, AZ 85012
MAILING ADDRESS:	3800 N CENTRAL AVE SUITE 460 , PHOENIX, AZ 85012

KNOWN PLACE OF BUSINESS

Att: THOMAS A. LOQUVAM, 2355 W PINNACLE PEAK RD SUITE 300 , PHOENIX, AZ 85027

PRINCIPAL OFFICE ADDRESS

PRINCIPAL INFORMATION

Director: GREGORY BARBER - 2355 W PINNACLE PEAK RD #300, PHOENIX, AZ, 85027, USA - - Date of Taking Office: 12/11/2017

Director: JOSEPH GYSEL - 2355 W PINNACLE PEAK RD #300, PHOENIX, AZ, 85027, USA - - Date of Taking Office: 02/01/2012

Other Officer: GREGORY BARBER - 2355 W PINNACLE PEAK RD SUITE 300, PHOENIX, AZ, 85027, USA - - Date of Taking Office: 04/10/2018

Other Officer: JASON GELLMAN - 2355 W PINNACLE PEAK RD SUITE 300, PHOENIX, AZ, 85027, USA - - Date of Taking Office: 12/31/2019

President: JOSEPH GYSEL - 2355 W PINNACLE PEAK RD #300, PHOENIX, AZ, 85027, USA - - Date of Taking Office: 02/01/2012

Secretary: THOMAS A. LOQUVAM - 2355 W PINNACLE PEAK RD SUITE 300, PHOENIX, AZ, 85027, USA - kstanley@epcor.com - Date of Taking Office: 12/31/2019

Shareholder: EPCOR USA INC. - 2355 W PINNACLE PEAK ROAD, SUITE 300, PHOENIX, AZ, 85027, USA - - Date of Taking Office: 12/31/9999

Treasurer: GREGORY BARBER - 2355 W PINNACLE PEAK RD SUITE 300, PHOENIX, AZ, 85027, USA - - Date of Taking Office: 04/10/2018

SIGNATURE

Secretary: THOMAS A. LOQUVAM - 01/20/2020

Exhibit 2 Certificate of Good Standing

STATE OF ARIZONA



Office of the CORPORATION COMMISSION

CERTIFICATE OF GOOD STANDING

I, the undersigned Executive Director of the Arizona Corporation Commission, do hereby certify that:

EPCOR WATER ARIZONA INC.

ACC file number: 00420990

was incorporated under the laws of the State of Arizona on 12/30/1949;

That all annual reports owed to date by said corporation have been filed or delivered for filing, and all annual filing fees owed to date have been paid; and

That, according to the records of the Arizona Corporation Commission, said corporation is in good standing in the State of Arizona as of the date this Certificate is issued.

This Certificate relates only to the legal existence of the above named entity as of the date this Certificate is issued, and is not an endorsement, recommendation, or approval of the entity's condition, business activities, affairs, or practices.



IN WITNESS WHEREOF. I have hereunto set my hand, affixed the official seal of the Arizona Corporation Commission, and issued this Certificate on this date: 09/21/2020

Matthew Neubert, Executive Director

Exhibit 3 Legal Description – Extension Area

EPCOR CC&N EXPANSION THE SUMMIT AT LAUGHLIN RANCH

LEGAL DESCRIPTION

A PORTION OF SECTION 9, TOWNSHIP 20 NORTH, RANGE 21 WEST OF THE GILA AND SALT RIVER BASE AND MERIDIAN, MOHAVE COUNTY, ARIZONA AND MORE PARTICULARLY DESCRIBED AS FOLLOWS:

COMMENCING AT THE NORTHEAST CORNER OF SECTION 9, TOWNSHIP 20 NORTH, RANGE 21 WEST, THENCE ALONG THE EAST LINE OF SAID SECTION 9 SOUTH 00 DEGREES 20 MINUTES 48 SECONDS WEST, A DISTANCE OF 846.09 FEET, TO THE POINT OF BEGINNING;

THENCE CONTINUING ALONG THE EAST LINE OF SAID SECTION 9 SOUTH 00 DEGREES 20 MINUTES 48 SECONDS WEST A DISTANCE OF 756.40 FEET,

THENCE DEPARTING SAID EAST LINE NORTH 87 DEGREES 46 MINUTES 28 SECONDS WEST A DISTANCE OF 392.98 FEET TO A POINT ON THE EASTERLY RIGHT-OF-WAY LINE OF SIDEWHEEL DRIVE AS RECORDED IN LAUGHLIN RANCH TRACT 5134 UNIT 3 AT RECEPTION NO. 2005-016596,

THENCE ALONG THE EASTERLY AND NORTHERLY RIGHT-OF-WAY LINE OF SAID SIDEWHEEL DRIVE THE FOLLOWING COURSES:

THENCE WITH A NON-TANGENT CURVE TURNING TO THE LEFT WITH AN ARC LENGTH OF 6.11 FEET, CONCAVE SOUTHWESTERLY WITH A RADIAL LINE THAT BEARS SOUTH 47 DEGREES 57 MINUTES 19 SECONDS WEST, HAVING A RADIUS OF 314.00 FEET,

THENCE ALONG SAID CURVE WITH A CENTRAL ANGLE OF 01 DEGREES 06 MINUTES 54 SECONDS, TO A REVERSE CURVE TURNING TO THE RIGHT WITH AN ARC LENGTH OF 19.35 FEET, CONCAVE EASTERLY HAVING A RADIUS OF 20.00 FEET,

THENCE ALONG SAID CURVE WITH A CENTRAL ANGLE OF 55 DEGREES 25 MINUTES 11 SECONDS, TO A REVERSE CURVE TURNING TO THE LEFT WITH AN ARC LENGTH OF 31.48 FEET, CONCAVE WESTERLY HAVING A RADIUS OF 50.00 FEET,

> LN 2020 01-08-20 ENA/DNA PAGE 1 OF 4

THENCE ALONG SAID CURVE WITH A CENTRAL ANGLE OF 36 DEGREES 04 MINUTES 35 SECONDS, TO A REVERSE CURVE TURNING TO THE RIGHT WITH AN ARC LENGTH OF 22.97 FEET, CONCAVE EASTERLY HAVING A RADIUS OF 20.00 FEET, THENCE ALONG SAID CURVE WITH A CENTRAL ANGLE OF 65 DEGREES 47 MINUTES 45 SECONDS,

THENCE NORTH 48 DEGREES 01 MINUTES 14 SECONDS WEST A DISTANCE OF 28.00 FEET,

THENCE WITH A NON-TANGENT CURVE TURNING TO THE LEFT WITH AN ARC LENGTH OF 5.51 FEET, CONCAVE SOUTHEASTERLY WITH A RADIAL LINE THAT BEARS SOUTH 48 DEGREES 01 MINUTES 14 SECONDS EAST, HAVING A RADIUS OF 294.00 FEET,

THENCE ALONG SAID CURVE WITH A CENTRAL ANGLE OF 01 DEGREES 04 MINUTES 24 SECONDS, TO A REVERSE CURVE TURNING TO THE RIGHT WITH AN ARC LENGTH OF 19.89 FEET, CONCAVE NORTHERLY HAVING A RADIUS OF 20.00 FEET,

THENCE ALONG SAID CURVE WITH A CENTRAL ANGLE OF 56 DEGREES 58 MINUTES 22 SECONDS, TO A REVERSE CURVE TURNING TO THE LEFT WITH AN ARC LENGTH OF 33.70 FEET, CONCAVE SOUTHERLY HAVING A RADIUS OF 50.00 FEET,

THENCE ALONG SAID CURVE WITH A CENTRAL ANGLE OF 38 DEGREES 37 MINUTES 14 SECONDS, TO A REVERSE CURVE TURNING TO THE RIGHT WITH AN ARC LENGTH OF 19.35 FEET, CONCAVE NORTHERLY HAVING A RADIUS OF 20.00 FEET,

THENCE ALONG SAID CURVE WITH A CENTRAL ANGLE OF 55 DEGREES 25 MINUTES 11 SECONDS, TO A REVERSE CURVE TURNING TO THE LEFT WITH AN ARC LENGTH OF 24.67 FEET, CONCAVE SOUTHERLY HAVING A RADIUS OF 314.00 FEET,

THENCE ALONG SAID CURVE WITH A CENTRAL ANGLE OF 04 DEGREES 30 MINUTES 07 SECONDS,

LN 2020 01-08-20 ENA/DNA PAGE 2 OF 4 THENCE WITH A COMPOUND CURVE TURNING TO THE LEFT WITH AN ARC LENGTH OF 194.50 FEET, CONCAVE SOUTHERLY HAVING A RADIUS OF 554.00 FEET,

THENCE ALONG SAID CURVE WITH A CENTRAL ANGLE OF 20 DEGREES 06 MINUTES 57 SECONDS,

THENCE NORTH 89 DEGREES 56 MINUTES 23 SECONDS WEST A DISTANCE OF 136.71 FEET,

THENCE DEPARTING THE RIGHT-OF-WAY OF SAID SIDEWHEEL DRIVE NORTH 00 DEGREES 03 MINUTES 37 SECONDS EAST A DISTANCE OF 128.86 FEET,

THENCE SOUTH 89 DEGREES 31 MINUTES 29 SECONDS EAST A DISTANCE OF 395.16 FEET,

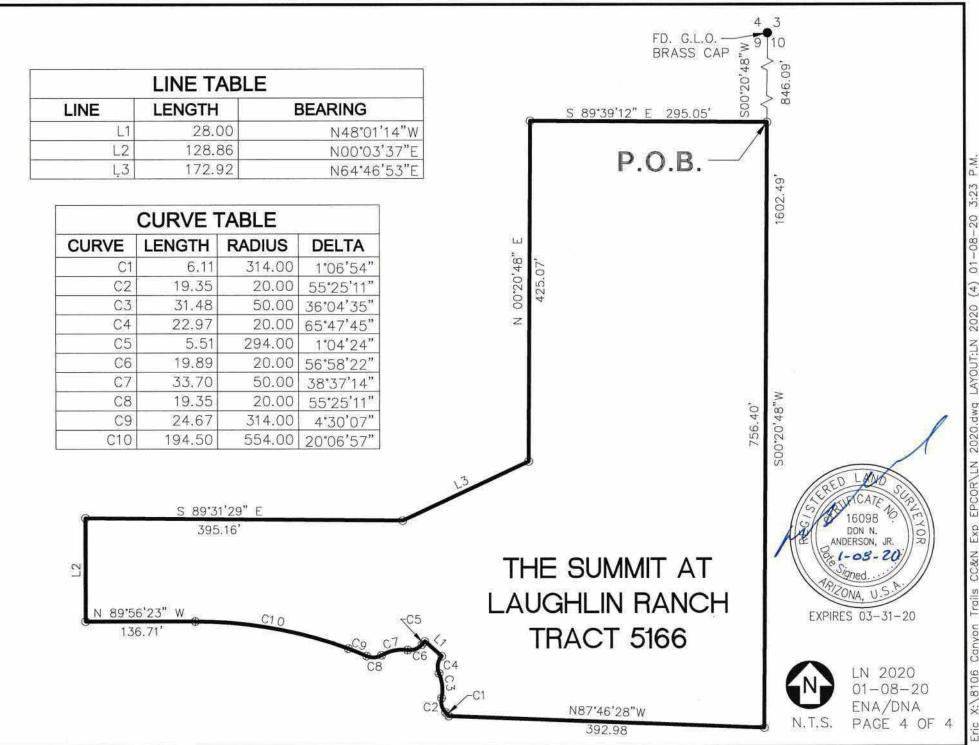
THENCE NORTH 64 DEGREES 46 MINUTES 53 SECONDS EAST A DISTANCE OF 172.92 FEET,

THENCE NORTH 00 DEGREES 20 MINUTES 48 SECONDS EAST A DISTANCE OF 425.07 FEET,

THENCE SOUTH 89 DEGREES 39 MINUTES 12 SECONDS EAST A DISTANCE OF 295.05 FEET, TO THE POINT OF BEGINNING,

HAVING AN AREA OF 7.27 ACRES MORE OR LESS.

LN 2020 01-08-20 ENA/DNA PAGE 3 OF 4



01-08-20 (4) LAYOUT:LN 2020 2020.dwg X:\8106 Canyon Trails CC&N Exp EPCOR\LN Eric

Exhibit 4 Preliminary Engineering Report

THE SUMMIT AT LAUGHLIN RANCH

A PORTION OF SECTION 9, TOWNSHIP 20 NORTH, RANGE 21 WEST OF THE GILA AND SALT RIVER BASE AND MERIDIAN, MOHAVE COUNTY, ARIZONA

PROJECT NO. 8106

PRELIMINARY ENGINEERING REPORT FOR CC&N EXTENSION

FEBRUARY 2020

Prepared by: ANDERSON - NELSON, INC. 4143 NORTH 12TH STREET, SUITE 200 PHOENIX, ARIZONA 85014 PHONE (602) 273-1850 FAX (602) 273-0264



1.0 INTRODUCTION

This Preliminary Engineering Report will cover the items and information required by EPCOR Water Arizona Inc. (EPCOR) for a Certificate of Convenience and Necessity (CC&N) extension for the requested inclusion of an area for water service. The area is located in Section 9, Township 20 North, Range 21 West, G. & S.R.B. & M., within Bullhead City, Mohave County, Arizona. The proposed CC&N extension area is 7.27 acres and consists of The Summit at Laughlin Ranch Tract 5166 development (The Summit). The Summit is a single-family residential development with 14 proposed lots. The water system for The Summit is a proposed 8-inch waterline connecting to an existing 8-inch stub, constructed as part of the Laughlin Ranch Unit 3 Tract 5134 development (LR Unit 3), and four meter services located off of the existing 12-inch waterline located in LR Unit 3. LR Unit 3 is located within EPCOR's current CC&N area.

2.0 LEGAL DESCRIPTION AND OWNERSHIP

Refer to the legal description and exhibit of the requested service area located in Appendix A. The Summit is 7.27 acres in area and currently has two owners. DJL Summit LLC owns the north 5.81 acres and Jorde Jeffrey 62.5 owns the south 1.46 acres with the dividing line being the centerline of the proposed roadway for the development. Refer to Appendix A for a map showing the current ownership of The Summit.

3.0 WATER FACILITIES AND COST

The proposed water facilities for The Summit consists of 440 feet of 8-inch PVC pipe and associated appurtenances located in Summit Way that ties into and 8-inch stub located off of the existing 12-inch PVC waterline in Sidewheel Drive. Refer to Appendix B for the water plans for The Summit. The estimated cost for the construction of the water facilities for The Summit is \$39,031.47. Refer to Appendix B for the engineer's construction cost estimate for the water facilities of The Summit. The construction cost of the water facilities will be financed through developer's advances in aid of construction for the on-site water distribution system and developer's contribution in aid of construction for the off-site water system. Developers' advances in aid of construction will be subject to refund from EPCOR to the developer per Arizona Administrative Code R14-2-406.

4.0 CONSTRUCTION TIMELINE

At the time of this report, all of the water facilities for The Summit have been constructed and installed except for the individual lot meters.

5.0 MAPS OF PROPOSED SERVICE AREA

The Summit is the only proposed development in the proposed service area. Refer to Appendix B for the final plat of The Summit. The proposed service area is located within Bullhead City corporate limits. All area adjacent to Bullhead City corporate limits is unincorporated County land. Refer to Appendix B for the Municipality Corporate Limits Exhibit map showing a five-mile radius boundary from the proposed service area and Bullhead City corporate limits. Three of the 14 lot service lines for The Summit were installed as part of LR Unit 3, but no meters were installed at that time. Refer to the water plan in Appendix B for three existing service line locations.

6.0 ESTIMATED WATER SERVICE CUSTOMERS

The Summit consists of 14 single-family residential custom home lots. The proposed service area will not contain any commercial, industrial, or irrigation customers. The developers are estimating the sell and construction of two to three lots per year. Over a five-year period, the number of residential customers expressed as single-family dwelling units is as follows:

Year of	No. of Single-Family Dwelling Units		
Operation	Low Estimate	High Estimate	
1	2	3	
2	4	6	
3	6	9	
4	8	12	
5	10	14	

7.0 WASTEWATER SERVICE PROVIDER

The City of Bullhead City provides all wastewater service within Bullhead City corporate limits. The proposed water service area is within Bullhead City corporate limits. Refer to Appendix B for the Municipality Corporate Limits Exhibit which shows Bullhead City corporate limits which is the extent of the City of Bullhead City wastewater service area.

8.0 <u>AESTHETIC WATER FEATURES</u>

The proposed service area will not contain parks, recreation areas, golf courses, greenbelts, ornamental lakes, or other aesthetic water features.

9.0 ASSURED OR ADEQUATE WATER SUPPLY

Refer to Appendix C for a copy of the Assured or Adequate Water Supply List from Arizona Department of Water Resources

APPENDIX A

LEGAL DESCRIPTION & OWNERSHIP MAP

EPCOR CC&N EXPANSION THE SUMMIT AT LAUGHLIN RANCH

LEGAL DESCRIPTION

A PORTION OF SECTION 9, TOWNSHIP 20 NORTH, RANGE 21 WEST OF THE GILA AND SALT RIVER BASE AND MERIDIAN, MOHAVE COUNTY, ARIZONA AND MORE PARTICULARLY DESCRIBED AS FOLLOWS:

COMMENCING AT THE NORTHEAST CORNER OF SECTION 9, TOWNSHIP 20 NORTH, RANGE 21 WEST, THENCE ALONG THE EAST LINE OF SAID SECTION 9 SOUTH 00 DEGREES 20 MINUTES 48 SECONDS WEST, A DISTANCE OF 846.09 FEET, TO THE POINT OF BEGINNING;

THENCE CONTINUING ALONG THE EAST LINE OF SAID SECTION 9 SOUTH 00 DEGREES 20 MINUTES 48 SECONDS WEST A DISTANCE OF 756.40 FEET,

THENCE DEPARTING SAID EAST LINE NORTH 87 DEGREES 46 MINUTES 28 SECONDS WEST A DISTANCE OF 392.98 FEET TO A POINT ON THE EASTERLY RIGHT-OF-WAY LINE OF SIDEWHEEL DRIVE AS RECORDED IN LAUGHLIN RANCH TRACT 5134 UNIT 3 AT RECEPTION NO. 2005-016596,

THENCE ALONG THE EASTERLY AND NORTHERLY RIGHT-OF-WAY LINE OF SAID SIDEWHEEL DRIVE THE FOLLOWING COURSES:

THENCE WITH A NON-TANGENT CURVE TURNING TO THE LEFT WITH AN ARC LENGTH OF 6.11 FEET, CONCAVE SOUTHWESTERLY WITH A RADIAL LINE THAT BEARS SOUTH 47 DEGREES 57 MINUTES 19 SECONDS WEST, HAVING A RADIUS OF 314.00 FEET,

THENCE ALONG SAID CURVE WITH A CENTRAL ANGLE OF 01 DEGREES 06 MINUTES 54 SECONDS, TO A REVERSE CURVE TURNING TO THE RIGHT WITH AN ARC LENGTH OF 19.35 FEET, CONCAVE EASTERLY HAVING A RADIUS OF 20.00 FEET,

THENCE ALONG SAID CURVE WITH A CENTRAL ANGLE OF 55 DEGREES 25 MINUTES 11 SECONDS, TO A REVERSE CURVE TURNING TO THE LEFT WITH AN ARC LENGTH OF 31.48 FEET, CONCAVE WESTERLY HAVING A RADIUS OF 50.00 FEET,

> LN 2020 01-08-20 ENA/DNA PAGE 1 OF 4

THENCE ALONG SAID CURVE WITH A CENTRAL ANGLE OF 36 DEGREES 04 MINUTES 35 SECONDS, TO A REVERSE CURVE TURNING TO THE RIGHT WITH AN ARC LENGTH OF 22.97 FEET, CONCAVE EASTERLY HAVING A RADIUS OF 20.00 FEET, THENCE ALONG SAID CURVE WITH A CENTRAL ANGLE OF 65 DEGREES 47 MINUTES 45 SECONDS,

THENCE NORTH 48 DEGREES 01 MINUTES 14 SECONDS WEST A DISTANCE OF 28.00 FEET,

THENCE WITH A NON-TANGENT CURVE TURNING TO THE LEFT WITH AN ARC LENGTH OF 5.51 FEET, CONCAVE SOUTHEASTERLY WITH A RADIAL LINE THAT BEARS SOUTH 48 DEGREES 01 MINUTES 14 SECONDS EAST, HAVING A RADIUS OF 294.00 FEET,

THENCE ALONG SAID CURVE WITH A CENTRAL ANGLE OF 01 DEGREES 04 MINUTES 24 SECONDS, TO A REVERSE CURVE TURNING TO THE RIGHT WITH AN ARC LENGTH OF 19.89 FEET, CONCAVE NORTHERLY HAVING A RADIUS OF 20.00 FEET,

THENCE ALONG SAID CURVE WITH A CENTRAL ANGLE OF 56 DEGREES 58 MINUTES 22 SECONDS, TO A REVERSE CURVE TURNING TO THE LEFT WITH AN ARC LENGTH OF 33.70 FEET, CONCAVE SOUTHERLY HAVING A RADIUS OF 50.00 FEET,

THENCE ALONG SAID CURVE WITH A CENTRAL ANGLE OF 38 DEGREES 37 MINUTES 14 SECONDS, TO A REVERSE CURVE TURNING TO THE RIGHT WITH AN ARC LENGTH OF 19.35 FEET, CONCAVE NORTHERLY HAVING A RADIUS OF 20.00 FEET,

THENCE ALONG SAID CURVE WITH A CENTRAL ANGLE OF 55 DEGREES 25 MINUTES 11 SECONDS, TO A REVERSE CURVE TURNING TO THE LEFT WITH AN ARC LENGTH OF 24.67 FEET, CONCAVE SOUTHERLY HAVING A RADIUS OF 314.00 FEET,

THENCE ALONG SAID CURVE WITH A CENTRAL ANGLE OF 04 DEGREES 30 MINUTES 07 SECONDS,

LN 2020 01-08-20 ENA/DNA PAGE 2 OF 4 THENCE WITH A COMPOUND CURVE TURNING TO THE LEFT WITH AN ARC LENGTH OF 194.50 FEET, CONCAVE SOUTHERLY HAVING A RADIUS OF 554.00 FEET,

THENCE ALONG SAID CURVE WITH A CENTRAL ANGLE OF 20 DEGREES 06 MINUTES 57 SECONDS,

THENCE NORTH 89 DEGREES 56 MINUTES 23 SECONDS WEST A DISTANCE OF 136.71 FEET,

THENCE DEPARTING THE RIGHT-OF-WAY OF SAID SIDEWHEEL DRIVE NORTH 00 DEGREES 03 MINUTES 37 SECONDS EAST A DISTANCE OF 128.86 FEET,

THENCE SOUTH 89 DEGREES 31 MINUTES 29 SECONDS EAST A DISTANCE OF 395.16 FEET,


THENCE NORTH 64 DEGREES 46 MINUTES 53 SECONDS EAST A DISTANCE OF 172.92 FEET,

THENCE NORTH 00 DEGREES 20 MINUTES 48 SECONDS EAST A DISTANCE OF 425.07 FEET,

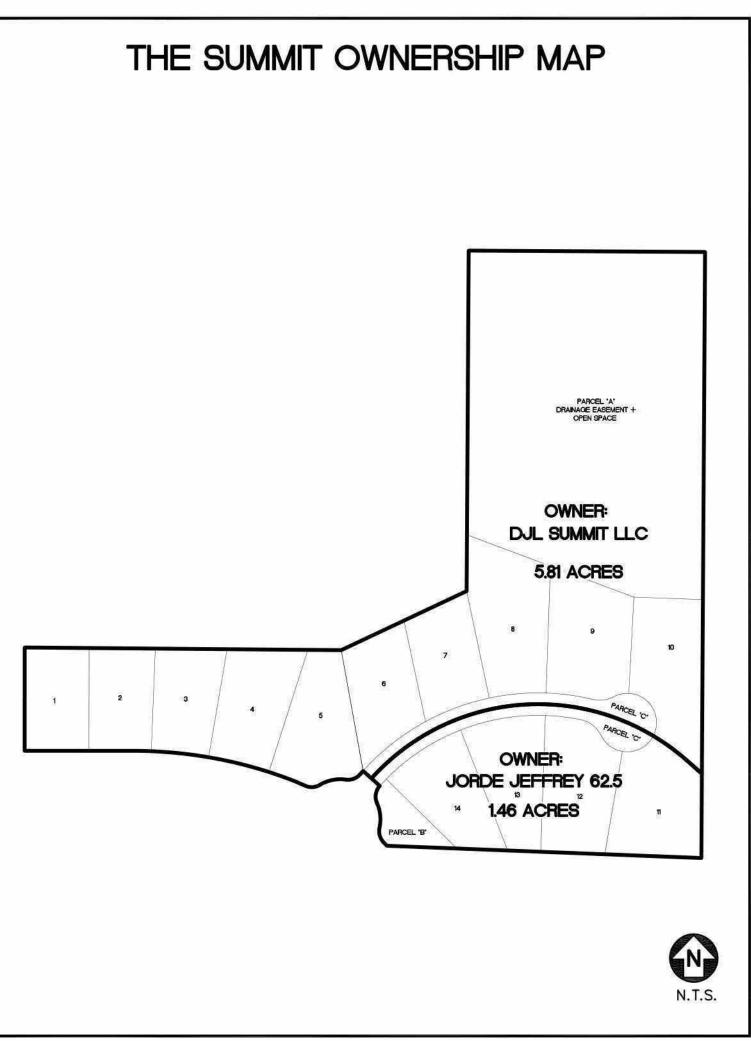
THENCE SOUTH 89 DEGREES 39 MINUTES 12 SECONDS EAST A DISTANCE OF 295.05 FEET, TO THE POINT OF BEGINNING,

HAVING AN AREA OF 7.27 ACRES MORE OR LESS.

LN 2020 01-08-20 ENA/DNA PAGE 3 OF 4



01-08-20 (4) LAYOUT:LN 2020 2020.dwg X:\8106 Canyon Trails CC&N Exp EPCOR\LN Eric



APPENDIX B

WATER PLANS, MAPS, & COST ESTIMATES

The Summit at Laughlin Ranch, Tract 5166

A PORTION OF SECTION 9, TOWNSHIP 20 NORTH, RANGE 21 WEST

OF THE GILA AND SALT RIVER MERIDIAN, MOHAVE COUNTY, ARIZONA

GENERAL NOTES

THE CONTRACTOR IS RESPONSIBLE FOR OBTAINING THE CORRECT PERMITS FROM THE RESPONSIBLE GOVERNMENT AGENCY, ALL CONSTERUCTION WILL BE INSPECTED BY THE CONMUNITY EDUCOMMENT DEPARTMENT, JUNEDICTION TOY ALL OFFSITE CONSTITUCTION IN THE PUBLIC RIGHT-OF-WAY IS INSPECTED BY THE SULHEAD COTY PUBLIC WORKS DEPARTMENT.

2. THE CONTRACTOR SHALL COMPLY WITH ALL PROVISIONS FOR TRAFFIC CONTROL AND BARRICADING AS PER THE CITY OF BULLHEAD CITY TRAFFIC BARRICADE MANUAL.

3. EACK-FLL AND COMPACTION WITHIN CITY OF BULLHEAD CITY RIGHTS-OF-WAY SHALL BE IN ACCORDANCE AITH CITY OF BULLHEAD CITY STANDARDS.

4. THE CONTRCISE ALL UNCOVER ALL EXSTING LINES BEING TED INTO TO VERIFY THER LOCATOR. THE CONTRACTOR WILL LOCATE OF HAVE LOCATED ALL EXISTING UNDERBREUND UTURES (ELECTRIC, TELEPHONE, PIPE), HE, ECO, AND STRUCTURES IN ADVANCE OF CONSTRUCTION AND WILL ELIVINITIE ALL CONFLICTS PRORE TO STAFT OF CONSTRUCTION.

5. LOCATION OF ALL VALVES MUST BE RETERENCED AT ALL TIMES BY THE CONTRACTOR CURING CONSTRUCTION.

6. THE CONTRACTOR SHALL KEEP SUITABLE EQUIPMENT ON HAND AT THE JOB STE FOR MUNTANING DUST CONTROL, AND SHALL CONTROL DUST AS DIRECTED BY THE ENGINEER.

7. THE CONTRACTOR SHALL PROVIDE ADECUATE MEANS FOR CLEANING TRUCKS AND/OR OT-ERE EQUIPARTY OF MUD PRIOR TO ENTERING PUBLIC STREETS, ALLAY DUST, AND TAKE MANTSER MEASURES ARE VECESSARY TO INSURE THAT THE ROACS ARE MANITAINED IN A CLEAN, NUD AND DUST FREE CONTINUES AT ALL TINES.

WATER/SEWER SEPARATION MUST CONFORM TO ARIZONA ADMINISTRATIVE CODE (AAC) P18-9-811 (LATEST REMSICH)

9. THE CONTRACTOR IS TO CONTRACT THE ENGINEER PRIOR TO CONSTRUCTION IF A CONFLICT OR DISCREPANCY S FOUND IN THESE PLANS

10. ALL WORK SHALL BE IN ACCORDANCE WITH MARICORA ASSOCIATION OF COVERIMENTS STANDARD SPECIFICATIONS AND DETAILS UNLESS OTHERWISE STATED ON PLANS.

11. ACCORDANCE WITH ARIZONA ADMINISTRATIVE CODE (MC) 818-1-119, ML MATERALS ADDED AFTER ANUARY 1, 1935 WHICH COMES NTO CONTACT WITH DRINKIG WATER SHALL CONFORM TO ANTIONAL SEMITATION FOUNDATION STANDARDS 60 AND E1.

12. AL WATER LIVES SHALL BE SEPARATED FROM SEVER LIVES FER R-18-9-11 (SEVER RULES) AND R-18-4-502.C (DRINKING WATER RULES).

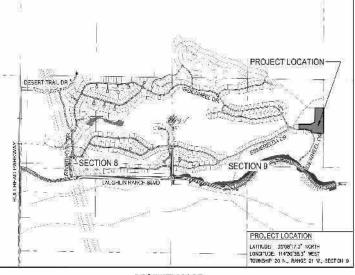
13. ALL WATER LINES SHALL BE DISINFECTED ACCORDING TO ADEQ BULLETIN $N_{\rm O}$ 8 or AWWA C-851-92.

14. AL WATER LINES SHALL BE LEAKAGE TESTED ACCORDING TO ADEQ BULLETIN No. 10, PART 7, 2 AND AWAA C-800-93 FOR DP CR 0305-94 FOR PVC.

INSTALL VACULM AR RELEASE AT ALL HICH POINTS IN THE DISTRIBUTION SYSTEM PER ADEQ ENGNEERING BULLETIN No. 10, PART 7.D.3.

16. AL FITTINGS INCLUDING TEES, VALVES, BENDS, HYDRANIS ETC. TO BE RESTRAINED WITH EPOCR APPROVED MECHANICAL JOINT RESTRAINTS WITH LENGTHS FER & 4.3, 303





VICINITY MAP

SHEETINDEX 441 (Scholle), 1973

15	DOVEN SHEEP
2 - 3	NOTES & GETAL
	Section of the section of the

WATER FLAN SHEET a.



1 EA

23 S.F.

418 RELEASE VALVE

SAWOUT AREA

SAFETY NOT CE TO CONTRACTOR

USH ETHNOLOGINAL ACCOMPANY ACCOMPTION CONSTRUCTION PRACTICES, THE CONTRACTOR IN ACCOMPANCE WITH GENERAL PRACTICE CONTRACTOR WILL BE SUBLY AND COMPLETELY RESPONSIBLE FOR CONTRIDUC OF THE VORS TE INCLUDING SAFETY OF ALL PERSONS AND PROPERTY JURIC PERFORMACE OF THE VORS THE REQUERTION IN LIPPLY CONTRACTORS IN ANY REPORT OF THE INTER OF TO NORMAL WORKING HOLPS THE DLT OF THE STOREER TO CONDUCT CONSTRUCTION REVIEW OF THE CAR TACTOR'S PERFORMANCE IS NOT INTENDED TO INCLUDE REVIEW OF THE ADEQUACY OF THE CONTRACTOR'S SAFETY MEASURES, IN, ON, OR NEAR THE CONSTRUCTION STE

ENGINEERS NOTICE TO CONTRACTOR

ENGINEE 'S INDITICE TO COM LANDTON' THE EXISTING WID CONTING ANY UNDERGRAMMO UTILITY PIPES OR STRUCTURES SHOWN ON THESE DRAMMOS AND CONTINUE ACCOUNT IN THE SECTION OF THE SESTION OF MAILEDOC TIMES ACCOUNT IN THE SECTION OF THE SECTION OF THE EXISTING OF MAILEDOC TIMES ACCOUNT IN THE SECTION OF THE SECTION LOCATION ON THESE FRAMMINIS, THE CONTRACTOR IS REQUIRED TO TAKE DUE PRECAUTIONARY MEASURES TO PROTECT THE UTILITY TURES SHOWN, AND ALL OTHER LIPES IN TO OF RECORD OR NOT SHOWN ON THESE FRAMMINIS BY VERIFICATION OF THER LICATION IN THE PIELD FRAME IN THE UNDITIES SHOWN ON THESE FRAME ARE TO MIRPONITION TO THEME CONTON. THE GUINTIES SHOWN ON THESE FRAME ARE TO MIRPONITION.

F.E.M.A. REQUIREMENTS

PROPERTY IS LOGATED IN ZONE "X" AS DEPICTED ON THE FIRM COMMUNITY PANEL NUMBER 04015C44695 (MAP REMISED NOVEMBER 18,

BENCHMARK

DELECTIONARY STHE GLO. ERASS CAP AT THE SOUTH QUAPTER CORNER OF SECTION B. TOWNSHP 20. NOTTH, RANCE 21. WEST OF THE GLA AND SAUT RIVER BASE AND MERIDAM. THE ELEVATION OF THE TOP OF THE BASES CAP IS TOTLAS FEET (DESERT FOOTHLLS DATUM).

CITY OF BULLHEAD CITY DATUM FOR THIS BRASS CAP ELEVATION = 1011.56 FEET.

EASIS OF BEARING

THE BASIS OF FEARING FOR THIS PLAT IS THE LINE BETWEEN THE INCRIMINAST CONNER AND THE LAST GUARATER COMMER OF SECTION & DOWNSHIP 20 NORTH, RMACE 21 WEST OF THE GUA AND SALT AND PARE PARE AND MESTIDAH. THE BEARING OF THE UNIX, BETHERN THE TWO GLO.

PROJECT OWNERS

DCN N. ANDERSON P.E. NO. 11289 R.L.S. NO. 16098 APN 213-75-016, 213-75-017 & 213-75-020

D.L. SUMMIT LLC C/O DON LAUGHUN PWB SOO 1650 CASING DR LAUGHUN, NV 99029

APN 213-75-015

JEFFREY JORCE 62.5 P.O.BOX 2140 C.C.VIS. NW 89101 P-KNE: (515) 625-5784 EMAIL: N/A

WATER SYSTEM OWNER

PHONE: (602) 273-1850 EWALL ENAMANCERSON-NELSON COM

EPCOR WATER ARIZONA INC. 2355 WEST PINNACLE PEAK ROAD SLITE \$300 PHOENIX, AZ 85027

PROJECT ENGINEER

ANDERSON-NELSON, INC. 4143 N. 1201 STREET PHOENIX, AZ 85014





EPCOR WATER PROJECT MANAGER Steve Brooks Steve Brooks Office: (823) 445-2447 Fax: (823) 587-1044 e-moit: sbrooks@eccor.com

DATE

APPROVALS

EPCOR WATER COMPANY DATE

WOHAVE COUNTY CEVELOPMENT SERVICES

WATER/SEWER "AS BUILT' CERTIFICATION



PLAN 4 WATER P

0

õ

-

in

ъ

Tra(

anch.

Ŕ

aughlin

ummit

S

Φ

C

F

St, Suite 2 one 8501 73-1850

4143 N. 12th St Phoenix, Arizon (602) 273 Builhead Gly: AC 1

Inc. at-Hydrology

ίuο,


Nels(ans - Subdivision

1 at

nderson reening - Surveying - Sile Gradi Construction Manag

Englis




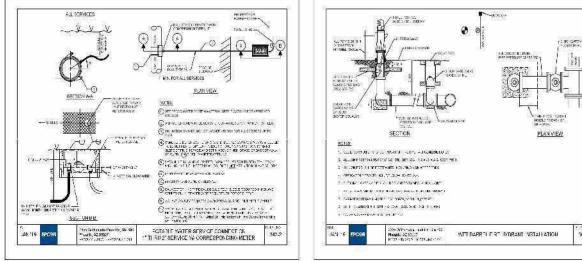


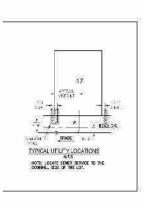
OLL THE NUMBER OF 1800 STAKE-IT 800 762-534 KOUTSIDE MARCORY, COURS SHEET 2 OF

4


PROLA 7981.0

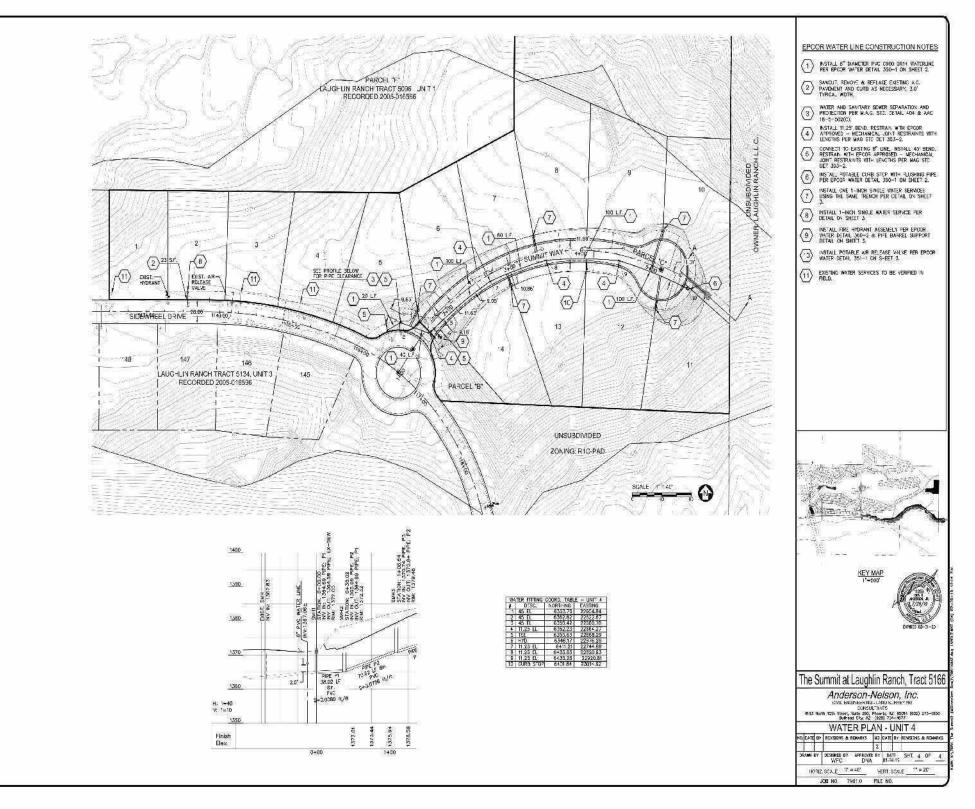






363.2





ANDERSON-NELSON, INC. ENGINEERING DEPARTMENT CONSTRUCTION ESTIMATE

X Preliminary


Project No. 7981

Summit at Laughlin Ranch Tract 5166, UNIT 4

2/14/2019

PAGE 1 OF 1

PAY	DESCRIPTION	APPROX. QTY.	UNITS	UNIT PRICE	AMOUNT
		WATER			K
1	8" WATER LINE, PVC	440	LF	\$35.00	\$15,400.00
2	8" VALVE, BOX & COVER	1	EA	\$1,900.00	\$1,900.00
3	CURB STOP W/ FLUSHING PIPE	1	EA	\$1,700.00	\$1,700.00
4	FIRE HYDRANT ASSEMBLY	1	EA	\$6,000.00	\$6,000.00
5	1" WATER SERVICE W/ 3/4x5/8" METER	11	EA	\$950.00	\$10,450.00
6	LINE TESTING WATER	1	LS	9*Vol.*Rate	\$33.16
				TOTAL	\$35,483.16
	ENGINEERING AND SURVEY	1	10%		\$3,548.32
			GR	AND TOTAL	\$39,031.47



t,

DEDICATION

KNOW ALL WEN BY THESE PRESENTS:

THAT THE UNDERSIONED ARE THE ONLY PERSONS WHOSE CONSENT IS NECESSARY TO PASS CLEAR TITLE TO SAD LAND INCLUCED WITHIN THE PLAT SHOWN HEREON, HAVE THIS SEE THE TO SATE AND UND MELLED BUT THE PLANS THAT REPEAT AND SERVICED MORE THE FIG. SATE UND AND MELLED BUT THAT THAT STAR THAT SERVICED MORE THE RAME OF THE SUMMERT AT LADGUIN RAMON. THAT STAR SERVICE AND UNIT AT EAU A SERVISION OF A PORTION OF SECTION 3 TOMISHIP 20 NORTH. RAMOS 21 WEST, D'THE GILL AND SALT STAR THAT SATE AND THAT THAT STAR AS SERVIN PLANTID HERGA, AND KEEDE "PUBLISHS THIS FLAT AS AND FOR THE PLAT OF SALT THE SUMMERT ALL MUCHTIN ROADS. THAT STAR STAR FOR THE DECLARES THAT SALD PLAT SETS FORTH THE LOCATION AND FLAT STAR SECOND SO THE LOTS, PRACELS, STREET AND EXSERVING SONTAL THE RINDHING THE EMANDERSING SO THE RAME GUINE STREET. AND EXSERVING SONTAL THAT AND THREET SECLARES TO RAME GUINES, STREET AND EXSERVING SONTAL THE RINDHING THE MUMBER, LITTIR OR FAME GUINE TO LOAD REPORT AND SHALL SE RINDHING BY THE MUMBER, LITTIR OR FAME GUINE THAT AND FLAT SHALL SE RINDHING BY THE MUMBER, LITTIR OR FAME GUINE ADDRE DESIDED FROM THE SALE OF THE ADDRE SECLARES TO AN APPENDENT AND THE SALE OF MEMORY AS SHOWN ON SALE PLAT AND HERE PLANT AND PLANT AND THE SALE SECLARES AND AND THAT THE CULLED. THE ADDRE DESIDED FROM THE MUMBER, LITTIR DIAL SECLARES TO AN APPENDENT AND THE ADDRE DESIDED FROM THE MUMBER, LITTIR DIAL SECLARES THAT AND HERE PLANT ADDRE DESIDED FROM THE MUMBER, LITTIR DIAL SECLARES THAT AND HERE PLANT ADDRE DESIDED FROM THE MUMBER, LITTIR DIAL SECLARES THAT AND HERE PLANT ADDRE DESIDED FROM THE MUMBER, LITTIR DIAL SECLARES THE DIAL SECLARES THE DIAL SECLARES THAT SECLARES THE DIAL SECLARES THE DIAL SECLARES THE DIAL SECLARES THE DIAL SECLARES THE ADDRE DESIDED FROM THE MUMBER, LITTIR DIAL SECLARES THE FROM THE PLANT ADDRE DESIDED FROM THE MUMBER, LITTIR DIAL SECLARES THE DIAL SECLARES THE



NOTARY ACKNOWLEDGMENT

STATE OF Nevada) COUNTY OF CLAPKS CN THIS. (2 DAY OF UVICE 2019, BEFORE WE DONLE & LAUGHLN PERSONALLY AFFEARED, WHO SCHWONLEDGED THAT HE EXECUTED THE FOREGOING INSTRUMENT FOR THE PURPOSES CONTAINED THEREIN. NUMETNESS WHEREOF I HEREUNTO SET MY HAND AND OFFICIAL SEAL Here J. Kup WY CONNESSION DEPRES

NOTARY ACKNOWLEDGMENT

STATE OF NEWALING COUNTY OF ROUND \$ 8.9. CN THIS, 28 DAY OF 1000, 2019, BEFORE ME JEFFREY JORDE PRESSINGLY APPEARED, WHO ACHIOMEDOED THAT HE DISCUTED THE FOREGOING INSTRUMENT FOR THE PURPOSES CONTAINED THEREIN. IN-WINESS WHEREOF I HEREUNTO SET MY HAND AND OFFICIAL SEAL SAMPLEY (Sub- 5, 5, 2) NOTARY PUBLIC VY COMMISSION EXPLANES

NOTARY ACKNOWLEDGMENT

STATE OF NOUTVER) COLUMP OF CAN'R () as $C_{\rm COLUMP} = C_{\rm CAN'R} ()$ as $C_{\rm COLUMP} = C_{\rm CAN'R} ()$ and $C_{\rm COLUMP} = C_{\rm CAN'R} ()$ and $C_{\rm COLUME} = C_{\rm CAN'R} ()$ and $C_{\rm CAN'R} = C_{\rm CAN'R$

NOTARY ACKNOWLEDGMENT

STATE OF NOW WHILE) COUNTY OF RECERT ON THIS 245 DAY OF 2019, BEFORE WE WALERIE JONES PORTONALLY APPENED, W-O ACHIONALDOED THAT SHE EXECUTED THE FOREGOING INSTRUMENT FOR THE PURPOSES CONTAINED THEREIN. 2,5 N WITNESS (WHEREOF I HEREUNTO SET, MY HAND AND OFFICAL SEAL DEAMOUNT AND STUDY NOTARY PUBLIC MY COMMISSION EXPIRES

GENERAL NOTES

1. PAROEL "A" IS A DRAINAGE AND CPEN SPACE EXSEMENT, PAROEL "B" IS A PUBLIC UTUT", DRAINAGE AND UNDSCAPE EXSEMENT, AND PAROEL "C" IS A PUBLIC UTUT" AND PRAVIL STREET EXSEMENT ANANAND B" OT HE UNDERN RACH COMMONTY ASSOCIATION, AND OMNERS-IP OF THE PARCES ALL BE COMPLEX TO THE UNDERLY RACH COMMUNITY ASSOCIATION OF HE INCLUSAR.

THS SUBDIVISION IS SUBJECT TO COVENIANTS, CONDITIONS AND RESTRICTIONS OF THE LAUGHLIN RANCH COMMUNITY ASSOCIATION AS RECORDED IN 300K 5444, PAGE 549, NOHAVE COUNTY RECORDS.

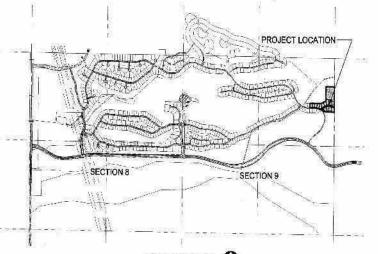
3. AFTER THE COMPLETION OF CONSTRUCTION, ALL LDT CORNERS SHALL BE VANUAR-VIED WITH 1/2" REBAR AND CAP, TAG OR OTHER APPROVED NONUENT BEARING REGISTRATON NUMBER RS 18065, THE SIRVEYOR RESPONSIBLE FOR THEIR RACENTL CONTENTION. MONUENTS SHALL BE MONIMENTED WITH - 12" FERRIA AND 3" BRASS CAP, TAG OR OTHER APPROVED MONIMENT DESINGE RESONANCE FOR SIL STORE, CONTENTION FOR TANEBAST SHALL BE ESTRALISHED AT FOUND OF CONSTRUCTION AND STORES OF TANEBAST (0T), POINTS OF EDERBEC ADMINISTORY OF CONSTRUCTION AND STORES OF TANEBAST (0T), POINTS OF EDERBEC ADMINISTORY OF CONSTRUCTION AND STORES OF TANEBAST (0T), POINTS OF EDERBEC ADMINISTORY OF CONSTRUCTION AND STORES OF TANEBAST (0T), POINTS OF EDERBEC ADMINISTORY OF CONSTRUCTION AND STORES OF TANEBAST (0T), POINTS OF EDERBEC ADMINISTORY OF CONSTRUCTION AND STORES OF TANEBAST (0T), POINTS OF EDERBEC ADMINISTORY OF CONSTRUCTION AND STORES OF TANEBAST (0T), POINTS OF EDERBEC ADMINISTORY OF CONSTRUCTION AND STORES OF TANEBAST (0T), POINTS OF EDERBEC ADMINISTORY OF CONSTRUCTION AND STORES OF TANEBAST (0T), POINTS OF EDERBEC ADMINISTORY OF CONSTRUCTION AND STORES OF TANEBAST (0T), POINTS OF EDERBEC ADMINISTORY OF CONSTRUCTION AND STORES OF TANEBAST (0T), POINTS OF EDERBEC ADMINISTORY OF CONSTRUCTION AND STORES OF TANEBAST (0T), POINTS OF EDERBEC ADMINISTORY OF CONSTRUCTION AND STORES OF TANEBAST (0T), POINTS OF EDERBEC ADMINISTORY OF CONSTRUCTION AND STORES OF TANEBAST (0T), POINTS OF EDERBEC ADMINISTORY OF CONSTRUCTION AND STORES OF TANEBAST (0T), POINTS OF EDERBEC ADMINISTORY OF CONSTRUCTION AND STORES OF TANEBAST (0T), POINTS OF EDERBEC ADMINISTORY OF CONSTRUCTION AND STORES OF TANEBAST (0T), POINTS OF EDERBEC ADMINISTRATION ADMINISTORY OF CONSTRUCTION ADMINISTORY OF TANEBAST (0T), POINTS OF EDERBEC ADMINISTER ADMINISTRATION OF REVERSE CURVATURE (PRC), AND POINTS OF INTERSECTION (PI).

PARCEL SUMMARY

- NAME AREA DESCRIPTION A 119365.6 S.F. DRAINAGE AND OPEN SPACE EASEMENT B 4360.5 S.F. PUBLIC UTILITY, DRAINAGE AND LANDSCAPE EASEMENT
- C 13525.8 S.F. PUBLIC UTILITY AND PRIVATE STREETS EASEMENT

THE SUMMIT AT LAUGHLIN RANCH TRACT 5166

A PORTION OF SECTION 9, TOWNSHIP 20 NORTH, RANGE 21 WEST OF THE GILA AND SALT RIVER MERIDIAN, MOHAVE COUNTY, ARIZONA



VICINITY MAP

LEGAL DESCRIPTION

A PORTON OF SECTION 9, TOWNSHIP 20 NORTH, RANGE 21 MEST OF THE GLA AND SALT RIVER BASE AND MERIDIAN, MCHAVE DOUNTY, ARIZONA AND MORE PARTICULARLY DESCRIBED AS FOLLOWS:

DOMMENCING AT THE NORTHEAST CORNER OF SECTION 9, TOWNSHIP 20 NORTH, RANGE 21 WEST, THENGE ALONG THE EAST LINE OF SAD SECTION 9 SOUTH OD DEGREES 20 MINUTES 46 SECONDS WEST, A DISTANCE OF BLEOD FEET.

TO THE POINT OF BEGINNING

THENCE CONTINUING ALONG THE EAST LINE OF SAID SECTION 9 SOUTH TO DEGREES 20 MINUTES 48 SECONDS WEST A DISTANCE OF 756 40 FEET.

THENCE DEPARTING SAID EAST LINE NORTH 87 DEGREES 48 NINUTES 28 SECONDS WEST A DISTANCE OF 382.88 PEET TO A POINT ON THE EASTERN RIGHT-OF-WAY LINE OF SDEWHELL DRIVE AS RECORDED IN LAUCHUN RANCH TRACT 5/34 UNIT 3 AT RECEPTION NO. 2005-016593.

THENCE ALONG THE EASTERLY AND NORTHERLY RICHT-OF-WAY LINE OF SAID SDEWHEEL DRIVE THE FOLLOWING COURSES.

THENCE WITH A NON-TANCENT CURVE TURNING TO THE LEFT WITH AN ARC LENGTH OF 6.11 FEET, CONCAVE SOUTHWESTERLY WITH A RADAL LINE THAT BEARS SOUTH 47 DEGREES 57 MINUTES 19 SECONDS WEST, HAVING A RADUS OF 314.00 FEET,

THENCE ALCHO SAID CURVE WITH A DEVTRAL ANGLE OF OI DEGREES OF WINLIES 54 SECONDS. TO A REVERSE CURVE TURNING TO THE RIGHT WITH AN ARC LENGTH OF 19:25 FEET, CONCAVE EASTERLY HAVING A RADIUS OF 20:00 FEET,

THENCE ALCING SAID CURVE WITH A CENTRAL ANGLE OF 55 DEGREES 25 VINUTES 11 SECONDS, TO A REVERSE CLAVE TURNING TO THE LEFT WITH AN ARC LENGTH OF 31.48 FEET, CONCAVE VESTERLY HAVING A RADIUS OF, 50.00 FEET,

of driven synch sectors a ct. Sonords et seturing to sessing at 50 Subject to 19 Subject and Single San Single Data Single Singl

THENCE NORTH 48 DEGREES OF MINUTES 14 SECONDS WEST & DISTANCE OF 28:00 FEET.

THENCE WITH A NON-TANGENT CURVE TURNING TO THE LEFT WITH AN ARC LENGTH OF 5.51 FEET, CONCAVE SOUTHEASTERLY WITH A RADIAL LINE THAT BEARS SOUTH 43 DEGREES OF MIRUTES 14 SECONDS EAST . HAWNS A RADIUS OF 294.00 FEET,

THENCE ALONG SAD CURVE WITH A CENTRAL ANGLE OF O' DEGREES 04 MINUTES 24 SECONDS, TO A REVERSE CURVE TURNING TO THE RIGHT WITH AN ARC LENGTH OF 19.95 FEET, CONCAVE NORTHERLY HAVING A RADL'S OF 20.00 FEET,

THENCE ALONG SAID CURVE WITH & CENTRAL ANGLE OF 58 DECREES 58 MINUTES 22 SECONDS, TO A REVERSE CURVE TURNING TO THE LEFT WITH AN ARC LENGTH OF 33.70 FEET, CONCAVE SOUTHERLY HAVING & RADIUS OF 50.00 FEET,

THENCE ALCHG SAID CURVE WITH A CENTRAL ANGLE CF 39 DEGREES 37 WINUTES 14 SECONDS, TO A REVERSE CURVE TURNING TO THE RIGHT WITH AN ARC LENGTH OF 19.35 FEET, CONCAVE NORTHERLY HAVING A RADILS OF 20.00 FEET,

THENCE 4LONG SAID CURVE WITH A CENTRAL ANGLE OF 55 DECREES 25 WINUTES 11 SECONDS, TO A NEVERSE CURVE TURNING TO THE LEFT WITH AN ARC LENGTH OF 24.67 FTET, CONCAVE SOUTHERLY HANNIG A RADUS OF 314.00 FEET, THENCE ALONG SAID CURVE WITH A CENTRAL ANGLE OF 04 DEGREES 30 MINUTES 07 SECONDS,

THENCE WITH A COMPOUND CURVE TURNING TO THE LEFT WITH AN ARC LENGTH OF 194.50 FEET, CONCAVE SOUT-ERLY HAVING A RADIUS OF 554:00 FEET,

THENCE ALONG SAID CURVE WITH & CENTRAL ANGLE OF 20 DEGREES 06 MINUTES 57 SECONDS,

THENCE NORTH B9 DEGREES 56 WINUTES 23 SECONDS WEST & DISTANCE OF 136.71 FEET.

THENCE DEPARTING THE RIGHT-OF-WAY OF SAID SIDEWHEEL DRIVE NORTH OD DEGREES 03 MIN. TES 37 SECONDS EAST A DISTANCE OF 128.85 FFF

THENCE SOUTH 80 DEGREES 31 MINUTES 29 SECONDS EAST A DISTANCE OF 395.16 FEET,

DEGREES 46 MINUTES 53 SECONDS EAST & DISTANCE OF 172.92 FEET,

DEOSFES 20 MINUTES 48 SECONDS EAST & DISTANCE DE 425 07 FEET

DEOREES 39 MINUTES 12 SECONDS EAST A DISTANCE OF 295.05 FEET, TO THE POINT OF BEGINNING,

CF 7 272 ACRES MORE OR LESS

BASIS OF BEARING

THE BASIS OF EEARING FOR THIS PLAT IS THE LINE BETWEEN THE NORTHEAST CORNER AND THE EAST CUARTER CORNER OF SECTION 9, TOWISH P 20 NORTH, RANGE 21 WEST OF THE CHA AND SALT RIVER BASE AND WERDIAN. THE BEARING OF THIS LINE BE WEEN THE TWO GLD. BRASS CAPS IS SOUT- DOT 20' 46" EAST.

F.E.M.A. REQUIREMENTS

PROPERTY IS LOCATED IN ZONE "X" AS DEPICTED ON THE FIRM COMMUNITY PANEL NUMBER 04015C4489C (MAP REVISED NOVEMBER 18 2009).

RECORDERS CERTIFICATE

FILED AND RECORDED AT REQUEST OF ANDERSON-NELSON INC.

ON THIS 18 DAY OF JUNE 2018

RECORDS OF WOHAVE COUNTY, ARIZONA

Kristi Blair av-COLINT RECORDE

HY: DEPUTY RECORDER

RECEPTION NUMBER: 2019035229

ASSURANCE SATISFACTORY ASSURANCE IN THE FORM OF A CASH BOND HAS BEEN PROVIDED IN THE FULL AMOUNT NECESSARY TO GAMPANTEE COMPLETION OF ALL REQUIRED MPROVEMENTS IN THIS SUBDIMISION

CITY OF BULLHEAD CITY Tom Bras RY ATTEST: Sugar Steller 6-14-1

APPROVALS

TH'S PLAT WAS APPROVED BY THE TEMPORARY CONTRACT DITY ENGINEER FOR THE CITY OF 12# BULLHEAD CITY, ARIZONA, DOY OF JUNE 2719

CITY OF BUILTERO CITY

6/W/19

ATTEST: XINO MY XOT LIM

ILEGEV CERTEY THAT THE SURVEY AND SUBDIVISION OF THE LAND DESCREDE AND PLATED. HERDIN WAS MALE WORK MY DIRECTION, CURINO SUBVOYORS PRACTICUS, IN THE STATE OF ARCONS, MOMENT OF CARE OF SUBVOYORS PRACTICUS, IN THE STATE OF ARCONS, MOMENT OF CARE OF SUBVOYORS PRACTICUS, IN THE STATE OF ARCONS, AND ACCURATE AND THE SET OF WY MONLEDCE THIS FLAT IS COMPETIAND AC DISTRICT AND THE SHOWN OF MILL BE FUNCTION ATTER COMPETIAND AC DISTRICTION, I SHOWN OF MILL BE FUNCTION ATTER COMPETIAND AC CONSTITUTION, I SHOWN OF MILL BE FUNCTION ATTER COMPETIAND ACCURATE.





APN 213-75-016, 213-75-017 & 213-75-020

DJL SUMMIT LLC C/O DON LAUCHLIN PNB 500 1650 CASINO DR LAUCHLIN, NV 69029

APN 213-75-019

VEFFREY JORDE 18 RIDGEMEN AVE, FARWELL, TEXAS 79325 STANLEY R JONES AND VALERIE JONES 300 NORTH CHICAGO PORTALES, NM 88133

1 800 STAKEHF 1 800 782-534 USZ WERA C SHEET 2 OF

66 uite 2 850

2

Ċ

Т 0

 $\overline{\mathbf{C}}$

RANC

Z

T C S

4

4

SUMMI

1

Т

Phoenix, (602 RA

Ē

2

50

0

т

C

0

ers.

pu

V

1

0

FINAL

BULLHEAD CITY 19+1 DAY OF MARCH , 2015. Tom Brady

CITY CLERK

PHONE: (602) 273-1850

TOTAL LOTS: 14

TOTAL PARCELS: 3

TOTAL AREA: 7.272 AC.

SURVEYOR'S CERTIFICATION

BY: TEMPORARY CONTRACT CITY ENGINEER CITY COUNCIL CERTIFICATE APPROVED AND ACCEPTED BY THE COUNCIL OF THE CITY OF

THENCE NORTH 84
THENCE NORTH OD
THENCE SOUTH 89
HAVING AN AREA (

LOT # AREA 10314.4 S.F. 2 10278.8 S.F. 3 10907.4 S.F. 4 12918.5 S.F. 5 13338.0 S.F. 6 11856 1 S.F 0976.4 S.F

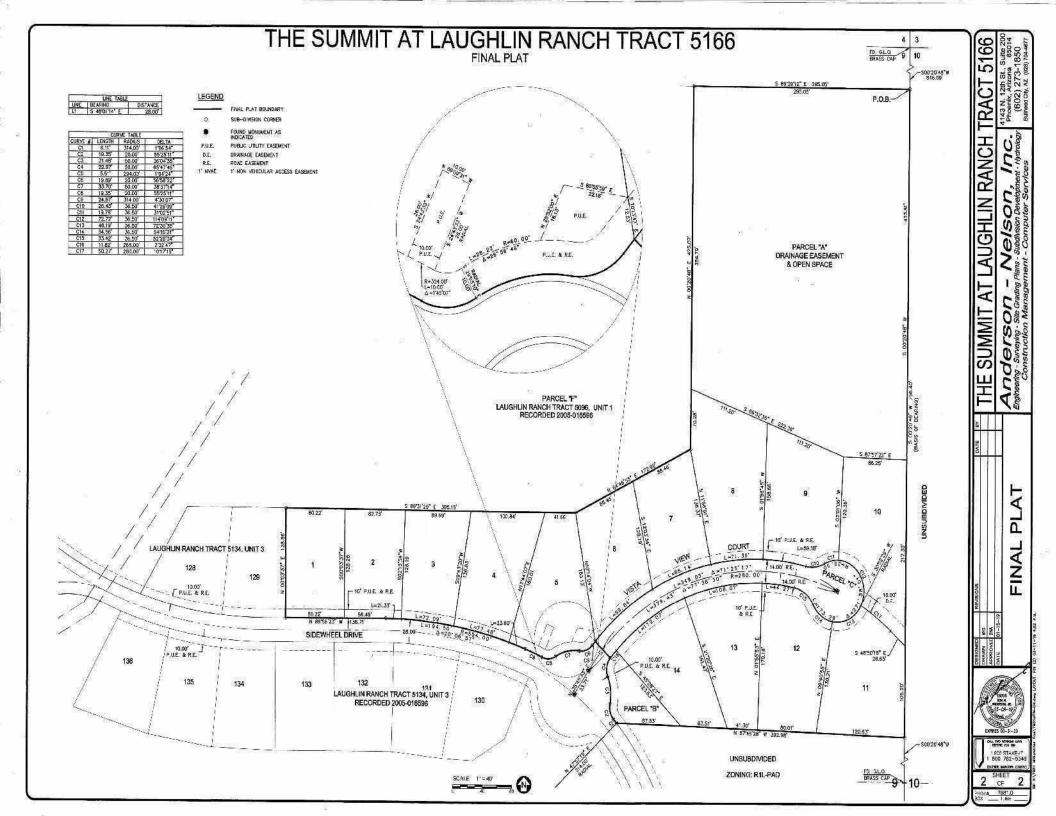
LOT SUMMARY

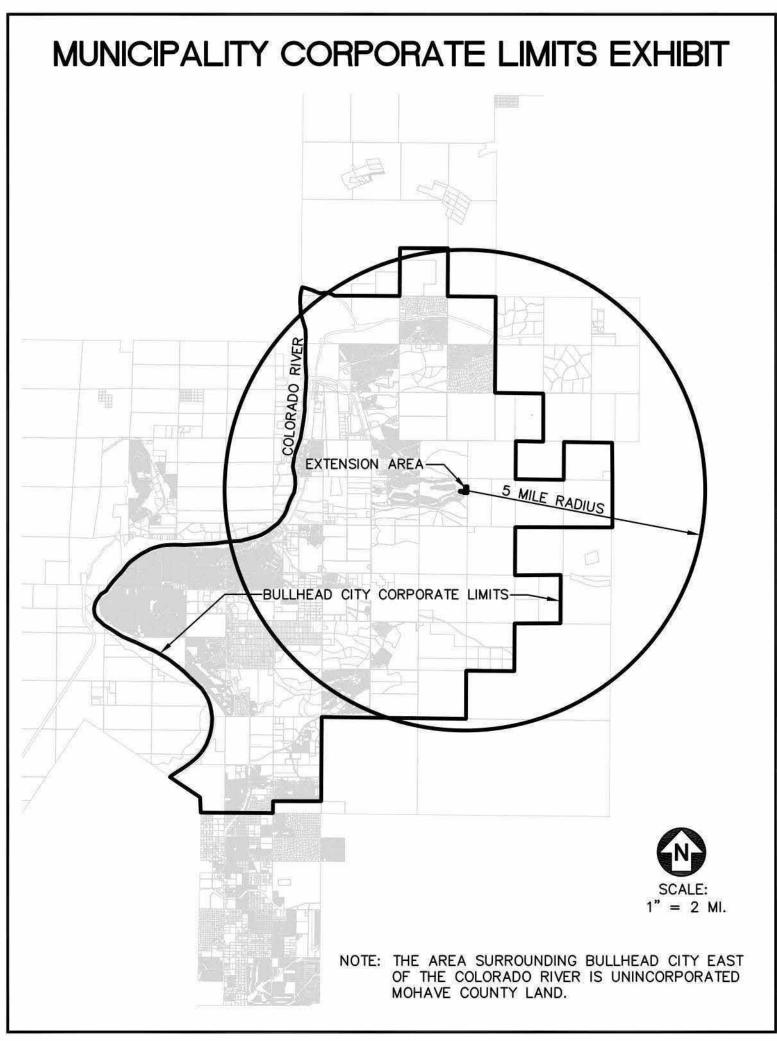
8 16601.5 S.F

8 16601.8 S.F 9 14959.2 S.F 10 15241.8 S.F 11 14407.1 S.F 12 14214.2 S.F

2300 9 SF

11859.1 SE





Eric X:\8106 Canyon Trails CC&N Exp EPCOR\8106aSUMMIT-BHC BNDY MAP.dwg LAYOUT:(1) 02-07-20 4:03 P.M.

APPENDIX C

ADWR ASSURED OR ADEQUATE WATER SUPPLY LIST

DOUGLAS A. DUCEY Governor



THOMAS BUSCHATZKE Director

ARIZONA DEPARTMENT of WATER RESOURCES 1110 W Washington St, Ste 310 Phoenix, Arizona 85007-2954 602.771.8500

azwater.gov

LIST OF MUNICIPAL WATER PROVIDERS DESIGNATED AS HAVING AN ASSURED OR ADEQUATE WATER SUPPLY as of January 4, 2018

The list on the following pages specifies the municipal water providers in the State of Arizona, which are currently designated by the Department of Water Resources as having an assured or adequate water supply. The terms "assured" and "adequate," although somewhat different in their legal implications, mean that sufficient water of suitable quality will be continuously available to meet the anticipated water needs for at least one hundred years.

Please note that assured and adequate water supply designations do not necessarily coincide with a city or town's corporate limits, nor with a private water company's franchised area. Also, since this listing is subject to change at any time, the Department of Water Resources should be contacted to obtain the most up-to-date information regarding the status of a water provider's assured or adequate water supply designation. In order for a new development to make use of a water provider's designation, there must exist a written commitment of service from the water provider. Pursuant to A.R.S. § 45-576 (Assured program), or A.R.S. § 45-108 (Adequacy program) it is the responsibility of the platting entity to review this service agreement as evidence that the platted development will receive service from the designated provider.

Please address questions to the Arizona Department of Water Resources Office of Assured and Adequate Water Supply at (602) 771-8599.

SERVICE AREAS DESIGNATED AS HAVING AN ASSURED WATER SUPPLY

Within Active Management Areas

Phoenix AMA

City of Avondale, DWR 86-002003.0002 City of Chandler, DWR 86-002009.0001 City of El Mirage, DWR 86-400054.0001 Town of Gilbert, DWR 86-402208.0001 City of Glendale, DWR 86-002018.0001 City of Goodyear, DWR 86-002019.0002 City of Mesa, DWR 86-002023.0001 City of Peoria, DWR 86-400679.0001 City of Phoenix, DWR 86-002030.0001 City of Scottsdale, DWR 86-400619.0002 City of Surprise, DWR 86-002344.0001 City of Tempe, DWR 86-002043.0001 Chaparral City Water Company, DWR 86-401242.0001 Johnson Utilities, Inc.-Phoenix, DWR 86-400665.0001 Water Utilities Community Facility District, DBA "Apache Junction Water Company", DWR 86-002025.0001

Prescott AMA City of Prescott, DWR 86-401501.0001

Pinal AMA

Town of Florence, DWR 86-401284.0001 City of Eloy, DWR 26-402148.0000 Santa Cruz Water Company(Global Water, LLC), DWR 86-402008.0001 City of Casa Grande, DWR 26-400728.0000 Johnson Utilities, Inc.-Pinal, DWR 86-401382.0001

SERVICE AREAS DESIGNATED AS HAVING ADEQUATE WATER SUPPLIES Outside of Active Management Areas

Mohave County Beaver Dam Water Company, DWR 40-700494.0000 Cerbat Water Company, DWR 40-300016.0000 Golden Valley County Improvement District #1, DWR 40-900004.0000 Joshua Valley Utility Company, DWR 40-900006.0000 City of Kingman, DWR 40-900007.0000 Lake Havasu City, DWR 40-900008.0000 City of Bullhead City, DWR 41-400649.0002 (inc. EPCOR, Bermuda Water(Utilities Inc.), North Mohave Valley Corporation) Walnut Creek Water Company, DWR 41-401425.0001 Havasu Heights Domestic Water Improvement District, DWR 41-700420.0001

Yavapai County

Little Park Water Company, DWR 41-400324.0001 Big Park Water Company, DWR 41-400325.0001 American Ranch Domestic Water Improvement District, DWR 40-400437.0000 Wickenburg Ranch Water, LLC, DWR 41-700417.0001 Camp Verde Water System, Inc., DWR 41-700446.0001 City of Cottonwood, DWR 41-700578.0001 Town of Clarkdale, DWR 40-700666.0000

Cochise County

City of Benson, DWR 41-401803.0001 City of Douglas, DWR 40-900001.0000 City of Willcox, DWR 41-900017.0001 Empirita Water Company, DWR 41-401435.0001 Pueblo del Sol Water Co. DWR 40-700705.0000

Maricopa County

Town of Wickenburg, DWR 40-900016.0000

SERVICE AREAS DESIGNATED AS HAVING AN ASSURED WATER SUPPLY

Within Active Management Areas

Tucson AMA

Sahuarita Water Company, LLC, DWR 86-401203.0001 City of Tucson, DWR 86-400957.0001 Town of Oro Valley, DWR 86-400765.0001 Metropolitan Domestic Water Imp. District- Main, DWR 86-401062.0001 Metropolitan Domestic Water Imp. District -West, DWR 86-401922.0001 Metropolitan Domestic Water Imp. District -Diablo Village, DWR 86-700761.0001 Town of Marana, DWR 86-402254.0001 Spanish Trail Water Company, DWR 86-700205.0000 Vail Water Company, DWR 86-401752.0001 Flowing Wells Irrigation District, DWR 86-700470.0001 Willow Springs Utilities, LLC, DWR 86-402225.0001

Santa Cruz AMA

City of Nogales, DWR 86-401358.0001 Baca Float Water Company, DWR 86-400800.0001 Tubac Water Company, DWR 26-700409.0000 Sopori Domestic Water Improvement District (North), DWR 26-700558.0000

SERVICE AREAS DESIGNATED AS HAVING ADEQUATE WATER SUPPLIES Outside of Active Management Areas

Navajo County

City of Holbrook, DWR 40-900005.0000 City of Show Low, DWR 41-300412.0002,(inc. Fools Hollow Water Company & Park Valley Water Company & Pineview Water Company) Town of Taylor, DWR 41-900014.0001 City of Winslow, DWR 40-900018.0000 Arizona Water Company, Lakeside DWR 40-90000.0000 Town of Snowflake, DWR 40-401841.0000 Little Colorado Water Conservation District, DWR 40-700743.0000

La Paz County

Town of Parker, DWR 40-900010.0000 Harrisburg Utility Co. DWR 40-700732.0000

<u>Gila County</u> City of Globe, DWR 40-900003.0000

<u>Yuma County</u> City of Yuma, DWR 40-900019.0000 City of San Luis, DWR 40-700671.0000

Apache County Town of Springerville, DWR 40-900013.0000 City of St. Johns, DWR 40-900012.0000 Livco Water Company,DWR 40-700641.0000

<u>Coconino County</u> City of Flagstaff, DWR 41-900002.0002 City of Page, DWR 40-900009.0000

<u>Graham County</u> City of Safford, DWR 40-900011.0000 Exhibit 5 Estimated Total Construction Costs

ANDERSON-NELSON, INC. ENGINEERING DEPARTMENT CONSTRUCTION ESTIMATE

X Preliminary


Project No. 7981

Summit at Laughlin Ranch Tract 5166, UNIT 4

2/14/2019

PAGE 1 OF 1

PAY	DESCRIPTION	APPROX. QTY.	UNITS	UNIT PRICE	AMOUNT
		WATER			K
1	8" WATER LINE, PVC	440	LF	\$35.00	\$15,400.00
2	8" VALVE, BOX & COVER	1	EA	\$1,900.00	\$1,900.00
3	CURB STOP W/ FLUSHING PIPE	1	EA	\$1,700.00	\$1,700.00
4	FIRE HYDRANT ASSEMBLY	1	EA	\$6,000.00	\$6,000.00
5	1" WATER SERVICE W/ 3/4x5/8" METER	11	EA	\$950.00	\$10,450.00
6	LINE TESTING WATER	1	LS	9*Vol.*Rate	\$33.16
				TOTAL	\$35,483.16
	ENGINEERING AND SURVEY	1	10%		\$3,548.32
			GR	AND TOTAL	\$39,031.47



t,

Exhibit 6 Financial Statements

EPCOR WATER ARIZONA INC. BALANCE SHEET DECEMBER 31, 2019 (in \$000)

ASSETS	Decen	nber 31, 2019
Utility plant	\$	1,300,914
Less: accumulated depreciation		(471,856)
Construction work in process		63,937
Net utility plant		892,995
Current assets		
Cash and cash equivalents		79
Trade and other receivables		6,444
Unbilled revenue		10,661
Prepaid expenses		1,848
Inventories		1,881
Total current assets		20,914
Non-current assets		
Regulatory assets		29,887
Inter-company receivable		72,714
Intangible assets		1,584
Total non-current assets		104,185
TOTAL ASSETS	\$	1,018,094
CAPITALIZATION AND LIABILITIES		
Common stockholder's equity	\$	261,773
Long term debt, less current maturities	100	256,150
Total capitalization		517,922
Current liabilities		
Trade and other payables, net		57,835
Loans and borrowings		598
Advances for Construction		2,040
Other current liabilities	2	1,061
Total current liabilities		61,534
Non-current liabilities		
Advances for Construction		143,313
Contributions in aid of construction, net		237,633
Deferred tax liabilities, net		18,914
Other liabilities		38,778
Total non-current liabilities		438,637
TOTAL CAPITALIZATION AND LIABILITIES	\$	1,018,094

EPCOR WATER ARIZONA INC. STATEMENTS OF INCOME YEAR ENDED DECEMBER 31, 2019

(in thousands)

	2019
Revenue	
Water sales	143,362
Other income	4,872
Total operating revenues	148,234
Operating expenses	
Other raw materials and operating charges	19,594
Staff costs and employee benefits expenses	20,843
Other operating expenses	8,000
Depreciation and amortization	35,291
Other administrative expenses	14,809
Property Taxes	5,415
Total operating expenses, net	103,952
Operating income	44,282
Other income (expenses)	
Financing expenses	(10,166)
Income taxes	(5,082)
Total other income (expenses)	(15,248)
Net income	\$ 29,034

EPCOR Water Arizona Inc.

5 Year Utility Plant Projections Total Company with added Mohave Water CC&N Extension

(In \$000's)

	BALANCE AT END OF 2019	Year 1 Projected Changes	Year 1 Projected Company Total	Year 2 Projected Changes	Year 2 Projected Company Total	Year 3 Projected Changes	Year 3 Projected Company Total	Year 4 Projected Changes	Year 4 Projected Company Total	Year 5 Projected Changes	Year 5 Projected Company Total
Utility plant	\$ 1,300,914	\$ 39	\$ 1,300,953	\$ -	\$ 1,300,953	\$ -	\$ 1,300,953	\$ -	\$ 1,300,953	\$ -	\$ 1,300,953
Less: accumulated depreciation	\$ (471,856)	(1)	(471,856)	(1)	(471,858)	(1)	(471,859)	(1)	(471,861)	(1)	(471,862
Construction work in process	\$ 63,937		63,937		63,937		63,937		63,937	x \$	63,937
Net utility plant	892,995	38	893,034	(1)	893,032	(1)	893,031	(1)	893,030	(1)	893,028

Exhibit 7 Mohave Water District Tariffs

TABLE OF CONTENTS

1.	General Water Service General Water Service (cont.)	Sheet No 1 Sheet No 1a
2.	Private Fire Protection Private Fire Protection (cont.)	Sheet No 2 Sheet No 2a
3.	Service Charges Service Charges (cont.)	Sheet No 3 Sheet No 3a
4.	Foothills System Tariff	Sheet No 4
5.	Curtailment Tariff Curtailment Tariff (cont.) Curtailment Tariff (cont.) Curtailment Tariff (cont.)	Sheet No 5 Sheet No 5a Sheet No 5b Sheet No 5c
6.	Best Management Practices Tariff Best Management Practices Tariff (cont.) Best Management Practices Tariff (cont.)	Sheet No 6 Sheet No 6a Sheet No 6b Sheet No 6c Sheet No 6d Sheet No 6f Sheet No 6f Sheet No 6f Sheet No 6i Sheet No 6j Sheet No 6j
7.	Water Service Termination Agreement	Sheet No 7
8.	Interim Rate Surcharge	Sheet No. – 8
9.	Adjustor Mechanisms Power Cost Adjustor	Sheet No. 9a
	Customer Assistance Program Tariffs Low Income Assistance Program Tariff Deployed Service Member Credit Program Tariff Disabled Military Veteran Credit Program Tariff	Sheet No. – 9-9a Sheet No. – 9b-9c Sheet No. – 9d-9e
10	. Tax Cut & Jobs Act – One-Time Tax Credit	Sheet No 10
Rı	ules and Regulations	ACC No. 1 Thru ACC No. 36



DECISION #: 75268

SHEET NO.1_.

EPCOR Water Arizona Inc.

(Name of Company)

Mohave Water District (Name of Service Area)

GENERAL WATER RATE

Availability

t

Ç,

Available for all metered residential, commercial, industrial and public authority customers served by this District.

Schedule of Charges

Meter Sizes		Tier One		Tler Two		Tier Three	
	Basic Service Charge	Commodity Rate (per 1,000 galions)	First Tier (gallons)	Commodity Rate (per 1,000 gallons)	Second Tier (gallons)	Commodity Rate (per 1,000 gallons)	Third Tier (gallons)
Residential	200 March 1				02 8 g		
5/8x3/4-Inch Low Income**	\$ 8.77	\$ 1.41	0 - 3,000	\$ 2.37	3,001 - 10,000	\$ 3.2946	Over 10,000
5/8x3/4-inch*	\$ 14.61	\$ 1.41	0 - 3,000	\$ 2.37	3,001 - 10,000	\$ 3.2946	Over 10,000
3/4-inch	\$ 16.88	\$ 1.41	0 - 3,000	\$ 2.37	3,001 - 10,000	\$ 3.2946	Over 10,000
1-inch*	\$ 36.53	\$ 2.37	0 - 25,000	\$ 3.2946	Over 25,000		
1 ½ -inch	\$ 73.05	\$ 2.37	0 - 50,000	\$ 3.2946	Over 50,000		- (<u>)</u>
2-inch	\$ 116.88	\$ 2.37	0 - 80,000	\$ 3.2946	Over 80,000		- 190 - in-
3-inch	\$ 233.76	\$ 2.37	0 - 170,000	\$ 3.2946	Over 170,000	<u> </u>	
4-inch	\$ 365.25	\$ 2.37	0 - 250,000	\$ 3.2946	Over 250,000		
6-inch	\$ 730.50	\$ 2.37	0 - 450,000	\$ 3.2946	Over 450,000		
8-inch	\$ 1,168.80	\$ 2.37	0 - 750,000	\$ 3,2946	Over 750,000		243
10-inch	\$ 1,680.15	\$ 2.37	0-1.000.000	\$ 3.2946	Over 1,000,000		
12-inch	\$ 3,141.15	\$ 2.37	0-2,100,000	\$ 3.2946	Over 2,100,000		
Apartment				1.1.1.1.1.1.1.1.1.1.1.1.1.1.1.1.1.1.1.			
5/8x3/4-inch	\$ 14.61	\$ 1.41	0 - 3,000	£007	0.004 40.000		5008 <u>1</u>
3/4-inch	\$ 16.88	\$ 1.41	0 - 3,000	\$ 2.37 \$ 2.37	3,001 - 10,000	\$ 3.2946	Over 10,000
1-Inch	\$ 36.53	\$ 2.37	0 - 25,000		3,001 - 10,000	\$ 3.2946	Over 10,000
1 ½ -inch	\$ 73.05	\$ 2.37	0 - 50,000	\$ 3.2946 \$ 3.2946	Over 25,000		
2-inch	\$ 116.88	\$ 2.37	0 - 80,000		Over 50,000	andre go i	1000 - 100 - 16
3-Inch	\$ 233.76	\$ 2.37	0 - 170,000	\$ 3.2946	Over 80,000	2)) N N N N
4-inch	\$ 365.25	\$ 2.37	0 - 250.000	\$ 3.2946	Over 170,000		
6-inch	\$ 730.50	\$ 2.37	the second s	\$ 3.2946	Over 250,000		
8-Inch	\$ 1,168.80	\$ 2.37	0 - 450,000	\$ 3.2946	Over 450,000		Lass tass to
10-inch	\$ 1,680.15	\$ 2.37	0 - 750,000 0 - 1,000,000	\$ 3.2946	Over 750,000	- CALO	
12-inch	\$ 3,141.15	\$ 2.37	0-2,100,000	\$ 3.2946 \$ 3.2946	Over 1,000,000 Over 2,100,000		
		n arean na tatan araa araa araa araa araa ara	a gana an		01012,100,000		
Commercial			ा _, होता सः व्यय ् सीति ।		Mile 1993 (March	(a)	10-1000 Filling
5/8x3/4-inch	\$ 14.61	\$ 1.41	0 - 3,000	\$ 2.37	3,001 - 10,000	\$ 3.2946	Over 10,000
3/4-inch	\$ 16.88	\$ 1.41	0 - 3,000	\$ 2.37	3,001 - 10,000	\$ 3.2946	Over 10,000
1-inch	\$ 36.53	\$ 2.37	0 - 25,000	\$ 3.2946	Over 25,000	- 100 - 100	
1 ½ -Inch	\$ 73.05	\$ 2.37	0 - 50,000	\$ 3.2946	Over 50.000		Netwar - A
2-inch	\$ 116.88	\$ 2.37	0 - 80,000	\$ 3.2946	Over 80,000	397	1 - V n V
3-inch	\$ 233.76	\$ 2.37	0 - 170,000	\$ 3.2946	Over 170,000	Statut .	
4-inch	\$ 365.25	\$ 2.37	0 - 250,000	\$ 3.2946	Over 250,000	200	There were an
6-Inch	\$ 730.50	\$ 2.37	0 - 450,000	\$ 3.2946	Over 450,000		
8-inch	\$ 1,168.80	\$ 2.37	0 - 750,000	\$ 3.2946	Over 750,000		
10-inch	\$ 1,680.15	\$ 2.37	0-1,000,000	\$ 3.2946	Over 1,000,000	21 U. 10 U	
12-inch	\$ 3,141.15	\$ 2.37	0-2,100,000	\$ 3.2946	Over 2,100,000	26 B	

Low Income Surcharge ** \$0.05460

*Includes Rio Residential Customers **The surcharge will be added to the highest block commodity rate (residential, apartment, industrial and commercial customers only), and will change upon the Company's annual reconciliation of number of participants and top tier usages. Upper tier rate for residential and commercial customers is comprised of the \$3.24 approved rate plus \$0.05460 for the Low Income Surcharge for a total of \$3.2946.

Low Income Program details are noted in the Terms and Conditions section of the General Water Rates.

ISSUED:	September 15, 2015	EFFECTIVE:	September 1, 2015	p.
ISSUED BY:	Month Day Year Sheryl L. Hubbard, Director,		Ionth Day Year	
	2355 W. Pinnacle Peal		hoenix, AZ 85027	
	Decision N	o. <u>75268</u>	APPROVED FO	OR FILING



SHEET NO. 1a .

EPCOR Water Arizona Inc.

(Name of Company)

Mohave Water District (Name of Service Area)

GENERAL WATER RATE

Schedule of Charges

		Tier	One	Tie	er Two	Tier Three		
Meter Sizes	Basic Service Charge	Commodity Rate (per 1,000 gallons)	First Tier (gallons)	Commodity Rate (per 1,000 gallons)	Second Tier (gallons)	Commodity Rate (per 1,000 gallons)	Third Tier (gallons)	
Industrial		C	1 - 5%		2	0.70.8		
5/8x3/4-inch	\$ 14.61	\$ 1.41	0 - 3,000	\$ 2.37	3.001 - 10.000	\$ 3,2946	Over 10,000	
3/4-Inch	\$ 16.88	\$ 1.41	0 - 3,000	\$ 2.37	3,001 - 10,000	\$ 3.2946	Over 10,000	
1-inch	\$ 36.53	\$ 2.37	0 - 25,000	\$ 3.2946	Over 25,000		000	
1 1/2 -inch	\$ 73.05	\$ 2.37	0 - 50,000	\$ 3.2946	Over 50,000			
2-inch	\$ 116.88	\$ 2.37	0 - 80,000	\$ 3.2946	Over 80,000		Verso Man	
3-inch	\$ 233.76	\$ 2.37	0 - 170,000	\$ 3.2946	Over 170,000			
4-inch	\$ 365.25	\$ 2.37	0 - 250,000	\$ 3.2946	Over 250,000			
6-inch	\$ 730.50	\$ 2.37	0 - 450,000	\$ 3.2946	Over 450,000	2 <u> </u>		
8-inch	\$ 1,168.80	\$ 2.37	0 - 750,000	\$ 3.2946	Over 750,000			
10-Inch	\$ 1,680.15	\$ 2.37	0-1,000,000	\$ 3.2946	Over 1,000,000	1.) Statistic	1/2228 - 528304	
12-Inch	\$ 3,141.15	\$ 2.37	0-2,100,000	\$ 3.2946	Over 2,100,000			
Other Public Aut	lorities						1 10 10	
5/8x3/4-inch	\$ 14.61	\$ 2.37	Infinite					
3/4-inch	\$ 16.88	\$ 2.37	Infinite	Contraction and the	+			
1-inch	\$ 36.53	\$ 2.37	Infinite			24. 726 ÷		
1 1/2-inch	\$ 73.05	\$ 2.37	Infinite		- Maria Inter	-		
2-inch	\$ 116.88	\$ 2.37	Infinite		······································		5 12	
3-inch	\$ 233.76	\$ 2.37	Infinite					
4-inch	\$ 365.25	\$ 2.37	Infinite	te com to		- ware -		
6-inch	\$ 730.50	\$ 2.37	Infinite		100000000			
8-inch	\$ 1,168.80	\$ 2.37	Infinite	1996 - 19				
10-inch	\$ 1,680.15	\$ 2.37	Infinite		Con	3		
12-inch	\$ 3,141.15	\$ 2.37	Infinite		10.555 - 5 <u>1</u> 33	- 100000 - 1000		
Other				the second second second				
BHC Veterans Memorial	\$ 14.61	\$ 2.37	0 - 10,000	\$ 3.2946	Over 10,000			

Low Income Surcharge ** \$0.05460

*includes Rlo Residential Customers

**The surcharge will be added to the highest block commodity rate (residential, apartment; industrial and commercial customers only), and will change upon the Company's annual reconciliation of number of participants and top tier usages. Upper tier rate for residential and commercial customers is comprised of the \$3.24 approved rate plus \$0.05460 for the Low Income Surcharge for a total of \$3.2946.

Low Income Program details are noted in the Terms and Conditions section of the General Water Rates.

ISSUED: September 15, 2015 EFFECTIVE: September 1, 2015 Month Day Year Month Day Year ISSUED BY: Shervi L. Hubbard, Director, Regulatory & Rates 2355 W. Pinnacle Peak, Rd., Suite 300, Phoenix, AZ 85027

Decision No. 75268

APPROVED	FOR	FILING
DECISION #	ŧ:'75	268

١.



1

1

Mohave Water District

(Name of Service Area)

	GENERAL WATER RATE (continued)			
	Ferms and Conditions Water service under this Schedule is for the exclusive use of the Customer and water shall not be resold or provided to others.			
	Water service provided under this rate schedule is subject to the Company's Rules and Regulations applicable to Water Service and may be subject to the Company's Miscellaneous Service Charges set forth in Rate Schedule Service Charges.			
	All advances and/or contributions are to include labor, materials, overheads, and all applicable taxes, including all gross-up taxes for income taxes, if applicable.			
	In addition to the collection of regular rates, the utility will collect from its customers a proportionate share of any privilege, sales, use, and franchise tax. Per Commission Rule 14-2-409D(5).			
	** Low Income Program – Monthly Low Income Credit of \$5.84 Is available in the Mohave Water district bringing the basic service charge down from \$14.61 to \$8.77. Requires the completion of a Low Income Program Application. Program is restricted to the first 1,000 eligible residential custom on 5/8 x 3/4 inch meters in the Mohave Water district. Applicants must swear that he/she has annual income below the threshold. The threshold is below 150% of the federal low income guidelines as periodically revised. Applicant may not be claimed as a dependent on another person's tax return. Applicant must reapply each time moving residences. Refusat or fallure to provide acceptable documentation of eligibility, upon request, st result in removal from the low income program. Rebilling of customers under the otherwise applicable rate schedule may occur for periods of inelligibility previously billed under the low income tariff. Annual income means the value of all money and non-cash benefits available for living expenses, from all sources, both taxable and non-taxable, before deductions, for all people who live with the applicant.			
	Other Public Authority (OPA) - National, state, or local governmental agencies or public schools.			
	स्त [े] स्र			
	Ϋ́			
-	ISSUED: September 15, 2015 EFFECTIVE: September 1, 2015			
	Month Day Year Month Day Year September 1, 2013 ISSUED BY: Sheryl L. Hubbard, Director, Regulatory & Rates			

2355 W. Pinnacle Peak, Rd., Suite 300, Phoenix, AZ 86027 ROVED FOR FILING Decision No. 75268

DECISION #: 75248



EPCOR Water Arizona Inc.

(Name of Company)

Mohave Water District (Name of Service Area)

PRIVATE FIRE PROTECTION

Availability

Applicable to all water service rendered for private fire protection purposes other than residential service.

Territory

All certified service areas in Mohave County, Arizona.

Schedule of Charges - Private Fire - Monthly Service Charge

Meter Size	Basic Service Charge	Commodity Rate (per 1,000 gallons)
2-inch	\$ 6.08	\$ 2.37
4-inch	\$ 12.16	\$ 2.37
6-inch	\$ 18.24	\$ 2.37
8-inch	\$ 24.32	\$ 2.37
10-inch	\$ 30.40	\$ 2.37
Private Fire Hydrant	\$ 14.98	\$ 2.37
Public Fire Hydrant	\$ 14.98	\$ 2.37
Public Sprinkler Head	\$ 0.89	\$ 2.37

Taxes

ile.

This rate shall be subject to its proportionate part of any taxes and governmental imposts that are assessed on the basis of gross revenue of this District.

Terms and Conditions

- 1. Private fire protection service will be provided only if the customer purchases his entire water supply from this District.
- 2. The customer will pay, without refund, the entire cost of installing the service connection from the nearest main of adequate size to serve a private fire protection system in addition to all other normal service. If a private fire hydrant is installed, the customer will pay, without refund, the entire cost of installing the fire hydrant.

(continued on next page)

ISSUED:	September 15, 2015 EFFECTIVE	
ISSUED BY:	Month Day Year Sheryl L, Hubbard, Director, Regulatory & R	Month Day Year ates
	2355 W. Pinnacle Peak, Rd., Suite 300,	Phoenix, AZ 85027ROVED FOR FILING
	Decision No. 75268	DECISION #: 75268_



SHEET NO. 2a .

EPCOR Water Arizona	Inc.
(Name of Company)	

ŀ

Mohave Water District (Name of Service Area)

<u>PRIVATE FIRE PROTECTION</u> (continued)

Terms and Conditions (continued)

- The maximum diameter of the service connection will not be more than the diameter of the main to which the service is connected. The maximum diameter of a fire hydrant connection will not be more than the diameter of the main to which the fire hydrant is connected.
- 4. The customer's installation must be such as to separate effectively the fire sprinkler system from that of the customer's regular water service. As a part of the sprinkler service installation, there shall be a detector check or other similar device acceptable to the Company that will indicate the use of water. Any unauthorized use will be charged for at the regular established rate for general metered service, and may be grounds for the Company's discontinuing the fire sprinkler service without liability to the Company.
- 5. There shall be no cross-connection between the fire sprinkler system supplied by water through the Company's fire sprinkler service to any other source of supply without the specific approval of the Company. This specific approval will require, at the customer's expense, a special double check valve installation or other device acceptable to the Company. Any such unauthorized cross-connection may be grounds for immediately discontinuing the sprinkler system service without liability to the Company.
- 6. The Company will supply only such water at such pressure as may be available from time to time as the result of its normal operations of the system. The Company shall not be liable to any party at any time under any circumstances for any damages resulting from high or low water pressure, failure of water supply or malfunction, failure or inadequacy of equipment, regardless of the cause of any such pressure, malfunction, failure or inadequacy.
- 7. Other Public Authority (OPA) National, state, or local governmental agencies or public schools.

ISSUED:	September 15, 2015 EFFECTIVE: Sept	ember 1, 2015
ISSUED BY:	Month Day Year Month D. Shervi L. Hubbard, Director, Regulatory & Rates 2355 W. Pinnacle Peak, Rd., Suite 300, Phoenix,	A CONTRACT OF A DESCRIPTION OF A DESCRIP
5	Decision No. <u>75268</u>	DECISION #:75268_



SHEET NO. 3.

EPCOR Water Arizona Inc. (Name of Company)

1

E

(

Mohave Water District (Name of Service Area)

SERVICE CHARG	ES
This District is authorized to charge the following service charges:	
Service Establishment, Reestablishment and/or Reconnection	Change
As provided for in EPCOR Water Arizona, Inc's Mohave W charge the following rates for the establishment or re-est service:	Vater District Rule No. 2 (D), the Company will ablishment and/or reconnection of water utility
Establishment or Re-establishment of Service	\$35.00
Reconnection of Service (Delinquent)	\$35.00
Water Meter Test (If Correct)	\$35.00
Meter Re-read (If Correct) Deposit Requirement (Residential) Deposit Requirement (Non-Res. Meter)	\$25.00 (a) (a)
Deposit Interest	(a)
NSF Check	\$25.00
Deferred Payment, Per Month	1.50% per month
Late Charge, Per Month	1.50% per month
After Hours Service Charge (b)	\$35.00
(a) Per Commission rules (R14-2-403.B)	
(b) After Hours Service: After regular working hours, on S request.	aturdays, Sundays or holidays if at the customer's
at at at at at at at at at at at at at a	
Month Day Year	uite 300, Phoenix, AZ 85927 ROVED FOR FILING



Mohave Water District (Name of Service Area)

SERVICE CHARGES (continued)

Service and Meter Installation Charges

As provided for in EPCOR Water Arizona Inc.'s Mohave Water District Rule No. 4 (B), the Company will charge the customer, as a refundable advance in aid of construction, an amount for each meter and service line as specified below:

1. Service Line and Meter Installation Charges:

Meter Size	Service Line Installation Charges	Meter Installation Charges	Total
5/8 X 3/4-inch	\$ 370.00	\$ 130.00	\$ 500.00
3/4inch	\$ 370.00	\$ 205.00	\$ 575.00
1-inch	\$ 420.00	\$ 240.00	\$ 660.00
1 1/2 -inch		\$ 450.00	\$ 900.00
2-inch Turbine	\$ 450.00 \$ 580.00	\$ 945.00	\$ 1,525.00
2-inch Compound	\$ 580.00	\$ 1,640.00	\$ 2,220.00
3-inch Turbine	\$ 745.00	\$ 1,420.00	\$ 2,165.00
3-inch Compound	\$ 465.00	\$ 2,195.00	\$ 2,660.00
4-inch Turbine	\$ 1,090.00	\$ 2,270.00	\$ 3,360.00
4-inch Compound	\$ 1,120.00	\$ 3,145.00	\$ 4,265.00
6-inch Turbine	\$ 1,610.00	\$ 4,425.00	\$ 6,035.00
6-inch Compound	\$ 1,630.00	\$ 6,120.00	\$ 7,750.00
8-inch or Larger	Cost	Cost	Cost

Terms and Conditions

i

In addition to the collection of regular rates, the utility will collect from its customers a proportionate share of any privilege, sales, use, and franchise tax. Per Commission Rule 14-2-409(D)(5).

ISSUED:	September 15, 2015	EFFECTIVE:	September 1, 2015
ISSUED BY:	Month Day Year Sheryl L. Hubbard, Director,	Regulatory & Ra	Month Day Year tes
			Phoenix, AZ 850277 ROVED FOR FILING
	Decision No	5. <u>75268</u>	DECISION #: 15268

1st Revised SHEET NO. 4. Cancelling Original SHEET NO. 4.

APPROVED FOR FILING

DECISION # 73145

Mohave Water District (Name of Service Area)

DRIGINAL

FOOTHILLS SYSTEM TARIFF

Facility Construction Advance

All new development (herein defined to be two (2) or more new residential dwelling units and all new commercial units) shall be subject to a refundable advance in aid of construction per residential dwelling unit or equivalent thereof as follows:

Foothills System \$350.00

For purposes of calculating equivalent residential dwelling units:

- a) An equivalent residential dwelling unit equals the use of 202 gallons per day.
- b) Each washing machine in a commercial laundromat shall be equivalent to two (2) residential dwelling units for purposes of calculating facility construction advances.
- c) Each designated parking space in a recreational vehicle park shall be equivalent to forty-three percent (43%) equivalent residential dwelling units for purposes of calculating facility construction advances.
- d) Each motel room, excepting efficiency type units, which are equivalent to one residential unit, shall be equivalent to thirty-nine percent (39%) equivalent residential units for purposes of calculating facility construction advance.
- e) All commercial and industrial facilities will be determined by the required water usage divided by 202.

Terms and Conditions

Subject to the terms and conditions of the Foothills System Tariff and the applicable rules, regulations and conditions of the Mohave Water District of EPCOR Water Arizona, Inc. and the Arizona Corporation Commission.

ISSUED:	May 22, 2007 EF	FFECTIVE:	May 21, 2007
	Month Day Year	541 541 7	Month Day Year
ISSUED BY;	Thomas M. Broderick, M	Aanager, Rate	es and Regulation
	19820 N. 7th St., Suite 201, Pt	hoenix, AZ 8	5024

Decision No. 69440

Original SHEET NO. 5 SHEET NO. 5

Mohave Water District (Name of Service Area)

ORIGINAL

CURTAILMENT PLAN FOR MOHAVE WATER DISTRICT

(Template 063004)

ADEQ Public Water System No: 04-07-099

EPCOR Water Arizona, Inc. ("Company"), is authorized to curtail water service to all customers within its certificated area under the terms and conditions listed in this tariff.

This curtailment plan shall become part of the Arizona Department of Environmental Quality Emergency Operations Plan for the Company.

The Company shall notify its customers of this new tariff as part of its next regularly scheduled billing after the effective date of the tariff or no later than sixty (60) days after the effective date of the tariff.

The Company shall provide a copy of the curtailment tariff to any customer, upon request.

Stage 1 Exists When:

Company is able to maintain water storage in the system at 100 percent of capacity and there are no known problems with its well production or water storage in the system.

Restrictions: Under Stage 1, Company is deemed to be operating normally and no curtailment is necessary.

Notice Requirements: Under Stage 1, no notice is necessary.

Stage 2 Exists When:

- Company's water storage or well production has been less than 80 percent of capacity for at least 48 a consecutive hours, and
- b. Company has identified issues such as a steadily declining water table, increased draw down threatening pump operations, or poor water production, creating a reasonable belief the Company will be unable to meet anticipated water demand on a sustained basis.

Restrictions: Under Stage 2, the Company may request the customers to voluntarily employ water conservation measures to reduce water consumption by approximately 50 percent. Outside watering should be limited to essential water, dividing outside watering on some uniform basis (such as even and odd days) and eliminating outside watering on weekends and holidays.

(continued on next page)

ISSUED: Oct. 24, 2007 Month Day Year ISSUED BY:

EFFECTIVE: Oct. 24, 2007 Month Day Year Thomas M. Broderick, Director, Rates & Regulation 2355 W. Pinnacle Peak Rd., Suite 300, Phoenix, AZ 85027

Decision No. 69983 (Administratively Approved)

APPROVED FOR FILING **DECISION # 73145**

Original SHEET NO. 5a SHEET NO. 5a

Mohave Water District (Name of Service Area)

DRIGINAL

CURTAILMENT TARIFF

<u>Notice Requirements</u>: Under Stage 2, the Company is required to notify customers by delivering written notice door to door at each service address, or by United States first class mail to the billing address or, at the Company's option, both. Such notice shall notify the customers of the general nature of the problem and the need to conserve water.

Stage 3 Exists When:

- Company's total water storage or well production has been less than 50 percent of capacity for at least 24 consecutive hours, and
- b. Company has identified issues such as a steadily declining water table, increased draw down threatening pump operations, or poor water production, creating a reasonable belief the Company will be unable to meet anticipated water demand on a sustained basis.

<u>Restrictions:</u> Under Stage 3, Company shall request the customers to voluntarily employ water conservation measures to reduce daily consumption by approximately 50 percent. All outside watering should be eliminated, except livestock, and indoor water conservation techniques should be employed whenever possible. Standpipe service shall be suspended.

Notice Requirements:

- Company is required to notify customers by delivering written notice to each service address, or by United States first class mail to the billing address or, at the Company's option, both. Such Notice shall notify the customers of the general nature of the problem and the need to conserve water.
- Beginning with Stage 3, Company shall post at least four (4) signs showing the curtailment stage. Signs shall be posted at the well and/or pump sites located within the Mohave Water District.
- Company shall notify the Consumer Services Section of the Utilities Division of the Corporation Commission at least 12 hours prior to entering Stage 3.

Once Stage 3 has been reached, the Company must begin to augment the supply of water by either hauling or through an emergency interconnect with an approved water supply in an attempt to maintain the curtailment at a level no higher than Stage 3 until a permanent solution has been implemented.

(continued on next page)

ISSUED: Oct Month ISSUED BY:

Oct. 24, 2007 Month Day Year Thomas M. Broderick, Director, Rates & Regulation 2355 W. Pinnacle Peak Rd., Suite 300, Phoenix, AZ 85027

Decision No. 69983 (Administratively Approved)

APPROVED	FOR FILING
DECISION #	‡ <u>73145</u>

Original SHEET NO. <u>5b</u>. SHEET NO. <u>5b</u>.

Mohave Water District (Name of Service Area)

DRIGINAL

CURTAILMENT TARIFF

Stage 4 Exists When:

- Company's total water storage or well production has been less than 25 percent of capacity for at least 12 consecutive hours, and
- b. Company has identified issues such as a steadily declining water table, increased draw down threatening pump operations, or poor water production, creating a reasonable belief the Company will be unable to meet anticipated water demand on a sustained basis.

<u>Restrictions:</u> Under Stage 4, Company shall inform the customers of a mandatory restriction to employ water conservation measures to reduce daily consumption. Failure to comply will result in customer disconnection. The following uses of water shall be prohibited:

- Irrigation of outdoor lawns, trees, shrubs, or any plant life is prohibited
- Washing of any vehicle is prohibited
- The use of water for dust control or any outdoor cleaning uses is prohibited
- The use of drip or misting systems of any kind is prohibited
- The filling of any swimming pool, spas, fountains or ornamental pools is prohibited
- The use of construction water is prohibited
- Restaurant patrons shall be served water only upon request
- Any other water intensive activity is prohibited

The Company's operation of its standpipe service is prohibited. The addition of new service lines and meter installations is prohibited.

Notice Requirements:

- Company is required to notify customers by delivering written notice to each service address, or by United States first class mail to the billing address or, at the Company's option, both. Such notice shall notify the customers of the general nature of the problem and the need to conserve water.
- Beginning with Stage 4, Company shall post at least four (4) signs showing the curtailment stage. Signs shall be posted at the well and/or pump sites located within the Mohave Water District
- Company shall notify the Consumer Services Section of the Utilities Division of the Corporation Commission at least 12 hours prior to entering Stage 4.

(continued on next page)

ISSUED:	Oct. 24, 2007	EFFECTIVE:	Oct. 24	, 2007
	Month Day Year	TERMINERAL CONTRACTOR	Month Da	
ISSUED BY:	Thomas M. Bro	derick, Director, Rate	s & Regulat	ion
	2355 W. Pinnacle Pe	ak Rd., Suite 300, Pho	penix, AZ 8	35027

Decision No. 69983 (Administratively Approved)

APPROVED FOR FILING	3
DECISION # 73145	

Original SHEET NO. <u>5c</u>. SHEET NO. <u>5c</u>.

Mohave Water District
(Name of Service Area)

ORIGINAL

CURTAILMENT TARIFF

Customers who fail to comply with the above restrictions will be given a written notice to end all outdoor use. Failure to comply within two (2) working days of receipt of the notice will result in temporary loss of service until an agreement can be made to end unauthorized use of outdoor water. To restore service, the customer shall be required to pay all authorized reconnection fees. If a customer believes he/she has been disconnected in error, the customer may contact the Commission's Consumer Services Section at 1-800-222-7000 to initiate an investigation.

Once Stage 4 has been reached, the Company must augment the supply of water by hauling or through an emergency interconnect from an approved supply or must otherwise provide emergency drinking water for its customers until a permanent solution has been implemented.

ISSUED:	Oct. 24, 2007	EFFECTIVE:	Oct. 24, 2007		
	Month Day Year		Month	Day	Year
ISSUED BY:	Thomas M. Broderick, Director, Rates & Regulation				
	2355 W. Pinnacle F	eak Rd., Suite 300, Ph	oenix, A	Z 850	27

Decision No. 69983 (Administratively Approved)

APPROVED FOR FILING DECISION # 73145

Original SHEET NO. 6.

EPCOR Water Arizona, Inc. (Name of Company) (623) 445-2416 (Water Conservation Phone)

> Mohave Water District (Name of Service Area)

ORIGINAL

Local and/or Regional Messaging Program Tariff - BMP 1.1

PURPOSE

A program for the Company to actively participate in a water conservation campaign with local or regional advertizing (Modified Non-Per Capita Conservation Program BMP Category 1: Public Awareness/Public Relations 1.1: Local and/or Regional Messaging Program).

REQUIREMENTS

The requirements of this tariff are governed by Rules of the Arizona Corporation Commission and were adapted from the Arizona Department of Water Resources' Required Public Education Program and Best Management Practices in the Modified Non-Per Capita Conservation Program.

- The Company or designated representative shall actively participate in water conservation campaign with local and/or regional advertising.
- 2. The campaign shall promote ways for customers to save water.
- The Company shall facilitate the campaign through one or more of the following avenues (not an all inclusive list):
 - a. Television commercials
 - b. Radio commercials
 - c. Websites
 - d. Promotional materials
 - e. Vehicle signs
 - f. Bookmarks
 - g. Magnets
- The Company shall keep a record of the following information and make it available to the Commission upon request:
 - a. A description of the messaging program implemented and program dates.
 - b. The number of customers reached (or an estimate).
 - c. Costs of Program implementation.

ISSUED:	February 20, 2012	EFFECTIVE:	Janua	ry 20	. 2012
	Month Day Year		Month	Day	Year
ISSUED BY:	Tom Broderick, Director, Rates				
	2355 W. Pinnacle Peak Rd., Suite 300, Phoenix, AZ 85027				

Decision No. 72741

Original SHEET NO. 6a

EPCOR Water Arizona, Inc. (Name of Company) (623) 445-2416 (Water Conservation Phone)

> Mohave Water District (Name of Service Area)

DRIGINA

Youth Conservation Education Program Tariff – BMP 2.2

PURPOSE

A program for the Company to promote water conservation by increasing students' understanding of water resources and the need to conserve (Modified Non-Per Capita Conservation Program BMP Category 2: Conservation Education and Training 2.2: Youth Conservation Education Program).

REQUIREMENTS

The requirements of this tariff are governed by Rules of the Arizona Corporation Commission and were adapted from the Arizona Department of Water Resources' Required Public Education Program and Best Management Practices in the Modified Non-Per Capita Conservation Program.

- The Company or designated representative shall work with schools in its service area to increase students' understanding of water resources and to promote water conservation.
- The Company shall provide a combination of instructional assistance, education materials, teacher education, classroom presentations, and field trips to water related facilities.
- 3. The Company shall provide the following teacher resources.
 - a. Offer Project WET (Water Education for Teachers) workshops to teachers twice yearly. In lieu of Project WET the Company may market its Water Conservation Assembly Program to all schools within its service area. The Water Conservation Assembly Program will focus on teaching students about water resources and water conservation. The assembly itself will be an interactive water conservation discussion.
 - b. Provide free resource materials and information upon request.
 - c. Provide in-classroom presentations upon request.
- 4. The Company shall make available free take home educational materials for elementary school students.
- 5. The Company shall keep a record of the following information and make it available upon request.
 - a. A description of the youth conservation education process implemented.
 - b. The number of students reached (or an estimate).
 - c. A description of the written water conservation material provided free to students.
 - d. Costs of the Youth Conservation Education Program implementation.

ISSUED:	February 20, 2012	EFFECTIVE:	Janua	ry 20	, 2012
	Month Day Year		Month	Day	Year
ISSUED BY:	Tom Broderick, Director, Rates				
	2355 W. Pinnacle Peak Rd., Suite 300, Phoenix, AZ 85027				

Decision No. 72741

Original SHEET NO. 6b .

EPCOR Water Arizona, Inc. (Name of Company) (623) 445-2416 (Water Conservation Phone)

> Mohave Water District (Name of Service Area)

ORIGINAL

New Homeowner Landscape Information Tariff – BMP 2.3

PURPOSE

A program for the Company to promote the conservation of water by providing a landscape information package for the purpose of educating its new customers about low water use landscaping (Modified Non-Per Capita Conservation Program BMP Category 2: Conservation Education and Training 2.3: New Homeowner Landscape Information).

REQUIREMENTS:

The requirements of this tariff are governed by Rules of the Arizona Corporation Commission and were adapted from the Arizona Department of Water Resources' Required Public Education Program and Best Management Practices in the Modified Non-Per Capita Conservation Program.

- Upon establishment of water service the Company shall offer and make available upon request a free "Homeowner Landscape Packet" to each new customer in the Company's service area. The packet will include at a minimum: a cover letter describing the water conservation expectations for all customers in the Company's service area, applicable rate tariffs, a basic interior/exterior water saving pamphlet, xeriscape landscape information, a list of low water use trees, plants, shrubs, etc., watering guidelines, and a rain water harvesting pamphlet.
- 2. Upon customer request, the Company shall provide:
 - a. On-site consultations on low water use landscaping and efficient watering practices. b. A summary of water saving options.
- The Company shall keep a record of the number of packets provided to new customers and make it available to the Commission upon request.

ISSUED:	February 20, 2012	EFFECTIVE:	Janua	ry 20, 2012
ISSUED BY:	Month Day Year Tom Broderick, Director, Rates	S	Month	Day Year
	2355 W. Pinnacle Peak Rd., S	uite 300, Phoe	enix, AZ	85027

Decision No. 72741

Original SHEET NO. 6c .

EPCOR Water Arizona, Inc. (Name of Company) (623) 445-2416

(Water Conservation Phone)

Mohave Water District (Name of Service Area)

ORIGINAL

Residential Audit Program Tariff – BMP 3.1

PURPOSE

.

A program for the Company to promote water conservation by providing customers with information on performing water audits to determine conservation opportunities at their residence (Modified Non-Per Capita Conservation Program BMP Category 3: Outreach Services 3.1: Residential Audit Program).

REQUIREMENTS

The requirements of this tariff are governed by Rules of the Arizona Corporation Commission and were adapted from the Arizona Department of Water Resources' Required Public Education Program and Best Management Practices in the Modified Non-Per Capita Conservation Program.

- 1. The Company shall offer self-audit information.
- The Company or designated representative shall provide all customers that request them with a self-audit kit.
- 3. The kit shall include detailed instructions and tools for completing the water audit including information on how to check their water meter. The audit kit shall include but not be limited to information on checking the following components: irrigation system, pool, water features, toilets, faucets and shower.
- 4. If requested, the Company shall assist the customer in a self-water audit and assist the customer in determining what might be causing high water usage as well as supply customer with information regarding water conservation and landscape watering guidelines. As part of the water audit, and if requested to do so by the customer, the Company shall confirm the accuracy of the customer meter (applicable meter testing fees shall apply).
- The Company shall keep a record of the following information and make it available to the Commission upon request:
 - a. A description of the water conservation material provided in the kit.
 - b. The number of kits provided to customers.
 - c. Implementation costs of the Residential Audit Program.

ISSUED:	February 20, 2012	EFFECTIVE:	Janua	ry 20, 2012	
	Month Day Year		Month	Day Year	
ISSUED BY:	Tom Broderick, Director, Rates				
	2355 W. Pinnacle Peak Ro	., Suite 300, Phoe	enix, AZ	85027	

Decision No. 72741

APPROVED FOR FILING	
DECISION # 73145	

Original SHEET NO. 6d

EPCOR Water Arizona, Inc. (Name of Company) (623) 445-2416 (Water Conservation Phone)

Mohave Water District (Name of Service Area)

DRIGINAL

Residential Interior Retrofit Program Tariff - BMP 3.4

PURPOSE

A program for the Company to promote water conservation by providing residential customers free or low cost plumbing fixtures for their residence (Modified Non-Per Capita Conservation Program BMP Category 3: Outreach Services 3.4: Residential Interior Retrofit Program).

REQUIREMENTS

The requirements of this tariff are governed by Rules of the Arizona Corporation Commission and were adapted from the Arizona Department of Water Resources' Required Public Education Program and Best Management Practices in the Modified Non-Per Capita Conservation Program.

- The Company or designated representative shall provide to residential customers that request them that live in homes built prior to the adoption of the 1990 Uniform Plumbing Code free or low cost low water use fixtures such as faucets, faucet aerators, low flow shower heads, toilets and toilet dams. The Company must offer the fixtures/fixture retrofits to all residential customers meeting the above criteria unless the Company can demonstrate that targeting certain portions of its water service area is likely to yield the highest participation and/or potential water savings.
- 1. The Company or designated representative shall provide to residential customers
- 2. The fixtures or retrofit kit shall include detailed instructions for installing the retrofit fixtures.
- 3. The Company shall select appropriate communications channels to advertize the program.
- The Company shall keep a record of the following information and make it available to the Commission upon request:
 - a. A description of the Residential Interior Retrofit Program including a description of the fixtures provided to customers and estimated water savings as a result of Program implementation.
 - b. The number of retrofit fixtures requested by customers and the number of fixtures provided.
 - c. Costs of the Residential Interior Retrofit Program.



Decision No. 72741

DRIGINAL

Original SHEET NO. 6e .

EPCOR Water Arizona, Inc. (Name of Company) (623) 445-2416 (Water Conservation Phone)

Mohave Water District (Name of Service Area)

Customer High Water Use Inquiry Resolution Tariff - BMP 3.6

PURPOSE

A program for the Company to assist its customers with their high water-use inquiries and complaints (Modified Non-Per Capita Conservation Program BMP Category 3: Outreach Services 3.6: Customer High Water Use Inquiry Resolution).

REQUIREMENTS

The requirements of this tariff are governed by Rules of the Arizona Corporation Commission and were adapted from the Arizona Department of Water Resources' Required Public Education Program and Best Management Practices in the Modified Non-Per Capita Conservation Program.

- 1. The Company shall handle high water use inquiries as calls are received.
- Calls shall be taken by a customer service representative who has been trained on typical causes of high water consumption as well as leak detection procedures that customers can perform themselves.
- Upon request by the customer or when the Company determines it is warranted, a trained Field Technician shall be sent to the customer's residence to verify consumption and conduct a leak detection inspection and further assist the customer with water conservation measures.
- The Company shall follow up on every customer inquiry or complaint and keep a record of inquiries and follow-up activities. The Company shall make this information available to the Commission upon request.

ISSUED:	February 20, 2012	EFFECTIVE:	Janua	ry 20, 2012	
	Month Day Year		Month	Day Year	
ISSUED BY:	Tom Broderick, Director, Rates				
	2355 W. Pinnacle Peak R	d., Suite 300, Phoe	enix, AZ	85027	

Decision No. 72741

Original SHEET NO. 6f .

EPCOR Water Arizona, Inc. (Name of Company) (623) 445-2416 (Water Conservation Phone)

> Mohave Water District (Name of Service Area)

DRIGINAL

Customer High Water Use Notification Tariff – BMP 3.7

PURPOSE

A program for the Company to monitor and notify customers when water use seems to be abnormally high and provide information that could benefit those customers and promote water conservation (Modified Non-Per Capita Conservation Program BMP Category 3: Outreach Services Program 3.7: Customer High Water Use Notification).

REQUIREMENTS

The requirements of this tariff are governed by Rules of the Arizona Corporation Commission and were adapted from the Arizona Department of Water Resources' Required Public Education Program and Best Management Practices in the Modified Non-Per Capita Conservation Program.

- 1. The Company shall track water usage for each customer and notify the customer if water use seems excessive for that particular billing for that time of the year.
- 2. The Company shall identify customers with high consumption, verify the high consumption, and investigate each instance to determine the possible cause.
- 3. The Company shall contact the high water use customers via telephone, email, by mail or in person. The Company shall contact the customer as soon as practical in order to minimize the possible loss of water. The customer will not be required to do anything to receive this notification.
- 4. In the notification the Company shall explain some of the most common water usage problems and common solutions and points of contact for dealing with the issues.
- 5. In the notification, the customer will be reminded of possible high water-consumption occurrences, such as: a. Leaks, running toilets, or valves or flappers that need to be replaced.
 - b. Irrigation system valves or sprinkler heads which may be leaking.
 - c. Sprinklers that may be watering the house, sidewalk, or street, etc. increasing irrigation requirements.
 - d. Leaking pool or spas and possible leaks around pumps.
 - e. More people in the home than usual taking baths and showers.

February 20, 2012

Month

- f. Doing more loads of laundry than usual.
- g. Doing a landscape project or starting a new lawn.
- h. Washing vehicles more often than usual.

(Continued on Sheet No. 6g)

ISSUED:

Day Year ISSUED BY: _____ Tom Broderick, Director, Rates

EFFECTIVE: January 20, 2012 Month Day Year

2355 W. Pinnacle Peak Rd., Suite 300, Phoenix, AZ 85027

Decision No. 72741

APPROVED FOR FILING DECISION # 73145

Original SHEET NO. 6g

EPCOR Water Arizona, Inc. (Name of Company) (623) 445-2416 (Water Conservation Phone)

Mohave Water District (Name of Service Area)

ORIGINAL

Customer High Water Use Notification Tariff - BMP 3.7

(Continued)

- The Company shall offer water conservation information that could benefit the customer, such as, but not limited to, audit programs, publications, and rebate programs.
- 7. The Company shall assist the customer in determining what might be causing the high water usage as well as offer the customer information regarding water conservation and landscape watering guidelines. The Company shall confirm the accuracy of the customer meter if requested to do so by the customer (applicable meter testing fees shall apply).
- 8. The type of notification, the timing of the notification (i.e., how long after high water use was discovered by the Company), and the criteria used for determining which customers are notified shall be recorded. The Company shall make this information available to the Commission upon request.

ISSUED:	February 20, 2012	EFFECTIVE:	Janua	ry 20, 2012	
	Month Day Year		Month	Day Year	
ISSUED BY:	Tom Broderick, Director, Rates				
	2355 W. Pinnacle Peak Rd., Suite 300, Phoenix, AZ 85027				

Decision No. 72741

Original SHEET NO. 6h .

EPCOR Water Arizona, Inc. (Name of Company) (623) 445-2416 (Water Conservation Phone)

> Mohave Water District (Name of Service Area)

ORIGINAL

Leak Detection Program Tariff – BMP 4.1

PURPOSE

A program for the Company to systematically evaluate its water distribution system to identify and repair leaks (Modified Non-Per Capita Conservation Program Best Management Practice Category 4: Physical System Evaluation and Improvement 4.1 Leak Detection Program).

REQUIREMENTS

The requirements of this tariff are governed by Rules of the Arizona Corporation Commission and were adapted from the Arizona Department of Water Resources' Required Public Education Program and Best Management Practices in the Modified Non-Per Capita Conservation Program.

On a systematic basis, the Company shall perform leak detection inspections of its distribution system to identify and fix leaks.

This program shall be implemented through a strategy of targeting certain portions of the water service area which will vield the highest potential for water savings first.

- The Company shall implement a comprehensive leak detection and repair program to attain and maintain a goal of less than 10 percent unaccounted for water loss in its system(s). The program must include auditing procedures, in-field leak detection and repair efforts. The Company shall take whatever practical steps are necessary to ensure that its water system is operating at optimal efficiency.
- 2. On a systematic basis, at least every two years (annually for smaller systems), the Company shall visually inspect its above ground water distribution system (to include hydrants, valves, tanks, pumps, etc. in the distribution system) to identify and repair leaks. Detection shall be followed by repair or in some cases replacement. Repair vs. replacement will depend upon site-specific leakage rates and costs.
- 3. Leak Detection efforts should focus on the portion of the distribution system with the greatest expected problems, including:
 - areas with a history of excessive leak and break rates;
 - b. areas where leaks and breaks can result in the heaviest property damage;
 - c. areas where system pressure is high;
 - d. areas exposed to stray current and traffic vibration;
 - e. areas near stream crossings; and,
 - f. areas where loads on pipe may exceed design loads.

Month

(Continued on Sheet No. 6i)

ISSUED:

February 20, 2012 Day Year

EFFECTIVE: January 20, 2012 Month Day Year

ISSUED BY: Tom Broderick, Director, Rates 2355 W. Pinnacle Peak Rd., Suite 300, Phoenix, AZ 85027

Decision No. 72741

APPROVED FOR FILING DECISION # 73145

Original SHEET NO. 6i

DECISION # 73145

EPCOR Water Arizona. Inc. (Name of Company) (623) 445-2416 (Water Conservation Phone)

Mohave Water District (Name of Service Area)

DRIGINAL

Leak Detection Program Tariff – BMP 4.1 (continued)

- 4. The Company shall keep accurate and detailed records concerning its leak detection and repair/rehabilitation program and the associated costs. Records of repairs shall include: possible causes of leak; estimated amount of water lost; and date of repair. These records shall be made available to the Commission upon request.
- 5. The Company shall maintain a complete set of updated distribution system maps.
- The Company shall conduct a water audit annually which includes the following steps to determine how efficient each water system is operating and where the losses might be.
 - a. Use coordinated monthly source and service meter readings to calculate how much water enters and leaves the system during the 12 month review period.
 - b. Track and estimate any unmetered authorized uses.
 - c. Calculate the total amount of leakage using the following formula:

Unaccounted for water (%) = [(Production and/or purchased water minus metered use & estimated authorized un-metered use) / (Production and/or purchased water)] x 100%

- d. Authorized un-metered uses may include firefighting, main flushing, process water for water treatment plants, etc. Water losses include all water that is not identified as authorized metered water use or authorized un-metered use.
- e. Determine possible reasons for leakage, including physical leaks and unauthorized uses.
- Analyze results to determine the improvements needed, such as, better accounting practices, leak survey or replacing old distribution pipes.
- The Company shall keep accurate and detailed records concerning its annual water audit results. These records shall be made available to the Commission upon request.

ISSUED:	February 20, 2012	EFFECTIVE:	January 20, 2	012
	Month Day Year		Month Day Y	ear
ISSUED BY:	Tom Broderick, Director,	Rates	and a second	
	2355 W. Pinnacle Peak	Rd., Suite 300, Phoe	nix, AZ 85027	
	Decision	n No. 72741		
	Decision	TNO. <u>12141</u>	APP	ROVED FOR FILING

Original SHEET NO. 6j .

EPCOR Water Arizona, Inc. (Name of Company) (623) 445-2416 (Water Conservation Phone)

Mohave Water District (Name of Service Area)

DRIGINAL

Meter Repair and/or Replacement Tariff – BMP 4.2

PURPOSE

A program for the Company to systematically assess all in-service water meters (including Company production meters) in its water service area to identify under-registering meters and to repair or replace them (Modified Non-Per Capita Conservation Program Best Management Practice Category 4: Physical System Evaluation and Improvement 4.2 Meter Repair and/or Replacement Program).

REQUIREMENTS

The requirements of this tariff are governed by Rules of the Arizona Corporation Commission and were adapted from the Arizona Department of Water Resources' Required Public Education Program and Best Management Practices in the Modified Non-Per Capita Conservation Program.

- On a systematic basis, the Company will replace all 2-inch and smaller in-service water meters at least once every fifteen years.
- The Company will test all meters that have caused a meter reading complaint to be filed with the Arizona Corporation Commission.
- Meters larger than 2-inch shall be tested for one of the following reasons:

 A meter reading complaint is filed with the Company by a customer or Arizona Corporation Commission Staff,
 A meter has been in service for five years.
- 4. The test will be accomplished by one of the following:
 - a. Having the meter pulled and having a Company Technician physically inspect each meter and its fittings for leaks, registers which may have become loose or are not properly attached to the meter and could be under-registering or other broken parts which need repair.
 - b. Utilizing equipment to verify that all electronic components are within manufacturer specifications and are operating properly.
- 5. In addition, meters shall be randomly selected for flow testing utilizing a flow through detector testing meter.
- All replacement water meters shall register in gallons:
 a. All new 1-inch and smaller meters that are installed will register usage in 1 gallon increments,
 b. All new 1-1/2-inch through 4-inch meters that are installed will register in 10 gallon increments, and
 c. All new 6-inch and larger meters that are installed will register in 100 gallon increments.
- The Company shall keep records on the number of meters that were replaced and make this information available to the Commission upon request.

ISSUED: February 20, 2012 EFFECTIVE: January 20, 2012 Month Day Year Month Day Year ISSUED BY: Tom Broderick, Director, Rates 2355 W. Pinnacle Peak Rd., Suite 300, Phoenix, AZ 85027

Decision No. 72741

Original SHEET NO. 6k

EPCOR Water Arizona, Inc. (Name of Company) (623) 445-2416 (Water Conservation Phone)

Mohave Water District (Name of Service Area)

ORIGINAL

WATER SYSTEM TAMPERING TARIFF - BMP 5.2

PURPOSE

The purpose of this tariff is to promote the conservation of groundwater by enabling the Company to bring an action for damages or to enjoin any activity against a person who tampers with the water system.

REQUIREMENTS:

The requirements of this tariff are governed by Rules of the Arizona Corporation Commission, specifically Arizona Administrative Code ("AAC") R14-2-410 and the Arizona Department of Water Resources' Required Public Education Program and Best Management Practices in the Modified Non-Per Capita Conservation Program.

- 1. In support of the Company's water conservation goals, the Company may bring an action for damages or to enjoin any activity against a person who: (1) makes a connection or reconnection with property owned or used by the Company to provide utility service without the Company's authorization or consent; (2) prevents a Company meter or other device used to determine the charge for utility services from accurately performing its measuring function; (3) tampers with property owned or used by the Company; or (4) uses or receives the Company's services without the authorization or consent of the Company and knows or has reason to know of the unlawful diversion, tampering or connection. If the Company's action is successful, the Company may recover as damages three times the amount of actual damages.
- 2. Compliance with the provisions of this tariff will be a condition of service.
- The Company shall make available to all its customers a complete copy of this tariff and AAC R14-2-410. The customers shall follow and abide by this tariff.
- If a customer is connected to the Company water system and the Company discovers that the customer has taken any of the actions listed in No. 1 above, the Company may terminate service per AAC R14-2-410.
- If a customer believes he/she has been disconnected in error, the customer may contact the Commission's Consumer Services Section at 1-800-222-7000 to initiate an investigation.

ISSUED:	February 20, 2012	EFFECTIVE:	Janua	ily 20,	2012
	Month Day Year		Month	Day	Year
ISSUED BY:	Tom Broderick, Director, Rates				
	2355 W. Pinnacle Peak Rd., Suite 300, Phoenix, AZ 85027				

Decision No. 72741

Original SHEET NO. 7.

EPCOR Water Arizona, Inc. (Name of Company)

> Mohave Water District (Name of Service Area)

ORIGINAL

TARIFF

WATER SERVICES TERMINATION AGREEMENT WITH THE CITY OF BULLHEAD CITY

EPCOR Water Arizona, Inc. ("Company") has been granted a variance from Arizona Corporation Commission Rule A.A.C. R14-2-410.A.2 for the limited purpose of entering into a Water Service Termination Agreement ("Agreement") with the City of Bullhead City ("City"), a municipal provider of wastewater service, for common customers purchasing water from the Company and wastewater from the City. The purpose of this Tariff, and the authorized variance from A.A.C. R14-2-410.A.2, is to assist the City in collecting delinquent payments for wastewater utility service provided to common customers of the Company.

The Company shall comply with the terms and conditions of the Agreement.

The Agreement with the City is attached to and incorporated into this tariff.

ISSUED: <u>May 24, 2004</u> EFFECTIVE: <u>May 25, 2004</u> Month Day Year <u>Month Day Year</u> ISSUED BY: <u>David Stephenson, Director Rates</u> 19820 N. 7th St., Suite 201, Phoenix, AZ 85024

Decision No. 66998

ORIGINAL

EPCOR Water Arizona Inc. (Name of Company)

Original SHEET NO. 8.

Mohave Water District (Name of Service Area)

		INTERIM RATE	SURCHARGE	
Availe				
		ered Residential, Commercial, the Company. Customers ex general service under the Con		
Rate				
	All Consumption			
			Commodity Rate (per 1,000 gallons)]
		Interim Rate Surcharge	\$ 1.2045	
				4
1.	Conditions			
	remain in effect until n	displayed as a separate line i new rates are approved for this	tem on the customers	s' monthly bill. This surcharge will
			, district.	
erms e	and Conditions			
	In addition to the colle	ction of regular rates, the utilit	v will collect from its c	ustomers a proportionate share
		the and nationise tax, per Co	mmission Rule 14-2-	409.D.5.
		ule shall be subject to their pro essed directly or indirectly on vice provided or the volume of		r taxes or other governmental derived from this Schedule, or chased or cold
1	A 1-1/2% late payment	Denalty will be applied to ano	ount halanses at 1	
	after the postmark date Water District Rules an		Rule 8 (H) of EPCOF	d within twenty-five (25) days R Water Arizona Inc. 's Mohave
		ie regulatoria,		
	ISSUED:	April 29, 2019 EF	FECTIVE: April 1	. 2019
	ISSUED BY:	Shervi L. Hubbard, Director, 2355 W. Pinnacle Peak Rd.	Month D Regulatory & Rates Suite 300, Phoenix, A	
		Decision No. 3		P
				APPROVED FOR FILI
				DECISION #: T714



EPCOR Water Arizona, Inc. (Name of Company)

Mohave Water District (Name of Service Area)

ADJUSTOR MECHANISMS

POWER COST ADJUSTOR MECHANISM ("PCAM")

The PCAM allows the Company to pass through purchase power costs for any gas or electric service provider supplying retail service to the Company to its customers. Details can be found in the Company's Power Cost Adjustor Mechanism Plan of Administration.

Applicability

Applicable to all customers served by this service area.

PCAM Surcharge Rate for all Customers: All usage per 1,000 gallons per month

\$ (0.0300)

Terms and Conditions

The Company will annually file with the Commission by August 30 the proposed annual PCAM surcharge for the reporting period of July 1 (prior year) through June 30 (current year). The filing shall contain a summary of all gas and electrical costs, total collections from the surcharge, and the updated surcharge amount. All documentation to support the proposed surcharge will be included.

As part of each annual filing, the Company will perform a reconciliation for the prior reporting period comparing the amounts recovered from/refunded to customers to the amount of increase/decrease in power expenses due to changes in rates for that same period resulting in either an under / (over) recovery. This true-up will be included in the annual calculation.

The annual PCAM surcharge will be calculated based on the historic consumption of the applicable customers from the previous twelve months.

The revised PCAM surcharge will be effective on October 1 of each year.

The PCAM surcharge will appear on each applicable customer bill as a separate line item.

All rates in this Schedule shall be subject to their proportionate part of any taxes or other governmental imposts that are assessed directly or indirectly on the basis of revenues derived from this Schedule.

ISSUED: ISSUED BY: August 30, 2019 EFFECTIVE: October 1, 2019 Month Day Year Month Day Year Sheryl L. Hubbard, Director, Regulatory & Rates 2355 W. Pinnacle Peak, Rd., Suite 300, Phoenix, AZ 85027

Decision No. 75268

APPROVED FOR FILING

DECISION #:74162

ORIGINAL

SHEET NO. 9.

EPCOR Water Arizona Inc.

Mohave Water District (Name of Service Area)

CUSTOMER ASSISTANCE PROGRAMS

LOW INCOME ASSISTANCE PROGRAM TARIFF

LOW INCOME ASSISTANCE PROGRAM

The Low Income Assistance Program ("Program") offered by the Company is designed as a short-term relief program. The program provides assistance to residential customers in the Mohave Water District. Customers must complete the Low Income Assistance Application and provide necessary documentation to show they meet the qualifying guidelines. Details can be found in the Company's Plan of Administration for the program.

Availability

Customer that meet the eligibility requirements shall be enrolled in the program on a first come, first served basis up to a maximum level of 620 participants. Once the program has reached full participation, any future applicants will be placed on a wait list.

To qualify, applicants must:

- Be a resident and residential customer in the Mohave Water District.
- Be the primary account holder or a person residing in housing in a homeowner's association, apartment complex or mobile home park.
- · Not be claimed as a dependent on another person's tax return
- Not have gross annual household income that exceeds 200% of the Federal Poverty Guidelines for the current year (to be updated annually).

There is an annual recertification requirement whereby the applicant must reapply each year based on the timeline determined by the Company.

Low Income Credit

Those customers that are the primary account holder will receive a monthly credit of \$10.00 on their bill. For those customers who reside in multi-unit housing, checks will be written on a bi-annual basis for the number of months that the customer is eligible for the credit during that 6-month period.

Low Income Surcharge

The low income assistance credit will be recovered via a surcharge on the high-usage block to residential and commercial customers in the Mohave water district. Please see the General Water Rate Tariff for the actual surcharge amounts.

1	Continued on Sheet 9a						
	ISSUED:	MM DD YY EFFECTIVE: July 1, 2019					
	ICOURD DV	Month Day Year Month Day Year	11				
	ISSUED BY:	Sheryl L. Hubbard, Director, Regulatory & Rates 2355 W. Pinnacle Peak Rd., Phoenix, AZ 85027					
		Decision No. XXXXX					
		APPROVED FOR FILI					
		5 85 5 A R	Page 25 of 66				
		DECISION # 77167					

SHEET NO. 9a .

H

EPCOR Water Arizona Inc.

Mohave Water District

(Name of Service Area)

CUSTOMER ASSISTANCE PROGRAMS

LOW INCOME ASSISTANCE PROGRAM TARIFF

(continued)

Reporting

The Company will file with Docket Control, by March 31 of each year, an annual report detailing the

- Number of water low income assistance participants from the previous calendar year;
- Total amount of discounts given;
- Direct and indirect costs associated with the program;
- Collections made from all water ratepayers used to fund the program; and
- Provide updated gross annual income guidelines as necessary from the federal government.

The first report will be based on the period July 1, 2019 through December 31, 2019. The reporting period for all subsequent year filings will be on a calendar basis. This report will be filed within 90 days of the end of the initial reporting period, March 31, and then annually thereafter.

As part of each annual filing, the Company will perform a reconciliation for the prior year reporting period comparing the amounts recovered from the surcharge to the amounts credited to the program participants. Any over- or under-collection will be trued up with the subsequent year's program costs.

Annual revisions to the surcharge will become administratively effective 30 days after the filing date.

Terms and Conditions

All rates in this Schedule shall be subject to their proportionate part of any taxes or other governmental imposts, which are assessed directly or indirectly on the basis of revenues derived from service under this Schedule.

For primary account holders, no checks will be issued for excess credits generated by this program.

ISSUED: <u>MM DD YY</u> EFFECTIVE: <u>July 1, 2019</u> Month Day Year ISSUED BY: <u>Shervi L. Hubbard, Director, Regulatory & Rates</u> 2355 W. Pinnacle Peak Rd., Phoenix, AZ 85027 Decision No. <u>XXXX</u>APPROVED FOR FILING Exhibit D DECISION #:77147 Page 26 of 66



SHEET NO, 9b .

EPCOR Water Arizona Inc.

Mohave Water District

(Name of Service Area)

CUSTOMER ASSISTANCE PROGRAMS

DEPLOYED SERVICE MEMBER CREDIT PROGRAM TARIFF

DEPLOYED SERVICE MEMBER CREDIT PROGRAM

The Deployed Service Member Credit Program is designed as a temporary relief program for service members serving away from their primary residences for an extended period of time. The program provides relief to service members who are residential customers in the Mohave Water District. Details can be found in the Company's Deployed Service Member Credit Program's Plan of Administration.

Availability

Customers must provide necessary documentation to show they meet the qualifying guidelines. A maximum of 50 service members may be enrolled in the program at any time but the Company is permitted to seek Arizona Corporation Commission's approval to change participant limits based on level of participation...

To qualify for this program, a service member must:

- · Be on active duty for the Army, Navy, Marines, Air Force, Coast Guard, or National Guard.
- Be deployed, on a deployment that is not a "permanent change of station" and is not on a short-term deployment in which a spouse and/or dependents remain stateside.
- Have the residence in EPCOR's service area as the service member's primary residence, not secondary to another primary residence.
- · Not have any family living in the residence in EPCOR's service area during the service member's absence.

Each service member's eligibility must be determined based on written orders from the service member's command. Each service member's continued eligibility must be determined periodically through a recertification process.

Deployed Service Member Credit

For those qualified customers, during a service member's enrollment, the program will provide a monthly bill credit covering the enrolled service member's entire monthly water bill.

Funding

EPCOR will defer all costs of the program for recovery in EPCOR's next Mohave water district's general rate case.

Continued on Sheet 9c

ISSUED:	MM DD YY EFFECTIVE: July 1, 2019 Month Day Year Month Day Year	
ISSUED BY:	Shervi L. Hubbard, Director, Regulatory & Rates	
	2355 W, Pinnacle Peak Rd., Phoenix, AZ 85027	
	Decision No. XXXXAPPROVED FOR FILING Page 27 of 66 DECISION #:77147	

ORIGINAL

SHEET NO. 9c .

EPCOR Water Arizona Inc.

Mohave Water District

(Name of Service Area)

CUSTOMER ASSISTANCE PROGRAMS

DEPLOYED SERVICE MEMBER CREDIT PROGRAM TARIFF

(continued)

Reporting

The Company will file with Docket Control, by March 31 of each year, an annual report detailing the

- · Number of program participants from the previous calendar year;
- · Total amount of discounts provided in the previous calendar year;
- Total of all deferred costs over the course of the program;
- Direct and indirect administration costs associated with the program

The first report will be based on the period July 1, 2019 through December 31, 2019. The reporting period for all subsequent year filings will be on a calendar basis. This report will be filed within 90 days of the end of the initial reporting period, March 31, and then annually thereafter.

Terms and Conditions

All rates in this Schedule shall be subject to their proportionate part of any taxes or other governmental imposts, which are assessed directly or indirectly on the basis of revenues derived from service under this Schedule.

ISSUED:	MM DD YY Month Day Year	EFFECTIVE:	July 1, 2019 Month Day Year
ISSUED BY:	Shervi L. Hubbard, 2355 W. Pinnacle		tory & Rates
		Decision No. XX	APPROVED FOR FILING

DECISION #: 11147

EPCOR Water Arizona Inc.

Mohave Water District

RIGINAL

SHEET NO. 9d .

(Name of Service Area)

CUSTOMER ASSISTANCE PROGRAMS

DISABLED MILITARY VETERAN CREDIT PROGRAM TARIFF

DISABLED MILITARY VETERAN CREDIT PROGRAM

The Disabled Military Veteran Credit Program is designed as a relief program for individuals disabled as part of their military service. The program provides relief to disabled veterans who are residential customers in the Mohave Water District. Details can be found in the Company's Disabled Military Veteran Credit Program's Plan of Administration.

Availability

Customers must provide necessary documentation to show they meet the qualifying guidelines. A maximum of 311 disabled veterans may be enrolled in the program at any time. Enrollment in the program will be determined on a first-come, first-served basis.

To qualify for this program, a disabled veteran must:

- Present a Benefit Summary Letter from the United States Department of Veterans Affairs demonstrating that the individual had any level of disability as a result of military service, or;
- Present a Veteran Health Identification Card from the United States Department of Veterans Affairs
 demonstrating that the individual had any level of disability as a result of military service.

Disabled Military Veteran Credit

For those qualified customers, the program will provide a monthly bill credit of \$10.00.

Funding

EPCOR will defer all costs of the program for recovery in EPCOR's Mohave water district's next general water rate case.

Continued on Sheet 9e

ISSUED:	MM DD YY EFFECTIVE: July 1, 2019
ISSUED BY:	Month Day Year Month Day Year Sheryl L. Hubbard, Director, Regulatory & Rates
	2355 W. Pinnacle Peak Rd., Phoenix, AZ 85027
	Decision No. XXXXAPPROVED FOR FILING
	DECISION #: 77147 Page 29 of 6



SHEET NO. 9e

EPCOR Water Arizona, Inc. (Name of Company)

Name of Company)

Mohave Water District (Name of Service Area)

CUSTOMER ASSISTANCE PROGRAMS

DISABLED MILITARY VETERAN CREDIT PROGRAM TARIFF

(continued)

Reporting

The Company will file with Docket Control, by March 31 of each year, an annual report detailing the

- Number of program participants from the previous calendar year;
- · Total amount of discounts provided in the previous calendar year;
- · Total of all deferred costs over the course of the program;
- · Direct and indirect administration costs associated with the program

The first report will be based on the period July 1, 2019 through December 31, 2019. The reporting period for all subsequent year filings will be on a calendar basis. This report will be filed within 90 days of the end of the initial reporting period, March 31, and then annually thereafter.


Terms and Conditions

All rates in this Schedule shall be subject to their proportionate part of any taxes or other governmental imposts, which are assessed directly or indirectly on the basis of revenues derived from service under this Schedule.

For primary account holders, no checks will be issued for excess credits generated by this program.

March Cold Cold Cold Cold Cold Cold Cold Cold	MM DD YY Month Day Year	EFFECTIVE:	July 1, 2019
ISSUED BY:	Shervi L. Hubbard,	Director, Regula	Month Day Year atory & Rates
and the second	2355 W. Pinnacle		
	10 10	578 5767 74 51 151866	
		Decision No. XX	XXXX APPROVED FOR FILING
			Page

Mohave Water District (Name of Service Area)



TAX CUTS AND JOBS ACT ("TCJA") TARIFF RIDER ONE-TIME TAX CREDIT

Description

Decision No. 76595 (February 26, 2018) in Docket No. AU-00000A-17-0379, ordered EPCOR Water Arizona Inc. to file a plan to address the rate making implications of the TCJA. This tariff rider provides a one-time credit to customers for the savings received between January 1, 2018, and through March 31, 2019. The credit includes taking into account the decrease in the federal income tax rate from 34 percent to 21 percent.

Availability

Available for all permanent metered residential, commercial, industrial, irrigation, other public authority, and private fire customers served by the Company. Credits will be applied on a per unit basis to customer bills in two steps. Customers received the One-Time credit on their bills during the May 2019 billing cycle and the supplement to the One-Time credit during the January 2020 billing cycle.

Schedule of Credits

Meter Size		May 2019 Flat One-Time Credit		January 2020 Flat Supplemental One-Time Credit		
Residential						
5/8-inch	\$	(8.85)	\$	(3.60)		
3/4-inch		(a)	(a)			
1-inch	\$	(33:15)	\$	(13:35)		
1:1/2-inch	\$	(99.60)	\$:	(40.20)		
2-lnch	\$	(106.65)	\$3	(43.05)		
3-inch	(a)		(a).			
4-inch	(a)		(a)			
6-inch	· (a)		(a)			
8-Inch	(a)		(a)			
10-inch	1	(a)	2 1737/1	(a)		
12-inch		(a)		(a)		
Rio Utility Residential 5/8"	\$	(10.20)	\$	(4.05)		
Rio Utility Residential 1"	\$	(18.15)	\$.	(7.35)		
Apartment						
5/8-inch	\$	(12.45)	\$	(4.95)		
3/4-inch		(a)		(a):		
1-inch ¹	\$	(26.25)	\$	(10.65)		
1.1/2-inch	\$	(36.90)	\$	(14.85)		
2-Inch	\$	(74.10)	\$	(30.00)		
3-inch		(a)		(a).		
4-inch	\$	(254.55)	\$	(102.90)		
6-inch	\$.	(1,443.30)	\$	(583.50)		
8-inch		(a)		(a)		
10-inch		(a)		(a) ⁻		
12-inch		(a)		(a)		

(continued on Sheet 10a)

ISSUED:

December 20, 2019 Month Day Year EFFECTIVE: April 1, 2019 Month Day Year

ISSUED BY:

Sheryl L. Hubbard, Director, Regulatory & Rates 2355 W. Pinnacle Peak Rd., Suite 300, Phoenix, AZ 85027

Decision No. 77147

APPROVED FOR FILING	
DECISION #: 77147	

SHEET NO. 10a .

ORIGINAL

EPCOR Water Arizona Inc. (Name of Company)

Mohave Water District (Name of Service Area)

TAX CUTS AND JOBS ACT ("TCJA") TARIFF RIDER ONE-TIME TAX CREDIT

(continued)

Meter Size		y 2019 Flat Ine-Time Credit	January 2020 Flat Supplemental One-Time Credit		
Commercial/Industrial					
5/8-inch	. \$.	. (10.50)	\$	(4.20)	
3/4-inch		(a)	1	(a).	
1-Inch	\$	(27:45)		(11.10)	
1 1/2-inch	\$	(40.05)		(16,20)	
2-inch	\$	(107,10)		(43,35)	
3-ibch	\$	(149.10)		(60.30)	
4-inch	\$	(160.20)	\$	(64.80)	
6-Inch	\$	(1,629.75)	\$	(658,95)	
8-inch		(a)	I.	(a)	
10-inch		(a)		(a)	
12-inch		(a)		(a)	
Other Public Authority	484 21.24			······································	
5/8-linch	\$	(22.65)	\$	(9.15	
3/4-inch		(a)		(a)	
1-Inch?	\$	(30,45)	\$	(12.30	
1 1/2-inch	\$	(24.15)	\$	(9.75	
2-Inch	\$	(106,05)	\$	(42.90	
3-Inch	\$	(800.25)	\$	(323.55	
4-Inch	\$	(416.25)	\$	(168.30	
6-inch		(a)	1	(a)	
8-Inch		. (a)	J	(a)	
10-inch		(a)	:	(a)	
12-inch		(a)	1	(a)	
Private Fire			÷	1.1122100	
2-Inch	\$	(1.95)	\$	(0.75	
4-Inch	\$	(3.90)	\$	(1.50	
6-Inch	\$	(5.70)	\$	(2,25	
8-inch	\$	(7.65)	\$	(3.15	
10-inch	1000	(a)	:	(a)	
Hydrant		04*: 12 - 14:0011-154-004-0010			
Private Hydrant	\$	(4.65)		(1.95	
Public Hydrant	\$	(4.65)	\$	(1.95	
Public Sprinkler Head		(a)	2	(a)	

(a) No active customers

Terms and Conditions

Terms and Conditions of the General Water Rate Tariff apply.

ISSUED:

 December 20, 2019
 EFFECTIVE:
 April 1, 2019

 Month Day Year
 Month Day Year
 Month Day Year

 Sheryl L. Hubbard, Director: Regulatory & Rates
 2355 W. Pinnacle Peak Rd., Suite 300, Phoenix, AZ 85027

Decision No. 77147

APPROVED	FOR	FILING
	*:77	147_

Page 1 of 2

CROSS-CONNECTION OR BACKFLOW TARIFF

PURPOSE:

The purpose of this tariff is to protect <u>EPCOR Water Arizona, Inc.'s</u> <u>Mohave Water District's</u> ("Company") water from the possibility of contamination caused by the backflow of contaminants that may be present on the customer's premises by requiring the installation and periodic testing of backflow-prevention assemblies pursuant to the provisions of the Arizona Administrative Code ("A.A.C.") R14-2-405.B.6 and A.A.C. R18-4-215.

REQUIREMENTS:

In compliance with the Rules of the Arizona Corporation Commission ("Commission") and the Arizona Department of Environmental Quality ("ADEQ"), specifically A.A.C. R14-2-405.B.6 and A.A.C. R18-4-215 relating to backflow prevention:

- 1. The Company may require a customer to pay for and to have installed a backflow-prevention assembly if A.A.C. R18-4-215.B or C applies.
- 2. A backflow-prevention assembly required to be installed by the customer under Paragraph 1 of this tariff shall comply with the requirements set forth in A.A.C. R18-4-215.D and E.
- 3. Subject to the provisions of A.A.C. R14-2-407 and 410, and in accordance with Paragraphs 1 and 7 of this tariff, the Company may terminate service or may deny service to a customer who fails to install a backflow-prevention assembly as required by this tariff.
- 4. The Company shall give any existing customer who is required to install a backflow-prevention assembly written notice of said requirement. If A.A.C. R14-2-410.B.1.a. is **not** applicable, the customer shall be given thirty (30) days from the time such written notice is received in which to comply with this notice. If the customer can show good cause as to why he cannot install the backflow-prevention assembly within thirty (30) days, the Company or Commission Staff may suspend this requirement for a reasonable period of time.

****FOR OFFICIAL USE ONLY****

Effective Date: June 16, 2013

ADMINISTRATIVELY APPROVED FOR FILING



Company Name: EPCOR Water Arizona, Inc.

- 5. Testing shall be in conformance with the requirements of A.A.C. R18-4-215.F. The Company may require the customer to pay to have the backflowprevention assembly tested as long as the Company does not require an unreasonable number of tests.
- 6. The customer shall provide the Company with records of installation and testing. For each backflow-prevention assembly, these records shall include:
 - a. assembly identification number and description;
 - b. location
 - c. date(s) of test(s);
 - d. description of repairs and recommendations for repairs made by tester; and
 - e. the tester's name and certificate number.
- 7. In the event the backflow-prevention assembly does not function properly or fails any test, and an obvious hazard as contemplated under A.A.C. R14-2-410.B.1.a. exists, the Company may terminate service immediately and without notice. The backflow-prevention assembly shall be repaired or replaced by the customer and retested.
- 8. In the event the backflow-prevention assembly does not function properly or fails any test, or in the event that a customer fails to comply with the testing requirement, and A.A.C. R14-2-410.B.1.a. is **not** applicable, the backflow-prevention assembly shall be repaired or replaced within fourteen (14) days of the initial discovery of the deficiency in the assembly or its function. Failure to remedy the deficiency or dysfunction of the assembly, or failure to retest, shall be grounds for termination of water service in accordance with A.A.C. R14-2-410.

****FOR OFFICIAL USE ONLY****

Administratively Approved for filin(

Effective Date:	hene	١þ	2013
	1		E.

Exhibit 8 Estimated Annual Operating Revenue and Expenses

2020 Mohave CC&N Extension - Laughlin Ranch Projected Income Statement - Mohave CC&N

Line No.		١	/ear 1	Year 2			Year 3	Ye	ear 4		Year 5		
1	Projected Annual Revenue:												
2	Residential		1,837		3,674		5,511		7,348		8,573		
3	Commercial		3		191		3		1941		2		
4	Industrial		5				8				8		
5	Irrigation		2		22		2		220		2		
6	Total Projected Annual Revenue	\$	1,837	\$	3,674	\$	5,511	\$	7,348	\$	8,573		
7	Projected Annual Change in Expenses:												
8	Labor	\$		\$		\$	-	\$		\$	140		
9	Purchased Water	\$	6	\$	12	\$	17	\$	23	\$	27		
10	Fuel & Power	\$	136	\$	271	\$	407	\$	542	\$	633		
11	Chemicals	\$	4	\$	9	\$	13	\$	18	\$	2:		
12	Waste Disposal & Other Utilities	\$	3	\$	6	\$	9	\$	13	\$	19		
13	Intercompany Support Services	\$	5	\$	(77)	\$		\$	(75)	\$	171		
14	Corporate Allocation	\$	0	\$	3.5	\$	0	\$	1.2	\$	123		
15	Contracted Services	\$ \$	51	\$	102	\$	153	\$	204	\$	23		
16	Group Insurance	\$		\$	372	\$		\$	372	\$	175		
17	Pensions	\$	2	\$	0.00	\$	2	\$	020	\$	201		
18	Regulatory Expense	\$		\$	393	\$		\$	1.	\$	280		
19	Insurance & License Fees	\$	-	\$	1.51	\$		\$	2.53	\$	183		
20	Customer Accounting	\$	83	\$	166	\$	250	\$	333	\$	388		
21	General Office/Rent	\$		\$		\$		\$		\$	(41)		
23	Miscellaneous	\$	9	\$	19	\$	28	\$	37	\$	4:		
24	Maintenance Expense	\$	42	\$	84	\$	125	\$	167	\$	199		
25	Depreciation	\$	678	\$	1,357	\$	1,357	\$	1,357	\$	1,35		
26	Amortization of CIAC	\$	8	\$		\$	8	\$		\$	(#3)		
27	General Taxes-Other	\$	29	\$	57	\$	86	\$	115	\$	134		
28	Property Taxes	\$	75	\$	149	\$	224	\$	298	\$	34		
29	Income Taxes (at 24.5%)	\$	177	\$	353	\$	696	\$	1,039	\$	1,26		
30	Total Projected Annual Expenses	\$	1,293	\$	2,585	\$	3,366	\$	4,146	\$	4,66		
31	Projected Net Income	\$	545	\$	1,089	\$	2,146	\$	3,202	¢	3,90		

 File
 F:\Rates\IArizona\CC&N Cases\2020 Mohave Water - Laughlin Ranch\EPCOR Application\Support\Mohave Laugh Rnch Rev and

 Location
 Exp.xlsx

Mohave CC&N Expansion Application

Revenue Estimates for Mohave - Laughlin Ranch

		Year 1		Year 2		Year 3		Year 4		Year 5
Laughlin Ranch	Residential - Single Family									
2.4057	No. of New 5/8" Residential Customers	3	3	3	2	3	š	3		2
	Total No. of Residential Customers	3		6		9	8	12		14
Monthly Basic Charge - 5/8"		\$ 14.61	\$	14.61	\$	14.61	\$	14.61	Ś	14.61
5/8" - Residential Basic Revenues		\$ 526	\$	1,052	\$	1,578	\$	2,104	\$	2,454
Total Basic Revenues		\$ 526	\$	1,052	\$	1,578	\$	2,104	\$	2,454
		Year 1		Year 2		Year 3		Year 4		Year 5
Volumetric Revenues (Includes Interir	n Surcharge)							1.54.10		
5/8" - Residential		\$ 1,311	\$	2,622	\$	3,933	\$	5,245	\$	6,119
Total		\$ 1,311	\$	2,622	\$	3,933	\$	5,245	\$	6,119
Total Revenues		Year 1		Year 2		Year 3		Year 4		Year 5
Residential		\$ 1,837	\$	3,674	\$	5,511	\$	7,348	\$	8,573
Commercial		\$ 50	\$	19 A	\$	11 SK	\$	°a	\$	11 ja
Industrial		\$ 32	\$	32	\$	5 4	\$	<u></u>	\$	12
Total All Classes		\$ 1,837	\$	3,674	\$	5,511	\$	7,348	\$	8,573
Average Monthly Bill		Year 1		Year 2		Year 3		Year 4		Year 5
Residential 5/8"		\$ 51.03	\$	51.03	\$	51.03	\$	51.03	\$	51.03

F:\Rates\IArizona\CC&N Cases\2020 Mohave Water - Laughlin Ranch\EPCOR Application\Support\Mohave Laugh Rnch Rev and Exp.xlsx

Mohave CC&N Expansion Application

Revenue Estimates for Mohave - Laughlin Ranch

Total Water Usage	Avg. Monthly Usage	Ye	ear 1	Year 2	Year 3		Year 4	Year 5
Laughlin Ranch	Residential - Single Family							
Res Monthly Water Usage per Cust (in Kgal)	10.8							
Total Annual Est Water Used (Kgal)	5 51/2/63/5		389	 778	 1,166		1,555	1,814
Total Volumetric Usage By Tier	Avg. Monthly Usage (kgal)	Ye	ear 1	Year 2	Year 3		Year 4	Year 5
Tier 1 Usage	3.00		108	216	324		432	504
Tier 2 Usage	7.00		252	504	756		1,008	1,176
Tier 3 Usage	0.80		29	58	86		115	134
	10.80							CP (2011)
Annual Volumetric Usage			389	778	1,166		1,555	1,814
Volumetric Rates by Tier		Bl	ock 1	Block 2	Block 3*			
Residential - 5/8"	Breakover		3.00	10.00	999,999,999			
Residential - 5/8"	Rate**	\$	2.6145	\$ 3.5745	\$ 4.4445			
*Excludes Low Income Rate of \$0.0546 per kg	al					λΩ.		
**Block 1,2,& 3 includes Interim Surcharge of	1.2045 per kgal							
Total Volumetric Revenue By Tier	-	Ye	ear 1	Year 2	Year 3		Year 4	Year 5
Tier 1 Usage			282	565	847		1,129	1,318
Tier 2 Usage			901	1,802	2,702		3,603	4,204
Tier 3 Usage			128	 256	 384		512	597
Annual Volumetric Revenues		\$	1,311	\$ 2,622	\$ 3,933	\$	5,245	\$ 6,119

F:\Rates\!Arizona\CC&N Cases\2020 Mohave Water - Laughlin Ranch\EPCOR Application\Support\Mohave Laugh Rnch Rev and Exp.xlsx

Page 2 of 2

Mohave Water CC&N Extension Application Estimated Expenses

		12/31/2019	Year 1	Year 2	Year 3	Year 4	Year 5
Total Water Consumption (kG)		1,707,765	1,707,765	1,708,154	1,708,543	1,708,931	1,709,320
Additional Usage			389	389	389	389	259
Total Usage	Factor	1,707,765	1,708,154	1,708,543	1,708,931	1,709,320	1,709,579
% Change	1	-56 - 64	0.02%	0.05%	0.07%	0.09%	0.11%
	15	12/31/2019	Year 1	Year 2	Year 3	Year 4	Year 5
Number of Customers	20	16,619	16,619	16,622	16,625	16,628	16,631
Additional Customers			3	3	3	3	2
Total Customers	Factor	16,619	16,622	16,625	16,628	16,631	16,633
% Change	2		0.02%	0.04%	0.05%	0.07%	0.08%

			12/31/2019	8								
	Growth		Mohave Expenses				Inc	ren	nental Increa	ises		
Description	Factor		See Mohave Rate Application	0	Year 1		Year 2		Year 3		Year 4	Year 5
Labor		\$	1,027,256	\$	10	\$	37 1	\$	343	\$	- \$) <u> </u>
Purchased Water	1	\$	25,527		6		12		17		23	2
Fuel & Power	1	\$	595,527		136		271		407		542	633
Chemicals	1	\$	19,588		4		9		13		18	2
Waste Disposal & Other Utilities	1	\$	13,907		3		6		9 153		13	15
Contracted Services	2	\$	282,400		51		102		153		204	238
Group Insurance & Other Employee	Benefits	\$	330,045		34 (H		¥3		0.63		÷	23
Insurance Other Than Group		\$	90,011		3						2	
Customer Accounting	2	\$	460,974		83		166		250		333	388
Rents		\$	30		62		23		543		2	25
General Office Expense		\$	163,629		2		3				2	
Miscellaneous	2	\$	51,390		9		19		28		37	43
Maintenance Expense	2	\$	231,618		42		84		125		167	199
Property Taxes	1	\$	327,446		75		149		224		298	348
General Taxes-Other	1	\$	125,972		29		57		86		115	134
Depreciation		\$	1,763,142		678		1,357		1,357		1,357	1,35
CIAC Amort		~			12		5 2		1997		~~ <u>~</u>	19 19
Total Estimated Expenses		4	5,508,462	¢	1,116	<	2,232	ŝ	2,669	\$	3,107 \$	3,398

File Location

F:\Rates\!Arizona\CC&N Cases\2020 Mohave Water - Laughlin Ranch\EPCOR Application\Support\Mohave Laugh Rnch Rev and Exp.xlsx

Mohave Water CC&N Extension Application

Projected Plant Additions

ine No.	Plant Additions:	. S	Year 1		Year 2		Year 3		Year 4		Year 5		Total
1	Laughlin Ranch												
2	EPCOR Paid											\$	
3	Developer Paid	\$	39,031	\$	300	\$	52	\$	58	\$	*	\$	39,031
4	03												
5	Total EPCOR Paid											\$	54 54
6	Total Developer Paid	\$	39,031	\$	825	\$	10	\$	22	\$	8	\$	39,03
7													
8	Sustaining capital:												
9	EPCOR Paid	\$	33	\$	1.54	\$	5	\$	5	\$	~	\$ \$	27
10	Total (Ln 6 + Ln 9)	\$	39,031	\$	1000	\$	5	\$	18	\$		\$	39,03
11		100	the second s	1.02	11-22-2011	100 L 7	-						
12	Total EPCOR Cumulative Utility Plant	\$	39,031	\$	39,031	\$	39,031	\$	39,031	\$	39,031	\$	39,03
13		294	~~~	625	14	1.0	174		10	-10	,63	8070.	2014
14	Composite Depreciation Rate - Mohave		3.48%		3.48%		3.48%		3.48%		3.48%		
15	and an indication of a statistic for a statistic in the statistic factor of the statistic factors and the statistic factor										11 1 20 1 20 M		
16	Annual Depreciation Expense on New Plant (Ln 10 x Ln 14)	\$	1,357	\$	020	\$	50	\$	17	\$		K	
17	Depr In Year of Completion Under Mid-Year Convention	\$	678	\$	1.75	\$	5	\$	5	\$	*		
18													
19	Depreciation on Year 1 Additions	\$	678	\$	1,357	\$	1,357	\$	1,357	\$	1,357	\$	6,10
20	Depreciation on Year 2 Additions			\$		\$	- 10° 20	\$	್ಟಿ	\$	್ಹ	\$	10 Mar
21	Depreciation on Year 3 Additions					Ś	9	\$	8	\$	S2 -	\$	14
22	Depreciation on Year 4 Additions							\$	3	\$	12	\$	10
23	Depreciation on Year 5 Additions									\$	8	\$	32
24													
25	Cumulative Depreciation Expense	\$	678	\$	1,357	\$	1,357	\$	1,357	\$	1,357	\$	6,10
26												1	
27	Offsetting CIAC Amortization	\$	8	\$	1993	\$		\$	i i i	\$		\$	18
28	Total Depreciation Expense	Ś	678	\$	1,357	\$	1,357	Ś	1,357	\$	1,357	\$	6,10

File F:\Rates\IArizona\CC&N Cases\2020 Mohave Water - Laughlin Ranch\EPCOR Application\Support\Mohave Laugh Rnch Rev and Exp.xlsx

Exhibit 9 Request for Service Letter



June 22, 2020

EPCOR Water Arizona Inc. Attn: Brad Finke, Engineering Manager 2355 W. Pinnacle Peak Road, Suite 300 Phoenix, Arizona 85027

Re; Request for Water Service The Summit at Laughlin Ranch

Dear Mr. Finke:

DJL Summit, LLC, an Arizona limited liability company, owns the property known as "The Summit at Laughlin Ranch Tract 5166", which is located in a portion of the north half of Section 9, Township 20 North, Range 21 West, in Bullhead City, Arizona. This property encompasses approximately 7.27 acres and is planned to have 14 residential lots. DJL Summit, LLC requests EPCOR Water Arizona Inc. to provide potable water service to these lots, and fully supports EPCOR to be the water service provider within the development.

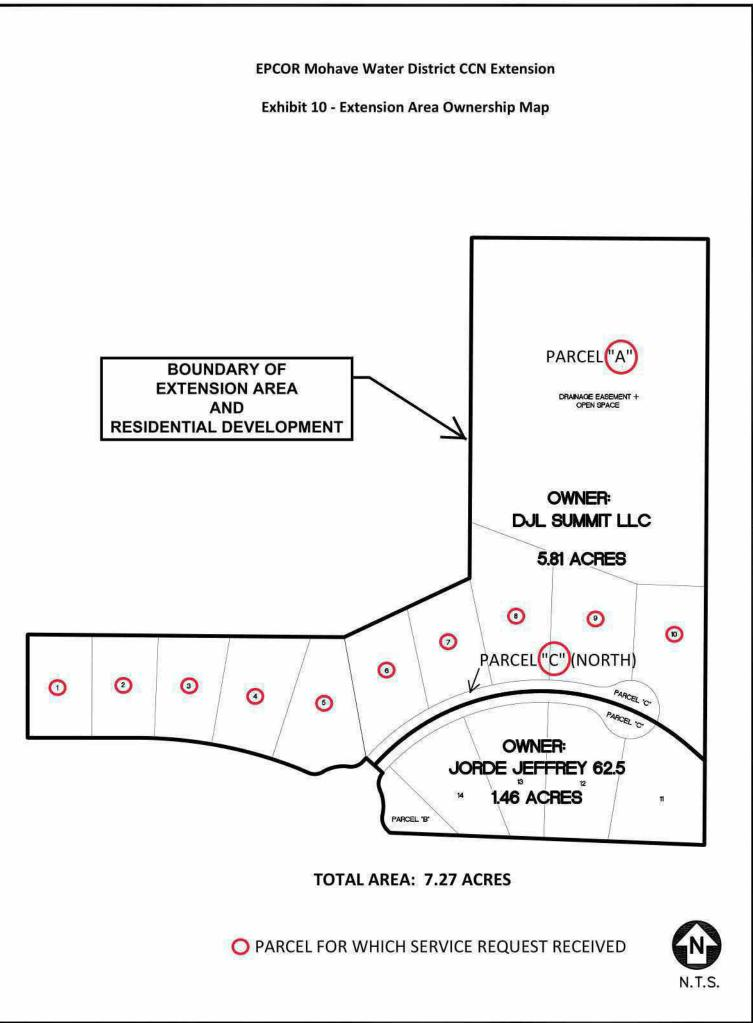
If you have any questions or require additional information on this matter, please do not hesitate to contact us.

Sincerely,

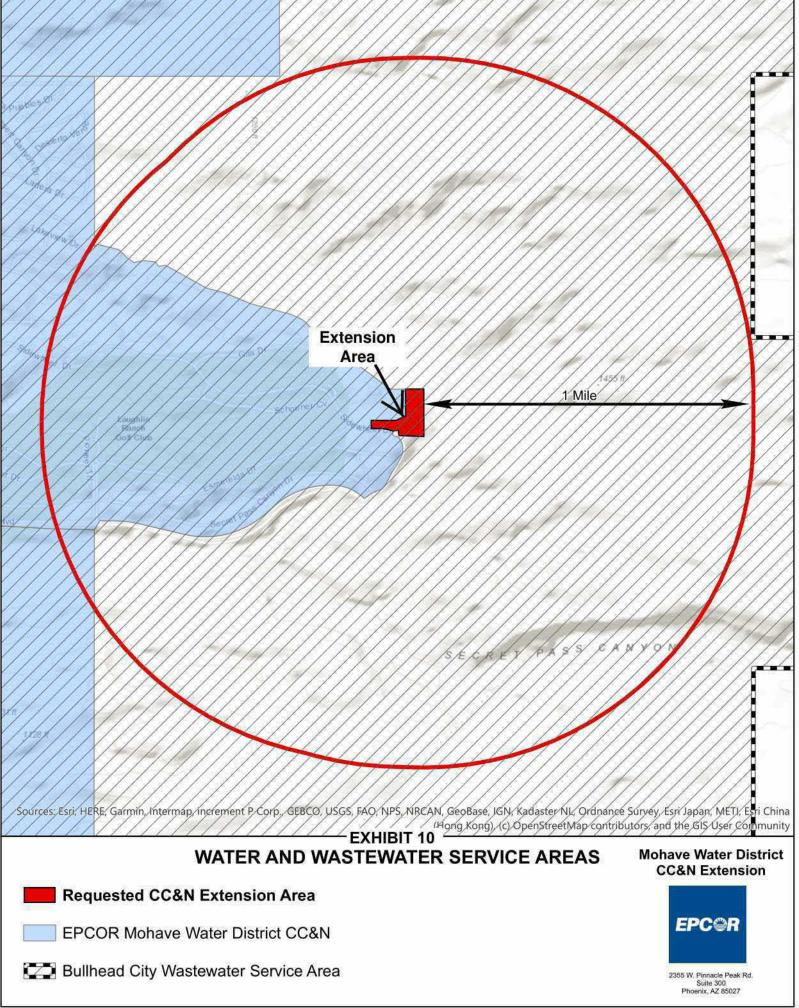
Matthew C. Janghh:

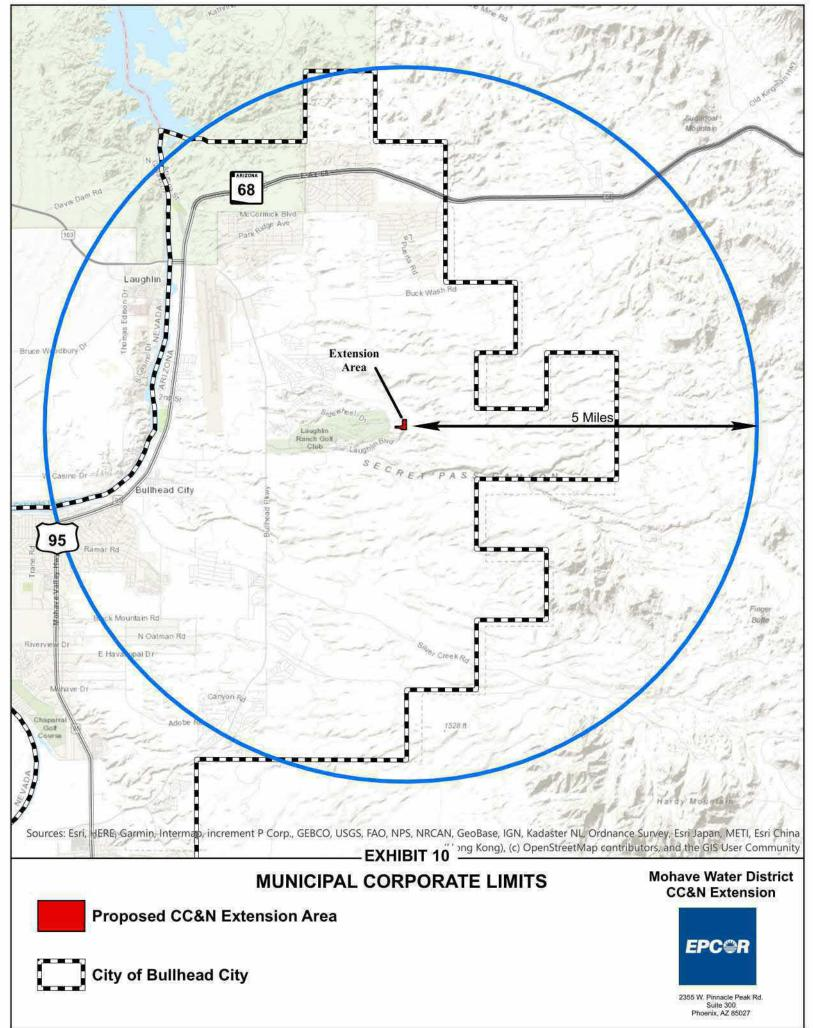
DON LAUGHLIN'S RIVERSIDE RESORT HOTEL & CASINO

PMB 500 • 1650 S. Casino Drive • Laughlin, NV 89029 • (702) 298-2535 • FAX (702) 298-2231 www.riversideresort.com Exhibit 10 Maps of Requested Extension Area



Eric X:\8106 Canyon Trails CC&N Exp EPCOR\8106aSUMMIT-OWNER MAP.dwg LAYOUT:(1) 02-07-20 4:06 P.M.

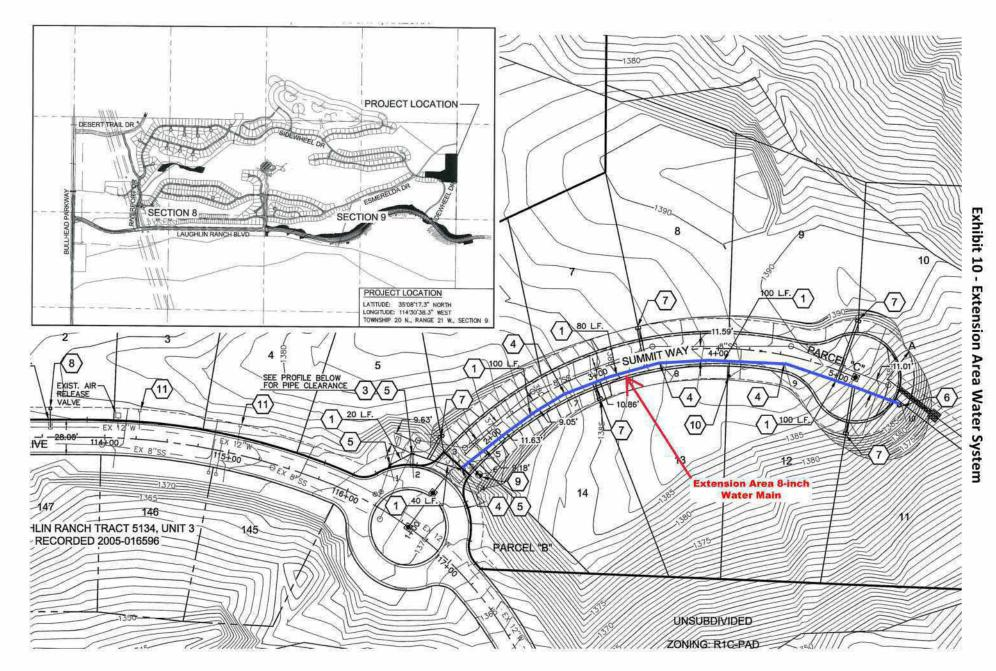




EPCOR Mohave Water District CCN Extension

0	Lot / Parcel										
Owner	Number	APN	Area (acre)								
DJL Summit LLC	1	230-20-001	0.24								
DJL Summit LLC	2	230-20-002	0.24								
DJL Summit LLC	3	230-20-003	0.24								
DJL Summit LLC	4	230-20-004	0.30								
DJL Summit LLC	5	230-20-005	0.31								
DJL Summit LLC	6	230-20-006	0.27								
DJL Summit LLC	7	230-20-007	0.25								
DJL Summit LLC	8	230-20-008	0.38								
DJL Summit LLC	9	230-20-009	0.34								
DJL Summit LLC	10	230-20-010	0.35								
Jorde Jeffrey 62.5	11	230-20-011	0.33								
Jorde Jeffrey 62.5	12	230-20-012	0.33								
Jorde Jeffrey 62.5	13	230-20-013	0.28								
Jorde Jeffrey 62.5	14	230-20-014	0.27								
DJL Summit LLC	A	230-20-015	2.74								
Jorde Jeffrey 62.5	В	230-20-016	0.10								
DJL Summit LLC	C (North)	815-02-001	0.16								
Jorde Jeffrey 62.5	C (South)	815-02-002	0.16								

Exhibit 10 - Extension Area Parcels Ownership and Area



EPCOR Mohave Water District CCN Extension

Exhibit 11 Bullhead City Notice of Application



2355 W Pinnacle Peak Road, Suite 300 Phoenix, AZ 85027 USA epcor.com

INSERT DATE

Mr. Toby Cotter City Manager City of Bullhead City 2355 Trane Road Bullhead City, AZ 86429

Sent via e-mail to: tcotter@bullheadcity.com

Re: Application for Extension of Certificated Area

Dear Mr. Cotter:

On **INSERT DATE**, EPCOR Water Arizona Inc. filed an application with the Arizona Corporation Commission for an extension of its certificate of convenience and necessity for the Mohave Water District.

The extension would bring The Summit at Laughlin Ranch Tract 5166 into the Mohave water service area. The Summit is adjacent to the Mohave Water District but not currently served by EPCOR. Enclosed is a metes and bounds description of the requested service area extension.

The application has been docketed by the Commission in Docket No. **INSERT NUMBER**. Commission approval of the extension will allow EPCOR to provide potable water service to the proposed residential subdivision.

Also enclosed is a copy of the application for your files. Please feel free to contact me at (623) 445-2402 or <u>bfinke@epcor.com</u> if you have any questions.

Sincerely,

Brad W. Finke, P.E. Engineering Manager

Enclosures

Exhibit 12 Jorde Jeffrey 62.5 Notice of Application



2355 W Pinnacle Peak Road, Suite 300 Phoenix, AZ 85027 USA epcor.com

October 9, 2020

Mr. Jeffrey Jorde and Mr. Stanley Jones Jorde Jeffrey 62.5 708 East 2nd Street Portales, New Mexico 88130

Re: Application for Extension of Certificated Area

Dear Sirs:

This letter is to inform you that, on or around October 12, 2020, EPCOR Water Arizona Inc. will file an application with the Arizona Corporation Commission for an extension of its certificate of convenience and necessity (CC&N) for the Mohave Water District. Jorde Jeffrey 62.5 is the owner of property within the proposed extension area.

The extension would bring The Summit at Laughlin Ranch (Tract 5166) into the Mohave water service area. Your property is a part of The Summit and is adjacent to the Mohave water service area but is not currently served by EPCOR. Commission approval of the extension will allow EPCOR to provide potable water service to The Summit.

It is our understanding that Jorde Jeffrey 62.5 and DJL Summit, LLC are jointly developing The Summit and that DJL Summit, LLC is managing that development. DJL Summit, LLC has submitted a request to EPCOR to provide water service for the entire development, including that portion owned by Jorde Jeffrey 62.5. It is our further understanding that Jorde Jeffrey 62.5 has authorized DJL Summit, LLC to include the property owned by Jorde Jeffrey 62.5 in the request for service.

However, because EPCOR has not received a request for service directly from Jorde Jeffrey 62.5, we are required by Arizona Administrative Code R14-2-402 to provide the following information:

- If you wish to contact the Commission regarding this application, the Consumer Services Section may be reached at (602) 542-4251 (Phoenix office) and (520) 628-6550 (Tucson office) or at 1-(800) 222-7000 (toll free in-state only). The Phoenix office is located at 1300 West Washington Street, Phoenix, AZ 85007 and the Tucson office is located at 400 West Congress Street, Tucson, AZ 85701;
- If the application is granted, EPCOR will be the exclusive provider of potable water service to the proposed extension area and will be required by the Commission to provide those services under rates and charges and terms and conditions established by the Commission;
- A CC&N does not prohibit persons from providing services only to themselves using their own facilities on their own property, although other applicable laws my restrict such activity;
- The application will be available for inspection during regular business hours at the hours at the offices of the Commission and at EPCOR at 2355 W. Pinnacle Peak Rd., Phoenix, AZ 85027. For your convenience, and upon request, EPCOR will provide the application to you via email.

- The Commission will hold a hearing on the application. You may have the right to intervene in the
 proceeding and may appear at the hearing and make a statement on your behalf. You may contact
 the Commission for the date and time of the hearing and for information on intervention;
- · You may not receive any further notice of the application proceeding unless requested; and
- You may contact EPCOR or the Consumer Services Section of the Commission if you have any
 questions or concerns about the application, have any objections to approval of the application, or
 wish to make a statement in support of the application.

We would be appreciative if you would respond to this letter, in writing or by email, to confirm your desire to include your property in the extension area. Please feel free to contact me at (623) 445-2402 or <u>bfinke@epcor.com</u> if you have any questions.

Sincerely,

Bral File

Brad W. Finke, P.E. Engineering Manager

Exhibit 13 Agency Approvals



MOHAVE COUNTY DEVELOPMENT SERVICES DIVISION OF ENVIRONMENTAL QUALITY/WASTE DISPOSAL

CERTIFICATE OF APPROVAL TO CONSTRUCT WATER FACILITIES

MCDEQ File No.	2019-7		r
System Name:	EPCOR Water Arizona Inc.	System Number:	08-032
Project Owner:	Don J. Laughlin, DJL 2007 LLC		
Address:	PMB 500, 1650 S Casino Drive, Laughlin, NV 89029		
Project Location:	Bullhead City		
Description:			
14 Residential lots (v a total population of	vith 440 LF of 8" C900 PVC) loca 34.	ted in Township 20N, Ra	ange 21W, Section 9, to serve

Approval to construct the above-described facilities as represented in the approval documents on file with the Mohave County Division of Environmental Quality is hereby given subject to provisions 1 through 4.

- 1. This project must be constructed in accordance with all applicable laws, including Title 49, Chapter 2, Article 9 of the Arizona Revised Statutes and Title 18, Chapter 5, Article 5 of the Arizona Administrative Code.
- 2. Upon completion of construction, the engineer shall fill out the Engineer's Certificate of completion and forward it Development Services located in Kingman, AZ. If all requirements have been completed, a Certificate of Approval of Construction will be issued. R18-5-507(B), Arizona Administrative Code. At the project owner's request, the Division of Environmental Quality may conduct the final inspection required pursuant to R18-5-507(B); such a request must be made in writing in accordance with the time requirements of R18-5-507(C), Arizona Administrative Code.
- 3. This certificate will be void if construction has not started within one year after the Certificate of Approval to Construct is issued; there is a halt in construction of more than one year, or construction is not completed within three years of the approval date. Upon receipt of a written request for an extension of time, the Division may grant an extension of time; an extension of time request must be in writing. R18-5-505(E), Arizona Administrative Code.
- 4. Operation of a newly constructed facility shall not begin until a Certificate of Approval of Construction has been issued by the Division. R18-5-507(A), Arizona Administrative Code.

Reviewed by: CP

By:

DUE DILIGENCE DATA ROOM SUBMISSION COVER SHEET

Name of Company: Arizona American Water

Corresponding Due Diligence List section and number: B.3.1

ŝ.

Type of Document: Franchise Agreement

Date of Contract/Document: 05/06/1997 - 05/06/2022

Contact: Brad Cole, Production Manager

Costs: 2% of gross receipts

Contract Administrator: Dave Evans, Operations Superintendent

Misc: Right to operate as a potable water system in the City of Bullhead City.

ORDINANCE NO. 97-855

AN ORDINANCE OF THE CITY OF BULLHEAD CITY, GRANTING TO CITIZENS UTILITIES ARIZONA, COMPANY, ITS LEGAL REPRESENTATIVES .. SUCCESSORS, LESSEES AND ASSIGNS, CERTAIN POWERS, LICENSES, RIGHTS-OF-WAY, PRIVILEGES TO CONSTRUCT, AND FRANCHISE OPERATE AND MAINTAIN IN BULLHEAD CITY, MOHAVE COUNTY, ARIZONA, AS NOW OR HEREAFTER CONSTITUTED, A SYSTEM FOR THE COLLECTION AND TRANSMISSION OF WATER FOR ALL PURPOSES FOR WHICH SUCH WATER MAY BE USED, INTO, OUT OF AND THROUGH SAID MUNICIPALITY, AND FOR THE DISTRIBUTION AND SALE OF SUCH POTABLE WATER TO SAID ITS INHABITANTS OTHERS, MUNICIPALITY, AND INCLUDING CUSTOMERS INSIDE, BEYOND AND OUTSIDE THE LIMITS OF SAID MUNICIPALITY; AND TO USE THE STREETS, AVENUES, EASEMENTS, RIGHTS-OF-WAY, ALLEYS, HIGHWAYS, SIDEWALKS, BRIDGES AND OTHER STRUCTURES AND PLACES AND PUBLIC GROUNDS IN SAID MUNICIPALITY FOR A PERIOD OF TWENTY-FIVE (25) YEARS; AND PRESCRIBING IN CONNECTION THEREWITH CERTAIN RIGHTS, DUTIES, TERMS AND CONDITIONS HEREIN MENTIONED; AND PROVIDING FOR THE PAYMENT OF SAID MUNICIPALITY OF A PERCENTAGE OF CERTAIN REVENUES OF GRANTEE FROM ITS OPERATIONS THEREIN; AND DECLARING AN EMERGENCY.

BE IT ORDAINED by the Mayor and City Council of the City of Bullhead City, Arizona, as follows:

<u>Section 1</u>: That the City of Bullhead City, a municipal corporation in Mohave County, Arizona, hereinafter called the "City", hereby grants to and vests in Citizens Utilities Company, a corporation, duly authorized to transact within the State a public service business as a water utility, hereinafter called the "Company", a franchise with the right to operate a system for the collection, transmission, distribution and sale of potable water for all purposes for which such water may be used, in the City, as now or hereafter constituted, and the authority, license, power and privilege to construct, extend, maintain, repair, replace, operate and remove or otherwise establish and operate in said City, works or systems and plants to collect, transmit, distribute, sell, convey or otherwise establish, conduct, serve, supply or furnish the inhabitants of said City and others, and to the City whenever it may desire to contract therefor, potable water for all purposes for which such water may be used, and the Company is hereby granted passage, right-of-way and the right to occupy and use in any lawful way during the life of this franchise each and any and all streets, avenues, easements, rights-of-way, alleys, highways, sidewalks, bridges and other structures and places and public grounds of said .

City, on, above and beneath the surface of the same, as said streets, avenues, rights-of-way, alleys, highways, sidewalks, bridges and other structures and places and public grounds now exist or may be hereafter extended, for every and any such service, use, effect and lawful purpose as herein mentioned.

The Company is hereby authorized, licensed and Section 2: empowered to do any and all things necessary and proper to be done and performed in executing the powers and utilizing the privileges herein mentioned and granted by this franchise, provided the same do not unreasonably conflict with water or other pipes, sewers or other pre-existing underground installations, and that all work done in said streets, avenues, easements, rights-of-way, alleys, highways, sidewalks, bridges or other grounds of said City by the Company shall be done with the utmost diligence and the least . inconvenience to the public or individuals, and the Company shall, within a reasonable time, restore such streets, avenues, easements, rights-of-way, alleys, highways, sidewalks, bridges and public grounds excavated by it to their original condition as nearly as practicable, subject to the reasonable approval of the City. The Company shall remove or relocate its lines and facilities as and when required by the City to accommodate right-of-way improvements for the public benefit; said removal or relocation shall be made at the sole expense of the Company, except where entitlement to reimbursement shall be provided by contract or law. In the event of such entitlement, reimbursement shall be made strictly in accordance therewith.

<u>Section 3:</u> Prior to commencing any work in a right-of-way the Company shall submit plans of work to be done to the Public Works Director for approval. Completed or "as built" blueprints will be submitted at project completion as required by the Public Works Director.

Section 4: Company property shall be constructed or installed in a right-of-way only at such locations and in such manner as shall be approved by the City or its agents acting in the exercise of reasonable discretion. Construction or installation of Company property in all other public places shall be subject to approval of a regulation by City or its agents.

Section 5: All installations made by Company shall be made in a safe, substantial condition and maintained in such condition at all times. All of such installation of equipment shall be of a permanent nature, durable and appropriately placed so as not to interfere in any manner with the rights of the public or individual property owners and shall not interfere with the travel and use of public places by the public nor during the construction, repair and removal shall not obstruct nor impede traffic. The City reserves the right of reasonable regulation of the erection and construction of any work by the Company and to reasonably designate where such works and construction shall be placed. The Company agrees when

Ordinance No. 97-855

2

Ordinance No. 97-855

S 1. C ...

requested by the City to make minor changes in its equipment to conform to the reasonable necessary requirements within a reasonable time.

Company will be responsible to obtain all state and federal licenses and permits and will additionally be responsible for meeting all state, federal and local installation standards.

<u>Section 6</u>: The Company shall defend the City against all claims for injury to any person or property caused by the negligence of the Company in the construction or operation of its property, and in the event of a determination of liability shall indemnify the City. More particularly the Company, its successors and assigns, does hereby agree to indemnify and hold harmless the City, from any and all liability, claim, demand or judgment arising out of any injury to any person or property, as a result of the violation or failure on the part of the Company, its successors and assigns, to observe their proper duty or because of negligence in whole or in part arising out of construction, repair, extension, maintenance or operation of its equipment of any kind or character used in connection with this franchise.

Section 7: Company agrees that at all times during the existence of this franchise it will maintain in force, at its own expense, and file with the City, a general comprehensive liability insurance policy, in protection of City, its boards, commissions, officers, agents, employees and the public. The policy will be with a company authorized to do business in the State of Arizona, and in a form satisfactory to the Risk Manager, protecting the City and all persons against liability for loss or damages for personal injury, death and property damage occasioned by the operations of Company under this franchise, with minimum liability limits of \$1,000,000 for personal injury or death of any one occurrence, and \$1,000,000 for damages to property resulting from any one occurrence.

The policies mentioned in the foregoing paragraph shall name the City, its officers, boards, commissions, agents and employees as additional insured and shall contain a provision that a written notice of cancellation or reduction in coverage of said policy shall be delivered to the City fifteen (15) days in advance of the effective date thereof. If such insurance is provided in either case by a policy which also covers Company or any other entity or person than those above named, then such policy shall contain the standard cross-liability endorsement.

<u>Section 8</u>: The rates and charges to be charged by the Company for furnishing water service hereunder and the rules and regulations to be made and enforced by the Company for the conduct of its business shall be those from time to time on file and effective with the Arizona Corporation Commission applicable to such service. <u>Section 9</u>: The Company shall have the right and privilege of assigning this franchise and all rights and privileges granted herein, and whenever the word "Company" appears herein, it shall be construed as applying to its successors, lessees and assigns.

Section 10: The Company, its successors, lessees and assigns, for and in consideration of the granting of this franchise and as rental for the occupation and use or easement over, upon and beneath the streets, avenues, easements, rights-of-way, highways, alleys, sidewalks, bridges and public grounds in said Company shall pay to the City, commencing with the first full billing period after the effective date of this franchise and continuing each year during all the time this provision shall remain in force and effect, a total aggregate sum of two percent (2%) of the gross receipts (excluding from gross receipts all sales taxes, gross revenue taxes or similar charges based upon gross receipts) of the Company, its successors, lessees and assigns, during such year, for water sold within the corporate limits of the City, subject to the limitations hereinafter stated; such gross receipts to consist of the total amount collected from users and consumers on account of water sold and consumed within the corporate limits of the City under the Company's rates in existence at the time, excepting therefrom, however, the gross receipts for water sold to industrial. consumers under special contract, and the gross receipts for water sold to the City for its own use. The Company shall make such payments semi-annually on or before the last day of January and July in each such year while this provision shall remain in full force and effect. For the purpose of determining such revenue, the shall be in lieu of any and all other franchise, license, privilege, instrument, occupation, excise or revenue taxes and all other exactions or charges (except general ad valorem property taxes, special assessments for local improvements, and except municipal privilege, sales or use taxes authorized by law and A collected by the Company from users and consumers of water within the corporate limits of the City) upon the business, revenue, property, water lines, installations, water systems, conduits, storage tanks, pipes, fixtures or other appurtenances of the Company and all other property or equipment of the Company, or any part thereof, in said City during the term of this franchise; provided that anything to the contrary herein notwithstanding said payment shall continue only so long as said company is not prohibited from making the same by any lawful authority having jurisdiction in the premises, and so long as the City does not charge, levy or collect, or attempt to charge, levy or collect other franchise, license, privilege, occupation, excise or revenue taxes or other exactions or charges hereinabove mentioned, and if any lawful authority having jurisdiction in the premises hereafter prohibits said payment, or the City does levy, charge or collect or attempt to levy, charge or collect such other franchise, license, privilege, occupation, excise or revenue taxes, or other exactions

Ordinance NO. 97-855

4

or charges, the obligation to make such payments hereinabove provided for shall forthwith cease.

Section 11: The Company shall, at no cost or expense to the City, and as a part of the consideration for the granting of the franchise, provide City with written monthly reports stating the volume of water delivered on a monthly basis to each of Company's water customers served by the City's sewer system under City's commercial wastewater rates and previously identified to Company by City in writing as being served under said commercial rate. The written monthly report shall be provided to City not later than the fifth working day of each succeeding month for water delivered to commercial customers of the City during the preceding month. Amounts of water delivered shall be determined and reported from Company's billing and meter records and may on occasion be estimated as a result of customers not permitting access to meters.

<u>Section 12</u>: This franchise shall be accepted by the Company in writing, which acceptance shall be filed with the City within sixty (60) days after the passage of this ordinance, and when so accepted, this ordinance shall be a contract duly executed by and between the City and the Company.

<u>Section 13</u>: If any section, paragraph, subdivision, clause, phrase or provision hereof shall be adjudged invalid or unconstitutional, the same shall not affect the validity hereof as a whole, or any part or provision other than the part so decided to be invalid or unconstitutional.

<u>Section 14</u>: This franchise shall continue in full force and effect for a period of twenty-five (25) years from the date of passage of this ordinance, however, the City may terminate this franchise in the event the City shall have found, after notice and hearing, that the Company has failed to comply with any material provisions of this ordinance or has failed to correct any failure after thirty (30) days written notice.

<u>Section 15</u>: All plant, system, pipelines, works, and all other physical property installed by the Company in accordance with the terms of this franchise shall be and remain the property of the Company, and upon expiration of this franchise or any extension or renewal thereof, the Company is hereby granted the right to enter upon the streets, avenues, easements, rights-of-way, alleys, highways, sidewalks, bridges or other structures and places and public grounds of said City for the purpose of removing any and all such plant, system, pipelines, works and other property of the Company, at any time within six (6) months after termination of this franchise or any such extension or renewal thereof.

<u>Section 16</u>: The Company's service and extension policies shall show no preferential or discriminatory practices and shall be on

Ordinance No. 97-855

5

file with the City Clerk.

<u>Section 17</u>: No person in the existing service area of Company shall be arbitrarily refused service provided, that Company shall not be required to provide service to any subscriber who does not pay the applicable connection fee or monthly service charge.

Section 18: This ordinance shall only become effective after its approval by a majority vote of the qualified electors of the city at a regular election or at a special election duly and regularly called by the City Council of the City of Bullhead City for that purpose.

. WHEREAS, it is necessary for the preservation of the peace, health and safety of the City of Bullhead City, Arizona, an emergency is declared to exist, and this ordinance shall become immediately operative and in force from and after the date of posting hereof.

PASSED AND ADOPTED by the Mayor and City Council of the City of Bullhead City, Arizona, this <u>6th</u> day of May, 1997.

APPROVED this <u>6th</u> day of May, 1997 by the affirmative vote of three-fourths of the members of the City Council of the City of Bullhead City, Arizona

6

Mayor DATE: 5/07/97

ATTEST: Jatrica, Mulolo PAT NICHOES City Flath APPROVED AS TO FORM: PADL LENKOWSKY, City Attokney

Ordinance No. 97-855

Ordinance No. 97-855

ATTACHMENT A

7

ACCEPTED WITHOUT CHANGE:

(__.

AN AUTHORIZED REPRESENTATIVE OF CITIZENS UTILITIES COMPANY

Exhibit 14 Bullhead City Wastewater Service Letter

CITY OF BULLHEAD CITY 2355 Trane Road Bullhead City, Arizona 86442-5966 (928) 763-9400 TDD (928) 763-9400

October 3, 2016

•

1

Mr. Troy Day Vice President of Arizona Operations EPCOR Water Arizona, Inc. 2355 W Pinnacle Peak Road, Suite 300 Phoenix, Arizona 85027

RE: Application for CCN Extension, Designation of City of Bullhead as the approved Section 208 Management Agency for the provision of wastewater services in defined regions of Mohave County

Dear Mr. Day:

Per requirements of Section 208 of the Clean Water Act, the Central Arizona Association of Governments (CAAG), appointed the City of Bullhead (City) as the Designated Management Agency for the provision of wastewater services in the area described in the attached map (generally east of William Hardy Drive in the area north of Laughlin Ranch Boulevard). This formal designation was finalized on **July 30, 2003** and recorded with the U.S. Environmental Protection Agency, Region IX, and the Arizona Department of Environmental Quality.

Since that action, the City has been the designated wastewater provider for the Laughlin Ranch region, and currently provides all wastewater services to the properties in this region pursuant to its obligation under Section 208 of the Clean Water Act.

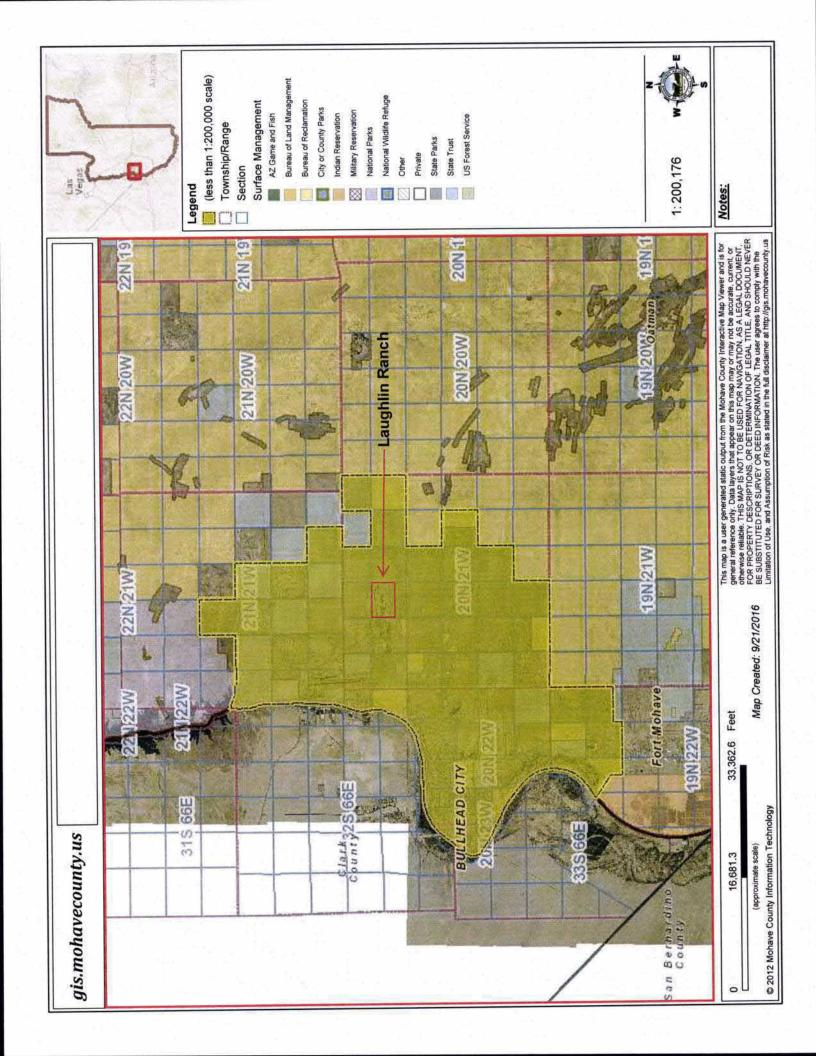
If you have any additional questions, please feel free to contact me.

Sincerely,

CITY OF BULLHEAD CITY

Toby Cotter

City Manager



CITY OF BULLHEAD CITY 1255 Marina Boulevard Bullhead City, AZ 86442-5733 (928) 763-9400 TDD (928) 763-9400

July 30, 2003

Edwina Vogan Arizona Department of Environmental Quality 3033 N. Central Avenue Phoenix, AZ 85012

RE: CITY OF BULLHEAD CITY -CERTIFICATION - 208 WASTEWATER PLAN

maun

Dear Ms. Vogan:

This letter certifies that the City of Bullhead City, a designated management agency, has the legal, financial, institutional, and managerial authority to implement a water quality management plan as defined in Section 208(c)(2)(A through I) of the Clean Water Act.

Thank you for your assistance with this process. If you need any additional information, please contact me at (928) 763-9400.

Ronald C. Ramsey, City Attorney

..

Sincerely.

le se z

Exhibit 15 List of Designated Providers DOUGLAS A. DUCEY Governor



THOMAS BUSCHATZKE Director

ARIZONA DEPARTMENT of WATER RESOURCES 1110 W Washington St, Ste 310 Phoenix, Arizona 85007-2954 602.771.8500

azwater.gov

LIST OF MUNICIPAL WATER PROVIDERS DESIGNATED AS HAVING AN ASSURED OR ADEQUATE WATER SUPPLY as of February 19, 2020

The list on the following pages specifies the municipal water providers in the State of Arizona, which are currently designated by the Department of Water Resources as having an assured or adequate water supply. The terms "assured" and "adequate," although somewhat different in their legal implications, mean that sufficient water of suitable quality will be continuously available to meet the anticipated water needs for at least one hundred years.

Please note that assured and adequate water supply designations do not necessarily coincide with a city or town's corporate limits, nor with a private water company's franchised area. Also, since this listing is subject to change at any time, the Department of Water Resources should be contacted to obtain the most up-to-date information regarding the status of a water provider's assured or adequate water supply designation. In order for a new development to make use of a water provider's designation, there must exist a written commitment of service from the water provider. Pursuant to A.R.S. § 45-576 (Assured program), or A.R.S. § 45-108 (Adequacy program) it is the responsibility of the platting entity to review this service agreement as evidence that the platted development will receive service from the designated provider.

Please address questions to the Arizona Department of Water Resources Office of Assured and Adequate Water Supply at (602) 771-8599.

SERVICE AREAS DESIGNATED AS HAVING AN ASSURED WATER SUPPLY

Within Active Management Areas

Phoenix AMA

City of Avondale, DWR 86-002003.0002 City of Chandler, DWR 86-002009.0001 City of El Mirage, DWR 86-400054.0001 Town of Gilbert, DWR 86-402208.0001 City of Glendale, DWR 86-002018.0001 City of Goodyear, DWR 86-002019.0002 City of Mesa, DWR 86-002023.0001 City of Peoria, DWR 86-400679.0001 City of Phoenix, DWR 86-002030.0001 City of Scottsdale, DWR 86-400619.0002 City of Surprise, DWR 86-002344.0001 City of Tempe, DWR 86-002043.0001 Chaparral City Water Company, DWR 86-401242.0001 Johnson Utilities, Inc.-Phoenix, DWR 86-400665.0001 Water Utilities Community Facility District, DBA "Apache Junction Water Company", DWR 86-002025.0001

Prescott AMA City of Prescott, DWR 86-401501.0001

Pinal AMA

Town of Florence, DWR 86-401284.0001 City of Eloy, DWR 26-402148.0000 Santa Cruz Water Company(Global Water, LLC), DWR 86-402008.0001 City of Casa Grande, DWR 26-400728.0000 Johnson Utilities, Inc.-Pinal, DWR 86-401382.0001

SERVICE AREAS DESIGNATED AS HAVING ADEQUATE WATER SUPPLIES Outside of Active Management Areas

Mohave County Beaver Dam Water Company, DWR 40-700494.0000 Cerbat Water Company, DWR 40-300016.0000 Golden Valley County Improvement District #1, DWR 40-900004.0000 Joshua Valley Utility Company, DWR 40-900006.0000 City of Kingman, DWR 40-900007.0000 Lake Havasu City, DWR 40-900008.0000 City of Bullhead City, DWR 41-400649.0002 (inc. EPCOR, Bermuda Water(Utilities Inc.), North Mohave Valley Corporation) Walnut Creek Water Company, DWR 41-401425.0001 Havasu Heights Domestic Water Improvement District, DWR 41-700420.0001

Yavapai County

Little Park Water Company, DWR 41-400324.0001 Big Park Water Company, DWR 41-400325.0001 American Ranch Domestic Water Improvement District, DWR 40-400437.0000 Wickenburg Ranch Water, LLC, DWR 41-700417.0001 Camp Verde Water System, Inc., DWR 41-700446.0001 City of Cottonwood, DWR 41-700578.0001 Town of Clarkdale, DWR 40-700666.0000

Cochise County

City of Benson, DWR 41-401803.0001 City of Douglas, DWR 40-900001.0000 City of Willcox, DWR 41-900017.0001 Empirita Water Company, DWR 41-401435.0001 Pueblo del Sol Water Co. DWR 40-700705.0000

Maricopa County

Town of Wickenburg, DWR 40-900016.0000

SERVICE AREAS DESIGNATED AS HAVING AN ASSURED WATER SUPPLY

Within Active Management Areas

Tucson AMA

Sahuarita Water Company, LLC, DWR 86-401203.0001 City of Tucson, DWR 86-400957.0001 Town of Oro Valley, DWR 86-400765.0001 Metropolitan Domestic Water Imp. District- Main, DWR 86-401062.0001 Metropolitan Domestic Water Imp. District -West, DWR 86-401922.0001 Metropolitan Domestic Water Imp. District -Diablo Village, DWR 86-700761.0001 Town of Marana, DWR 86-402254.0001 Spanish Trail Water Company, DWR 86-700205.0001 Vail Water Company, DWR 86-401752.0001 Flowing Wells Irrigation District, DWR 86-700470.0001 Willow Springs Utilities, LLC, DWR 86-402225.0001

Santa Cruz AMA

City of Nogales, DWR 86-401358.0001 Baca Float Water Company, DWR 86-400800.0001 Tubac Water Company, DWR 26-700409.0000 Sopori Domestic Water Improvement District (North), DWR 26-700558.0000

SERVICE AREAS DESIGNATED AS HAVING ADEQUATE WATER SUPPLIES Outside of Active Management Areas

Navajo County

City of Holbrook, DWR 40-900005.0000 City of Show Low, DWR 41-300412.0002,(inc. Fools Hollow Water Company & Park Valley Water Company & Pineview Water Company) Town of Taylor, DWR 41-900014.0001 City of Winslow, DWR 40-900018.0000 Arizona Water Company, Lakeside DWR 40-90000.0000 Town of Snowflake, DWR 40-401841.0000 Little Colorado Water Conservation District, DWR 40-700743.0000

La Paz County

Town of Parker, DWR 40-900010.0000 Harrisburg Utility Co. DWR 40-700732.0000

<u>Gila County</u> City of Globe, DWR 40-900003.0000

<u>Yuma County</u> City of Yuma, DWR 40-900019.0000 City of San Luis, DWR 40-700671.0000

Apache County Town of Springerville, DWR 40-900013.0000 City of St. Johns, DWR 40-900012.0000 Livco Water Company,DWR 40-700641.0000

<u>Coconino County</u> City of Flagstaff, DWR 41-900002.0002 City of Page, DWR 40-900009.0000

<u>Graham County</u> City of Safford, DWR 40-900011.0000 Exhibit 16 ADEQ Compliance Status Reports



2355 W Pinnacle Peak Road, Suite 300 Phoenix, AZ 85027 USA epcor.com

October 8, 2020

Records Center Arizona Department of Environmental Quality 1110 West Washington Street Phoenix, AZ 85007

RE: Request for Compliance Status Reports

Dear Madam or Sir,

EPCOR Water Arizona Inc. will file an application with the Arizona Corporation Commission for extension of the Certificate of Convenience and Necessity ("CC&N) for its Mohave water district. The following information must be provided with the application pursuant to Arizona Administrative Code R14-2-602(B)(5)(gg)(i):

A current compliance status report from the Arizona Department of Environmental Quality, dated no more than 30 days before the date the CC&N extension application is filed, for each water system operated by the applicant, as identified by a separate Arizona Department of Environmental Quality Public Water System Identification Number.

This letter is to request compliance status reports for the following water systems:

	Chaparral City	(07-017)
	Paradise Valley/Scottsdale	(07-056)
	Sun City	(07-099)
	Sun City West	(07-150)
	Anthem	(07-504)
	Northeast Agua Fria	(07-531)
	Tierra Del Rio	(07-532)
•	Agua Fria	(07-695)
•	Havasu	(08-015)
•	Mohave	(08-032)
	Camp Mohave	(08-037)
•	King Street	(08-040)
	Lake Mohave	(08-062)
	North Mohave	(08-068)
	Lake Cimarron	(08-129)
	Desert Foothills	(08-137)

0	Arizona Gateway	(08-163)
0	Rio Vista	(08-333)
0	Tubac	(12-001)

In response to a previous requests for compliance status reports for other facilities, ADEQ staff informed EPCOR that the reports are no longer available for any water facilities. Rather, staff indicated that the compliance status of any water facility is documented in the compliance files which include inspection reports and notices.

If compliance status reports for the subject water facilities remain unavailable, please provide the most recent compliance files with inspection reports and notices. Please provide the files in hardcopy or digital format to:

Peter Ewen Director, Regulatory EPCOR Water Arizona Inc. 2355 W. Pinnacle Peak Rd, Suite 300 Phoenix, AZ 85027

Thank you for your assistance in this matter. Please feel free to contact me with any questions that you may have.

Sincerely,

Peter M. Ewen Director, Regulatory pewen@epcor.com 623.587.5222

Exhibit 17 Water Use Data Sheet

MOHAVE DISTRICT WATER USE DATA SHEET

NAME OF COMPANY		EPCOR Water Arizona Inc. The Summit at Laughlin Ranch 04-08-032		
Project Name				
ADEQ Public Water System No				
MONTH/YEAR (Last 12 Months)	NUMBER CUSTOM		GALLONS SOLD (kGal)	GALLONS PUMPED (kGal)
Jun '19	14,807		124,223	150,503
Jul '19	14,814		122,479	165,740
Aug '19	14,842		138,570	165,417
Sep '19	14,787		140,365	149,490
Oct '19	14,812		105,992	141,767
Nov '19	14,837		120,354	130,568
Dec '19	14,855		95,334	124,829
Jan '20	14,865		97,781	129,149
Feb '20	14,880		97,837	124,470
Mar '20	14,910		86,581	126,449
Apr '20	14,910		93,268	126,759
May '20	14,940		112,043	149,686
STORAGE TANK		AR	ZONA DEPT. OF	
CAPACITY	WELL NO.	WATER	RESOURCES WELL	WELL PRODUCTION
(Gallons)			I.D. NUMBER	(Gallons per Minute)
35,000	24-1	55-506309		1400
36,500	16-4	55-222149		1400
37,500	16-3	55-509446		500
123,000	BBA	55-519149		2100
200,000	16-2	55-603472		600
250,000 (2)	16-1	55-603473		2150
300,000 (2)	BHC #5	55-603477		350
424,000	LV#2	55-221762		100
500,000	LV#1	55-214621		180
750,000		1		
1000000 (3)		1		
Other Water Sources	in Gallons per M	1inute		0 GPM
Fire Hydrants on System			Yes	
Total Water Sold Last 12 Months (Gallons in Thousands)			- +~	

Exhibit 18 Affidavit

2		
1	BEFORE THE ARIZONA COR	PORATION COMMISSION
2	COMMISSIONERS ROBERT "BOB" BURNS – Chairman	满 读
3	II BOYD DUNN	
4	SANDRA D. KENNEDY JUSTIN OLSON LEA MÁRQUEZ PETERSON	
5	IN THE MATTER OF THE APPLICATION	DOCKET NO.
6	OF EPCOR WATER ARIZONA INC., AN ARIZONA CORPORATION, TO EXTEND ITS CERTIFICATE OF CONVENIENCE	AFFIDAVIT OF PETER M. EWEN
7	ITS CERTIFICATE OF CONVENIENCE AND NECESSITY FOR ITS MOHAVE	ATTICATION TELEVIAL DIVER
8	WATER DISTRICT	
9		
10		
11	50 10	
12		
13		e %
14		
15 · 16		
10		
18		
19		
20		
21		
22		
23	54 - SA	
24	3a	
25	8	
26		
27	ž.	
28		3
	Λ.	>
	<u>#</u>	

П

æ	a2
1	State of Arizona)
2	County of Maricopa)ss.
3	PETER M. EWEN, being duly sworn, deposes and says:
4	1. I am a resident of Maricopa County, over 18 years of age, and make this
5	affidavit based on my own personal knowledge.
6 7	2. I am Director of Regulatory for EPCOR Water Arizona Inc. (the "Company").
8	3. I hereby certify that the Company's Application to Extend Existing Certificate
9	of Convenience and Necessity to Include Additional Territory, dated October 14th2020 was
10	prepared and filed under my direct supervision.
11	4. The Company submits this affidavit in accordance with A.A.C. R14-2-
12	402(B)(5)(hh). Dated this 14th day of October, 2020.
13	Dated and Find any of Consoling 20201
14	Peter M. Ewen
15	
16	SUBSCRIBED AND SWORN to before me this 14th day of October, 2020 by Peter M.
17 18	Ewen
18	Notary Public State of Arizona Maricopa County
20	Tracey Tiefisher My Continuession Expires 05/28/2024 Commission Number 583547
21	My Commission Expires:
22	5/28/2024
23	
24	
25	
26	
27 28	
20	24
	2

11 6