ATTACHMENTS

IL

R.	0.	No	- 1	.8 –	19.	Ву	CITY	CLERK.	July	16,	2018.

Submitting various license applications ALREADY ISSUED.

City	Clerk	

SPECIAL "B" LICENSE (Already Issued)

No. Name

2633 Sheboygan Blue Line Association

Address

1202 S. Wildwood Ave - One day event held July 14.

Consent.



R. O. No. - 18 - 19. By CITY CLERK. July 16, 2018.

Submitting the following licenses applications for the period ending June 30, 2020. The applications were approved by council as Club licenses, however are Regular Beverage Operator's licenses.

BEVERAGE OPERATOR'S LICENSE

No.	Name	Address
1138 6372	Martin, Michael Potter Jr., Roy	N7046 Woodside Hills Drive 2625 South 8 th Street





UPDATED 73 - 18 - 19. By CITY CLERK. July 16, 2018.

Submitting various license applications.

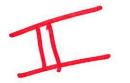
City Clerk

TEMPORARY CLASS "B" LICENSE

No.	Name	Address
2184	Lutheran High Crusader Club	3323 University Drive - One day event to be held August 4 at the school gymnasium to include beer and wine.
3148	Mayor's International Committee	828 Center Avenue Suite 301 - One day event to be held July 28 at City Green - corner of New York Avenue and N. 7 th Street to include beer and wine.
3082	Ranieri's Pool Team	811 Indiana Avenue - One day event to be held 08/04/18 to include east and west parking lot including beer and wine.

TEMPORARY BEVERAGE OPERATOR'S LICENSE

No.	Name	Address
7203	Ader, John A.	1159 W. Washington Ave., Cleveland
0460	Brulla, Sharon L.	2225 N. 15 th Street
4253	Najacht, Jaime L.	129 Chippewa Dr., Sheboygan Falls
9614	Stielow, Dustin K.	1103 Superior Avenue
9167	Walecka, Georgann C.	1811 S. 12 th Street
7971	Walecka, Mark J.	1811 S. 12 th Street



R	0	No.	 18	_	19.	Ry	CTTV	CLERK.	Tuna	1	2018
11.	· •	110.	± 0		1 / .		$C \perp I \perp I$	CTITITIL.	Uulle	7 .	Z U T U •

Submitting a communication from Lakeshore Natural Resource Partnership regarding Lake Michigan Day on August 10, 2018.

Consut	
	CITY CLERK

Dear municipal leader:

We invite you to join us on Friday, August 10th at the Wisconsin Maritime Museum in Manitowoc as we celebrate Lake Michigan and the dedicated people who protect and champion its waters every day.

Lake Michigan Day is our annual event for recognizing people, programs, community groups and businesses that go the extra step to protect and restore Wisconsin's Lake Michigan basin and our quality of life. Each year we meet to network, share water stories, hear one or two brief talks on issues important to stakeholders, and honor our Champions of Conservation winners for outstanding achievement related to restoring, protecting or promoting the lake. This year's will be our 5th annual Great Lakes Day.



This year's Champions of Conservation include: UW-Manitowoc instructors Dr. Rebecca Abler and Dr. Rick Hein who formed the Lakeshore Water Institute, the Lower Fox Demonstration Farms Network, MillerCoors, and State Rep. Joel Kitchens and Manitowoc Mayor Justin Nickels. All are being recognized for innovative projects and outstanding promotion of sustainable practices on or near Lake Michigan.

Our keynote speakers are Blue Accounting's Tawny Mata, who will discuss Blue Accounting's innovative approach to measuring the effectiveness of restoration and sustainability efforts, and Dylan Waldhuetter of the Alliance for Water Stewardship. He will talk about the successful implementation of the International Water Stewardship Standards (IWSS) to measure water quality. We will also hear from Steve Galarneau, the DNR's director of the Office of Great Waters, who will talk about successful GRLI funded projects throughout Wisconsin.

The \$20 registration fee includes the program, a catered lunch, and an afternoon social hour on the Maritime Museum's rooftop bar, the Sub-Pub. Pre-registration is needed by **July 27.** For more information and to register, go to: <u>lakemichiganstakeholders.org</u>

We hope you can join us!

Jim Kettler, Executive Director Lakeshore Natural Resource Partnership



R. O. No. - 18 - 19. By CITY ATTORNEY. July 16, 2018.

Submitting, as a matter of record, the original Easement (mini-storm sewer) dated June 5, 2018 between the City of Sheboygan and Kristopher J. Mylius and Rachel M. Mylius regarding 826 North 27th Street, executed in accordance with Res. No. 14-18-19, which has been recorded in the Sheboygan County Register of Deeds Office.

Moreut.	City Attorney

EASEMENT

THIS INDENTURE, made this 5th day of June, 2018, by a married couple Kristopher J. Mylius and Rachel M. Mylius residing at 826 N. 27th street, Sheboygan, Wisconsin 53081, "GRANTOR," and the City of Sheboygan, a Municipal Corporation of the State of Wisconsin, "GRANTEE";



2057861
SHEBOYGAN COUNTY, WI
RECORDED ON
06/11/2018 01:24 PM
ELLEN R. SCHLEICHER
REGISTER OF DEEDS
RECORDING FEE: 30.00
TRANSFER FEE:
EXEMPTION #
Cashier ID: 3*
PAGES: 2

Return To: City Attorney 828 Center Avenue, Suite 304 Sheboygan WI 53081-4442

> 59281-211530 Tax Parcel No.

WITNESSETH:

KNOW ALL MEN BY THESE PRESENTS, that the said GRANTOR, in consideration of the sum of one (\$1.00) dollar and other valuable consideration in hand paid by said GRANTEE, receipt whereof is hereby confessed and acknowledged, and the covenants hereinafter contained, hereby grants a permanent easement to GRANTEE for municipal purposes, to construct and maintain a mini-storm sewer in, under, and along the north 8' of the east 80' of the following described property:

Rickmeier's Subdivision Lot 5, Block 2, CITY OF SHEBOYGAN, SHEBOYGAN COUNTY, STATE OF WISCONSIN

The **GRANTOR** further grants unto the **GRANTEE**, its successors and assigns, the right, privilege and easement to enter on said premises for the purposes of laying, patrolling, maintaining, cleaning, repairing and renewing said mini-storm sewer.

GRANTEE shall not specially assess **GRANTOR** for the mini-storm sewer construction. However, **GRANTOR** acknowledges and agrees that no site restoration is to be provided by **GRANTEE** in connection with construction of the mini-storm sewer.

The covenants herein contained shall be binding upon the parties hereto and their successors and assigns.

IN WITNESS WHEREOF, the GRANTOR, has caused the execution of this document on this 27⁺⁺⁺ day of April , 2018.

Ari in from the state of the contract of the c

and the second of the second o

(ค) อะวัง อัติด หลุยสหรรมหายมหายให้ สมอ รูป สหรัสวามในสารที่ อะสหคุณของงา

Art Hill

Kristopher J. Mylius (Sign in the presence of a Notary Public) Rachel M. Mylius (Sign in the presence of a Notary Public)
STATE OF WISCONSIN)) SHEBOYGAN COUNTY)
Personally came before me, this 27 day of
Notary Public-Sheboygan County My commission expires July 24, 2021
ACCEPTED BY: CITY OF SHEBOYGAN BY: Michael Vandersteen
ATTEST: Mayor Meredith DeBruin City Clerk
STATE OF WISCONSIN)) §
SHEBOYGAN COUNTY)
Personally came before me, this 5th day of June, 2018, Michael Vandersteen, Mayor, and Meredith DeBruin, City Clerk, of the above-named municipal corporation, to me known to be such Mayor and City Clerk of said corporation, and acknowledged that they executed the foregoing instrument as such officers of said corporation, by its authority.
Kathryn A. Hoffman ST NOTARY
Notary Public-Sheboygan County My commission expires 1-27-22
My commission expires $1-27-22$ Acceptance is authorized by and in accordance with Res. No. $14-18-19$ PUBLIO P
This instrument drafted by:
Charles C. Adams

Wisconsin State Bar No. 01021454



Office 1

Section 200

्रमान है। हो हो के कि के देश देश कर अरो करते हैं के लिए हैं है कि है कि है कि है है कि का **एक्सी** प्राप्ता

there is a contract of the second contract of the second contract of the second contract of the second contract of



R. C. No. — 18 - 19. By LICENSING, HEARINGS, AND PUBLIC SAFETY COMMITTEE. July 16, 2018.

Your Committee to whom was referred R. O. No. 33-18-19 by the City Clerk, submitting license applications for the period ending December 31, 2018, April 14, 2019, June 30, 2019 and June 30, 2020; recommends to deny Beverage Operator License application #2176 (Josh R. Harrington) based upon his record of violations related to the licensed activity, his history as a repeat law offender, and his failure to cooperate with staff for the committee.

repeat law offender, and his failure to cooperate with staff for the Committee I HEREBY CERTIFY that the foregoing Committee Report was duly accepted and adopted by the Common Council of the City of Sheboygan, Wisconsin, on the _____, day of ______, 20____. Dated_______, City Clerk Approved______, Mayor

7.1

Office Matters

R. O. No. 35_{-18} - 19. By CITY CLERK. May 21, 2018.

Submitting various license applications for the period ending, December 31, 2018, April 14, 2019, June 30, 2019 and June 30, 2020.

City Clerk

SIDEWALK CAFÉ (April 14, 2019) (RENEW)

No. Name

Address

3235 Harvest Café

502 S. 8th Street

CIGARETTE/TOBACCO (June 30, 2019) (RENEW)

No. Name

Address

3043 SR Tobacco

2529 S. Business Drive

2895 Superior Discount Liquor

823 S. 8th Street

CHANGE OF PREMISE (Permanent)

No. Name

Address

2726 John Michael Kohler Arts Center 608 New York Avenue-Permanent change of premise to include John Michael Kohler Arts Center Building, excluding the ArtSpace (shop), to include the gardens,

and the Artcafe Terrace.

CHANGE OF PREMISE

No. Name

Address

2726 John Michael Kohler Arts Center 608 New York Avenue - Events for 2018 - 6/21, 6/28, 7/5, 7/12, 7/21-7/22, 7/26, 8/2, 8/9, 8/16, 8/23 to include N. 7th Street, N. 6th Street, New York Avenue, Wisconsin Avenue, John Michael Kohler Arts Center Parking lot, Sculpture

Garden, and City Green.

3257 J & R Bar N Grill

1823 N. 12th Street - One day event June 16' 2018 to include the South side of

Building (Parking Lot.)

5.30-18

100000)
26(Castro)
26(2172(50 none)

27-18 (276) rivette 8

2840 4th Street Tap

520 N. 4th Street - One day event June 30, 2018 to include the parking lot From building facing North side yard on N. Franklin Street.

1040 Brennans

1101 Michigan Avenue - One day event July 29, 2018 to include west and south Parking lot in current premise Description.

"CLASS B" BEER LICENSE (June 30, 2019) (NEW)

No.	Name	Address

3328 Jovada's Place 1210 Michigan Avenue

"CLASS B" BEER LICENSE (June 30, 2019) (RENEW)

3304	Rocky Rococo	3740 S. Taylor Drive
1328	Sheboygan Athletic Club	2338 New Jersey Avenue
3312	Toys Thai Laos 1	1229 N. 8 th Street

"CLASS B" LIQUOR LICENSE (June 30, 2019) (NEW)

3254 Bookworm Gardens 1415 Campus Drive

"CLASS B" LIQUOR LICENSE (June 30, 2019) (RENEW)

No.	Name	Address	
	Big Daddys Pub & Grill	2123 N. 15 th Street	
	Bomallies	2427 Calumet Drive	
1040	Brennans On Michigan	1101 Michigan Avenue	
1833	Champs Sports Bar	1501 Indiana Avenue	
3092	CJ's Shipwrecked	902 Indiana Avenue	
3150	Craft 30	1015 S. 10 th Street	
1511	Dennys Bar	2140 Calumet Drive	
2121	El Camino	823 Michigan Avenue	
1516	Emmers	906 S. 15 th Street	
3136	Franks Place	3023 N. 15 th Street	
1799	George Michaels 1	513 N. 8 th Street	
1892	Gosse's At Northwestern House	1909 Union Avenue	
2386	Harmony Bar1	1336 Niagara Avenue	
2192	Harry's Diner	2504 Calumet Drive	
3250	Jakes Roundabout Steakhouse	4604 S. Business Drive	
3257	J & R Bar & Grill	1823 N. 12 th Street	
3333	Kohler Co.	Tax Key #'s: 59030458110,	59030458050,
		59030258160, 59030458180,	59030458170,
		59030458190, 59030458200	
3086	Las Brisas	1129 S. 8 th Street	
2085	Legend Larry's Wings & Things	733 Pennsylvania Avenue	
	Lino Ristorante Italiano	-	

1226	Meyers Lakeview Pub	550 Wilson Avenue
3217	Parker Johns BBQ & Pizza	705 Riverfront Drive
1252	Peteks Tavern	2702 S. 8 th Street
2272	PJ's Party Zone	910 N. 18 th Street
1303	Rupps Downtown	925 N. 8 th Street
1925	Screamers	2201 N. 15 th Street
1345	Sheboygan Outboard Club	732 N. Water Street
1346	Sheboygan Pine Club (Club)	1716 Geele Avenue
3198	Skiper Inn	808 Broadway
3162	Sundance Saloon	1509 S. 12 th Street
3186	Suscha Bar	1054 Pennsylvania Avenue
2020	Terrys	1028 Lincoln Avenue
2245	Thai Café Restaurant	1227 N. 14 th Street
2566	That Place On 8 th 1	1432 S. 8 th Street
1752	The End Zone	904 Indiana Avenue
2193	The Kaddyshack	1502 S. 13 th Street
1420	VFW Post 9156	552 S. Evans Street
2100	Whats Up	1635 Michigan Avenue

FERMENTED MALT BEVERAGE LICENSE (June 30, 2019) (RENEW)

No.	Name	Address
2706	Fayes Pizza	1821 Calumet Drive
	Harvest Cafe	502 S. 8 th Street
3107	Luz De Luna	920 Michigan Avenue
3022	Paradigm	1202 N. 8 th Street
2696	Sheboygans Family Restaurant	2704 S. Business Drive
2604	Z Spot Espresso & Coffee	1024 Indiana Avenue

CLASS "C" BEER LICENSE (June 30, 2019) (RENEW)

No.	Name	Address
2706	Fayes Pizza	1821 Calumet Drive
3235	Harvest Cafe	502 S. 8 th Street
3107	Luz De Luna	920 Michigan Avenue
3022	Paradigm	1202 N. 8 th Street
2696	Sheboygans Family Restaurant	2704 S. Business Drive
2604	Z Spot Espresso & Coffee	1024 Indiana Avenue

CLASS "A" BEER LICENSE (June 30, 2019) (RENEW)

No.	Name	Address
2606	Citgo	610 S. 14 th Street
3147	CVS Pharmacy #10549	1108 N. 14 th Street
1193	Kwik Trip #361	1618 Calumet Drive
1998	Kwik Trip #780	2622 S. Business Drive
2920	Kwik Trip #873	625 S. Taylor Drive
2763	Kwik Trip #897	2033 North Avenue
3171	Minit Mart #2	2235 North Avenue

3172	Minit Mart #3	2420 Calumet Drive
3173	Minit Mart #4	3715 Washington Avenue
3175	Minit Mart #6	1230 N. Taylor Drive
3176	Minit Mart #7	1211 Weeden Creek Road
3169	Minit Mart #8	1006 Geele Avenue
2631	North 8 Oriental Store	2002 N. 8 th Street
1253	Petro Center #1	1208 Union Avenue
1254	Petro Center #4	2113 S. Business Drive
2374	Save-A-Lot/Pet Supplies Plus	1817 N. 8 th Street
3189	Shopko #116	518 S. Taylor Drive

CLASS "A" LIQUOR LICENSE (June 30, 2019) (RENEW)

No.	Name	Address
3245	Festival Foods	595 S. Taylor Drive
2532	Fischer's Food & Liquor	4554 S. 12 th Street
2765	Jakes Liquor 1	2019 S. Business Drive
3132	Pick 'N Save #6432	1317 N. 25 th Street
2820	Superior Discount Liquors	823 S. 8 th Street
2702	Tietzs Piggly Wiggly #331	2905 N. 15 th Street
3214	Tietz's Piggly Wiggly #332	3124 S. Business Drive

BEVERAGE OPERATOR'S LICENSE (NEW) (June 30, 2020)

No.	Name	Address
	7 Anderson, Randolph C.	1941 N. 35 th Street, Manitowoc
	0 Blair, Loretta M.	1626A N. 9 th Street
101	5 Busch, Jeffrey M.	428 Saint Clair Avenue #4
218	4 Caldwell, KJ	3608 N. 20 th Place
217	6 Harrington, Josh R.	1118A Saint Clair Avenue
218	9 Hernandez, Vicki L.	6917 Rex Lane, Sarasota, Florida
219	1 Klima, Elizabeth J.	101 Madison Avenue, Cascade
218	8 Klinzing, Caleb R.	2419 N. 11 th Street
547	2 Kulow, Mary A.	1540 Sibley Court
217	1 Mejia, Sandra J.	2309 N. 11 th Street
089	4 Metz, Lisa Ann	1011 S. 10 th Street
218	2 Olmsted, Gabrielle L.	1005 Green Acres Drive, Sheb. Falls
217	3 Perez, Vanessa M.	5230 Pine Court
218	5 Senkbeil, Faith A.	4040 N. 29 th Street
217	5 Sippel, Brian M.	1305 S. 22 nd Street

BEVERAGE OPERATOR'S LICENSE (RENEW) (June 30, 2020)

No.	Name	Address
6743	Apel, Jay R.	1601 N. 8 th Street #C
1384	Aschenbach, Marc R.	817 Z Court
7164	Bath, Sherry A.	2509 N. 28 th Street
8079	Batres, Edgar D.	2313 Hillshire Drive
6455	Behnke, Barbara J.	1006 N. 16 th Street

```
2326 S. 11<sup>th</sup> Street
712 N. 25<sup>th</sup> Street
1325 Born, Christy L.
7570 Coronado, Juan D.
                                                                                                             1427 S. 16<sup>th</sup> Street
2938 Dean, Lisa Y.
                                                                                                          710 Buffalo Street, Sheb. Falls
1340 Dessart, Emmie M.
8026 Dickert, Allen R.
                                                                                                         621 Alabama Avenue
1476 Dowe, Jennifer C.
                                                                                                          917 St. James Court
                                                                                                          826 North Evans Street
8384 Fischer, Cindy L.
                                                                                                 903 Page Court
2013 Cooper Avenue
214 Second Street, Sheb. Falls
607 Sommer Drive
2606 S. 7<sup>th</sup> Street
1408 N. 28<sup>th</sup> Street
1416 Logan Avenue
710 Whitcomb Avenue
3115 Whistling Court
1608A N. 11<sup>th</sup> Street
2007 Calumet Drive
916 Mayflower Avenue Apt. 4
724 N. 15<sup>th</sup> Street
1342 Winter Court
1531 N. 5<sup>th</sup> Street
N4296 County Road I, Sheb. Falls
1133 Pershing Avenue
2126 S. 14<sup>th</sup> Street
2113 N. 20<sup>th</sup> Street
1617 S. 13<sup>th</sup> Street
3004 S. 18<sup>th</sup> Street
1559 Gabrish, Patricia M.
                                                                                                          903 Page Court
1269 Gamez, Donna L.
8582 Gilman, Lindsay M.
4026 Graf, James J.
3679 Hajenga, Gail J.
8201 Hemenway, Kenneth R.
2872 Hendrikse, Larry A.
 7950 Hoffmann, Eileen B.
 1522 Holler, Kristi L.
 1314 Johnston, Kristen D.
 7791 Kalista, Jodi L.
 5633 Kempf, Shireen A.
 7872 Kinyon, Kirt D. (Club)
 1649 Knaak, William A.
 6614 Koerner, Mystie C.
 9393 Kohlhagen, Justin J.
 8881 Krahn, Nicole M.
 2620 Krueger, Janet L.
 8607 Malson, Joshua J.
 8964 Mayer-Sills, Theresa
 3376 Methfessel, Terrence J.
 3365 Meyer, Wendy K.
                                                                                                    1209 Humboldt Avenue
1309 Pennsylvania Apt. D
1015 Elm Street, Cleveland
4414 Tara Lane
1709 Superior Avenue
3320 N. 13<sup>th</sup> Street
1821 S. 12<sup>th</sup> Street
2228 S. 8<sup>th</sup> Street
2109 Broadway Avenue
3742 Enterprise Drive
1622 N. 25<sup>th</sup> Street
N6137 Center Avenue, Sheb. Falls
1339 Carl Avenue
                                                                                                            1209 Humboldt Avenue
 1491 Mondragon, Cassandra A.
 0506 Munro, Ian E.
 1303 Nack, Cheryl L. (Club)
 1236 Nichols, Tonia M.
 1609 Nottling, Greg W.
 2352 Orvis, Parmalee
 3731 Reinke, Steven G.
 8612 Repphun, Peter
 9709 Scheibl, Stacy J.
 6368 Schmidt, Tiffany L.
 6444 Schmidtke, James B.
No. 137 Center Avenue, Sheb. Falls
1441 Staaben, Jeffrey P.

8315 Stewart, Brittany E.

9834 Suemnicht, Joy L.

8960 Voelker, Kathleen M.

4283 Webb, Sandra L.

8663 Whitcomb, Stacy L.

8959 Wilson, Michelle R.

3502 Wolff, Richard A.

1622 N. 25<sup>th</sup> Street

1620 Wunrow, Douglas V.

8028 Ziegelbauer, Robert J.(Club)

8050 No. 1312 Kentucky Avenue

1339 Carl Avenue

1602 Superior Avenue

1602 Superior Avenue

1603 Superior Avenue

1604 Superior Avenue

1605 Superior Avenue

1606 Superior Avenue

1607 N. Stafford Street, Plymouth

1780 Street

178
 2355 Ziegler, Jan M.
                                                                                                            1312 Kentucky Avenue
```

TAXICAB DRIVERS LICENSE (NEW) (December 31, 2018)

No.	Name	Address
	Castro, Richard A.	611 S. 15 th Street 922 N. 15 th Street, Manitowoc
$Z \perp I Z$	Sanchez, Victoria M.	922 N. 15 Street, Manitowoc



R. C. No. - 18 - 19. By LICENSING, HEARINGS, AND PUBLIC SAFETY COMMITTEE. July 16, 2018.

Your Committee to whom was referred, pursuant to R. O. No. 59-18-19 by the City Clerk submitting various license applications for the period ending December 31, 2018, June 30, 2019, and June 30, 2020; recommends denying Beverage Operator License application #2250 (Jenny L. Dahlke) based upon her ineligibility for a beverage operator's license, her record of violations related to the licensed activity, her history as a repeat law offender, and her failure to cooperate with staff for the committee.

Consurt

		-	Comm	ittee
I HEREBY CERTIFY to and adopted by the Commo day of	on Council of	the City of		
Dated	20		 , City (Clerk
Approved	20	·	 , I	Mayor

I

R. O. No. - 18 - 19. By CITY PLAN COMMISSION. July 16, 2018.

Your Commission to whom was referred R. O. No. 63-18-19 by City Clerk submitting a communication from Steven Westphal requesting an encroachment into the 5th Street right-of-way; wishes to report this matter was discussed at the regular meeting of the City Plan Commission, July 10, 2018, and after due consideration, recommends approval of the R. O.

Consent.

OTHIL DIAM OF	SMANATOOTON
CITY PLAN CO	DIVINI I SS I ON

T

R. O. No. 63 - 18 - 19. By CITY CLERK. July 2, 2018.

Submitting a communication from Steve Westphal requesting an encroachment into the $5^{\rm th}$ Street right-of-way.

CotyPlan

CITY CLERK

June 20, 2018

City Common Council City of Sheboygan 828 Center Ave Sheboygan, WI 53081

RE: Request for Encroachment of 5th Street Right of Way – Retaining Wall 922 N 5th Street

Dear Members of the Common Council:

Over the past year, my partner and I have spent many hours rehabbing our residence located at 922 N 5th Street. It has been an honor restoring one of the City's historic structures (carriage houses).

As part of the landscaping improvements, we are planning on having a short retaining wall installed along the north side of the property. Due to the slope of the hill being retained, we would like to extend the wall slightly into the 5th Street Right of Way (to the existing city sidewalk). This will allow the wall to have a short return thereby improving the wall's strength and integrity. The proposed encroachment would extend approximately three feet from the property line, with a total encroached area less than 14 square feet.

The retaining wall will have a maximum height of 36 inches. However, the wall will be staggered lower as it approaches the city side walk. The expectation is for the wall to be approximately 24-30 inches in the encroached area.

In working with the City's Engineering Department, we have included the following exhibits:

Exhibits A-1 and A-2 (survey maps)
Exhibit B (legal description of encroachment)

Thank you in advance for your consideration and attention to this matter.

Sincerely,

Steve Westphal

EXHIBIT A-1 EXISITNG SURVEY MAP TO ACCOMPANY ENCROACHMENT MAP PLAT OF SURVEY FOR STEVE WESTPHAL

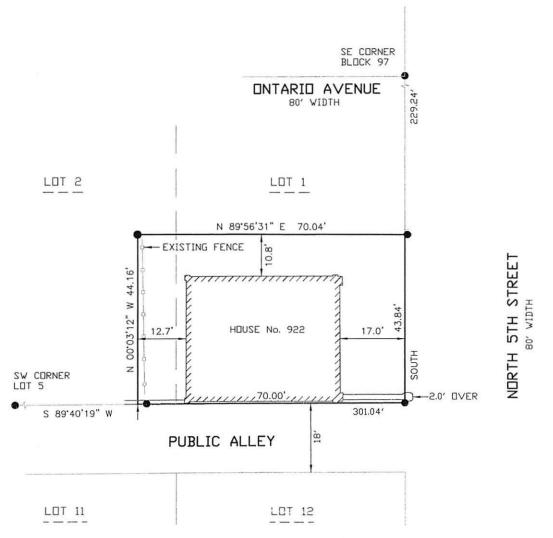
THE SOUTH 44 FEET OF LOT 1 AND THE SOUTH 44 FEET OF LOT 2, BLOCK 103, ORIGINAL PLAT OF SHEBOYGAN, SHEBOYGAN COUNTY, WI.

LEGEND:

- 1' IRON PIPE FOUND
- SAWED ARROW SET



BEARINGS ARE REFERENCED TO THE WEST LINE OF 5TH STREET WHICH BEARS: ASSIGNED: SOUTH



I hereby certify that I have made such survey and map, and that the Plat shown hereon is a true and correct representation of the survey made under my responsible direction, and performed on March 23, 2017, that such survey is in accordance with the minimum standards for property surveys as identified in Chapter AE7 of the Wisconsin Administrative Code.

4-7-17 Date

Michael L. Kober W6200 Hilltop Road Plymouth, WI 53073 (920) 892-4441



EXHIBIT A-2

ENCROACHMENT MAP

FOR RETAINING WALL

(Benefiting parcel known as 922 N. 5th Street, Sheboygan, WI)

PART OF THE NORTH 5TH STREET RIGHT OF WAY ADJACENT TO PART OF LOT 1, BLOCK 103, ORIGINAL PLAT OF THE CITY OF SHEBOYGAN, SHEBOYGAN COUNTY, WISCONSIN, LOCATED IN THE SOUTHWEST 1/4 OF THE NORTHEAST 1/4 OF SECTION 23, TOWN 15 NORTH, RANGE 23 EAST.

LEGEND:

- 9 1' IRON PIPE FOUND
- SAWED ARROW SET

BEARINGS ARE REFERENCED TO THE WEST LINE OF 5TH STREET WHICH BEARS: ASSIGNED: SOUTH Line Table four (4) feet L1 L2 three (3) feet, four (4) inches four (4) feet L3 three (3) feet, four (4) inches L4 SE CORNER Lines not shown to scale BLOCK 97 ONTARIO AVENUE 80' WIDTH Point of Beginning LOT 2 LOT 1 N 89'56'31" E 70.04' EXISTING FENCE œ 0 NORTH 5TH STREET 44.16 ≥ 00.03'12" HOUSE No. 922 17.0 12.7 SOUTH SW CORNER LOT 5 -2.0' DVER 70.00' 301.04' S 89'40'19" W

PUBLIC ALLEY

18,

EXHIBIT B

ENCROACHMENT DESCRIPTION

FOR RETAINING WALL

(Benefiting parcel known as 922 N. 5th Street, Sheboygan, WI)

PART OF THE NORTH 5TH STREET RIGHT OF WAY ADJACENT TO PART OF LOT 1, BLOCK 103, ORIGINAL PLAT OF THE CITY OF SHEBOYGAN, SHEBOYGAN COUNTY, WISCONSIN, LOCATED IN THE SOUTHWEST 1/4 OF THE NORTHEAST 1/4 OF SECTION 23, TOWN 15 NORTH, RANGE 23 EAST.

Commencing at the SE corner of Block 97 in the Northeast 1/4 of said Section 23, thence South along the West Right of Way line of said North 5th Street (hereafter referred to as "West Right of Way line") a distance of 229.24 feet to the Point of Beginning for this description:

Thence South along the West Right of Way line a distance of four (4) feet (shown on map as L1);

Thence East along a line perpendicular to the West Right of Way line a distance of three (3) feet, four (4) inches, which then abuts an existing sidewalk located within the right of way (shown on map as L2);

Thence North along a line a distance of four (4) feet that is parallel to the West Right of Way line and immediately adjacent to the existing sidewalk (shown on map as L3);

Thence West along a line perpendicular to the West Right of Way line a distance of three (3) feet, four (4) inches, to the Point of Beginning (shown on map as L4).

The above described land contains .0003060 acres (13.33 square feet) of land, more or less. End of description.





R. O. No. - 18 - 19. By CITY PLAN COMMISSION. July 16, 2018.

Your Commission to whom was referred R. O. No. 64-18-19 by City Clerk submitting a Certified Survey Map (Middle section of the new SouthPointe Enterprise Campus) including dedication of public street right-of-way for Stahl Road and South Taylor Drive between Stahl Road and SouthPointe Drive as shown on the attached map; wishes to report this matter was discussed at the regular meeting of the City Plan Commission, July 10, 2018, and after due consideration, recommends approval of the R. O.

		10	1>
Ar	nx	M	r
1/0	1100	. 1	

CITY PLAN COMMISSION

R. O. No. 64

- 18 - 19. By CITY CLERK. July 2, 2018.

Submitting a Certified Survey Map (middle section of the new SouthPointe Enterprise Campus) including dedication of public street right-of-way for Stahl Road and South Taylor Drive between Stahl Road and SouthPointe Drive as shown on the attached map.

Chy Plan

CITY CLERK

Being Lots 1, 2, and part of Lot 3 of C.S.M. recorded in Volume 15 Page 179, and Lot 1, and part of Lot 2 of C.S.M. recorded in Volume 18 Page 297, all located in parts of the

NE 1/4, NW 1/4, SW 1/4, and SE 1/4 of the NW 1/4 of Section 16, Township 14 North, Range 23 East, City of NW CORNER OF Sheboygan, Sheboygan County, Wisconsin.

OF SECTION 16, OVERALL BOUNDARY

T.14N. R.23E.

MAG NAIL OF RECORD FOUND

S88' 29' 52"E 2672.64'

STAHI RD STAHI RD STANDARY FUTURE S.NE CORNER OF NW 1/4 OF SECTION 16, T.14N.,

R.23E. PK NAIL OF RECORD FOUND

NORTH LINE OF NW 1/4 SECTION 16

NORTH LINE OF NW 1/4 SECTION 16 Ç. STAHL RD. 83' WDE S88' 29' 52"E 1857,95" 30' 120.00 50.00 P.O.B. LOT 1 C.S.M. REC. IN VOL. 15 P. 179 S16' 43' 50"W LOT 2 C.S.M. REC. IN VOL. 15 P. 179 1-43 REFERENCE LINE PER TPP T 01-3(18)/1452-.99 324.11' CURRENT TAX KEY No: 59030458976 CURRENT TAX KEY No: 59030458974 No: 59030458975 SOUTH TAYLOR DRIVE VARIES (NO013'52"E) S84° 58' 33"E (DEDICATED TO THE PUBLIC FOR STREET 181.17' S23' 41' 38"W MOW VARIES PURPOSES) 66' WIDE 57.44 45 HIOM O1' RECORDED S17' 59' 00"W 225.00 1-43 S06' 17' 05"W 118.02 1415. S16° 49' 17"W 336.38 LOT 2 300 600 1,325,843 sq ft 30.44 acres N87' 55' 31"W 4 227.45 SCALE IN FEET 07, LOT 2 C.S.M. REC. IN VOL. 18 P. 297 .00N CURRENT TAX KEY No: 59030459145 S16' 54' 14"W 120.00 200.21 1,389,831 sq ft 31.91 acres S88' 02' 47"E 106.00' S17' 45' 17" S88° 05' 42"E 153.74 123.31 S17' 36' 12"W 5/1 \overline{c} CURRENT TAX KEY No: 59030459142 - 228.50 S17° 52' 15"W 16.84 N81, 0e. 1389.38 66' MDE 1.38 1<u>DE SOUTHPOINTE DRI</u> 1.K.A. <u>SUNSET ROAD</u> S81' 13' 51"W_ S41' 01' 34"W FUTURE S. TAYLOR DR. 46.00 102.33 N86° 31' 36"W

NOTES 1. BEARINGS ON THIS C.S.M REFLECT THE SHEBOYGAN COUNTY GRID. THE NORTH LINE OF THE NW 1/4 OF SEC. 16, T.14N., R.23. IS ASSUMED TO BEAR S88'29'52"E.

50.00

BEAR \$88"29"52"E.

2. INTERIOR LOT CORNERS ARE SET 0.12" O.D. IRON PIPE, 18" LONG, WEIGHING 1.13# PER LIN. FT.

3. SEE SHEETS 2-5 FOR LOT DETAILS.

4. SEE SHEET 6 FOR EASEMENT AND RESERVATION DETAIL.

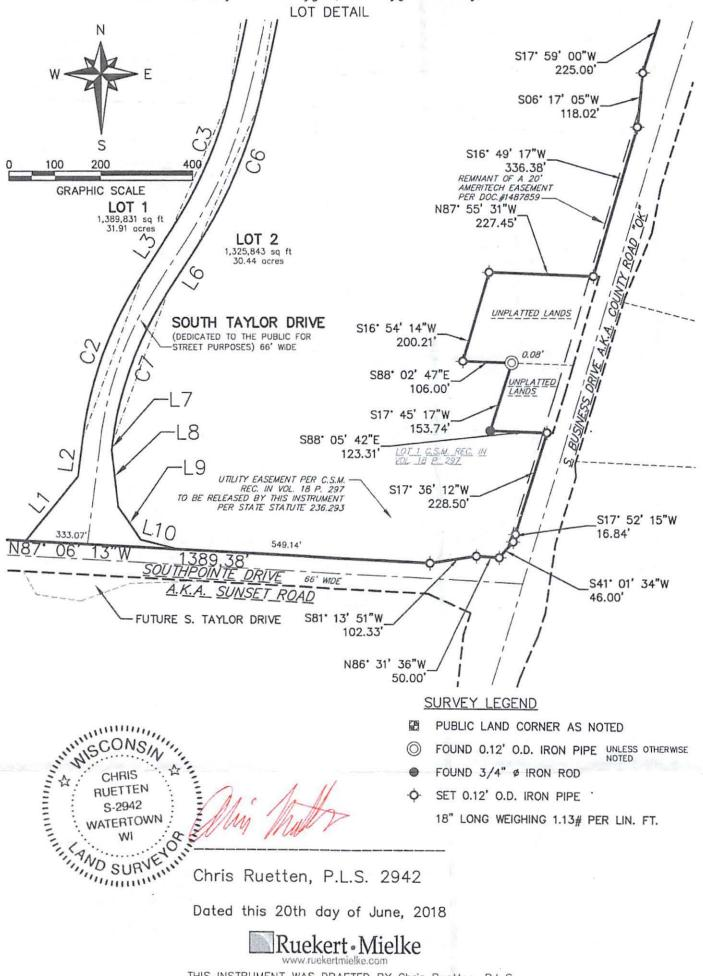
5. TOTAL DEDICATED RIGHT-OF-WAY = 128,335 SF +/
6. TOTAL CSM AREA = 2,844,005 SF +/
7. NO ACCESS WILL BE ALLOWED TO 1-43 CHRIS
RUETTEN
S-2942
WATERTOWN
WI
ONE
ONS
IN
ONE
ONS
IN Chris Ruetten, P.L.S. 2942 Dated this 20th day of June, 2018 Ruekert • Mielke

OWNER/SUBDIVIDER: City of Sheboygan 828 Center Ave. #100 Sheboygan, WI 53081 PREPARED BY: Ruekert & Mielke, Inc. W233 N2080 Ridgeview Pkwy. Waukesha, WI 53188 Waukesha, W

262-542-5733

THIS INSTRUMENT WAS DRAFTED BY Chris Ruetten, P.L.S. CHECKED BY: TGW (02/23/18)

Being Lots 1, 2, and part of Lot 3 of C.S.M. recorded in Volume 15 Page 179, and Lot 1, and part of Lot 2 of C.S.M. recorded in Volume 18 Page 297, all located in parts of the NE 1/4, NW 1/4, SW 1/4, and SE 1/4 of the NW 1/4 of Section 16, Township 14 North, Range 23 East, City of Sheboygan, Sheboygan County, Wisconsin.



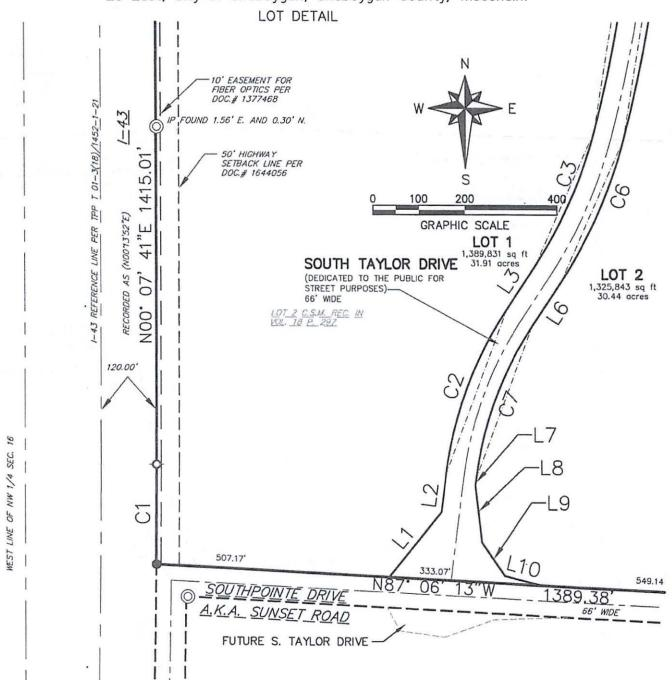
Chris Ruetten, P.L.S. 2942

Dated this 20th day of June, 2018



THIS INSTRUMENT WAS DRAFTED BY Chris Ruetten, P.L.S. CHECKED BY: TGW (02/23/18)

Being Lots 1, 2, and part of Lot 3 of C.S.M. recorded in Volume 15 Page 179, and Lot 1, and part of Lot 2 of C.S.M. recorded in Volume 18 Page 297, all located in parts of the NE 1/4, NW 1/4, SW 1/4, and SE 1/4 of the NW 1/4 of Section 16, Township 14 North, Range 23 East, City of Sheboygan, Sheboygan County, Wisconsin.



SURVEY LEGEND

- PUBLIC LAND CORNER AS NOTED
- O FOUND 0.12' O.D. IRON PIPE UNLESS OTHERWISE NOTED
- FOUND 3/4" Ø IRON ROD
- SET 0.12' O.D. IRON PIPE

 18" LONG WEIGHING 1.13# PER LIN. FT.

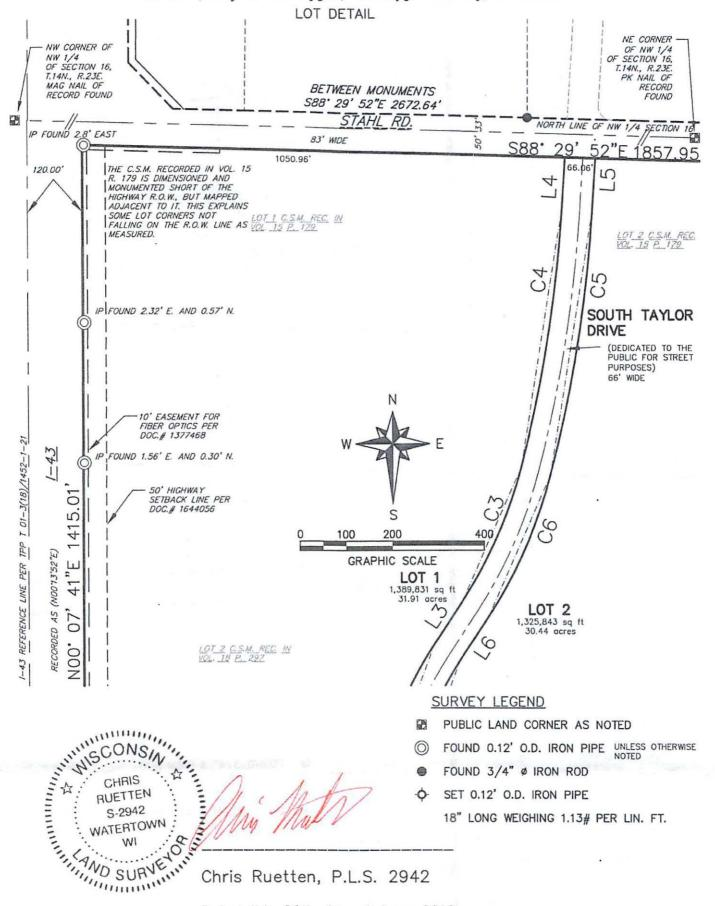
Chris Ruetten, P.L.S. 2942

Dated this 20th day of June, 2018



THIS INSTRUMENT WAS DRAFTED BY Chris Ruetten, P.L.S. CHECKED BY: TGW (02/23/18)

Being Lots 1, 2, and part of Lot 3 of C.S.M. recorded in Volume 15 Page 179, and Lot 1, and part of Lot 2 of C.S.M. recorded in Volume 18 Page 297, all located in parts of the NE 1/4, NW 1/4, SW 1/4, and SE 1/4 of the NW 1/4 of Section 16, Township 14 North, Range 23 East, City of Sheboygan, Sheboygan County, Wisconsin.

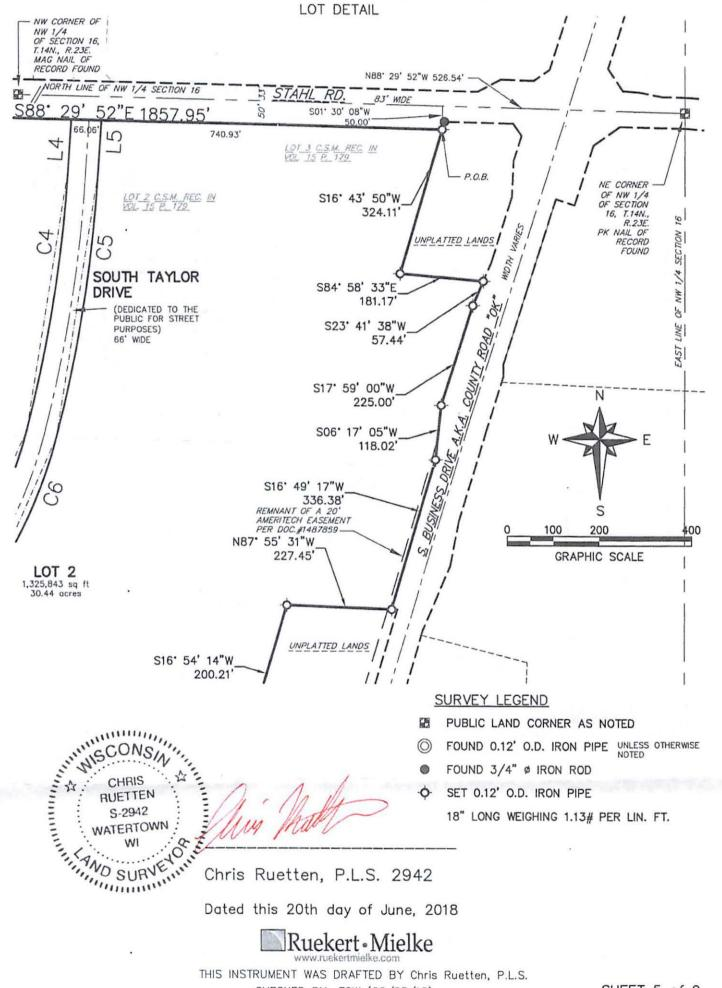


Dated this 20th day of June, 2018



THIS INSTRUMENT WAS DRAFTED BY Chris Ruetten, P.L.S. CHECKED BY: TGW (02/23/18)

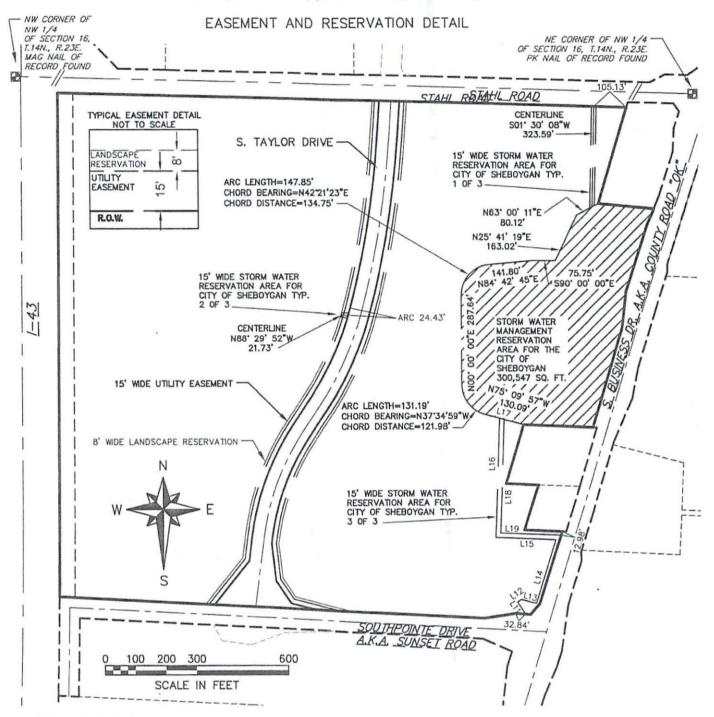
Being Lots 1, 2, and part of Lot 3 of C.S.M. recorded in Volume 15 Page 179, and Lot 1, and part of Lot 2 of C.S.M. recorded in Volume 18 Page 297, all located in parts of the NE 1/4, NW 1/4, SW 1/4, and SE 1/4 of the NW 1/4 of Section 16, Township 14 North, Range 23 East, City of Sheboygan, Sheboygan County, Wisconsin.



Dated this 20th day of June, 2018

Ruekert • Mielke

Being Lots 1, 2, and part of Lot 3 of C.S.M. recorded in Volume 15 Page 179, and Lot 1, and part of Lot 2 of C.S.M. recorded in Volume 18 Page 297, all located in parts of the NE 1/4, NW 1/4, SW 1/4, and SE 1/4 of the NW 1/4 of Section 16, Township 14 North, Range 23 East, City of Sheboygan, Sheboygan County, Wisconsin.




EASEMENT AND RESERVATION NOTES:

1. THE CITY OF SHEBOYGAN DEDICATES A 15 FOOT WIDE STRIP OF LAND, ADJACENT TO THE RIGHT-OF-WAY FOR SOUTH TAYLOR DRIVE, AS DEPICTED ON THIS SHEET, TO THE UTILITY COMPANIES THAT DISTRIBUTE NATURAL GAS, ELECTRICITY, TELEPHONE, CABLE TV, FIBER OPTICS, AND OTHER FORMS OF COMMUNICATION FOR THE CONSTRUCTION AND MAINTENANCE OF THEIR FACILITIES.

2. THE CITY OF SHEBOYGAN RESERVES A 8 FOOT WIDE STRIP OF LAND, ADJACENT TO ABOVE MENTIONED 15 FOOT WIDE UTILITY EASEMENT AS DEPICTED ON THIS SHEET, FOR LANDSCAPING PURPOSES, AND WILL BE CONVEYED BY EASEMENT UPON THE SALE OF SAID LAND.

3. THE CITY OF SHEBOYGAN RESERVES THE STORM WATER MANAGEMENT AREAS AS DEPICTED ON THIS SHEET, AND WILL BE CONVEYED BY EASEMENT UPON THE SALE OF SAID LANDS.



THIS INSTRUMENT WAS DRAFTED BY Chris Ruetten, P.L.S. CHECKED BY: TGW (02/23/18)

Being Lots 1, 2, and part of Lot 3 of C.S.M. recorded in Volume 15 Page 179, and Lot 1, and part of Lot 2 of C.S.M. recorded in Volume 18 Page 297, all located in parts of the NE 1/4, NW 1/4, SW 1/4, and SE 1/4 of the NW 1/4 of Section 16, Township 14 North, Range 23 East, City of Sheboygan, Sheboygan County, Wisconsin.

				CUR	VE TABLE			
CURVE#	RADIUS	DELTA	CHORD	CHORD BRG.	ARC	TANGENT	TANGENT BRG. IN	TANGENT BRG. OUT
C1	23,038.31'	00°31'58"	214.21'	N00° 23' 40"E	214.21'	107.11'	N00° 39' 39"E	N00° 07' 41"E
C1 rec. as	22,981.28'	00°24'54"	166.51'	N00° 26' 19"E	166.51'			
C2	838.96'	26°12'13"	380.35'	N20° 27' 54"E	383.69	195.26'	N07° 21' 48"E	N33° 33' 59"E
С3	961.00'	18°45'05"	313.11'	N24° 11' 26"E	314.51	158.67'	N33° 33' 59"E	N14° 48' 54"E
C4	2,988.00'	10°51'47"	565.67'	N09° 23' 00"E	566.52	284.11'	N14° 48' 54"E	N03° 57' 07"E
C5	3,054.00	10°51'47"	578.17'	S09° 23' 00"W	579.03'	290.39'	S03° 57' 07"W	S14° 48' 54"W
C6	1,027.00'	18°45'05"	334.61'	S24° 11' 26"W	336.11'	169.57'	S14° 48' 54"W	S33° 33' 59"W
C7	772.96	26°12'13"	350.43	S20° 27' 54"W	353.51	179.90'	S33° 33' 59"W	S07° 21' 48"W

	Line T	able
Line #	Length	Direction
L1	180.78'	N39° 09' 35"E
L2	81.95'	N07° 21' 48"E
L3	113.70'	N33° 33' 59"E
L4	111.30'	N03° 57' 07"E
L5	114.12'	S03° 57' 07"W
L6	113.70'	S33° 33' 59"W
L7	16.14'	S07° 21' 48"W
L8	122.63'	S06° 34' 12"E
L9	86.80'	S34° 24' 28"E
L10	84.02	S75° 58' 12"E

	Line T	able
Line#	Length	Direction
L11	46.94'	N33° 48' 51"W
L12	15.00'	N56° 11' 09"E
L13	52.09'	S76° 09' 17"E
L14	233.66'	N17° 17' 00"E
L15	195.60'	N88° 05' 42"W
L16	386.94	N02° 04' 28"E
L17	15.38'	S75° 09' 57"E
L18	368.50'	S02° 04' 28"W
L19	196.79	S88° 05' 42"E

CHA RUETTE S.2942 WATERTOWN WI O SURVEY

Chris Ruetten, P.L.S. 2942

Dated this 20th day of June, 2018



CERTIFIED	SURVEY MAP -	
-----------	--------------	--

Being Lots 1, 2, and part of Lot 3 of C.S.M. recorded in Volume 15 Page 179, and Lot 1, and part of Lot 2 of C.S.M. recorded in Volume 18 Page 297, all located in parts of the NE 1/4, NW 1/4, SW 1/4, and SE 1/4 of the NW 1/4 of Section 16, Township 14 North, Range 23 East, City of Sheboygan, Sheboygan County, Wisconsin.

SURVEYOR'S CERTIFICATE

STATE OF WISCONSIN SS

l, Chris Ruetten, Ruekert & Mielke, Inc., Professional Land Surveyor, do hereby certify that at the direction of the City of Sheboygan, that I have surveyed, divided and mapped lands being Lots 1, 2, and part of Lot 3 of C.S.M. recorded in Volume 15 Page 179, and Lot 1, and part of Lot 2 of C.S.M. recorded in Volume 18 Page 297, all located in parts of the NE 1/4, NW 1/4, SW 1/4, and SE 1/4 of the NW 1/4 of Section 16, Township 14 North, Range 23 East, City of Sheboygan, Sheboygan County, Wisconsin, bounded and described as follows:

Commencing at Northeast corner of the aforesaid Northwest 1/4 of Section 16; thence N88°29'52"W along the North line of said Northwest 1/4 of Section 16, of distance of 526.54 feet; thence S01°30'08"W a distance of 50.00 feet to the South line of Stahl Road and the POINT OF BEGINNING; thence S16'43'50"W, along the Easterly line of Lot 3 of C.S.M recorded in Vol. 15 P. 179, a distance of 324.11 feet; thence S84.58'33"E along the Southerly line of said lands, a distance of 181.17 feet to the West line of County Road OK, and along said West line for the next 4 courses; thence S23'41'38"W a distance of 57.44 feet; thence S17*59'00"W, a distance of 225.00 feet; thence S06*17'05"W, a distance of 118.02 feet; thence S16'49'17"W, a distance of 336.38 feet; thence N87'55'31"W, along a Southerly line of Lot 2 C.S.M. recorded in Vol. 18 P. 297, a distance of 227.45 feet; thence S16*54'14"W, along an Easterly line of said Lot 2, a distance of 200.21 feet; thence S88'02'47"E, along a Northerly line of said Lot 2, a distance of 106.00 feet; thence S17'45'17"W, along an Easterly line of said Lot 2, a distance of 153.74 feet; thence S88'05'42"E, along the Northerly line of Lot 1 C.S.M. recorded in Vol. 18 P. 297, a distance of 123.31 feet to the West line of County Road OK, and along said West line for the next 3 courses; thence S17*36'12"W, a distance of 228.50 feet; thence S17*52'15"W, a distance of 16.84 feet; thence S41*01'34"W, a distance of 46.00 feet to the North line of SouthPointe Drive, and along said North line for the next 3 courses; thence N86°31'36"W, a distance of 50.00 feet; thence S81°13'51"W, a distance of 102.33 feet; thence N87°06'13"W, a distance of 1,389.38 feet to the East line of Interstate 43; thence along said East line and an arc of curve to the left, with a chord bearing N00°23′40″E for a distance of 214.21 feet, having a radius of 23,038.31 feet, having a delta of 00°31′58″, and an arc length of 214.21 feet; thence N00°07′41″E, along said East line, a distance of 1,415.01 feet to the South line of Stahl Road; thence S88°29′52″E, along the South line of Stahl Road, a distance of 1,857.95 feet to the POINT OF BEGINNING. Containing 65.29 acres (2,844,009 Sq. Ft.) more or less of land. Subject to covenants, conditions, restrictions and easements of record.

That I have made this survey, land division and map by the direction of The City of Sheboygan, Owner(s) of said land.

That such map is a correct representation of all the exterior boundaries of the land surveyed and the division thereof made.

That I have fully complied with the provisions of Chapter 236 of the Wisconsin Statutes and the City of Sheboygan ordinances in surveying, dividing and mapping of same.

CHRIS
RUETTEN
S.2942
WATERTOWN
WI

CHRIS
RUETTEN
WI

CHRIS
RUETTEN
S.2942
WATERTOWN
WI

THIS INSTRUMENT WAS DRAFTED BY Chris Ruetten, P.L.S. CHECKED BY: TGW (02/23/18)

SHEET 8 of 9

CERTIFIED SURVEY MAP
Being Lots 1, 2, and part of Lot 3 of C.S.M. recorded in Volume 15 Page 179, and Lot 1, and part of Lot 2 of C.S.M. recorded in Volume 18 Page 297, all located in parts of the NE 1/4, NW 1/4, SW 1/4, and SE 1/4 of the NW 1/4 of Section 16, Township 14 North, Range 23 East, City of Sheboygan, Sheboygan County, Wisconsin.
MUNICIPAL OWNER'S CERTIFICATE
he CITY OF SHEBOYGAN, a Wisconsin municipal corporation created and existing under and by virtue of the laws of the State of Wisconsin, as owner, does creby certify that said municipal corporation caused the land described on this Certified Survey Map to be surveyed, divided, mapped, and dedicated as epresented hereon. The City of Sheboygan, does further certify that this Certified Survey Map is required by S.236.34 of the State Statutes to be ubmitted to the City of Sheboygan, and the Sheboygan Plan Commission for approval or objection:
N WITNESS WHEREOF the said CITY OF SHEBOYGAN, has caused these presents to be signed by Michael J. Vandersteen, its Mayor, and Meredith DeBruin, its lerk, at Sheboygan Wisconsin, and its company seal to be hereunto affixed on this day of, 2018.
City of Sheboygan
By: Michael J Vandensteen, Mayor, City of Sheboygan
By: Meredith DeBruin, Clerk, City of Sheboygan
The execution of this Certified Survey Map by the city of Sheboygan is authorized by Resolution Enactment Number, adopted by the Common Council of the City of Sheboygan on the day of, 2018.
STATE OF MSCONSIN) SHEBOYGAN COUNTY) SS Personally came before me this day of 2018, the above named Michael Vandensteen and Meredith DeBruin to me known to be the persons who executed the foregoing instrument and acknowledged the same.
Notary Public
My Commission Expires/is Permanent:
CITY OF SHEBOYGAN PLAN COMMISSION CERTIFICATE This Certified Survey Map is hereby approved for recording by the Sheboygan Plan Commission. Dated this day of, 2018.
Signed: Michael J. Vandensteen, Chairman, City of Sheboygan Plan Commission
Signed:
Steve Sokolowski, Secretary, City of Sheboygan Plan Commission <u>CITY OF SHEBOYGAN COMMON COUNCIL CERTIFICATE</u>
Resolved that this Certified Survey Map located in the City of Sheboygan was hereby approved by the Common Council of the City of Sheboygan by R.O. Number, adopted on the day of, 2018; that said R.O. provided for the acceptance of those lands dedicated and rights conveyed by said Certified Survey Map to the City of Sheboygan for public use.
Dated this day of, 2018
Signed: Michael J Vandensteen, Mayor, City of Sheboygan, Sheboygan County, Wisconsin
Michael J Vandensteen, Mayor, City of Sheboygan, Sheboygan County, Wisconsin
Signed:
EASEMENT RELEASE The City of Sheboygan, as owner, and by having the right of enforcement, do hereby release the Utility Easement shown on this instrument, and as shown on Lot 1 of C.S.M. recorded in Volume 18, Page 297, as allowed pursuant to State Statute 236.293.
Signed:City of Sheboygan
STATE OF WISCONSIN) SHEBOYGAN COUNTY) SS Personally came before me this day of, 2018, the above named to me known to be the person who executed the foregoing instrument and acknowledged the same.
Notary Public
My Commission Expires/is Permanent:
""GCONO"
TILL MISSING ON THE
்ப்: CHRIS ்ப்
RUETTEN : E////
= : S-2942 : = ///// // // / S-2942 : = ///// / // // // // // // // // // //
W in
CHRIS A RUETTEN S-2942 WATERTOWN WI Chris Ruetten, P.L.S. 2942 Dated this 20th day of June 2018
SURVE NO SURVE
Dated this 20th day of June 2018

Ruekert · Mielke

Dated this 20th day of June, 2018

THIS INSTRUMENT WAS DRAFTED BY Chris Ruetten, P.L.S. CHECKED BY: TGW (02/23/18)




R. O. No. - 18 - 19. By CITY PLAN COMMISSION. July 16, 2018.

Your Commission to whom was referred R. O. No. 65-18-19 by City Clerk submitting a Certified Survey Map (Northern section of the new SouthPointe Enterprise Campus) including dedication of public street right-of-way for Horizon Drive and South Taylor Drive between Horizon Drive and Stahl Road as shown on the attached map; wishes to report this matter was discussed at the regular meeting of the City Plan Commission, July 10, 2018, and after due consideration, recommends approval of the R. O.

N	h
1	Media
	/

CITY PLAN COMMISSION



R. O. No. <u>45 - 18 - 19</u>. By CITY CLERK. July 2, 2018.

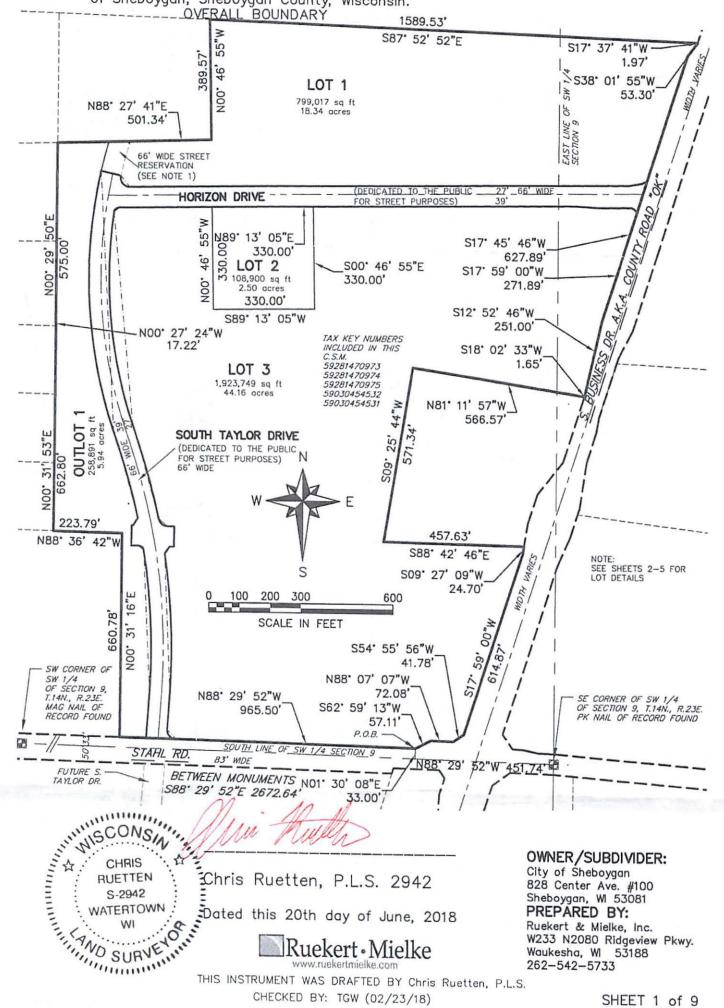
Submitting a Certified Survey Map (Northern section of the new SouthPointe Enterprise Campus) including dedication of public street right-of-way for Horizon Drive and South Taylor Drive between Horizon Drive and Stahl Road as shown on the attached map.

City Plan

CITY CLERK

CERTIFIED SURVEY MAP -

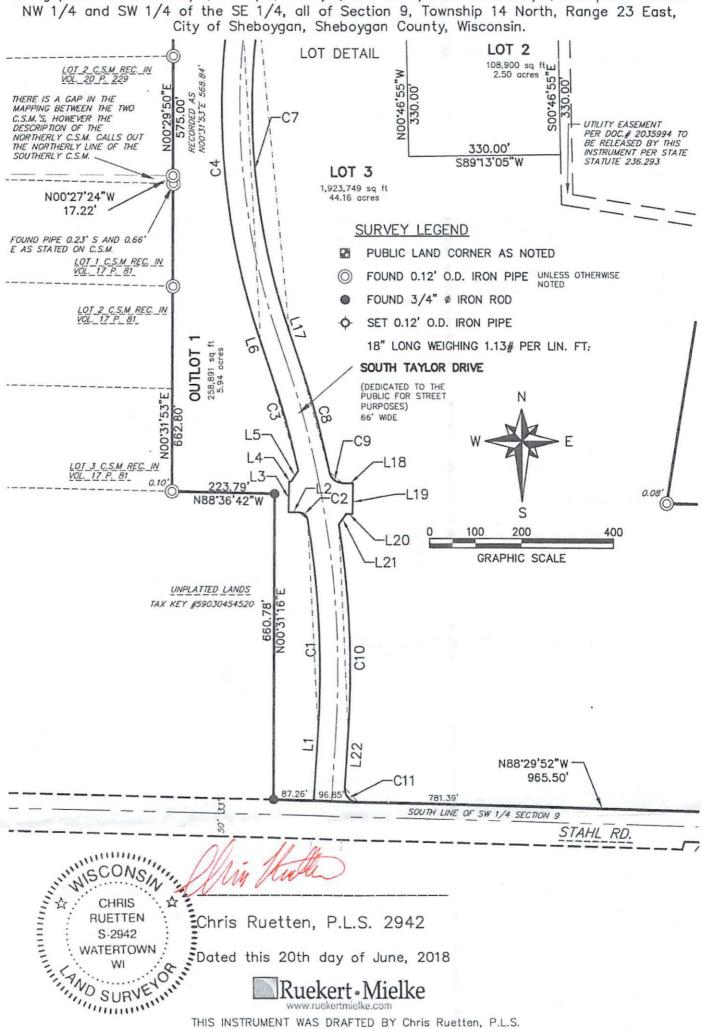
Being parts of the NE 1/4, NW 1/4, SW 1/4, and SE 1/4 of the SW 1/4, and parts of the NW 1/4 and SW 1/4 of the SE 1/4, all of Section 9, Township 14 North, Range 23 East, City of Sheboygan, Sheboygan County, Wisconsin.



SHEET 1 of 9



Being parts of the NE 1/4, NW 1/4, SW 1/4, and SE 1/4 of the SW 1/4, and parts of the NW 1/4 and SW 1/4 of the SE 1/4, all of Section 9, Township 14 North, Range 23 East, City of Sheboygan, Sheboygan County, Wisconsin.



THIS INSTRUMENT WAS DRAFTED BY Chris Ruetten, P.L.S. CHECKED BY: TGW (02/23/18)

Being parts of the NE 1/4, NW 1/4, SW 1/4, and SE 1/4 of the SW 1/4, and parts of the NW 1/4 and SW 1/4 of the SE 1/4, all of Section 9, Township 14 North, Range 23 East, City of Sheboygan, Sheboygan County, Wisconsin. LOT DETAIL LOT 1 57 UNPLATTED LANDS 799,017 sq ft 18.34 acres TAX KEY #59030454492 LOT_1_C.S.M_REC._IN VOL._8 P._246 389 .00 N88'27'41"E 501.34 THIS IS THE NORTH LINE AS DESCRIBED IN LOT 1 C.S.M. REC. IN VOL. 20 P. 229 CREATING A GAP BETWEEN THE C.S.M. TO THE NORTH. THE MAPPING HOMEVER SHOWS NO GAP, AND THE OCCUPATION FOLLOWS THE NORTHERLY LINE AS MAPPED HERE. LOT 1 C.S.M. REC. 334.37 166.31 C 66' WIDE STREET RESERVATION HORIZON DRIVE L8 (SEE NOTE 1) (DEDICATED TO THE PUBLIC FOR STREET PURPOSES) 330.00 L15 LOT 1 C.S.M REC. IN VOL. 20 P. 229 N8913'05"E L16 OVERALL SOUTH LINE OF HORIZON DR N89'13'05"E 1,487.48' LOT 2 108,900 sq ft 2.50 acres LOT 2 C.S.M REC. IN VOL. 20 P. 229 N00'46'55"W 568. RECORDED AS NOO'31'53"E 562 THERE IS A GAP IN THE MAPPING BETWEEN THE TWO C.S.M.'S, HOWEVER THE DESCRIPTION OF THE NORTHERLY C.S.M. CALLS OUT THE NORTHERLY C.S.M. SOUTHERLY C.S.M. S00.46 575.00 UTILITY EASEMENT PER DOC.# 2035994 TO BE RELEASED BY THIS INSTRUMENT PER STATE STATUTE 236.293 330.00' S8913'05"W C4 LOT 3 1,923,749 sq ft 44.16 acres N00'27'24"W 17.22 SURVEY LEGEND FOUND PIPE 0.23' S AND 0.66 E AS STATED ON C.S.M. PUBLIC LAND CORNER AS NOTED LOT 1 C.S.M REC. IN VOL. 17 P. 81 FOUND 0.12' O.D. IRON PIPE UNLESS OTHERWISE NOTED FOUND 3/4" Ø IRON ROD LOT 2 C.S.M REC. IN VOL. 17 P. 81 SET 0.12' O.D. IRON PIPE 18" LONG WEIGHING 1.13# PER LIN. FT. 31 sq ft ocres 258,891 sq ft 5.94 ocres SOUTH TAYLOR DRIVE (DEDICATED TO THE PUBLIC FOR STREET PURPOSES) 66' WIDE N 100'31'53"E 69 L5 C9 14 -L18 LOT 3 C.S.M REC. IN VOL. 17 P. 81 L3 0.10 223.79 2_{C2} -L19 0.08 N88'36'42"W S 100 200 400 CHRIS RUETTEN S-2942 WATERTOWN WI L20 GRAPHIC SCALE L21 Chris Ruetten, P.L.S. 2942 Dated this 20th day of June, 2018 |Ruekert • Mielke

THIS INSTRUMENT WAS DRAFTED BY Chris Ruetten, P.L.S. CHECKED BY: TGW (02/23/18)

CERTIFIED SURVEY MAP -

Being parts of the NE 1/4, NW 1/4, SW 1/4, and SE 1/4 of the SW 1/4, and parts of the NW 1/4 and SW 1/4 of the SE 1/4, all of Section 9, Township 14 North, Range 23 East, City of Sheboygan, Sheboygan County, Wisconsin. LOT DETAIL COMPUTED LOCATION OF CENTER OF SECTION 9, T.14N., R.23E. USING COUNTY TIES NORTH LINE OF SW 1/4 SECTION 9 NORTH LINE OF SE 1/4 SECTION 9 SECTION 9 100 200 400 S17'37'41"W GRAPHIC SCALE UNPLATTED LANDS 1.97 EAST 1/4 SE 1589.53 S87'52'52"E N S38'01'55"W 53.30 LOT 1 799,017 sq ft 18.34 acres SURVEY LEGEND PUBLIC LAND CORNER AS NOTED 424.50 S 627.89 FOUND 0.12' O.D. IRON PIPE UNLESS OTHERWISE L10-FOUND 3/4" Ø IRON ROD S17.45.45"W E SET 0.12' O.D. IRON PIPE L9-18" LONG WEIGHING 1.13# PER LIN. FT. HORIZON DRIVE L8 (DEDICATED TO THE PUBLIC FOR STREET PURPOSES) L14 L13 OVERALL SOUTH LINE OF HORIZON DR L15 L12-N89"13"05"E 1,487.48" L11 LOT 2 S17'45'46"W 108,900 sq ft 2.50 acres 627.89 S17'59'00"W 271.89 UTILITY EASEMENT PER DOC.# 2035994 TO BE RELEASED BY THIS INSTRUMENT PER STATE STATUTE 236.293 S12'52'46"W 251.00 S18'02'33"W 1.65 N81'11'57"W 0.08 566.57 UNPLATTED LANDS TAX KEY #59030454541 CHRIS RUETTEN S.2942 WATERTOWN WI OF THE STATE OF THE STA Chris Ruetten, P.L.S. 2942 Dated this 20th day of June, 2018 ■Ruekert • Mielke

THIS INSTRUMENT WAS DRAFTED BY Chris Ruetten, P.L.S.

CHECKED BY: TGW (02/23/18)

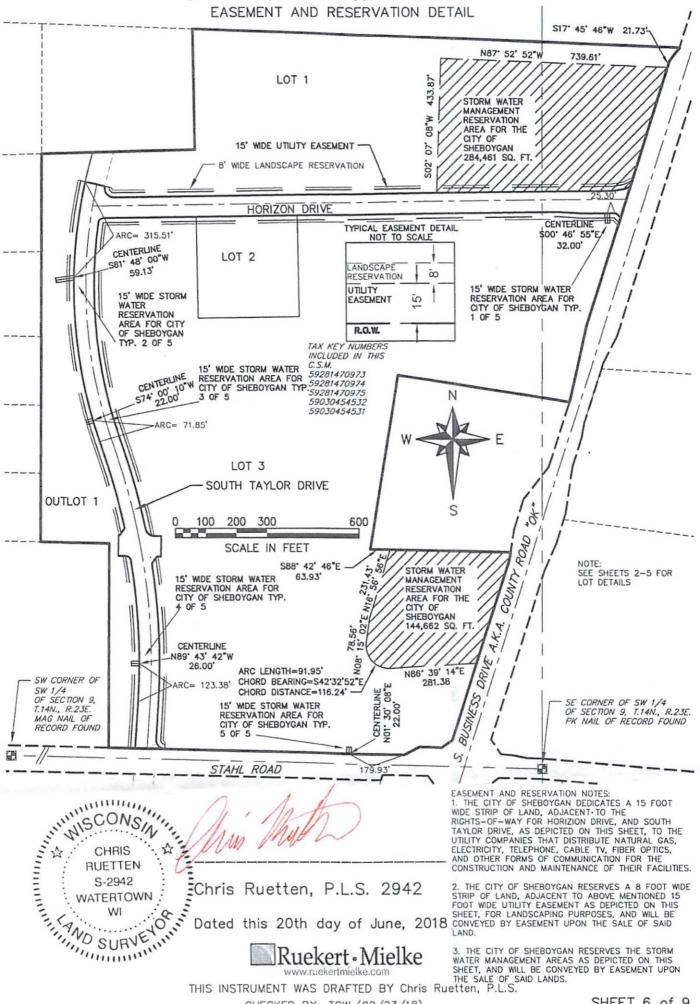
CERTIFIED SURVEY MAP -

CERTIFIED SURVEY MAP -Being parts of the NE 1/4, NW 1/4, SW 1/4, and SE 1/4 of the SW 1/4, and parts of the NW 1/4 and SW 1/4 of the SE 1/4, all of Section 9, Township 14 North, Range 23 East, City of Sheboygan, Sheboygan County, Wisconsin. LOT DETAIL UTILITY EASEMENT PER DOC.# 2035994 TO BE RELEASED BY THIS INSTRUMENT PER STATE STATUTE 236.293 S12'52'46"W LOT 3 251.00 1,923,749 sq ft 44.16 acres S18'02'33"W SURVEY LEGEND 1.65 PUBLIC LAND CORNER AS NOTED N81-11'57"W 0.08 FOUND 0.12' O.D. IRON PIPE UNLESS OTHERWISE NOTED 566.57 UNPLATTED LANDS TAX KEY #59030454541 FOUND 3/4" Ø IRON ROD SET 0.12' O.D. IRON PIPE 18" LONG WEIGHING 1.13# PER LIN. FT. SOUTH TAYLOR DRIVE (DEDICATED TO THE PUBLIC FOR STREET PURPOSES) 66, MIDE L18 -L19 0.08 457.63 S88'42'46"E 100 400 Tables (9. L20 S09'27'09"W 1040 °C GRAPHIC SCALE 24.70 HOW! 3 5 SW 1/4 S54'55'56"W 41.78 8 N88'07'07"W 72.08 EAST S62'59'13"W 57.11 N88'29'52"W SOUTH LINE OF SW 1/4 SECTION 9 STAHL RD. N88° 29' 52"W 451.74" BETWEEN MONUMENTS N01° 30' 08"E S88° 29' 52"E 2672.64" SE CORNER OF SW 1/4 OF SECTION 9, T.14N. R.23E. PK NAIL OF RECORD FOUND 33.00 CHRIS RUETTEN S.2942 WATERTOWN WI OR Dated this 20th day of June, 2018 Ruekert Mielke Www.ruekertmielke.com

THIS INSTRUMENT WAS DRAFTED BY Chris Ruetten, P.L.S. CHECKED BY: TGW (02/23/18)

CERTIFIED SURVEY MAP -

Being parts of the NE 1/4, NW 1/4, SW 1/4, and SE 1/4 of the SW 1/4, and parts of the NW 1/4 and SW 1/4 of the SE 1/4, all of Section 9, Township 14 North, Range 23 East, City of Sheboygan, Sheboygan County, Wisconsin.



CHECKED BY: TGW (02/23/18)

SHEET 6 of 9

CERTIFIED SURVEY MAP -

Being parts of the NE 1/4, NW 1/4, SW 1/4, and SE 1/4 of the SW 1/4, and parts of the NW 1/4 and SW 1/4 of the SE 1/4, all of Section 9, Township 14 North, Range 23 East, City of Sheboygan, Sheboygan County, Wisconsin.

				CUR	VE TABLE			
CURVE#	RADIUS	DELTA	CHORD	CHORD BRG.	ARC	TANGENT	TANGENT BRG. IN	TANGENT BRG. OUT
C1	2016.00'	13°02'16"	457.76'	N02° 34' 01"W	458.74'	230.37'	N03° 57' 07"E	N09° 05' 09"W
C2	17.50'	79°36'13"	22.40	N48° 53' 16"W	24.31'	14.58'	N09° 05' 09"W	N88° 41' 22"W
СЗ	2016.00'	06°32'33"	230.07'	N15° 23' 01"W	230.20'	115.23'	N12° 06' 45"W	N18° 39' 18"W
C4	1549.00'	31°34'27"	842.85'	N02° 52' 04"W	853.61'	437.94'	N18° 39' 18"W	N12° 55' 09"E
C5	29.50'	103°42'04"	46.40'	S38° 55' 53"E	53.39'	37.56'	S12° 55' 09"W	N89° 13' 05"E
C6	17.50	80°55'13"	22.71'	S48° 45' 29"W	24.72'	14.93'	S89° 13' 05"W	S08° 17' 52"W
C7	1483.00	26°57'10"	691.21'	S05° 10' 43"E	697.63	355.39'	S08° 17' 52"W	S18° 39' 18"E
C8	2082.00'	07°00'10"	254.30'	S15° 09' 13"E	254.46'	127.39'	S18° 39' 18"E	S11° 39' 08"E
C9	29.50'	77°02'14"	36.74'	S50° 10' 15"E	39.66'	23.48'	S11° 39' 08"E	S88° 41' 22"E
C10	2082.00'	12°27'57"	452.09'	S02° 16' 52"E	452.98'	227.39'	S08° 30' 51"E	S03° 57' 07"W
C11	29.50'	92°26'59"	42.60'	S42° 16' 23"E	47.60'	30.79'	S03° 57' 07"W	S88° 29' 52"E
C12	1549.00'	03°37'03"	97.79	S14° 43' 41"W	97.80'	48.92'	S16° 32' 12"W	S12° 55' 09"W

Line Table			Line Table		
Line #	Length	Direction	Line #	Length	Direction
L1	151.40'	N03° 57' 07"E	L12	7.41'	N67° 05' 44"W
L2	24.13'	N88° 41' 22"W	L13	107.48	S89° 13' 05"W
L3	66.00'	N01° 18' 38"E	L14	75.20'	N86° 35' 16"W
L4	4.17'	S88° 41' 22"E	L15	854.67'	S89° 13' 05"W
L5	28.28	N33° 49' 30"E	L16	302.81'	S89° 13' 05"W
L6	59.86'	N18° 39' 18"W	L17	59.86'	S18° 39' 18"E
L7	66.00'	S77° 04' 51"E	L18	22.78'	S88° 41' 22"E
L8	1629.55'	N89° 13' 05"E	L19	66.00	S01° 18' 38"W
L9	40.97'	N80° 18' 47"E	L20	13.35	N88° 41' 22"W
L10	18.07'	N64° 00' 04"E	L21	27.73	S35° 41' 02"W
L11	16.05'	N43° 24' 34"W	L22	117.78	S03° 57' 07"W

- NOTES:

 1. THE CITY OF SHEBOYGAN RESERVES THE 66' WIDE AREA DEPICTED ON THIS MAP FOR FUTURE STREET PURPOSES.

 2. BEARINGS ON THIS C.S.M REFLECT THE SHEBOYGAN COUNTY GRID. THE SOUTH LINE OF THE SW 1/4 OF SEC. 9, T.14N., R.23. IS ASSUMED TO BEAR N88'29'52"W.

 3. INTERIOR LOT CORNERS ARE SET 0.12' O.D. IRON PIPE, 18" LONG, WEIGHING 1.13# PER LIN. FT.

 4. TOTAL DEDICATED RIGHT—OF—WAY AREA = 242,726 SF +/—

 5. TOTAL CSM AREA = 3,333,268 SF +/—

CHRIS RUETTEN
S-2942
WATERTOWN
WI
O
SURVE

Chris Ruetten, P.L.S. 2942

Dated this 20th day of June, 2018



Being parts of the NE 1/4, NW 1/4, SW 1/4, and SE 1/4 of the SW 1/4, and parts of the NW 1/4 and SW 1/4 of the SE 1/4, all of Section 9, Township 14 North, Range 23 East, City of Sheboygan, Sheboygan County, Wisconsin.

SURVEYOR'S CERTIFICATE

STATE OF WISCONSIN }
COUNTY OF WAUKESHA }

l, Chris Ruetten, Ruekert & Mielke, Inc., Professional Land Surveyor, do hereby certify that at the direction of the City of Sheboygan, that I have surveyed, divided and mapped lands being in parts NE 1/4, NW 1/4, SW 1/4, and SE 1/4 of the SW 1/4 and the NW 1/4, and SW 1/4 of the SE 1/4, all of Section 9, Township 14 North, Range 23 East, City of Sheboygan, Sheboygan County, Wisconsin, bounded and described as follows:

Commencing at Southeast corner of the aforesaid Southwest 1/4 of Section 9; thence N88°29'52"W along the South line of said Southwest 1/4 of Section 9, a distance of 451.74 feet; thence N01°30'08"E a distance of 33.00 feet to the North line of Stahl Road and the POINT OF BEGINNING; thence N88'29'52"W, along the North line of Stahl Road, a distance of 965.50 feet; thence NO0*31'16"E, along lands described by Tax Key No. 59030454520, a distance of 660.78 feet; thence N88'36'42"W along the North line of said lands, a distance of 223.79 feet; thence NO0°31'53"E along the East line of a CSM recorded in Vol. 17 P. 81, a distance of 662.80 feet; thence N00°27′24″W to an iron pipe on the East line of a CSM recorded in Vol. 20 Page 229, which is a re-division of Lot 2 of a CSM recorded in Vol. 8 Page 246, a distance of 17.22 feet; thence N00°29'50"E along said East line, a distance of 575.00 feet; thence N88°27'41"E, along the South line of lands described by Tax Key No. 59030454492, a distance of 501.34 feet; thence N00°46'55"W, along the East line of said lands, a distance of 389.57 feet; thence S87°52'52"E, along the South line of lands described by Tax Key 59030454460, a distance of 1589.53 feet, to the West line of County Road OK, and along said West line for the next 6 courses; thence S17'37'41"W a distance of 1.97 feet; thence S38'01'55"W, a distance of 53.30 feet; thence S17'45'46"W a distance of 627.89 feet; thence S17'59'00"W, a distance of 271.89 feet; thence S12'52'46"W, a distance of 251.00 feet; thence S18'02'33"W, a distance of 1.65 feet; thence N81'11'57"W, along the North line of lands described by Tax Key No. 59030454541, a distance of 566.57 feet; thence S09'25'44"W, along the West line of said lands, a distance of 571.34 feet; thence S88°42'46"E, along the South line of said lands, a distance of 457.63 feet to the West line of County Road OK, and along said west line for the next 2 courses; thence S09°27'09"W, a distance of 24.70 feet; thence S17'59'00"W, a distance of 614.87 feet; thence S54'55'56"W, along the North line of Stahl Road, a distance of 41.78 feet; thence N88'07'07"W, along said North line, a distance of 72.08 feet; thence S62*59'13"W, along said North line, a distance of 57.11 feet to the POINT OF BEGINNING. Containing 76.52 acres (3,333,268 Sq. Ft.) more or less of land. Subject to covenants, conditions, restrictions and easements of record.

That I have made this survey, land division and map by the direction of The City of Sheboygan, and Sheboygan Water Utility, Owner(s) of said land.

That such map is a correct representation of all the exterior boundaries of the land surveyed and the division thereof made.

That I have fully complied with the provisions of Chapter 236 of the Wisconsin Statutes and the City of Sheboygan ordinances in surveying, dividing and mapping of same.

CHRIS A RUETTEN S-2942 WATERTOWN WI SURVEYOR TO SURVEY OR TO SURVE Chris Ruetten, P.L.S. 2942 Dated this 20th day of June, 2018

w

■Ruekert • Mielke

THIS INSTRUMENT WAS DRAFTED BY Chris Ruetten, P.L.S. CHECKED BY: TGW (02/23/18)

SHEET 8 of 9

Being parts of the NE 1/4, NW 1/4, SW 1/4, and SE 1/4 of the SW 1/4, and parts of the NW 1/4 and SW 1/4 of the SE 1/4, all of Section 9, Township 14 North, Range 23 East, City of Sheboygan, Sheboygan County, Wisconsin.
MUNICIPAL OWNER'S CERTIFICATE the CITY OF SHEBOYGAN, a Wisconsin municipal corporation created and existing under and by virtue of the laws of the State of Wisconsin, as owner, does ereby certify that said municipal corporation caused the land described on this Certified Survey Map to be surveyed, divided, mapped, and dedicated as epresented hereon. The City of Sheboygan, does further certify that this Certified Survey Map is required by S.236.34 of the State Statutes to be ubmitted to the City of Sheboygan, and the Sheboygan Plan Commission for approval or objection:
N WITNESS WHEREOF the said CITY OF SHEBOYGAN, has caused these presents to be signed by Michael J. Vandersteen, its Mayor, and Meredith DeBruin, its lerk, at Sheboygan Wisconsin, and its company seal to be hereunto affixed on this day of, 2018.
City of Sheboygan
By: Michael J Vandensteen, Mayor, City of Sheboygan
By: Meredith DeBruin, Clerk, City of Sheboygan
The execution of this Certified Survey Map by the city of Sheboygan is authorized by Resolution Enactment Number, adopted by the Common Council of the City of Sheboygan on the day of, 2018.
STATE OF MISCONSIN) SHEBOYGAN COUNTY ') SS Personally came before me this day of, 2018, the above named Michael Vandensteen and Meredith DeBruin to me known to be the bersons who executed the foregoing instrument and acknowledged the same.
Notary Public
My Commission Expires/is Permanent:
CITY OF SHEBOYGAN PLAN COMMISSION CERTIFICATE
This Certified Survey Map is hereby approved for recording by the Sheboygan Plan Commission. Dated this day of 2018.
Signed:
Steve Sokolowski, Secretary, City of Sheboygan Plan Commission
CITY OF SHEBOYGAN COMMON COUNCIL CERTIFICATE Resolved that this Certified Survey Map located in the City of Sheboygan was hereby approved by the Common Council of the City of Sheboygan by R.C. Number, adopted on the day of, 2018; that said R.O. provided for the acceptance of those lands dedicated and right conveyed by said Certified Survey Map to the City of Sheboygan for public use.
Oated this day of, 2018
Signed:
Signed: Meredith DeBruin, Clerk, City of Sheboygan, Sheboygan County, Wisconsin
EASEMENT RELEASE The Sheboygan Water Utility, as owner, and by having the right of enforcement, do hereby release the 25' wide Utility and Access Easement shown on thin nstrument, and described per document #2035994, as allowed pursuant to State Statute 236.293.
Sheboygan Water Utility
STATE OF WISCONSIN) SHEBOYGAN COUNTY) SS Personally came before me this day of, 2018, the above named to me known to be the person who execute the foregoing instrument and acknowledged the same.
Notary Public
My Commission Expires/is Permanent:
WINSCONS AND THE STATE OF THE S
会 CHRIS 会
RUETTEN : = / / // / / / / / / / / / / / / / /
S-2942 : EZ//
WATERTOWN.
CHRIS RUETTEN S.2942 WATERTOWN WI Dated this 20th day of June, 2018
Dated this 20th day of June, 2018

CERTIFIED SURVEY MAP -

THIS INSTRUMENT WAS DRAFTED BY Chris Ruetten, P.L.S. CHECKED BY: TGW (02/23/18)

Dated this 20th day of June, 2018

Ruekert · Mielke



R. O. No. - 18 - 19. By CITY PLAN COMMISSION. July 16, 2018.

Your Commission to whom was referred R. O. No. 66-18-19 by City Clerk submitting a Certified Survey Map (Southern section of the new SouthPointe Enterprise Campus) including dedication of public street right-of-way for SouthPointe Drive as shown on the attached map; wishes to report this matter was discussed at the regular meeting of the City Plan Commission, July 10, 2018, and after due consideration, recommends approval of the R. O.

Consurt

CTTY	PLAN	COMMISSION	

T

4.6

R. O. No. <u>66 - 18 - 19</u>. By CITY CLERK. July 2, 2018.

Submitting a Certified Survey Map (southern section of the new SouthPointe Enterprise Campus) including dedication of public street right-of-way for SouthPointe Drive as shown on the attached map.

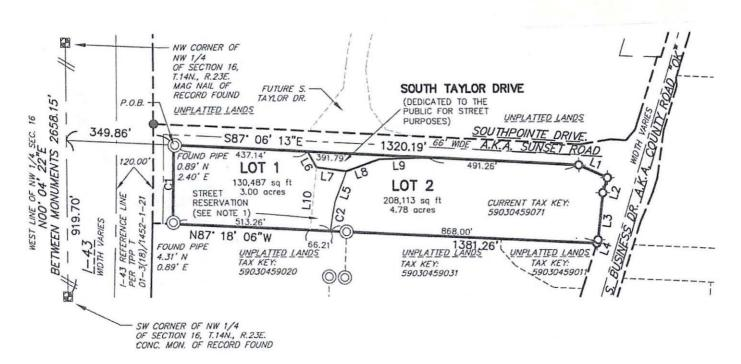
CITY CLERK

Cypproce

CERTIFIED SURVEY MAP -

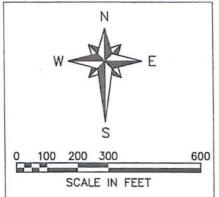
Being parts of the SW 1/4 and SE 1/4 of the NW 1/4 of Section 16, Township 14 North, Range 23 East, City of Sheboygan, Sheboygan County, Wisconsin.





	Line T	able
Line #	Length	Direction
L1	101.19	S66° 10' 51"E
L2	50.00	S17° 49' 58"W
L3	152.97	S06° 31' 22"W
L4	12.19'	S17° 49' 58"W
L5	104.66'	N21° 16' 29"E
L6	57.87	S29° 00' 55"E
L7	97.87	S82° 12' 43"E
LB	113.91'	N70° 20' 52"E
L9	159.09'	N87° 55' 25"E
L10	203.41	S06° 32' 33"W

				CUF	RVE TABL	E		
CURVE#	RADIUS	DELTA	CHORD	CHORD BRG.	ARC	TANGENT	TANGENT BRG. IN	TANGENT BRG. OUT
C1	23104.31	00°37'46"	253.78	N01° 08' 44"E	253.78'	126.89'	N01° 27' 37"E	N00° 49' 52"E
C2	1217.86'	04°30'22"	95.76'	N09° 38' 09"E	95.78'	47.92'	N07° 22' 58"E	N11° 53' 21"E



SURVEY LEGEND

- PUBLIC LAND CORNER AS NOTED
- FOUND 0.12' O.D. IRON PIPE UNLESS OTHERWISE NOTED
- FOUND 3/4" Ø IRON ROD
- SET 0.12' O.D. IRON PIPE 18" LONG WEIGHING 1.13# PER LIN. FT.

- NOTES:

 1. THE CITY OF SHEBOYGAN RESERVES THE AREA DEPICTED ON THIS MAP FOR FUTURE STREET PURPOSES.
- NOTES:

 1. THE CITY OF SHEBOYGAN RESERVES THE AREA DEPICTED ON THIS MAP FOR FUTURE STREET PURPOSES.

 2. BEARINGS ON THIS C.S.M REFLECT THE SHEBOYGAN COUNTY GRID. THE WEST LINE OF THE NW 1/4 OF SEC. 16, T.14N., R.23. IS ASSUMED TO BEAR NOO'04'22"E.

 3. INTERIOR LOT CORNERS ARE SET 0.12' O.D. IRON PIPE, 18" LONG, WEIGHING 1.13# PER LIN. FT.

 4. SEE SHEET 3 FOR EASEMENT AND RESERVATION DETAIL.

 5. TOTAL AREA OF RIGHT—OF—WAY DEDICATED = 10,790 SF +/—

 6. TOTAL AREA OF CSM = 349,390 SF +/—

 7. SOUTHPOINTE DRIVE DOES NOT ACCESS I—43.

 8. NO ACCESS WILL BE ALLOWED TO I—43.

CHRIS RUETTEN
S.2942
WATERTOWN
WI
OSURVE Chris Ruetten, P.L.S. 2942 Dated this 20th day of June, 2018



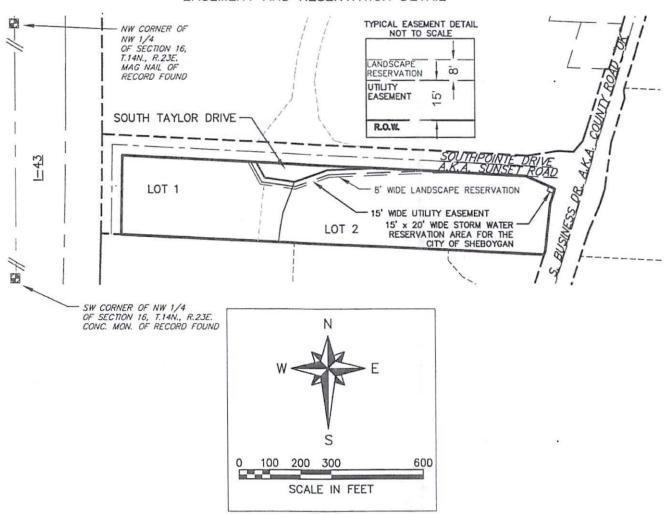
OWNER/SUBDIVIDER: City of Sheboygan 828 Center Ave. #100 Sheboygan, WI 53081 PREPARED BY: Ruekert & Mielke, Inc. W233 N2080 Ridgeview Pkwy. Waukesha, WI 262-542-5733 53188

THIS INSTRUMENT WAS DRAFTED BY Chris Ruetten, P.L.S. CHECKED BY: TGW (02/23/18)

CERTIFIED SURVEY MAP -

Being parts of the SW 1/4 and SE 1/4 of the NW 1/4 of Section 16, Township 14 North, Range 23 East, City of Sheboygan, Sheboygan County, Wisconsin.

EASEMENT AND RESERVATION DETAIL




EASEMENT AND RESERVATION NOTES:

1. THE CITY OF SHEBOYGAN DEDICATES A 15 FOOT WIDE STRIP OF LAND, ADJACENT TO THE RIGHT-OF-WAY FOR SOUTH TAYLOR DRIVE, AS DEPICTED ON THIS SHEET, TO THE UTILITY COMPANIES THAT DISTRIBUTE NATURAL GAS, ELECTRICITY, TELEPHONE, CABLE TV, FIBER OPTICS, AND OTHER FORMS OF COMMUNICATION FOR THE CONSTRUCTION AND MAINTENANCE OF THEIR FACILITIES.

2. THE CITY OF SHEBOYGAN RESERVES A 8 FOOT WIDE STRIP OF LAND, ADJACENT TO ABOVE MENTIONED 15 FOOT WIDE UTILITY EASEMENT AS DEPICTED ON THIS SHEET, FOR LANDSCAPING PURPOSES, AND WILL BE CONVEYED BY EASEMENT UPON THE SALE OF SAID LAND.

3. THE CITY OF SHEBOYGAN RESERVES THE STORM WATER MANAGEMENT AREAS AS DEPICTED ON THIS SHEET, AND WILL BE CONVEYED BY EASEMENT UPON THE SALE OF SAID LANDS.



Dated this 20th day of June, 2018



THIS INSTRUMENT WAS DRAFTED BY Chris Ruetten, P.L.S. CHECKED BY: TGW (02/23/18)

CERTIFIED	SURVEY	MAP -	
-----------	--------	-------	--

Being parts of the SW 1/4 and SE 1/4 of the NW 1/4 of Section 16, Township 14 North, Range 23 East, City of Sheboygan, Sheboygan County, Wisconsin.

SURVEYOR'S CERTIFICATE

STATE OF WISCONSIN SS

I, Chris Ruetten, Ruekert & Mielke, Inc., Professional Land Surveyor, do hereby certify that at the direction of the City of Sheboygan, that I have surveyed, divided and mapped lands being parts of the SW 1/4 and SE 1/4 of the NW 1/4 of Section 16, Township 14 North, Range 23 East, City of Sheboygan, Sheboygan County, Wisconsin, bounded and described as follows:

Commencing at Southwest corner of the aforesaid Northwest 1/4 of Section 16; thence N00°04′22″E along the West line of said Northwest 1/4 of Section 16, a distance of 919.70 feet; thence S87°06′13″E a distance of 349.86 feet to the South line of SouthPointe Drive and the POINT OF BEGINNING; thence continuing S87°06′13″E, along said South line, a distance of 1,320.19 feet; thence S66°10′51″E along said South line, a distance of 101.19 feet to the West line of County Road OK; thence S17°49′58″W, along the West line of County Road OK, a distance of 50.00 feet; thence S06°31′22″W, along said West line, a distance of 152.97 feet; thence S17°49′58″W, along said West line, a distance of 12.19 feet; thence N87°18′06″W, along the North lines of lands described by tax key numbers 59030459011, 59030459031, and 59030459020, a distance of 1,381.26 feet to the East line of SouthPointe Drive; thence along said East line and an arc of curve to the left, with a chord bearing N01°08′44″E for a distance of 253.78 feet, having a radius of 23,104.31 feet, having a delta of 00°37′46″, and an arc length of 253.78 feet to the POINT OF BEGINNING. Containing 8.02 acres (349,390 Sq. Ft.) more or less of land. Subject to covenants, conditions, restrictions and easements of record.

That I have made this survey, land division and map by the direction of The City of Sheboygan, Owner(s) of said land.

That such map is a correct representation of all the exterior boundaries of the land surveyed and the division thereof made.

That I have fully complied with the provisions of Chapter 236 of the Wisconsin Statutes and the City of Sheboygan ordinances in surveying, dividing and mapping of same.

CHRIS AUETTEN
S-2942
WATERTOWN
WI
OUT
SURVE

Chris Ruetten, P.L.S. 2942

Dated this 20th day of June, 2018



Being parts of the SW 1/4 and SE 1/4 of the NW 1/4 of Section 16, Township 14 North, Range 23 East, City of Sheboygan, Sheboygan County, Wisconsin.
, , , , , , , , , , , , , , , , , , , ,
MUNICIPAL OWNER'S CERTIFICATE The CITY OF SHEBOYGAN, a Wisconsin municipal corporation created and existing under and by virtue of the laws of
the State of Wisconsin, as owner, does hereby certify that said municipal corporation caused the land described on this Certified Survey Map to be surveyed, divided, mapped, and dedicated as represented hereon. The City of Sheboygan, does further certify that this Certified Survey Map is required by S.236.34 of the State Statutes to be submitted to the City of Sheboygan, and the Sheboygan Plan Commission for approval or objection:
IN WITNESS WHEREOF the said CITY OF SHEBOYGAN, has caused these presents to be signed by Michael J. Vandersteen, its Mayor, and Meredith DeBruin, its clerk, at Sheboygan Wisconsin, and its company seal to be hereunto affixed on this day of, 2018.
City of Sheboygan
By: Michael J Vandensteen, Mayor, City of Sheboygan
By: Meredith DeBruin, Clerk, City of Sheboygan
The execution of this Certified Survey Map by the city of Sheboygan is authorized by Resolution Enactment Number, adopted by the Common Council of the City of Sheboygan on the day of, 2018.
STATE OF WISCONSIN) SHEBOYGAN COUNTY) SS Personally came before me this day of, 2018, the above named Michael Vandensteen and Meredith DeBruin to me known to be the persons who executed the foregoing instrument and acknowledged the same.
Notary Public
My Commission Expires/is Permanent:
CITY OF SHEBOYGAN PLAN COMMISSION CERTIFICATE
This Certified Survey Map is hereby approved for recording by the Sheboygan Plan Commission. Dated this day of, 2018.
Signed: Michael J. Vandensteen, Chairman, City of Sheboygan Plan Commission .
Signed:Steve Sokolowski, Secretary, City of Sheboygan Plan Commission
CITY OF SHEBOYGAN COMMON COUNCIL CERTIFICATE
Resolved that this Certified Survey Map located in the City of Sheboygan was hereby approved by the Common Council of the City of Sheboygan by R.O. Number, adopted on the day of, 2018 that said R.O. provided for the acceptance of those lands dedicated and rights conveyed by said Certified Survey Map to the City of Sheboygan for public use.
Dated this day of, 2018
Signed:
Signad
Signed: Meredith DeBruin, Clerk, City of Sheboygan, Sheboygan County, Wisconsin

CERTIFIED SURVEY MAP - _

Chris Ruetten, P.L.S. 2942

Dated this 20th day of June, 2018

Ruekert · Mielke

THIS INSTRUMENT WAS DRAFTED BY Chris Ruetten, P.L.S. CHECKED BY: TGW (02/23/18)



R. C. No. — 18 - 19. By FINANCE AND PERSONNEL COMMITTEE. July 16, 2018.

Your Committee to whom was referred R. O. No. 67-18-19 by Assistant City Attorney submitting, as a matter of record, a copy of the Wisconsin Department of Workforce Development Equal Rights Division's decision in the matter of Ricky Van der Vaart v. City of Sheboygan, ERD # CR201502953, which was issued on May 9, 2018, and became final on May 30, 2018; recommends to file the document.

consult

	and the second s	- 1		
				Committee
I HEREBY CERTIFY and adopted by the Co day of	mmon Council of	the City of	Sheboygan,	was duly accepted Wisconsin, on the
Dated	20	•		, City Clerk
Approved	20			, Mayor

B 0 No 107

R. O. No. 67 - 18 - 19. By ASSISTANT CITY ATTORNEY. July 2, 2018.

Submitting, as a matter of record, a copy of the Wisconsin Department of Workforce Development Equal Rights Division's decision in the matter of Ricky Van der Vaart v. City of Sheboygan, ERD # CR201502953, which was issued on May 9, 2018, and became final on May 30, 2018. The City has complied with the Compliance Report requirements set forth in the decision.

Finance Personnel

Assistant City Attorney

Department of Workforce Development Equal Rights Division HEARING & MEDIATION SECTION 819 N 6th St Rm 723 Milwaukee Wi 53203-1687

Milwaukee WI 53203-1687 Telephone: (414) 227-4385 FAX: (414) 227-4981

TTY: (414) 227-4081 (TTY-Hearing Impaired Callers) STATE OF WISCONSIN

OBJECTION

Department of Workforce Development

Scott Walker, Governor Raymond Allen, Secretary

CERTIFICATION

I, Karen Pierce, Legal Assistant for the Hearing & Mediation Section of the Equal Rights Division, hereby certify that the attached copy of the decision in the matter of <u>Ricky</u>

<u>Van Der Vaart v. City of Sheboygan, ERD #CR201502953</u> issued on May 9, 2018 is an exact copy of the original decision on file with the Equal Rights Division.

Karen Pierce Hearing & Mediation Section Equal Rights Division



Department of Workforce Development Equal Rights Division HEARING & MEDIATION SECTION 819 N 6th St Rm 723

Milwaukee WI 53203-1687 Telephone: (414) 227-4385

FAX: (414) 227-4981 TTY: (414) 227-4081 (TTY-Hearing Impaired Callers)



Scott Walker, Governor Raymond Allen, Secretary

Ricky Van Der Vaart 6666 South 12th Street Sheboygan WI 53081 Complainant

VS.

City of Sheboygan 828 Center Avenue #204 Sheboygan WI 53081 Respondent

Re:

ERD Case No. CR201502953 EEOC Case No. 26G201602953 **NOTICE OF APPEAL RIGHTS**

REVIEW BY THE LABOR AND INDUSTRY REVIEW COMMISSION

The attached decision is a final decision. Any party who is dissatisfied with the attached Decision and Order of the Administrative Law Judge (or with earlier non-final decisions which could not be appealed until a final order was entered) may file a written petition for review by the Labor and Industry Review Commission.

The Petition for Review must be <u>received</u> by the Equal Rights Division within twenty-one (21) days from the date of the decision, or the decision will become final.

The Petition for Review should be mailed, faxed or brought to the Equal Rights Division at one of these addresses:

Equal Rights Division Hearing & Mediation Section 819 North Sixth Street, Room 723 Milwaukee, Wisconsin 53203 FAX: (414) 227-4981 Equal Rights Division
Hearing & Mediation Section
201 East Washington Ave., Room A100
PO Box 8928
Madison, Wisconsin 53708
FAX: (608) 267-4592

Petitions filed by facsimile transmission shall be considered filed on the next business day if they are received after 4:30 pm or on a day when the offices are closed. (Sec. DWD 218.25(1)(b), Wis. Admin. Code)

A copy of the Petition for Review should be mailed to each of the other parties.

Dated and Mailed:

cc: C

Complainant
Respondent, Attn: Thomas Cameron, Asst. City Attorney
Anthony J. Resimius, Attorney for Complainant
EEOC

Attachment

ERD-7087-MLD-E (R. 01/16)

STATE OF WISCONSIN DEPARTMENT OF WORKFORCE DEVELOPMENT EQUAL RIGHTS DIVISION

Ricky Van Der Vaart 6666 S 12TH ST Sheboygan, WI 53081,

Complainant.

Vs.

DECISION ERD CASE NO. CR201502953 EEOC CASE NO. 26G201602953

City of Sheboygan 828 Center Ave #204 Sheboygan, WI 53081,

Respondent.

Procedural History.

On October 23, 2015, the Complainant filed a complaint with the Equal Rights Division (ERD) alleging that the Respondent violated the Wisconsin Fair Employment Act, sections 111.31-111.397, Stats., by terminating him on the basis of his disability, which he described as a "back condition."

The complaint referenced and incorporated the findings of an Independent Hearing Officer (IHO) who had conducted a hearing on Mr. Van Der Vaart's grievance before the Salaries and Grievance Committee of the Sheboygan Common Council. The IHO made a finding that the complainant was a person with a disability as defined under the Wisconsin Fair Employment Act, that a reasonable accommodation existed and that the City of Sheboygan had failed to show that the accommodation created a hardship. The IHO recommended reinstatement of Mr. Van Der Vaart and back pay, which recommendation the City adopted.

The ERD complaint requested relief in the form of health and dental benefits in the amount of \$1,911.12, vacation pay in the amount of \$560. 64 and attorney's fees from December 31, 2014, forward.

On December 9, 2016, an Equal Rights Officer issued an initial determination which found that that there was probable cause to believe that the Respondent had violated the Wisconsin Fair Employment Act by discriminating against the complainant in the terms and conditions of employment due to disability and terminating the complainant's employment due to disability.

The matter was then referred to an administrative law judge for a hearing on the merits of the complaint.

Prior to hearing, both parties agreed that the respondent had since paid the health and dental benefits and vacation pay. The respondent stipulated to a finding of discrimination. Both parties agreed that the sole issue to be decided by the administrative law judge was the propriety and/or amount of attorneys' fees to be awarded to complainant's counsel.

Complainant's position is that he is entitled to attorneys' fees from December 31, 2014, through the filing of briefs associated with the ERD case for a total sum of \$39,067.

Respondent's position is that complainant is entitled to no attorneys' fees prior to the filing of the ERD complaint (in other words, no fees for any work related to the grievance before the Salaries and Grievance Committee of the Sheboygan Common Council). Furthermore, the respondent objects to many of the detailed billings after the ERD complaint was filed, ultimately conceding that attorneys' fees of "approximately \$9,000" are justified for complainant's counsel.

Entitlement to Attorneys' Fees

Both parties agree with the principle that a complainant who prevails in a discrimination case filed with the Equal Rights Division is entitled to an award of reasonable attorneys' fees, a principle adopted by the Wisconsin Supreme Court in *Watkins vs. LIRC*, 117 Wis. 2d 753, 345 N.W.2d 482(1984).

The first issue to be resolved in this case, however, is whether the complainant is entitled to attorneys' fees for representation of the complainant at an ancillary proceeding in which issues similar to those litigated through the ERD process were heard.

The issue of whether a complainant is entitled to attorney's fees for prosecuting what amounts to a discrimination case in a forum other than one recognized as a forum which allows for a prevailing complainant to be awarded attorneys' fees was addressed in *Duello vs. Board of Regents*, 176 Wis. 2d 961 (1993). Theresa Duello was represented by counsel in proceedings before the University of Wisconsin-Madison's Committee on Faculty Rights and Responsibilities (CFRR) challenging the University of Wisconsin-Madison Medical School's Department of Anatomy's decision not to renew her employment contract which she alleged was due to sex discrimination. The dispute was ultimately settled, and Duello sought to recover the attorney's fees she incurred in the CFRR proceedings.

The Wisconsin Supreme Court ultimately determined that Duello was not entitled to attorney's fees for representation before the Committee on Faculty Rights and Responsibilities:

[W]e conclude that the language and reasoning of the *Carey* opinion [New York Gaslight Club, Inc. vs. Carey, 447 U.S. 54 (1980)], as well as public policy, control our decision in this case that Duello is not entitled to recover her attorney's fees for the optional state administrative proceedings before the CFRR [Committee on Faculty Rights and Responsibilities]. *Carey* specifies that Title VII allows the recovery of attorney's fees only for those administrative proceedings which claimants are required to invoke before filing a court action.

Duello vs. Board of Regents, 176 Wis. 2d 961(1993)

The Wisconsin Labor and Industry Review Commission (LIRC) has similarly disallowed requested attorneys' fees for work not associated with the actual Equal Rights case for which there was a pending fee petition. In *Racine Education Association vs. Racine Unified School District*, LIRC, 1/17/89], LIRC disallowed a request for fees for work not directly associated with the Equal Rights case:

The respondent correctly points out that reimbursement for time spent corresponding with the United States Equal Employment Opportunity Commission should be disallowed, as this relates to the complainant's federal claim and not to her claim before the commission... The commission agrees.

In fact, the Commission in the above case eliminated any fee request which could not directly be tied to work on the Equal Rights case;

[T]here are several items for which the complainant requests payment that must be disallowed. For example, the \$183.71 amount dubbed "previous balance" cannot reasonably be considered related to work on the petition for review and must be disallowed.

LIRC similarly disallowed attorney fee requests in *Leroy Fields vs. Cardinal TG Co.*(LIRC, 2/16/2001) which were not related to the ERD claim:

Next, the commission disallows the entry for April 4, 2000, which reads, "Phone call with Attorney Dawn Harris re: EEOC contact; Review file re: damages issues for conciliatory agreement; legal research re: caps on damages; confer with RLI re: same (.25)." Clearly anything involving the complainant's federal claim is not reimbursable through these proceedings.

LIRC reached the same conclusion in Venneman vs. UW-LaCrosse. (LIRC, 12/17/09):

The respondent also objects to .6 hours of the 1.5 hours requested by co-counsel for February 2009 as being attributed to telephone calls and communication with the EEOC and unrelated to this proceeding. Venneman's complaint was cross-filed with the EEOC. In *Fields v. Cardinal TG Co.* (LIRC, 02/16/01), the commission held that attorney's fees or costs involving the complainant's federal claim is not reimbursable through the proceedings before the ERD.

Caselaw in Wisconsin has consistently held that attorney's fees are not recoverable for work not directly involving a complainant's claim in an Equal Rights proceeding. As such, the attorney's fees requested by Mr. Vander Vaart for representation at his grievance proceeding cannot be awarded.

It should be noted that there was nothing preventing the complainant from filing an ERD claim simultaneously with his grievance proceeding and having the two proceedings track together. The complainant's election to proceed with the grievance matter first was his personal choice.

As a result, all legal work not associated with work related to the ERD case must be disallowed. In this case, all billing entries beginning with October 22, 2015 (the day before the ERD complaint was filed) are considered associated with the ERD case.

Attorney's Fees for Work on ERD Claim

In calculating reasonable attorney fees, the most useful starting point is the number of hours reasonably expended on the litigation multiplied by a reasonable hourly rate. This figure is commonly referred to as the "lodestar" figure. Hensley v. Eckerhardt, 461 U.S. 424, 31 FEP Cases 1169 (1983). A reasonable fee is calculated according to the prevailing market rates in the relevant community. It is anticipated that, along with the fee petition, the attorney requesting payment will submit affidavits from other attorneys in the locality establishing that the requested rates are in line with those prevailing in the community for similar services for lawyers of comparable skill, experience and reputation. An hourly rate determined based on such affidavits is normally deemed to be reasonable.

The attorney fee applicant bears the burden of establishing entitlement to an award and documenting the appropriate hours expended and hourly rates. *Olson vs. Philips Plating* (LIRC, 2/11/92).

The complainant's attorneys submitted detailed billing statements for their work on the case. These included billing notations from Attorney Anthony J. Resimius (AJR on the billing statements), Attorney Kyle Borkenhagen (KGB on the billing statements) and Attorney Lili Behm (LCB on the billing statements).

Attorney Resimius earned his J.D. in 2002 and billed at a rate of \$260 per hour for 2015, \$275 for 2017 and \$300 per hour in 2018.

Attorney Borkenhagen earned his J.D. in 2010 and billed at a rate of \$175 per hour in 2016, \$250 per hour for 2017, and \$275 per hour for 2018

Attorney Behm earned her J.D. in 2015 and billed at a rate of \$200 per hour.

In reviewing the detailed billing statements for complainant's counsel, there appears to be a various entries in which are duplicative in that they represent interoffice discussions between attorneys about the case for which both attorneys submitted bills, or in which multiple attorneys performed the identical action and both billed for the same action. For example, on February 22, 2017, Attorneys Resimius and Borkenhagen discussed the case and mediation and both billed .5 hours. On November 6, 2017, Attorneys Behm and Resimius both reviewed the scheduling order and both billed for this activity.

LIRC took the following approach with respect to duplicative attorneys' fees in *Geen vs. Stoughton Trailers*, (LIRC, 8/8/2008):

While one approach would be to equally reduce the hours of each attorney, the commission concludes that in this situation it is more appropriate to simply allow the hours claimed by Attorney Haber for May 19 and May 21 and to disallow the hours sought by Attorney Schwartz for those dates.

In other words, LIRC took the approach of *allowing* the billing of one attorney where a unnecessary duplication of attorney services took place and *disallowing* the other attorney's fees.

Following this precedent, the following time entries are therefore eliminated or reduced;

02/02/2016	KGB	.20 hours	35.00
04/20/2016	KGB	1.10 hours	192.50
12/13.216	CLP	.30 hours	30.00
02/21/2017	KGB	.50 hours	125.00
02/22/2017	KGB	.50 hours	125.00
04/03/2017	KGB	.30 hours	75.00
04/04/2017	KGB	.20 hours	50.00
06/02/2017	AJR	.20 hours	60.00
06/02/2017	KGB	.30 hours	75.00
06/09/2017	AJR	.20 hours	60.00
06/23/2017	KGB	.20 hours	50.00
09/28/2017	KGB	.10 hours	25.00
10/18/2017	LCB	1.40 hours	280.00
11/6/2017	AJR	.30 hours	90.00
11/07/2017	KGB	.40 hours	100.00
11/08/2017	AJR	.30 hours	90.00
11/09/2017	KGB	.10 hours	25.00
11/10/2017	LCB	.70 hours	140.00
11/16/2017	CLP	.10 hours	10.00
11/20/2017	LCB	1.0 hours	200.00
11/21/2017	KGB	.20 hours	50.00
11/22/2017	LCB	.20 hours	40.00
11/28/2017	LCB	.50 hours	100.00
12/05/2017	KGB	.40 hours	100.00

12/07/2017 12/13/2017	LCB CLP	3.1 hours .10 hours	620.00 (reduction) 10.00
12/13/2017	LCB	.10 hours	20.00
12/18/2017	KGB	.70 hours	175.00
12/19/2017	LCB	.60 hours	120.00
12/22/2017	KGB	.10 hours	25.00
01/04/2018	LCB	.40 hours	80.00 (reduction)
.01/08/2018	KGB .	1.40 hours	385.00
01/12/2018	LCB	.90 hours	180.00
02/20/2018	KGB	.40 hours	110.00

There is also the issue of Attorney Behm coming into the case and having to spend time reviewing the file and getting "up to speed" on the matter, all of which time was billed, even though there were already two attorneys on the case and the two attorneys already on the case had "reviewed the file" and attendant materials. A reduction or elimination of such fees is appropriate. *Vallo v. Great Atlantic & Pacific Tea Co.*, 16 F.E.P. 967, 969-71 (W. D. PA July 7, 1997) (a fee reduction is appropriate where there is overlapping work when new lawyers take over a case in mid-stream).

. As a result, these entries are eliminated:

10/20/2017	LCB	1.10 hours	220.00
10/23/2017	LCB	.60	120.00

Finally, an excessive amount of time was spent by Attorney Behm on the fee petition, which consists of affidavits, a copy of a transcript, detailed billing and a history of the case. Attorney Behm compiled 19 hours on the fee petition through February 20, 2018, Attorney Borkenhagen added 2.3 hours on the fee petition and Attorney Resimius added 1.0 hours for a total of 22.3 hours on a document that is comprised mostly of documents that were either photocopied or printed up by accounting. As a result, the following entries are eliminated:

02/21/2018	LCB	5.5 hours	1,1000.00
02/22/2018	LCB	5.6 hours	1,120.00

Enhancement of Attorney's Fee Award

Complainant's counsel requests a 50% increase in attorney's fees based upon the outcome that it achieved for the complainant. In this regard, LIRC has stated that no enhancement for risk is appropriate unless the applicant for fees is able to show that without such a risk adjustment, the complainant would have faced substantial difficulties in finding counsel in the local or other market. *Olson vs. Philips* Plating (LIRC, 2/11/92). There has been no showing that the complainant would have faced substantial difficulties in obtaining counsel for representation in his case.

LIRC has also found a multiplier to the amount of attorney's fees award to be appropriate where a novel or difficult issue presented itself in the case *Toonen vs. Brown County*, (LIRC, 10/31/86). The facts of this case did not present a particularly unique or challenging set of circumstances.

In addition, it is noteworthy that, by the time the ERD complaint was filed, the complainant had already been reinstated, had already been issued backpay from the respondent and had been promised health/dental payment upon the submission of certain documentation. The reality was that the case was all but over by the time the ERD case was filed.

Under the circumstances, an enhancement of the attorney's fees cannot be justified.

Summary

When the complainant filed his ERD complaint, he had already been reinstated to his job with back pay via the grievance procedure. The only remaining issues were health/dental payment, which was resolved shortly after the ERD complaint was filed, and the payment for holiday pay, which was also resolved.

The substantive legal matters that were handled by counsel during the ERD complaint consisted of a mediation and a fee petition.

With the finding that no legal fees were payable through the ERD claim for work prior to October 22, 2015, and with reduction or elimination of fees as explained above, the final amount of attorneys' fees to be awarded to complainant's counsel is determined to be \$17,491.50.

Based upon the Stipulation of the Parties, the Administrative Law Judge makes the following

CONCLUSIONS OF LAW

- 1.) Ricky Van der Vaart was an employee of the City of Sheboygan.
- 2.) The City of Sheboygan is an employer for purposes of the Wisconsin Fair Employment Act.
- 3.) Ricky Van Der Vaart is a person with a disability as that term is used for purposes of the Wisconsin fair Employment Act.

- 4.) Ricky Van der Vaart established by a preponderance of the evidence that that the City of Sheboygan discriminated against him in the terms and conditions of employment by failing to accommodate his disability in violation of the Wisconsin Fair Employment Act.
- 5.) Ricky Van der Vaart established by a preponderance of the evidence that that the City of Sheboygan discriminated against him by terminating his employment on the basis of his disability in violation of the Wisconsin Fair Employment Act.

Based upon the Stipulation of the Parties and the Conclusions of Law, the Administrative Law Judge enters the following

ORDER

- 1.) The Respondent shall cease and desist from discriminating against the Complainant on the basis of his disability.
- 2.) The Respondent has made the Complainant whole for all lost wages and benefits incurred as a result of its unlawful discrimination against the Complainant and no further backpay shall be awarded.
- 3.) The Respondent shall pay the complainant's reasonable attorney's fees and costs incurred in pursuing this matter in the amount of \$17,491.50. A check in that amount shall be made payable to the law firm of RohdeDales and delivered to the firm.
- 5.) Within 30 days after the date that this Order becomes final, the Respondent shall submit a compliance report to the Equal Rights Division detailing the actions that it has taken to comply with this. The compliance report shall be directed to the attention of Administrative Law Judge Amanda Tollefsen, 819 N. 6th St., Room 725, Milwaukee, WI 53203. It should be noted that for every day that the Respondent fails to comply with a final order, a daily forfeiture of not less than ten dollars nor more than one hundred dollars may be imposed pursuant to Wis. Stats. 111.395 and 103.005(11) and (12).

Dated in Milwaukee, Wisconsin: MAY 0 9 2018

John C. Gelhard Administrative Law Judge

c.c.
Complainant
Respondent
Atty Anthony Resimius
Atty Thomas D. Cameron
EEOC



R. C. No. _____ - 18 - 19. By PUBLIC WORKS COMMITTEE. July 16, 2018.

Your Committee to whom was referred R. O. No. 69-18-19 by City Clerk submitting a communication from Jared Bonnett requesting a two (2) year extension from hooking up to the mini-storm sewer adjacent to his property at 902 North $27^{\rm th}$ Street; recommends approving the request.

Ment

	1-3113-1-1-1-1-X(0) B(Wr	 			90
				Com	mittee
I HEREBY CERTIFY			The state of the s	U.—.	D/100
and adopted by the Co day of			7000 Tib 2	Wisconsin,	on the
Dated	20	 		, City	Clerk
Approved	20				Mayor

R. O. No. 69 - 18 - 19. By CITY CLERK. July 2, 2018.

Submitting a communication from Jared Bonnett requesting a two (2) year extension from hooking up to the mini-storm sewer adjacent to his property at 902 North $27^{\rm th}$ Street.

approved approved

CITY CLERK

Public works Committee

	6/21/18
	I Jared Bonnett, property owner at 902 n. 27th St Shehouaan WI 53081
	at 902 n. 27th St
	Am applying to the Public works Committee
	Public works Committee
	on the mini-storm sewer
a angle-residence de replacamentament communicação	Deing in Stalled on mystreet.
······································	I do not wish to be connected
···	to the Mini-Storm Sewer
	& would like to file for a
•	two year extension to connect.
	Thank you,
	and the second s
	920-627-3623
Mannatualpasea como estre aproatravassarar a	
- <u>(</u>	
<u> </u>	
·····	

1			
R. C. No.		By LICENSING, HEARI COMMITTEE. July 16	NGS, AND PUBLIC SAFETY, 2018.
submitting	g various license ap	oplications for the pe	70-18-19 by the City Cleeriod ending December 3 granting all licenses
msut			
			Committe
	ed by the Common Cour	100 to 10	Report was duly accep eboygan, Wisconsin, on
Dated		20	City Cla
		. 20	, city cie

Onn Matters

- 18 - 19. By CITY CLERK. July 2, 2018.

Submitting various license applications for the period ending, December 31, 2018, June 30, 2019, and June 30, 2020.

City Clerk

CLASS "A" BEER LICENSE (June 30, 2019) (NEW)

No. Name

Address

3345 La Reyna Mexican Store Taqueri

1035 Indiana Avenue

CHANGE OF PREMISE

No. Name

Address

3092 CJ Shipwrecked

902 Indiana Avenue - One day event July 27, 2018 to include sidewalk on Barside of City Walk East side,

Driveway - garage.

3186 Suscha's Bar

1054 Pennsylvania Avenue - One day event July 21, 2018 to include

entire parking lot area north and east of building. One day event August 18, 2018 to include entire parking lot area

north and east of building.

2805 Sheboygan Resort

Operator LLC

725 Blue Harbor Drive - One day event September 22, 2018 to include current Premise description plus lawn area

Outside north end of building.

(Peninsula Room).

BEVERAGE OPERATOR'S LICENSE (NEW) (June 30, 2020)

No.	Name	Address
2302	Berg, Josh P.	13 Beachwood South
6686	Biederwolf, April A.	1221 S. 15 th Street
2290	Bramstedt, Trevor M.	615 Humboldt Avenue
2308	Chavez II, Antonio	1519 Eisner Avenue
2287	Gahagan, Donovan D.	2124 S. 8 th Street
2303	Grabowski, Megan E.	1805 N. 19 th Street
2282	Huibregtse, Michael J.	2702 Eisner Avenue

N6840 Meadowlark Road, Sheboygan Falls 2295 Krueger, Benjamin R. 4335 Liberty Court #Z205 2304 Mendez, Lysette A. 710 Erie Avenue 2281 Messuri, Michael A. 1503 N. 7th Street 2292 Meyer, Nicole A. 2280 Patel, Janesh D. 681 South Pier Drive 2294 Pitzen, Bradley J. 4403 Primrose Court 0452 Prieto, Brenna M. 988 Cherry Avenue, Oshkosh 64 West Street P.O.Box 62, Elkhart Lake 1511 S. 10th Street 1285 Roehre, Hayley L. 0144 Rubin, Angela M. 610 Forest Blvd., Sheboygan Falls 2305 Schneider, Jamie T. 2289 Stecker, Jordan R. 437 Pine Street, Sheboygan Falls 7318 Strean, Charles E. (Club) 4136 North Field Drive 2311 Weiland, Alexandrea J. 409 S. Heritage Street, 409 S. Heritage Street, Belgium 1029 N. $8^{\rm th}$ Street 7454 Wery, Corbin J.

BEVERAGE OPERATOR'S LICENSE (RENEW) (June 30, 2020)

No.	Name	Address
	Alexandroni, Dustin J. Babler, Elizabeth M.	1022B Michigan Avenue Apt. B 1503 Division Avenue
	Becker, Sara C.	2324 Broadway Avenue
4823	Borth, Jamie L.	1536 S. 26 th Street
	Brunn, Silas M.	1326 Humboldt Avenue
1068	Buchanan, Schuyler J.	4241 County Road 1
9207	Castillo, Gina M.	1411 N. 16 th Street
3756	Devriend, Therese K.	1513 S. 14 th Street
8950	Dietrich, Cassandra L.	722 Wilson Avenue
4034	Ertel, Michael L.	2400 Fairfield Lane, Plymouth
1169	Falk, Courtney M.	1913 Humboldt Avenue
1351	Ferguson, Steve L.	1834 N. 27 th Street
7460	Garcia, Stephanie M.	1034 Dillingham Avenue
	Gotchy, Mary B.	1716 Broadway Avenue
0647	Hoffmann, Dustin K.	1936 N. 10 th Street
1273	Jaishi, Kabita	916 Mulberry Lane, Kohler
1519	Joshi, Bashudev	1418 Wisconsin Avenue
1224	Keil, Andrew K.	2S357 Park Blvd., Glen Ellyn, IL.
2195	Kussard, Heidi K.	1904 N. 28 th Street
1038	Landwehr, Amanda L.	3427 Lakeshore Road Apt. 1H
0427	Manning, Craig T.	W3943 County Road U, Plymouth
0436	Martin, Emily M.	2214 N. 8 th Street
9928	Meinnert, Nathan J.	4521 Moenning Road
1424	Nytsch, Jayde E.	3515 N. 10 th Street #211
1613	Ploetz Huston, Melissa A.	2704 County Road V
	Presley, Wendi J.	1840 Geele Avenue Unit A
2863	Proue, Bonnie L.	2218 N. 23 rd Street
1378	Riasat, Khurum D.	628 W. Riverside Drive Lower, Kohler
	Rice, Justin J.	1338 School Avenue
	Rolloff, Lisa M.	2614 S. 15 th Street
	Schaeve, V. Michael	2305 S. 11 th Street
	Scharrer - Quasius, Cindy T.	4217 S. 12 th Street
2083	Scheunert, James S.	3919 Mendocino Lane Apt. 104

1308 Scholz, Heidi J.	620 S. 8 th Street #204
7214 Semsch, Daniel L.	924 Logan Avenue
0510 Sharma, Shobha	916 Mulberry Lane, Kohler
1616 Smith, Halei E.	234 Superior Avenue
0479 Tempas, Christine S.	131 Cherry Street, Sheboygan Falls
1558 Tenpas, Pamela S.	1622 S. 21 st Street
0698 Thompson, Nicholas R.	1523 N. 37 th Street Apt. I11
1051 Torres, Sarah M.	N7772 Lakeshore Road
8969 Unhold, Franz V.	4433 S. 8 th Street
8588 Vandersande, Jenna L.	1909 S. 10 th Street
1067 Vertin, Christy L.	2332 Carmen Avenue Apt. 5E
6180 Vervelde, Kim M.	1932 N. 11 th Street
9866 Wargo, Mandy J.	3627 N. 20 th Street
1485 Wendland, Todd EJ (Club)	3106 N. 27 th Street
1231 Williams, Rhea K.	827 Pennsylvania Avenue
2331 Wollin, Kristopher A.	3201 S. 12 th Street
8868 Yankunas, Barbara J.	629 E. Jefferson Avenue, Cleveland
1035 Zalewski, John G.	5009 Grey Fox Drive

TAXICAB DRIVERS LICENSE (NEW) (December 31, 2018)

<u>No.</u>	Name	Address			
2285	McGettrick, Brandon A. Montero Hurtado, Ricardo Rodriguez Siment, Matias H.	1030 Clara Avenue 531 S. 8 th Street #203 1119 Michigan Avenue Apt. B			

R. C. No. _____

- 18 - 19. By FINANCE AND PERSONNEL COMMITTEE.
July 16, 2018.

Your Committee to whom was referred the below listed claims, hereby reports as follows, pursuant to Res. No. 64-17-18:

- 1. R. O. No. 337-17-18 by City Clerk submitting a claim from Scott Stoelb for alleged damages to the gutters on his house when a neighbor's tree fell on it during a windstorm;
- 2. R. C. No. 299-17-18 by Finance and Personnel Committee to whom was referred R. O. No. 304-17-18 by City Clerk submitting a pending claim from State Farm Mutual Automobile Insurance Company for alleged damages to their insured (Robert Littlefield) on February 11, 2018;
- 3. R. C. No. 300-17-18 by Finance and Personnel Committee to whom was referred R. O. No. 305-17-18 by City Clerk submitting a claim from Acuity Insurance for alleged damages to their insured vehicle, owned by Heather and David Andrews, that occurred on January 16, 2018;
- 4. R. O. No. 28-18-19 by City Clerk submitting a claim from David McNabb for alleged damages to his vehicle when it struck a low hanging branch of a tree in the median;



5.	R.	Ο.	No.	29-1	18-19	by	City	Cl	Lerk	su	bmitting	a	c]	Laim	from	Dav	vid U	Imber	_{jer}
	for	r a	llege	ed da	amages	s to	fror	nt	righ	it .	alignmen	t	of	his	vehi	cle	from	ı stre	et
	COI	ndi	tions	on	North	h 6 ^t	^h Str	ee	t;										

- 6. R. O. No. 43-18-19 by City Clerk submitting a claim from Dylan Martens for alleged damages to the tire of his vehicle when he drove over nails by the contruction site between $8^{\rm th}$ Street and New Jersey Avenue.
- All R. O.'s and R. C.'s have been reviewed by staff with the recommendation to file all claims.

		 Committee
and adopted by the Comm		
Dated	20	 , City Clerk
Approved	20	, Mayor

I

Submitting a claim from Scott Stoelb for alleged damages to the gutters on his house when a neighbor's tree fell on it during a windstorm.

Timance to the 2019
Personnel 2018. 2019
ACHILLE

CITY CLERK

RECEIVED BY CLAIM NO.

CITY OF SHEBOYGAN NOTICE OF DAMAGE OR INJURY APR 2'18 PM12:24

INSTRUCTIONS: TYPE OR PRINT IN BLACK INK

- 1. Notice of death, injury to persons or to property must be filed not later than 120 days after the occurrence.
- Attach and sign additional supportive sheets, if necessary.
 This notice form must be signed and filed with the Office of the

3.	This notice form must be signed and filed with the Office of the City Clerk.
4.	TWO ESTIMATES MUST BE ATTACHED IF YOU ARE CLAIMING DAMAGE TO A VEHICLE.
	Name of Claimant: SCOTI STOELB
2.	Home address of Claimant: 1/34 Loban Augnuc
3.	Home phone number: 920 - 207-843/
4.	Business address and phone number of Claimant:
5.	When did damage or injury occur? (date, time of day) December 5 2017 2-3 4
6.	Where did damage or injury occur? (give full description) On the West
	Side of my Home
7.	How did damage or injury occur? (give full description) A tree located in front of My neighbors home was blown over during
	a Wind storm, resulting in damage to my touse
	gitters
8.	If the basis of liability is alleged to be an act or omission of a City officer or employee, complete the following:
	(a) Name of such officer or employee, if known:
	(b) Claimant's statement of the basis of such liability:
9.	If the basis of liability is alleged to be a dangerous condition of public property, complete the following:
	(a) Public property alleged to be dangerous: The in front of My
	neighbors home to the WEST.
	(b) Claimant's statement of basis for such liability: My Neighbor had called to
	express concern over dead/dying free, albert, nothing was
	ever done. Neighburs information - Dawn Schuete 920-627-0050
	Con our porter investment - part souther 100-40 -

to be replaced. I	10 Personal Injur	ies	
Name and address of any other	person injured:		
Damage estimate: (You are not	bound by the amounts prov	rided here.)	
Auto:	. \$		
Property:	\$ 120 00		
Personal injury:	\$		
Other: (Specify below	\$ 120 00		
TOTAL	\$ 12000		
Damaged vehicle (if applicable			
Make: Model:	Year:	Mileage:	
S OF ALL STREETS, HOUSE NUMBER	RS, LOCATION OF VEHICLES,	IN DETAIL. BE SURE TO INDICATING WHICH IS CIT	0 IN
S OF ALL STREETS, HOUSE NUMBER APPLICABLE), WHICH IS CLAIMANT	TE THE FOLLOWING DIAGRAM RS, LOCATION OF VEHICLES, VEHICLE, LOCATION OF INDI	IN DETAIL. BE SURE TO INDICATING WHICH IS CIT	O IN
S OF ALL STREETS, HOUSE NUMBER APPLICABLE), WHICH IS CLAIMANT	TE THE FOLLOWING DIAGRAM RS, LOCATION OF VEHICLES, VEHICLE, LOCATION OF INDI	IN DETAIL. BE SURE TO INDICATING WHICH IS CIT VIDUALS, ETC.	O IN
S OF ALL STREETS, HOUSE NUMBER APPLICABLE), WHICH IS CLAIMANT : If diagrams below do not fi	TE THE FOLLOWING DIAGRAM RS, LOCATION OF VEHICLES, VEHICLE, LOCATION OF INDI	IN DETAIL. BE SURE TO INDICATING WHICH IS CIT VIDUALS, ETC.	O IN
S OF ALL STREETS, HOUSE NUMBER APPLICABLE), WHICH IS CLAIMANT: : If diagrams below do not fi	TE THE FOLLOWING DIAGRAM RS, LOCATION OF VEHICLES, VEHICLE, LOCATION OF INDI	IN DETAIL. BE SURE TO INDICATING WHICH IS CIT VIDUALS, ETC.	O IN
S OF ALL STREETS, HOUSE NUMBER APPLICABLE), WHICH IS CLAIMANT: : If diagrams below do not fi	TE THE FOLLOWING DIAGRAM RS, LOCATION OF VEHICLES, VEHICLE, LOCATION OF INDI	IN DETAIL. BE SURE TO INDICATING WHICH IS CIT VIDUALS, ETC.	O IN
S OF ALL STREETS, HOUSE NUMBER APPLICABLE), WHICH IS CLAIMANT: : If diagrams below do not fi	TE THE FOLLOWING DIAGRAM RS, LOCATION OF VEHICLES, VEHICLE, LOCATION OF INDI	IN DETAIL. BE SURE TO INDICATING WHICH IS CIT VIDUALS, ETC.	O IN
S OF ALL STREETS, HOUSE NUMBER APPLICABLE), WHICH IS CLAIMANT: : If diagrams below do not fi	TE THE FOLLOWING DIAGRAM RS, LOCATION OF VEHICLES, VEHICLE, LOCATION OF INDI t the situation, attach property of the situation of the situatio	IN DETAIL. BE SURE TO INDICATING WHICH IS CIT VIDUALS, ETC.	O IN
S OF ALL STREETS, HOUSE NUMBER APPLICABLE), WHICH IS CLAIMANT: : If diagrams below do not fi	TE THE FOLLOWING DIAGRAM RS, LOCATION OF VEHICLES, VEHICLE, LOCATION OF INDI	IN DETAIL. BE SURE TO INDICATING WHICH IS CIT EVIDUALS, ETC.	O IN
S OF ALL STREETS, HOUSE NUMBER APPLICABLE), WHICH IS CLAIMANT : If diagrams below do not fi	TE THE FOLLOWING DIAGRAM RS, LOCATION OF VEHICLES, VEHICLE, LOCATION OF INDI t the situation, attach property of the situation of the situati	IN DETAIL. BE SURE TO INDICATING WHICH IS CIT VIDUALS, ETC.	O IN
S OF ALL STREETS, HOUSE NUMBER APPLICABLE), WHICH IS CLAIMANT : If diagrams below do not fi	TE THE FOLLOWING DIAGRAM RS, LOCATION OF VEHICLES, VEHICLE, LOCATION OF INDI t the situation, attach pr FOR OTHER ACCIDENTS SIDEWALK	IN DETAIL. BE SURE TO INDICATING WHICH IS CIT EVIDUALS, ETC.	O IN
7/	TE THE FOLLOWING DIAGRAM RS, LOCATION OF VEHICLES, VEHICLE, LOCATION OF INDI t the situation, attach property of the situation of the situati	IN DETAIL. BE SURE TO INDICATING WHICH IS CIT EVIDUALS, ETC.	O IN

10. Give a description of the injury, property damage or loss, so far as is known at this

DATE RECEIVED_		RECEIVED BY
		CLAIM NO.
	CLAIN	M APR 2'18 PM12:25
Claimant's Name:	SOOT STOELB	\$
Claimant's Address:	1184 Loban Ave	\$ 120 00
	Stebuyban, WE 53083	\$
Claimant's Phone No.	920-207-8431	Other (Specify below) \$
		TOTAL \$ 120 00

PLEASE INCLUDE COPIES OF ALL BILLS, INVOICES, ESTIMATES, ETC.

WARNING: IT IS A CRIMINAL OFFENSE TO FILE A FALSE CLAIM.
(WISCONSIN STATUTES 943.395)

The undersigned hereby makes a claim against the City of Sheboygan arising out of the circumstances described in the Notice of Damage or Injury. The claim is for relief in the form of money damages in the total amount of $\frac{5}{120}$.

SIGNED	OHU	Fell .			DATE:	3-31-18	2
ADDRESS:	1124	406m	Ave				
	She	buy ban	W	530f3			

MAIL TO: CLERK'S OFFICE 828 CENTER AVE #100 SHEBOYGAN WI 53081

Nyhof Custom Gutter & Aluminum, Inc.

1135 Superior Ave Oostburg, Wi 53070 MVOICE

Invoice Number: 20422

Invoice Date:

Jan 12, 2018

Page:

4

Voice: 920-564-2525 Fax: 920-564-6123

Bill To:	
SCOTT STOELB	
SHEBOYGAN, WI 53083	

Ship to: 🚈 👑		
SHEBOYGAN		
1124 LOGAN AVE		

٠.	Customer ID		Customer PO	Paymen	it Terms
·	STOELBS	-	N-STOELB		
	Sales Rep ID		Shipping Method	Ship Date	Due Date
	Nyhof, DL		JJ;ZD		2/11/18
L	Quantity	item	Description	Unit Price	Amount
			2000.000		

Quantity	item ,	Description	Unit Price	Amount
	GIPEREST5	201032 5" Gutter Installed Per	80.00	80.00
		Estimate-WHITE		
1.00	DIPEREST4	201-4" Down spout Installed Per	40.00	40.00
		Estimate-WHITE		
	NCGA	Thank you for choosing Nyhof Custom	•	
		Gutter.		
		:	:	
		: :		
			:	
		;	•	
		;		
		1	;	
	•••			
		Subtotal		120.00
		Sales Tax		
		Total Invoice Amount		120.00
Check/Credit Men	no No:	Payment/Credit Applied		
		TOTAL		ຼຸ 120.00

I

5.24

R. C. No. $\frac{299 - 17 - 18}{4}$. By FINANCE AND PERSONNEL COMMITTEE. April 4, 2018.

Your Committee to whom was referred R. O. No. 304-17-18 by City Clerk submitting a pending claim from State Farm Mutual Automobile Insurance Company for alleged damages to their insured (Robert Littlefield) on February 11, 2018; recommends referring to Finance and Personnel Committee of the new council.

Financi Palatinul
2018 2019

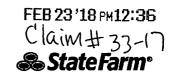
James a Bok			
		997	Committee
		1750	 ort was duly accepted
and adopted by the Common day of			 gan, Wisconsin, on the
Dated	20	_·	, City Clerk
Approved	20		, Mayor

R. O. No. 304 - 17 - 18. By CITY CLERK. March 5, 2018.

Submitting a pending claim from State Farm Mutual Automobile Insurance Company for alleged damages to their insured (Robert Littlefield) on February 11, 2018.

Francet Proporties Juancet proporties Juancet proporties

CITY CLERK



February 19, 2018

City Of Sheboygan 828 Center Ave Ste 100 Sheboygan WI 53081-4442 State Farm Claims P.O. Box 52250 Phoenix AZ 85072-2250

RE:

Claim Number:

49-2945-S88

Date of Loss:

February 11, 2018

Our Insured:

Robert Littlefield

Your Insured: Your Claim Number: City Of Sheboygan Unknown

Your Policy Number:

Unknown

To Whom It May Concern:

We have been informed you are the insurance carrier for City Of Sheboygan. Our investigation indicates your insured was responsible for this loss.

Please accept this letter as notice of our subrogation rights.

Should we be called upon to make payment under our policy, we will be looking to you for recovery.

If our insured is represented by an attorney, please understand their attorney does not represent the interest of State Farm® in this matter.

It is the practice of State Farm to resolve subrogation issues as amicably and expeditiously as possible.

If this claim involves Medical Payments Coverage (MPC), or Medical Expense Benefits, please contact us prior to settlement to obtain the current amount of our subrogation interest. Unless you advise us differently, we will assume you agree to honor our interest by issuing a separate check directly to us at the time of settlement.

In order to assist you in evaluating and processing the subrogation claim we are asserting, we may provide nonpublic personal information about our customer. We are sharing this information to effect, administer, or enforce a transaction authorized by the consumer. However, you are neither authorized nor permitted to: (1) use the customer information we provide for any

49-2945-S88 Page 2 February 19, 2018

purpose other than to evaluate and process the subrogation claim, or (2) disclose or share the customer information we provide for any purpose other than to evaluate and process the subrogation claim.

If you have any questions, please contact us.

Sincerely,

Asia Kerr Claim Specialist (855) 341-8184

State Farm Mutual Automobile Insurance Company



February 19, 2018

City Of Sheboygan 828 Center Ave Ste 100 Sheboygan WI 53081-4442 State Farm Claims PO Box 52250 Phoenix AZ 85072-2250

RE:

Claim Number:

49-2945-S88

Date of Loss:

02/11/2018

Our Insured:

Robert Littlefield

To Whom It May Concern:

We have been advised you were involved in an accident with our insured. The information we have been provided indicates you may be responsible for this accident.

Please accept this letter as notice of our subrogation rights. We will be looking to you or your insurance company for reimbursement.

If you have insurance, please call us or complete and return the following in the enclosed envelope.

Insurance Company:	
Address:	
Telephone Number:	
Policy Number:	
Claim Number:	
Agent's Name:	
Agent's Telephone Number:	

If you were not insured at the time of the accident, please let us know. Once we have made all payments for this claim we will contact you for reimbursement. If you are unable to pay the full amount at once, we can set up a monthly payment plan.

49-2945-S88 Page 2 February 19, 2018

Sincerely,

Jessica Genet Claim Associate (855) 341-8184

State Farm Mutual Automobile Insurance Company

Enclosure(s): Return Envelope

cc: **CARBON COPY**

PS: **PS**



February 28, 2018

City Of Sheboygan-City Clerk's Office 828 Center Ave Ste 100 Sheboygan WI 53081-4442 Subrogation Services PO Box 106172 Atlanta GA 30348-6172

RE: Claim Number:

Our Insured:
Date of Loss:
Your Insured:
Your Insured Driver:

Robert Littlefield February 11, 2018 City Of Sheboygan David Michael Smith

49-2945-S88

Your Claim Number: Unknown Your Policy Number: Unknown Loss Location: S 12th St

Sheboygan, WI

To Whom It May Concern:

We have been informed you are the liability carrier for the party involved in this loss with our insured. Our investigation indicates your insured is responsible for this claim. Therefore, we are seeking recovery from you. This letter is to notify you of our subrogation claim and request your cooperation in settling this matter.

To assist you in your review, here is a breakdown of the amounts State Farm® paid by Cause of Loss:

041/045 - Uninsured Motorist Bl	\$0
042 - Uninsured Motorist PD	\$ 0
300 series/400 - Comp/Collision	\$72.22
501 - Rental/Loss of Use	\$ 0
600/050 - Med Pay/ PIP	\$ 0
Other	\$ 0
Salvage Recovery	\$ 0
Amount State Farm Paid	\$72.22
Insured Deductible	\$500.00
Total Claim Amount	\$572.22

Based on the assessment of liability between the parties, State Farm Mutual Automobile Insurance Company is seeking 100% of the Total Claim Amount listed above. The amount payable to State Farm Mutual Automobile Insurance Company for this loss is \$572.22.

49-2945-S88 Page 2 February 28, 2018

Facts of Loss:

Your vehicle struck our insureds parked vehicle.

Please remit payment of this claim, or contact us to discuss settlement. Include our claim number on the payment. If you reimburse our insured's deductible directly, please advise us at time of payment. Thank you for your cooperation.

If you have any questions or need additional information, please call me at the number listed below. If I am not available, any other member of my team may assist you.

In order to assist you in evaluating and processing the subrogation claim we are asserting, we may provide nonpublic personal information about our customer. We are sharing this information to effect, administer, or enforce a transaction authorized by the consumer. However, you are neither authorized nor permitted to: (1) use the customer information we provided for any purpose other than to evaluate and process the subrogation claim, or (2) disclose or share the customer information we provide for any purpose other than to evaluate and process the subrogation claim.

Sincerell

Kassi Wooton Claim Associate

(877) 787-8276 Ext. 6156926941

Fax: (866) 231-9276

State Farm Mutual Automobile Insurance Company

Enclosure(s)

PS: 7017 3380 0001 1315 1685

. !	DATE	RECEIVED	3	5	18	
15.5						

RECEIVED BY

NW

CLAIM NO.

36-17 33-17

CITY OF SHEBOYGAN NOTICE OF DAMAGE OR INJURY

INSTRUCTIONS: TYPE OR PRINT IN BLACK INK

MAR 5'18 AM11:21

- 1. Notice of death, injury to persons or to property must be filed not later than 120 days after the occurrence.
- 2. Attach and sign additional supportive sheets, if necessary.
- 3. This notice form must be signed and filed with the Office of the City Clerk.

4.	TWO ESTIMATES MUST BE ATTACHED IF YOU ARE CLAIMING DAMAGE TO A VEHICLE.
1.	Name of Claimant: State Farm Ins. a s 0 Robert Little field
2.	Home address of Claimant: PO Box 106173 Atlanta 6A 30348
3.	Home phone number: 615-62-6941
4.	Business address and phone number of Claimant: Same as about
5.	When did damage or injury occur? (date, time of day) 2 11/18; 4.30 PM
6.	Where did damage or injury occur? (give full description)
	S. 12th St. Shebygan, W1
7.	How did damage or injury occur? (give full description) Your vehicle hit our insureds
	parked vehicle.
8.	If the basis of liability is alleged to be an act or omission of a City officer or employee, complete the following:
	(a) Name of such officer or employee, if known: David Michael Smith
	(b) Claimant's statement of the basis of such liability: City vehicle struck
	parked vehicle
9.	If the basis of liability is alleged to be a dangerous condition of public property, complete the following:
	(a) Public property alleged to be dangerous:
	(b) Claimant's statement of basis for such liability:
	101 0200000 0 00000000 0 00000000000000

time. (If there were no injurie	An int	
1. Name and address of any other p	erson injured: PA	
2. Damage estimate: (You are not	bound by the amounts provide	nd here.)
Auto:	s 572.22	
Property:	\$	
Personal injury:	\$	
Other: (Specify below	\$	
TOTAL	\$ 572.22	
Make: Toyota Model: H	es, doctors and hospitals:	Mileage: الم
OR ALL ACCIDENT NOTICES, COMPLETS AMES OF ALL STREETS, HOUSE NUMBER IF APPLICABLE), WHICH IS CLAIMANT OTE: If diagrams below do not fit	S, LOCATION OF VEHICLES, INI VEHICLE, LOCATION OF INDIVI	DICATING WHICH IS CITY VEHIC DUALS, ETC.
7/	FOR OTHER ACCIDENTS	
CURB	SIDEWALK	
	PARKWAY SIDEWALK	CURB
SIGNATURE OF CLAIMANT	also,	KA DATE 2 28 18

RECEIVED BY
CLAIM NO. $36+733-17$
MAR 5'18 AM11:21
Auto \$ 572.22
Property \$
Personal Injury \$
Other (Specify below) \$
\$ 572.22
INVOICES, ESTIMATES, ETC.
E TO FILE A FALSE CLAIM. 943.395)
against the City of Sheboygan bed in the Notice of Damage or orm of money damages in the total
DATE: 2/28/18 A 30348

MAIL TO: CLERK'S OFFICE 828 CENTER AVE #100 SHEBOYGAN WI 53081

KOLOSSO COLLISION & DETAIL 3000 W. WISCONSIN AVE. APPLETON, WI 54914

PHONE: (920) 738-3699 FAX: (920) 738-3690

FEDERAL ID 39-1208505

*** FINAL BILL ***

02/13/2018 08:34 AM

Owner: Address: City State Zip: ROBERT LITTLEFIELD 317 HIDDEN RIDGES CT

COMBINED LCKS, WI 54113-1338

Home/Day: Home/Evening: (920)423-3737 (920)423-3737

Control Information

Claim #: 49-2945-S8801

Loss Date/Time: 02/11/2018 06:00 AM

Deductible: \$500.00

Ins. Company: State Farm

Insured: ROBERT LITTLEFIELD

Address:

Home/Day: (920)423-3737 Home/Evening: (920)423-3737

Loss Type: Collision

Claim Rep: Prop E T1 CS Team

Address:

Work/Day: (855)341-8184

Work/Day: (920)738-3699x Home/Evening: (920)738-3666x

FAX: (920)738-3690x

Inspection Type: Select Service

Contact:

Inspection

Inspection Date: 02/12/2018 08:27 AM

Inspection Location: KOLOSSO COLLISION CENTER

Address: 3000 W. WISCONSIN AVE.

City State Zip: APPLETON, WI 54914

Email: bodyshop@kolossotoyota.com

Primary Impact: Left Side

Driveable: Yes

Assigned Date/Time: First Contact Date/Time: Secondary Impact: **Rental Assisted:**

Insured Policy #:

Received Date/Time: 02/13/2018 08:07 AM Appointment Date/Time: 02/13/2018 06:00 AM

Appraiser Name: Robert Femal

Appraiser License #:

Repairer: Address: **KOLOSSO COLLISION CENTER** 3000 W. WISCONSIN AVE.

City State Zip:

APPLETON, WI 54914

Work/Day:

(920)738-3699

02/17/2018 09:51 AM

Page 1 of 4

Home/Evening:

(920)738-3666

FAX: Email: (920)738-3690

bodyshop@kolossotovota.com

Repair Start Date/Time: 02/14/2018 09:50 AM Repair Complete Date/Time: 02/14/2018 09:50 AM Target Complete Date/Time: 02/14/2018 09:50 AM Vehicle Drop Off Date/Time: 02/14/2018 09:49 AM Vehicle Pick Up Date/Time: 02/14/2018 09:50 AM

Days To Repair: 1

Vehicle

2017 Toyota Highlander Limited 4 DR Wagon 6cyl Gasoline 3.5 8-Speed Automatic

Lic.Plate: 223DLF

Lic Expire:

Prod Date: 03/2017 Veh Insp#:

Condition:

Ext. Color: BLIZZARD PRL TRICOAT Ext. Refinish: Three-Stage User Defined

Ext. Paint Code: 70

Lic State: WI

VIN: 5TDDZRFH6HS407810

Mileage: 7,504 Mileage Type: Actual Code: Y6552C

Int. Color:

Int. Refinish: Two-Stage

Int. Trim Code:

Options

1st Row LCD Monitor(s)

4-Wheel Drive

Auto Headlamp Control Auxiliary Audio Input Camper/Towing Package

Chromed Alloy Wheels

Cruise Control Digital Signal Processor **Dual Air Conditioning** Dual Zone Auto A/C Flip-Up Liftgate Window Halogen Headlights Heated/Cooled Frt Seats Illuminated Visor Mirror

Keyless Access System Leather Seats Lighted Entry System Mud/Splash Guards **Power Brakes**

Pwr Driver Lumbar Supp Rear Side Wndw Sunshades Rear Window Defroster Reverse Sensing System

Side Airbags

Power Windows

Stra Wheel Radio Control Third Seat (trucks) **Touch Screen Display**

USB Audio Input(s)

2nd Row Head Airbags

AM/FM CD Player **Automatic Dimming Mirror**

Black Grille Carpeting

Color-Keyed Bumper(s) **Daytime Running Lights**

Driver Information Sys Dual Airbags

Elect. Stability Control Foa Lights

Head Airbags High Definition Radio Intermittent Wipers Keyless Entry System Leather Shift Knob MP3 Decoder

Navigation System Power Liftgate Privacy Glass

Rear Collisn Mitigation

Rear Spoiler

Rear Window Wiper/Washer

Roof Rails

SiriusXM Satellite Radio

Tachometer

Tilt & Telescopic Steer **Traction Control System**

Wireless Audio Streaming

3rd Row Head Airbags

Anti-Lock Brakes **Automatic Power Locks Blind Spot Sensor**

Center Console Compact Spare Tire

Digital Clock

Driver Seat Memory Dual Power Seats Electric Steering Garage Door Opener Heated W/S Wiper Washers

IPOD Control JBL Sound System Keyless Ignition System Leather Steering Wheel Mirror(s) Memory Overhead Console **Power Moonroof**

Pwr Accessory Outlet(s)

Rear Heater Rear View Camera

Rem Trunk-L/Gate Release Second Row Bucket Seats Split Folding Rear Seat Theft Deterrent System Tire Pressure Monitor **Trip Computer**

Wireless Phone Connect

Damages

Line Op

Guide

MC Description

MFR.Part No.

Price

ADJ% B%

Hours

R

02/17/2018 09:51 AM

Page 2 of 4

Front Do⊍rs 1 E 266 2 E 1584 2 Items	# = 01, 49 Housing,		DE282 \$41	73.44 19.33*		0.2	SM SM
	MC	Message					
	01 49	CALL DEALER FOR EXAUNPRINTED ALTERNAT					
Estimate Total & Entr	ies						
Gross Parts Parts & Material Total Tax on Parts & Materia	l	@ 5	.000%	\$492.77	\$492.77 \$24.64		
Labor	Rate	Replace Repair Hrs Hrs	Total Hrs				
Sheet Metal (SM) Mech/Elec (ME) Frame (FR) Refinish (RF)	\$58.00 \$58.00 \$70.00 \$58.00)	0.9	\$52.20			
Labor Total		G 5 000%	0.9 Hours		\$52.20		
Tax on Labor Gross Total Less: Deductible		@ 5.000%		\$2.61	\$572.22 \$500.00-		

Register online to check the status of your claim and stay connected with State Farm®. To register, go to statefarm.com and select Check the Status of a Claim. If you are already registered, thank you!

Alternate Parts Y/01/00/00/01/00 CUM 01/00/00/01/00 Zip Code: 54914 Geo 54914 Rate Name Default

Audatex Estimating 8.0.414 ES 02/17/2018 09:51 AM REL 8.0.414 DT 01/01/2018 DB 02/15/2018 © 2018 Audatex North America, Inc.

THIS ESTIMATE HAS BEEN PREPARED BASED ON THE USE OF ONE OR MORE REPLACEMENT PARTS SUPPLIED BY A SOURCE OTHER THAN THE MANUFACTURER OF YOUR MOTOR VEHICLE. WARRANTIES APPLICABLE TO THESE REPLACEMENT PARTS ARE PROVIDED BY THE MANUFACTURER OR DISTRIBUTOR OF THE REPLACEMENT PARTS RATHER THAN BY THE MANUFACTURER OF YOUR MOTOR VEHICLE.

02/17/2018 09:51 AM

Op Codes

= User-Entered Value

NG = Replace NAGS

UE = Replace OE Surplus

EU = RECYCLED PART

UM= REMAN/REBUILT PART

UC = RECOND PART

N = ADDITIONAL OPERATION

IT = Partial Repair

P = Check

^ = Labor Matches System Assigned Rates E = New Part

EC = ** NON-OEM PART

ET = Partial Replace Labor

TE = Partial Replace Price L = Refinish

TT = Two-Tone

BR = Blend Refinish

CG= Chipguard

RP = RP-RELATED PRIOR

OE = Replace PXN OE Srpls

EP = ** NON-OEM PART

PM= REMAN/REBUILT PART

PC = RECOND PART

SB = Sublet Repair

I = Repair

RI = R & I Assembly



This report contains proprietary information of Audatex and may not be disclosed to any third party (other than the insured, claimant and others on a need to know basis in order to effectuate the claims process) without Audatex's prior written consent.


© 2018 Audatex North America, Inc.


AUDATEX is a trademark owned by Audatex North America, Inc. All rights reserved.




































697274471

Wisconsin Motor Vehicle Accident Report MV4000e 01/2005

G7L0C3B01M

Page 1 of 4

٩K	20	1	1	

		Reportable Accid	ent	On E	mergen	су	Amende	∍d	G7L0C3		mber	Docu	o tnemu	verride Number
		Agency Accident Number			 -		lice Numbe 8-02860	f I				·		
		4 - Accident Date	—Т	5 - Time of /	Accident (I	l	16) 6-	Total L	Jnits '	7 - Total I	njured	8 - Tol	tal Killed	
		02/11/2018		1617 **********	e e e e e e e e e e e e e e e e e e e		2	88888	********	See See See	373-AC		SKSSSS	i i i i i i i i i i i i i i i i i i i
860		SHEBOYCAN 58		HEBOYO	N N	OUY					NON	NIER	SECTI	in .
C18-02860			On Street	Name				1	l4 - Bus∕Frn	1/Rmp	15 - Est 315	. Dist	FVM:	15 - Hwy. Dir SOUTH
	Ž	16 - Fr/At Hwy No. 16 -	From/At	Street Name		 .			16 - B	usiness/F	rontage/l	Ramp		
POLICE#	ATIC	1	HLAND 17 - Struct	AVE ture Number	12	- Latitude				13 -	Longitud	e.		
POL	RM/				43	.728894					719704			
	GENERAL INFORMATION	80 - First Harmful Event PARKED MOTOR VE	HICLE				93 - Man SIDESV		SAME DI	RECTIO	ON			•
	¥∟ }	112 - Access Control NO CONTROL		13 - Road Cu TRAIGHT	rvature	113 - Ro	ad Terrain /FLAT		urface Type		INOUS	1 - 2		
	ER/	115 - Traffic Way												
	ŠËN	NOT-PHYSICALLY-D 117 - Relation To Roadwa		-(2-WAY-1)	RAFFIC									
		ON-ROADWAY	<i>,</i>								_			
		114 - Light Condition DAYLIGHT			6 - Road S NOW/SL	Suiface Co USH	ndition		118 - We					
		9 Hit and Run	Govern	ment Prop	erty-	9 Fire	9 1 P	hotos	Taken	9 T	railer o	r Tow	ed	
# 1	;	9			9	1 9						9		
ACCIDENT#		Truck, Bus, or Ha	zardou	s Materials	· L		Spillage		Constru	etion Zo			ames Numbe	Exchanged
ACC		Supplemental Re	ports	Wit	ness Sta	atements		Meas	urement	s Taken				
		Operator/Pedestr	ian											
		Unit Status					st Harmful E		Collision Wi	ith		Dir Of 1	Travel	24 - Speed Limit 25
		36 - Operating as Classific	ed	37 - End	orsement				35		· C	!-!		Makinia
		B G29- Davers License Num	bereit	e e e e e e e e e e e e e e e e e e e		(206×814	A CONTRACT	xpiteti	no Venos			•		Vehicle
		S580 (738) 28803			7051	NIE.	2024 First No.	ha e			7			
		25 Operator/Redesidate SMITH:	es yan			Í	AVID					/ICHA		25 Bulloma
		32 - Date Of Birth 08/08/1981		33 - Sex M							All Pills	33.00.00		
		26 - Address Street & Nu										2	6 - PO E	Jox.
	N 01	320 N WISCONSIN D	к ——–				27 - S	tate I	27:- Zip C	ode	- 1	28 - Tel	ephone	Number
	RAB	SHEBOYGAN					WI		53083	_		920-56	55-3220	
	STI	39 - Seat Position FRONT-SEAT-LEFT								Equipmen ER-BEL		-LAP	BELT-USED	
	EDE	38 - Injury Severity N - NO APPARENT IN			41 - Airt	ag EPLOYI	ED.		Ejected	ED		44	Medica	Transport
	OPERATOR/PEDESTRIA	43 - Trapped/Extricated		92 - Pe	destrian L	ocation	92 -		Itian Action			1		
	ATC	NOT-TRAPPED 119 - What Driver Was Do	oina			120 - Tra	fic Control					62 - N	lo. of Ci	ations Issued
	ER	GOING-STRAIGHT				NO-COI	NTROL							
	Ö	64 - 1st Statute No.	64 - 2nd	l Statute No.	1	64 - 3rd St	atyte No.		64 - 4th	Statute N	D .	64	- 5th St	atute No.
		122 - Driver Factors NOT-APPLICABLE		-		_								
		88 - Driver or Pedestrian 0	Cond	89 - Subsi	ance Pres	sence								
		APPEARED NORMAI			R-ALCO	HOL-NO	R-DRUG	S-PRI						
		90 - Alcohol Test TEST NOT GIVEN			90 - Ā	icohol Con	lent		91 - Drug TEST-I	g Test NOT-GIV	/EN			

Risk Solutions (A1) 2/16/2018 11:38:50 AM PAGE 3/005 Fax Server

697274471

A6 - Company Name SHEBOYGAN CITY OF			r Vehicle 4V4000e 01/200		7L0C3B01	IM				Pag	e 2	of 4	
Vehicle Vehi		91 - Drugs F	Reported										
21 - Unit Type		124 - Highw	ray Factors										
21 - Unit Type		Vehicle											
Section State Section Sectio			pe										- Total Oc
30			Edic Number		TX PIAISTYPS: 15				65 L 65	- Vehicle are nigh	端砂湖	#ucr.	****
State Stat		50 - Year	51 - Make	· N		WF				TWDAAR95.	1032595		arks lo Im
NONE Vehicle Towed Due To Damage OPERATOR	IICLE 01	94 - Vehicle	Damage	l									
Vehicle Owner 123 - Vehicle Owner 155	VE		Of Damage		ehicle Towed	Due To	Dama	ae			Ву		
Vehicle Owner Vehicle Owner Same As Operator		123 - Vehici						<u> </u>					
45 Vehicle Owner Same As Operator 46 - Vehicle Owner Last Name 46 - First Name 46 - Middle Initial 46 - Suffix Date Of E													
Vehicle Owner Same As Operator 46 - Vehicle Owner Last Name 46 - First Name 46 - Middle Initial 46 - Suffix Date Of E	—	Vehicle (Owner										
46 - Vehicle Owner Last Name			la Gumar Sama	One									
SHEBOYGAN STATE	2]		Ha Oper		rst Name			4	6 - Middle Initial	46 · Sı	uffix	Date Of E
SHEBOYGAN STATE	VNER	46 - Company Name											
SHEBOYGAN STATE	HO	47 - Address Street & Number 47 - PO Box											
Insurance	۶	48 - City							Code		l9 - Telept	hone Nu	mber
CITY OF SHEBOYGAN 61 - Policy Holder Last Name 61 - Policy Holder Company SHEBOYGAN CITY OF School Bus Bus Travelling to/from School Name To From School District Contracted With Operator/Pedestrian Unit Status L - LEGALLY PARKED 36 - Operating as Classified 37 - Endorsements 81 - Most Harmful Event: Collision With MOTOR VEHICLE IN TRANSPORT 36 - Operating as Classified 37 - Endorsements 36 - Operating Commercial Motor Vehicle 28 - Fig. Name 29 - Operating Commercial Motor Vehicle 29 - Operating School Research 20 - Operating Commercial Motor Vehicle 21 - Date Of Birth 32 - Date Of Birth 33 - Sez		Insuranc	e							L			
School Bus Substray				ıy							Holder S	Same A	s Owne
School Bus Bus Travelling to/from School Name Body Make Seating Comparing Contracted With Operator/Pedestrian Unit Status L - LEGALLY PARKED 81 - Most Harmful Event: Collision With MOTOR VEHICLE IN TRANSPORT 23 - Dir Of Travel 24 - S 25 36 - Operating as Classified 37 - Endorsements 35 Operating Commercial Motor Vehicle Contracted Motor Vehicle Contracted With MOTOR VEHICLE IN TRANSPORT 25 Operating Commercial Motor Vehicle Contracted With MOTOR VEHICLE IN TRANSPORT 25 Operating Commercial Motor Vehicle Contracted With MOTOR VEHICLE IN TRANSPORT 25 Operating Commercial Motor Vehicle Contracted With MOTOR VEHICLE IN TRANSPORT 25 Operating Commercial Motor Vehicle Contracted With MOTOR VEHICLE IN TRANSPORT 25 Operating Commercial Motor Vehicle Contracted With MOTOR VEHICLE IN TRANSPORT 25 Operating Commercial Motor Vehicle Contracted With MOTOR VEHICLE IN TRANSPORT 25 Operating Commercial Motor Vehicle Contracted With MOTOR VEHICLE IN TRANSPORT 25 Operating Commercial Motor Vehicle Contracted With MOTOR VEHICLE IN TRANSPORT 25 Operating Commercial Motor Vehicle Contracted With MOTOR VEHICLE IN TRANSPORT 25 Operating Commercial Motor Vehicle Contracted With MOTOR VEHICLE IN TRANSPORT 25 Operating Commercial Motor Vehicle Contracted With MOTOR VEHICLE IN TRANSPORT 25 Operating Commercial Motor Vehicle Contracted With MOTOR VEHICLE IN TRANSPORT 25 Operating Commercial Motor Vehicle Contracted With MOTOR VEHICLE IN TRANSPORT 25 Operating Commercial Motor Vehicle Contracted With MOTOR VEHICLE IN TRANSPORT 25 Operating Commercial Motor Vehicle Contracted With MOTOR VEHICLE IN TRANSPORT 25 Operating Commercial Motor Vehicle Contracted With MOTOR VEHICLE IN TRANSPORT 25 Operating Commercial Motor Vehicle Contracted With MOTOR VEHICLE IN TRANSPORT 25 Operating Commercial Motor Vehicle Contracted With MOTOR VEHICLE IN TRANSPORT 25 Operating Commercial Motor Vehicle Contracted With MOTOR VEHICLE IN TRANSPORT 25 Operating Commercial Motor Vehicle Contracted With MOTOR VEHICLE IN TRANSPORT 25 Operating Contracted With MOTO	5 01	61 - Policy I	Holder Last Name				61 - Pol	licy Holds	er First Na	me			
Bus Travelling to/from School Name Seating Commercial Motor Vehicle In Transport School District Contracted With Operator/Pedestrian Unit Status L - LEGALLY PARKED 81 - Most Harmful Event: Collision With MOTOR VEHICLE IN TRANSPORT 23 - Dir Of Travel 24 - S 25 - Operating as Classified 37 - Endorsements 35 - Operating Commercial Motor Vehicle Post Status 15 - Operating Commercial Motor Vehicle Post Status 16 - Operating Commercial Motor Vehicle Post Status 17 - Endorsements 26 - Operating Commercial Motor Vehicle Post Status 17 - Endorsements 27 - Operating Commercial Motor Vehicle Post Status 17 - Endorsements 28 - Operating Commercial Motor Vehicle Post Status 17 - Endorsements 29 - First Name 29 - First Name 29 - First Name 29 - First Name 29 - Operating Commercial Motor Vehicle Post Status 17 - Operating Commercial Motor Vehicle Post	=												
Operator/Pedestrian Unit Status L - LEGALLY PARKED 36 - Operating as Classified 37 - Endorsements 35 Operating Commercial Motor Vehicle 20 Dition as Classified 37 - Endorsements 28 Fig. Value 29 Fig. Value 32 - Date Of Birth 33 - Sex		School F	3us									_	_
Operator/Pedestrian Unit Status L - LEGALLY PARKED 36 - Operating as Classified 37 - Endorsements 36 - Operating Commercial Motor Vehicle 29 - Dividia Status Humbs 23 - Dir Of Travel 24 - S 25 - Operating Commercial Motor Vehicle 26 - Operating Commercial Motor Vehicle 27 - Operating Commercial Motor Vehicle 28 - Operating Commercial Motor Vehicle 29 - Fig. Natura 29 - Operating Commercial Motor Vehicle 26 - Operating Commercial Motor Vehicle 27 - Operating Commercial Motor Vehicle 28 - Operating Commercial Motor Vehicle 29 - Fig. Natura 29 - Operating Commercial Motor Vehicle 29 - Operating Commercial Motor Vehicle 20 - Operating Commercial Motor Vehicle 21 - Operating Commercial Motor Vehicle 22 - Operating Commercial Motor Vehicle 23 - Date Of Birth 33 - Sex	S 01	<u>ि</u> ७ (From	_					E	Body Make			Seating C
Unit Status L - LEGALLY PARKED 81 - Most Harmful Event: Collision With L - LEGALLY PARKED 36 - Operating as Classified 37 - Endorsements 36 - Operating Commercial Motor Vehicle 29 - Direct Science Number 29 - Operating Commercial Motor Vehicle 29 - First Name 20 - First Name 20 - Date Of Birth 33 - Sex	ä	School Distr	ncl Contracted With										
L - LEGALLY PARKED 36 - Operating as Classified 37 - Endorsements 36 - Operating Commercial Motor Vehic 26 - Operating Commercial Motor Vehic 26 - Operating Commercial Motor Vehic 27 - Operating Commercial Motor Vehic 28 - Operating Commercial Motor Vehic 29 - Operating Commercial Motor Vehic 20 - Operating Commercial Motor Vehic 21 - Operating Commercial Motor Vehic 22 - Operating Commercial Motor Vehic 23 - Operating Commercial Motor Vehic 24 - Operating Commercial Motor Vehic 25 - Operating Commercial Motor Vehic 26 - Operating Commercial Motor Vehic 27 - Operating Commercial Motor Vehic 28 - Operating Commercial Motor Vehic 29 - Operating Commercial Motor Vehic 20 - Operating Commercial Motor Vehic 20 - Operating Commercial Motor Vehic 26 - Operating Commercial Motor Vehic 27 - Operating Commercial Motor Vehic 28 - Operating Commercial Motor Vehic 29 - Operating Commercial Motor Vehic 20 - Operating Commercial Motor Vehic 20 - Operating Commercial Motor Vehic 21 - Operating Commercial Motor Vehic 22 - Operating Commercial Motor Vehic 23 - Operating Commercial Motor Vehic 24 - Operating Commercial Motor Vehic 25 - Operating Commercial Motor Vehic 26 - Operating Commercial Motor Vehic 27 - Operating Commercial Motor Vehic 28 - Operating Commercial Motor Vehic 29 - Operating Commercial Motor Vehic 20 - Operating Commercial Motor Vehic 20 - Operating Commercial Motor Vehic 26 - Operating Commercial Motor Vehic 27 - Operating Commercial Motor Vehic 28 - Operating Commercial Motor Vehic 29 - Operating Commercial Motor Vehic 20 - Operating Commercial Motor Vehic 20 - Operating Commercial Motor Vehic 20 - Operating Commercial Motor Vehic 27 - Operating Commercial Motor Vehic 28 - Operating Commercial Motor Vehic 29 - Operating Commercial Motor Vehic 20 - Operating Commercial Motor Vehic 27 - Operating Commercial Motor Vehic 28 - Operating Commercial M						,			<u> </u>				-
Operating Commercial Motor Vehic 26: Diver Enginee Number 28: State 1: 3. Eagureum Year. 27: Operating Commercial Motor Vehic 28: Fig. Name 28: Apprentice of State 28: Mingle High 26: Apprentice 28:		L - LEGA	LLY PARKED		2 5-1-1-1	мото			N TRAN		23 - Dir C)f Travei	
20 F/s Nature Committee Print 75 32 - Date Of Birth 33 - Sex					/ - Endotsements	;			_				r Vehic
32 - Date Of Birth 33 - Sex						730° SU						10.0	
							History	Name			200 M	little mi	10) ± 725 13 1 2 1
					iex								

697274471

Wisconsin Motor Vehicle G7L0C3B01M Accident Report MV4000e 01/2005

Page 3 of 4

PK201	

	27 - City						27 - 2	Zip Code	28 · T	elebijone Numbe	3 f
(IAN 02	39 - Seat Position						.L.,,,,,,	40 - Safety Ed	ulpment		
	38 - Injury Severity 41 - Air					42	2 - Ejecte	ed 44 Medical Trai			neno ri
	43 - Trapped/Extricated	92 - Pedestria	an Locat	tion	92 - Ped	estrián A	ction		Manical III	iishort	
	119 - What Driver Was Doing			120) - Traffic Co	ntrol			62 - No. of Citations Issued		
STR	LEGALLY-PARKED 64 - 1st Statute No. 64 - 2nd Statute No.				NO-CONTROL					4 - 5th Statute N	· In
OPERATOR/PEDESTRIAN			3rd Statute No. 64 - 4th Statute No.					- Still Statute IV			
	122 - Driver Factors 88 - Driver or Pedestrian Cond	89 - Substance F	Presenc	rg.							
ᡖ	00. 11. 12. 1	1	NEITHER-AL			RUGS-PF		<u> </u>			
	90 - Alcohol Test		90	- Alcoho	ol Content		91.	Drug Test			
	91 - Drugs Reported 124 - Highway Factors										
	Vehicle 21 - Unit Type AUTOMOBILE				Vehicle Type PASSENG					22 - Total C	Occupants
	56 LOGAGE Paur Miniber 77 Pale Type 1 58 Spale TABLE OF YAR SE TABLES OF THE CONTROL OF THE CONT							nuer			
		- L-N 3		71 70 3							5.00 July 1
_	235BEF 50 - Year 51 - Make 2017 TOYT	34 17 5	52 - Mocel HIGHLAN			Body Style		54 · Color		- Skidmarks to I	mpacl (Ft)
HICLE 02	50 - Year 51 - Make		52 - Mocel		53 -						mpaci (Ft)·
VEHICLE 02	50 - Year 51 - Make 70YT 94 - Vehicle Darmage	96	52 - Mocel HIGHLAN	DER	53 · UT	Body Style			100		mpaci (Fl)·
	50 - Year 2017 51 - Meke TOYT 94 - Vehicle Damage MIDDLE DRIVER SIDE 95 - Extent Of Damage	96	52 - Mocel	DER	53 · UT	Body Style		54 - Cotor	100		mpaci (Ft)-
	50 - Year 2017 51 - Meke TOYT 94 - Vehicle Darnage MIDDLE DRIVER SIDE 95 - Extent Of Darnage MINOR 123 - Vehicle Factors	96	52 - Mocel HIGHLAN	DER	53 · UT	Body Style		54 - Cotor	100		mpaci (Ft)-
VEHICLE	50 - Year 2017 51 - Meke 2017 TOYT 94 - Vehicle Damage MIDDLE DRIVER SIDE 95 - Extent Of Damage MINOR 123 - Vehicle Factors NOT-APPLICABLE Vehicle Owner	96	52 - Mocel HIGHLAN	DER	53 · UT	Body Style		54 - Cotor	100		mpaci (Ft)-
02 VEHICLE	50 - Year 2017 51 - Make 2017 TOYT 94 - Vehicle Damage MIDDLE DRIVER SIDE 95 - Extent Of Damage MINOR 123 - Vehicle Factors NOT-APPLICABLE Vehicle Owner 45 Vehicle Owner Same 46 - Vehicle Owner Last Name	96	52 - Mocel HIGHLAN Vehicle Tow	ed Due	e To Dam	Body Style		54 · Color shicle Removed	100	- Skidmarks to i	Birth
02 VEHICLE	50 - Year 2017 51 - Meke 2017 TOYT 94 - Vehicle Darnage MIDDLE DRIVER SIDE 95 - Extent Of Darnage MINOR 123 - Vehicle Factors NOT-APPLICABLE Vehicle Owner 45 Vehicle Owner Same A	96	52 - Mocel HIGHLAN Vehicle Tow	DER	e To Dam	Body Style		54 · Color	100	- Skidmarks to I	Birth
EH OWNER 02	50 - Year 2017 51 - Meke 2017 TOYT 94 - Vehicle Darnage MIDDLE DRIVER SIDE 95 - Extent Of Darnage MINOR 123 - Vehicle Factors NOT-APPLICABLE Vehicle Owner 45 Vehicle Owner Same A LITTLEFIELD	96	52 - Mocel HIGHLAN Vehicle Tow	ed Due	e To Dam	age		54 · Color shicle Removed	100	- Skidmarks to i	Birth
02 VEHICLE	50 - Year 2017 51 - Meke 2017 TOYT 94 - Vehicle Damage MIDDLE DRIVER SIDE 95 - Extent Of Damage MINOR 123 - Vehicle Factors NOT-APPLICABLE Vehicle Owner 45 Vehicle Owner Last Name LITTLEFIELD 46 - Company Name 47 - Address Street & Number	96	52 - Mocel HIGHLAN Vehicle Tow	ed Due	e To Dam	age	97 - Vo	54 · Color shicle Removed	By 46 - Su	- Skidmarks to I	Birth
EH OWNER 02	50 - Year 2017 51 - Make 2017 TOYT 94 - Vehicle Damage MIDDLE DRIVER SIDE 95 - Extent Of Damage MINOR 123 - Vehicle Factors NOT-APPLICABLE Vehicle Owner 45 Vehicle Owner Last Name LITTLEFIELD 46 - Company Name 47 - Address Street & Number 317 HIDDEN RIDGES CT 48 - City	96	52 - Mocel HIGHLAN Vehicle Tow	ed Due	e To Dam	age 47 - F	97 - Vo	54 · Color shicle Removed	By 46 - Su	- Skidmarks to I	Birth
VEH OWNER 02	50 - Year 2017 51 - Meke 2017 TOYT 94 - Vehicle Darnage MIDDLE DRIVER SIDE 95 - Extent Of Darnage MINOR 123 - Vehicle Factors NOT-APPLICABLE Vehicle Owner Same A 46 - Vehicle Owner Last Name LITTLEFIELD 46 - Company Name 47 - Address Street & Number 317 HIDDEN RIDGES CT 48 - City COMBINED LOCKS	96 As Op	52 - Mocel HIGHLAN Vehicle Tow Derator 46	ed Due	e To Dam	age 47 - F	97 - Vo	54 - Color shicte Removed 45 - Middle Initi W	By 46 - Su 49 - Teleph 920-423-	- Skidmarks to I	Birth 939
EH OWNER 02	50 - Year 2017 51 - Meke 2017 TOYT 94 - Vehicle Darnage MIDDLE DRIVER SIDE 95 - Extent Of Darnage MINOR 123 - Vehicle Factors NOT-APPLICABLE Vehicle Owner Same A 46 - Vehicle Owner Last Name LITTLEFIELD 46 - Company Name 47 - Address Street & Number 317 HIDDEN RIDGES CT 48 - City COMBINED LOCKS Insurance 63 - Liability Insurance Compan	96 As Op	52 - Mocel HIGHLAN Vehicle Tow Derator 46	ed Due	e To Dam	age 47 - F 48 - Zit 54113	97 - Ve	46 - Middle Init W	By 46 - Su 49 - Teleph 920-423-	one Number	Birth 939

Risk Solutions (A1) 2/16/2018 11:38:50 AM PAGE 5/005 Fax Server

697274471

Wisconsin Motor Vehicle Accident Report MV4000e 01/2005

G7L0C3B01M

Page 4 of 4

PK2011

S	c	h	a	٥	R	11	8

3 02	Bus Travelling toffrom To From	School Name	Body Make	Seating Capacity
BUS	School District Contracte	d With		

	Diagram and Narrative
	105 - PHQTOS BY
TIVE	
DIAGRAM AND NARRATIVE	
D NA	
AN	
RAN	
JAG	
	UNIT 2 WAS LEGALLY PARKED FACING SOUTH. DIRECTLY IN FRONT OF 2328 S 12TH.ST. UNIT 2 WAS HEADING SOUTH ON S 12TH ST.
	APPROACHING UNIT 2. WHEN UNIT 1 GOT CLOSE TO UNIT 2, IT GOT TOO CLOSE AND THE PLOW BLADE STRUCK THE DRIVER SIDE MIRROR OF UNIT 2. #405

Officer Information

LION	125 - Officer Last Name INGER			125 - First Name 125 - Middle BRIAN			e Initial	131 - Officer ID 405	
	129 - Law Enforcement Agency N 5961	- Law Enforcement Agend EBOYGAN POLICE D	ement.Agency Name						
INFORMATION	126 - Law Enforcement Agency Address Street & Number 1315 N 23RD ST								
NFO	127 - City SHEBOYGAN		127 - Slate WI		127 - Zip Code 53081		328 - Telephone Number 920-459-3333		
ER	132 - Date Notified 133 - 02/11/2018 1617				134 - Time Arrived (Military Time) 1618			135 - Date Of Report 02/11/2018	
OFFIC	Agency Accident Number	Police C18-0	Number 02860	19 - Special Study					
J	18 Agency Space SQUAD #16			-					

5.25

R. C. No. 300 - 17 - 18. By FINANCE AND PERSONNEL COMMITTEE. April 4, 2018.

Your Committee to whom was referred R. O. No. 305-17-18 by City Clerk submitting a claim from Acuity Insurance for alleged damages to their insured vehicle, owned by Heather and David Andrews, that occurred on January 16, 2018; recommends referring to Finance and Personnel Committee of the new council.

R. O. No. 305-17-18. By CITY CLERK. March 5, 2018.

Submitting a claim from Acuity Insurance for alleged damages to their insured vehicle, owned by Heather and David Andrews, that occurred on January 16, 2018.

France+ pusoneil.

CITY CLERK



claim # 32-17



February 13, 2018

CITY OF SHEBOYGAN 820 CENTER AVE #205 SHEBOYGAN WI 53081



Your Claim Number: Unknown

Your Insured: CITY OF SHEBOYGAN

Our Claim Number: PY2211

Our Insured: HEATHER A & DAVID E ANDREWS

Date of Loss: 01/16/2018 Type of Loss: AUTO

Location: 1630 N 2ND ST, SHEBOYGAN, WI 53081

Salvage Pending: ☐Y or ☒N

Dear Sir or Madam:

Because of our payment of the above claim, we are looking to you for reimbursement. Our documentation in substantiation of this claim is enclosed.

The amounts owed are as follows:

Payment	\$3,772.06
Deductible	\$500.00
Salvage Deduction	\$0.00
Total Amount Owed Acuity	\$4,272.06

Please mail the drafts to the address listed below:

Acuity Claims Department PO Box 58 Sheboygan, WI 53082-0058 Your prompt consideration will be appreciated. Please be sure to include the above claim number on the payments.

Sincerely,

STEVEN S PFISTER Claims Department

Stew But

Steven.Pfister@acuity.com

Enclosure(s)



PY2211

1 - PEND CL AUTO - ROAD AND RESIDENCE - AUTO

Payment List Print

ANDREWS, HEATHER A & DAVID E

Loss Location: WI Loss Date: 01/16/2018

Requestor: STEVEN S PFISTER

Run Date: 02/13/2018

Time: 9:14AM

Payment Amount: \$508.46

Pay To: ENTERPRISE HOLDINGS INC

Mail To: ENTERPRISE HOLDINGS INC

PO BOX 840086

KANSAS CITY MO 64184

Service Dates:

In Payment Of: INVOICE D065999-4481

Remarks:

Payment Number: 12176169

Pay Period: Invoice Number:

Issued Date: 02/09/2018

Accounting Status: Outstanding

Payment Amount: \$50.00

Pay To: SHEBOYGAN CHEVROLET OLDSMOBILE CADI

Mail To: SHEBOYGAN CHEVROLET OLDSMOBILE CADI

3400 S BUSINESS DR SHEBOYGAN WI 53081

Service Dates:

In Payment Of: TOW BILL DAVID ANDREWS

Remarks:

Payment Number: 12163751

Pay Period: Invoice Number:

Issued Date: 01/25/2018

Accounting Status: Honored 01/31/2018

Payment Amount: \$3,213.60

Pay To: HEATHER A & DAVID E ANDREWS

Mail To: HEATHER A & DAVID E ANDREWS

1630 N 2ND ST

SHEBOYGAN WI 53081

Service Dates:

In Payment Of: TOTAL LOSS SETTLEMENT 2008 SATURN

ASTRA

Remarks:

Payment Number: 12163053

Pay Period: Invoice Number:

Issued Date: 01/24/2018

Accounting Status: Honored 01/31/2018

Py 22401

G7L09QKRG6

C18-01098

Wisconsin Motor Vehicle Crash Report

ſ	Document Number (Override	Primary Cra	sh Document#		Agency C	rash	Number		Investigating Office			RAS	
ဖွ	Crash Date		Crash Time			Date Arriv	ved			Time Arrived				
	01/16/2018		11:30 AM	,		01/16/20				11:38 AM				
又	Date Notified 01/16/2018		Time Notifie 11:31 AM	3		Total Unit	is				Total Kill	ed		
09QKRG	On Emergence	y _	Hit and Run	Lane	Closu	ге		Work Zon	е	Trailer or To	owed		Reporting	
G7L	Governm Proper		Active	School Zone		School B	us Re	elated		Tags				
	Reportable		Crash Type DT4000 (S	TANDARD CF	RASH)		•			Amended			Secondary Crash	
į	Location —													
l	ON N 2ND ST				Latitu			Longitude		∜LongSource	Acc	cess Con	rol	
	100 FT S OF LAKE CT					6225816		87.70292		TALT				
	IN THE CITY OF					ordinate 118.5937		Y Coordinat 4845708		n Roadway Link ID# 648302	104		Link Offset	
	IN SHEBOYGAN	COUNT			Ove	rride [3 7	Tribal Land				ucture Ty		
,	Crash Scene													
	First Harmful Event					Harmful E		Location						
	PARKED MOTOR	R VEHICI	.E			ROADWA								
	Manner of Collision	nppneii	E DIDECTION		1 -	Condition	ı							
		06-SIDESWIPE/OPPOSITE DIRECTION Road Surface Condition(s)						r(s)						
	WET, SNOW, SL	ET, SNOW, SLUSH					NONE							
	Roadway Factor(s)				Weather Condition(s)									
	NONE				CLEAR									
	Animal Type				Relation To Trafficway TRAFFICWAY - ON ROAD									
	Crash Classification							- Jurisdicti						
	PUBLIC PROPE	RTY	_			NO SPECIAL JURISDICTIO Access Control NO CONTROL			Special Study					
	Tribal Land													
	Within Interchange	Area	Junction Location					ection Type AN INTER		NC NC				
	Unit Summary	. =												
	Unit Status			Vehicle Operati	ng As C	Classificati	on		Unit Type					
	IN TRANSIT			A CLASS					TRUCK					
2	Vehicle Type STRAIGHT TRU	CK (INSE	RT TRUCK)						Operating	As Endorsements				
	Total Occs	Train/Bus	# Injured	Total # Citations 0	s Issue	d	T 0	Total Trailen)	s	Total HazMat Ty 0	pes 	_		
LIND	Insurance? YES	Direction SOUTH!		Pre Cra		e		Speed Limit 25		Total Lanes				
-	Most Harmful Event PARKED MOTO			Special Functio NO SPECIAL	FUNC	CTION			Emergen NOT AP	cy Motor Vehicle Us PLICABLE	:0			
	Traffic Way TWO-WAY, NOT	DIVIDE)	Traffic Control NO CONTRO	L				Traffic Co	ontrol Inoperative/Mi	ssing			
	Surface Type BLACKTOP (BIT	TUMINOL	US)	Road Curvature STRAIGHT					Road Gra LEVEL	nde				
2	Truck Bus or HazM TRUCK OR TRU		BINATION > 10	,000LBS GVV	VR/GC	WR								

G7L09QKRG6 C18-01098

Wisconsin Motor Vehicle Crash Report

_ [Role DRIVER			Citations Issu 0	ıed		se Driver Address	Individual		
۶	0	Last Name GILLIAM			First Name JAMES				Middle Ini J	tial	Suffix III
Ì		Street Address 2520 S 17TH ST			Street Addres	sş 2			РО Вох		
	AL.	City SHEBOYGAN			State WI		Zip Code 53081		Country of UNITED		
S	INDIVIDUAL	DOB 01/18/1985	Sex M	Race B	Hair BLACK	Eyes BRO	WN	Height 506	Weight 170	1	Number 254-6548 EXT.
		Driver's License Num G4504508501808	ber		State WI		License J	rsidiction	Country of UNITED		
		License Type COMMERCIAL DR	IVER LICEN	SE (CDL) .	License State VALID LICE				DL Expin 2020	e Year	
		Equipment ·	On Duty Accid	dent MY-MAINTENANC	Safety Equip	ment					
		Seat Position 1-FRONT SEAT-L	EFT SIDE (I	RIVER/MOTORC	SHOULDE	R & LAP	BELT				
	. 01.	Helmet Use			Helmet Com	pliance					
		Eye Protection			Tint Complia	nce					
		Injury	Injury Severit	ENT INJURY	Airbag NON DEPL	OYED					
ב	DUAI	Ejected NOT EJECTED			Ejection Path NOT EJEC		T APPLIC		l/Extricated RAPPED	_	
5	֓֓֓֓֓֓֓֓֓֓֓֓֓֓֓֓֓֓֓֓֓֓֓֓֓֓֓֓֓֓֓֓֓֓֓֓֓	MedicalTransport NOT TRANSPORT	TED		EMS Agency	dentifier		EMS R	ın#		_
i. "	Hospital			Date of Deat	lh		Time of	Death			
	3 4 1	Non Motorist	Striking Unit	•	Location		-	To/From	nSchool	,	
		Prior Action	<u>'</u>		Action						
	10										
	i .				Action Other						
	4 -	Drug & Alcon	Individual Co	ndition O NORMAL							
	AL	Suspected Alcohol U.	5e		Suspected D NO	Orug Use		· · · · · · · · · · · · · · · · · · ·			
FINO	VIDUA	Alcohol Test Given TEST NOT GIVEN		Alcohal Test Type		Alcohol Te	est Results				
	QN.	Drug Test Given TEST NOT GIVEN	1	Drug Test Type		Drug Test	Results				
		Drug Type		<u> </u>	•						
	!										
		License Plate Number 74104	er		Plate Type MUN - MU	NICIPAL		St WI	Country of Is UNITED ST		
		Vehicle Identification 1HTWXAHT07J52						Year 2007	Make INTERNAT	IONAL	
		Model SNOWPLOW			Body Style CB - CAB	CHASSI	s		Color BLU - BLU	E	

G7L09QKRG6

C18-01098

Wisconsin Motor Vehicle Crash Report

	T. 1.1	Initial Contact Point			Vehi	cle Da	mage				
- 1	E.FL	11-LEFT FRONT CORNER			J,,,	D 4	.05				
٤	0	Extent Of Damage NO DAMAGE			NO	DAMA	AGE				
	化平性	Towed Due To Damage NOT TOWED			Vehi	Vehicle Factors					
		Vehicle Removed By			NO	NOT APPLICABLE					
	€ 344 RIL	OPERATOR What Driver Was Doing			Drhu	or Brion	Action Other			Bus Us	
	13 13	GOING STRAIGHT		_		C1 [1101	Action Objet			NOT A	
	Ш	Driver Actions NO CONTRIBUTING ACTION				Driver Distractions NOT DISTRACTED					
LIND	EHICL										
<u>ה</u>	画										
								:		. •	e e e e e e e e e e e e e e e e e e e
		Vehicle Owner Same As Op	erator				Use Op	erato	r Address		
ļ	Ki	Organization Type		mpany Na							
		ORGANIZATION/COMPANY Last Name		IEBOYG	AN CIT	Y OF		Midd	120 1 6	Suffix	Date of Birth
		Edgi Marine						MIGG	ile	SUMIX	, Date of Brus
	11.4.421	Street Address 828 CENTER AVE # 205	Sti	reet Addres	ss2			POE	Вох		
		City SHEBOYGAN	St						ntry of Reside		
		Telephone Number						[
		(920) 459-3366 EXT. Event		 -							<u> </u>
	0	PARKED MOTOR VEHICLE									
	02	Event	_								-
	03	Event	•								
	04	Event									
<u>_</u>	2	Insurance Company SELF INSURED				V S	Policy Holder Same As Owner		Policy	Same As Driver	
7			Name			First N			Policy Hold		
1		ONOMINEATION/OUNIFA .		•		So	штсе	-	SHEBOT	JAN 01	
		Use Vehicle Owner Same a	s Carrie	r							
		US DOT#				Ca	rrier Name				
		Carrier Address		Carrier A	ddress 2	<u> </u>		Сапіе	r PO Box Nu	mber	
_	2	City		State	Ziz	p Code		Count	ry of Residen	nce	
5											
		GVWR		Vehicle C	onligura	ition		Cargo	Body Type		
Ħ	SUS	Саптет Туре			Permitted Load	d					
LIND	TRUCK BUS	1 — 1	M Permit	Number		一	<u> П.</u>		• • • •		
	ž	OS/OW Load					Permitte	d Veh	iicle On Pe	rmitted	Konte
	Ħ	Escort Vehicle Required B							e Present		
		Measured Height !	Measured	Lenath			Measured Wid	th		Meas	ured Weight

G7L09QKRG6 C18-01098

Wisconsin Motor Vehicle Crash Report

									1		
	1-34-111										
\Box	Unit Summar Unit Status	у	Vehicle Operating	As Classification		Unit Type	e				
	LEGALLY PARI	KED	D CLASS			AUTON					
05	Vehicle Type PASSENGER C	AR				Operatin	g As Eı	ndorsements	.		
	Total Occs 0	Train/Bus # Injured	Total # Citations Is 0	ssued	Total Traile	rs	Tol 0	al HazMat Types			
UNIT	Insurance? YES	Direction Of Travel NORTHBOUND	Pre Crash Mark		Speed Limi 25	nit To		al Lanes			
֖֖֖֖֖֖֖֓֟֞֝֟֟֝֟֝֟֝֟֟֝֟֝֟֟ ֓	Most Harmful Ever MOTOR VEH IN		Special Function NO SPECIAL F	инстон	INCTION		Emergency Motor Vehicle Use NOT APPLICABLE				
	Traffic Way TWO-WAY, NO	T DIVIDED	Traffic Control NO CONTROL					Traffic Control Inoperative/Missing NO			
	Surface Type BLACKTOP (BI	TUMINOUS)	Road Curvature STRAIGHT			Road Gr					
02	Truck Bus or Hazh				 						
	License Plat	e Number		Plate Type		St		Country of Issuance			
	499YWE Vehicle Iden	Alfandia - Number		AUT - AUTO	MOBILE	W		UNITED STATES			
	146 at 1	tification Number				Ye 20	08 08	Make SATURN			
	12 8 9	·		Body Style		I		Color			
	ASTRA Initial Conta	ct Point		HB - HATCH Vehicle Damag				BLU - BLUE			
	11-LEFT	FRONT CORNER		`							
07	Extent Of Da	amage NAL DAMAGE		7LEFT REA	AR CORNE	R, 10L1	EFT SI	DE FRONT, 11LEFT FRONT CORNER	(
	Towed Due NOT TOW	To Damage		Vehicle Factor	5						
	Vehicle Ren	noved By		NOT APPLIC	ABLE						
	What Driver	Was Doing		Driver Prior Ac	tion Other			Bus Use NOT A BUS			
	LEGALLY Driver Action	ns RIBUTING ACTION		Driver Distract				1			
_	NO CONT	KIDU IING AC IION		NOT DISTRA	AC IED						
UNIT	景										
-	X 1.										

G7L09QKRG6

C18-01098


Wisconsin Motor Vehicle Crash Report

		☐ Vehicle Owner Same A	s Operator		-	Use Op	erato	r Addres	35	
		Organization Type INDIVIDUAL	Compa	ny Name						
	10 m	Last Name ANDREWS	First N DAVII				Midd E	ile	Suffix	Date of Birth 07/27/1978
		Street Address 1630 N 2ND ST		Address2			POE			·
		City SHEBOYGAN	St WI	Zip Code 53081				ntry of Res		
	1	Telephone Number (920) 918-6720 EXT.								
	:01	Event MOTOR VEH IN TRANSPO	RT							
	<u>.02</u>	Event								
	.03	Event								
	₹04	Event								
CNIT	02	Insurance Company ACUITY,-A-MUTUAL-INSUI	RANCE-CO		Policy Holder Same As Owner				cy Holde	r Same As Driver
5	DER	Insurance Company ACUITY,-A-MUTUAL-INSUR Organization Type INDIVIDUAL	Last Name ANDREWS		First Na DAVID			Policy Ho	lder Comp	eany
•	Des	cription								
	Diag	ıram								Reconstruction By
								.•		
										Photos By DEPARTMENT OF PUBLIC WORKS
										Additional Information

G7L09QKRG6 C18-01098

Wisconsin Motor Vehicle Crash Report

SHEBOYGAN POLICE DEPARTMENT 1315 N 23RD ST SHEBOYGAN, WI 53081 (920) 459-3333



PHOTOS

UNIT 1 STATED HE WAS DRIVING SOUTH ON N 2ND ST PLOWING THE SNOW ON THE STREET WHEN THE LEFT BLADE STRUCK UNIT 2 ON THE LEFT PASSENGER SIDE CORNER. UNIT 1 STATED ANOTHER VEHICLE WAS PARKED ON THE OPPOSITE SIDE OF THE STREET, MAKING THE STREET NARROW TO GET THROUGH

Signature

I, a sworn I aw Enforce			-						
Agency Space SQUAD 8 VIDE									
Officer Rank OFCR	Officer Last			Officer First N		Office	er Middle Name	Suffix	<u></u>
POT Officer ID 153		DNR Officer ID			Office 453	er Badge Number			
Officer EMail		· · · · ·	<u> </u>						
Local Agency Nur 5961	nber	Law Enfo	_	jency Jurisdict	ion		Law Enforcement Ag	gency type	
Law Enforcement SHEBOYGAN I	• -	RTMENT			TAS Agency Nati SHEBOYGAN		DEPARTMENT		
Law Enforcement	•	ddress			Law Enforcemen	t Agency	Street Address2		

Law Enforcement Agency City

LEA State

Law Enforcement Agency Zip Code

G7L09QKRG6

C18-01098

Wisconsin Motor Vehicle Crash Report

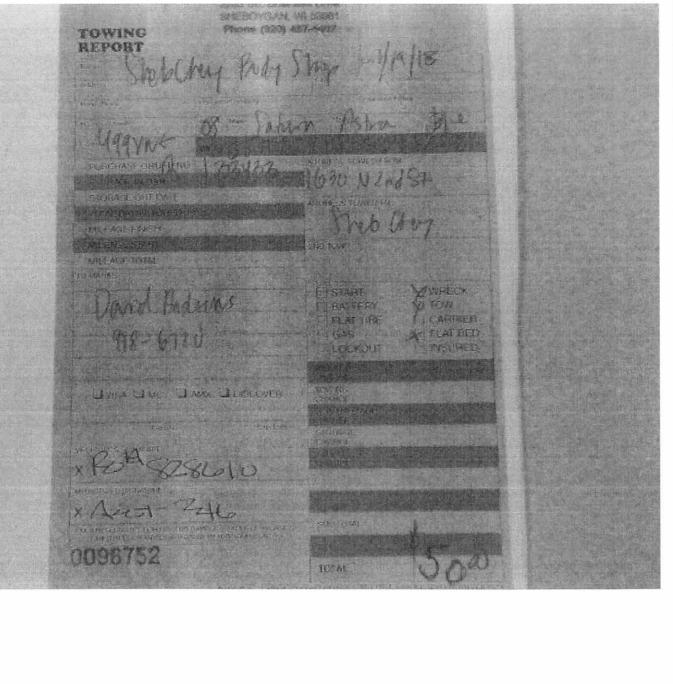
SHEBOYGAN POLICE DEPARTMENT 1315 N 23RD ST SHEBOYGAN, WI 53081 (920) 459-3333

SHEBOYGAN	WI	53081	
Law Enforcement Agency Phone Number (920) 459-3333 EXT.	ORI Number WI0600200	BFUNC Agency 5961	TraCS Agency Number . 427

Jan Jan Daniel

Wisconsin Motor Vehicle Crash Form DT4000

Crash Date 01/16/2018
Crash Time 11:30 AM



PY2211



Rental Company:

ENTERPRISE RENT-A-

CAR

D065999-4481

-Invoice:
Alternate Invoice

Number:

14YS2M

Bill To: AUK4481

ACUITY INS

ATTN: STEVEN PFISTER

PO BOX 58

SHEBOYGAN, WI 53082

RENTER INFORMATION:

Renter: ANDREWS, DAVE

RENTAL INFORMATION:

Rental Branch Location: ENTERPRISE RENT-A-CAR (4481)

3060 S BUSINESS DR

SHEBOYGAN, WI 530816521

(920) 458-1414

ADDITIONAL CLAIM INFORMATION:

Claim Number :PY2211-1

Claim Type: Insured

Vehicle Condition: Non-Driveable

Date Of Loss: 1/16/18

Insured Name: HEATHER A & DAV

ANDREWS

Owner's Vehicle: 2008 SATU

ASTRAOTHER Additional Driver: Secondary Rental: Yes

Repair Facility: UNKNOWN SHOP ST. LOUIS, MO 63105

(999) 999-9999

RENTAL DETAIL:

Rental Period: 1/18/18 to 2/3/18 (17 days) Billed Period: 1/18/18 to 2/3/18 (17 days)

Products and Services	Rate	Amount
17 TIME & DISTANCE	27.74	\$471.58
0 REFUELING CHARGE	0.00	\$0.00
Taxes and Surcharges		
17 TITLE AND REGISTRATION FEES	0.61	\$10.37
1 SALES TAX	5.50%	\$26.51
Total C	harges:	\$508.46
Less Amount Re	eceived:	\$0.00

Total Amount Due:

\$508.46

VEHICLES RENTED:

Effective Date and Time	Year	Make	Model	VIN	Starting Mileage	Ending Mileage	Mileage	Rate Charged
1/18/18 1:09 PM	2017	NISN	ALTI	1N4AL3AP9HC133882	38654	40358	1704	\$27.74

Rental Invoice

Please Return This Portion with Remittance

Make Payment To: ENTERPRISE RENT-A-CAR P.O. BOX 840086 KANSAS CITY, MO 64184-0086 Federal ID: 43-0724835

Total Amount Due.....


Please include on your check: Invoice: D065999-4481



























































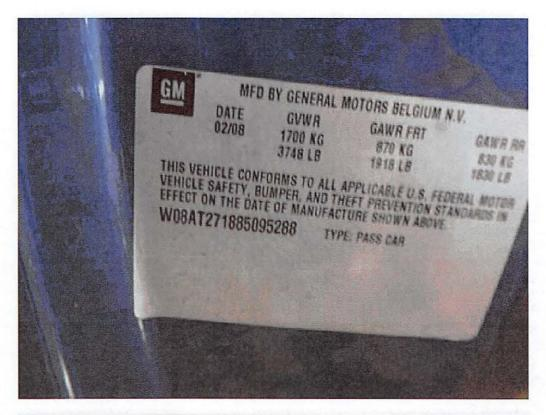












Owner PESTNER AS LAVO E ANDREWS
Address - Miss R 200 ST

City Stele Dr. Biffactive As LAVO E ANDREWS
Address - Miss R 200 ST

Change of PESTNER

Address - Change of PESTNER

Address - Andrew of State Owner

Change of PESTNER

Address - Change of PESTNER

Andress - Change of PESTNER

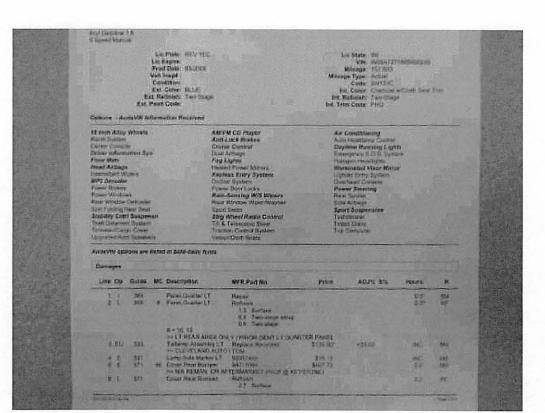
Andrews - Change of PESTNER

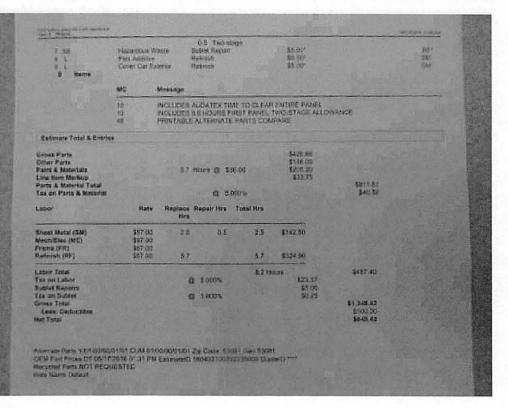
Andrews - Change of PESTNER


Andress - Change of PESTNER

Andrews - Change of PESTNER

Andrew







SHEBOYGAN COLLISION CENTER

CHEVROLET - BUICK - GMC - CADILLAC INC

3400 SOUTH BUSINESS DRIVE - SHEBOYGAN, WI 53081

*** ESTIMATE ***

OFFICE: 920-459-6855 FAX: 920-459-6286 TOLL FREE: 888-459-6855 FED I.D.# 39-1695786 EMAIL: COLLISIONCENTER@SHEBOYGANAUTO.COM

RO# 828610

01/23/2018 12:57 PM

Owner

Owner: ANDREWS, HEATHER A & amp DAVID E

Address: 1630 N 2ND ST Work/Day:
City State Zip: SHEBOYGAN, WI 53081 FAX:

Control Information

Claim #: PY2211 Insured Policy #: Y64192
Loss Date/Time: 01/16/2018 06:00 AM Loss Type: Collision

Deductible: \$500.00

Ins. Company: Acuity Insurance Company

Address: 2800 SOUTH TAYLOR DRIVE Work/Day: (920)458-9131

PO BOX 58

City State Zip: Sheboygan, WI 53082-0058

Agent: Steve Pfister Email: spfister@acuity.com

Insured: ANDREWS, HEATHER A & amp DAVID E

Claimant: ANDREWS, HEATHER A & amp DAVID E

Claim Rep: Steve Pfister Email: spfister@acuity.com

Inspection

Inspection Date: 01/23/2018 12:55 PM Inspection Type: Shop inspected

Inspection Location: Sheboygan Chev/Buick/GMC/Cad Contact:

Address: 3400 SOUTH BUSINESS DRIVE Work/Day: (920)459-6855x Work/Day: (888)459-6855x

City State Zip: SHEBOYGAN, WI 53081

Email: collisioncenter@sheboyganauto.com

Primary Impact: Left Front Corner

Driveable: No

Secondary Impact: Rental Assisted:

FAX: (920)459-6286x

Home/Evening:

FAX:

Assigned Date/Time: 01/17/2018 08:38 AM
First Contact Date/Time: 01/18/2018 08:00 AM
Appointment Date/Time: 01/18/2018 08:00 AM

Appraiser Name: PATRICK KARBE Appraiser License #:

Address: 3400 South Business Drive Work/Day: (920)459-6855x348

Work/Day: (888)459-6855x348
City State Zip: Sheboygan, WI 53081
FAX: (920)459-6286

Repairer

Repairer: Sheboygan Chev/Buick/GMC/Cad Contact:

Address: 3400 SOUTH BUSINESS DRIVE Work/Day: (920)459-6855

01/23/2018 02:32 PM Page 1 of 5

City State Zip: SHEBOYGAN, WI 53081

Email: collisioncenter@sheboyganauto.com

Work/Day: (888)459-6855 FAX: (920)459-6286

Remarks

ESTIMATE OPEN FOR HIDDEN DAMAGES:
ORIGINAL / INITIAL ESTIMATE:
PRIOR DAMAGE ESTIMATE FROM 2016 = \$1,348.42
PRIOR DAMAGE:REAR COVER,QUARTER AND TAIL LAMP
DAMAGE ALL 4 WHEELS
TOTAL LOSS??

Vehicle

OEM Part Price Quote ID: 27649774

2008 Saturn Astra XR 2 DR Hatchback 4cyl Gasoline 1.8 5 Speed Manual

Lic.Plate: 499YWE

Lic Expire:

Prod Date: 05/2008

Veh Insp#: Condition:

Ext. Color: ULTRA BLUE MET

Ext. Refinish: Two-Stage Ext. Paint Code: 21B,923K Lic State: WI

VIN: W08AT271885095288

Mileage: 166,952 Mileage Type: Actual Code: SN133C

Int. Color: Charcoal w/Cloth Seat Trim

Int. Refinish: Int. Trim Code: PHQ

Options - AudaVIN Information Received

18 Inch Alloy Wheels Alarm System Center Console **Driver Information Sys** Floor Mats Head Airbags Intermittent Wipers MP3 Decoder **Power Brakes** Power Windows Rear Window Defroster Split Folding Rear Seat Stability Cntrl Suspensn Theft Deterrent System Tonneau/Cargo Cover Upgraded/Addl Speakers

Anti-Lock Brakes
Cruise Control
Dual Airbags
Fog Lights
Heated Power Mirrors
Keyless Entry System
OnStar System
Power Door Locks
Rain-Sensing W/S Wipers
Rear Window Wiper/Washer
Sport Seats
Strg Wheel Radio Control
Tilt & Telescopic Steer

Traction Control System

Velour/Cloth Seats

AM/FM CD Player

Air Conditioning
Auto Headlamp Control
Daytime Running Lights
Emergency S.O.S. System
Halogen Headlights
Illuminated Visor Mirror
Lighted Entry System
Overhead Console
Power Steering
Rear Spoiler
Side Airbags
Sport Suspension
Tachometer
Tinted Glass
Trip Computer

AudaVIN options are listed in bold-italic fonts

Damages Line Op Guide MC Description MFR.Part No. Price ADJ% B% Hours R 15 46 Cover, Front Bumper 94713451 \$367.02 2.4 SM 1 E 13 Cover, Front Bumper Refinish 2 L 15 3.6 RF 2.5 Surface 0.6 Two-stage setup 0.5 Two-stage

2008 Saturn Astra XR 2 DR Hatchback

Satum Astra 2 #: PY2211			··				01/23/20	18 12:57 PM
3 E	41	46	Headlamp Assy, Halogen LT >> RECON, AFTERMARKET, SALV	93357457 AGE - NOT AVAILABLE	\$450.00		0.3	SM
4 N	973		Headlamps Aim	Additional Labor			0.4	SM
5 E	107	46	Lamp,Side Marker LT	13497989	\$60.28		INC	SM
6 E	126		Socket, Frt Sd Marker LT	13153927	\$49.62			SM
7 1	83		Panel, Hood	Repair	V		2.0*	SM
8 L	83		Panel, Hood	Refinish			3.1	RF
0 L	00		Fallel, 1000	2.6 Surface 0.5 Two-stage			3.1	K
9 E	86		Hinge,Hood Panel LT	13213447	\$79.47		1.9	SM
9 E 10 L	86			Refinish	φ/ 3.4 /			
		07	Hinge, Hood Panel LT	0.3 Surface			0.3	RF
11	117	U/	Pnl,Inr Fender Outer LT	Repair			1.5*	SM
12 L	117		Pnl,Inr Fender Outer LT	Refinish 0.5 Surface			0.5	RF
13 EU	103	46	Fender, Front LT >> SHAWN@CLEVELAND AUTO	Replace Recycled	\$150.00*	+25.00	1.5	SM
14 L	103		Fender, Front LT	Refinish 2.2 Surface 0.5 Edge			3.1	RF
4C ED	407		Olds Inner Forder I T	0.4 Two-stage	674.04		10.10	014
15 EP	167		Skirt,Inner Fender LT	Replace PXN	\$74.21		INC	SM
16 EP	227		Skirt,Inner Fender LT	Replace PXN	\$73.46		INC	SM
17 I	101		Brkt, Front Fender LT	Repair			0.5*	SM
18 L	101		Brkt, Front Fender LT	Refinish 0.1 Surface			0.1	RF
9 IT	165	07	Pillar,Hinge LT	Partial Repair			4.0*	SM
0 L	165		Pillar,Hinge LT	Refinish 0.3 Surface			0.3	RF
21 IT	625	07	Pillar, Windshield LT	Partial Repair			1.0*	SM
22 L	625	O,	Pillar, Windshield LT	Refinish 0.5 Surface			0.5	RF
3 BR	256		Panel,Bodyside Otr Upr LT	Blend Refinish 0.5 Blend 0.2 Two-stage			0.7	RF
24 1	187	07	Panel,Rocker LT	Repair			1.0*	SM
25 L	187		Panel,Rocker LT	Refinish 1.2 Surface			1.4	RF
				0.2 Two-stage				
26 I	209		Pnl,Front Door Outer LT	Repair			4.0*	SM
27 L	209		Pnl,Front Door Outer LT	Refinish 2.2 Surface			2.6	RF
				0.4 Two-stage				
28 RI	407		W/Strip,Belt Outer LT	R & I Assembly			0.2	SM
29 I	49		Mldg,Front Door Side LT	Repair			1.0*	SM
30 L	49		Mldg,Front Door Side LT	Refinish 0.7 Surface			0.8	RF
				0.1 Two-stage				
31 E	285		Emblem,Front Door LT >> GM	15223484	\$12.50		0.1	SM
32 EU	245	46	Cover,Frt Door Mirror LT >> CLEVELAND AUTO	Replace Recycled	\$110.00*	+25.00	0.1	SM
33 L	245		Cover,Frt Door Mirror LT	Refinish 0.3 Surface 0.1 Two-stage			0.4	RF
34 RI	380		Handle, Front Door Otr LT	R & I Assembly			0.7	SM
35 L	M03		Flex Additive	Refinish	\$6.00*			RF
36 L	M14		Corrosion Protection	Refinish	\$10.00*			RF
37 L	M15		Color Tint	Refinish	Ţ.5.00		1.0*	RF
			>> AVOID BLEND - PRIOR DAMA		\$5.00 *			RF
38 L	M17		Cover Car Exterior		-	105.00		
39 SB			HOOD STRIPE >> CARTER	Sublet Repair	\$125.00 *	+25.00		SM*

01/23/2018 02:32 PM Page 3 of 5

Page 4 of 5

Claim #: PY2211	JK						01/23/20	18 12:57 PM
40 SB 41 E	STRIPE >> CARTER//D FILLER	OOR & FEND	ER	et Repair ace OEM	\$30.00*	+25.00	0.3*	SM*
	>> GM#131146	342 - NO LONG						O.V.
42 42 tems	REMOVE STR						1.0*	SM*
	МС	Message						
	07			BIDENTIFIED				
	13 46			FIRST PANEL E PARTS CO	. TWO-STAGE ALLO MPARE	WANCE		
Estimate Total & Entri	es							
Gross Parts					\$1,018.89			
Other Parts					\$428.67			
Paint & Materials		18.4 H	Hours @ S	38.00	\$699.20			
Line Item Markup					\$65.00			
Parts & Material Total						\$2,211.76		
Tax on Parts & Material			@ 5	.500%		\$121.65		
Labor	Rate	Replace I Hrs	Repair Hrs	Total Hrs				
Sheet Metal (SM)	\$58.00	7.2	16.7	23.9	\$1,386.20			
Mech/Elec (ME)	\$110.00							
Frame (FR)	\$67.00							
Refinish (RF)	\$58.00	18.4		18.4	\$1,067.20			
Labor Total				42.3 H	lours	\$2,453.40		
Tax on Labor		@	5.500%		\$134.94	3.39		
Sublet Repairs					\$193.75			
Tax on Sublet		@	5.500%		\$10.66			
Towing					\$50.00			
Tax On Towing		@	5.500%		\$2.75			
Gross Total						\$5,178.91		
Less: Deductible						\$500.00-		
Net Total						\$4,678.91 TOT	AL LOSS	

Alternate Parts Y/08/02/00/06/04 CUM 08/02/00/06/04 Zip Code: 53081 Geo 53081 OEM Part Prices DT 01/23/2018 12:57 PM EstimateID 385142094097825792 QuoteID 27649774 Recycled Parts Y/7/0 Zip Code: 53081 INV DATE: 01/17/2018 Rate Name Default

Audatex Estimating 8.0.035 ES 01/23/2018 02:32 PM REL 8.0.035 DT 01/01/2018 DB 01/15/2018 © 2018 Audatex North America, Inc.

3.0 HRS WERE ADDED TO THIS ESTIMATE BASED ON AUDATEX'S TWO-STAGE REFINISH FORMULA. ESTIMATE CALCULATED USING THE 2.5 HOUR MAXIMUM ALLOWANCE FOR TWO-STAGE REFINISH OF NON-FLEX, EXTERIOR SURFACES.

THIS ESTIMATE HAS BEEN PREPARED BASED ON THE USE OF ONE OR MORE REPLACEMENT

PARTS SUPPLIED BY A SOURCE OTHER THAN THE MANUFACTURER OF YOUR MOTOR VEHICLE. WARRANTIES APPLICABLE TO THESE REPLACEMENT PARTS ARE PROVIDED BY THE MANUFACTURER OR DISTRIBUTOR OF THE REPLACEMENT PARTS RATHER THAN BY THE MANUFACTURER OF YOUR MOTOR VEHICLE.

Op Codes

* = User-Entered Value EC = Replace Economy ET = Partial Replace Labor TE = Partial Replace Price L = Refinish

TT = Two-Tone
BR = Blend Refinish
CG= Chipguard

AA = Appearance Allowance

E = Replace OEM

OE = Replace PXN OE Srpls

EP = Replace PXN

PM= Replace PXN Reman/Reblt PC = Replace PXN Reconditioned

SB = Sublet Repair I = Repair

RI = R & I Assembly RP = Related Prior Damage NG = Replace NAGS

UE = Replace OE Surplus EU = Replace Recycled UM= Replace Reman/Rebuilt

UC = Replace Reconditioned N = Additional Labor IT = Partial Repair

P = Check



This report contains proprietary information of Audatex and may not be disclosed to any third party (other than the insured, claimant and others on a need to know basis in order to effectuate the claims process) without Audatex's prior written consent.

© 2018 Audatex North America, Inc.

AUDATEX is a trademark owned by Audatex North America, Inc. All rights reserved.



Audatex Alternate Parts Locate Report

Vehicle

2008 Saturn Astra XR 2 DR Hatchback

4cyl Gasoline 1.8

5 Speed Manual

Options

18 Inch Alloy Wheels Alarm System Center Console **Driver Information Sys** Floor Mats Head Airbags Intermittent Wipers MP3 Decoder Power Brakes Power Windows Rear Window Defroster Split Folding Rear Seat Stability Cntrl Suspensn Theft Deterrent System Tonneau/Cargo Cover Upgraded/Addl Speakers AM/FM CD Player
Anti-Lock Brakes
Cruise Control
Dual Airbags
Fog Lights
Heated Power Mirrors
Keyless Entry System
OnStar System
Power Door Locks
Rain-Sensing W/S Wipers
Rear Window Wiper/Washer

Sport Seats Strg Wheel Radio Control Tilt & Telescopic Steer Traction Control System Velour/Cloth Seats Air Conditioning
Auto Headlamp Control
Daytime Running Lights
Emergency S.O.S. System
Halogen Headlights
Illuminated Visor Mirror
Lighted Entry System
Overhead Console
Power Steering
Rear Spoiler
Side Airbags
Sport Suspension
Tachometer
Tinted Glass
Trip Computer

Line	Part Description	Supplier Part Number	Substituted For OEM Part Number	Supp	lier Code	CLS	SRC
15	Skirt, Inner Fender LT						
		13125602	13125602	>	2		1
		13125602	13125602		1		1
16	Skirt, Inner Fender LT						
	The second of th	13125604	13125604	>	2		1

Key to Classification / Source Codes

CLS = Classification Code

- C CAPA CERTIFIED PART QUOTED BY LISTED SUPPLIER
- M REMANUFACTURED / REBUILT PART
- R RECONDITIONED PART
- S OEM SURPLUS PART

SRC = Source Code

- 1 NON ORIGINAL EQUIPMENT MANUFACTURER PART
- 3 ORIGINAL EQUIPMENT MANUFACTURER (OEM) PART

Detailed Distributor List

1	PXN4406	JOHN PAULS CHEVY 3615 SOUTH 108TH ST GREENFIELD, WI 53228	(800)236-7901
2	PXN4500	RYDELL CHEVY 1325 E SAN MARNAN DR WATERLOO, IA 50702	(800)383-4601

Audatex Estimating 8.0.035 ES 01/23/2018 02:32 PM REL 8.0.035 DT 01/01/2018 DB 01/15/2018

Zip Code:

53081

Search Area:

Geo 53081

© 2018 Audatex North America, Inc.



This report contains proprietary information of Audatex and may not be disclosed to any third party (other than the insured, claimant and others on a need to know basis in order to effectuate the claims process) without Audatex's prior written consent.

© 2018 Audatex North America, Inc.

AUDATEX is a trademark owned by Audatex North America, Inc. All rights reserved



Estimate Compliance Report - Enterprise Check

Claim #: PY2211 Result: Overridden

Processed Date: 01/23/18 15:54 PM EST

General Information

Owner ANDREWS, HEATHE	RA	& DA	AVID E,
Policy Number			.Y64192
Vehicle20			
License Plate			499YWE
Mileage			
Loss Type			
Inspection TypeD			
Transaction Type			

Appraiser Information

Appraiser E	Email	b2bSHP0041@audatex.com
Appraiser (Company	Acuity Insurance
ID	0238704E-DA	3C-6911-9E7D-89549D80F800/
		254WI026855

Threshold Information


	Total	Threshold
Gross Estimate Amount	\$5,178.91	
Estimate Level \$ Variance	\$0.00	
Weighted Value of Exceptions		999
\$ Variance % of Estimate Amount		

Repair Facility Information	
Repair FacilitySheboyga	n Chev/Buick/GMC/Cad
Labor Rate Sheet Metal(SM)	
Labor Rate Mech/Elec(ME)	\$110.00
Labor Rate Frame(FR)	\$67.00
Labor Rate Refinish(RF)	\$58.00
Paint Materials Rate(PM)	
Calculation Source	
Estimate Costs Summary	
Labor Total Amount	\$2,453.40
Parts and Materials Total	\$2,211.76
Tax on Parts and Material	\$132.71
Gross Estimate Amount	
Deductible	
Bottom Line Adjustment	
Other Charges	



This report contains proprietary information of Audatex and may not be disclosed to any third party (other than the insured, claimant and others on a need to know basis in order to effectuate the claims process) without Audatex's prior written consent.

© 2016 Audatex North America, Inc. AUDATEX is a trademark owned by Audatex North America, Inc. All rights reserved.





Autosource

Market-Driven Valuation™

Administrative Data

Steve Pfister

Acuity

Wisconsin Office Branch 2800 South Taylor Drive

Sheboygan WI 53081

Claimant

Insured Andrews, David

Claim PY2211

Loss Date 01/16/2018

Loss Type Collision

Policy Other

Primary Impact 10 Repair Estimate 5178.91

VINSOURCE Analysis

VIN W08AT271885095288

Decodes as 2008 Saturn Astra XR 2D Hatchback

Accuracy Decodes Correctly

History Activity was reported

AudaVIN Yes

- Autosource activity: (NONE).
- o Autotrak activity: (NONE).
- o Audatex/Estimating activity: Reported by ACUITY INSURANCE on May 17, 2016. Call them regarding Claim: PF8435. DOL:05/08/2016 with a primary impact point of Left Rear Corner.
- Sales history activity: (NONE)

Vehicle Salvage Title Summary

No Branded title history found for this VIN.

Processed on 01/24/18 6:05 AM. Title History is powered by Experian AutoCheck. The Experian data contained in this report involves the conveyance of information provided to Experian by other sources. Accordingly, neither Experian nor Audatex can, or will, be an insurer or guarantor of the accuracy or reliability of the Experian data.



Valuation Detail

	Typical Vehicle	Your Vehicle	Adjustment
Vehicle Base Price	Sheboygan Market		\$4,670
Odometer	123,480 Mi(Typical)	166,952 Mi(Actual)	-650
Transmission	4 Speed Automatic	5 Speed Manual	-160
Wheel Options	Aluminum/Alloy Wheels	18 Inch Alloy Wheels	60

Market Driven Value

\$3,920

General Sales Tax 5.500%

\$215.60

Deductible

-500.00

Net Adjusted Market Value

\$3,635.60

Vehicle Description

VIN: W08AT271885095288

2008 Saturn Astra XR 2D Hatchback

166,952 Miles Actual

4cyl Gasoline 1.8 5 Speed Manual



Interior	Air Conditioning	Alarm System	Cruise Control
	Center Console	Driver Information Sys	Sport Seats
	Intermittent Wipers	Illuminated Visor Mirror	Lighted Entry System
	Floor Mats	Overhead Console	Power Door Locks
	Power Windows	Split Folding Rear Seat	Velour/Cloth Seats
	Tachometer	Trip Computer	Tilt & Telescopic Steer
Exterior	Rear Window Defroster	Keyless Entry System	Heated Power Mirrors
	Rain-Sensing W/S Wipers	Rear Window Wiper/Washer	Rear Spoiler
	Tonneau/Cargo Cover	Tinted Glass	18 Inch Alloy Wheels
Mechanical	Power Brakes	Power Steering	Stability Cntrl Suspensn
	Sport Suspension		
Safety	Auto Headlamp Control	Dual Airbags	Anti-Lock Brakes
	Daytime Running Lights	Fog Lights	Head Airbags
	Halogen Headlights	Side Airbags	Emergency S.O.S. System
	Traction Control System	Theft Deterrent System	
Entertainment	MP3 Decoder	OnStar System	AM/FM CD Player
	Strg Wheel Radio Control	Upgraded/Add'l Speakers	
Trim Levels	*XR		* Indicates your trim level

A detailed description of your vehicle was provided to Autosource by a trained appraiser. Through a partnership with Saturn, Audatex AudaVIN retrieves the individual vehicle specifications to identify the vehicle specifications including equipment, packages, engine and transmission. Contact Acuity if revisions are necessary. The bold/italic font indicates options reported by the manufacturer.

Vehicle Condition		
Seats	Minor Wear	
Carpets	Moderate Wear	
Int Trim	Minor Damage	
Glass	Good	
Headliner	Good	
Body	Minor Damage	
Marine San Company of the Company		

Paint

Moderate Damage

Ext Trim

Minor Damage

Engine

Minor Wear

Transmission

Minor Wear

Front Tires

Good

Rear Tires

Good

Salvage Valuation

Vehicle Data

Inspection Location Sheboygan, WI

Autosource Market Value \$3,920

Repair Estimate \$5,179

Total Loss Percentage 132.12%

Point of Impact Left Front Side

Salvage Value

Predicted Salvage Value \$400

Low Salvage Value \$338

High Salvage Value \$662

Number of Vehicles 350

Salvage Summary

ACV \$3,920

Less Salvage Valuation \$400

Maximum Economical Repair Limit \$3,520

Repair Estimate \$5,179

This salvage value was provided by Copart on January 24, 2018.

Salvage Value is provided by Copart. Since the Salvage Value is a prediction of gross salvage return, there is no guarantee that the salvage vehicle will be sold for the predicted value. Neither Copart nor Audatex can, or will, be an insurer or guarantor of the accuracy or reliability of the Copart data.

The above information is provided as a tool to assist the insurance company in determining whether a vehicle is economically repairable. The determination of whether a motor vehicle is a total loss is solely the responsibility of the insurance company.

Typical Condition Statement

Odometer, equipment, trim level and condition must all be carefully considered on this vehicle. The vehicle's typical odometer and condition is based on comparison of dealer and private party vehicles of the same year, vehicle type and state/province. The average miles driven for this vehicle is 123,480. Numerous descriptions have been described within each condition sub-category rating and are separated by a period. Each description is meant to be independent, but can also be interpreted as an "and/or" statement.

Condition	Description
INTERIOR	
Seats Minor Wear	Slight stains. Slight wear. Seams worn. Seams strained. 1-3 burn marks or holes smaller than a dime. slight odor or smoke smell. 1 tear smaller than a credit card. Leather shows slight surface cracks. Mold that can be removed with detail. Slight fading or discoloration.
Carpets Moderate Wear	4 or more burn marks or holes smaller than a dime. 1 tear greater than 1 credit card in size. Considerable fading or discoloration. Molded inserts separated from carpet. Sun or weather damage. Mold that can't be removed with a detail.

!	Condition	Description
Int Trim	Minor Damage	Slight discoloration or wear. Slight scuffs or scratches. 1-3 burn marks or holes smaller than a dime. 1 crack no greater than 1 credit card in size. 1-2 control knobs or switches missing. 1-2 gauges or control switches not working. Cracked speaker covers. Mold that can be removed with detail.
Glass	Good	No obvious damage. Numerous small pits. Light scratches visible on close inspection.
Headliner	Good	No damage. Very negligible wear visible on close inspection. Soiling removable with cleaning. No fading or discoloration.
EXTERIOR		
Body	Minor Damage	Noticeable or multiple parking lot dings. 1-3 dents or creases no greater than 1 credit card in size. No large impacts or collision dents. No surface rust.
Paint	Moderate Damage	Visible oxidation or fading. Discoloration that can't be buffed out. More than 3 scrapes or large scratches up to 6 credit cards in length or diameter. Extensive chipping. Checking on 3 or more panels. 1 primer area. Obvious mismatched paint on 1 panel. Poor quality complete vehicle repaint.
	Minor Damage	Slight impact damage. Slight scratches to chrome or bumper covers. Discoloration in color-keyed sections including molding and lenses. Tear or gouge in cladding no greater than 1 credit card in size. Slight cracks in 1-2 lens covers. One emblem missing. Slight rust, oxidation or corrosion on 1-2 items. Slight scrapes or marks on wheels or wheel covers. 1 mismatched wheel. Hub cap or wheel cover missing.
MECHANICAL		
Engine	Minor Wear	Belts or accessories show slight wear or corrosion. Slight oil or fluid seepage around gaskets or covers. Poor fitting aftermarket cosmetic components.
Transmission TIRES	Minor Wear	Obvious oil seepage around any of the following: transmission housing, transaxle, differential, transfer case. Recommended maintenance may not have been performed.
Front Tires	Good	Tires are in good condition. 30-79% of tread remains.
RearTires	Good	Tires are in good condition, 30-79% of tread remains.

Having a clean, well maintained vehicle will add to its market value Prior body damage, rust, extensive interior damage or mechanical problems will all decrease the market value of this vehicle.

Valuation Notes

- o Loss vehicle description was provided by Acuity
- o Adjustments of Special Note
 - An odometer adjustment of 1.50 cents per mile/kilometer has been applied. This adjustment is based on the vehicle year, vehicle category and market area. Odometer adjustments are capped at 40% of the vehicle's starting value.
 - Typical miles for this 2008 Saturn Astra in Wisconsin is 123,480.
 - " No special adjustments were made for this vehicle.
 - # All values are in U.S. dollars.

Autosource Valuation Process

- □ Over 5,000,000 vehicles are entered weekly into the database used for researching this value. This database includes dealer inspected, dealer inventory, dealer advertised, phone verified and advertised private party vehicles.
- □ The originating search area for this valuation was Sheboygan, Wisconsin.

o Other Adjustments or Comments

The tax was calculated based on a date of loss of 01/16/2018 using zip 53081, in SHEBOYGAN, Sheboygan County, Wisconsin. The city may vary from search area to reflect correct tax location.

Comparable Vehicle Details

The Autosource database contains inspected dealer inventories, dealer advertisements, phone verified vehicles, and private party advertisements from thousands of sources including automotive publications, newspapers and Web sites. Autosource uses vehicles comparable in year, make and model within the specified market area, expanding as necessary, to determine the loss vehicle's local market value. This valuation includes a representative sample of the vehicles used to calculate the typical starting price.

The market search originated from Zip Code 53081, as determined by the vehicle owner's principally garaged area. Autosource located 23, 2008 Saturn Astra vehicles which were used to determine the typical vehicle price. Adjustments have been made to the comparable vehicles for value differences in vehicle description as indicated in the "Veh Adj" field. The sum of the 23 comparable vehicles is \$118,038 for an average price of \$5,132.

The asking or actual sale price is displayed for each vehicle. If a vehicle has been sold, the sold price is displayed with an (S) indicator. The selling price may be substantially less than the asking price. In the case of this 2008 Saturn Astra, the difference between the asking price and selling price is generally 9%. This selling price adjustment has been applied to the typical price. Additional adjustments have been made to the typical vehicle price taking into consideration the loss vehicle's odometer, equipment and condition. All adjustments are vehicle specific and reflect driving habits and condition for the vehicle's market. An odometer adjustment of 1.50 cents per mile/kilometer has been applied.

Taking into consideration the vehicle specifics, the fair market value is \$3,920.

The following comparables represent a sample of the vehicles used to calculate the Vehicle Base Price. The complete list of vehicles is available upon request. These vehicles have been recently offered for sale in the market place.

1 2008 Saturn Astra XR 2WD 2D Hatchback

W08AT271985091119

\$3,639

Stock# 6564. 102,956 Miles. 5 Speed Manual, Anti-Lock Brakes, Air Conditioning, Auto Headlamp Control, Alarm System, Aluminum/Alloy Wheels, Cruise Control, AM/FM CD Player, Center Console, Dual Airbags, Rear Window Defroster, Heated Power Mirrors, Daytime Running Lights, Floor Mats, Fog Lights, Head Airbags, Halogen Headlights, Intermittent Wipers, Illuminated Visor Mirror, Keyless Entry System, Lighted Entry System, MP3 Decoder, Overhead Console, OnStar System, Power Brakes, Power Door Locks, Power Steering, Power Windows, Rain-Sensing W/S Wipers, Rear Window Wiper/Washer, Side Airbags, Stability Cntrl Suspensn, Split Folding Rear Seat, Emergency S.O.S. System, Rear Spoiler, Sport Seats, Sport Suspension, Strg Wheel Radio Control, Tachometer, Trip Computer, Traction Control System, Theft Deterrent System, Tonneau/Cargo Cover, Tinted Glass, Tilt & Telescopic Steer, Velour/Cloth Seats, Audio System Security, RADIO DATA SYSTEM, Shift Knob, Safety Certification.

Offered for sale by Car King in Menomonee Falls, WI, (414) 255-0262. Vehicle information by Cars.com on 10/30/17.

The advertised price of \$3,999 was adjusted to account for typical negotiation (\$ -360).

2 2008 Saturn Astra XR 2WD 4D Hatchback

W08AT671X85126029

\$3,121

Stock# 2548. 109,309 Miles. 4 Cylinder 1.8 Engine, Automatic Transmission, Air Conditioning, Dual Airbags, Anti-Lock Brakes, Cruise Control, Center Console, Rear Window Defroster, Fog Lights, Sport Seats, Head Airbags, Halogen Headlights, Intermittent Wipers, Keyless Entry System, Lighted Entry System, Floor Mats, Heated Power Mirrors, MP3 Decoder, Overhead Console, OnStar System, Power Brakes, Power Door Locks, Power Steering, Power Windows, AM/FM CD Player, Rain-Sensing W/S Wipers, Rear Window Wiper/Washer, Side Airbags, Velour/Cloth Seats, Emergency S.O.S. System, Rear Spoiler, Sport Suspension, Strg Wheel Radio Control, Tachometer, Trip Computer, Tonneau/Cargo Cover, Traction Control System, Theft Deterrent System, Tinted Glass, Tire Pressure Monitor, Tilt & Telescopic Steer, Aluminum/Alloy Wheels, Assist Handle, Cargo Cover, Latch System, Exhaust Tip, Floor Mats.

Offered for sale by Dealer in Appleton, WI, (920) 739-4205. Vehicle information by *Leading Internet Auto Site on 01/01/18.

The advertised price of \$3,500 was adjusted to account for differences in vehicle description (\$ -70) and typical negotiation (\$ -309).

3 2008 Saturn Astra XR 2WD 4D Hatchback

W08AT671685054410

\$4,027

Stock# 14289. 96,652 Miles. 4 Speed Automatic, Anti-Lock Brakes, Air Conditioning, Aluminum/Alloy Wheels, Crulse Control, AM/FM CD Player, Center Console, Dual Airbags, Rear Window Defroster, Heated Power Mirrors, Floor Mats, Fog Lights, Head Airbags, Halogen Headlights, Intermittent Wipers, Keyless Entry System, Lighted Entry System, MP3 Decoder, Overhead Console, OnStar System, Power Brakes, Power Door Locks, Power Steering, Power Windows, Rain-Sensing W/S Wipers, Rear Window Wiper/Washer, Side Airbags, Emergency S.O.S. System, Rear Spoiler, Sport Seats, Sport Suspension, Strg Wheel Radio Control, Tachometer, Trip Computer, Traction Control System, Theft Deterrent System, Tonneau/Cargo Cover, Tinted Glass, Tire Pressure Monitor, Tilt & Telescopic Steer, Velour/Cloth Seats, Audio System Security, RADIO DATA SYSTEM, Shift Knob, Safety Certification.

Offered for sale by Classic Motorcars Inc in Milwaukee, WI, (414) 545-7235, Vehicle information by Cars.com on 01/22/18.

The advertised price of \$4,495 was adjusted to account for differences in vehicle description (\$ -70) and typical negotiation (\$ -398).

4 2008 Saturn Astra XR 2WD 2D Hatchback

W08AT271385048184

\$4,541

Stock# 12797. 108,496 Miles. 4 Cylinder 1.8 Engine, 5 Speed Transmission, Auto Headlamp Control, Air Conditioning, Dual Airbags, Alarm System, Anti-Lock Brakes, Cruise Control, Center Console, Rear Window Defroster, Driver Information Sys, Daytime Running Lights, Fog Lights, Sport Seats, Head Airbags, Halogen Headlights, Intermittent Wipers, Illuminated Visor Mirror, Keyless Entry System, Lighted Entry System, Floor Mats, Heated Power Mirrors, MP3 Decoder, Overhead Console, OnStar System, Power Brakes, Power Door Locks, Power Steering, Power Windows, AM/FM In-dash CD Changer, Split Folding Rear Seat, Rain-Sensing W/S Wipers, Rear Window Wiper/Washer, Side Airbags, Stability Cntrl Suspensn, Velour/Cloth Seats, Emergency S.O.S. System, Rear Spoiler, Sport Suspension, Strg Wheel Radio Control, Tachometer, Trip Computer, Tonneau/Cargo Cover, Traction Control System, Theft Deterrent System, Tinted Glass, Tilt & Telescopic Steer, Aluminum/Alloy Wheels, All Power Options, Under Warranty.

Offered for sale by Ideal Auto Sales in Waukesha, WI, (262) 549-3088. Vehicle information by *Leading Internet Auto Site on 01/22/18.

The advertised price of \$4,990 was adjusted to account for typical negotiation (\$ -449).

5 2008 Saturn Astra XR 2WD 2D Hatchback

W08AT271885119394

\$5.005

Stock# 119394. 74,511 Miles. 4 Cylinder 1.8 Engine, Automatic Transmission, Auto Headlamp Control, Air Conditioning, Dual Airbags, Alarm System, Anti-Lock Brakes, Cruise Control, Center Console, Rear Window Defroster, Daytime Running Lights, Fog Lights, Sport Seats, Head Airbags, Halogen Headlights, Intermittent Wipers, Illuminated Visor Mirror, Keyless Entry System, Lighted Entry System, Floor Mats, Heated Power Mirrors, MP3 Decoder, Overhead Console, OnStar System, Power Brakes, Power Door Locks, Power Steering, Power Windows, AM/FM CD Player, Split Folding Rear Seat, Rain-Sensing W/S Wipers, Rear Window Wiper/Washer, Side Airbags, Stability Cntrl Suspensn, Velour/Cloth Seats, Emergency S.O.S. System, Rear Spoiler, Sport Suspension, Strg Wheel Radio Control, Tachometer, Trip Computer, Tonneau/Cargo Cover, Traction Control System, Theft Deterrent System, Tinted Glass, Tilt & Telescopic Steer, Aluminum/Alloy Wheels, Audio System Security, RADIO DATA SYSTEM, Shift Knob, Safety Certification.

Offered for sale by Smart Sales & Leasing in Milwaukee, WI, (414) 425-4500. Vehicle information by Cars.com on 12/25/17.

The advertised price of \$5,500 was adjusted to account for typical negotiation (\$ -495).

6 2008 Saturn Astra XE 2WD 4D Hatchback

W08AR671685086935

\$4,758

Stock# 17VD1111A. 69,632 Miles. 5 Speed Manual, Anti-Lock Brakes, Cruise Control, AM/FM CD Player, Center Console, Dual Airbags, Rear Window Defroster, Heated Power Mirrors, Floor Mats, Head Airbags, Intermittent Wipers, Keyless Entry System, Lighted Entry System, OnStar System, Power Brakes, Power Door Locks, Power Steering, Power Windows, Rain-Sensing W/S Wipers, Rear Window Wiper/Washer, Side Airbags, Tachometer, Theft Deterrent System, Tonneau/Cargo Cover, Tinted Glass, Tilt & Telescopic Steer, Velour/Cloth Seats.

Offered for sale by Frank Boucher Racine in Racine, WI, (262) 886-2886. Vehicle information by *Leading Internet Auto Site on 11/20/17.

The advertised price of \$4,859 was adjusted to account for differences in vehicle description (\$370) and typical negotiation (\$-471)

7 2008 Saturn Astra XE 2WD 4D Hatchback

W08AR671585049102

\$4,670

Stock# H3686A. 110,423 Miles. 5 Speed Manual, Anti-Lock Brakes, Cruise Control, AM/FM CD Player, Center Console, Dual Airbags, Rear Window Defroster, Heated Power Mirrors, Floor Mats, Head Airbags, Intermittent Wipers, Keyless Entry System, Lighted Entry System, OnStar System, Power Brakes, Power Door Locks, Power Steering, Power Windows, Rain-Sensing W/S Wipers, Rear Window Wiper/Washer, Side Airbags, Tachometer, Theft Deterrent System, Tonneau/Cargo Cover, Tinted Glass, Tilt & Telescopic Steer, Velour/Cloth Seats, Audio System Security, RADIO DATA SYSTEM, Shift Knob, Safety Certification.

Offered for sale by Wilde East Towne Honda in Madison, WI, (608) 467-1265. Vehicle information by Cars.com on 11/04/17.

The advertised price of \$4,762 was adjusted to account for differences in vehicle description (\$370) and typical negotiation (\$-462).

8 2008 Saturn Astra XE 2WD 4D Hatchback

W08AR671X85054747

\$3,517

Stock# P4332B. 78,091 Miles. 4 Speed Automatic, Anti-Lock Brakes, Cruise Control, AM/FM CD Player, Center Console, Dual Airbags, Rear Window Defroster, Heated Power Mirrors, Floor Mats, Head Airbags, Intermittent Wipers, Keyless Entry System, Lighted Entry System, OnStar System, Power Brakes, Power Door Locks, Power Steering, Power Windows, Rain-Sensing W/S Wipers, Rear Window Wiper/Washer, Side Airbags, Tachometer, Theft Deterrent System, Tonneau/Cargo Cover, Tinted Glass, Tilt & Telescopic Steer, Velour/Cloth Seats, Overdrive.

Offered for sale by Betten Baker Chevrolet Buick in Coopersville, MI, (616) 837-3800. Vehicle information by Cars.com on 01/22/18

The advertised price of \$3,495 was adjusted to account for differences in vehicle description (\$370) and typical negotiation (\$-348).

9 2008 Saturn Astra XR 2WD 4D Hatchback

W08AT671X85044673

\$4,474

Stock# 85044673. 90,871 Miles. 4 Speed Automatic, Anti-Lock Brakes, Air Conditioning, Aluminum/Alloy Wheels, Cruise Control, AM/FM CD Player, Center Console, Dual Airbags, Rear Window Defroster, Heated Power Mirrors, Floor Mats, Fog Lights, Head Airbags, Halogen Headlights, Intermittent Wipers, Keyless Entry System, Lighted Entry System, MP3 Decoder, Overhead Console, OnStar System, Power Brakes, Power Door Locks, Power Steering, Power Windows, Rain-Sensing W/S Wipers, Rear Window Wiper/Washer, Side Airbags, Emergency S.O.S. System, Rear Spoiler, Sport Seats, Sport Suspension, Strg Wheel Radio Control, Tachometer, Trip Computer, Traction Control System, Theft Deterrent System, Tonneau/Cargo Cover, Tinted Glass, Tire Pressure Monitor, Tilt & Telescopic Steer, Velour/Cloth Seats, Overdrive.

Offered for sale by Libertyville Toyota Scion in Libertyville, IL, (847) 362-1500. Vehicle information by *Leading Internet Auto Site on 12/19/17.

The advertised price of \$4,986 was adjusted to account for differences in vehicle description (\$ -70) and typical negotiation (\$ -442).

10 2008 Saturn Astra XR 2WD 4D Hatchback

W08AT671885110525

\$4,482

Stock# W0653. 110,689 Miles. 4 Cylinder 1.8 Engine, Air Conditioning, Dual Airbags, Anti-Lock Brakes, Cruise Control, Center Console, Rear Window Defroster, Fog Lights, Sport Seats, Head Airbags, Halogen Headlights, Intermittent Wipers, Keyless Entry System, Lighted Entry System, Floor Mats, Heated Power Mirrors, MP3 Decoder, Overhead Console, OnStar System, Power Brakes, Power Door Locks, Power Steering, Power Windows, AM/FM CD Player, Rain-Sensing W/S Wipers, Rear Window Wiper/Washer, Side Airbags, Leather Seats, Emergency S.O.S. System, Rear Spoiler, Sport Suspension, Strg Wheel Radio Control, Tachometer, Trip Computer, Tonneau/Cargo Cover, Traction Control System, Theft Deterrent System, Tinted Glass, Tire Pressure Monitor, Tilt & Telescopic Steer, Aluminum/Alloy Wheels, Audio System Security, RADIO DATA SYSTEM, Shift Knob, Safety Certification.

Offered for sale by Crown Motors in Holland, MI, (616) 212-6613. Vehicle information by Cars.com on 01/22/18.

The advertised price of \$4,995 was adjusted to account for differences in vehicle description (\$ -70) and typical negotiation (\$ -443).

Original Equipment Guide

Engine Options		Transmission Option	n s
* 4 Cylinder 1.8 Engine	STD	* 5 Speed Manual	STD
		4 Speed Automatic	\$1,325
Other Optional Equipment		Convenience Option	18
* Anti-Lock Brakes	STD	* Air Conditioning	STD
* Center Console	STD	 Auto Headlamp Control 	STD
* Dual Airbags	STD	* Cruise Control	STD
* Driver Information Sys	TYP	 Rear Window Defroster 	STD
* Fog Lights	STD	Daytime Running Lights	STD
* Head Airbags	STD	* Floor Mats	STD
* Halogen Headlights	STD	* Illuminated Visor Mirror	STD
* Intermittent Wipers	STD	* Rain-Sensing W/S Wipers	STD
* Keyless Entry System	STD	* Strg Wheel Radio Control	STD
* Lighted Entry System	STD	* Tilt & Telescopic Steer	STD
Leather Steering Wheel		Radio/Phone/Alarm Op	tions
* Overhead Console	STD	* Alarm System	STD
* OnStar System	STD	* AM/FM CD Player	STD
* Rear Window Wiper/Washer	STD	Graphic Equalizer	TYP
* Side Airbags	STD	AM/FM In-dash CD Changer	

_	01-1-22 0-1-1-0	0.70	+ MD0 B
-	Stability Cntrl Suspensn	STD	* MP3 Decoder STD
*	Emergency S.O.S. System	STD	* Theft Deterrent System STD
*	Rear Spoiler	STD	Power Accessories
*	Sport Suspension	STD	* Heated Power Mirrors STD
*	Tachometer	STD	* Power Brakes STD
*	Trip Computer	STD	* Power Door Locks STD
*	Traction Control System	STD	* Power Steering STD
*	Tonneau/Cargo Cover	STD	* Power Windows STD
*	Tinted Glass	STD	Seat Options
*	Upgraded/Add'l Speakers	TYP	Heated Front Seats \$250
	Wheel Options		Leather Seats
*	18 Inch Alloy Wheels	\$495	* Split Folding Rear Seat STD
	Aluminum/Alloy Wheels	STD	* Sport Seats STD
			* Velour/Cloth Seats STD
		Option	Packages 10 10 15 10 10 10 10 10 10 10 10 10 10 10 10 10
	Advanced Audio Package	\$595	Includes Driver Information Sys, Graphic Equalizer, AM/FM In-dash CD Changer, MP3 Player, Trip Computer, Upgraded/Add'l Speakers
	Premium Trim Package	\$945	Includes Driver Information Sys, Heated Front Seats, Leather Steering Wheel, Leather Seats, Sport Seats, Strg Wheel Radio Control, 3-Spoke Leather Sport Steering Wheel, Manual Lumbar

Base retail price \$18,995

Loss Vehicle manufacturer's suggested retail price as reported

\$19,490

Editions available for the same body style (in order of original cost, increasing): *XR

Vehicle Locator Service

After your claim is settled, Autosource provides free assistance in locating your next vehicle. You can call us Monday through Friday, between 8:00 AM and 5:00 PM, Pacific time at (800)351-3133, ext 7428. Our specialists will work with you to find a new or used vehicle in your area.

Recall Bulletins

No recall bulletins have been issued that apply to this vehicle

Loss Vehicle Valuation

Autosource has been chosen by Acuity to assist in establishing a fair and reasonable market value for your vehicle. We are proud to offer you the most current and comprehensive automotive valuations available today.

Your vehicle was inspected and/or described to Autosource by a trained representative of Acuity. Autosource has evaluated all aspects of your vehicle provided by Acuity as well as those features identified by the Vehicle Identification Number (VIN) or known to be standard equipment for your vehicle.

The market value of your vehicle is determined by comparing it to other vehicles in your area of similar make, model, equipment, odometer and condition that have been offered for sale or sold. The sources for this comparison include new and used car dealers, newspapers, traders, specialty journals and the Internet. Our exclusive Dealer Access program provides us with electronic inventories from thousands of affiliated dealers in North America.

^{*} Indicates loss vehicle equipment.

Each week, over **5,000,000 vehicles** are listed from these sources, representing over 100,000 dealerships and 3400 publications, making our database the largest in the industry. We utilize the industry's largest electronic network and leading edge technology to provide you with the most current inspected, surveyed or advertised market data. We will find the closest vehicle matches in the area nearest your home.

About Your Valuation

This report contains proprietary information of Audatex and third parties and shall not be disclosed to any third party (other than the insured or claimant) without Audatex's prior written consent. If you are the insured or claimant and have questions regarding the description of your vehicle, please contact the insurance company that is handling your claim. Information within VINsource/NICB is provided solely to identify potential duplicative claims activity. User agrees to use such information solely for lawful purposes.

Tax rates contained herein are based on general sales tax data provided by Vertex Inc. Excise, use, registration, licensing and other taxes and fees that may be applicable are not included. Audatex makes no representations or warranties concerning the applicability or accuracy of such tax data.

Report Generated by Audatex, a Solera Company

US Pat. No 7912740B2

US Pat. No 8200513B2

US Pat. No 8468038B2

US Pat. No 8725544

© 2018 Audatex North America, Inc. All Rights Reserved.



Autosource

Market-Driven Valuation™


Acuity is dedicated to delivering exceptional service to you in reference to your claim PY2211 from loss date 01/16/2018 on a 2008 Saturn Astra XR 2D Hatchback. Acuity has selected Audatex, an independent vehicle valuation company, to prepare a comprehensive vehicle valuation for your vehicle. This valuation report was prepared specifically for your vehicle and represents a fair and accurate value driven by the retail used vehicle market.

In these pages, you will find:

- => Vehicle Inspection
- => Market Overview
- => Valuation Detail

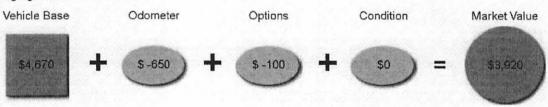
Market Value

\$3,920



The Valuation Process

The breadth and depth of the Audatex used vehicle database makes Autosource the most comprehensive market-driven valuation process available. Audatex has been determining locally sensitive, fair, and accurate market values for vehicles since 1985, with more than 30 million vehicles valued. The Autosource Market Value includes vehicles for sale at dealerships and private party sellers, starting right in the local market.



Vehicle Description

VIN: W08AT271885095288

2008 Saturn Astra XR 2D Hatchback

166,952 Miles Actual

4cyl Gasoline 1.8 5 Speed Manual



Interior	Air Conditioning	Alarm System	Cruise Control
	Center Console	Driver Information Sys	Sport Seats
	Intermittent Wipers	Illuminated Visor Mirror	Lighted Entry System
	Floor Mats	Overhead Console	Power Door Locks
	Power Windows	Split Folding Rear Seat	Velour/Cloth Seats
	Tachometer	Trip Computer	Tilt & Telescopic Steer
Exterior	Rear Window Defroster	Keyless Entry System	Heated Power Mirrors
	Rain-Sensing W/S Wipers	Rear Window Wiper/Washer	Rear Spoiler
	Tonneau/Cargo Cover	Tinted Glass	18 Inch Alloy Wheels
Mechanical	Power Brakes	Power Steering	Stability Cntrl Suspensn
	Sport Suspension		
Safety	Auto Headlamp Control	Dual Airbags	Anti-Lock Brakes
	Daytime Running Lights	Fog Lights	Head Airbags
	Halogen Headlights	Side Airbags	Emergency S.O.S. System
	Traction Control System	Theft Deterrent System	
Entertainment	MP3 Decoder	OnStar System	AM/FM CD Player
	Strg Wheel Radio Control	Upgraded/Add'l Speakers	
Trim Levels	*XR		* Indicates your trim level

A detailed description of your vehicle was provided to Autosource by a trained appraiser. Through a partnership with Saturn, Audatex AudaVIN retrieves the individual vehicle specifications to identify the vehicle specifications including equipment, packages, engine and transmission. Contact Acuity if revisions are necessary. The bold/italic font indicates options reported by the manufacturer.

Vehicle Condition

Seats

Minor Wear

Carpets

Moderate Wear

Int Trim

Minor Damage

Glass

Good

Headliner

Good

Body Paint Minor Damage

Ext Trim

Moderate Damage

Engine

Minor Damage

Transmission

Minor Wear

Front Tires

Minor Wear

FIONL THES

Good

Rear Tires

Good

Market Overview



What is my Vehicle Market Value based on?

53081, Sheboygan Wisconsin - Research for your vehicle was based on market analysis originating from your zip code. Autosource located 23, 2008 Saturn Astra vehicles which were used to determine the typical vehicle price.

Fair and accurate market valuations must balance geographic location with comparability of one vehicle to others. Having the largest and most current database of vehicles for sale provides a comprehensive view of your vehicle's market. In addition to the vehicle inventories received directly from dealerships, Autosource finds comparable vehicle information for vehicles in the same places most buyers look for them -- local and national internet websites, vehicle guides, publications and partnerships representing more than 10,000 independent vehicle sources.

How did Autosource make adjustments for my vehicle?

The main factors that affect the retail selling price and marketability of a vehicle are odometer, equipment and condition. Therefore, Autosource valuations include adjustments that fairly consider the differences between your vehicle and the typical vehicle found in the market.

Odometer

- Typical odometer is based on hundreds of inspected vehicles
- The odometer adjustment is based on 1.50 cents per mile specific to the 2008 Saturn Astra XR 2D Hatchback in the state of Wisconsin. Odometer adjustments are capped at 40% of the vehicle's starting value.

Equipment

- " Typical equipment represents the most common options for the 2008 Saturn Astra XR 2D Hatchback in the United
- Equipment adjustments are based on the manufacturer's retail price, adjusted for depreciation

Condition

Valuation Detail

- Typical condition is based on hundreds of inspected vehicles
- Condition adjustments are based on a percentage of the vehicle's value

•	Typical Vehicle	Your Vehicle	/ Adjustment
Vehicle Base Price	Sheboygan Market		\$4,670
Odometer	123,480 Mi(Typical)	166,952 Mi(Actual)	-650
Transmission	4 Speed Automatic	5 Speed Manual	-160
Wheel Options	Aluminum/Alloy Wheels	18 Inch Alloy Wheels	60

Market Driven Value	\$3,920
General Sales Tax 5.500%	\$215.60
Deductible	-500.00
Net Adjusted Market Value	\$3 635 60

Comparable Vehicle Details

The Autosource database contains inspected dealer inventories, dealer advertisements, phone verified vehicles, and private party advertisements from thousands of sources including automotive publications, newspapers and Web sites. Autosource uses vehicles comparable in year, make and model within the specified market area, expanding as necessary, to determine the loss vehicle's local market value. This valuation includes a representative sample of the vehicles used to calculate the typical starting price.

The market search originated from Zip Code 53081, as determined by the vehicle owner's principally garaged area. Autosource located 23, 2008 Saturn Astra vehicles which were used to determine the typical vehicle price. Adjustments have been made to the comparable vehicles for value differences in vehicle description as indicated in the "Veh Adj" field. The sum of the 23 comparable vehicles is \$118,036 for an average price of \$5,132.

The asking or actual sale price is displayed for each vehicle. If a vehicle has been sold, the sold price is displayed with an (S) indicator. The selling price may be substantially less than the asking price. In the case of this 2008 Saturn Astra, the difference between the asking price and selling price is generally 9%. This selling price adjustment has been applied to the typical price. Additional adjustments have been made to the typical vehicle price taking into consideration the loss vehicle's odometer, equipment and condition. All adjustments are vehicle specific and reflect driving habits and condition for the vehicle's market. An odometer adjustment of 1.50 cents per mile/kilometer has been applied.

Taking into consideration the vehicle specifics, the fair market value is \$3,920.

The following comparables represent a sample of the vehicles used to calculate the Vehicle Base Price. The complete list of vehicles is available upon request. These vehicles have been recently offered for sale in the market place.

1 2008 Saturn Astra XR 2WD 2D Hatchback

W08AT271985091119

\$3,639

Stock# 6564. 102,956 Miles. 5 Speed Manual, Anti-Lock Brakes, Air Conditioning, Auto Headlamp Control, Alarm System, Aluminum/Alloy Wheels, Cruise Control, AM/FM CD Player, Center Console, Dual Airbags, Rear Window Defroster, Heated Power Mirrors, Daytime Running Lights, Floor Mats, Fog Lights, Head Airbags, Halogen Headlights, Intermittent Wipers, Illuminated Visor Mirror, Keyless Entry System, Lighted Entry System, MP3 Decoder, Overhead Console, OnStar System, Power Brakes, Power Door Locks, Power Steering, Power Windows, Rain-Sensing W/S Wipers, Rear Window Wiper/Washer, Side Airbags, Stability Cntrl Suspensn, Split Folding Rear Seat, Emergency S.O.S. System, Rear Spoiler, Sport Seats, Sport Suspension, Strg Wheel Radio Control, Tachometer, Trip Computer, Traction Control System, Theft Deterrent System, Tonneau/Cargo Cover, Tinted Glass, Tilt & Telescopic Steer, Velour/Cloth Seats, Audio System Security, RADIO DATA SYSTEM, Shift Knob, Safety Certification.

Offered for sale by Car King in Menomonee Falls, Wi, (414) 255-0262. Vehicle information by Cars.com on 10/30/17.

The advertised price of \$3,999 was adjusted to account for typical negotiation (\$ -360).

2 2008 Saturn Astra XR 2WD 4D Hatchback

W08AT671X85126029

\$3,121

Stock# 2548. 109,309 Miles. 4 Cylinder 1.8 Engine, Automatic Transmission, Air Conditioning, Dual Airbags, Anti-Lock Brakes, Cruise Control, Center Console, Rear Window Defroster, Fog Lights, Sport Seats, Head Airbags, Halogen Headlights, Intermittent Wipers, Keyless Entry System, Lighted Entry System, Floor Mats, Heated Power Mirrors, MP3 Decoder, Overhead Console, OnStar System, Power Brakes, Power Door Locks, Power Steering, Power Windows, AM/FM CD Player, Rain-Sensing W/S Wipers, Rear Window Wiper/Washer, Side Airbags, Velour/Cloth Seats, Emergency S.O.S. System, Rear Spoiler, Sport Suspension, Strg Wheel Radio Control, Tachometer, Trip Computer, Tonneau/Cargo Cover, Traction Control System, Theft Deterrent System, Tinted Glass, Tire Pressure Monitor, Tilt & Telescopic Steer, Aluminum/Alloy Wheels, Assist Handle, Cargo Cover, Latch System, Exhaust Tip, Floor Mats.

Offered for sale by Dealer in Appleton, WI, (920) 739-4205. Vehicle information by *Leading Internet Auto Site on 01/01/18.

The advertised price of \$3,500 was adjusted to account for differences in vehicle description (\$ -70) and typical negotiation (\$ -309).

3 2008 Saturn Astra XR 2WD 4D Hatchback

W08AT671685054410

\$4,027

Stock# 14289. 96,652 Miles. 4 Speed Automatic, Anti-Lock Brakes, Air Conditioning, Aluminum/Alloy Wheels, Cruise Control, AM/FM CD Player, Center Console, Dual Airbags, Rear Window Defroster, Heated Power Mirrors, Floor Mats, Fog Lights, Head Airbags, Halogen Headlights, Intermittent Wipers, Keyless Entry System, Lighted Entry System, MP3 Decoder, Overhead Console, OnStar System, Power Brakes, Power Door Locks, Power Steering, Power Windows, Rain-Sensing W/S Wipers, Rear Window Wiper/Washer, Side Airbags, Emergency S.O.S. System, Rear Spoiler, Sport Seats, Sport Suspension, Strg Wheel Radio Control, Tachometer, Trip Computer, Traction Control System, Theft Deterrent System, Tonneau/Cargo Cover, Tinted Glass, Tire Pressure Monitor, Tilt & Telescopic Steer, Velour/Cloth Seats, Audio System Security, RADIO DATA SYSTEM, Shift Knob, Safety Certification.

Offered for sale by Classic Motorcars Inc in Milwaukee, WI, (414) 545-7235. Vehicle information by Cars.com on 01/22/18.

The advertised price of \$4,495 was adjusted to account for differences in vehicle description (\$ -70) and typical negotiation (\$ -398).

4 2008 Saturn Astra XR 2WD 2D Hatchback

W08AT271385048184

\$4,541

Stock# 12797. 108,496 Miles. 4 Cylinder 1.8 Engine, 5 Speed Transmission, Auto Headlamp Control, Air Conditioning, Dual Airbags, Alarm System, Anti-Lock Brakes, Cruise Control, Center Console, Rear Window Defroster, Driver Information Sys, Daytime Running Lights, Fog Lights, Sport Seats, Head Airbags, Halogen Headlights, Intermittent Wipers, Illuminated Visor Mirror, Keyless Entry System, Lighted Entry System, Floor Mats, Heated Power Mirrors, MP3 Decoder, Overhead Console, OnStar

System, Power Brakes, Power Door Locks, Power Steering, Power Windows, AM/FM In-dash CD Changer, Split Folding Rear Seat, Rain-Sensing W/S Wipers, Rear Window Wiper/Washer, Side Airbags, Stability Cntrl Suspensn, Velour/Cloth Seats, Emergency S.O.S. System, Rear Spoiler, Sport Suspension, Strg Wheel Radio Control, Tachometer, Trip Computer, Tonneau/Cargo Cover, Traction Control System, Theft Deterrent System, Tinted Glass, Tilt & Telescopic Steer, Aluminum/Alloy Wheels, All Power Options, Under Warranty.

Offered for sale by Ideal Auto Sales in Waukesha, WI, (262) 549-3088. Vehicle information by *Leading Internet Auto Site on 01/22/18.

The advertised price of \$4,990 was adjusted to account for typical negotiation (\$ -449).

5 2008 Saturn Astra XR 2WD 2D Hatchback

W08AT271885119394

\$5,005

Stock# 119394. 74,511 Miles. 4 Cylinder 1.8 Engine, Automatic Transmission, Auto Headlamp Control, Air Conditioning, Dual Airbags, Alarm System, Anti-Lock Brakes, Cruise Control, Center Console, Rear Window Defroster, Daytime Running Lights, Fog Lights, Sport Seats, Head Airbags, Halogen Headlights, Intermittent Wipers, Illuminated Visor Mirror, Keyless Entry System, Lighted Entry System, Floor Mats, Heated Power Mirrors, MP3 Decoder, Overhead Console, OnStar System, Power Brakes, Power Door Locks, Power Steering, Power Windows, AM/FM CD Player, Split Folding Rear Seat, Rain-Sensing W/S Wipers, Rear Window Wiper/Washer, Side Airbags, Stability Cntrl Suspensn, Velour/Cloth Seats, Emergency S.O.S. System, Rear Spoiler, Sport Suspension, Strg Wheel Radio Control, Tachometer, Trip Computer, Tonneau/Cargo Cover, Traction Control System, Theft Deterrent System, Tinted Glass, Tilt & Telescopic Steer, Aluminum/Alloy Wheels, Audio System Security, RADIO DATA SYSTEM, Shift Knob, Safety Certification.

Offered for sale by Smart Sales & Leasing in Milwaukee, WI, (414) 425-4500. Vehicle information by Cars.com on 12/25/17. The advertised price of \$5,500 was adjusted to account for typical negotiation (\$ -495).

6 2008 Saturn Astra XE 2WD 4D Hatchback

W08AR671685086935

\$4,758

Stock# 17VD1111A. 69,632 Miles. 5 Speed Manual, Anti-Lock Brakes, Cruise Control, AM/FM CD Player, Center Console, Dual Airbags, Rear Window Defroster, Heated Power Mirrors, Floor Mats, Head Airbags, Intermittent Wipers, Keyless Entry System, Lighted Entry System, OnStar System, Power Brakes, Power Door Locks, Power Steering, Power Windows, Rain-Sensing W/S Wipers, Rear Window Wiper/Washer, Side Airbags, Tachometer, Theft Deterrent System, Tonneau/Cargo Cover, Tinted Glass, Tilt & Telescopic Steer, Velour/Cloth Seats.

Offered for sale by Frank Boucher Racine in Racine, WI, (262) 886-2886. Vehicle information by *Leading Internet Auto Site on 11/20/17.

The advertised price of \$4,859 was adjusted to account for differences in vehicle description (\$370) and typical negotiation (\$-471).

7 2008 Saturn Astra XE 2WD 4D Hatchback

W08AR671585049102

\$4.670

Stock# H3686A. 110,423 Miles. 5 Speed Manual, Anti-Lock Brakes, Cruise Control, AM/FM CD Player, Center Console, Dual Airbags, Rear Window Defroster, Heated Power Mirrors, Floor Mats, Head Airbags, Intermittent Wipers, Keyless Entry System, Lighted Entry System, OnStar System, Power Brakes, Power Door Locks, Power Steering, Power Windows, Rain-Sensing W/S Wipers, Rear Window Wiper/Washer, Side Airbags, Tachometer, Theft Deterrent System, Tonneau/Cargo Cover, Tinted Glass, Titt & Telescopic Steer, Velour/Cloth Seats, Audio System Security, RADIO DATA SYSTEM, Shift Knob, Safety Certification.

Offered for sale by Wilde East Towne Honda in Madison, WI, (608) 467-1265. Vehicle information by Cars.com on 11/04/17.

The advertised price of \$4,762 was adjusted to account for differences in vehicle description (\$370) and typical negotiation (\$-462).

8 2008 Saturn Astra XE 2WD 4D Hatchback

W08AR671X85054747

\$3.517

Stock# P4332B. 78,091 Miles. 4 Speed Automatic, Anti-Lock Brakes, Cruise Control, AM/FM CD Player, Center Console, Dual Airbags, Rear Window Defroster, Heated Power Mirrors, Floor Mats, Head Airbags, Intermittent Wipers, Keyless Entry System, Lighted Entry System, OnStar System, Power Brakes, Power Door Locks, Power Steering, Power Windows, Rain-Sensing W/S Wipers, Rear Window Wiper/Washer, Side Airbags, Tachometer, Theft Deterrent System, Tonneau/Cargo Cover, Tinted Glass, Tilt & Telescopic Steer, Velour/Cloth Seats, Overdrive.

Offered for sale by Betten Baker Chevrolet Buick in Coopersville, MI, (616) 837-3800. Vehicle information by Cars.com on 01/22/18.

The advertised price of \$3,495 was adjusted to account for differences in vehicle description (\$370) and typical negotiation (\$-348).

9 2008 Saturn Astra XR 2WD 4D Hatchback

W08AT671X85044673

\$4,474

Stock# 85044673. 90,871 Miles. 4 Speed Automatic, Anti-Lock Brakes, Air Conditioning, Aluminum/Alloy Wheels, Cruise Control, AM/FM CD Player, Center Console, Dual Airbags, Rear Window Defroster, Heated Power Mirrors, Floor Mats, Fog Lights, Head Airbags, Halogen Headlights, Intermittent Wipers, Keyless Entry System, Lighted Entry System, MP3 Decoder, Overhead Console, OnStar System, Power Brakes, Power Door Locks, Power Steering, Power Windows, Rain-Sensing W/S Wipers, Rear Window Wiper/Washer, Side Airbags, Emergency S.O.S. System, Rear Spoiler, Sport Seats, Sport Suspension, Strg Wheel Radio Control, Tachometer, Trip Computer, Traction Control System, Theft Deterrent System, Tonneau/Cargo Cover, Tinted Glass, Tire Pressure Monitor, Tilt & Telescopic Steer, Velour/Cloth Seats, Overdrive.

Offered for sale by Libertyville Toyota Scion in Libertyville, IL, (847) 362-1500. Vehicle information by *Leading Internet Auto Site on 12/19/17.

The advertised price of \$4,986 was adjusted to account for differences in vehicle description (\$ -70) and typical negotiation (\$ -442).

10 2008 Saturn Astra XR 2WD 4D Hatchback

W08AT671885110525

\$4.482

Stock# W0653. 110,689 Miles. 4 Cylinder 1.8 Engine, Air Conditioning, Dual Airbags, Anti-Lock Brakes, Cruise Control, Center Console, Rear Window Defroster, Fog Lights, Sport Seats, Head Airbags, Halogen Headlights, Intermittent Wipers, Keyless Entry System, Lighted Entry System, Floor Mats, Heated Power Mirrors, MP3 Decoder, Overhead Console, OnStar System, Power Brakes, Power Door Locks, Power Steering, Power Windows, AM/FM CD Player, Rain-Sensing W/S Wipers, Rear Window Wiper/Washer, Side Airbags, Leather Seats, Emergency S.O.S. System, Rear Spoiler, Sport Suspension, Strg Wheel Radio Control, Tachometer, Trip Computer, Tonneau/Cargo Cover, Traction Control System, Theft Deterrent System, Tinted Glass, Tire Pressure Monitor, Tilt & Telescopic Steer, Aluminum/Alloy Wheels, Audio System Security, RADIO DATA SYSTEM, Shift Knob, Safety Certification.

Offered for sale by Crown Motors in Holland, MI, (616) 212-6613. Vehicle information by Cars.com on 01/22/18.

The advertised price of \$4,995 was adjusted to account for differences in vehicle description (\$ -70) and typical negotiation (\$ -443).

About Your Valuation

This report contains proprietary information of Audatex and third parties and shall not be disclosed to any third party (other than the insured or claimant) without Audatex's prior written consent. If you are the insured or claimant and have questions regarding the description of your vehicle, please contact the insurance company that is handling your claim. Information within VINsource/NICB is provided solely to identify potential duplicative claims activity. User agrees to use such information solely for lawful purposes.

Tax rates contained herein are based on general sales tax data provided by Vertex Inc. Excise, use, registration, licensing and other taxes and fees that may be applicable are not included. Audatex makes no representations or warranties concerning the applicability or accuracy of such tax data.

Report Generated by Audatex, a Solera Company

US Pat. No 7912740B2

US Pat. No 8200513B2

US Pat. No 8468038B2

US Pat. No 8725544

@ 2018 Audatex North America, Inc. All Rights Reserved.





R. O. No. <u>28 - 18 - 19.</u> By CITY CLERK. May 21, 2018.

Submitting a claim from David McNabb for alleged damages to his vehicle when it struck a low hanging branch of a tree in the median.

Firance Trance of Personnel

CITY CLERK

DATE	RECEIVED	5-8-18	

RECEIVED BY WW

CLAIM NO.

3-18

CITY OF SHEBOYGAN NOTICE OF DAMAGE OR INJURY

TMOMDHOMTOMO.	MVDE	OΒ	DDTNM	TN	DINCE	TNT
INSTRUCTIONS:	TIPL	UK	PRINI	TM	DIMUL	TNV

MAY 8'18 PM 4:30

1.	Notice of death, injury to persons or to property must be filed not later than 1	20 days
	after the occurrence.	
2.	Attach and sign additional supportive sheets, if necessary.	
3.	This notice form must be signed and filed with the Office of the City Clerk.	

4.	TWO ESTIMATES MUST BE ATTACHED IF YOU ARE CLAIMING DAMAGE TO A VEHICLE.
1.	Name of Claimant: David McNabb
2.	Home address of Claimant: 214 Bonnie Lane Kewackun WI 53040
3.	Home phone number: 262 - 894 - 1239
4.	Business address and phone number of Claimant: 214 Bonnie Lane
	Kewaskum WI 53040
5.	When did damage or injury occur? (date, time of day) $\frac{4-9-18}{9}$
6.	Where did damage or injury occur? (give full description)
	2309 N. 11th St Sheborgan, WI 53081, (on Street in front)
	Top light corner of truck tof house
7	How did damage or injury occur? (give full description)
7.	
	My enfloyee was fulling up to the house and
	struck the truck on a low hanging branch over the
	Coadway. Tree is in Median.
8.	If the basis of liability is alleged to be an act or omission of a City officer or employee, complete the following:
	(a) Name of such officer or employee, if known:
	(b) Claimant's statement of the basis of such liability:
9.	If the basis of liability is alleged to be a dangerous condition of public property, complete the following:
	(a) Public property alleged to be dangerous: Tree OVER hanging load
	(b) Claimant's statement of basis for such liability: Truck was in the leadway and Struck limb. No height restriction is posted.

The property of the section of the s रिवर्ति शतकां स्वर्ण हात्र ताकेन हैं है अने होंद्र होताहरू विदेश कर अक्षात्र है सकताहरू स्वरूप है है है है। Abolic 18 Lynn C. Whomen in the even 2004 Me Maria Come and O de realings coming better exemples exempend ALA A DESTRUCTION OF THE PROPERTY OF THE PROPE The second of the second secon Inc sent set of the policy even ELLANDE MANALISHA COUNTED SHE DULK in Markotto in Michael Dog 2 Till Northood The second section of the section tali organi bili sa bili da ramus.(O Id) 克尔·克 多三角红。\$P\$ 在一篇:154

z . Agust Pality ja savatemas sebro

	time. (If there were no injuries, state "NO INJURIES").
	No Insuries / Damage to truck Box top Might
	Corner, Estimates attached
11.	Name and address of any other person injured: Name
12.	Damage estimate: (You are not bound by the amounts provided here.)
	Auto: \$ 2,350.00
	Property: \$
	Personal injury: \$
	Other: (Specify below \$
	TOTAL \$ 2350.00
-	
	Damaged vehicle (if applicable)
	Make: Fold Model: £250 Box Muck Year: 2005 Mileage: 183000
	Names and addresses of witnesses, doctors and hospitals:
NAM	ALL ACCIDENT NOTICES, COMPLETE THE FOLLOWING DIAGRAM IN DETAIL. BE SURE TO INCLUDES OF ALL STREETS, HOUSE NUMBERS, LOCATION OF VEHICLES, INDICATING WHICH IS CITY VEHICLE APPLICABLE), WHICH IS CLAIMANT VEHICLE, LOCATION OF INDIVIDUALS, ETC.
NOT	E: If diagrams below do not fit the situation, attach proper diagram and sign.
	FOR OTHER ACCIDENTS To Closer, than drawn
	FOR OTHER ACCIDENTS TO COM than Man
	CURB
	PARKWAY
	STDEWALK OAT TOUCK
STO	SNATURE OF CLAIMANT DATE 5-1-18

10. Give a description of the injury, property damage or loss, so far as is known at this

+ XoA North SHAW. Tribethrum in der State in the State of the Chalmant e foundant ्रे हेरी हु सक्कारियोज कर राजा है। जनस्य क्रिया क्रिया क्रिया क्रिया है के प्राप्त कर जा कर्म प्रस्कृत है है ह intermediated (" di : The same half filling to have my the con-6000 () well-son ्रित् १९१५-५०क ५ हमा ४ सम्बद्ध med best error to the top harry and the same speciment of the State of the 1999. ាមស្រាប់ ជាស្ថានស្រាប់។ បានជាផ្នាប់ មានសំខាន់ ១៤,១៩,១៩១ នេះ ប្រែបានមេក ស្ថានបានអាចមែនប្រែក របស់ ប្រែ ি বিশ্ববিদ্যালয় বিশ্ববিদ্যালয় কৰিছে। ইনিয়া কৰিছে বিশ্ববিদ্যালয় কৰিছে বিশ্ববিদ্যালয় কৰিছে বিশ্ববিদ্যালয় ক সেতা সংক্রমান্ত্রীয় কৰিছে বিশ্ববিদ্যালয় করিছে করিছে বিশ্ববিদ্যালয় করিছে বিশ্ববিদ্যালয় করিছে বিশ্ববিদ্যালয় সংক্রমান করিছে বিশ্ববিদ্যালয় বিশ্ববিদ্যালয় করিছে করিছে বিশ্ববিদ্যালয় করিছে বিশ্ববিদ্যালয় করিছে বিশ্ববিদ্যালয় Andri Mas alsometh Learning realism, and moderate with last this wie or in (Railism

DATE RECEIVED 5	18/18		RECEIVED BY	NW
			CLAIM NO.	3-18
	CLA	MI		
Claimant's Name:	David McNabb		Auto	\$ 2,350,00
Claimant's Address:	214 Bonnie lane Repo	TO S	Property	\$ <u> </u>
	Kewaskum, WI 5304	40	Personal Injury	\$
Claimant's Phone No.	262-894-1239		Other (Specify below)	\$
			TOTAL	\$ 2,350.00

PLEASE INCLUDE COPIES OF ALL BILLS, INVOICES, ESTIMATES, ETC.

WARNING: IT IS A CRIMINAL OFFENSE TO FILE A FALSE CLAIM.
(WISCONSIN STATUTES 943.395)

The undersigned hereby makes a claim against the City of Sheboygan arising out of the circumstances described in the Notice of Damage or Injury. The claim is for relief in the form of money damages in the total amount of $\frac{135000}{1000}$.

SIGNED	2	DATE: 5-1-18
ADDRESS:	214 Bonnie Lane	Kewaskun WI 53040

RETURN TO: CLERK'S OFFICE

828 CENTER AVE #100 SHEBOYGAN WI 53081



GREEN BAY

MILWAUKEE 920 336 0601 414 761 9355 763 497 7084

MINNEAPOLIS

GRAND RAPIDS 616 777 0890

EAGAN 651.406 8000 *** Customer Review ***

Date / Time: 5/1/2018 11:27:49AM

Repair Order: 2221 Customer: 13376

Branch: MW Invoice Total: \$2,289.20

> ***COD*** Page 1 of 1

MHA 8.18 MHM

BILL TO: PREMIER NORTH INSULATION

214 BONNIE LN

KEWASKUM, WI 53040 Shop: 262-894-1239

Ship To: PREMIER NORTH INSULATION

214 BONNIE LN

KEWASKUM, WI 53040

Customer P/O:

pnowak

Completion Date:

Unit Number: 5693

Model Year: 2005

Make/Model: SUPREME Van Body

Type: Trailer

VIN: 1FDWE35L45HB05693

Task: 1

071-004-004

Bow - Roof

Department: Service

Correction:

REPLACE CB/S RADIUS REPLACE CB/S CORNER CAP SECTION 3' UPPER RAIL CB/S REPLACE STARTER ROOF BOW SECTION 2' X 2' FRP PANEL CB/S

Labor Quote: 1,320.00

Parts Quote: 575.00

Totals

Total Parts:

\$0.00 **Total Core Chg:**

Total Core Ret: \$0.00

Total EHC: \$0.00

\$575.00

Total Labor: \$1,320.00

\$272.80 **Total Miscellaneous:**

\$2,167.80 **Invoice Subtotal:**

\$121.40 **Total Tax:**

\$2,289.20 **Invoiced Total:**

Payment Method

COD

Signature X_

าที่ระจะสำหรัสสนักแล้วแผ่งกา Dell's terrement and to a 1797 islation d TELL THEFE White ships is DIMPERSON AND SURVEY - 1916年1日 Particulation Administration (1) 中の日本日本12 (1) (1) 中の中華社社 中の「中国社会」(1) 「「「「「「「」」(1) 「「「「」(1) 「「「」(1) 「「「」(1) 「」(1) 「「」(1) 「「」(1) 「「」(1) 「」(1) 「「」(1) 「「」(1) 「「」(1) 「」(1) 「「」(1) 「)(1) 「」(1) 「」(1) 「」(1) 「」(1) 「」(1) 「」(1) 「」(1) 「」(1) 「」(1) 「」(1) 「」(1) 「」(1) 「」(1) 「」(1) 「」(1) 「」(1) 「」(1) 「」(1) 「」(1) 「)(1) 「 ំសាល់ ខេត្តិយង that eyes. 设制厂 网络特别 自然多层层 货车 计对象系统 网络阿萨斯里维斯特尔尔 超新四级的 "是""就是"。 er Hudiakovas THE HARRIST NO. 1989 March & Commercial St. 4 ability in the transfer Single Control (Sec.) to the second se The same of the same THE TOTAL PROPERTY OF THE Benediction of the contract of ୍ରକ୍ଷ ବର୍ଷ ପ୍ରତିକ୍ର ମଧ୍ୟ ହେଉଛି । ଅଧିକ୍ର ମଧ୍ୟ କର୍ଷ ପ୍ରତିକ୍ର ଅଧିକର ଅଧିକର ଅଧିକର ଅଧିକର ଅଧିକର ଅଧିକର ଅଧିକର ଅଧିକର ଅଧିକ . More P. deconium. ्राम्बर ५५ दर्शके सम्बन्धाः সময় কৰে নাম কৰিছে। সংগ্ৰহণ কৰিছে নাম কৰিছে। বিশ্ব বিশ্ব কৰিছে নাম কৰিছে কৰিছে। বিশ্ব বিশ্ব কৰিছে নাম কৰিছে। in the second se ROAD SERVICE 105.572.3 1.0 M. 1. 1986 T. 6 00 typic topic on the

\$6.00 ° and the state of 3 A 7.3 THE WAY ರ ಅಭಿಷಟ್ ಅಂತ 34 S CO. ารอัสรายยา เมื่อให้ "รายน้ำ State (addition of __ough, c markers. 1 3 20 1 2.1

Jackson Truck Body Inc.

N168 W20640 Main Street Jackson, WI 53037-0431 Phone 262-677-3133 Fax 262-677-2211

QUOTE

DATE	ESTIMATE #				
4/30/2018	57253				

Premier Insulation

P.O. NO.	TERMS	FOB	SALES PEOPLE
		Jackson Wi.	

QTY	ITEM	DESCRIPTION	TOTAL
1	Morgan corn	Corner cap for Morgan van body	130.00T
1	miss	24" upper rail	80.00T
1	van bodies	starter roof bow	65.00T
13	labor	cost to fiberglass the outside of the van body and reinforce the inside with aluminum plate replace 24" of the upper rail	1,170.00T
4	labor	replace the front corner cab, straighten the front radius	360.00T
1	Painting	Prep and paint the outside of the van body Yellow (blend in the patch)	375.00T
1	miss	rivets, caulk and upper rail bolts	45.00T
		Sales Tax	124.61

All of the above prices are subject to change after 15 days. Any changes or modifications to the job will void the above prices.


Please SIGN this quote and we will put your job into the production order.

THANK YOU

TOTAL

\$2,349.61

SIGNATURE



R. O. No. <u>29 - 18 - 19.</u> By CITY CLERK. May 21, 2018.

Submitting a claim from David Umberger for alleged damages to front right alignment of his vehicle from street conditions on North $6^{\rm th}$ Street.

Forsoniel notifite

CITY CLERK

		- 1		50	
DATE	RECEIVED	2-1	1-	18	

RECEIVED BY

MICC

CLAIM NO.

4-18

CITY OF SHEBOYGAN NOTICE OF DAMAGE OR INJURY

INSTRUCTIONS: TYPE OR PRINT IN BLACK INK

MAY 11'18 PM 4:14

- Notice of death, injury to persons or to property must be filed not later than 120 days after the occurrence.
- Attach and sign additional supportive sheets, if necessary.
- 3. This notice form must be signed and filed with the Office of the City Clerk

7.0	and motion and an angular and analysis and and an analysis and an an an and an
4.	TWO ESTIMATES MUST BE ATTACHED IF YOU ARE CLAIMING DAMAGE TO A VEHICLE.
1.	Name of Claimant: DAVID (MBERGER
	Home address of Claimant: 704 UNION
3.	Home phone number: 920-698-2740
4.	Business address and phone number of Claimant: NA
5.	When did damage or injury occur? (date, time of day)
6.	Where did damage or injury occur? (give full description) N. GTH ST @ LINCOLA
	1800 BLOCK OF N. GTH, JUST SOUTH OF LINCOLN
7.	How did damage or injury occur? (give full description) STREET REPAIR
	IMPACT DAMAGED FRONT RIGHT ALIGNMENT TO CAR
8.	If the basis of liability is alleged to be an act or omission of a City officer or employee, complete the following:
	(a) Name of such officer or employee, if known:
	(b) Claimant's statement of the basis of such liability:
9.	If the basis of liability is alleged to be a dangerous condition of public property, complete the following:
	(a) Public property alleged to be dangerous: STREET REPAIR 15 UNMERED
	AND IN POOR + DANGEROUS CONDITION
	(b) Claimant's statement of basis for such liability:

DAMAGE 10 MENN	TRIGHT SUSPENSION / ACIENMENT
Name and address of any ot	ther person injured:
Damage estimate: (You are	not bound by the amounts provided here.)
Auto:	\$ 221,00
Property:	\$
Personal injury:	\$
Other: (Specify below	\$
TO	TAL \$ 221,00
Damaged vehicle (if applic	cable) 24. 20
Make: SUBACH Model	tnesses, doctors and hospitals:
V	the same of the site of the si
Names and addresses of with	thesses, doctors and hospitals:
	OMPLETE THE FOLLOWING DIAGRAM IN DETAIL. BE SURE TO 1
ES OF ALL STREETS, HOUSE N	OMPLETE THE FOLLOWING DIAGRAM IN DETAIL. BE SURE TO INTUMBERS, LOCATION OF VEHICLES, INDICATING WHICH IS CITY VEHICLE, LOCATION OF INDIVIDUALS, ETC.
ES OF ALL STREETS, HOUSE N APPLICABLE), WHICH IS CLAI	NUMBERS, LOCATION OF VEHICLES, INDICATING WHICH IS CITY VILLED INDIVIDUALS, ETC.
ES OF ALL STREETS, HOUSE N APPLICABLE), WHICH IS CLAI	NUMBERS, LOCATION OF VEHICLES, INDICATING WHICH IS CITY V
ES OF ALL STREETS, HOUSE N APPLICABLE), WHICH IS CLAI	NUMBERS, LOCATION OF VEHICLES, INDICATING WHICH IS CITY VILLED INDIVIDUALS, ETC.
ES OF ALL STREETS, HOUSE N APPLICABLE), WHICH IS CLAI	NUMBERS, LOCATION OF VEHICLES, INDICATING WHICH IS CITY VILLED INDIVIDUALS, ETC.
ES OF ALL STREETS, HOUSE N APPLICABLE), WHICH IS CLAI	NUMBERS, LOCATION OF VEHICLES, INDICATING WHICH IS CITY VILLED INDIVIDUALS, ETC.
ES OF ALL STREETS, HOUSE N APPLICABLE), WHICH IS CLAI	NUMBERS, LOCATION OF VEHICLES, INDICATING WHICH IS CITY VILLED INDIVIDUALS, ETC.
ES OF ALL STREETS, HOUSE N APPLICABLE), WHICH IS CLAI	NUMBERS, LOCATION OF VEHICLES, INDICATING WHICH IS CITY VIMANT VEHICLE, LOCATION OF INDIVIDUALS, ETC. ot fit the situation, attach proper diagram and sign.
ES OF ALL STREETS, HOUSE N APPLICABLE), WHICH IS CLAI E: If diagrams below do no	NUMBERS, LOCATION OF VEHICLES, INDICATING WHICH IS CITY VIMANT VEHICLE, LOCATION OF INDIVIDUALS, ETC. ot fit the situation, attach proper diagram and sign.
ES OF ALL STREETS, HOUSE N APPLICABLE), WHICH IS CLAI	TUMBERS, LOCATION OF VEHICLES, INDICATING WHICH IS CITY VIMANT VEHICLE, LOCATION OF INDIVIDUALS, ETC. ot fit the situation, attach proper diagram and sign. FOR OTHER ACCIDENTS SIDEWALK CURB
ES OF ALL STREETS, HOUSE N APPLICABLE), WHICH IS CLAI E: If diagrams below do no	TUMBERS, LOCATION OF VEHICLES, INDICATING WHICH IS CITY VIMANT VEHICLE, LOCATION OF INDIVIDUALS, ETC. ot fit the situation, attach proper diagram and sign. FOR OTHER ACCIDENTS SIDEWALK

F		
DATE RECEIVED	RECEIVED BY	
	CLAIM NO.	
CLAIM		
Claimant's Name: DAVID (MBORAST	Auto	\$ 221.50
Claimant's Address: 704 UNION AVE	Property	\$
SHOBOLLAN, WI	Personal Injury	\$
Claimant's Phone No. 920-698-2740	Other (Specify below)	\$
	TOTAL	\$ 221,50
	-	
PLEASE INCLUDE COPIES OF ALL BILLS,	INVOICES, ESTIMATE	ES, ETC.
WARNING: IT IS A CRIMINAL OFFENSI (WISCONSIN STATUTES		CLAIM.
("IDCONDIN DIRITIES	343.3931	
The undersigned hereby makes a claim	against the Cit	v of Shebovgan
arising out of the circumstances describ	ed in the Notice	of Damage or
Injury. The claim is for relief in the for amount of \$ 221.50.	orm of money damag	es in the total
	1 /	
SIGNED W	DATE: 5/11/28	018
ADDRECC.		

MAIL TO: CLERK'S OFFICE 828 CENTER AVE #100 SHEBOYGAN WI 53081

TOYOTA | SCION | SUBARU | HONDA

INTERNATIONAL TOYOTA SCION SUBARU

4120 N. FRONTAGE RD SHEBOYGAN, WI 53081 920-208-0200 FAX: 920-694-3880

CELL: 920-698-2740

SF679014 Q (01/15)

								L. 920-096-2
97159		BENJAMIN			165 TAG NO	509	05/11/18	SUCS99088
DAVID UMBERGE	R		LICENSI		MILEAGE	24,207	BLACK/	\$6074
704 UNION AVE SHEBOYGAN, WI 53	001	14/SUBAR	U/BRZ/	2DR CPE	LTD M	Г	10/31/13	DELIVERY MILES
MEDOTOAN, WI 55	001	J F 1 Z	CAC	1 X E 9	9 6 0 0	6 5 5		PRODUCTION DATE
îmbergêr@mac.com		CELL PHONE			O. NO.		R. O. DATE 05/11/18	
920-698-2740	BUSINESS PHONE	SERVICE CONTRACT						MO: 2420
OB# 1 CHARGES								1101 2120
# 1 01SUZ	AINTENANCE VER A LARGE HOLE IN THE LON. CUSTOMER STATES THE POSSENGER SIDE RIM OR ANY DAMAGE. THE TPMS A FULL INSPECTION OF THE HICLES SUSPENSION. TECH TO BE OUT OF ALIGNMENT.	TECH STREET DUE TO VEHICLE HIT V S. PLEASE TEST LIGHT CAME ON VEHICLE. NO D DID FIND THE	(S):1988 ROAD YERY HARD DRIVE, AFTER TH MAMAGE FO PASSENGE JE STEER	AND AND E UND R		120.00		
OB# 1 TOTALS				LABOR		120.00		
	JOB# 1	TOURNAL PREET						
JOB# 2 CHARGES	JUB# 1		.x SUCS	JUB# 1 1	OTAL	120.00		
PERFORM FO PERFORMED	FOUR WHEEL ALIGNMEN DUR WHEEL ALIGNMENT AMD FOUR WHEEL ALIGNMENT AN	ROAD TEST VEHI D ROAD TESTED	VEHICLE			89.95		
				LABOR		89.95		
		JOURNAL PREFI				89.95		
COMMENTS DELETED OPERATION(S)			7					
TAV	OTA SCION			HONE	0.0			
	218 301011							
							by Chapter ATCP administered by the Protection, Wiscons	practices are regulate 132, Wis. Adm. Code Bureau of Consume in Dept. of Agriculture er Protection, P.O. Bo consin 53708-8911."
PAGE 1 OF 2	CUSTOMER COPY		ICONTIN	UED ON NE	XT PAGEI	02:02pm		

[CONTINUED ON NEXT PAGE] 02:02pm

CUSTOMER COPY

Reynolds and Reynolds Company ERAINTSINE CC723417 Q (10/14)

PAGE 1 OF 2



INTERNATIONAL TOYOTA SCION SUBARU

4120 N. FRONTAGE RD SHEBOYGAN, WI 53081 920-208-0200 FAX: 920-694-3880

CELL: 920-698-2740

сиятомей но. 97159	BENJAMIN KAMP	165 509	05/11/18	INVOICE NO. SUCS99088
DAVID UMBERGER	LICENSE NO.	MILEAGE	COLOR 7 BLACK/	STOCK NO. S6074
704 UNION AVE	14/SUBARU/BRZ/2DR C		DELIVERY DATE 10/31/13	DELIVERY MILES 22
SHEBOYGAN, WI 53081	J F 1 Z C A C 1 X E	9600655	10/ 31/ 13	PRODUCTION DATE
្រីហ្វារ៉ាប់ នៃ នៃ នៃ នៃ នេះ	CELL PHONE	P.O.NO.	R. O. DATE 05/11/18	
RESIDENCE PHONE 920 - 698 - 2740 BUSINESS PHONE	SERVICE CONTRACT		. 03/11/16	MO: 0400
TOTALS				MO: 2420
**************************************	* TOTAL LA * TOTAL PA * TOTAL SA * TOTAL G. * TOTAL MI * TOTAL MI * TOTAL MI * TOTAL MI * TOTAL TA	RTS 0.00 BLET 0.00 0.G 0.00 SC CHG. 0.00 SC DISC 0.00 X 11.55		
CUSTOMER SIGNATURE				
TOYOTA SCION	SUBARU HOT	V D A		
			by Chapter ATCP 1	practices are regulated
PAGE 2 OF 2 CUSTOMER COPY	f END OF	INVOICE] 02:02pm		32, Wis. Adm. Code, Bureau of Consumer Dept. of Agriculture, Protection, P.O. Box Onsin 53708-8911."

INTERNATIONAL TOYOTA SUB 4120 N FRONTAGE RD SHEBOYGAN, WI 53081 (920) 208-0200

45 F .

SALE

MID: 520002451751

TID: 002

REF#: 00001313

Batch #: 131001

RRN: 510100004 15:22:27

CVC: M

Invoice #: 99088 ORDER#: 00001313 APPR CODE: 00672C

VISA

05/11/18

Manual CNP

**********2799

**/*

AMOUNT

\$221.50

APPROVED

CUSTOMER COPY



R. O. No. 43 - 18 - 19. By CITY CLERK. June 4, 2018.

Submitting a claim from Dylan Martens for alleged damages to the tire of his vehicle when he drove over nails by the construction site between $8^{\,\mathrm{th}}$ Street and New Jersey Avenue.

Financitornel poisonnel

CITY CLERK

DATE RECEIVED 5-22-18

RECEIVED BY

MAY 22'18 AM11:37

CLAIM NO.

7-18

CITY OF SHEBOYGAN NOTICE OF DAMAGE OR INJURY

INSTRUCTIONS: TYPE OR PRINT IN BLACK INK

- Notice of death, injury to persons or to property must be filed not later than 120 days after the occurrence.
- 2. Attach and sign additional supportive sheets, if necessary.
- 3. This notice form must be signed and filed with the Office of the City Clerk.

4.	TWO ESTIMATES MUST BE ATTACHED IF YOU ARE CLAIMING DAMAGE TO A VEHICLE.
1.	Name of Claimant: Dylan Martens
2.	Home address of Claimant: 1937 Jown Ave.
з.	Home phone number: 920-918-6227
4.	Business address and phone number of Claimant: 3711 S Taylor Dr. 459-9300
5.	When did damage or injury occur? (date, time of day) $5-10-18$. $9am$
6.	where did damage or injury occur? (give full description) over by the construction of the new apartments by the Rec. Dept.
7.	How did damage or injury occur? (give full description) I got 3 pails in my left rear tire
8.	If the basis of liability is alleged to be an act or omission of a City officer or employee, complete the following: (a) Name of such officer or employee, if known:
9.	If the basis of liability is alleged to be a dangerous condition of public property, complete the following: (a) Public property alleged to be dangerous: 8th St. and New Jersey Ave-
	Once and got 3 rails in my fire

No injuries. I g	of 3 nails im my left rear	
Name and address of any other p	erson injured: WA	
Damage estimate: (You are not	bound by the amounts provided here.)	
Auto:	<u>\$ 67.50</u>	
Property:	\$	
Personal injury:	\$	
Other: (Specify below	\$	
TOTAL	\$ 67.50	
Dylan Marters - 193	7 Jowa Ave,	
ES OF ALL STREETS, HOUSE NUMBER APPLICABLE), WHICH IS CLAIMANT	E THE FOLLOWING DIAGRAM IN DETAIL. BE SURE TO S, LOCATION OF VEHICLES, INDICATING WHICH IS CITY VEHICLE, LOCATION OF INDIVIDUALS, ETC. the situation, attach proper diagram and sign.	
i i		
	8 BA	
7	EOR THER ACCIDENTS	
// (FOR THER ACCIDENTS SIDEWALK	
CURB	SIDEWALK Sidewalk Gurb	
// (SIDEWALK SIDEWALK	

		WOVS	2'18 AM11:3'
DATE RECEIVED	5-22-18	RECEIVED BY	MKC
		CLAIM NO	7-18
	CLA	MIM	
Claimant's Name:	Dylan Martens 1437 Iona Are	Auto	\$ 67.50
Claimant's Address:	1937 Iona Ave	Property	\$
		Personal Injury	\$
Claimant's Phone No.	920-918-6227	Other (Specify belo	w) \$
		TOTAL	\$ 67.50
PLEASE IN	CLUDE COPIES OF ALL BI	ILLS, INVOICES, ESTIMA	TES, ETC.
WADNING	: IT IS A CRIMINAL OF	PPENSE TO FILE A FALSE	CLATM
MARKING	(WISCONSIN STA		CHAIM.
	ed hereby makes a of the circumstances de	and the second s	1 - 1
Injury. The clas	im is for relief in t		
amount of \$ 67	, 50 ·		
× /	11		
SIGNED Solm	Murtins	DATE: 5-22-	-18
ADDRESS: 937	Iona Ave.		

MAIL TO: CLERK'S OFFICE 828 CENTER AVE #100 SHEBOYGAN WI 53081



WALMART# 01276 3711 S TAYLOR DR SHEBOYGAN, WI 53081 US (920)459-9300

Sales Associate will provide a CIMS DOT registration card.

Service Order:



05-10-2018	MARTENS, DY		
YEAR 2000	7, SHEBOYGA MAKE CHEVROLET	MODEL VENTURE	COLOR Dark Blue
LICENSE 527VFG	ODOMETER 154824	CUSTOMER ARRIVAL TIM 2018-05-10 08:55 AM	ME SERVICE COMPLETED TIME 2018-05-10 09:23 AM

	Description			Service
NEW TIRE Whitewall - IN - New Tire - Drv Rear - COMPLETE ROTATE BAL-LIFE - Valve Stem - Drv Rear - COMPLETE FLAT REPAIR TUBELESS - Battery Check - DECLINED Unsafe environment - Tire Pressure - Drv Rear - CHECKED, 35 - Tire Pressure - Pass Rear - CHECKED, 35 TIRE HAULER FEE - Dispose Tire Accepted - Drv Rear - COMPLETE TR418 VS PACKAGE LUG TORQUE Drv Rear 100 FT-LB	- DOT Number - D - Balance Accepted - Tire Pressure - D - Tire Pressure - Pa - Flat Repair - Dry Not Applicable	d - Drv Rear - CO rv Front - CHECK ass Front - CHECK	MPLETE LED, 35 KED, 35	0.00 10.00 0.00 1.50 3.00
Merchandise Description		Quantity	Unit Price	Merchandis
215/70R15 98T DUG AS		1	53.00	53.00
Customer Comments	Total (Exclu	iding Tax & Go	ovt. Fees)	67.50

Motor vehicle repair practices are regulated by chapter ATCP 132, Wis. Adm. Code, administered by the Bureau of Consumer Protection, Wisconsin Dept. of Agriculture, Trade and Consumer Protection, THIS PRICE FOR THE AUTHORIZED REPAIRS WILL NOT BE EXCEEDED IF THE MOTOR VECHICLE IS DELIVERED TO THE SHOP WITHIN 5 DAYS. P.O. Box 8911, Madison, Wisconsin 53708-8911.

I do agree and fully understand that my motor vehicle had a low oil level when I brought it to Wal-Mart for an oil change. This was pointed out to me, that I willingly requested Wal-Mart to change the oil. I will not hold Wal-Mart responsible for any damage to my motor vehicle by the low oil level.

SIGNED

DATE

DATE

COMMON TECHNICIAN: VICTORIA 3037 QUALITY CONTROL TECH: LUCAS 4133 SERV WRTR/GREETER: LARRY 4495 THIRD QC TECH: VICTORIA 3037 TIRE TECHNICIAN: VICTORIA 3037

-	-~	~				-	_
1		1	[A]	1 N	1		
			1 4	110	/		к

I authorize the stated service to be completed with the necessary materials. I give permission to operate the vehicle. I UNDERSTAND:

Technician Comments ABS LIGHT ON PTS

REASON FOR FLAT: DRV REAR,

I UNDERSTAND:

1. Walmart is not responsible for loss/damage to the vehicle or items left in it

2. Walmart does not inspect tires to determine if they are safe. Only the service on
the service order is performed. Tires are not inspected for conditions that may affect
safety (tread depth, cuts, punctures, cracking, bulges, and uneven tread wear).

3. Customers should ensure their tires are properly inflated, have tread depth greater
than 2/32" in all grooves, and have no cuts, punctures, cracking, bulges, or uneven

An express mechanic's lien is hereby acknowledged on the above vehicle to secure

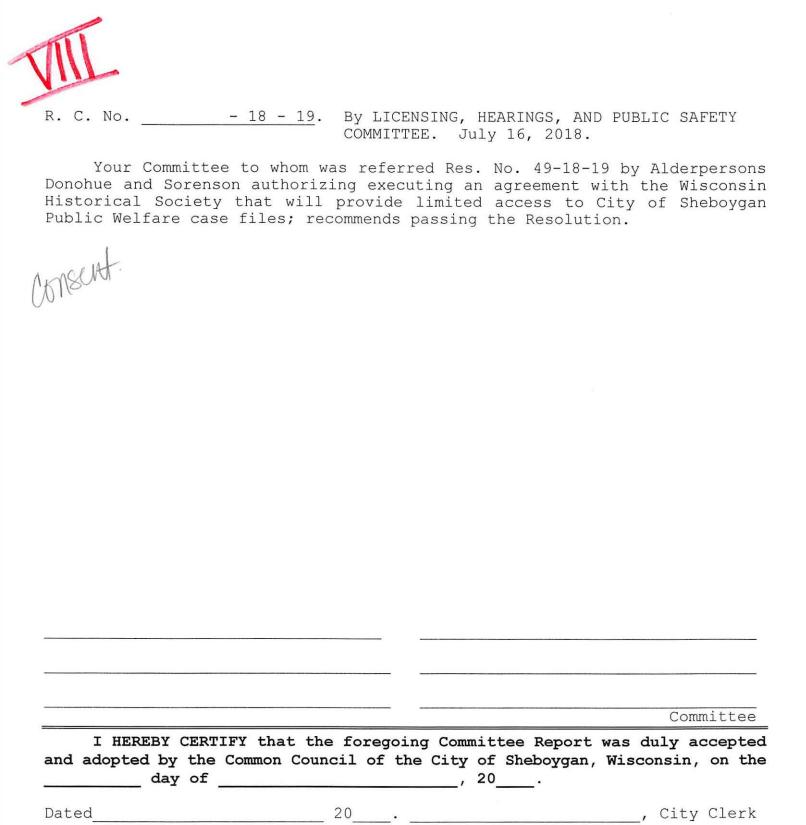
the amount of services performed.

Driving conditions will affect the safety and performance of my tires

05-10-2018

CUSTOMER SIGNATURE

HAVE YOUR LUG NUTS RETORQUED AFTER THE FIRST 50 MILES.



Approved_______, Mayor

Res. No. 49 - 18 - 19. By Alderpersons Donohue and Sorenson. July 2, 2018.

A RESOLUTION authorizing executing an agreement with the Wisconsin Historical Society that will provide limited access to City of Sheboygan Public Welfare case files.

RESOLVED: That the Mayor and City Clerk are hereby authorized and directed to execute the attached agreement with the Wisconsin Historical Society, a copy of which is attached hereto, in order to provide limited access to public assistance records in the Wisconsin Historical Society's custody.

Dated ______, City Clerk

Approved _______, Mayor

, 20 .

I HEREBY CERTIFY that the foregoing Resolution was duly passed by the Common Council of the City of Sheboygan, Wisconsin, on the day of



Per the conditions provided in Wis. Stat. § 19.21(5)(d), the Wisconsin Historical Society and the City of Sheboygan agree that the Wisconsin Historical Society will provide access to Public Assistance Records in the Society's custody that are defined as confidential under Wis. Stat. § 49.83. Access to confidential records in the above stated series may be granted by the State Archivist or his designee under the following conditions:

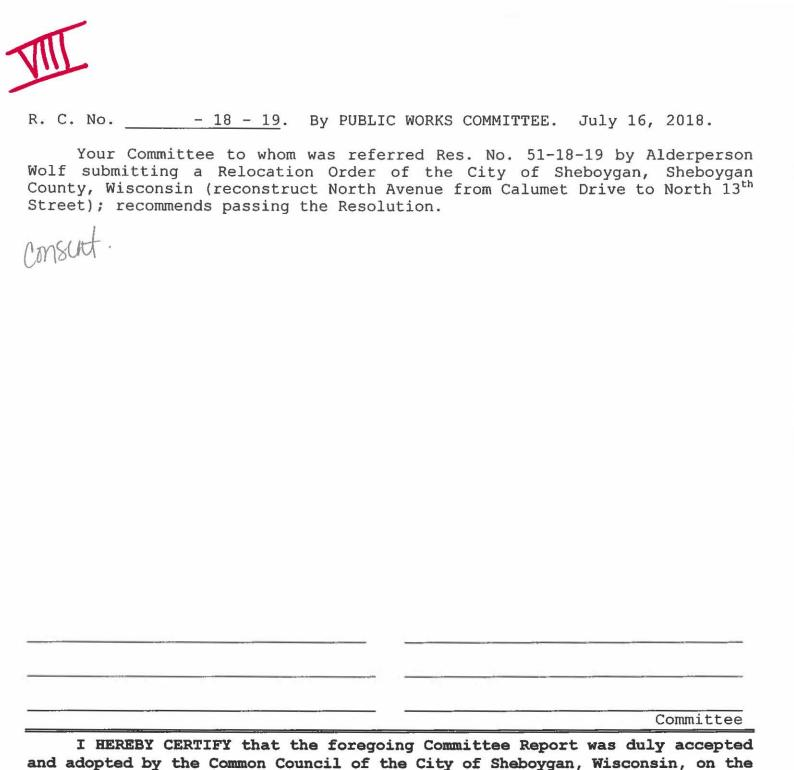
- I. Records created before 1945 or that are more than 75 years old will be open for research.
- II. Records of deceased welfare recipients will be open for research unless they reference adoptions or children in foster care.
- III. Access to records created after 1945 or that are less than 75 years old may be provided under the following terms:
 - a. Prospective users must notify the Archives regarding the specifics of their research.
 - b. If conducting research on a specific individual, there shall be no disclosure, either directly or deductively, of personally identifiable information of any other individuals in the record.
 - c. Photocopying or scanning of material by the researcher is prohibited.
 - d. Prospective users shall sign a written agreement indicating they will adhere to the conditions above.

Signature Water Bland Matt Blessing State Archivist	Date5/15/2018
Signature	Date
Signature Meredith DeBruin City Clerk, City of Sheboygan	Date

WISCONSIN HISTORICAL SOCIETY

AGREEMENT FOR THE USE OF RESTRICTED MATERIALS

l,	, will be using the following restricted
materials:	(Collection title, brief description, call number, etc.)
Myles Hor	ton papers, Mss 831, box 17, Worchester Mental Hospital records
	ing these materials for the following purpose(s): iption of your project or the product of your research; attach a prospectus, if available)
	not to photocopy any materials from the above records which contain restricted rally identifiable information.
names	not to disclose individually identifiable information from these records (e.g. addresses), either directly or through deductive disclosure (e.g. recognizable al descriptions).
• I agree	to accept responsibility for any violation of the above conditions.
	Researcher's signature:
	Date:
	Archivist's signature:
	Date:



Approved_______, Mayor

_____ day of ______, 20____.



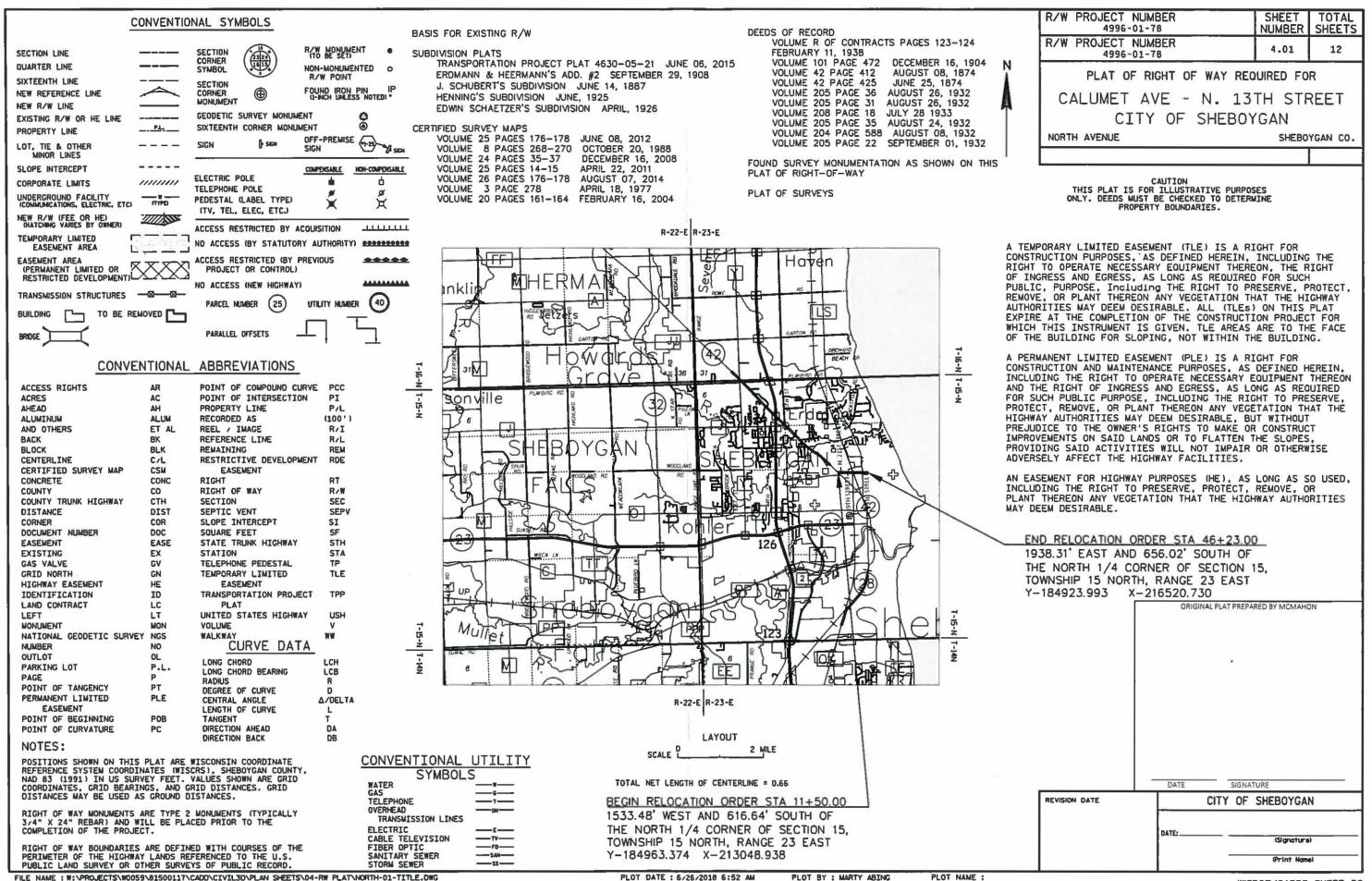
Res. No. 5 - 18 - 19. By Alderperson Wolf. July 2, 2018.

A RESOLUTION, being a Relocation Order of the City of Sheboygan, Sheboygan County, Wisconsin.

THE COMMON COUNCIL OF THE CITY OF SHEBOYGAN, for its Relocation Order, hereby resolves as follows:

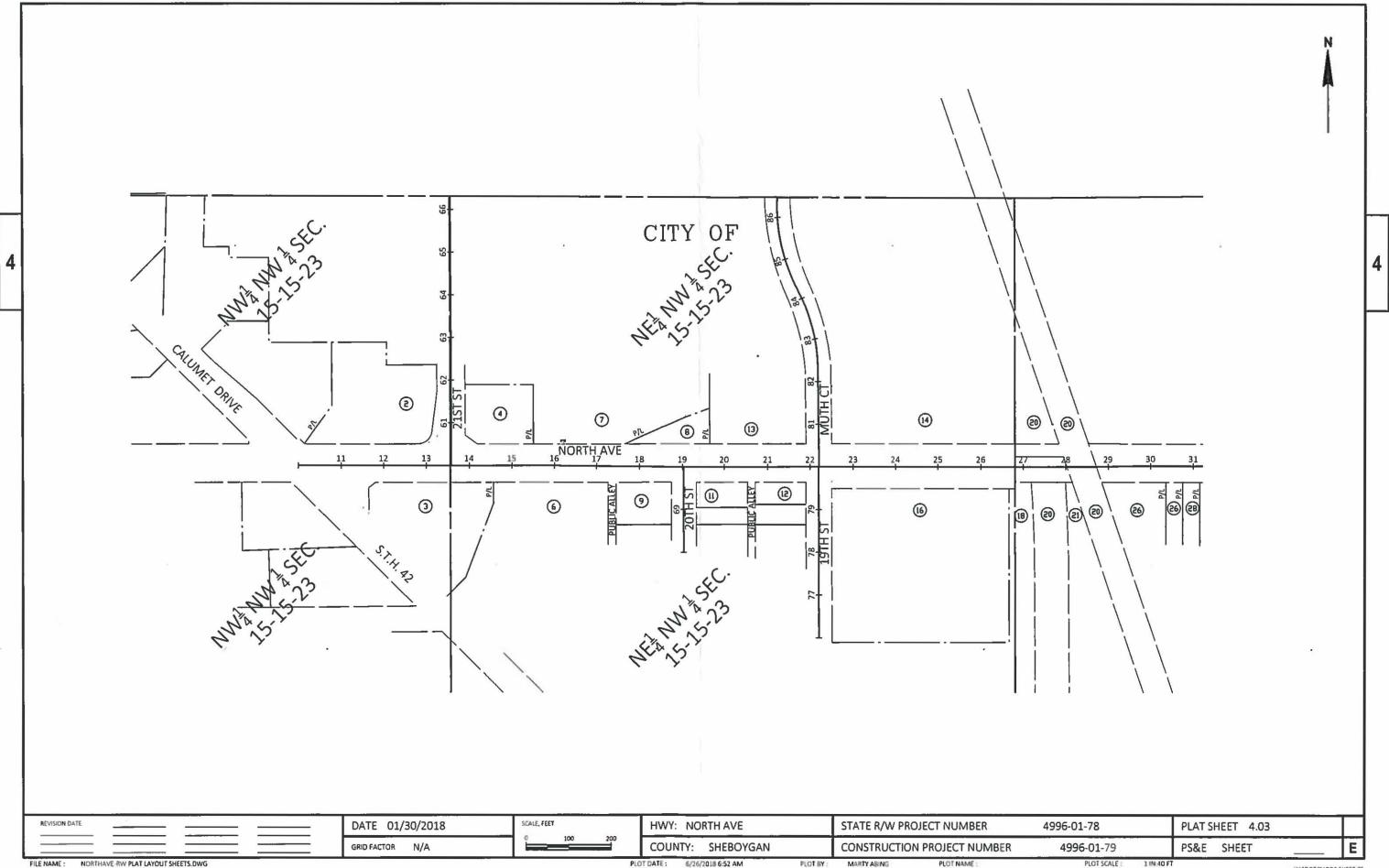
- 1. That this Resolution is a Relocation Order in accordance with Subsection 32.05(1), Wisconsin Statutes, for the purpose of the within described public improvement project, and it is also a determination of necessity for that project in accordance with Subsection 32.07(2), Wisconsin Statutes.
- 2. That the City of Sheboygan hereby determines that it is necessary and a public purpose to reconstruct North Avenue from Calumet Drive to North 13th Street in the City of Sheboygan, Wisconsin.
- 3. That said road reconstruction will be built within the area designated in State of Wisconsin Department of Transportation Project Plat No. 4996-01-79 (North Avenue Reconstruction Project Plat) and as set forth in the scale drawings of proposed road construction which is annexed to this Relocation Order as Transportation Project Plat No. 4996-01-78 and which is incorporated herein.
- 4. That the lands and interests required for this project are described in said Transportation Project Plat No. 4996-01-78.

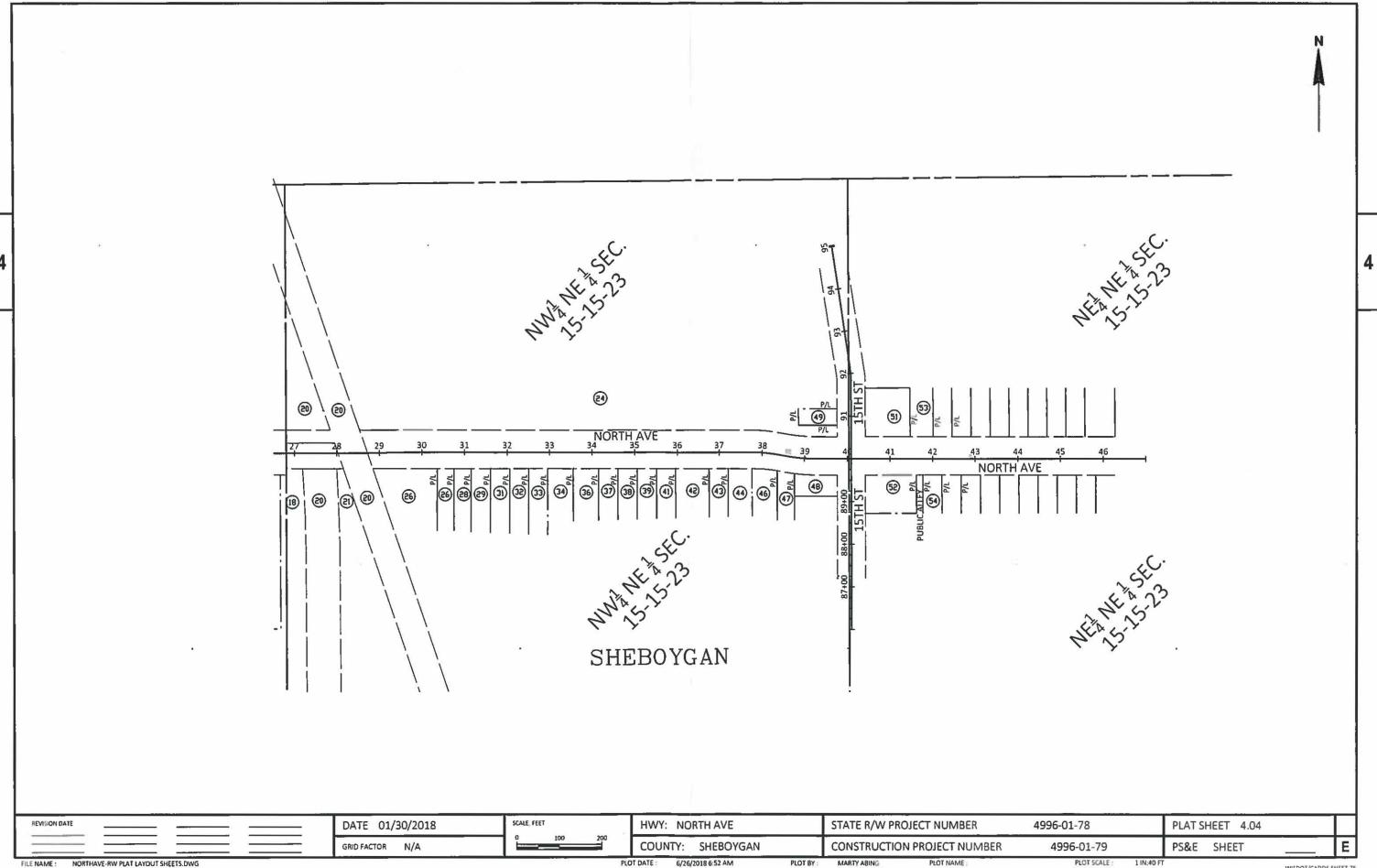
Common		that the foregoing City of Sheboygan,	
Dated .		20	 City Clerk
Approv	ed	20	, Mayor

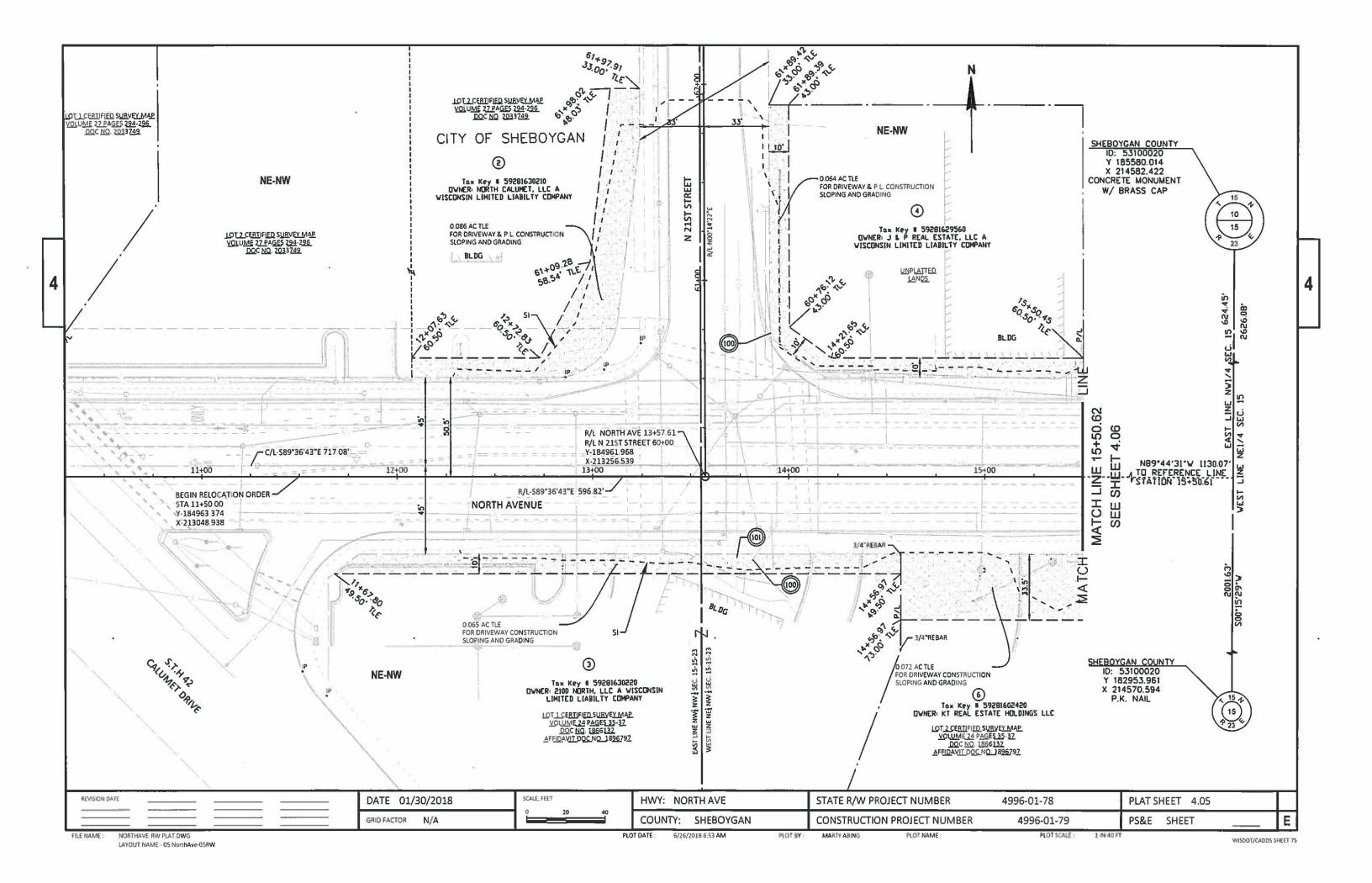


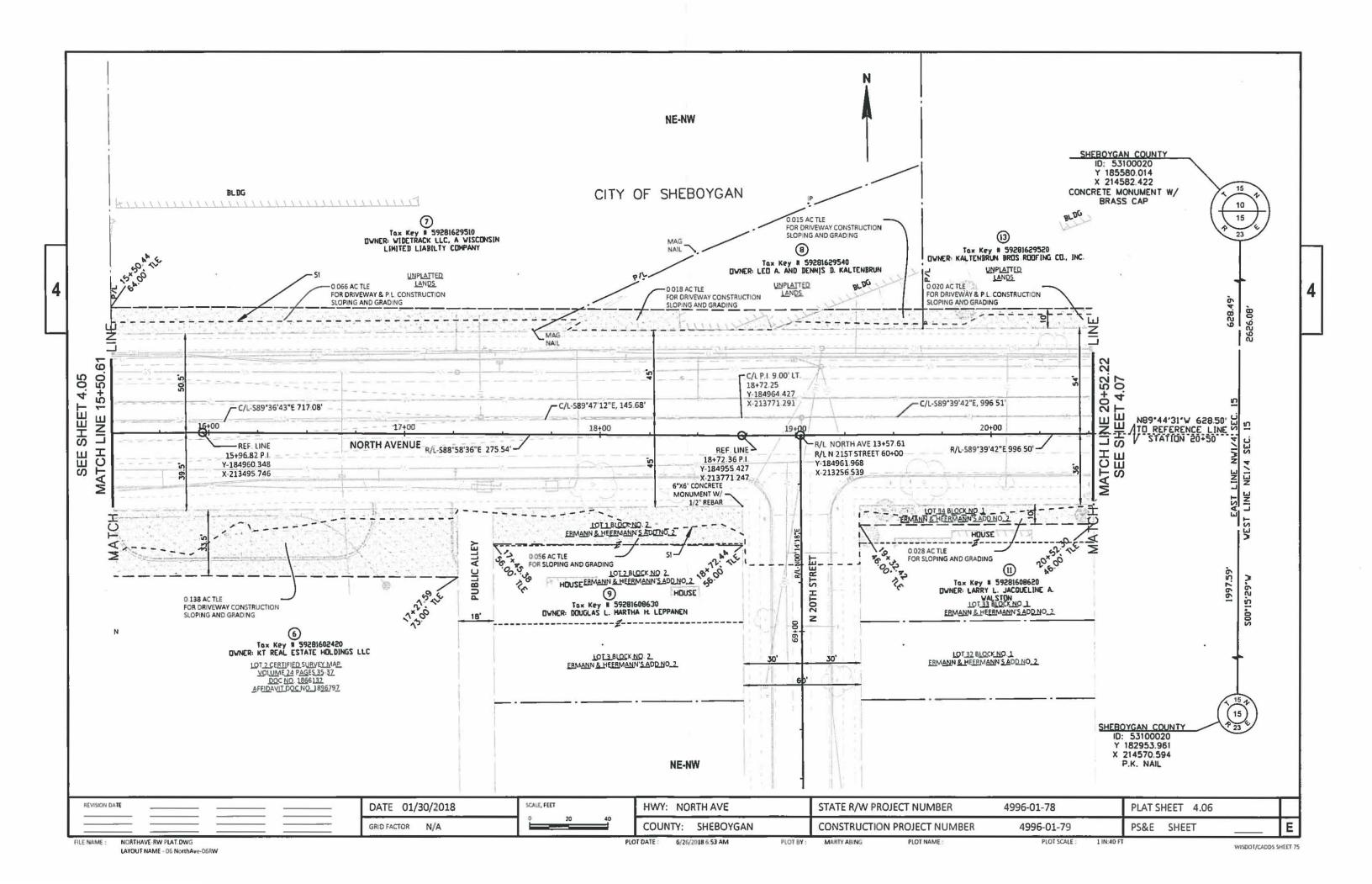
u.	
ь.	- 44
и	
m	
ш	-

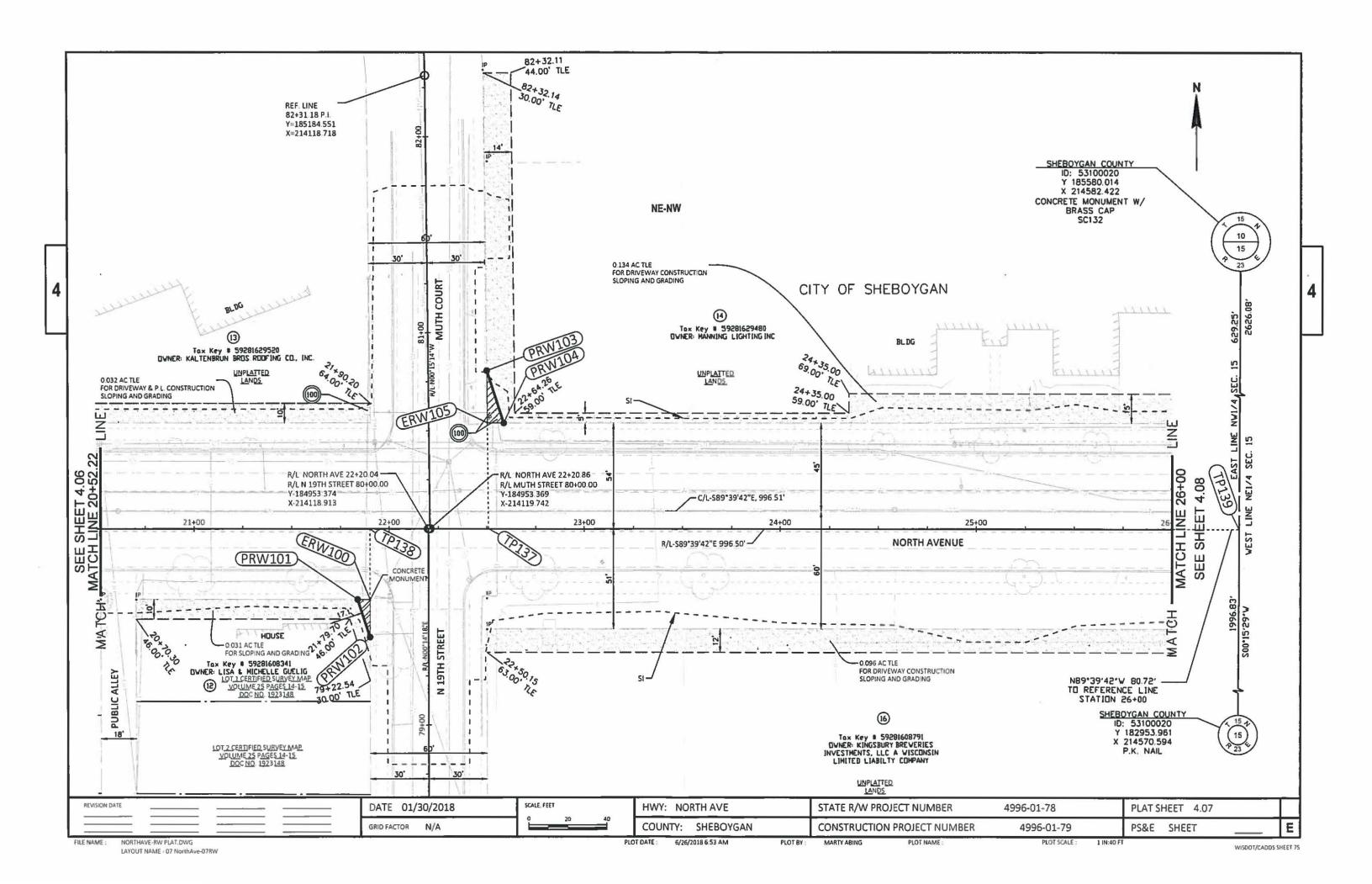
DARCEL I	SHEET	SCHEDULE OF LAND & INTEREST REQUIRED TAX KEY INTEREST TOTAL RWACKES REQUIRED					TOTAL	IDED	TOTAL ACRES	TLE PLE		LICHAMAN EACEMENT		
PARCEL	NUMBER		OWNER(S)		NUMBER	REQUIRED	ACRES	NEW	EXISTING		REMAINING	ACRES	ACRES	HIGHWAY EASEMENT ACRES
2	4.05	NORTH CAL	UMET, LLC A WISCONSIN LIMITED LIABILITY COM	PANY	59281630210	TLE	0.491	1,5_0	LANGTING	TOTAL	TO THE STATE OF	0.086	AOTES	AUNES
3	4.05		RTH, LLC A WISCONSIN LIMITED LIABILTY COMPA		59281630220	TLE	1.133					0.065		-
4	4.05		STATE, LLC A WISCONSIN LIMITED LIABILITY CON		59281629560	TLE	0.504		 	_		0.064		
*	4,05	JAFREALE	STATE, LLC A VISCONSIIN LIVITED LABILTY CON	AFANT	39201029300	ICE	0.504		-			0.004		
6	4.05, 4.06	121	KT REAL ESTATE HOLDINGS LLC		59281602420	TLE	2.109	-				0.210		
		THE STATE OF THE S	7-					+			 			
7	4.06	PHOENIX SHE	BOYGAN LLC, A WISCONSIN LIMITED LIABILTY CO	DMPANY	59281629510	TLE	6.066					0,066		
8	4.06		DENNIS D. KALTENBRUN		59281629540	TLE	0.195					0.033		
9	4.06		DOUGLAS L. MARTHA H. LEPPANEN		59281608630	TLE	0.291		0.000			0.056		
11	4.06		LARRY L. JACQUELINE A. WALSTON		59281608620	TLE	0.163					0.028		
12	4.07		LISA MICHELLE GUELIG		59281608341	FEE & TLE	0.143	0.001		0.001	0.142	0.031	1	ĺ
13	4.06, 4.07	******	KALTENBRUN BROS, ROOFING CO., INC.		59281629520	TLE	0.863					0.052		
14	4.07, 4.08		MANNING LIGHTING INC		59281629480	FEE&TLE	3.040	0.003		0.003	3.037	0.162		
16	4.07, 4.08	KINGSBURYBREWERE	S INVESTMENTS, LLC A WISCONSIN LIMITED LIA	BILTY COMPANY	59281608791	TLE	3.438) T. S.		0.115	-	
	4.07, 4.00	THOUSON'S BILLIA		DIETT COM ANT	33201000731	+	0.400	-	1			0.110	1	
40	4.00	ODAFTE DI ACTICO	ACQUIRTION I LO A MACCONIONI MATTE LIADI	TYCOMPANY	59281608760	TLE	4.040	-			-	0.042		1
18	4.08	CRAFTED PLASTICS	ACQUISMON, LLC, A WISCONSIN LIMITED LIABIL	IT COMPANT		ILE	1.810					0.013		
20	4.08		UNION PACIFIC RAILROAD		59281626405, 59281626410 & 59281629400	TLE & HE	a/.					0.108		0.028
21	4.08		PLASTICS ENGINEERING COMPANY	The same of the sa	59281626422	PLE	1.130			i			0.007	
	4.08, 4.09, 4.10		PLASTICS ENGINEERING COMPANY		59281629040	FEE & TLE	18.850	0.023		0.023	18.827	0.350	1	
26	4.08		DENNIS A. STONE	-	59281626430	TLE	0.363					0.053		
	4.00	No.	DENING A. GIONE		33201020430	1 122	0.505					0.000		
	400		LEAKET LOOLH LAIG		50004500440	7.5	0.440				-	0.044		1
27	4.08		KENNETH SCHILLING		59281626440	TLE	0.118					0.014	-	
8	4.08		STEPHANE D. VAN DE WEGHE		59281626450	TLE	0.118	_				0.014		
29	4.08, 4.09		MEE YANG	->+-	59281626460	TLE	0.133					0.015		
31	4.09		PATRICIA H. SIENKIEWICZ		59281626470	TLE	0.133					0.015		
								İ						
32	4.09		TREE OF LIFE PROPERTIES, LLC		59281626480	TLE	0.133			ļ		0.015		
33	4.09		MARK S. BUTZEN		59281626490	TLE	0.133	T .				0.013		
34	4.09	-	CARRIE S. WILLIAMS		59281626500	TLE	0.178					0.018		
36	4.09	1.00	JOHN L, VAN GROTHEEST		59281626510	TLE	0.178					0.014		
		1		889								*****		
37	4.09		LARRY M. & CARLA M. VAN DYKE		59281626520	TLE	0.133					0.010		
38	4.09	MADIAK	ZACHARI PERSONAL ASSET TRUST UTA 08-26-1	009	59281626530	TLE	0.133				 	0.012		
30		WARK N.		330										
	4.09		SHAWN R. HANSEN		59281626540	TLE	0.133	_	-			0.014		
41	4.09		PAMELA J. NESPODZANY		59281626550	TLE	0.136					0.015		
42	4.09, 4.10		JOSEPH P. BONELLI		59281626560	TLE	0.237					0.026		
43	4.10		FRED J. & NICOLE M. DEKANICH		59281626570	TLE	0.133					0.021	,	
44	4.10		JAMES N. WAGNER		59281626580	TLE	0.163					0.025		
46	4.10		TIMOTHY STEVENS		59281626590	TLE	0.178					0.028		
			4.4.4											
47	4.10		SYLVIA A. MOORE TRUST DATED. JENUARY 13,	The second secon	59281626660	TLE .	0.110					0.012		
48	4.10	ACCURATE F	EPAIRS, LLC A WISCONSIN LIMITED LIABILTY CO	MPANY	59281626610		0.095	0.555	_	0.000	0.077	0.037		0.013
49	4.10	A 17.00	SHEILA & CARLA MATLIN	<u> </u>	59281626220		0.081	0.003		0.003	0.078	0.011		0.044
51	4.10	ADIIH	ILLC, A WISCONSIN LIMITED LIABILTY COMPANY		59281708890	HE & TLE	0.275	1	-	-		0.055	+	0.011
52	4.10	RRI INS CLIE	OPRACTIC OFFICE, S.C., A WISCONSIN CORPOR	RATION	59281718060	HE & TLE	0.248					0.042		0.013
53	4.10	BRONS CELL	DANIEL C. WILSON	W.1.1967.1	59281708900	TLE	0.143		-	 		0.006		0.013
54	4.10	S	TEVE M. MUELLER & SARAH A. OPPENEER		59281718050	TLE	0.116					0.005		
55	4.10		SERVATION DEVELOPMENT LLC & WILLIAM WE	SSING	59281709655		1.690					0.009		
		SCHEDULE OF LAND &	INTEREST REQUIRED				-							
RCEL	SHEET		INTEREST							5 s				
MBER	NUMBER	OWNER(S)	REQUIRED		OWNER'S	NAME ARE	SHOWN FOR	REFERENCE	PURPOSES	ONLY AND	ARE SUBJECT	7		
100	4.05, 4.07, 4.10	AT&T-WISCONSIN	RELEASE OF RIGHTS		TO CHAN	IGE PRIOR TO	THE TRANS	SFER OF LA	AND INTEREST	TO THE	CITY.	ļ		
101	4.05, 4.08	PAETEC (a.k.a Windstream)	RELEASE OF RIGHTS							480				
REVISION D	ATE		DATE 01/30/2018	SCALE, FEET	HWY: NORTH	AVF	F	STATE R/M	PROJECT NU	IMRER	4996-0	1-78	PLATC	HEET 4.02
	<u> </u>			0 20 40						-		4 70		
			GRID FACTOR N/A		COUNTY: 5H	FROVCAN		CONSTRUC	TION DOOLE			6-01-79	000.5	SHEET

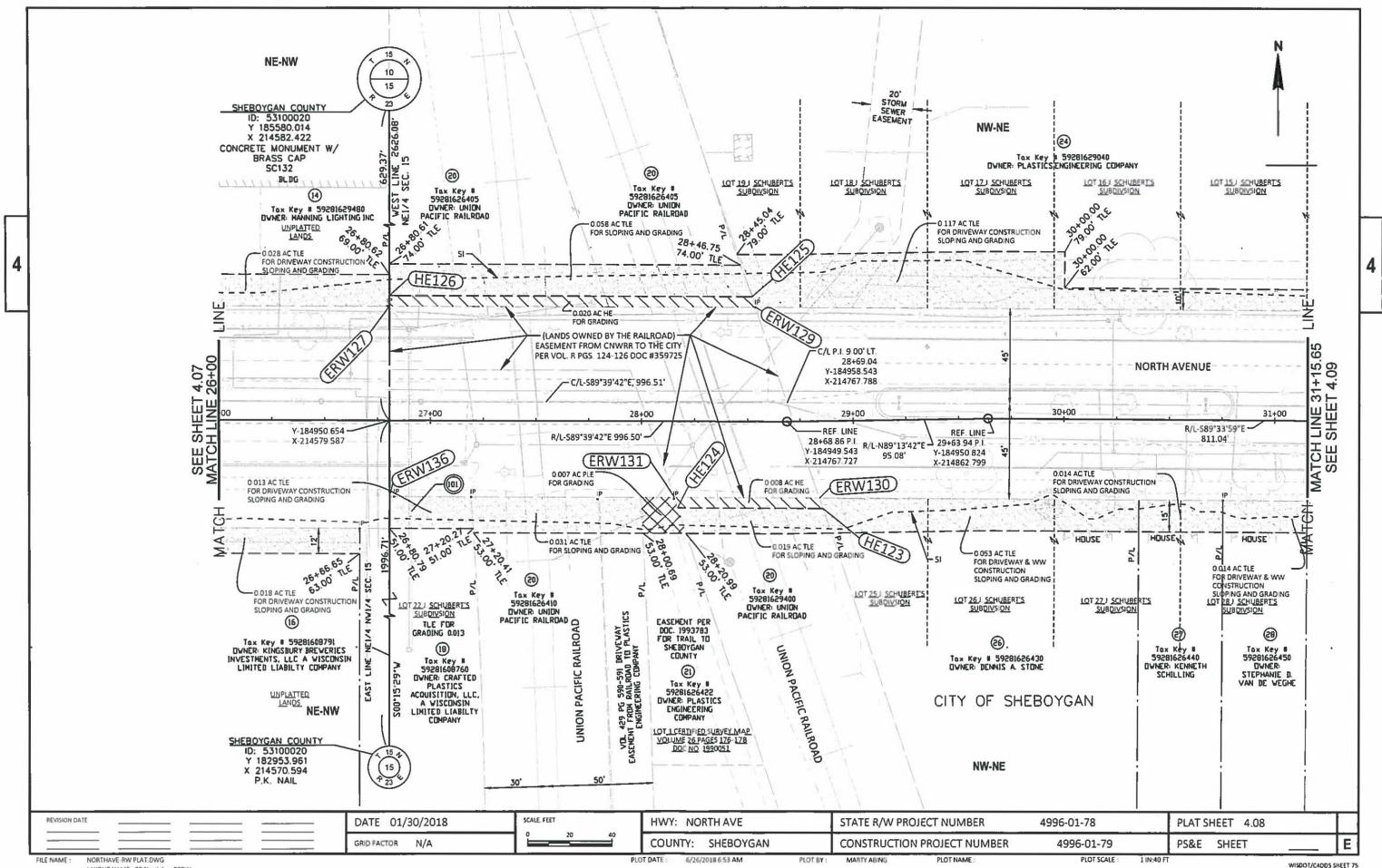


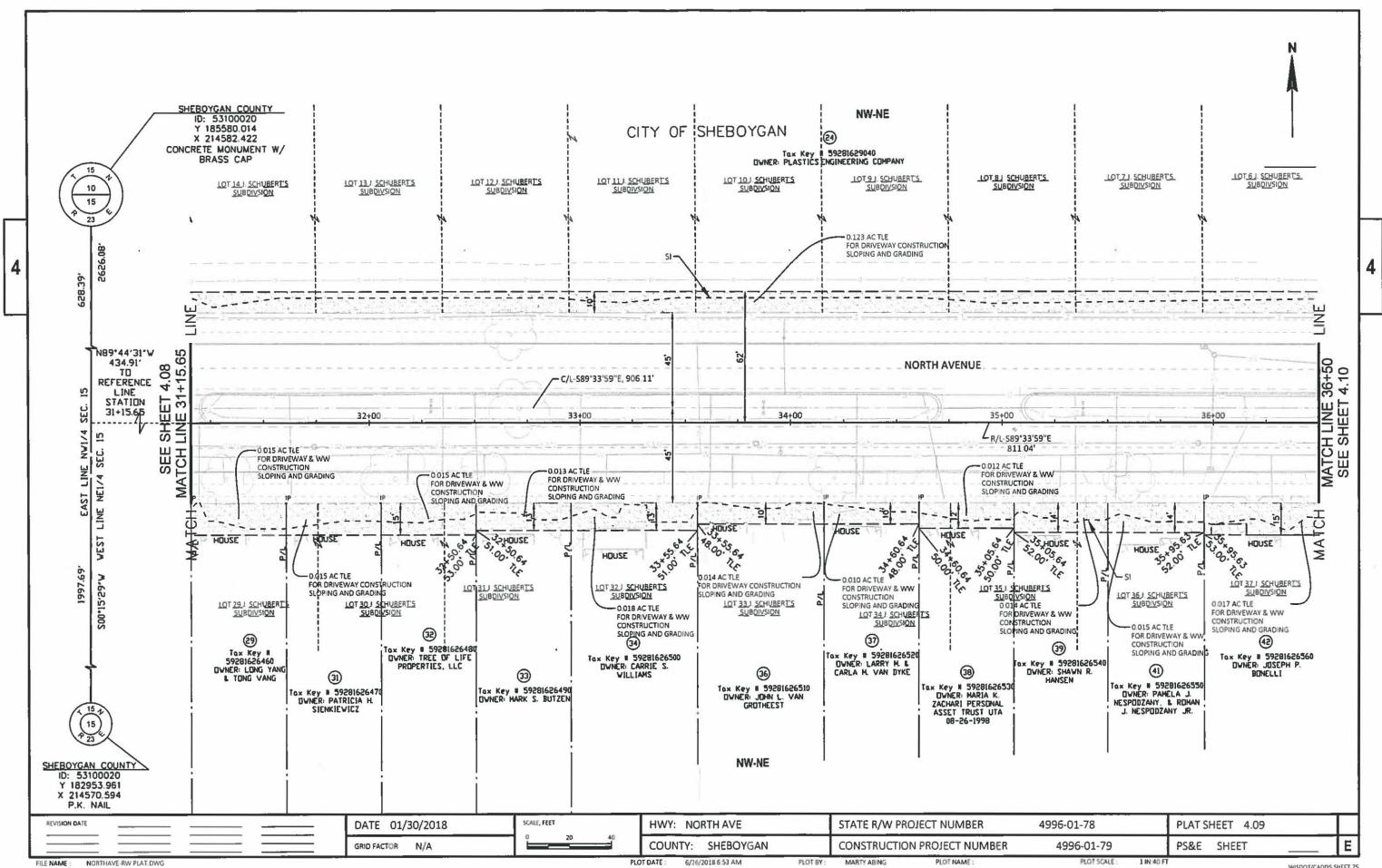


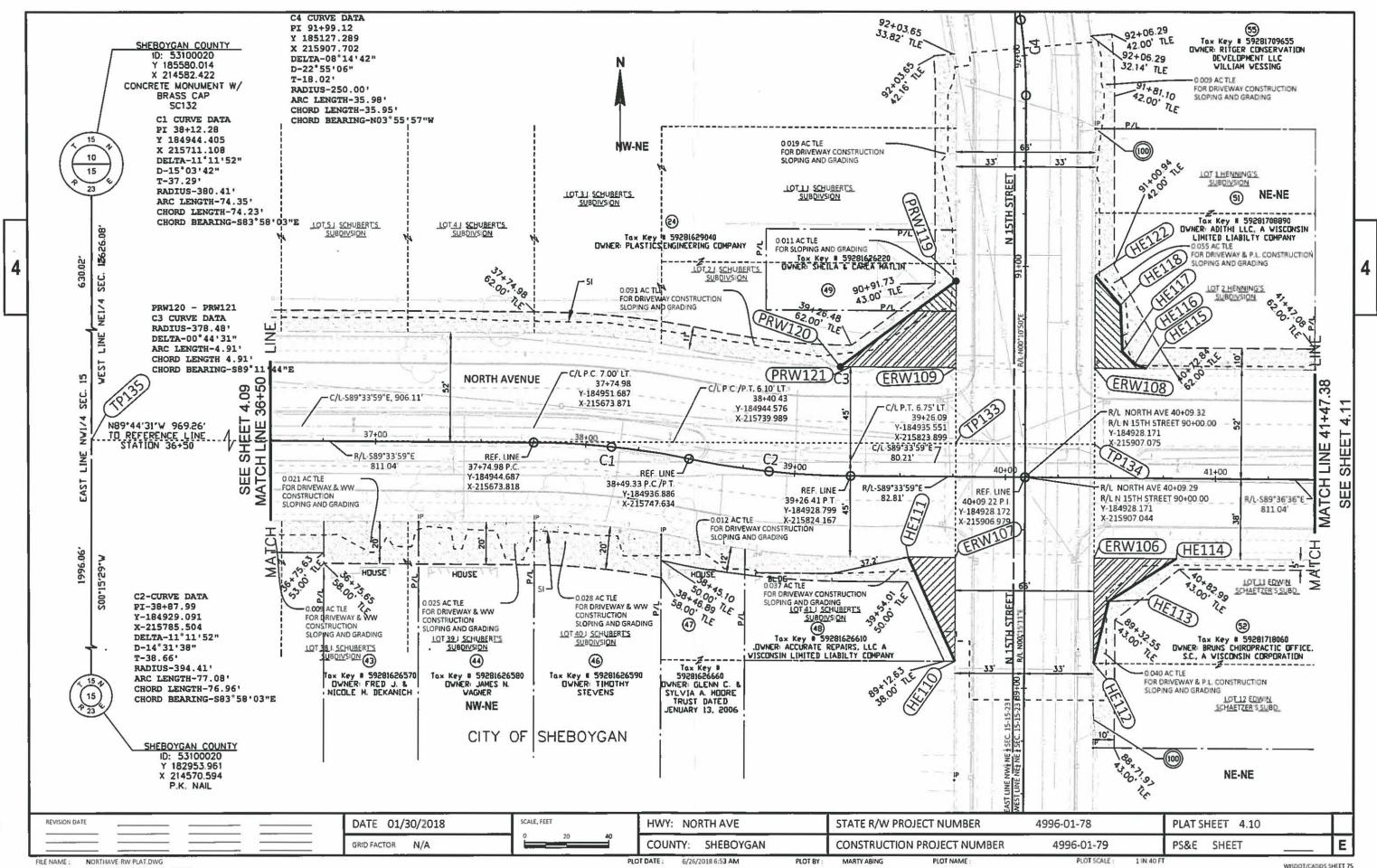


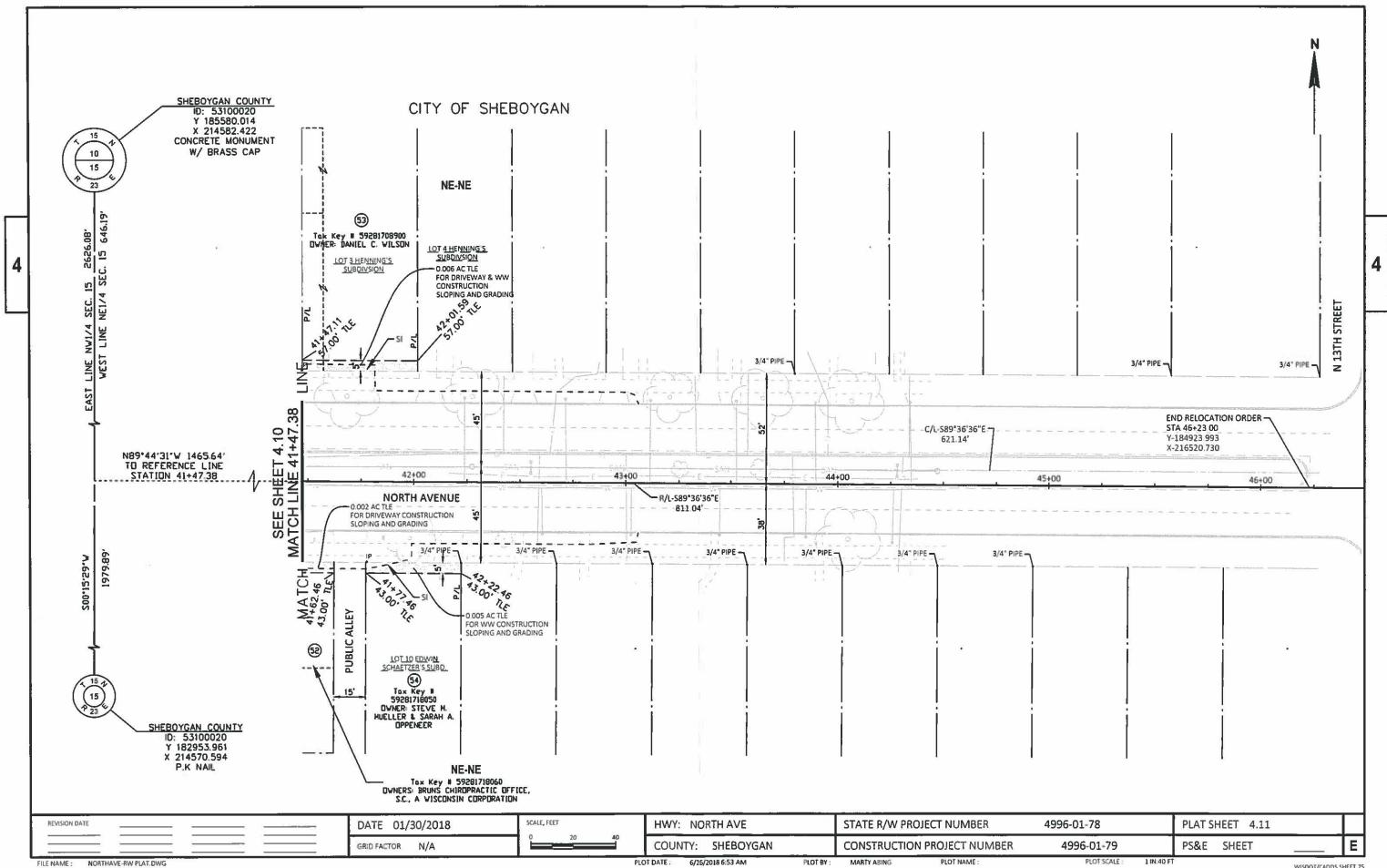












BEARING

S00°15'29"W

DISTANCE

629.37

COURSE TABLE REPORT

END PT NAME

TP139

START PT

NAME

SC132

SHEET	4.08

	STATION & OFFSET TABLE									
POINT	ALIGN STATION OFFSET		OFFSET	Y COORDS	X COORDS					
HE123	North Ave	28+85,10	41.35 RT	184908.417	214784.518					
HE124	North Ave	28+16.89	41.00 RT	184908.850	214715.515					
ERW130	North Ave	28+83.49	36.32 RT	184913.428	214782.846					
ERW131	North Ave	28+15.18	36.00 RT	184913 861	214713 836					
ERW136	North Ave	26+80.77	36.00 RT	184914 655	214579.425					
ERW129	North Ave	28+53.54	54.03 LT	185003 659	214752.730					
ERW127	North Ave	26+80.64	54.00 LT	185004.654	214579.831					
HE125	North Ave	28+51 84	59.03 LT	185008 668	214751 058					
HE126	North Ave	26+80 64	59.00 LT	185009.654	214579.853					

PLAT SHEET 4.12

PS&E SHEET

	S	TATION & O	FFSET TABLE			
POINT	ALIGN	STATION	OFFSET	Y COORDS	X COORDS	
ERW100	North Ave	21+90.10	36.00 RT	184917.551	214088.76	
PRW101	North Ave	21+83.75	36.00 RT	184917.589	214082.41	
TP139	North Ave	26+80.72	0.00	184950.654	214579.58	
TP137	North Ave	22+50.87	0.00	184953.192	214149.74	
TP138	P138 North Ave		- 0.00	184953.551	214088.91	
PRW104	North Ave	22+58.64	54.00 LT	185007.145	214157.83	
ERW105	05 North Ave 22+5		54.00 LT	185007.194	214149.504	
9	S.	TATION & OI	FSET TABLE		~	
POINT	ALIGN	STATION	OFFSET	Y COORDS	X COORDS	
PRW103	Muth Ct	80+80.37	30.00 RT	185033.869	214149.386	
	ST	FATION & OF	FSET TABLE			
POINT	ALIGN	STATION	OFFSET	Y COORDS	X COORDS	
		7112-				

	S	TATION & O	FFSET TABL	E		
POINT	ALIGN	STATION	OFFSET	Y COORDS	COORDS	
ERW100	North Ave	21+90.10	36.00 RT	184917.551	214088.764	
PRW101	North Ave	21+83.75	36.00 RT	184917.589	214082.419)
TP139	North Ave	26+80.72	0.00	184950.654	214579.587	
TP137	North Ave	22+50.87	0.00	184953.192	214149.74	
TP138	North Ave	21+90.04	- 0.00	184953.551	214088.914	
PRW104	North Ave	22+58.64	54.00 LT	185007.145	214157.838	
ERW105	North Ave	22+50.31	54.00 LT	185007.194	214149.504	
	5'	TATION & O	FFSET TABL			
POINT	ALIGN	STATION	OFFSET	Y COORDS	X COORDS	
PRW103	Muth Ct	80+80.37	30.00 RT	185033.869	214149.386	
	S ⁻	FATION & OI	FSET TABLE			
POINT	ALIGN	STATION	OFFSET	Y COORDS	X COORDS	
PRW102	N 19th St	79+44.85	30.00 LT	184898.354	214088.684	٠

SHEET	4.07

COURSE TABLE REPORT

COURSE TABLE REPORT

END PT NAME

HE126

ERW127

EW129

HE125

HE126

END PT NAME

ERW136

ERW131

ERW130

HE123

HE124

ERW131

BEARING

500°15'29"W

S00°15'29"W

S89°40'13"E

N18°27'25"W

N89*40'13"W

BEARING

500°15'29"W

589*39'42"E

589°38'26"E

S18*27'25"E

N89*38'26"W

N18*31'23"W

DISTANCE

570.37

5.00

172.90

5.28

171.21

DISTANCE

665.37"

134.41

69.00'

5.28"

69.01

5.28"

1		COURSE	TABLE REPORT	*
	START PT NAME	END PT NAME	BEARING	DISTANCE
	SC132	TP135	S00*15'29"W	630 02'
	TP135	TP133	589°44'31"E	1294.54
	TP133	ERW107	500* 15' 11"W	54.00'
	ERW107	HE110	S00° 15' 11"W	49.221
	HE110	HE111	N24° 03' 49"W	54.09'
П	HE111	ERW107	589° 33' 59"E	22.27'
			The Constant	No.

COURSE TABLE REPORT

BEARING

S00°15'29"W

589°44'31"E

N00° 10' 50"E

N89" 33' 59"W

N53" 36' 09"E

S00*10'50"W

SEE CURVE DATA

DISTANCE

630 02"

1294.54

36.00

50.00'

68.38"

41.02

POINT

HE114

ERW106

ERW107

HE111

TP134

TP133

TP135

HE115

ERW108

ERW109

PRW121

PRW120

HE116

END PT NAME

TP135

TP133

ERW109

PRW121

PRW120

PRW119

ERW109

START PT

NAME

SC132

TP135

TP133

ERW109

PRW121

PRW120

PRW119

COURSE TABLE REPORT								
START PT NAME	END PT NAME	BEARING	DISTANCE					
SC132	TP135	S00°15'29'W	630.02'					
TP135	TP134	589*44'31"E	1360.55'					
TP134	ERW106	500° 15' 11"W	53.93'					
ERW106	HE114	S89* 36' 36"E	39.15'					
HE114	HE113	557° 51' 06"W	38.08'					
HE113	HE112	S13° 37' 30"W	30.27					
HE112	ERW106	N00" 15' 11"E	49.95					

	COURSE	TABLE REPORT	
START PT NAME	END PT NAME	BEARING	DISTANCE
SC132	TP135	500°15'29"W	630.021
TP135	TP134	589*44*31*E	1360.55'
TP134	ERW108	N00" 10" 50"E	36.07
ERW108	HE122	N00° 10' 50"E	43.91'
HE122	HE118	540° 30' 40"E	18 41'
HE118	HE117	S02" 25' 18"E	22.03
HE117	HE116	S44° 42' 53"E	8.501
HE116	HE115	568° 58' 27"E	5.68'
HE115	ERW108	N89° 36' 35"W	24.30

CI	EET	4.1	0
1	{F F I	4 1	ш
-			. ~

STATION & OFFSET TABLE

OFFSET

38.00 RT

38.00 RT

38.25 RT

38.25 RT

15.93 LT

15.75 LT

0.65 RT

52.00 LT

51.75 LT

51.75 LT

51.74 LT

COORDS

184889 947

184890 172

184890.340

184943 872

52.00 LT | 184979.781 | 215964.541

184980.171

184980.550

184980.619

40+61.12 | 54.00 LT | 184981.817 | 215959.244

184889.680 215979.027

184944 170 215874.125

184950 000 214579 584

184979.947 215940.238

COORDS

215939.876

215873.876

215851.604

215940 124

215874.238

215824.239

215819.326

STATION

40+81.53

40+42.38

39+76.41

39+54.14

40+42.26

39+76.25

26+80.72

40+66.43

40+42.13

39+76.09

39+26.04

39+20.39

ALIGN

North Ave

POINT	ALIGN	STATION	OFFSET	Y COORDS	X COORDS
HE112	N 15th St	89+11 97	33.00 RT	184840 001	215939.655
HE110	N 15th St	89+12 63	33.00 LT	184840 952	215873.659
HE113	N 15th St	89+41.42	40.00 RT	184869.417	215946.785
	S	TATION & OF	FSET TABLE		
POINT	ALIGN	STATION	OFFSET	Y COORDS	X COORDS
HE117	N 15th St	90+59.83	46.00 RT	184987.858	215953 263
HE118	N 15th St	90+81.84	45 00 RT	185009.865	215952.332
PRW119	N 15th St	90+92 92	33 00 LT	185021 195	215874.367
HE122	N 15th St	90+95 79	33 00 RT	185023 858	215940.376

* ***	HWY:	NO	RTH AVE
4	COUNT	Y:	SHEBOY
- 71		100	-tr

SCALE, FEET

COUNTY: SHEBOYGAN PLOT DATE: 6/26/2018 6:53 AM

START PT

NAME SC132

HE126

ERW127

EW129

HE125

START PT

NAME SC132

ERW136

ERW131

ERW130

HE123

HE124

MARTY ABING

4996-01-79 PLOT SCALE:

FILE NAME : NORTHAVE-RW PLAT.DWG LAYOUT NAME - 12 NorthAve-12RW

REVISION DATE

WISDOT/CADDS SHEET 7S

DATE 01/30/2018 GRID FACTOR N/A

CONSTRUCTION PROJECT NUMBER

STATE R/W PROJECT NUMBER

4996-01-78



R.	ο.	No.	_	18	_	19.	Bv	CITY	CLERK.	July	16,	2018.

Submitting a communication from Scott Steinberg requesting a waiver from the Sex Offender Residency requirements in order to reside at 1013 Humboldt

GHPS

CITY	CLERK	

Date: 7-10-	18
My name is:	COTT STEINBERG
	waiver to the Sexual Residency Requirements so I may live at:
Signature:	Scoules
Phone Number:	920 - 287-4838

Any applications for a waiver from the Sex Offender Residency restrictions received by Noon on the Thursday prior to the following Monday's Council meeting will be submitted to that Council for referral to Licensing, Hearings, and Public Safety Committee. Anything after Noon on Thursday will not go to Council until the next Council meeting.

This will allow the Police Department to complete the necessary work they do to prepare for the Licensing, Hearings, and Public Safety Committee meeting.

Thank you for all your cooperation in the matter.

in the second en. Haranger of pictures in 可能**能够的能**。



R. O. No. - 18 - 19. By CITY CLERK. July 16, 2018.

Submitting a communication from Dakota Knabe requesting a waiver from the Sex Offender Residency requirements in order to reside at 1508 Indiana Avenue, Apt. 7.

LUB

CITY CLERK

Date: 7-10-18
My name is: Dakota Knabe
I am requesting a waiver to the Sexual Residency Requirements so I may live at:
Signature: Dalota Krube
Phone Number: 920-20 1-07/

Any applications for a waiver from the Sex Offender Residency restrictions received by Noon on the Thursday prior to the following Monday's Council meeting will be submitted to that Council for referral to Public Protection and Safety. Anything after Noon on Thursday will not go to Council until the next Council meeting.

This will allow the Police Department to complete the necessary work they do to prepare for the Public Protection and Safety meeting.

Thank you for all your cooperation in the matter.

II

Res. No. - 18 - 19. By Alderperson Wolf. July 16, 2018.

A RESOLUTION officially recognizing the Vollrath/North Point Neighborhood Association.

WHEREAS, the Mayor and Common Council of the City of Sheboygan, along with its staff and citizens, recognize the importance of developing and maintaining healthy neighborhoods throughout the community; and

WHEREAS, the City of Sheboygan values citizen involvement and wishes to reach out to all segments of the community by supporting the formation of effective neighborhood associations; and

WHEREAS, the Vollrath/North Point Neighborhood Association has been organized by residents of the City of Sheboygan with a mission statement as follows:

To build community by providing a forum for sharing information, bringing neighbors together, promoting activities, and fostering civic involvement in our diverse community.

The primary goals of the Vollrath/North Point Neighborhood Association are to:

- Promote neighborliness, cooperation and good will among the members of our neighborhood;
- Facilitate neighborhood conversation and consensus on important topics and to provide a neighborhood voice;
- Hold meetings to serve as a forum for neighbors to communicate with each other and with various city departments;
- Represent the neighborhood and its residents in the wider Sheboygan community; and
- Develop local leadership and resources to effectively deal with neighborhood issues; and

WHEREAS, the Vollrath/North Point Neighborhood Association will serve residents of the City of Sheboygan in the neighborhood bounded by the south side of Geele Avenue on the north between North 3rd and North 4th Street and then extending to the lake, north side of Superior Avenue on the south from North 4th Street to the lake, North 4th Street on the west from Geele Avenue to Superior Avenue and the lake on the east from Geele Avenue to Superior Avenue.

WHEREAS, the Vollrath/North Point Neighborhood Association shall become a member of the Mayor's Neighborhood Leadership Cabinet (MNLC) and be eligible to apply for grant funds through grant programs offered by the MNLC.

NOW, THEREFORE, BE IT RESOLVED: That the City of Sheboygan, whose Mayor and Common Council are herein assembled, officially recognizes the Vollrath/North Point Neighborhood Association.

Amp Over

	t the Mayor, Common Council and staff of the their support and cooperation in addressing
the needs of the citizens of the in general.	neighborhood in particular and the community
I HEREBY CERTIFY that the f	oregoing Resolution was duly passed by the
Common Council of the City of She	aboygan, Wisconsin, on the day of
	20, City Clerk
	20, Mayor
1100104	, mayor

	*	
Res. No 18 - 19. By Alde	erpersons Wolf and Sorenson. July 16,	2018.
A RESOLUTION authorizing e	executing an easement for a mini-stor	m sewer.
	city Clerk are hereby authorized and to for the City to construct a mini-sto	
Larry M. Samet and Mary Ka	y Vincent-Samet, 715 Pershing Avenue	
Padie Works		
	foregoing Resolution was duly passe heboygan, Wisconsin, on the	
		ty Clerk
	20	

EASEMENT

THIS INDENTURE, made this 3rd day of July, 2018, by Larry M. Samet and Mary Kay Vincent-Samet, husband and wife residing at 715 Pershing Avenue, Sheboygan, Wisconsin 53081, "GRANTOR," and the City of Sheboygan, a Municipal Corporation of the State of Wisconsin, "GRANTEE";

Return To: City Attorney 828 Center Avenue, Suite 304 Sheboygan WI 53081-4442

> 59281-012160 Tax Parcel No.

WITNESSETH:

KNOW ALL MEN BY THESE PRESENTS, that the said GRANTOR, in consideration of the sum of one (\$1.00) dollar and other valuable consideration in hand paid by said GRANTEE, receipt whereof is hereby confessed and acknowledged, and the covenants hereinafter contained, hereby grants a permanent easement to GRANTEE for municipal purposes, to construct and maintain a mini-storm sewer in, under, and along the east 34 feet of the north 28 feet of the west 60 feet of the east one-half of the vacated public playground of the following described property:

LOT FIVE (5) EXCEPT THE EAST FIFTEEN (15) FEET, AND ALL OF LOT SIX (6), BLOCK TWO (2), ALSO THE WEST SIXTY (60) FEET OF THE EAST ONE-HALF OF VACATED PLAYGROUND ADJACENT TO LOTS ONE (1) AND (2), BLOCK TWO (2), ALSO THE NORTH SEVEN (7) FEET OF VACATED EAST-WEST ALLEY ADJACENT, NORTH SHORE SUBDIVISION NO. ONE (1), CITY OF SHEBOYGAN, SHEBOYGAN COUNTY, STATE OF WISCONSIN

The GRANTOR further grants unto the GRANTEE, its successors and assigns, the right, privilege and easement to enter on said premises for the purposes of laying, patrolling, maintaining, cleaning, repairing and renewing said mini-storm sewer.

GRANTEE shall not specially assess GRANTOR for the mini-storm sewer construction. However, GRANTOR acknowledges and agrees that no site restoration is to be provided by GRANTEE in connection with construction of the mini-storm sewer.

The covenants herein contained shall be binding upon the parties hereto and their successors and assigns.

IN WITNESS WHEREOF, the GRANTOR, has caused the execution of this document on this 3rd day of 3ulu, 2018.

9 ~			
Jan Just			Man Ky Vinent Land
Larry M. Samet			Mary Way Vincent-Samet
(Sign in the presence of a No	otary Public)		(Sign in the presence of a Notary Public)
			STATE OF THE PARTY
STATE OF WISCONSIN) 8		NA CONTRACTOR OF THE PROPERTY
SHEBOYGAN COUNTY) §)		PUBY OF
	,	.1	We with
Personally came before			
•		me kn	own to be the parson(s) who executed the foregoing
instrument and acknowledge	ed the same.		Malinos Clauses
			Notary Public-Sheboygan County
			My commission expires 7-24-21
	ACCEPTED I	3Y:	CITY OF SHEBOYGAN
		BY:	
		DI:	Michael Vandersteen
			Mayor
	ATT	EST:	
			Meredith DeBruin City Clerk
STATE OF WISCONSIN)		
DIMID OF WISCONSIN) §		
SHEBOYGAN COUNTY)		
Personally came before			
			Clerk, of the above-named municipal corporation, to discovere control corporation, and acknowledged that they executed
the foregoing instrument as s			
the fologoing matument as a	den officers of	said co	ipolation, by its authority.
		-	y Public-Sheboygan County
		IVIY CO	mmission expires
Acceptance is author	ized by and in a	ccorda	nce with Res. No
This instrument drafted by:			
Charles C. Adams			

Wisconsin State Bar No. 01021454



R. C. No. _____ - 18 - 19. By FINANCE AND PERSONNEL COMMITTEE. July 16, 2018.

Your Committee to whom was referred Res. No. 50-18-19 by Alderpersons Rindfleisch and Bohren authorizing a transfer of appropriations in the 2018 Budget; recommends passing the Resolution. Committee I HEREBY CERTIFY that the foregoing Committee Report was duly accepted and adopted by the Common Council of the City of Sheboygan, Wisconsin, on the _____, day of ______, 20_____. Approved______, Mayor

Res. No. $\frac{50}{18}$ - $\frac{18}{19}$. By Alderpersons Rindfleisch and Bohren. July 2, 2018

A RESOLUTION to authorize a transfer of appropriations in the 2018 Budget.

That the Finance Director be and is hereby authorized and directed to make the following transfers of appropriations in the 2018 Budget for the purposes of:

Establish appropriation for contribution from Alliant Energy Foundation for Fire Department fire-fighting supplies.

FROM	TO	AMOUNT
General Fund	General Fund	
Contributions	Fire Department Supplies	
10122100-467101	10122100-530500	\$1,000

Establish appropriation for contributions from Sheboygan County for Fire Department to recalibration equipment.

FROM	TO	AMOUNT
General Fund	General Fund	
Contributions	Fire Department Safety Equipment	
10122100-467101	10121100-530256	\$1,040

Francet

Establish appropriation to enter into contract for TIF 19 planning. The advance will be repaid with interest from future increment.

FROM
TO
AMOUNT

General Fund
Advance to TIF 19
Contractor Services
101-253000

AMOUNT

TIF 19 Capital Project Fund
Contractor Services
42961100-521900

\$11,600

James a-Bibra



R. C. No. _____ - 18 - 19. By PUBLIC WORKS COMMITTEE. July 16, 2018.

Your Committee to whom was referred Res. No. 52-18-19 by Alderperson Wolf authorizing a professional services agreement with Ruekert-Mielke for the design phase of the Southside Sanitary Sewer Study for the City of Sheboygan; recommends passing the Resolution.

ruz

I HEREBY CERTIFY th and adopted by the Common day of	n Council	of the	Sheboygan,	was duly	
Dated	20_			, Cit	y Clerk
Approved	20	•	 		, Mayor

52 - 18 - 19. By Alderperson Wolf. July 2, 2018. A RESOLUTION authorizing a professional services agreement with Ruekert-Mielke for the design phase of the Southside Sanitary Sewer Study for the City of Sheboygan. WHEREAS, the City is acting as the lead agency for the Southside Sanitary Sewer Study; and WHEREAS, the proposal for services submitted by Ruekert-Mielke was considered the most justifiable after being reviewed by a team of City

RESOLVED: That the proposal of Ruekert-Mielke for the design phase of the Southside Sanitary Sewer Study is deemed most advantageous, and the appropriate City officials are hereby authorized to enter into a professional service agreement with Ruekert-Mielke in an amount not to

exceed \$97,560; payment from Account No. 60134110-521900.

Publiciones

Staff.

		of the	E Sheboyg		solution consin, o		lly passed	by the
Dated _			 20	_•			, City	Clerk
Approve	ed		 20	_•		.,,		Mayor



W233 N2080 Ridgeview Parkway • Waukesha, WI 53188-1020 • Tel. (262) 542-5733

June 13, 2018

Mr. David H. Biebel Director of Public Works Department of Public Works City of Sheboygan 2026 New Jersey Avenue Sheboygan, WI 53081-4714

RE: Southside Sewer Study

Dear Mr. Biebel:

Based upon our previous discussions, we have prepared the following Scope of Services for a study of the future sanitary sewer needs for an area on the south side of the City of Sheboygan in the City and Town of Wilson.

Our client will be the City of Sheboygan and the Study will be led and directed by you. Participation by others including the Town of Wilson, Bay Lake Regional Planning Commission, the Wisconsin Department of Natural Resources, Aldrich Chemical, Alliant Energy, Kohler Company and Village of Kohler, will be through you.

Flow Metering

Currently, the City is conducting flow metering at 5 manholes in sections of the existing sanitary sewerage system in the Study area. As the Study progresses, additional flow metering may be necessary at additional locations in order to determine the current remaining capacity in the critical segments of the existing sewers. We have been compiling the flow data received from the City as a result of this flow metering and will be summarizing this information in our final report.

Study Area

The tentative area to be included in this Study is depicted in Figure 1 and is roughly described as the Alliant Energy Power Line Corridor north of Weeden Creek Road on the north, the southern boundary of the City's existing Sanitary Sewer Service Area on the south, Lake Michigan on the east and the UPRR tracks on the west (including the Aldrich Chemical and Alliant Energies properties). Additional Study Area may be added to the west after we have met with major stakeholders in that region.

~8000-00000 Miscellaneous Project Files > 100 General Services > Correspondence > Biebel-20180613-Southside Sewer Study.docx~



Land Use

We have obtained a map of the City's future land use in the Study Area from Vandewalle & Associates. We will digitize this information and utilize it for the determination of future flows. We will also check this document against the future land use map utilized by Bay Lake Regional Planning Commission for consistency.

We will utilize the current mapping from Bay Lake regional Planning Commission with regard to Environmentally Sensitive Areas (ESA's) that are to be excluded from sewer service areas per Wisconsin Administrative Code NR 121.05(1)(g) 2.c.

Flow Coefficients

Based upon our experience and established guidelines, we will derive sewage flow coefficients for each of the various land uses in the Study Area. We will review these coefficients with you and, upon concurrence, utilize these going forward.

Sewage Flow Subbasins

Utilizing existing topographic information and mapping from Sheboygan County, we will divide the Study Area into appropriately sized subbasins for flow derivation purposes.

Flow Development

With the land use, flow coefficients and subbasin boundaries determined, we will calculate flows for each subbasin in tabular form and on an appropriately scaled map.

Existing Flows and Remaining Capacities in Exiting Sewerage System

Based upon flow metering efforts by the City and review of City-provided record drawings, we will estimate the existing and ultimate flow capacity of the existing sanitary sewerage system in the Study Area tributary to the existing sewage pump station on Lakeshore Drive. During our previous work on the SouthPointe Enterprise Campus project, we have determined the existing capacity of the Lakeshore Drive pump station.

Sewage Flow Routing

With subbasin sewage flows determined, we will look at various scenarios for routing the sewage flows from the Study Area to the Lakeshore Drive Sewage Pump Station. We will look at options of utilizing the existing sewer interceptor system, expansions in size of all or portions of the existing sewer interceptor system and new sewers 12-in and larger.



Geotechnical Analysis

We will do a desktop analysis of the existing geotechnical aspects of the proposed work in Weeden Creek Road due to the perceived soil and groundwater conditions.

Cost Estimates

We will prepare estimates of construction costs of the feasible alternative solutions.

Field Survey Work

Some field survey work may be required to verify invert elevations of existing sewers at critical points. We have included one day of field survey in this proposal.

Sewage Pump Station Alternative Analysis

As mentioned above, we have already determined the existing firm capacity of the Lakeshore Drive sewage pump station. With the new flows determined in this Study, we will prepare a cost estimate of the necessary upgrades and modifications to the existing pump station to accommodate the new flows from the Study Area. We will also prepare a cost estimate for a new replacement sewage pump station for comparative purposes. We will consider staged improvements/construction since the ultimate Study Area flows will not occur all at once.

Final Report

We will prepare a letter report of our findings and recommendations. The report will include a summary of our findings along with appropriate exhibits, figures and cost estimates.

Meetings

The number of meetings between City Staff and ourselves is not known at this time due to the uncertainty of the involvement of other parties including the Town of Wilson, Bay Lake Regional Planning Commission, Department of Natural Resources, Aldrich Chemical, Alliant Energies, Village of Kohler and Kohler Company. For purposes of this proposal, we have included a total of 7-2-hour meetings with City Staff and others as directed by the City. Additional meetings as requested by the City would be invoiced at our hourly rates.

Intermunicipal Agreement

We are available to assist the City in discussions regarding the operation and ownership of the facilities detailed in the Study. We propose these discussions and associated meetings



would be invoiced at our hourly rates since the scope and duration of these meetings is unknown at this time.

Regulatory Agency Meetings and Discussions

We believe strongly that involvement and concurrence by both the Bay Lake Regional Planning Commission and the Wisconsin Department of Natural Resources in the final Study outcome and recommendations is very important for the City's future since this Study will be the basis for all future sanitary sewer extensions in the Study Area.

We would be available to present and discuss our findings and recommendations as the City sees fit.

Schedule

Assuming we are given a notice to proceed by July 1, 2018, we believe we will have a preliminary report ready for review by the City by January 1, 2019 and a final report by May 1, 2019 in time for preparation of the City's sanitary sewer capital budgeting.

General Project Administration

The Project Manager for this study will be Andy Petersen. Andy has significant experience in these types of studies having completed many during his tenure at Ruekert & Mielke.

City's Responsibilities

In order for us to perform our work, we assume the City will provide the following in a timely manner:

- 1. Flow Metering.
- 2. Provide contact information for Aldrich Chemical, Village of Kohler, Kohler Company.
- 3. Coordination with outside entities including Town of Wilson, Bay Lake Regional Planning Commission, Wisconsin Department of Natural Resources, Aldrich Chemical, Alliant Energy, Kohler Company, and Village of Kohler.
- 4. Review and comment on preliminary drafts of Study.



Based upon the above Scope of Services, we propose to complete this study at a cost not to exceed \$ 97,560. We have attached a spreadsheet showing the breakdown of the estimated hours for this study.

If this proposal meets with the City's approval, we will prepare an appropriate Agreement for Professional Services for ratification by the City.

We look forward to working the City on this very important piece of the City's future.

Very truly yours,

RUEKERT & MIELKE, INC.

Joseph W. Eberle, P.E. (WI, IL, MN) Senior Project Manager

jeberle@ruekert-mielke.com

Anthony D. Petersen, P.E. Senior Project Manager apetersen@ruekert-mielke.com

JWE:sjs

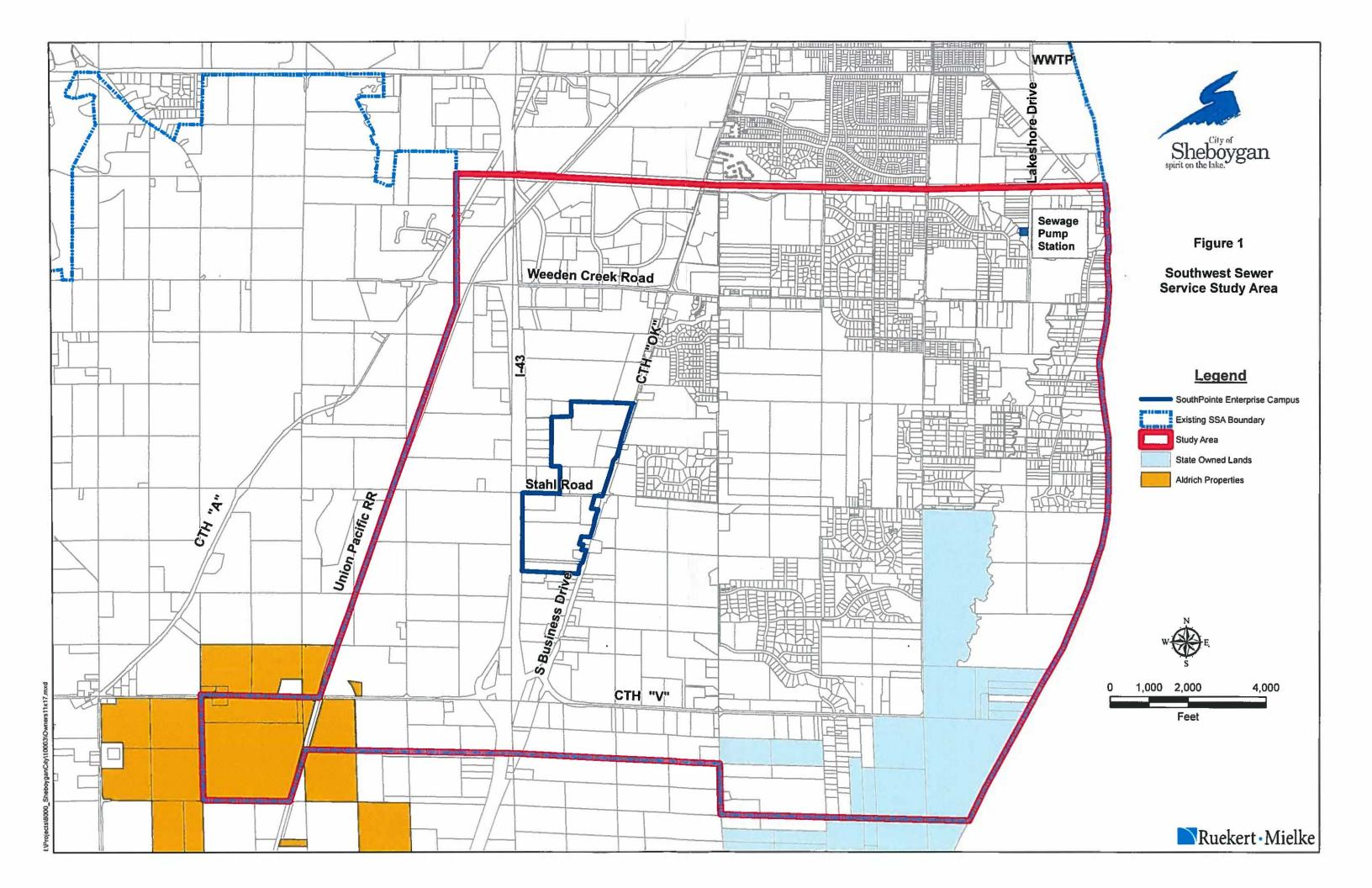
Enclosures: Study Area Map

Estimated Hours Spreadsheet

cc: Chad D. Pelishek, City of Sheboygan

Ryan J. Sazama PE, AIA, City of Sheboygan David W. Arnott, P.E., Ruekert & Mielke, Inc.

File



South Side Sanitary Sewer Study	_		-														
ity of Sheboygan - Town of Wilson																	
000-10003.100																1	
								1							La	ast Edited:	6/13/2018
	Joe Eberte	Andy Paterson	Peter Greech	Pat Workers	Mark Van Waalden	Dave Arnott	Maureen McBroom	Aaron Krueger	Debbre Anderson	Chris Ruellen	Andy Lachner	Spott Donature	Sue Shed	Subconsultant	-	1	0, 10,2010
ritals	JWE	ADP	Peter Greich PG	PTW	MBV	DWA	MAM	AK1	DLA	CJR	AFL	SAD	SJS	Dollars			
Employee Class	E7	E6	E2	E7	E4	E6	EC	ET2	GIS	PLS	cc	ST3	AA		Task Total	Task Total	Task Total
Hourly Rates	\$ 185.00	\$ 165.00	S 114.00	\$ 175.00	\$ 142.00	\$ 165.00	\$ 141.00	\$ 102.00	\$ 129.00	\$ 128.00	\$ 117.00	\$ 85.00	\$ 72.00		w/o Expenses	Expenses	Dollars
Preliminary Study and Report	1			1	i	1			1						The second secon		Nazaka Ingga a Antara
Prepare Overall Project Schedule		4	-	 		-	-				1				\$ 660.00		\$ 666
Project Management		20		-		 		1	-					-	\$ 3,300.00		\$ 3,300
Coordinate with City of Sheboygan for Collection of Flow Meter Data by Foth		4													\$ 660.00		\$ 68
Review, Charl and Analyze Flow Meter Data Collected at 5 Sites (January - August 2018)		40		1											\$ 6,600.00		\$ 6.60
Review Records of Existing Downstream Sewage Collection Facilities		4	8												\$ 1,572.00		\$ 1,57
Analyze Approximate Remaining Capacity in Existing Downstream Sewers	_														\$ -		\$
Analyze Approximate Remaining Capacity in Existing Downstream Sewage Pumping Station			+	2	4	2									\$ 1,248.00		81,24
City of Sheboygan Design Requirements Town of Wilson Design Requirements	2	2	+		-	-	 	 		-	-	-			\$ 700 00		\$ 70
Coordinate Study Area Limits with City of Sheboygan and Town of Wilson	2	1		†		-			-	-	-				\$ 700.00 \$ 350.00		\$ 70 \$ 35
Ultimate Service Area Determination	4	4	1					2		ļ					\$ 1,604.00		\$ 1,60
Obtain Future Land Use Projection Information from Vandewalle & Associates				1	1	1			2						\$ 258.00		\$ 25
Obtain Future Land Use Information from Bay Lakes	. 2	2													\$ 700.00		\$ 70
Develop Future Land Use Plan for Study per City and Bay Lake Criteria	4	8						8							\$ 2,060.00		The second second
Prepare Base Drawing for Pretiminary Study Exhibits	1	2				1		4	1						\$ 923.00		\$ 92
Prepare Existing Mapping of Project Comidor for Preliminary Study Exhibits	4	8	32	-		-	-	40	20	-	-			t	\$ 12,368.00		
Topography and Air Photo			+	-			-	-	-	-	 				\$ -		š
Study Area and Sewerage Subbasins Existing Collection System	-	+		-		-		1		-	1				\$ -		\$
Future Land Use				1		1			+	1	 				3 -	-	\$
Routing Alternatives		1						1			1				\$ -	-	\$
Recommended Routing Plan		†		1							1				\$.		š
Determine Flow Coefficients for Each Development Type		2									†	1	1		\$ 402.00		\$ 40
Divide Study Area into Smaller Sewerage Subbasins	1	2	8					4							\$ 1,835.00		\$ 1,83
Prepare Sawage Flow Generation Tables		2	8												\$ 1,242.00		\$ 1,24
Preliminary Pipe Sizing & Depth			15												\$ 1,824.00		\$ 1,82
Field Survey (If Necessary)		1								22	88	8			\$ 1,872 00		
Contact Diggers' Hotline			-								-				\$.		\$
Review Existing Utility Mapping Provided by Others			1	-			-	-	+	-	-				š .		\$
Provide Survey Control Perform Topographic Survey of Critical Existing Elements Along Proposed Routes		1	+			-	+	-	-		-				\$ -	1	
Process Survey Downloads and Analyze Data	_	-	+	 			+	-			-				S -		i
Perform Adjustments of Survey Data						<u> </u>		1							\$	+	
Prepare Base Drawing of Collected Survey Data				1				-4							\$ 408.00		
Sanitary Sever Improvement Alternatives	8	24	40												\$ 10,000.00	Total Control of the	10,00
Verify Pipe Sizing and Hydraulics												9			\$.		
Determine Preliminary Interceptor/Trunk Sewer Routes			1												5 .		š
Recommended Plan															5 .		
Sewage Pump Station Improvement Alternatives		4	1	4	16	16		-	-						\$ 6,272.00	7	6,27
Finalize Design Flows		+	+		nn.—				-			-	-		\$.	-	
Perform Hydraulic Calculations Upgrade Existing Pump Sation vs. New Pump Station Analysis		-				-	 								\$ -	+	<u>. </u>
Evaluate Alternative Pump Station Site Location	_		1	-		+	 	†	+	 	 				\$ ·	1	
Recommended Plan			1			1									\$.		
Prepare Draft Report	4	32	4	2	4								4		\$ 7,682.00		·
Proposed Pipeline Installation Methods			1.			11									\$ -		711
Open Cut Section Design Parameters and Options															\$ -	1	
Typical Trench Sections		-													\$ -	1	
Bedding and Cover				-	ļ										S -	+	
Backfill Positive Welland Investigations		-	1	+	-	+			-	-					\$ -		
Desktop Wetland Investigations Trenchless Section Design Parameters and Options		1	1		 	-	4		-					1	\$ 564.00		
Geotechnical Impacts		1	1	1				<u> </u>	†	1	 			\$ 3,300.00		+	~
Review Fessible Trenchiees Construction Methods			1			1								5,500.00	\$ 3,300.00		The state of the s
Connection to Existing Systems															\$.		
Bid Strategies					1										\$ -		
Traffic Impacts, Noise, and Odors	***************************************														S -		
Future Connections to Facilities		ļ						-		-					3 -		
Future Utility Mains	_			-	-			-		-					s -		
Future Services		-	+	+		1	1								\$ -		
Pipe Material Selection		1	+			-			-				-	 	\$.		
Natural Resource Impacts Restoration			-			 	•			-				÷	\$ 1,128.00	1	
Pavement Restoration		1			1	1	 			1	+				\$ -	T	
Restoration of Unimproved Areas				+					1						\$.	1	
Wetlands and Waterway Restoration			1			1	4			1					\$ 584.00		
Future Maintenance Access					Ĭ .					1				·	\$		
Submit Draft Report for Indial Review		2		1		99		1		1			AIII		\$ 432.00	1	
City of Sheboygan, Town of Wilson, Bay Lake, DNR, Other Stakeholders		1	1				1								3 .		

Date Printed: 6/13/2018

South Side Sanitary Sewer Study			İ		1	i i				1	ſ	1				1	-
City of Sheboygan - Town of Wilson																	**************************************
8000-10003.100					T .	T T		W-2000	43-44								
				İ	Y								*		La	st Edited:	6/13/2018
	Jos Eburio	Andy Peterson	Peter Gesch	Pat Wohlers	Mark Vert Woolden	Dave Amet	Maureen McBroom	Aeron Krueger	Debbse Anderson	Chris Ruetten	Andy Lachner	Scott Denshue	Sue Shed	Subconsultant	La	t Luiteu.	0/10/2010
Initals	JWE	ADP	PG	PTW	MBV	DWA	MAM	AK1	DLA	CJR	AFL	SAD	SJS	Dollars			
Employee Class	E7	E6	E2	E7	E4	E6	EC	ETZ	GIS	PLS	cc	ST3	AA		Task Total	Task Total	Task Total
Hourly Rates	3 185.00	\$ 165.00	\$ 114.00	\$ 175.00	\$ 142.00	\$ 165.00	\$ 141.00	\$ 102.00	\$ 129.00	\$ 128.00	\$ 117.00	\$ 85.00	s 72.00		w/o Expenses	Expenses	Dollars
Precare Final Report	4	16		2	1 0					Î	1	1	4		5.154.00	- Institutional Section - Institution	180500200000
Submit Final Report for Review & Approval		2		 		1				1					330.00	30.00	330.00
City of Sheboygan, Town of Wilson, Bay Lake, DNR, Other Stakeholders																	
															4		<u> </u>
Preliminary Design Services and Study Report Subtotal (Hours) =	37	187	116	10	32	10	18	55	22	2	1 8	8	9				
Preliminary Design Services and Study Report Subtotal (Dollars) =	\$6,845	\$30,655	\$13,224	\$1,750	\$4,544	\$2,970	\$2,256	\$5,610	\$2,638	\$256	\$936	\$680	\$648	\$ 3,300.00	76,712.00	\$ 540.00	77,352.00
Meetings																	
Project Kickoff Meeting with City, Bay Lake, DNR, Town of Wilson and Village of Kohler	6	8	10										1		2,502.00	\$ 85.00	2,587.00
Meetings with Aldrich Chemical, Alliant Energy, Kohler Company and Village of Kohler (2 Meetings Total)		12				i .							1		2,052.00	\$ 170.00	2.222.00
Meetings with City Staff and Others (Up to Five - 2 Hour Meetings)		30								y			5		5,310.00	\$ 425.00	5,735.00
Additional Meetings As Needed (\$2,000 Each Including Preparation and Travel)																	
			-		2					1	 	 					
Meetings Subtotal (Hours) =	6	50	ļ		-							-	7				
Meetings Subtotal (Dollars) =	\$1,110	\$8,250			Į.					<u> </u>			\$504	s -	9,864.00	\$ 680.00	10,544.00
Cost Estimates					1	l								1			
Recommended immediate Sanitary Sewer Improvements	2	4	20		1										3,310.00		3,310.00
Immediate Upgrade to Existing Sewage Pumping Station Atternative		11	1	1	4	2									1,238.00		1,238.00
Immediate New Sewage Pumping Station Alternative		1		1		2									1,806.00		1,806.00
Future Recommended Sanitary Sewer Improvements	2	4	20	-	4						-				9,310.00		3,310.00
Cost Estimates Subtotal (Hours) =	4	10	40	2	12	4					1				•		No.
	1			1	1	1				 	1						
Cost Estimates Subtotal (Dollare) =	\$740	\$1,450	\$4,560	\$350	\$1,704	\$660					1			18 - 1:	9,664,00	\$ -	9,654.00
Total Design Phase Services (Hours) =	47	247	156	12	44	22	16	SS	22	2			16				
Total Design Phase (Dollars) =	\$8,695	\$40,755	\$17,784	\$2,100	\$6,248	\$3,630	\$2,258	\$5,610	\$2,636	\$256	\$936	\$680	\$1,152	\$ 3,300.00	95,240.00	\$ 1,320,00	97,560.00
	1		1	1	1	1	1		The same of the sa		1			1			

Page 2 of 2



R. C. No. - 18 - 19. By FINANCE AND PERSONNEL COMMITTEE. July 16, 2018.

Your Committee to whom was referred Gen. Ord. No. 6-18-19 by Alderperson Rindfleisch amending the supplement to Section 82-33 of the Sheboygan Municipal Code so as to amend the positions in the Department of Public Works, Wastewater Treatment Division, and the Engineering Division in the Department of Public Works Table of Organization; recommends passing the Ordinance.

rlo

		·	
and adopted by the C	_	he City of Sheboyga	Committee t was duly accepted n, Wisconsin, on the
Dated	770 17		, City Clerk
Approved	20		, Mayor

Gen. Ord. No. 6 - 18 - 19. By Alderperson Rindfleisch. July 2, 2018.

AN ORDINANCE amending the supplement to Section 82-33 of the Sheboygan Municipal Code so as to amend the positions in the Department of Public Works, Wastewater Treatment Division, and the Engineering Division in the Department of Public Works Table of Organization.

THE COMMON COUNCIL OF THE CITY OF SHEBOYGAN DO ORDAIN AS FOLLOWS:

Section 1. The supplement to Section 82-33 of the Sheboygan Municipal Code on file in the City Clerk's office, entitled "List of Classes and Class Specifications," is hereby amended so that Section B. 5 and B.6. is amended as follows:

Clas	s Tit	le	Class Grade	NO. of Employees					
В. [B. DEPARTMENT OF PUBLIC WORKS								
Dele	ete:								
	5.	Process Systems and Operations Coordinator	MW5	01					
	6.	Engineering Division Engineering Technician	K	01					
Add:									
	6.	Engineering Division Engineering Technician	K	02					



Section 2. All ordinances or parts thereof in conflict with the provisions of this ordinance are hereby repealed to the extent of such conflict, and this ordinance and attached revised job descriptions shall be in effect from and after its passage and publication.

Ponded Kindlings

		of the	Sheboy	-	Ordinance sconsin,			y the day of
Dated			 _ 20	_·		 , (City	Clerk
Approved	d.		20	•			,	Mayor



Job Description

Job Title: Engineering Technician Department: Public Works

Date Issue: 06/2018 Reports To: City Engineer

Classifications: Non – Exempt Wage: Salary Grade K

Position Summary

Under general direction, performs a variety of responsible semi-professional engineering tasks of a complex nature which require a high sense of responsibility and initiative to work independently without supervision and to work from oral and written instructions.

Essential Duties & Responsibilities

- 1. Serves as chief of field crew as needed and acts as instrument man.
- Completes final drawings consistent with engineering determinations and with a minimum check for technical adequacy.
- Drafts and prepares plans and drawings used in construction of sewers, curbs and gutters, and street work from field notes, rough sketches, old drawings, and oral instructions to put designs, plans, and specifications into acceptable form.
- Works in close support with the design engineer to develop the details of form and relationship of components, and recommends and makes routine design changes where necessary.
- Makes special plans, traces, profiles, and sections for public works projects, and performs special drawings, drafting projects, detailed investigations and studies for other departments.
- 6. May maintain file records and reports, answer public inquires, interpret drawings and plans when requested, and figure special assessment charges.
- 7. Inspects the work of private contractors and City work forces and provides documentation of this construction, including lab tests.
- 8. Helps coordinate with the winter snow removal.
- Performs other related work as required.

Qualification Requirements

Working knowledge of basic departmental procedures, policies, practices, and related municipal codes.

Proficiency in mathematics, reading charts, graphs, and construction plans. High level of accuracy and proficiency in interpreting and compiling legible records and data and ability to collate and summarize data and prepare reports. Working knowledge of surveying principles and ability to interpret plat field notes. Ability to establish and maintain effective working relationships with the public, contractors, and other departments. Possession of a valid Wisconsin Motor Vehicle Operator's license in good standing and an insured automobile for use on the job.

Experience

The following is a list of preferred experience:

- Experience in conventional and robotic total stations and global positioning systems (preferably Leica and/or Trimble)
- Experience in data collection and data collection software (preferably Leica and/or Trimble)
- Experience in construction laser levels
- Experience in Civil 3D
- Experience in Municipal government and public works projects a plus
- Experience in Collecting/editing/processing GPS data
- Experience in editing, creating, analyzing, and updating both spatial and nonspatial data
- Proficiency with Esri GIS software suite (ArcMap/Pro, Catalog, etc.)
- Knowledge of SQL database and enterprise geodatabase design and management
- · Familiarity with schemas and/or data dictionaries

Education

Associate's Degree in Civil Engineering Technology or closely related field is required.



Gen. Ord. No. - 18 - 19. By Alderperson Bohren. July 16, 2018.

AN ORDINANCE granting Steven Westphal, his heirs and assigns, the privilege of encroaching upon described portions of the $5^{\rm th}$ Street right-ofway located at 922 North $5^{\rm th}$ Street in the City of Sheboygan for the purpose of building a retaining wall.

THE COMMON COUNCIL OF THE CITY OF SHEBOYGAN DO ORDAIN AS FOLLOWS:

Section 1. Subject to the terms and conditions contained herein, Steven Westphal, his heirs and assigns, is hereby granted the privilege of encroaching upon described portions of the $5^{\rm th}$ Street right-of-way, located at 922 North $5^{\rm th}$ Street as follows:

THAT PART OF THE NORTH 5^{TH} STREET RIGHT OF WAY ADACENT TO PART OF LOT 1, BLOCK 103, ORIGINAL PLAT OF THE CITY OF SHEBOYGAN, SHEBOYGAN COUNTY, WISCONSIN, LOCATED IN THE SOUTHWEST $\frac{1}{4}$ OF THE NORTHEAST $\frac{1}{4}$ OF SECTION 23, TOWN 15 NORTH, RANGE 23 EAST.

for the purpose of building a retaining wall, in accordance with the sketch attached hereto and made a part hereof.

- Section 2. The privilege as granted above is granted only on the condition that by the acceptance of the privilege, the said Steven Westphal, his heirs and assigns:
- a. Shall become primarily responsible and liable for all and any damage to persons or property caused by and arising from the grant and exercise of such privilege.
- b. Shall remove the encroachment allowed herein within ten (10) days after notice so to remove given by the State of Wisconsin or the City of Sheboygan; in the event of the failure so to remove, the said Steven Westphal, his heirs and assigns: shall pay the costs of removal by the State of Wisconsin or the City of Sheboygan, waiving all claim or claims for damages resulting from such removal, whether the removal is done by the said Steven Westphal, his heirs and assigns, or by the State of Wisconsin or by the City of Sheboygan.

Suspend Pass

- c. Shall pay such compensation to the City of Sheboygan for the grant of this privilege as may be determined by a board consisting of the Mayor, the Director of Public Works and the City Attorney; the compensation shall be paid into the General Fund.
- d. Shall make such construction and/or alterations and maintain the same subject to the approval of the City Building Inspector and Director of Public Works, and shall waive the right to contest in any manner the validity of this ordinance or the amount of compensation charged.
- Section 3. The provisions of §66.0425(1) thru (5) of the Wisconsin Statutes are incorporated herein by reference to all intents and purposes as if set out fully.
- Section 4. The City Clerk is authorized and directed to record a certified copy of this ordinance in the office of the Register of Deeds for Sheboygan County, Wisconsin, the costs thereof to be charged to the General Fund.
- Section 5. This ordinance shall take effect and be in full force from and after its passage and publication and upon payment of the consideration to be determined hereunder, provided, however, that in the event of failure to exercise the privilege herein granted and the payment of such consideration within six (6) months from the effective date hereof, then and in that event such privilege shall be rendered null and void.

Common Council of the C	that the foregoing Ordina City of Sheboygan, Wiscons:	ance was duly passed by the in, on the day of
Dated	20	, City Clerk
Approved	20 .	, Mayor

EXHIBIT A-1 EXISITNG SURVEY MAP TO ACCOMPANY ENCROACHMENT MAP PLAT OF SURVEY FOR STEVE WESTPHAL

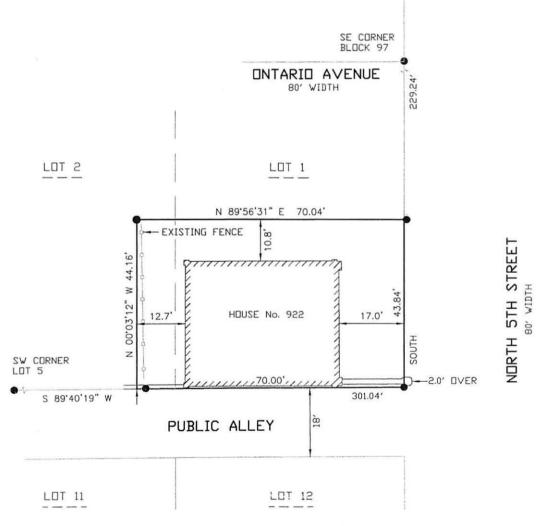
THE SOUTH 44 FEET OF LOT 1 AND THE SOUTH 44 FEET OF LOT 2, BLOCK 103, ORIGINAL PLAT OF SHEBOYGAN, SHEBOYGAN COUNTY, WI.

LEGEND:

- 1' IRON PIPE FOUND
- SAWED ARROW SET



BEARINGS ARE REFERENCED TO THE WEST LINE OF 5TH STREET WHICH BEARS: ASSIGNED: SOUTH



I hereby certify that I have made such survey and map, and that the Plat shown hereon is a true and correct representation of the survey made under my responsible direction, and performed on March 23, 2017, that such survey is in accordance with the minimum standards for property surveys as identified in Chapter AE7 of the Wisconsin Administrative Code.

4-7-17 Date

Michael L. Kober W6200 Hilltop Road Plymouth, WI 53073 (920) 892-4441



EXHIBIT A-2

ENCROACHMENT MAP

FOR RETAINING WALL

(Benefiting parcel known as 922 N. 5th Street, Sheboygan, WI)

PART OF THE NORTH 5TH STREET RIGHT OF WAY ADJACENT TO PART OF LOT 1, BLOCK 103, ORIGINAL PLAT OF THE CITY OF SHEBOYGAN, SHEBOYGAN COUNTY, WISCONSIN, LOCATED IN THE SOUTHWEST 1/4 OF THE NORTHEAST 1/4 OF SECTION 23, TOWN 15 NORTH, RANGE 23 EAST.

LEGEND:

● 1' IRON PIPE FOUND

S 89'40'19" W

- SAWED ARROW SET

BEARINGS ARE REFERENCED TO THE WEST LINE OF 5TH STREET WHICH BEARS: ASSIGNED: SOUTH Line Table L1 four (4) feet three (3) feet, four (4) inches L2 four (4) feet L3 L4 three (3) feet, four (4) inches SE CORNER Lines not shown to scale BLOCK 97 **INTARIO AVENUE** 80' WIDTH Point of Beginning LOT 2 LOT 1 N 89°56'31" E 70.04' EXISTING FENCE œ 0 44.16 ≥ 43.84 00.03'12" HOUSE No. 922 17.0 12.7 SOUTH Z SW CORNER LOT 5 -2.0' DVER ,70.00',

PUBLIC ALLEY

301.04'

18,

NORTH STH STREET

EXHIBIT B

ENCROACHMENT DESCRIPTION

FOR RETAINING WALL

(Benefiting parcel known as 922 N. 5th Street, Sheboygan, WI)

PART OF THE NORTH 5TH STREET RIGHT OF WAY ADJACENT TO PART OF LOT 1, BLOCK 103, ORIGINAL PLAT OF THE CITY OF SHEBOYGAN, SHEBOYGAN COUNTY, WISCONSIN, LOCATED IN THE SOUTHWEST 1/4 OF THE NORTHEAST 1/4 OF SECTION 23, TOWN 15 NORTH, RANGE 23 EAST.

Commencing at the SE corner of Block 97 in the Northeast 1/4 of said Section 23, thence South along the West Right of Way line of said North 5th Street (hereafter referred to as "West Right of Way line") a distance of 229.24 feet to the Point of Beginning for this description:

Thence South along the West Right of Way line a distance of four (4) feet (shown on map as L1);

Thence East along a line perpendicular to the West Right of Way line a distance of three (3) feet, four (4) inches, which then abuts an existing sidewalk located within the right of way (shown on map as L2);

Thence North along a line a distance of four (4) feet that is parallel to the West Right of Way line and immediately adjacent to the existing sidewalk (shown on map as L3);

Thence West along a line perpendicular to the West Right of Way line a distance of three (3) feet, four (4) inches, to the Point of Beginning (shown on map as L4).

The above described land contains .0003060 acres (13.33 square feet) of land, more or less. End of description.



X

AN ORDINANCE repealing Article VIII of Chapter 70 of the Municipal Code entitled "Sexual Offender Residency Restrictions."

WHEREAS, in recent years, several communities in Wisconsin have had their Sexual Offender Residency Restrictions ruled unconstitutional by state and federal courts because of concerns that such ordinances do not provide clear evidence that the restrictions protect citizens and concerns regarding due process; and

WHEREAS, the Wisconsin Legislature has pre-empted municipalities from regulating the residency of the most dangerous sexual offenders, instead imposing its own restrictions; and

WHEREAS, the primary purpose of Sheboygan's restrictions are to provide notice to neighbors regarding offenders who are moving to their neighborhood, and current statutes already provide neighbors and potential neighbors with such information; and

WHEREAS, an all-too-common effect of denial of residency is homelessness, a circumstance that is more dangerous not only for convicted offenders but for all citizens; and

WHEREAS, it is the sense of the council that it would be better to allow the Sheboygan Police Department to focus on informing and protecting neighbors and allowing the professionals with the Department of Corrections to focus on providing the best and safest alternative residences for those who would be affected by Sheboygan's restrictions.

THEREFORE, THE COMMON COUNCIL OF THE CITY OF SHEBOYGAN DO ORDAIN AS FOLLOWS:

Section 1. Article VIII of Chapter 70 of the Municipal Code is hereby repealed.



provisions of this ordinance	nces or parts thereof in confl e are hereby repealed to the ex shall be in effect from and afte	ktent of such
		-
	he foregoing Ordinance was duly Sheboygan, Wisconsin, on the	
	20	_, City Clerk
Approved	20	, Mayor

Gen. C

Gen. Ord. No. - 18 - 19. By Alderperson Wolf. July 16, 2018.

AN ORDINANCE creating parking limits on both sides of North 15th Street south of Eisner Avenue.

THE COMMON COUNCIL OF THE CITY OF SHEBOYGAN DO ORDAIN AS FOLLOWS:

Section 1. Pursuant to Section 118-126 of the Municipal Code entitled "Prohibitions and Restrictions Authorized," parking is prohibited on both sides of North 15th Street from the south curb line of Eisner Avenue to 485' south of the south curb line of Mayflower Avenue.

Section 2. The Department of Public Works and the Police Department are hereby authorized and directed to install the signs to give notification of the aforementioned parking restriction.

Section 3. All ordinances or parts thereof in conflict with the provisions of this ordinance are hereby repealed to the extent of such conflict, and this ordinance shall be in effect from and after its passage and publication.

	MAS
Public K	N

		he City	eboygan,	g Ordinance Wisconsin,		- Contract of State of	by the	
Dated _	TO THE OWN THE	 	 20		 	, Cit	y Clei	ck
Approve	ed		20				, Mayo	or

Gen. Ord. No. - 18 - 19. By Alderpersons Wolf and Savaglio. July 16, 2018.

AN ORDINANCE repealing Gen. Ord. No. 107-78-79 and creating new parking restrictions permitting parking on Vollrath Blvd. from North 3rd St. east to its terminus during times when Vollrath Park is open, and banning parking in the same location when Vollrath Park is closed.

WHEREAS, pursuant to ordinance, Vollrath Park is closed between 11:00 p.m. and 4:00 a.m. daily; and

WHEREAS, there is a need for parking in the Vollrath Park neighborhood while the park is open; and

WHEREAS, the Vollrath Park/North Point Neighborhood Association has requested parking be permitted on Vollrath Blvd. east of North 3rd Street while the park is open to the public; and

WHEREAS, there is no need for parking on Vollrath Blvd. east of North 3rd Street while the park is closed.

THEREFORE, THE COMMON COUNCIL OF THE CITY OF SHEBOYGAN DO ORDAIN AS FOLLOWS:

Section 1. Pursuant to Sec. 118-126 of the Municipal Code entitled "Prohibitions and Restrictions Authorized," Gen. Ord. No. 107-78-79 which prohibited parking on both sides of Vollrath Blvd. from North 3rd St. east to its terminus from 6:00 P.M. to 6:00 A.M., is hereby repealed.

Section 2. Pursuant to Sec. 118-126 of the Municipal Code entitled "Prohibitions and Restrictions Authorized," parking on both sides of Vollrath Blvd. from North 3rd St. east to its terminus shall be prohibited between 11:00 p.m. and 4:00 a.m. daily.

Section 3. The Department of Public Works and the Police Department are hereby authorized and directed to remove the signs giving notification of the aforementioned repealed parking restriction.



Section 4. All ordina provisions of this ordinance conflict, and this ordinance and publication.	e are hereby re	epealed to the e	xtent of such
I HEREBY CERTIFY that t			
Common Council of the City of		consin, on the _	day of
Dated	20		_, City Clerk
Approved	20		, Mayor

X

Res. No. 47 - 18 - 19. By Alderperson Wolf. July 2, 2018.

A RESOLUTION authorizing accepting a grant from the AARP Network of Age Friendly Communities in the amount of \$4,000 to be used to conduct a livability survey for residents.

BE IT FURTHER RESOLVED, that the Mayor be authorized to sign all documents necessary to executing a grant agreement with the AARP.

240

Lays Over

		of the	of	Sheboygan,	g Resolutio Wisconsin,		-		by th	
Dated _				_ 20			,	City	Cle	rk
Approve	ed			_ 20				,	Мау	or

GRANT INFORMATION FORM								
Department City Development DATE 6/25/2018								
Grantor Agency AARP								
Federal State Other								
Network of Age Friendly Communities								
Grant Number 2018 Grant Amount \$4,000 Matching Funds \$0								
Program & Number Federal CFDA # N/A								
Matching Funds available in account number								
Purpose of the Grant								
Provide support for conducting livability survey to gain public inpu	ıt.							
Person preparing grant proposal Chad Pelishel (Signature)								
Person preparing grant proposal ChadPulahil (Signature) Department Head approving grant proposal ChadPulahil (Signature)								
Council Document Number approving grant submission Please Attach	,							



Res. No. 48 - 18 - 19. By Alderperson Wolf. July 2, 2018.

A RESOLUTION authorizing submission of a AARP Community Challenge grant in the amount of \$8,500 to be used to purchase bike fixation stations along the recreational trails in the City of Sheboygan.

BE IT FURTHER RESOLVED, that the Department of Planning and Development is authorized to submit the application to AARP and the Mayor be authorized to sign all documents necessary to executing a grant agreement with the AARP should the application be approved.

Jays Over

	foregoing Resolution was duly pass heboygan, Wisconsin, on the	sed by the day of
Dated	20,	City Clerk
Approved	20	, Mayor

	GRAN	IT INFOR	MATION FOR	M
Department	City Development		_ DAT	_E 6/25/2018
Grantor Agenc	AARP			
F	ederal	State	√ ,	Other
Grant Name	Community	Chall	enge Gra	ant
Grant Number	Gra	nt Amount	_{\$} 8,500	Matching Funds \$
Program & Nui				Federal CFDA #_N/A
Matching Fund	s available in account nur	mber 0		
Purpose of the	Grant			
Grant fund	s will be used to p	ourchase	five fixation	n stations at five locations
	on recrea	ational	trails in th	ne city.
Person prepari	ng grant proposal		brack	Pelishe(Signature)
Department He	ead approving grant propo	osal (March	Pelishel (Signature)
Council Docum	ent Number approving gr	ant submiss	sion	Please Attach

Other Matters

R. O. No. 5 - 18 - 19. By CITY CLERK. July 16, 2018.

Submitting various license applications for the period ending, December 31, 2018, and June 30, 2020.

City Clerk

CHANGE OF PREMISE

No. Name

Address

3120 Northstar I

3004 N. $8^{\rm th}$ - One day event August 25 including parking lot coverage and east sidewalk. Parking lot to the south and west.

"CLASS B" LIQUOR LICENSE (June 30, 2020) (NEW)

No. Name

Address

3348 Escape Sheboygan

1130 Geele Avenue

BEVERAGE OPERATOR'S LICENSE (NEW) (June 30, 2020)

No.	Name	Address
2314	Ahles, Heidi M.	1535 S. 14 th Street
2337	Berglund, Jeremey R.	W3385 County Rd MM, Elkhart Lake
2342	Daniels, Adrian A.	1736 Grams Court
6458	Daun, Duane R.	928 Wisconsin Avenue #317
1310	Dean, Shane M.	1427 S. 16 th Street
1328	Fisher, Brandon T.	4331 Moenning Road
7112	Gutschow, Tyson R. (Club)	4881 Dennwood Drive
2332	Intravaia, Patrick K.	2715 North Avenue
2340	Jenson, Alex C.	1419 S. 19 th Street
2325	Jewell, Zelda J M	1611 N. 17 th Street
4755	Kramer, Kimberly	1406 Superior Avenue
9507	Lohse, April O A	3009 N. 25 th Street
1515	McMurray, Scott J.	1217 E. Channel Park Dr., Waupaca
2323	Mead, Celeste D.	1207 N. 12 th Street
2334	Melton, Wesley S.	1032A Bluff Avenue
1170	Neitzel, Daniel W.	W3233 County Rd C, Sheboygan Falls
2324	Neumeyer, Brianna L.	6333 Fetzer Road, Manitowoc
0551	Phillips, Lori A.	20 West Clifford St., Plymouth
1025	Reinl, Nicholas C. (Club)	5740 Sherwood Drive
	Salm, Francis G.	922 Dillingham Avenue
		The second secon

2416 N. 34th Street 6448 Schmidt, Timothy J. 706 Lakeshore Dr., Elkhart Lake 2319 Spies, Kathy A. 2341 Stiefvater, Emilie A. 2806 N. 11th Street #4 W1009 County Road FF 2312 Stone, Gina L. 2330 Taggart, Robert M. 719 Highland Terrace 1529 N. 10th Street 0518 Van de Loo, Cory J. 2328 Warren, Jessica S. 518 School Street, Kohler 1127 Bell Avenue 7319 Weimer, Thomas J. (Club) 9627 Wilke, Glenn J. (Club) 4022 Hazelnut Court 7486 Zschetzsche, Brian A. (Club) 1328 N. 4th Street

TAXICAB DRIVERS LICENSE (NEW) (December 31, 2018)

No. Name Address

2335 Lopez, Glennie J. 1616 Superior Avenue

Thur Matters

R. O. No. 83 - 18 - 19. By DIRECTOR OF PLANNING AND DEVELOPMENT.
July 16, 2018.

Submitting a request from Chad Pelishek, Director of Planning and Development, for the Discovery World Museum to dock the Denis Sullivan at South Pier on August 10, 2018 and waiving any docking fees. It has been a number of years since the Denis Sullivan, a replica three-masted, wooden schooner from Milwaukee. The schooner will be visiting Port Washington, Sheboygan and Manitowoc over a multi-day tour.

DIRECTOR OF PLANNING AND DEVELOPMENT

Laponer



Res. No. <u>55 - 18 - 19</u>.

By Alderpersons Rindfleisch, Bohren and Wolf. July 16, 2018.

A RESOLUTION authorizing the appropriate City officials to execute a Vacant Land Offer to Purchase with KW SBM, LLC.

RESOLVED: That the Mayor and City Clerk are hereby authorized to execute the Vacant Land Offer to Purchase between the City of Sheboygan and KW SBM, LLC, a copy of which is attached hereto and incorporated herein.

Financet Personnel

		City	Sheboy	5.0	g Resolutio Wisconsin,	1717		by the day of
Dated _	,	 	20		1210-20-0	 	, City	Clerk
Approved	i i	 	_ 20	•				Mayor

WB-13 VACANT LAND OFFER TO PURCHASE

	LICENSEE DRAFTING THIS OFFER ON [DATE] IS (AGENT OF BUYER)
2	(AGENT OF SELLER/LISTING BROKER) (AGENT OF BUYER AND SELLER) STRIKE THOSE NOT APPLICABLE
	GENERAL PROVISIONS The Buyer, KW SBM, LLC, an Arizona limited liability company
4	, offers to purchase the Property
5	known as [Street Address] Outlot 1 off of Concord Drive, Sheboygan Business Center
	in the <u>City</u> of <u>Sheboygan</u> , County of <u>Sheboygan</u> , Wisconsin (Insert
7	additional description, if any, at lines 458-464 or 526-534 or attach as an addendum per line 525), on the following terms:
	■ PURCHASE PRICE:
10	■ EARNEST MONEY of \$ 0.00 accompanies this Offer and earnest money of \$ 25,000.00
11	will be mailed, or commercially or personally delivered within3 days of acceptance to listing broker or
	Roxanne Linscomb, Chicago Title, 5501 LBJ Freeway, Suite 200, Dallas, Texas 75240 ("Escrow Agent")
	■ THE BALANCE OF PURCHASE PRICE will be paid in cash or equivalent at closing unless otherwise provided below.
	■ INCLUDED IN PURCHASE PRICE: Seller is including in the purchase price the Property, all Fixtures on the Property on the
15	date of this Offer not excluded at lines 18-19, and the following additional items:
16	
17	
18	■ NOT INCLUDED IN PURCHASE PRICE: none
19	
	CAUTION: Identify Fixtures that are on the Property (see lines 290-294) to be excluded by Seller or which are rented
	and will continue to be owned by the lessor.
	NOTE: The terms of this Offer, not the listing contract or marketing materials, determine what items are
	included/excluded. Annual crops are not part of the purchase price unless otherwise agreed.
	■ ZONING: Seller represents that the Property is zoned: SI - Suburban Industrial .
24	ACCEPTANCE Acceptance occurs when all Buyers and Sellers have signed one copy of the Offer, or separate but identical
	copies of the Offer.
	CAUTION: Deadlines in the Offer are commonly calculated from acceptance. Consider whether short term deadlines
	running from acceptance provide adequate time for <u>both</u> binding acceptance and performance.
	BINDING ACCEPTANCE This Offer is binding upon both Parties only if a copy of the accepted Offer is delivered to Buyer on
	or before Seller may keep the Property on the
	market and accept secondary offers after binding acceptance of this Offer.
	CAUTION: This Offer may be withdrawn prior to delivery of the accepted Offer.
33	OPTIONAL PROVISIONS TERMS OF THIS OFFER THAT ARE PRECEDED BY AN OPEN BOX (☐) ARE PART OF THIS
34	OFFER ONLY IF THE BOX IS MARKED SUCH AS WITH AN "X." THEY ARE NOT PART OF THIS OFFER IF MARKED "N/A"
35	OR ARE LEFT BLANK.
36	DELIVERY OF DOCUMENTS AND WRITTEN NOTICES Unless otherwise stated in this Offer, delivery of documents and
	written notices to a Party shall be effective only when accomplished by one of the methods specified at lines 38-56.
	(1) <u>Personal Delivery</u> : giving the document or written notice personally to the Party, or the Party's recipient for delivery if
	named at line 40 or 41.
	Seller's recipient for delivery (optional): City of Sheboygan, Chad Pelishek, 828 Center Ave., Sheboygan, WI 53081
44	Buyer's recipient for delivery (optional): <u>KW SBM, LLC, LLC, 1846 E. Innovation Park Dr., Oro Valley, AZ 85755*</u>
	(2) Fax: fax transmission of the document or written notice to the following telephone number:
	Seller: () Buyer: ()
	(3) Commercial Delivery: depositing the document or written notice fees prepaid or charged to an account with a
	commercial delivery service, addressed either to the Party, or to the Party's recipient for delivery if named at line 40 or 41, for
	delivery to the Party's delivery address at line 49 or 50.
	X (4) U.S. Mail: depositing the document or written notice postage prepaid in the U.S. Mail, addressed either to the Party,
48	or to the Party's recipient for delivery if named at line 40 or 41, for delivery to the Party's delivery address at line 49 or 50.
	Delivery address for Seller:
50	Delivery address for Buyer:
51	X (5) E-Mail: electronically transmitting the document or written notice to the Party's e-mail address, if given below at line
	55 or 56. If this is a consumer transaction where the property being purchased or the sale proceeds are used primarily for
	personal, family or household purposes, each consumer providing an e-mail address below has first consented electronically
	to the use of electronic documents, e-mail delivery and electronic signatures in the transaction, as required by federal law.
	E-Mail address for Seller (optional):chad.pelishek@sheboyganwi.gov
	E-Mail address for Buyer (optional): <u>kevin@thekiernancompanies.com with a copy to gspencer@moslawyers.com</u>
	PERSONAL DELIVERY/ACTUAL RECEIPT Personal delivery to, or Actual Receipt by, any named Buyer or Seller
58	constitutes personal delivery to, or Actual Receipt by, all Buyers or Sellers.

Parties agree this provision survives closing.

MANAGED FOREST LAND: All, or part, of the Property is managed forest land under the Managed Forest Law (MFL). This designation will continue after closing. Buyer is advised as follows: The MFL is a landowner incentive program that encourages sustainable forestry on private woodlands by reducing and deferring property taxes. Orders designating lands as managed forest lands remain in effect for 25 or 50 years. When ownership of land enrolled in the MFL program changes, the new owner must sign and file a report of the change of ownership on a form provided by the Department of Natural Resources and pay a fee. By filing this form, the new owner agrees to the associated MFL management plan and the MFL program rules. The DNR Division of Forestry monitors forest management plan compliance. Changes you make to property that is subject to an order designating it as managed forest land, or to its use, may jeopardize your benefits under the program or may cause the property to be withdrawn from the program and may result in the assessment of penalties. For more information call the local DNR forester or visit http://www.dnr.state.wi.us.

121 **FENCES:** Wis. Stat. § 90.03 requires the owners of adjoining properties to keep and maintain legal fences in equal shares 122 where one or both of the properties is used and occupied for farming or grazing purposes.

123 CAUTION: Consider an agreement addressing responsibility for fences if Property or adjoining land is used and 124 occupied for farming or grazing purposes.

125 USE VALUE ASSESMENTS: The use value assessment system values agricultural land based on the income that would be 126 generated from its rental for agricultural use rather than its fair market value. When a person converts agricultural land to a 127 non-agricultural use (e.g., residential or commercial development), that person may owe a conversion charge. To obtain more 128 information about the use value law or conversion charge, contact the Wisconsin Department of Revenue's Equalization 129 Section or visit http://www.revenue.wi.gov/.

130 **FARMLAND PRESERVATION:** Rezoning a property zoned farmland preservation to another use or the early termination of a 131 farmland preservation agreement or removal of land from such an agreement can trigger payment of a conversion fee equal to 132 3 times the class 1 "use value" of the land. Contact the Wisconsin Department of Agriculture, Trade and Consumer Protection 133 Division of Agricultural Resource Management or visit http://www.datcp.state.wi.us/ for more information.

134 CONSERVATION RESERVE PROGRAM (CRP): The CRP encourages farmers, through contracts with the U.S. Department 135 of Agriculture, to stop growing crops on highly erodible or environmentally sensitive land and instead to plant a protective 136 cover of grass or trees. CRP contracts run for 10 to 15 years, and owners receive an annual rent plus one-half of the cost of 137 establishing permanent ground cover. Removing lands from the CRP in breach of a contract can be quite costly. For more 138 information call the state Farm Service Agency office or visit http://www.fsa.usda.gov/.

139 SHORELAND ZONING ORDINANCES: All counties must adopt shoreland zoning ordinances that meet or are more 140 restrictive than Wis. Admin. Code Chapter NR 115. County shoreland zoning ordinances apply to all unincorporated land 141 within 1,000 feet of a navigable lake, pond or flowage or within 300 feet of a navigable river or stream and establish minimum 142 standards for building setbacks and height limits, cutting trees and shrubs, lot sizes, water runoff, impervious surface 143 standards (that may be exceeded only if a mitigation plan is adopted) and repairs to nonconforming structures. Buyers must 144 conform to any existing mitigation plans. For more information call the county zoning office or visit http://www.dnr.state.wi.us/. 145 Buyer is advised to check with the applicable city, town or village for additional shoreland zoning restrictions, if any.

145 Buyer is advised to check with the applicable city, town or village for additional shoreland zoning restrictions, if any.

146 BUYER'S PRE-CLOSING WALK-THROUGH] Within 3 days prior to closing, at a reasonable time pre-approved by Seller or

147 Seller's agent, Buyer shall have the right to walk through the Property to determine that there has been no significant change

148 in the condition of the Property, except for ordinary wear and tear and changes approved by Buyer, and that any defects

149 Seller has agreed to cure have been repaired in the manner agreed to by the Parties.

PROPERTY DAMAGE BETWEEN ACCEPTANCE AND CLOSING Seller shall maintain the Property until the earlier of closing or occupancy of Buyer in materially the same condition as of the date of acceptance of this Offer, except for ordinary wear and tear. If, prior to closing, the Property is damaged in an amount of not more than five percent (5%) of the selling price, Seller shall be obligated to repair the Property and restore it to the same condition that is was on the day of this Offer. No later than closing, Seller shall provide Buyer with lien waivers for all lienable repairs and restoration. If the damage shall exceed such sum, Seller shall promptly notify Buyer in writing of the damage and this Offer may be canceled at option of Buyer. Should Buyer elect to carry out this Offer despite such damage, Buyer shall be entitled to the insurance proceeds, if any, relating to the damage to the Property, plus a credit towards the purchase price equal to the amount of Seller's deductible on such policy, if any. However, if this sale is financed by a land contract or a mortgage to Seller, any insurance proceeds shall be held in trust for the sole purpose of restoring the Property.

60 DEFINITIONS

- 161 ACTUAL RECEIPT: "Actual Receipt" means that a Party, not the Party's recipient for delivery, if any, has the document or 162 written notice physically in the Party's possession, regardless of the method of delivery.
- 163 CONDITIONS AFFECTING THE PROPERTY OR TRANSACTION: "Conditions Affecting the Property or Transaction" are 164 defined to include:
- Proposed, planned or commenced public improvements or public construction projects which may result in special assessments or otherwise materially affect the Property or the present use of the Property.
- 167 b. Government agency or court order requiring repair, alteration or correction of any existing condition.
- 168 c. Land division or subdivision for which required state or local approvals were not obtained.
- 169 d. A portion of the Property in a floodplain, wetland or shoreland zoning area under local, state or federal regulations.
- A portion of the Property being subject to, or in violation of, a farmland preservation agreement or in a certified farmland preservation zoning district (see lines 130-133), or enrolled in, or in violation of, a Forest Crop, Managed Forest (see lines 111-120), Conservation Reserve (see lines 134-138), or comparable program.
- Boundary or lot disputes, encroachments or encumbrances, a joint driveway or violation of fence laws (Wis. Stat. ch. 90) (where one or both of the properties is used and occupied for farming or grazing).
- 175 g. Material violations of environmental rules or other rules or agreements regulating the use of the Property.
- 176 h. Conditions constituting a significant health risk or safety hazard for occupants of the Property.
- 177 i. Underground storage tanks presently or previously on the Property for storage of flammable or combustible liquids, including, but not limited to, gasoline and heating oil.
- 179 j. A Defect or contamination caused by unsafe concentrations of, or unsafe conditions relating to, pesticides, herbicides, fertilizer, radon, radium in water supplies, lead or arsenic in soil, or other potentially hazardous or toxic substances on the premises.
- 182 k. Production of methamphetamine (meth) or other hazardous or toxic substances on the Property.
- 183 I. High voltage electric (100 KV or greater) or steel natural gas transmission lines located on but not directly serving the Property.
- Defects in any well, including unsafe well water due to contaminants such as coliform, nitrates and atrazine, and out-ofservice wells and cistems required to be abandoned (Wis. Admin. Code § NR 812.26) but that are not closed/abandoned according to applicable regulations.
- 188 (Definitions Continued on page 5)

189	IF LINE 190 IS NOT MARKED OR IS MARKED N/A, LINES 230-236 APPLY.
190	FINANCING CONTINGENCY: This Offer is contingent upon Buyer being able to obtain a written
191	[INSERT LOAN PROGRAM OR SOURCE] first mortgage
192	[INSERT LOAN PROGRAM OR SOURCE] first mortgage loan commitment as described below, within days of acceptance of this Offer. The financing selected shall be in an
	amount of not less than \$ for a term of not less than years, amortized over not less than years.
194	Initial monthly payments of principal and interest shall not exceed \$ Monthly payments may
195	also include 1/12th of the estimated net annual real estate taxes, hazard insurance premiums, and private mortgage insurance
	premiums. The mortgage may not include a prepayment premium. Buyer agrees to pay discount points and/or loan origination
	fee in an amount not to exceed % of the loan. If the purchase price under this Offer is modified, the financed amount,
	unless otherwise provided, shall be adjusted to the same percentage of the purchase price as in this contingency and the
	monthly payments shall be adjusted as necessary to maintain the term and amortization stated above.
	CHECK AND COMPLETE APPLICABLE FINANCING PROVISION AT LINE 201 or 202.
201	FIXED RATE FINANCING: The annual rate of interest shall not exceed %.
202	ADJUSTABLE RATE FINANCING: The initial annual interest rate shall not exceed %. The initial interest
203	rate shall be fixed for months, at which time the interest rate may be increased not more than % per
204	year. The maximum interest rate during the mortgage term shall not exceed %. Monthly payments of principal
205	and interest may be adjusted to reflect interest changes.
	If Buyer is using multiple loan sources or obtaining a construction loan or land contract financing; describe at lines 458-464 or
	526-534 or in an addendum attached per line 525.
	■ BUYER'S LOAN COMMITMENT: Buyer agrees to pay all customary loan and closing costs, to promptly apply for a
	mortgage loan, and to provide evidence of application promptly upon request of Seller. If Buyer qualifies for the loan described
	in this Offer or another loan acceptable to Buyer, Buyer agrees to deliver to Seller a copy of the written loan commitment no
	later than the deadline at line 192. Buyer and Seller agree that delivery of a copy of any written loan commitment to
	Seller (ever if subject to conditions) shall satisfy the Buyer's financing contingency if, after review of the loan
	commitment, Buyer has directed, in writing, delivery of the loan commitment. Buyer's written direction shall
	accompany the loan commitment. Delivery shall not satisfy this contingency if accompanied by a notice of
	unacceptability.
216	CAUTION: The delivered commitment may contain conditions Buyer must yet satisfy to obligate the lender to provide
217	the loan. BUYER, BUYER'S LENDER AND AGENTS OF BUYER OR SELLER SHALL NOT DELIVER A LOAN
218	COMMITMENT TO SELLER'S AGENT WITHOUT BUYER'S PRIOR WRITTEN APPROVAL OR UNLESS
219	ACCOMPANIED BY A NOTICE OF UNACCEPTABILITY.
	■ <u>SELLER TERMINATION RIGHTS</u> : If Buyer does not make timely delivery of said commitment, Seller may terminate this
221	Offer if Seller delivers a written notice of termination to Buyer prior to Seller's Actual Receipt of a copy of Buyer's written loan
	commitment.
	■ <u>FINANCING UNAVAILABILITY</u> : If financing is not available on the terms stated in this Offer (and Buyer has not already
	delivered an acceptable loan commitment for other financing to Seller), Buyer shall promptly deliver written notice to Seller of
	same including copies of lender(s)' rejection letter(s) or other evidence of unavailability. Unless a specific loan source is
	named in this Offer, Seller shall then have 10 days to deliver to Buyer written notice of Seller's decision to finance this
	transaction on the same terms set forth in this Offer and this Offer shall remain in full force and effect, with the time for closing
	extended accordingly. If Seller's notice is not timely given, this Offer shall be null and void. Buyer authorizes Seller to obtain
	any credit information reasonably appropriate to determine Buyer's credit worthiness for Seller financing.
	■ IF THIS OFFER IS NOT CONTINGENT ON FINANCING: Within 7 days of acceptance, a financial institution or third party
231	in control of Buyer's funds shall provide Seller with reasonable written verification that Buyer has, at the time of verification,
	sufficient funds to close. If such written verification is not provided, Seller has the right to terminate this Offer by delivering
	written notice to Buyer. Buyer may or may not obtain mortgage financing but does not need the protection of a financing
	contingency. Seller agrees to allow Buyer's appraiser access to the Property for purposes of an appraisal. Buyer understands
	and agrees that this Offer is not subject to the appraisal meeting any particular value, unless this Offer is subject to an
	appraisal contingency, nor does the right of access for an appraisal constitute a financing contingency.
	APPRAISAL CONTINGENCY. This Offer is contingent upon the Buyer or Buyer's lender having the Property appraised
	at Buyer's expense by a Wisconsin licensed or certified independent appraiser who issues an appraisal report dated
	subsequent to the date of this Offer indicating an appraised value for the Property equal to or greater than the agreed upon
240	purchase price. This contingency shall be deemed satisfied unless Buyer, within days of acceptance, delivers to
241	Seller a copy of the appraisal report which indicates that the appraised value is not equal to or greater than the agreed upon
242	purchase price, accompanied by a written notice of termination. CAUTION: An appraisal ordered by Buyer's lender may not be received until shortly before closing. Consider whether
244	deadlines provide adequate time for performance.

245 DEFINITIONS CONTINUED FROM PAGE 3

- Defects in any septic system or other sanitary disposal system on the Property or out-of-service septic systems not closed/abandoned according to applicable regulations.
- Subsoil conditions which would significantly increase the cost of development including, but not limited to, subsurface foundations or waste material; organic or non-organic fill; dumpsites where pesticides, herbicides, fertilizer or other toxic or hazardous materials or containers for these materials were disposed of in violation of manufacturer's or government guidelines or other laws regulating said disposal; high groundwater; adverse soil conditions (e.g. low load bearing capacity, earth or soil movement, slides) or excessive rocks or rock formations.
- 253 p. Brownfields (abandoned, idled or under-used land which may be subject to environmental contamination) or other contaminated land, or soils contamination remediated under PECFA, the Department of Natural Resources (DNR) Remediation and Redevelopment Program, the Agricultural Chemical Cleanup Program or other similar program.
- 256 q. Lack of legal vehicular access to the Property from public roads.
- Homeowners' associations, common areas shared or co-owned with others, zoning violations or nonconforming uses, conservation easements, restrictive covenants, rights-of-way, easements, easement maintenance agreements, or use of a part of Property by non-owners, other than recorded utility easements.
- 260 s. Special purpose district, such as a drainage district, lake district, sanitary district or sewer district, that has the authority to impose assessments against the real property located within the district.
- 262 t. Federal, state or local regulations requiring repairs, alterations or corrections of an existing condition.
- 263 u. Property tax increases, other than normal annual increases; completed or pending property tax reassessment of the Property, or proposed or pending special assessments.
- 265 v. Burial sites, archeological artifacts, mineral rights, orchards or endangered species.
- 266 w. Flooding, standing water, drainage problems or other water problems on or affecting the Property.
- 267 X. Material damage from fire, wind, floods, earthquake, expansive soils, erosion or landslides.
- 268 y. Significant odor, noise, water intrusion or other irritants emanating from neighboring property.
- 269 z. Substantial crop damage from disease, insects, soil contamination, wildlife or other causes; diseased trees; or substantial injuries or disease in livestock on the Property or neighboring properties.
- 271 aa. Existing or abandoned manure storage facilities on the Property.
- 272 bb. Impact fees, or other conditions or occurrences that would significantly increase development costs or reduce the value of the Property to a reasonable person with knowledge of the nature and scope of the condition or occurrence.
- 274 cc. The Property is subject to a mitigation plan required by DNR rules related to county shoreland zoning ordinances that obligates the owner to establish or maintain certain measures related to shoreland conditions, enforceable by the county (see lines 139-145).
- 277 dd. All or part of the land has been assessed as agricultural land, the owner has been assessed a use-value conversion charge or the payment of a use-value conversion charge has been deferred.
- 279 DEADLINES: "Deadlines" expressed as a number of "days" from an event, such as acceptance, are calculated by excluding 280 the day the event occurred and by counting subsequent calendar days. The deadline expires at midnight on the last day. 281 Deadlines expressed as a specific number of "business days" exclude Saturdays, Sundays, any legal public holiday under 282 Wisconsin or Federal law, and any other day designated by the President such that the postal service does not receive 283 registered mail or make regular deliveries on that day. Deadlines expressed as a specific number of "hours" from the 284 occurrence of an event, such as receipt of a notice, are calculated from the exact time of the event, and by counting 24 hours 285 per calendar day. Deadlines expressed as a specific day of the calendar year or as the day of a specific event, such as 286 closing, expire at midnight of that day.
- 287 DEFECT: "Defect" means a condition that would have a significant adverse effect on the value of the Property; that would 288 significantly impair the health or safety of future occupants of the Property; or that if not repaired, removed or replaced would 289 significantly shorten or adversely affect the expected normal life of the premises.
- 290 <u>FIXTURE</u>: A "Fixture" is an item of property which is physically attached to or so closely associated with land so as to be 291 treated as part of the real estate, including, without limitation, physically attached items not easily removable without damage 292 to the premises, items specifically adapted to the premises, and items customarily treated as fixtures, including, but not limited 293 to, all: perennial crops; garden bulbs; plants; shrubs and trees and fences; storage buildings on permanent foundations and 294 docks/piers on permanent foundations.
- 295 CAUTION: Exclude any Fixtures to be retained by Seller or which are rented on lines 18-19.
- 296 PROPERTY: Unless otherwise stated, "Property" means the real estate described at lines 4-7.
- PROPERTY DEVELOPMENT WARNING If Buyer contemplates developing Property for a use other than the current use, there are a variety of issues which should be addressed to ensure the development or new use is feasible. Municipal and zero zoning ordinances, recorded building and use restrictions, covenants and easements may prohibit certain improvements or uses and therefore should be reviewed. Building permits, zoning variances, Architectural Control Committee approvals, estimates for utility hook-up expenses, special assessments, changes for installation of roads or utilities, environmental audits, subsoil tests, or other development related fees may need to be obtained or verified in order to determine the feasibility of development of, or a particular use for, a property. Optional contingencies which allow Buyer to investigate certain of these issues can be found at lines 306-350 and Buyer may add contingencies as needed in addenda (see line 525). Buyer should review any plans for development or use changes to determine what issues should be addressed in these contingencies.

	Property Address: Page 6 of 10, WB-13
	X PROPOSED USE CONTINGENCIES: Buyer is purchasing the Property for the purpose of:storm basin area
308 300	[insert proposed use and type and size of building, if applicable; e.g. three bedroom single family home]. The optional
	provisions checked on lines 314-345 shall be deemed satisfied unless Buyer, within 30 days of acceptance, delivers 311
	tten notice to Seller specifying those items which cannot be satisfied and written evidence substantiating why each specific 312
	n included in Buyer's notice cannot be satisfied. Upon delivery of Buyer's notice, this Offer shall be null and void. Se <u>l</u> ler 313
	rees to cooperate with Buyer as necessary to satisfy the contingencies checked at lines 314-350. and the Earnest Money shall be
ayı 314	ZONING CLASSIFICATION CONFIDMATION: This Offer is contingent upon Buyer obtaining at /Pures of Seller's)
315	rees to cooperate with Buyer as necessary to satisfy the contingencies checked at lines 314-350. ZONING CLASSIFICATION CONFIRMATION: This Offer is contingent upon Buyer obtaining, at (Buyer's) (Seller's) STRIKE ONE ("Buyer's" if neither is stricken) expense, verification that the Property is zoned
316	OTAME ONLY Buyer of it florities is strokeny expense, verification that the Froberty is zoned
317	
318	
319	
320	
321	
322	
323	48 1 4 4 4 4 4 4 4 4 4 4 4 4 4 4 4 4 4 4
324	
325	
326	
327	
328	
329	
330	
331	
332	
333	
334	
335	
336	
337	
338	
339	
340	
341	
342	
343	TO THE PROPERTY THE OWN IN THE PROPERTY OF THE
344	mm + mag (s) + + + + + + + + + + + + + + + + + + +
345	
346	X LAND USE APPROVAL: This Offer is contingent upon Buyer obtaining, at (Buyer's) (Seller's) STRIKE ONE ("Buyer's" if
347	neither is stricken) expense, a \square rezoning; \square conditional use permit; \square license; \square variance; \square building permit; \square
348	occupancy permit; X other storm basin area CHECK ALL THAT APPLY, and delivering
349	written notice to Seller if the item cannot be obtained, all within days of acceptance for the Property for its proposed
350	use described at lines 306-308.
351	MAP OF THE PROPERTY: This Offer is contingent upon (Buyer obtaining) (Seller providing) STRIKE ONE ("Seller
352	providing" if neither is stricken) a Map of the Property dated subsequent to the date of acceptance of this Offer prepared by a
353	registered land surveyor, within days of acceptance, at (Buyer's) (Seller's) STRIKE ONE ("Seller's" if neither is stricken)
	expense. The map shall show minimum of acres, maximum of acres, the legal description of the
	Property, the Property's boundaries and dimensions, visible encroachments upon the Property, the location of improvements,
	if any, and:
	[STRIKE AND COMPLETE AS APPLICABLE] Additional map features which may be added include, but are not limited to:
	staking of all corners of the Property; identifying dedicated and apparent streets; lot dimensions; total acreage or square
	footage; easements or rights-of-way. CAUTION: Consider the cost and the need for map features before selecting them.
	Also consider the time required to obtain the map when setting the deadline. This contingency shall be deemed satisfied
	unless Buyer, within five days of the earlier of: (1) Buyer's receipt of the map; or (2) the deadline for delivery of said map,
	delivers to Seller a copy of the map and a written notice which identifies: (1) the significant encroachment; (2) information
	materially inconsistent with prior representations; or (3) failure to meet requirements stated within this contingency.
J64	Upon delivery of Buyer's notice, this Offer shall be null and void₁

PROPERTY DIMENSIONS AND SURVEYS Buyer acknowledges that any land dimensions, total square footage, acreage figures, or allocation of acreage information, provided to Buyer by Seller or by a broker, may be approximate because of rounding, formulas used or other reasons, unless verified by survey or other means.

368 CAUTION: Buyer should verify land dimensions, total square footage/acreage figures and allocation of acreage 369 information if material to Buyer's decision to purchase.

370 EARNEST MONEY

Escrow Agent

371 ■ <u>HELD BY</u>: Unless otherwise agreed, earnest money shall be paid to and held in the trust account of the listing broker 372 (Buyer's agent if Property is not listed or Seller's account if no broker is involved); until applied to the purchase price or 373 otherwise disbursed as provided in the Offer.

374 CAUTION: Should persons other than a broker hold earnest money, an escrow agreement should be drafted by the 375 Parties or an attorney. If someone other than Buyer makes payment of earnest money, consider a special 376 disbursement agreement.

the terms of

DISBURSEMENT: If negotiations do not result in an accepted offer, the earnest money shall be promptly disbursed (after clearance from payor's depository institution if earnest money is paid by check) to the person(s) who paid the earnest money. At closing, earnest money shall be disbursed according to the closing statement. If this Offer does not close, the earnest money shall be disbursed according to a written disbursement agreement signed by all Parties to this Offer. If said disbursement agreement has not been delivered to broker within 60 days after the date set for closing, broker may disburse the earnest money: (1) as directed by an attorney who has reviewed the transaction and does not represent Buyer or Seller; (2) into a court hearing a lawsuit involving the earnest money and all Parties to this Offer; (3) as directed by court order; or (4) any other disbursement required or allowed by law. Broker may retain legal services to direct disbursement per (1) or to file an interpleader action per (2) and broker may deduct from the earnest money any costs and reasonable attorneys fees, not to exceed \$250, prior to disbursement.

ELEGAL RIGHTS/ACTION: Broker's disbursement of earnest money does not determine the legal rights of the Parties in relation to this Offer. Buyer's or Seller's legal right to earnest money cannot be determined by broker. At least 30 days prior to disbursement per (1) or (4) above, broker shall send Buyer and Seller notice of the disbursement by certified mail. If Buyer or Seller disagree with broker's proposed disbursement, a lawsuit may be filed to obtain a court order regarding disbursement. Small Claims Court has jurisdiction over all earnest money disputes arising out of the sale of residential property with 1-4 dwelling units and certain other earnest money disputes. Buyer and Seller should consider consulting attorneys regarding their legal rights under this Offer in case of a dispute. Both Parties agree to hold the broker harmless from any liability for good faith disbursement of earnest money in accordance with this Offer or applicable Department of Regulation and Licensing regulations concerning earnest money. See Wis. Admin. Code Ch. RL 18.

DISTRIBUTION OF INFORMATION Buyer and Seller authorize the agents of Buyer and Seller to: (i) distribute copies of the offer to Buyer's lender, appraisers, title insurance companies and any other settlement service providers for the transaction as defined by the Real Estate Settlement Procedures Act (RESPA); (ii) report sales and financing concession data to multiple listing service sold databases; and (iii) provide active listing, pending sale, closed sale and financing concession information and data, and related information regarding seller contributions, incentives or assistance, and third party gifts, to appraisers researching comparable sales, market conditions and listings, upon inquiry.

402 NOTICE ABOUT SEX OFFENDER REGISTRY You may obtain information about the sex offender registry and persons 403 registered with the registry by contacting the Wisconsin Department of Corrections on the Internet at 404 http://www.widocoffenders.org or by telephone at (608) 240-5830.

	Property Address:	Concord Drive, Sheboygan Business Cen	nter	_Page 8 of 10, WB-13
AUE.	SECONDARY OFFE	R. This Offer is secondary to a prior acc	epted offer. This Offer shall become prima	arv upon deliverv
			e provided, Seller is not obligated to give B	
			ght to be made primary ahead of other se	•
			ce of withdrawal to Seller prior to delivery	
			earlier than days after acceptance	
		h are run from acceptance shall run from		; of this offer. All
			earnest money payment(s); (2) binding	accentance: (3)
			AS APPLICABLE and all other dates and	
	Offer except:	sing, (5) contingency beadines STRIKE	AS AFFLICABLE and an other dates and	Deaumies in this
		a" applies to a date or Deadline, failure	to perform by the exact date or Deadlin	e is a breach of
			eadline, then performance within a reasor	lable time of the
	date or Deadline is allowed	i before a breach occurs.		
	TITLE EVIDENCE	C. Harris and S. Alexander	taa Aalla salaalla aassa Alaa Bassa ada la	
			ice, Seller shall convey the Property by	
			's deed if Seller is an estate or other	
			except: municipal and zoning ordinances	
			utility and municipal services, recorded I	•
			of the foregoing disclosed in Seller's disc	osure report and
423	in this Offer, general taxes	levied in the year of closing and		
424				
425				
426				
		ntable title for purposes of this transa-	ction. Seller shall complete and execute	the documents
		inveyance at Seller's cost and pay the Wi		, 1,,0 0000
			of an owner's policy of title insurance in the	he amount of the
			sed to write title insurance in Wisconsin. S	
			of providing title evidence required by Buye	ir s ierider.
		Seller shall provide a "gap" endorsement		
		erage for any liens or encumbrances fire		,
			e deed is recorded, subject to the title	
			the endorsement. If a gap endorsement of	
			not acceptable for closing (see lines 442-4	
			sing, title evidence shall be acceptable if	
			more than days after acceptance (
			fore delivery of such title evidence to be r	
			pceeds of closing and standard title insurar	nce requirements
441	and exceptions, as approp	riate. acceptable to Buyer in its sole o	discretion.	
			eptable for closing, Buyer shall notify Se	
			y of the title commitment to Buyer or Buy	
444	such event, Seller shall ha	ave a reasonable time, but not exceeding	g days ("5" if left blank) from Buyer	's delivery of the
445	notice stating title objectio	ns, to deliver notice to Buyer stating Se	ller's election to remove the objections by	the time set for
446	closing. In the event that	Seller is unable to remove said objection	ons, Buyer may deliver to Seller written n	otice waiving the
			If Buyer does not waive the objections, B	
			., Providing title evidence acceptable for	
449	extinguish Seller's obligation	ons to give merchantable title to Buver.	and Buyer may pursue all damages und	der this Offer.
			or for work actually commenced prior to	
		er no later than closing. All other special a		
			ts, property owners association asses	sments, special
			her expenses are contemplated. "Other	
			its (other than those resulting in specia	
			nitary and storm water and storm sew	
			es), parks, street lighting and street tro	ses, and impact
		lities, as defined in Wis. Stat. § 66.061	/(٦)(τ).	
	ADDITIONAL PROVISIO		1-1-1-1-1-1-1-1-1-1-1-1-1-1-1-1-1-1-1-	
459			oval of Buyer's proposed use of the Prop	perty.
460	Confirmation of Buy	er's contribution of \$35,000 for the reco	onstruction of the storm water ditch.	
461				
462				
463				

464 ___

465 **DEFAULT** Seller and Buyer each have the legal duty to use good faith and due diligence in completing the terms and 466 conditions of this Offer. A material failure to perform any obligation under this Offer is a default which may subject the 467 defaulting party to liability for damages or other legal remedies, as set forth herein.

If Buyer defaults, Seller may: as its sole and exclusive remedy:

- (1) sue for specific performance and request the earnest money as partial payment of the purchase price; or
- (2) terminate the Offer and have the option to: (a) request the earnest money as liquidated damages; or (b) sue for actual damages.
- 472 If <u>Seller defaults</u>, Buyer may:

468

469

474

- 473 (1) sue for specific performance; or
 - (2) terminate the Offer and request the return of the earnest money, sue for actual damages, or both.
- In addition, the Parties may seek any other remedies available in law or equity.

476 The Parties understand that the availability of any judicial remedy will depend upon the circumstances of the situation and the 477 discretion of the courts. If either Party defaults, the Parties may renegotiate the Offer or seek nonjudicial dispute resolution 478 instead of the remedies outlined above. By agreeing to binding arbitration, the Parties may lose the right to litigate in a court of 479 law those disputes covered by the arbitration agreement.

480 NOTE: IF ACCEPTED, THIS OFFER CAN CREATE A LEGALLY ENFORCEABLE CONTRACT. BOTH PARTIES SHOULD 481 READ THIS DOCUMENT CAREFULLY. BROKERS MAY PROVIDE A GENERAL EXPLANATION OF THE PROVISIONS 482 OF THE OFFER BUT ARE PROHIBITED BY LAW FROM GIVING ADVICE OR OPINIONS CONCERNING YOUR LEGAL 483 RIGHTS UNDER THIS OFFER OR HOW TITLE SHOULD BE TAKEN AT CLOSING. AN ATTORNEY SHOULD BE 484 CONSULTED IF LEGAL ADVICE IS NEEDED.

485 **ENTIRE CONTRACT** This Offer, including any amendments to it, contains the entire agreement of the Buyer and Seller 486 regarding the transaction. All prior negotiations and discussions have been merged into this Offer. This agreement binds and 487 inures to the benefit of the Parties to this Offer and their successors in interest.

INSPECTIONS AND TESTING Buyer may only conduct inspections or tests if specific contingencies are included as a part of this Offer. An "inspection" is defined as an observation of the Property which does not include an appraisal or testing of the Property, other than testing for leaking carbon monoxide, or testing for leaking LP gas or natural gas used as a fuel source, which are hereby authorized. A "test" is defined as the taking of samples of materials such as soils, water, air or building materials from the Property and the laboratory or other analysis of these materials. Seller agrees to allow Buyer's inspectors, testers and appraisers reasonable access to the Property upon advance notice, if necessary to satisfy the contingencies in this Offer. Buyer and licensees may be present at all inspections and testing. Except as otherwise provided, Seller's authorization for inspections does not authorize Buyer to conduct testing of the Property.

496 NOTE: Any contingency authorizing testing should specify the areas of the Property to be tested, the purpose of the 497 test, (e.g., to determine if environmental contamination is present), any limitations on Buyer's testing and any other 498 material terms of the contingency.

499 Buyer agrees to promptly restore the Property to its original condition after Buyer's inspections and testing are completed 500 unless otherwise agreed to with Seller. Buyer agrees to promptly provide copies of all inspection and testing reports to Seller. 501 Seller acknowledges that certain inspections or tests may detect environmental pollution which may be required to be reported 502 to the Wisconsin Department of Natural Resources.

	Property Address: Concord Drive, Sheboygan Business Center	Page 10 of 10, WB-13
504 505 506	INSPECTION CONTINGENCY: This contingency only authorizes inspections, so is contingent upon a qualified independent inspector(s) conducting an inspection Defects. This Offer is further contingent upon a qualified independent inspector or in an inspection of	n(s), of the Property which discloses no adependent qualified third party performing
508 509 510 511	507 (list any Property feature(s) to be separately inspected, e.g., dumpsite, etc.) which of 508 inspection(s) and be responsible for all costs of inspection(s). Buyer may have 509 written report resulting from an authorized inspection performed provided they occu 510 Inspection(s) shall be performed by a qualified independent inspector or independent 511 CAUTION: Buyer should provide sufficient time for the primary inspection at	follow-up inspections recommended in a r prior to the deadline specified at line 513. It qualified third party.
513 514 515 516 517 518 519 520 521 522 523	sell as any follow-up inspection(s). This contingency shall be deemed satisfied unless Buyer, within days of accep inspection report(s) and a written notice listing the Defect(s) identified in those report(s) for the purposes of this contingency, Defects (see lines 287-289) do not include co Buyer had actual knowledge or written notice before signing this Offer. RIGHT TO CURE: Seller (shall)(shall not) STRIKE ONE ("shall" if neither is strength Seller has the right to cure, Seller may satisfy this contingency by: (1) delivering Buyer's delivery of the Notice of Defects stating Seller's election to cure Defect workmanlike manner; and (3) delivering to Buyer a written report detailing the wor Seller does not have a right to cure or (2) Seller has a right to cure but: (a) Seller desert or (b) Seller does not timely deliver the written notice of election to cure. ■	to which Buyer objects (Notice of Defects). If this notice requirement. Inditions the nature and extent of which the ricken) have a right to cure the Defects. If written notice to Buyer within 10 days of its; (2) curing the Defects in a good and k done within 3 days prior to closing. This its and written inspection report(s) and: (1) slivers written notice that Seller will not cure
	525 X ADDENDA: The attached Addendum A	
	526 ADDITIONAL PROVISIONS/CONTINGENCIES	israte made part of this offici.
	527	
	528	
	529	
	531	
	532	
	534	
535	535 This Offer was drafted by [Licensee and Firm]	
536	536 on	<u> </u>
	537 (X)	
	Buyer's Signature ▲ Print Name Here ► Kevin M. Kiernan, Manager of Four P KMK FX, LLC, Manager of KW SBM,	ine, LLC, Member of Date ▲ LLC
	539 (x) 540 Buyer's Signature ▲ Print Name Here ►	Date ▲
	EARNEST MONEY RECEIPT Broker acknowledges receipt of earnest money as p	
541		er line 10 of the above Offer.
542	542 Chicago Title Company Broker (by)	
	543 SELLER ACCEPTS THIS OFFER. THE WARRANTIES, REPRESENTATIONS A	
	544 SURVIVE CLOSING AND THE CONVEYANCE OF THE PROPERTY. SELLER AC 545 THE TERMS AND CONDITIONS AS SET FORTH HEREIN AND ACKNOWLEDGES	
545	545 THE TERMS AND CONDITIONS AS SETT ON THEIR AND ASSISTANCE	SKEDEN FOR A GOLF OF THIS GIVE.
546	546 (X)	
547	547 Seller's Signature ▲ Print Name Here ▶	Date ▲
548	548 (X)	Doto A
549	549 Seller's Signature ▲ Print Name Here ►	Date▲
550	550 This Offer was presented to Seller by [Licensee and Firm]	
<u>5</u> £1	551 on	at a.m./p.m.
552	552 This Offer is rejected This Offer is countered [See atta	
	553 Seller Initials ▲ Date ▲	Seller Initials ▲ Date ▲

ADDENDUM A

CONTINGENCIES

1. The contingencies set forth in the Offer represent negotiated terms of the Offer clearly understood and agreed to by all parties to the Offer. Further, each party hereby waives any and all rights to challenge the enforceability of this Offer on the basis that the conditions or contingencies are at the Seller's or the Buyer's sole discretion or on the basis that the agreements contained in the Offer are illusory. In the event of the failure of any contingency, Buyer shall have the option, in its sole discretion, to elect to proceed with the purchase of the Property or receive a return of the Earnest Money.

EXHIBIT A

[see attached]

