
Natural Features Inventory of Fort Custer Training Center, 2018-2021



Prepared By:

Tyler J. Bassett, Ashely A. Cole-Wick, Peter Badra, David L. Cuthrell, Helen D. Enander, Phyllis J. Higman, Yu Man Lee, Courtney Ross, and Logan M. Rowe. Michigan Natural Features Inventory Michigan State University Extension P.O. Box 13036 Lansing, MI 48901-3036

Prepared For: Michigan Department of Military and Veterans Affairs

March 2022 MNFI Report Number 2022–09



MICHIGAN STATE UNIVERSITY Extension



Suggested Citation:

Bassett, T.J., A.A. Cole-Wick, P. Badra, D.L. Cuthrell, H.D. Enander, P.J. Higman, Y. Lee, C. Ross, and L.M. Rowe. 2022 Natural Features Inventory of Fort Custer Training Center. Michigan Natural Features Inventory Report Number 2022-09, Lansing, MI. 91 pp. + xi, Appendices

Cover Photos: Clockwise from top photo. Whitman Lake Woods overlooking Whitman Lake Fen; goldenseal in Cemetery Complex Ridge; Eastern box turtle (photo by Yu Man Lee); prescribed fire in tank range in Training Area 6; beaver chew on recently downed tree. Photos by Tyler J. Bassett unless otherwise noted.

Copyright 2022 Michigan State University Board of Trustees. Michigan State University Extension programs and materials are open to all without regard to race, color, natural origin, gender, religion, age, disability, political beliefs, sexual orientation, marital status, or family status.

ii Natural Features Inventory of Fort Custer Training Center, 2018-2021

Table of Contents

.

EXECUTIVE SUMMARY ix
INTRODUCTION AND STUDY AREA
ECOLOGICAL SURVEYS
INTRODUCTION
METHODS
Overview
Michigan Forest Inventory
Plant Alliance mapping
Natural community surveys
RESULTS AND DISCUSSION
Michigan Forest Inventory and Plant Alliance mapping7
Natural community surveys
Mesic Sand Prairie
Mott Road Prairie
Bog13
Longman Road Bogs13
Perimeter Road Bog15
Prairie Fen
Mott Road Fen16
Territorial Road Fen
Whitman Lake Fen
Southern Wet Meadow
42nd Road Seeps
Submergent Marsh
Bullfrog Marsh
Inundated Shrub Swamp
Longman Road Swamps
Southern Hardwood Swamps

Cemetery Complex Seeps	
Mesic Southern Forest	
Cemetery Complex Ridge	
Dry-mesic Southern Forest	
Whitman Lake Woods	
Saddleback Woodland	
Oak Barrens	
Range 13 Barrens	
PLANT SURVEYS	
INTRODUCTION	
METHODS	
RESULTS AND DISCUSSION	
Rare plant surveys	
Beaked agrimony (Agrimonia rostellata)	
Leadplant (Amorpha canescens)	
Cut-leaved water parsnip (Berula erecta)	
Yellow fumewort (<i>Corydalis flavula</i>)	
Dodder (<i>Cuscuta pentagona</i>)	
Wahoo (Euonymus atropurpureus)	
Upland boneset (<i>Eupatorium sessilifolium</i>)	
Queen-of-the-prairie (<i>Filipendula rubra</i>)	
Showy orchis (Galearis spectabilis)	
Stiff gentian (Gentianella quinquefolia)	
Pale avens (<i>Geum virginianum</i>)	
Goldenseal (Hydrastis canadensis)	
Slender yellow flax (Linaria virginianum)	
Red mulberry (Morus rubra)	
Ginseng (Panax quinquefolius)	
Shinning wedgegrass (Sphenopholis nitida)	
Oval ladies'-tresses (Spiranthes ovalis)	
Prairie dropseed (Sporobolus heterolepis)	
Pointed water meal (Wolffia brasiliensis)	
New species added to the flora	
iv Natural Features Inventory of Fort Custer Training Center, 2018-2021	

ANIMAL SURVEYS
INTRODUCTION
Snails, mussels & fish
Watercress snail (Fontigens nickliniana)
Slippershell (<i>Alasmidonta viridis</i>)
Pugnose shiner (<i>Notropis anogenus</i>)
Amphibians and reptiles (Herpetofauna)
Eastern massasauga rattlesnake (Sistrurus catenatus)
Other herpetofauna
Insects
Bumble bees (<i>Bombus</i> spp.)
A leafhopper (<i>Flexamia reflexa</i>)
Frosted elfin (<i>Callophyrs irus</i>)
Borer moths (<i>Papaipema</i> spp.)
Sprague's pygarctia (<i>Pygarctia spraguei</i>)
RESULTS AND DISCUSSION
Snails, mussels & fish
Watercress snail (Fontigens nickliniana)
Slippershell (Alasmidonta viridis)
Pugnose shiner (<i>Notropis anogenus</i>)
Amphibians and reptiles (Herpetofauna)
Eastern massasauga rattlesnake (Sistrurus catenatus)
Other herpetofauna
Insects
Bumble bees (<i>Bombus</i> spp.)
A leafhopper (<i>Flexamia reflexa</i>)
Frosted elfin (<i>Callophyrs irus</i>)
Borer moths (<i>Papaipema</i> spp.)
Sprague's pygarctia (<i>Pygarctia spraguei</i>)
CONCLUSIONS
GENERAL MANAGEMENT RECOMMENDATIONS
Prescribed fire
Mesophication

Invasive species
Deer overabundance
Biodiversity and water quality in aquatic habitats
FURTHER STEPS
Rare insect surveys
Watercress snail and land snail surveys
Rare herptile surveys
Oak ecosystems
Deer exclosures
Standardized monitoring
ACKNOWLEDGEMENTS
LITERATURE CITED
APPENDIX A. Land Cover Summaries
APPENDIX B. Element Ranking DefinitionsB1
APPENDIX C. Animal Surveys, Auxiliary InformationC1
APPENDIX D. Vascular Plant Species Observed at FCTC, 1993-2021D1
APPENDIX E. Floristic Quality Assessment Summaries

List of Figures

Figure Page	
1. Fort Custer Training Center, highlighting nine training areas and major lakes and streams1	
2. FCTC with 1938 imagery. Dark black polygons are forest, white and light gray are agriculture 2	
3. Natural community element occurrences (EOs) at Fort Custer Training Center	
4. Mott Road Prairie (EOID 10017), Mott Road Fen (EOID 5258), and Saddleback Woodland (EOID 23953)	
5. Longman Road Bogs (EOID 17650), Longman Road Swamps (EOID 23901), and southern portion of Whitman Lake Woods (EOID 3628)	
6. Perimeter Road Bog (EOID 23896), Bullfrog Marsh (EOID 23900),Whitman Lake Fen (EOID 7503), and northern portion of Whitman Lake Woods (EOID 3628) 16	
7. Territorial Road Fen (EOID 16989) and Range 13 Barrens (EOID23951) 19	
8. 42nd Road Seeps (EOID 9307), Cemetery Complex Seeps (EOID 3092), and Cemetery Complex Ridge (EOID 8692)	
9. Sampling locations for watercress snail (A-I), slippershell (1-4), and pugnose shiner (5-8)	
vi Natural Features Inventory of Fort Custer Training Center, 2018-2021	

 Sampling locations for eastern massasauga rattlesnake. The sampling locationWhitman Lake Fen North A is equivalent to the natural community EO, Territorial Road Fen (EOID 16989) 59
11. Sampling locations for moths, butterflies, and bumblees. Sampling location for <i>Flexamia reflex</i>a in TA 2 (Photo 49) not shown here
A1. Example MiFI interface A1
A2. Distribution of Eco Scores across MiFI Stands
A3. Distribution of MNFI Natural Community types across MiFI Stands
A4. Distribution of L4 cover types across MiFI Stands
A5. Distribution of NVC Alliances across MiFI Stands
C1-4. Aquatic and terrestrial snail species found during watercress snail (<i>Fontigens nickliniana</i>) surveys within Fort Custer Training Center, Summer 2019
C5-7. Fish species found during pugnose shiner (<i>Notropis anogenus</i>) surveys within Fort Custer Training Center, Summer 2020

List of Tables

A4. Ruleset for MiFI to NVC Alliance crosswalk.
B1. Global element ranking definitions
B2. State element ranking definitions
C1. Sampling locations for rare animal species
C2. Environmental parameters for mussel sampling locations
C3. Rare herptiles observed during eastern massasauga rattlesnake surveys
D1. Vascular Plant Species Observed at Fort Custer Training Center, 1993-2021D-1
E1. Floristic quality assessment summary, Mott Road Prairie E-1
E2. Floristic quality assessment summary, Longman Road Bogs
E3. Floristic quality assessment summary, Perimeter Road Bog
E4. Floristic quality assessment summary, Mott Road Fen E-11
E5. Floristic quality assessment summary, Territorial Road Fen
E6. Floristic quality assessment summary, Whitman Lake Fen E-20
E7. Floristic quality assessment summary, 42nd Road Seeps
E8. Floristic quality assessment summary, Bullfrog Marsh E-29
E9. Floristic quality assessment summary, Longman Road Swamps E-32
E10. Floristic quality assessment summary, Cemetery Complex Seeps
E11. Floristic quality assessment summary, Cemetery Complex Ridge
E12. Floristic quality assessment summary, Whitman Lake Woods E-45
E13. Floristic quality assessment summary, Saddleback Woodland
E14. Floristic quality assessment summary, Range 13 Barrens E-56

Executive Summary

Fort Custer Training Center (FCTC) is a federally owned, active National Guard Training Center operated by the Michigan Department of Military and Veteran Affairs and located on 7,570 contiguous acres in eastern Kalamazoo and western Calhoun counties in southwestern Michigan between the cities of Kalamazoo and Battle Creek. With the majority of military training concentrated in the northern 10% of FCTC, a large proportion is managed for biodiversity conservation. As such, FCTC is regionally important as a contiguous block of habitat in the anthropogenically modified landscape of southern Michigan. Situated along a series of low morainal ridges in the Kalamazoo River watershed, the sandy uplands and mucky lowlands support both high-quality and degraded examples of the oak-hickory forest, mixed oak savanna, emergent marsh/shrub swamp, and mixed hardwood swamps that historically dominated the landscape. The headwaters of several streams are found within FCTC, including large portions of surrounding uplands that can be managed to protect them. Given this wealth of natural resources and a long history of prescribed fire and invasive species management, FCTC supports incredible biodiversity, including many rare plant and animal species, and high-quality natural communities.

From 2018-2021, scientists from the Michigan Natural Features Inventory (MNFI) conducted surveys for rare plant and animal species and high-quality natural communities, conducted vegetation mapping, and assessed the management potential of the natural resources at FCTC, with a focus on biodiversity conservation. The results presented in this report build upon work conducted previously by MNFI, including similar comprehensive efforts in 1993-1994 and 2007-2008, as well as numerous other partners over the past three decades, including the Kalamazoo Nature Center (KNC), DLZ, Envirologic, Native Connections, and others.

Surveys that took place during this study updated known occurrences and documented new occurrences of threatened, endangered, and special concern plant and animal species and high-quality occurrences of natural communities. Each of these occurrences is comprised of multiple observations, often over many years. Depending a given species utilizes habitat, any single occurrence may be confined to a limited area, such as a watercress snail (Fontigens nickliniana) population in a single stream, a broad area, such as the territory of an eastern box turtle (Terrapene carolina carolina) population covering tens to hundreds of acres, or occur at an intermediate spatial scale. We updated documentation for nine occurrences of seven natural communities and documented five new natural community occurrences of five natural communities, for a total of 14 occurrences of nine communities. In this report we provide descriptions of one (1) mesic sand prairie, two (2) bogs, three (3) prairie fens, one (1) southern wet meadow, one (1) submergent marsh, one (1) inundated shrub swamp, one (1) mesic southern forest, two (2) dry-mesic southern forests, and one (1) oak barrens natural communities. During these surveys, we documented the current condition of and threats to each occurrence and compiled a vascular plant species list for each for assessing and tracking floristic quality as one indicator of condition. We updated 32 occurrences of 16 rare plant species, including four EOs we were unable to relocate, and documented 9 new occurrences of six rare plant species, including three rare species newly documented at FCTC - state threatened pointed watermeal (Wolffia brasiliensis), and state special concern pale avens (Geum virginianum) and shining wedgegrass (Sphenopholis nitida). Finally, we conducted surveys focused on select species of rare mollusks, snails, fish, insects (including bumblebees and moths), and reptiles, and also report on incidental observations of other rare animal species encountered during these targeted surveys. We updated 12 known occurrences of six rare animal species and documented three new occurrences of two rare animal species previously not documented at FCTC, black-and-gold bumble bee (Bombus auricomus) and golden borer moth (Papaipema cerina). There are 11 documented occurrences of seven rare bird species at FCTC. We did not focus on updating these records as KNC conducts regular avian surveys and it was not necessary to duplicate their efforts. We conducted comprehensive blitz-style surveys for the federally threatened eastern massasauga rattlesnake (Sistrurus catenatus) in all priority habitat areas in 2018 (280 person-hours) and 2021 (143 personhours). Despite recent observations at the nearby Fort Custer Recreation Center and an abundance of habitat at FCTC, the eastern massasauga rattlesnake was not observed at FCTC during this or previous surveys conducted over the last 15 years. It is highly unlikely that the eastern massasauga rattlesnake occurs at FCTC. In the course of rare species and natural community surveys we also documented several species of mollusks, fish, snails, bumble bees, moths, reptiles, and amphibians and plants that, while not considered rare, contribute to the overall biodiversity and functioning of ecosystems at FCTC. Notably, we documented 40 species or sub-specific taxa of vascular plants that had not previously been documented at FCTC, increasing the total number plant taxa known at FCTC to 879.

We completed "wall-to-wall vegetation" mapping using Michigan Forest Inventory (MiFI) framework developed by the Michigan Department of Natural Resources (MDNR). The MiFI framework involves delineating stands (generally 1-100 acres in size) by cover type using aerial imagery, followed by field surveys to ground truth stand boundaries and collect data to characterize stands. Field surveys classify cover types based on the age, quality, and composition of canopy and subcanopy vegetation, among other factors. In addition to classifying stands within the MiFI framework, we cross-walked each stand to the MNFI natural community classification and the United States National Vegetation Classification and assigned an 'Eco Score' to characterize the quality, or ecological integrity, of each stand (0-5 with increasing ecological integrity). This range of classification schemes facilitates the contextualization of ecosystems at FCTC at multiple scales (i.e., from local to national) and for multiple purposes (e.g., silviculture, biodiversity conversation, comparison to other managed areas). We developed a WebApp in ArcGIS Online that organizes this data in a single location that FCTC managers can access.

This report concludes with a general discussion of management recommendations and research and monitoring needs. In every arena of ecosystem management, we advocate for an adaptive management framework with explicit goals and a linked monitoring component to assess the effectiveness of management and allow for shifting strategies. We discuss the central role that prescribed fire has and should play in ecosystem management at FCTC, but touch on some caveats regarding its application, including species such as turtles and communities such as mesic southern forest that can be negatively impacted, and issues regarding problematic species that are difficult to manage with fire alone. Threats from invasive plants, animals, and pathogens are a common concern in modern ecosystem management, and we discuss these threats in the context of managing the natural communities at FCTC, including both persistent and emerging threats. We also discuss the impact of white-tailed deer (*Odocoileus virginianus*) overabundance on ground layer herbs and tree saplings, which is pervasive in many natural communities. FCTC supports a diversity of wetland and aquatic habitats, and we discuss the importance of maintaining water quality and associated diversity of fish and other species in these ecosystems, which depend on many management priorities from unobstructed stream flow to controlling erosion in adjacent uplands.

In turn, a primary threat to managing uplands at FCTC, by and large oak-dominated forests and savannas, is a process called 'mesophication' that threatens oak ecosystems across eastern North America. Without fire, oak regeneration (e.g., recruitment of seedlings into the canopy) is suppressed and oaks are replaced in the canopy by 'mesophytic' species like maple and cherry, triggering a cascading loss of species that only occur in oak ecosystems. Reversing mesophication and facilitating oak regeneration is a complex process involving managing with fire and silviculture, and managing for invasive species, deer overabundance, and other threats. Approaches for addressing these management issues are always evolving, and we suggest ways that managing and monitoring biodiversity at FCTC can contribute to this evolving understanding, especially for oak regeneration and deer overabundance.

Finally, we recommend future surveys and monitoring for rare species. Several rare species were newly documented during this study as occurring at FCTC, but their distribution and abundance is poorly understood.

Future surveys are likely to document additional rare species at FCTC. The work described in this report describes potential habitat for several rare species, such as larval host species for rare insects. FCTC would be an ideal site to implement standardized, consistent, and effective long-term monitoring of select species or groups of species, natural communities or other targets that could serve as a model for other long-term monitoring sites in Michigan and other states. Prudently selected monitoring targets can serve as indicators of ecosystem health, and long-term monitoring of indicator species will help inform and guide management, resulting in effective management that could benefit the target species as well as other associated species.

Introduction and Study Area

Fort Custer Training Center (FCTC) is a federally owned, active National Guard Training Center operated by the Michigan Department of Military and Veteran Affairs (DMVA) and located on 7,570 contiguous acres in eastern Kalamazoo and western Calhoun counties in southwestern Michigan between the cities of Kalamazoo and Battle Creek (Figure 1). Training activities are concentrated in the Cantonment area, and adjacent Training Areas 1 and 2 in the northeastern portion of FCTC, where most of the approximately 600 acres of developed land are located (INRMP 2020). The remaining 6,970 undeveloped acres support several natural cover types, including grasslands and shrublands (10%), a variety of forested and non-forested wetlands (10%) and upland forests (80%) (INRMP 2020).

FCTC occurs within the Battle Creek Outwash Plain sub-subsection (VI.2.1) of the Kalamazoo Interlobate

subsection (VI.2) of southern Michigan, an area primarily underlain by sandy glacial outwash with localized ridges of ice-contact features or end moraine (Albert et al. 1995). The primary glacial landform at FCTC is coarse-textured end moraine (Cohen at al. 2009). The vegetation circa 1800 of FCTC was primarily oak-hickory forest, and included mixed oak savanna, emergent marsh/shrub swamp, and mixed hardwood swamp (Comer et al. 1995, Cohen et al. 2009). Most present-day forests are young, regenerating after the cessation of agriculture in the years following WWII (Figure 2). FCTC also supports fourteen high-quality examples of both forested and non-forested natural communities, and many plant and animal species of conservation concern. Baseline ecological surveys conducted by MNFI in 1993-1994 (Legge et al. 1995) and follow-up surveys in 2007-2008 (Cohen et al. 2009) identified and documented eight total occurrences of five different high quality

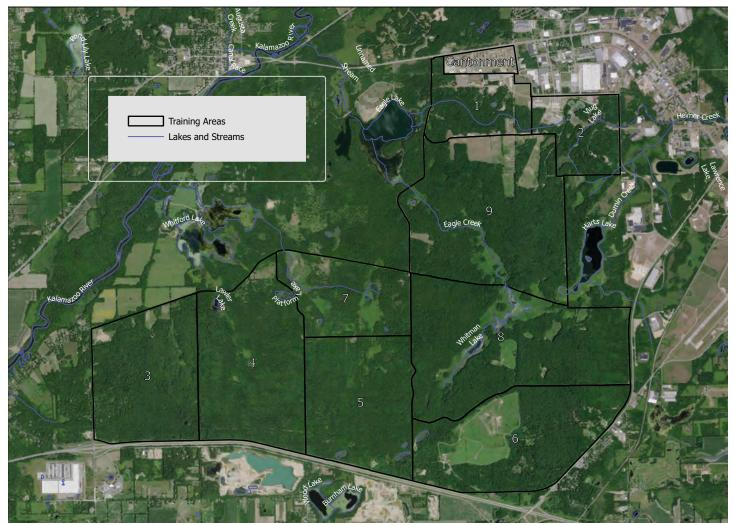


Figure 1. Fort Custer Training Center, highlighting nine training areas and major lakes and streams.

Page-1 - Natural Features Inventory of Fort Custer Training Center 2018-2021

natural communities, multiple occurrences of 14 rare animal species, and 835 vascular plant taxa, including multiple occurrences of 18 rare species.

FCTC comprises a large block of contiguous public lands within a highly fragmented landscape dominated by agriculture and including the urban areas of Kalamazoo and Battle Creek. The boundaries of FCTC and the Fort Custer State Recreation Area (FCRA) fall within the Eagle Lake-Kalamazoo River sub-watershed (HUC 12 - 040500030508). Importantly, the headwaters of several small streams originate within FCTC, and are buffered by large portions of surrounding uplands that can be managed to protect them. In combination with other adjacent lands managed for conservation, including FCRA and Southwest Michigan Land Conservancy's Emmons Augusta Floodplain Forest Preserve, FCTC is a key regional ecological resource for biodiversity. An active ecosystem management program at FCTC includes regular application of prescribed fire and invasive species control, in cooperation with the Kalamazoo Nature Center (KNC), the Michigan Prescribed Fire Council, Michigan Department of Natural Resources (MDNR), and other partners. This has been critical to the persistence and quality of many of the natural features at FCTC.

The goals of this study were to: 1) reassess known natural communities and rare plant and animal occurrences, 2) identify potential rare species targets and conduct surveys, 3) document vascular plant taxa to compare with the baseline species list, 4) conduct comprehensive stand-level vegetation mapping, and 5) identify specific management conflicts relating to natural features and provide recommendations for resolution.



Figure 2. FCTC with 1938 imagery. Dark black polygons are forest, white and light gray are agriculture.

This report is organized based on the three primary foci of surveys: *Ecological Surveys* (pages 4-35) to map and describe vegetation associations, including high quality natural communities, *Plant Surveys* (pages 36-54) to report on surveys primarily for rare plant species occurrences and *Animal Surveys* (pages 55-72) to report on surveys primarily for rare animal species occurrences, including occurrences previously known and newly documented at FCTC. The report concludes by discussing *General Management Recommendations* and *Future Steps* for management, monitoring, and surveys (pages 73-82).

The structure of each section differs slightly because methods for each type of survey are different. For example, surveys for rare plant species are conducted by meanders in likely habitat and visiting previously documented occurrences and does not differ among species. Due to the mobile nature of animal species and range of behaviors, survey methods differ by group (e.g., insects vs. mollusks). As a result, we discuss details on the ecology of animals in the Methods section in the context of survey methods, whereas most species-specific information about the ecology of plant species is discussed in the Results and Discussion section in the context of management and other considerations. There are terms used regularly throughout this report that warrant clarification here due to the frequency of their use. When discussing rare species and natural communities, we will often refer to element occurrences ("EOs" or "occurrences"). An element occurrence is an area of land or water where an element of biodiversity including rare species and natural communities currently or historically occurred. Each EO, which may be comprised of multiple observations of a species or community through space or time, is tracked in the Michigan Natural Heritage Database (MNFI 2021). Each EO is given a unique numeric identifier, the EOID, which we will use throughout this report to refer to specific EOs. The viability of each EO is noted by assigning a rank from A (Excellent estimated viability/ecological integrity) to D (Poor estimated viability/ecological integrity) when sufficient data is available to assess a rank. When data is not available and for instances where an EO is not located, additional ranks include E (Verified extant), F (Failed to find), H (Historical), and X (Extirpated). Finally, FCTC is subdivided into nine separate training areas ("TAs"), which we will frequently use to orient the reader geographically (Figure 1).



Photo 1. MNFI Zoologists taking water quality measures (alkalinity) in conjunction with rare mussel surveys in Territorial Road Fen.

INTRODUCTION

Characterizing the ecological integrity of natural communities through ecological surveys is vital for guiding the management of biodiversity. A natural community is an assemblage of interacting plants, animals, and other organisms that repeatedly occurs under similar environmental conditions across the landscape and is predominantly structured by natural processes rather than modern anthropogenic disturbances (Cohen et al. 2014). Ecological integrity encompasses "the structure, composition, function, and connectivity of an ecosystem as compared to reference ecosystems operating within the bounds of natural or historical disturbance regimes" (Faber-Langendoen 2016). Mapping how ecological integrity varies geographically and identifying and describing examples of natural communities with exceptional ecological integrity, provides a template upon which managers can project their understanding of the landscape, what it looked like historically, and what it can support in the future when managed prudently. The state of natural communities, in terms of ecological integrity, is the coarse filter by which managers set priorities.

METHODS

Overview

We conducted ecological surveys at two levels of intensity: 1) coarse vegetation mapping and classification, and 2) high-quality natural community surveys, including Floristic Quality Assessments. First, we completed "wall-to-wall" vegetation mapping within the FCTC boundaries using the Michigan Forest Inventory (MiFI) protocol developed by the Michigan Department of Natural Resources. We used the results of these MiFI surveys to construct an updated Plant Alliance map for FCTC (sensu Thomas et al. 2009) by cross-walking MiFI data with the National Vegetation Classification (USNVC 2021). Second, we conducted in-depth surveys in high-quality natural communities, resulting in updated natural community descriptions for nine previously documented EOs and documentation of five new EOs identified during MiFI and other surveys during the current study. We also conducted a comprehensive floristic inventory for each EO, facilitating a Floristic

Quality Assessment.

Michigan Forest Inventory

MiFI is a forestry protocol that classifies forest stands into a hierarchical land cover classification. It was developed originally in the late 1990s to prioritize management decisions primarily on lands owned or managed by the Michigan Department of Natural Resources (State Game Areas, Parks, Recreation Areas, and Forests). MiFI was implemented in two stages, desktop stand delineation and field surveys. First, we designated nine compartments based on the existing training area boundaries at FCTC, and then delineated stands within each compartment based on aerial photographic interpretation. We used several sources of imagery, including "leaf-on" true color and infrared NAIP satellite imagery from 2016 and 2018, true color and infrared "leaf-off" imagery from 2018, 1998 orthophotos, and black-and-white imagery from 1938. Through aerial imagery interpretation, surveyors discern boundaries between vegetation types (e.g., wetland vs. upland), and differentiate between the age and age-structure of patches of vegetation.

Second, we conducted surveys in 2019-2020 to ground-truth stand boundaries and collect stand-level data. We collected stand data in four separate fields: stand summary, canopy, sub-canopy, and comments (Figure A1). The stand summary characterizes canopy closure (0-25%, 25-50, 50-75, 75-100), average tree size, stand age based on the age of the dominant tree species, whether a stand is planted vs. natural, basal area range (1-50 ft/A, 50-80, 80-110, 110-140, 140-170), and whether a stand is upland vs. lowland. Stand age and tree size determinations are described below under canopy data collection. Basal area was determined using a forester's prism. For forested stands (>25% canopy), the MiFI database automatically calculates a "Level 4 cover type" according to the MiFI criteria (See Figure A1). For non-forested stands (i.e., 0-25% canopy closure), the Level 4 cover type is determined during the survey by the surveyor. The Level 4 cover types accommodate all vegetation types known in Michigan (e.g., "Oak" types dominated by oak species, "Northern Hardwood" types dominated by maple species) as well as several non-vegetated types (e.g., "Parking Lots" and "Roads"). Highly degraded stands, such as

agricultural fields or mown grass, do not correspond to any natural community. Canopy data includes the identity, percent cover, size distribution, estimated mean DBH in inches, and age of at least the dominant (i.e., highest percent cover) species of sufficient height to be included in the canopy. The size distribution of canopy trees includes one or more of the following: saplings (<5 in DBH), poles (5-10 in), logs (10-18 in), and overmature (>18 in). Tree age was estimated by extracting a tree core with a Haglöf 3-thread increment borer and counting rings in the field. Sub-canopy data includes the species-level identity, cover class (trace: 0-1%; low: 1-10; medium: 10-40; high: 40-70; full: 70-100), height class (<5 feet, 5-10, 10-20, < 20, variable), and size (seedling, sapling, pole, and logsized trees, as well as shrubs) of subcanopy species. Finally, several comments were recorded, including assigning an MNFI natural community (Kost et al. 2007, Cohen et al. 2014) and an 'Eco Score', as well as any additional aspects of the stand not recorded in other fields (e.g., animal species observed or habitat features for rare species, heterogeneity in species composition, natural community, or habitat inclusions such as vernal pools). The Eco Score indicates a rapid assessment of the ecological integrity of the natural community on a scale of 0-5, as follows:

0 - not a natural community (developed areas, including regularly mown fields); 1 - very heavily modified by past human activity (most native vegetation is absent and invasive species may be dominant); 2 - heavily modified bypast human activity (natural community is in an altered state but individual aspects of original natural community such as species composition or ecosystem structure are still apparent but not dominant); 3 - moderately to heavily altered by past human activity (natural community is in an altered state but many aspects of original natural community such as species composition or ecosystem structure are present but in a degraded state); 4 – lightly to moderately altered by past human activity (natural community is largely intact but individual aspects of original natural community such as species composition or ecosystem structure are somewhat degraded); 5 – unaltered to lightly altered by past human activity (natural community is largely intact and all aspects of original natural community

such as species composition or ecosystem structure are present).

Plant Alliance mapping

We also produced a Plant Alliance map by crosswalking the MiFI data and land cover classification with the United States National Vegetation Classification (USNVC 2021). The NVC is a hierarchical vegetation classification for the United States that groups vegetation types with increasing resolution at decreasing spatial scale (USNVC 2021). Classifying land cover at FCTC according to NVC facilitates assessing conservation and management priorities both within FCTC and across multiple installations according to a common framework. At the largest scale, dominant growth forms are grouped into broad Classes based on how coarse vegetation types (e.g., Forest and Woodland Class) are structured by global macro-ecology drivers such as latitude and altitude. Each Class is subsequently subdivided into Subclasses (e.g., Temperate and Boreal Forest and Woodland Subclass), and Formations (e.g., Cool Temperate Forest & Woodland Formation). At an intermediate scale, biogeographic variation in dominant species and growth forms is grouped into Divisions (e.g., Eastern North American Forest & Woodland Division) based on regional gradients of climate and soils. Each Division is subsequently subdivided into Macrogroups (e.g., Central Midwest Oak Forest, Woodland & Savanna Macrogroup), and Groups (e.g., North-Central Oak - Hickory Forest & Woodland Group). At the smallest scale, fine-scale floristic variation across multiple vertical strata (i.e., canopy, subcanopy and ground layer vegetation) is used to classify Alliances (e.g., North-Central White Oak - Hickory Forest Alliance) based on local environmental conditions. Alliances are subsequently divided into Associations (e.g., Midwest White Oak - Hickory Forest Association). See Table A2 for hierarchical list of Macrogroups, Groups, and Alliances present at FCTC.

We used the MiFI dataset to delineate NVC Alliances at the stand scale. Previously, Thomas et al. (2009) mapped Alliances at FCTC based on the data available at the time. Due to the lack of comprehensive standlevel data at FCTC, and because ruderal Alliances had not yet been described for the USNVC, 63% of the area of FCTC was assigned as a "Potential Plant Alliance" that could not be defined. The development

of the NVC has progressed since then, and now contains multiple ruderal types that correspond to degraded landcover types that are common in the southern Michigan landscape, including at FCTC. The resolution of the MiFI dataset also allowed us to crosswalk the dominant vegetation observed at FCTC to the dominant vegetation types described in the NVC Alliances. First, we reviewed the NVC to select candidate Alliances that described vegetation types that occur at FCTC (Table A3). Then, we developed a set of rules to assign each MiFI stand to one of the candidate Alliances based on dominant vegetation, MNFI Natural Community classification, Upland vs. Lowland stands, and other data available in the MiFI data set (see Table A4 for full set of rules). A total of 30 out of 498 stands were not assigned an Alliance after several revisions of these rules, so we assigned these stands to an Alliance manually.

Natural community surveys

We conducted surveys in high-quality natural communities to update existing natural community EOs and to describe newly identified EOs. Initial MiFI surveys were used to identify areas that had the potential to qualify as high-quality natural communities. Follow-up surveys were conducted in these targeted areas, using Natural Heritage Methodology to document and describe areas of high conservation potential. We evaluated each natural community occurrence with Natural Heritage and MNFI methodology, which considers three factors to assess a natural community's ecological integrity: size, landscape context, and condition (Faber-Langendoen et al. 2016). Natural community surveys detailed the vegetative structure and composition, ecological boundaries, and landscape and abiotic context of exemplary natural communities. These surveys also assessed the current ranking, classification, and delineation of these occurrences.

Natural community surveys involved:

- a) compiling comprehensive plant species lists and noting dominant and representative species
- b) describing site-specific structural attributes and ecological processes
- c) measuring tree diameter at breast height (DBH) of representative canopy trees and aging canopy dominants (where appropriate)
- d) analyzing soils and hydrology
- e) noting current and historical anthropogenic

disturbances

- f) evaluating potential threats to ecological integrity
- g) ground-truthing aerial photographic interpretation using GPSh) taking digital photos and GPS points at
- ecologically significant locations
- i) surveying adjacent lands when possible to assess landscape context
- j) evaluating the natural community classification and mapped ecological boundaries
- k) assigning or updating element occurrence ranksl) noting management needs and restorationopportunities or evaluating past and currentrestoration activities and noting additionalmanagement needs and restoration opportunities

We also conducted comprehensive floristic inventories and Floristic Quality Assessments (FOAs) in each natural community EO (Reznicek et al. 2014). The FQA utilizes plant species composition to derive the Floristic Quality Index (FQI), a quantitative metric of habitat quality that can be used as a relatively objective comparison among natural community occurrences of a type. Drawing upon expert consensus among botanists familiar with the flora of Michigan, each vascular plant species in Michigan has been assigned an a priori coefficient of conservatism (C-value) that ranges from 1 to 10 on a scale of increasing fidelity to pre-European colonization habitats (Reznicek et al. 2014). Non-native species have a C-value of 0. We calculated FQI for each natural community occurrence as , where C = C-value and n = species richness. Sites with an FQI of 35 or greater are generally considered to possess sufficient floristic conservatism to be considered of high quality (Herman et al. 2001).

RESULTS AND DISCUSSION

We updated nine existing natural community EOs and documented five new natural community EOs. Below, we provide summary descriptions of each EO, placing the value of each in a statewide context and highlighting the characteristics of each occurrence that are useful to guide prudent management. In our descriptions, we focus primarily on changes to each natural community occurrence since the previous MNFI survey, especially with respect to threats and mapped boundaries. We provide detailed descriptions of the vegetation, soils, and vegetative structure only for newly documented natural communities. For additional detailed descriptions of previously documented EOs, see Cohen et al. (2009). For more information on natural communities in Michigan generally, see Kost et al. (2007) and Cohen et al. (2014). Finally, we provide global and state ranks (G- and S- ranks) for each natural community (see Appendix B), as well as EO rank, Floristic Quality Index (FQA), and mean Coefficient of Conservatism for each natural community occurrence. A comprehensive species list for FCTC is found in Appendix D and FQA summaries for each natural community EO is found in Appendix E.

Michigan Forest Inventory and Plant Alliance mapping

We published the final MiFI and NVC Plant Alliance spatial dataset with related tables to a WebApp available to FCTC managers via an ArcGIS Online Group and provide summary information on the key results of MiFI surveys below (Tables 1-4, Appendix A). We delineated and surveyed 498 MiFI stands among nine compartments, totaling 7,387 acres, including developed areas within Training Areas but excluding the Cantonment Area. Here, we summarize the frequency distribution of Eco Scores, and the three land cover classifications applied to FCTC lands, the Michigan Natural Features Inventory Community

Table 1. Distribution of Eco Scores in MiFI stands. Groupings correlate to low (0-2), moderate (2.5-4), and high (4.5-5.0) quality. See Figure A2.

EcoScore	Stands	Acres
0	40 8%	530 7%
1	40 8%	435 6%
1.5	25 5%	513 7%
2	124 25%	2,550 35%
2.5	54 11%	958 13%
3	90 18%	830 11%
3.5	45 9%	820 11%
4	50 10%	384 5%
4.5	14 3%	190 3%
5	16 3%	179 2%
Total:	498	7,387
(0-2)	229 46%	4027 55%
(2.5-4.0)	239 48%	2992 41%
(4.5-5.0)	30 6%	369 5%
Total:	498	7,387

Table 2. Distribution of MNFI Community types across	
MiFI stands. See Figure A3.	

MNFI Community	S	stands	А	cres
Terrestrial (Upland) Class				
Dry Southern Forest	49	9.84%	1,200	16.24%
Dry-mesic Southern Forest	213	42.77%	4,249	57.51%
Mesic Sand Prairie	1	0.20%	4	0.05%
Mesic Southern Forest	24	4.82%	186	2.52%
Oak Barrens	29	5.82%	329	4.45%
Subtotal:	316	63%	5967	81%
Palustrine (Wetland) Class				
Bog	6	1.20%	28	0.37%
Emergent Marsh	10	2.01%	42	0.57%
Intermittent Wetland	1	0.20%	1	0.01%
Inundated Shrub Swamp	15	3.01%	21	0.29%
Prairie Fen	10	2.01%	129	1.75%
Rich Tamarack Swamp	1	0.20%	2	0.02%
Southern Hardwood Swamp	23	4.62%	147	1.99%
Southern Shrub-carr	26	5.22%	154	2.08%
Southern Wet Meadow	13	2.61%	46	0.62%
Submergent Marsh	16	3.21%	121	1.64%
Subtotal:	121	24%	691	9%
No Class				
NA	61	12.25%	730	9.88%
Total:	498		7,387	

Classification (Kost 2007), MiFI L4 cover types (Table A1), and NVC Plant Alliances (NVC 2021). Approximately one-half of MiFI stands were heavily to very modified by past human activity, receiving an Eco Score of 0-2 (229 or 46% of stands; 4,027 acres or 55% of area) (Table 1, Figure A2). Another large proportion of stands were lightly to heavily modified, receiving an Eco Score of 2.5-4 (239 or 48% of stands; 2,992 acres or 41% of the area). Typical of the southern Michigan landscape, few stands were lightly altered to unaltered (30 or 6% of stands; 369 acres or 5% of the area). The land cover classification schemes overlap significantly, but as they have different goals, there are key differences and there is not a 1:1 comparison at the stand level. The benchmark of the MNFI Natural Community Classification is an undisturbed ecosystem as would have occurred prior to widespread European colonization, and each occurrence represents a degraded deviation from that ideal. The most common MNFI natural communities represented by MiFI stands were two oak ecosystems: dry-mesic southern forest (213 stands; 4,249 acres) and dry southern forest (49 stands; 1,200 acres) (Table 2, Figure A3). Wetland natural communities were more evenly distributed. Several communities

L4 Covertype	Stands	Acres
Forested Lowland		
6110 - Cottonwood	1 0.20%	6 0.8 0.01%
6113 - Lowland Maple	5 1.00%	6 21.6 0.29%
6119 - Mixed Lowland Deciduous Forest	15 3.01%	6 115.7 1.57%
6121 - Tamarack	1 0.20%	6 1.7 0.02%
Subtotal:	22 4.42%	6 140 1.89%
Non-forested Lowland		
500 - Water	7 1.41%	6 15.9 0.22%
621 - Floating Aquatic	12 2.41%	6 99.3 1.34%
622 - Lowland Shrub	1 0.20%	6 0.8 0.01%
6220 - Alder/willow	2 0.40%	6.9 0.09%
6221 - Fen	9 1.81%	6 126.4 1.71%
6222 - Shrub-Carr	12 2.41%	6 104.7 1.42%
6223 - Inundated Shrub Swamp	9 1.81%	6 11.7 0.16%
6225 - Bog	7 1.41%	6 28.6 0.39%
6229 - Mixed lowland shrub	16 3.21%	6 56.5 0.76%
623 - Emergent Wetland	2 0.40%	6 4.7 0.06%
6230 - Cattail	4 0.80%	6 17.6 0.24%
6232 - Wet Prairie	1 0.20%	6 <u>3.8</u> 0.05%
6233 - Wet Meadow	9 1.81%	6 29.7 0.40%
6239 - Mixed Emergent Wetland	8 1.61%	6 40.3 0.55%
Subtotal:	99 19.88	% 547 7.40%
Forested Upland		
4110 - Sugar Maple Association	2 0.40%	6 14.5 0.20%
4112 - Maple, Beech, Cherry Association	1 0.20%	6 81 1.10%
4119 - Mixed Northern Hardwoods	23 4.62%	6 408.4 5.53%
4120 - Oak, Hickory	36 7.23%	6 472.1 6.39%
4123 - Red Oak	7 1.41%	59.5 0.81%
4124 - Red with White Oak	1 0.20%	ó 5.7 0.08%
4125 - Black, N. Pin Oak	45 9.04%	6 882.8 11.95%
4126 - White, Black, N. Pin Oak	7 1.41%	65.9 0.89%
4130 - Aspen	4 0.80%	6 24.7 0.33%
4131 - Aspen, Oak	5 1.00%	58.8 0.80%
4139 - Aspen, Mixed Deciduous	2 0.40%	6 118.2 1.60%
4199 - Other Mixed Upland Deciduous	163 32.73	% 3608 48.84%
429 - Mixed Upland Conifers	1 0.20%	6 8 0.11%
Subtotal:	297 59.64	% 5,808 78.61%
Non-forested Upland		
110 - Low Intensity Urban*	6 1.20%	6 58.4 0.79%
122 - Road/Parking Lot*	14 2.81%	6 136 1.84%
123 - Other High Intensity Urban*	5 1.00%	69.5 0.94%
310 - Herbaceous Openland	8 1.61%	6 157.3 2.13%
3101 - Poverty Grass, Cladonia	1 0.20%	6 2.4 0.03%
3102 - Grass*	6 1.20%	ó 29.6 0.40%
31022 - Warm Season Grass	6 1.20%	6 43.7 0.59%
3104 - Degraded*	3 0.60%	6 28.3 0.38%

Table 3. Distribution of L4 cover types among MiFI stands. See Table A1 forhierarchy of cover types. See Figure A4. *anthropogenic classes

L4 Covertype		Stands	Acres	
3105 - Mixed Upland Herbaceous	9	1.81%	63	0.85%
320 - Upland Shrub	3	0.60%	6.9	0.09%
3205 - Mixed Upland Shrub	1	0.20%	0.8	0.01%
330 - Low-Density Trees	8	1.61%	87.5	1.18%
3301 - Low Density Deciduous Trees	5	1.00%	66.1	0.89%
3303 - Mixed Low Density Trees	2	0.40%	12.5	0.17%
350 - Parks and Golf Courses*	2	0.40%	128.3	1.74%
710 - Sand, Soil	1	0.20%	2.8	0.04%
Subtotal:	80	16.06%	893	12.09%
Total:	498		7,387	

were similarly common, including prairie fen (10 stands; 129 acres), southern hardwood swamp (23 stands; 147 acres), southern shrub-carr (26 stands; 154 acres), and submergent marsh (16 stands; 121 acres). A total of 61 stands (730 acres) were too developed or degraded to be accommodated by the MNFI classification. The MiFI classification is intended to guide the management of state land for multiple uses, including game species, forestry, and biodiversity. Surveys resulted in a total of 17 forested L4 cover types (13 upland, 4 lowland) and 30 non-forested cover types (16 upland – including 6 developed types, 14 lowland) (Table 3, Figure A4). The most common upland forested cover type was 'Other Mixed Upland Deciduous' (L4199, 163 stands, 3,608 acres). These stands generally contain black oak (Quercus velutina) at below 40% in the canopy, have a significant component of red maple (Acer rubrum), wild black cherry (Prunus serotina), and sassafras (Sassafras albidum), and may include or be dominated by black walnut (Juglans nigra), or black locust (Robinia pseudoacacia). The two most common upland oak forested types, 'Black, Northern Pin Oak' (L4125) and 'Oak, Hickory' (L4120) also contributed significantly to the total (a combined 81 stands, 1,355 acres). The most common lowland forested cover type was 'Mixed Lowland Deciduous Forest' (L6199, 15 stands, 116 acres). The most common upland non-forested cover type was 'Herbaceous Openland' (L310, 8 stands, 157 acres), which includes several old fields and areas at least partially sown with native prairie plants, such as the "tank range" in TA6. The most common lowland non-forested cover types were 'Fen' (L6221, 9 stand, 126 acres) and 'Shrub-Carr' (L6222, 12 stands, 105 acres), representing wetland stands or complexes supporting a combination of prairie fen, southern shrub-carr, and southern wet

meadow communities.

The NVC Classification is intended to provide a common framework for the classification of vegetation at the national scale. The crosswalk from MiFI to NVC land cover reclassifications generated 24 Plant Alliances (12 upland, 12 wetland), including the Anthropogenic Landscape Alliance for roads, parking lots, and mown grass (Table 4, Figure A5). The most common Alliance at FCTC was the Black Oak -White Oak North-Central Forest Alliance (A3226; 115 stands and 2,314 acres), which corresponds to dry-mesic southern forest and dry southern forest in the MNFI Natural Community Classification (Kost et al. 2007). The Red Maple – Black Cherry – Eastern White Pine Ruderal Forest Alliance (A3229; 70 stands, 1,924 acres) was nearly as common, and represents degraded dry and dry-mesic southern forest and a few occurrences of degraded mesic southern forest. Together, these two upland Alliances represent greater than 57% of the land cover at FCTC. Common wetland Alliances include Red-osier Dogwood -Gray Alder - Common Buttonbush Midwest Shrub Swamp Alliance (A4378; 40 stands, 175 acres), Red Maple – Ash species – Swamp White Oak Swamp Forest Alliance (A3881; 22 stands, 139 acres), and the Shrubby cinquefoil/Riddell's Goldenrod - Big Bluestem Graminoid Fen Alliance (A3704; 10 stands, 129 acres), collectively representing 6% of the land cover at FCTC. These Alliances correspond to southern shrub-carr or inundated shrub swamp, southern hardwood swamp, and prairie fen, respectively. A total of 413 acres over 29 stands were classified as 'Anthropogenic Landscape Alliance', representing developed lands not assignable to any NVC Alliance.

Table 4. Distribution of NVC Alliances across MiFI stands. Alliance hierarchy and descriptions in Tables A1-2. See Figure A5.

Alliance Common Name	me	Acode	Stands	A	Acres
Forested Upland					
Sugar Maple - American Basswood - Northern Red Oak Forest Alliance	lliance	A0220	13 2.61%	107	1.45%
Black Oak - Northern Pin Oak Wooded Grassland Alliance		A1492	29 5.82%	329	4.45%
Tuliptree - Black Walnut - Black Locust Ruderal Forest Alliance		A3228	42 8.43%	660	8.93%
Red Maple - Black Cherry - Eastern White Pine Ruderal Forest Alliance	Alliance	A3229	70 14.06%	1,924	26.04%
White Oak - Northern Red Oak - Hickory species North-Central Forest Alliance	Forest Alliance	A3323	37 7.43%	441	5.97%
Black Oak - White Oak North-Central Forest Alliance		A3326	115 23.09%	2,314	31.33%
Box-elder - Green Ash - Quaking Aspen Ruderal Forest Alliance		A4183	9 1.81%	185	2.50%
		Subtotal:	315 63.25%	5,959	5,959 80.67%
Non-Forested Upland	pd				
Orchardgrass - Fescue species - Canada Goldenrod Ruderal Mesic Meadow Alliance	c Meadow Alliance	A1190	23 4.62%	254	3.44%
Canada Bluegrass - Gray Goldenrod - Spotted Knapweed Ruderal Dry Meadow & Shrubland Alliance	l Dry Meadow & Shrubland Alliar	ace A3934	1 0.20%	8	0.10%
Common Buckthorn - Multiflora Rose - Autumn-olive Ruderal Mesic Shrubland Alliance	fesic Shrubland Alliance	A3935	9 1.81%	67	0.91%
Big Bluestem - Indiangrass - Stiff Tickseed Central Grassland Alliance	liance	A4057	1 0.20%	4	0.05%
Anthropogenic Landscape Alliance		ADEG	29 5.82%	413	5.59%
		Subtotal:	63 12.65%	745	10.09%
Forested Lowland					
Red Maple - Ash species - Swamp White Oak Swamp Forest Alliance	ance	A3881	22 4.42%	139	1.89%
Tamarack - White Pine - Red Maple Midwest Swamp Alliance		A4397	1 0.20%	2	0.02%
		Subtotal:	23 4.62%	141	1.91%
Non-Forested Lowland	pu				
Reed Canarygrass Ruderal Marsh Alliance		A1381	1 0.20%	1	0.01%
Narrowleaf Cattail - Broadleaf Cattail - Bulrush species Deep Marsh Alliance	rrsh Alliance	A1436	5 1.00%	23	0.32%
Hardstem Bulrush - River Bulrush - Softstem Bulrush Marsh Alliance	iance	A3664	7 1.41%	28	0.38%
Shrubby-cinquefoil / Riddell's Goldenrod - Big Bluestem Graminoid Fen Alliance	oid Fen Alliance	A3704	$10 \ 2.01\%$	129	1.75%
American White Water-lily - Pond-lily species - Watershield Aquatic Vegetation Alliance	latic Vegetation Alliance	A4064	8 1.61%	94	1.27%
Pondweed species - Hornwort species - Waterweed species Aquatic Vegetation Alliance	ic Vegetation Alliance	A4066	4 0.80%	24	0.33%
Sedge species - Canada Bluejoint Midwest Wet Meadow Alliance		A4105	11 2.21%	36	0.49%
Duckweed species - Watermeal species - Common Duckmeat Aquatic Vegetation Alliance	uatic Vegetation Alliance	A4147	5 1.00%	б	0.05%
Red-osier Dogwood - Gray Alder - Common Buttonbush Midwest Shrub Swamp Alliance	t Shrub Swamp Alliance	A4378	40 8.03%	175	2.37%
Leatherleaf / Few-seed Sedge Bog Alliance		A4399	6 1.20%	28	0.37%
		Subtotal:	97 19.48%	542	7.33%
		Total:	498	7,387	
		Subtotal: Total:		9%9	

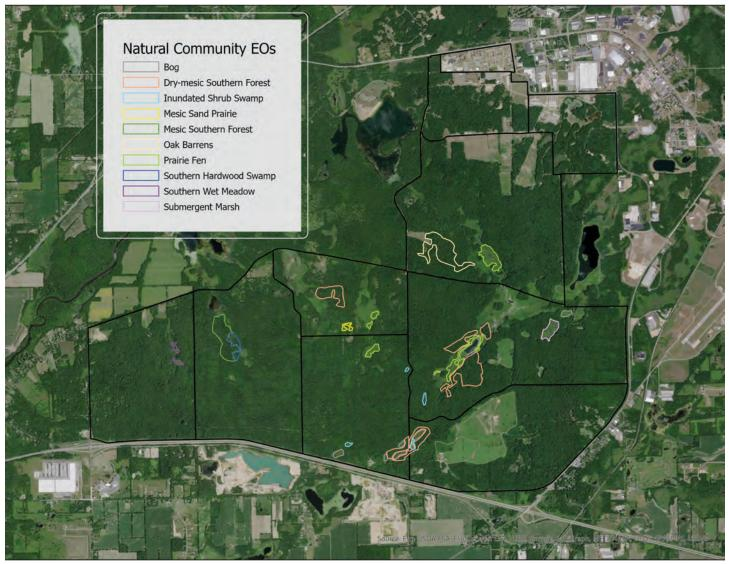


Figure 3. Natural community element occurrences (EOs) at Fort Custer Training Center.

			EO				Species richness
Name	EOID Natural Community	ТА	Rank	Hectares (Acres)	FQI	Mean C	(% native)
Mott Road Prairie	10017 Mesic Sand Prairie	7	С	1.0 (2.5)	38.1	3.3	133 (86%)
Longman Road Bogs*~	17650 Bog	5,6	BC	4.7 (11.6)	32.8	5	43 (93%)
Perimeter Road Bog*	23896 Bog	8	С	1.1 (2.8)	26.9	5.6	23 (100%)
Mott Road Fen	5258 Prairie Fen	5,7	BC	3.1 (7.8)	45.6	5	83 (96%)
Territorial Road Fen	16989 Prairie Fen	9	В	7.0 (17.4)	57.8	4.7	151 (93%)
Whitman Lake Fen	7503 Prairie Fen	8	BC	6.9 (17.1)	50.6	4.4	132 (92%)
42nd Road Seeps	9307 Southern Wet Meadow	3	С	1.7 (4.2)	37.8	3.6	110 (91%)
Bullfrog Marsh*	23900 Submergent Marsh	8	BC	4.5 (11.2)	37.9	5.6	53 (92%)
Longman Road Swamps*	23901 Inundated Shrub Swamp	5,8	BC	2.1 (5.3)	28.6	4.7	37 (95%)
Cemetery Complex Seeps	3093 Southern Hardwood Swamp	4	В	3.7 (9.2)	55.9	4.3	169 (92%)
Cemetery Complex Ridge	8692 Mesic Southern Forest	4	BC	13.4 (33.2)	43.4	4.6	89 (93%)
Whitman Lake Woods	3628 Dry-mesic Southern Forest	4, 6, 8	В	30.4 (75.1)	57.7	4	208 (87%)
Saddleback Woodlands*	23953 Dry-mesic Southern Forest	7	BC	8.1 (20.1)	44.8	4.8	87 (94%)
Range 13 Barrens*	23951 Oak Barrens	9	CD	17.4 (43.1)	36.1	4.2	74 (91%)

 Table 5. Summary of natural community element occurrences at Fort Custer Training Center. See Figures 3-8.

*newly described since Cohen et al. 2009

~previously described in Thomas et al. 2009

See Appendix B for EO Rank descriptions

Natural community surveys

A summary of natural community EOs at FCTC is found in Table 5. FQA summaries for each natural community EO are in Appendix E. See Figures 3-8 for locations of natural communities within FCTC boundaries.

Mesic Sand Prairie

Globally Imperiled (G1), Critically Imperiled (S1) in Michigan



Photo 2. Showy tick-trefoil (*Desmodium canadense*) in foreground of Mott Road Prairie.

1. Mott Road Prairie (EOID 10017) Size: 1.0 ha (2.5 A) EO Rank: C FQI: 38.1 (mean C: 3.3) Species Richness: 133 (85.7% native)

Site Description: Mott Road Prairie is a small patch of mesic sand prairie in southern TA7, in a swale transitioning between prairie fen and shrubcarr lowlands to the west and the surrounding sandy upland oak ecosystems in the surrounding landscape (Figure 4). As one of only nine documented mesic sand prairies in Michigan, which range in size from 0.2 to 31 hectares, conservation of this unique community is of paramount importance (MNFI 2021). Plant species richness is very high in Mott Road Prairie, with 133 species documented over its 2.5 acres. The ecotonal nature of Mott Road Prairie, as it transitions quickly between xeric uplands and saturated lowlands likely contributes to this high richness by supporting both spatial heterogeneity of soil texture and moisture (Cohen et al. 2009, Costanza et al. 2011). A fluctuating water table adds additional

heterogeneity. Mott Road Prairie supports an unique assemblage of species, including those typically found in prairie fen, such as shrubby cinquefoil (Dasiphora *fruticosa*) and Riddell's goldenrod (*Solidago riddellii*); wetland generalists, such as great blue lobelia (Lobelia siphilitica) and blue vervain (Verbena hastata); as well as prairie and savanna generalists, such as showy tick-trefoil (Desmodium canadense) (Photo 2), little bluestem (Schizachyrium scoparium), and Culver's root (Veronicastrum virginicum); and several native and non-native weedy species like tall goldenrod (Solidago altissima) and redtop (Agrostis gigantea), respectively. Mott Road Prairie was likely plowed for agriculture or heavily grazed historically, based on analysis of 1938 imagery (Figure 2). As a result, the species composition is derived at least in part from subsequent recolonization from the surrounding landscape after the cessation of agriculture after World War II.

Rare species documented in Mott Road Prairie include state-threatened vascular plant stiff gentian (*Gentianella quinquefolia*) and state special concern vertebrate animal, eastern box turtle (Terrapene carolina carolina).

Management Recommendations: Invasive species and woody encroachment are the primary threats to the ecological integrity of Mott Road Prairie. High densities of woody species threaten plant diversity through competition for light and soil resources, especially of low-statured herbaceous species. The invasive shrubs autumn olive (*Elaeagnus umbellata*) and glossy buckthorn (Frangula alnus) are both dense in patches throughout, and the clonal opportunistic native species gray dogwood (Cornus foemina) and sassafras are encroaching from the sandy uplands along the margin. Additionally, the invasive herb purple loosestrife (Lythrum salicaria) is abundant, and the opportunistic clonal native herb tall goldenrod is also abundant in portions of the prairie. Ongoing efforts to reduce the abundance of woody and invasive species should continue. While frequent (at least every 3 years) prescribed fire is an indispensable tool for reducing the density of woody stems and stimulating the growth of native prairie species, continued manual control of invasive and opportunistic natives is also essential (Briggs et al. 2005, Wedel et al. 2021). The growth of species like tall goldenrod suggests excess fertility (i.e., high available nitrogen), possibly driven



Figure 4. Mott Road Prairie (EOID 10017), Mott Road Fen (EOID 5258), and Saddleback Woodland (EOID 23953).

by the naturally high organic matter content of the prairie or due to the seasonality of prescribed fire (Howe 1995, Huberty et al. 1998). Growing season burns (e.g., in May or later) may be more effective in reducing the density of some clonal species such as sassafras or sumac, although effectiveness likely varies across edaphic or geographic gradients (Wedel et al. 2021). Box turtles used this area for nesting historically, and may do so in the future when open, sandy areas become available. It is important to consider box turtle use of this area when considering prescribing management treatments, especially fire. Herbicides should be applied with extra caution to not harm the state special concern black-and-gold bumble bee (Bombus auricomus), documented in the nearby Mott Road Fen and likely forages in Mott Road Prairie, either through direct impacts or by reducing floral resources.

<u>Bog</u>

Globally Vulnerable to Secure (G3G5), Apparently Secure (S4) in Michigan

1. Longman Road Bogs (EOID 17650) Size: 4.7 ha (11.6 A) EORank: BC FQI: 32.8 (: 5.0) Species Richness: 43 (93% native)

Site Description: Longman Road Bogs is distributed among five nearby kettlehole depressions in the southern portion of TAs 5 and 6 (Figure 5). This EO is newly documented since Cohen et al. (2009). One 1.3 ha (3.2 A) bog along southern Perimeter Road in TA5 was newly documented during this study. The other four, including 0.4, 1.1, and 0.5 ha (1.0, 2.8, and 1.3 A) bogs just west of Longman in TA5, and one 1.3 ha (3.3 A) bog in TA6 were documented

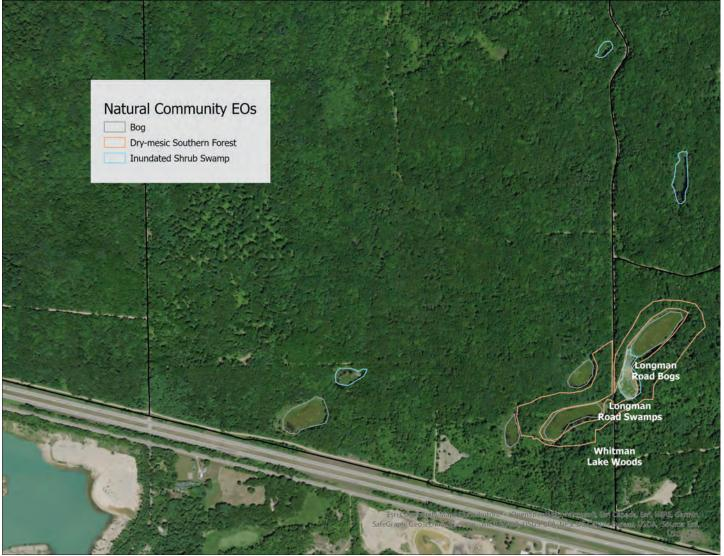


Figure 5. Longman Road Bogs (EOID 17650), Longman Road Swamps (EOID 23901), and southern portion of Whitman Lake Woods (EOID 3628). The remainder of Whitman Lake Woods can be seen in Figure 6.

in the interim during another unpublished study (MNFI 2021). There are a total of 125 documented bog EOs in Michigan, although Longman Road Bogs is only one of four documented in Kalamazoo County (MNFI 2021). Bogs are common in northern Michigan, where they occupy large expanses of glacial lakeplain and large kettleholes. In southern Michigan, bogs are generally smaller, relatively uncommon, and near the southern end of their distribution in the Great Lakes region, extending only into very northern Indiana and Ohio (NatureServe 2021). This series of small bogs varies structurally from a leatherleaf- (*Chamaedaphne calyculata*) (Photo 3) dominated community with a stable Sphagnum mat over poorly decomposed, saturated fibric peat; to very loose floating Sphagnum mat over a thin layer of more finely decomposed hemic peat with scattered patches of lake sedge (*Carex lacustris*), woolgrass (Scirpus cyperinus), three-way sedge (Dulichium

arundinaceum), and swamp loosestrife (Decodon verticillatus). Well-developed bogs within this EO have a moat supporting elements of inundated shrub swamp – buttonbush (Cephalanthus occidentalis) and winterberry (Ilex verticillata) – and a community of aquatic plants including bladderworts (Utricularia geminiscapa, U. minor, U. vulgaris), duckweeds (Lemna minor, L. turionifera), watermeals (Wolffia borealis, W. brasiliensis, W. columbiana), and coontial and spiny hornwort (Ceratophyllum demersum and C. echinatum), among others. Bogs on the other extreme have more shallow moats with many of the same aquatic species mentioned above. The pH in these bogs is consistently very acidic, ranging from 4.5-5.0.

Rare species documented in Longman Road Bogs include state-threatened vascular plant, pointed watermeal (*Wolffia brasiliensis*); and state special concern vertebrate animal, eastern box. Additionally,



Photo 3. Longman Rd Bog (west of Longman Rd), shown here dominated by leatherleaf (Chamaedaphne calyculata).

state special concern vertebrate animal, Blanding's turtle (*Emydoidea blandingii*), has been documented between two of the bogs and has potential to occur within these bogs.

Management Recommendations:

Encroachment from invasive species, especially the invasive shrub glossy buckthorn and to a lesser extent purple loosestrife, is the primary threat to structure and composition of the bogs. Both species occur at low density and their control should be a high priority. Bogs are ombrotrophic peatlands, receiving inputs of water and nutrients primarily though surface flow and precipitation, and are sensitive to shifts in water quality, including temperature and pH (Cohen and Kost 2008a). Preventing erosion and retaining excess nutrients in adjacent uplands is an important priority to protect water quality in bogs, by avoiding logging on steep slopes and managing these adjacent forests for a diverse, vegetated ground layer through the application of prescribed fire.

2. Perimeter Road Bog (EOID 23896) Size: 1.1 ha (2.8 A) EORank: C FQI: 26.9 (: 5.6) Species Richness: 23 (100% native)

Site Description: This newly documented bog EO occurs in the northwest of TA8 adjacent to Perimeter

or Hill Brady Road (Figure 6). As with Longman Road Bogs, Perimeter Road Bog is small at 2.8 acres. It is one of 3 documented bogs in Calhoun County. This small bog contains the typical zonation of this community type. A central stable peat mat occupies the majority of the area, ringed by a shrub zone that intermingles with an open water zone and shallow moat on the outer ring. The central peat mat is dominated by a chain fern (*Woodwardia virginica*) (Photo 4) over a dense bed of Sphagnum mosses, with a significant shrub component occurring in both clumps and scattered throughout. Common shrubs include poison sumac (Toxicodendron vernix), chokeberry (Aronia prunifolia), and highbush blueberry (Vaccinium corymbosum), as well as occasional red maple saplings. The Sphagnum is 10-20 cm thick, underlain by fibric peat (pH 4.5) to 10 cm, hemic peat to 20 cm (pH 5.0), below which is finely decomposed sapric peat (pH 5.0). The finely decomposed peat suggests recent dominance by sedges, an early stage of bog development (Cohen and Kost 2008a). The peat mat is surrounded by a relatively shallow moat and a ring of buttonbush, winterberry, and whorled loosestrife. There is a well-developed aquatic plant community in this shallow moat, including several bladderwort species (Utricularia geminiscapa, U. minor, U. vulgaris), as well as pondweed (Stuckenia pectinata) and duckweeds (Lemna turionifera, Spirodela polyrhiza). The construction and maintenance of Perimeter



Photo 4. Perimeter Road Bog, shown here dominated by chain fern (Woodwardia virginica).

Road, which flanks the eastern edge of this EO, may have historical or current hydrological impacts. The road separates this bog from an emergent and submergent marsh complex to the east. The bog may have historically extended further to the east into this complex, potentially grading into an emergent or submergent marsh complex. It is unclear whether the road is diverting surface water toward the marsh complex to the east, although that is certainly a possibility.

No rare species have been documented in Perimeter Road Bog, however, the state threatened Blanchard's cricket frog (*Acris blanchardii*) has been documented (EOID 11297) in the emergent marsh directly to the east across Perimeter Road. The presence of this



Photo 5. North patch of Mott Road Fen, with marsh valerian (*Valeriana uliginosa*) in foreground.

species, which is very sensitive to changes to water quality, suggests that impacts to water quality in both this emergent marsh and in Perimeter Road Bog from Perimeter Road are minimal (Lee et al. 2000).

Management Recommendations: The primary management recommendation is annual monitoring for invasive species as no invasive species were observed in or adjacent to this bog. Glossy buckthorn, narrow-leaved or hybrid cattails (*Typha angustifolia* or *T. X glauca*), and non-native phragmites (*Phragmites australis var. australis*) are the invasive species that most often threaten bogs in southern Michigan and they are found in other areas at FCTC. Monitoring for these species could be adequately accomplished by scanning this bog from the upland margins with binoculars.

<u>Prairie Fen</u>

Globally Vulnerable (G3), Vulnerable (S3) in Michigan

1. Mott Road Prairie Fen (EOID 5258) Size: 3.1 ha (7.8 A) EO Rank: B FQI: 45.6 (: 5.0) Species Richness: 83 (96.4% native)

Site Description: Mott Road Fen consists of three patches of prairie fen in TAs 5 and 7 which occur

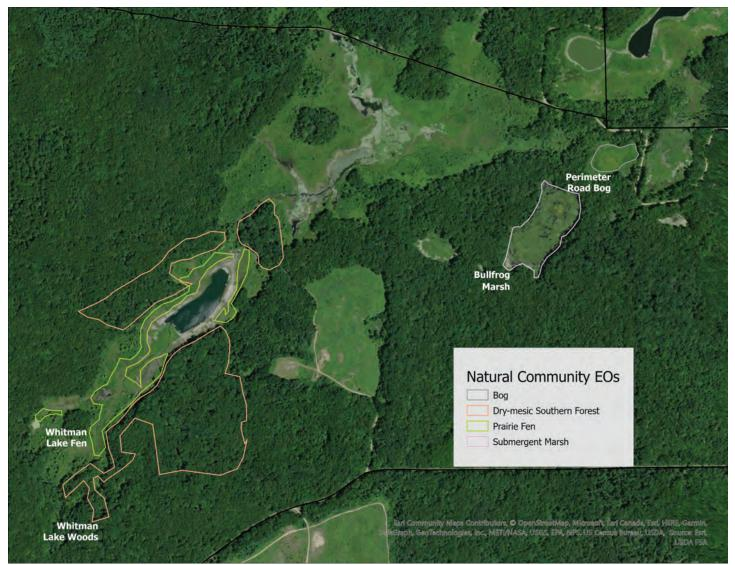


Figure 6. Perimeter Road Bog (EOID 23896), Bullfrog Marsh (EOID 23900), Whitman Lake Fen (EOID 7503), and northern portion of Whitman Lake Woods (EOID 3628). The remainder of Whitman Lake Woods can be seen in Figure 5.

on sloping peat or peat mounds within a matrix of a southern wet meadow complex including patches of southern shrub-carr and emergent marsh bisected by a narrow stream (Figure 4). One 1.8 ha (4.5 A) patch occurs south of Mott Road in TA5, and additional 0.5 and 0.9 ha (1.1 and 2.1 A) patches occur to the north of Mott Road in TA7. The northern most peat mound is higher than the surrounding wetland complex and is characterized by overwhelming dominance by tussock sedge (Carex stricta), a significant component of short-statured gray dogwood and marsh fern (Thelypteris palustris), and notable prairie fen indicator species such as shrubby cinquefoil and swamp valerian (Valeriana uliginosa) (Spieles et al. 1999; Photo 5). The patch of fen south of Mott Road is positioned on a sloping bed of peat and is bisected by spring runs and small sections of marl flat. Narrow-leaved sedges such as Carex sterilis and C. lasiocarpa are more common here, with a high

degree of fine-scale diversity, although a willow (*Salix* spp.) dominates the portions with dense spring runs. The central patch along the stream just north of Mott Road is a small opening in coarse shrub-carr and wet meadow vegetation dominated by tussock sedge and less diverse than the larger peat mounds to the north and south. We adjusted the boundaries of this third patch during this study, expanding it slightly to better reflect the transition between prairie fen and other portions of the wetland complex. Several invasive species are occasional to locally common in and adjacent to Mott Road Fen. These are detailed below under *General Management Recommendations*.

Rare species documented in Mott Road Fen include state-threatened vascular plant, cut-leaved water parsnip (*Berula erecta*); state special concern vertebrate animals, Blanding's turtle, eastern box turtle, and pickerel frog (*Lithobates palustris*); and



Photo 6. Southern patch of Mott Road Fen, showing extensive beaver flooding, with water smartweed (*Persicaria amphibia*) in foreground.

state special concern invertebrate animals, black and gold bumble bee and golden borer (*Papaipema cerina*).

Management Recommendations: There are 161 prairie fen EOs documented in Michigan, including three at FCTC, and are well-documented in part because they have been a focus of conservation efforts. Prairie fens provide habitat for a disproportionately high number of rare species in Michigan, relative to most other natural communities, and are very sensitive to hydrological disruptions because they are strongly structured by groundwater seepage (Spieles et al. 1999). Therefore, high-quality prairie fens are an innately high priority for management and conservation. Invasive species are the primary threat to plant species diversity in Mott Road Fen. Purple loosestrife is sparse within the fen but common in the wet meadow matrix. The biocontrol beetle Galerucella calmriensis was released and monitored in the early 2000s to control purple loosestrife (INRMP 2020). Given the current abundance of purple loosestrife, additional releases are warranted to limit invasion into the fen. Glossy buckthorn and cattails (primarily the native Typha latifolia, but possibly the invasive T. angustifolia and T. X glauca) are both sparse in Mott Road Fen, in part due to historical control efforts. Glossy buckthorn occurs at generally low density in adjacent degraded wetlands whereas cattails are

locally abundant in adjacent wetlands. Invasive common reed and reed canary grass (Phalaris arundinacea) were not observed in Mott Road Fen but occur in the wetland complex north of Mott Road, the latter at locally high abundance. Annual monitoring should occur for all invasive species within Mott Road Fen, as well as targeted efforts to control invasive species in the surrounding matrix, particularly glossy buckthorn and common reed. Beaver flooding is another potential threat to this fen, particularly to the south of Mott Road (Photo 6). Current flooding reaches the margins of this patch of fen, however, the broad seepage area to the south and the peat dome to the east appear unaffected. Annual monitoring of this fen should include assessing water levels associated with beaver flooding. If areas mapped within this EO become submerged, it may be necessary to remove dams or install a flow-through device. Herbicides should be applied with extra caution to not harm the state special concern black-and-gold bumble bee, documented in Mott Road Fen, either through direct impacts or by reducing floral resources.

2. Territorial Road Fen (EOID 16989) Size: 7.0 ha (17.4 A) EORank: B FQI: 57.8 (: 4.7) Species Richness: 151 (93.4% native) Site Description: Territorial Road Fen is a diverse fen centered on a well-defined peat mound in a large wetland complex in southern TA9 bisected by the north-northwest-flowing Eagle Creek (Figure 1), hemmed-in by a narrow band of marl flats and broad areas of groundwater seepage (Figure 7). Narrowleaved sedges Carex lasiocarpa and C. sterilis are codominant in this fen, along with twig-rush (Cladium mariscoides). Shrubby cinquefoil and swamp valerian are also common in the center of the peat mound, while a diversity of shrubs, including poison sumac and bog birch (Betula pumila), are abundant along the margins. Beaked spikerush (*Eleocharis rostellata*) forms a dense carpet in the extensive marl flats. Territorial Road Fen is structurally heterogenous, containing peat domes, streamside sedge meadow, southern shrub-carr, and marl flats in a large wetland complex in a broad stream basin associated with the north-northwest-flowing Eagle Creek.

The remainder of the complex is primarily degraded southern wet meadow, but includes southern shrubcarr, emergent marsh, and southern hardwood swamp. A large peat mound in the east-central of Territorial Road Fen harbors much of the vascular plant species richness, due in part to microheterogeneity associated with patches of Sphagnum moss. This peat mound is dominated by sedges (primarily Carex sterilis and *Cladium mariscoides*), while swamp valerian, goldenrods (primarily Solidago uliginosa, S. ohiensis), big bluestem (Andropogon gerardii), Indian grass (Sorghastrum nutans), shrubby cinquefoil, poison sumac, bog birch are common associates. A lessdeveloped peat mound with minimal Sphagnum development, located across the stream in the southwest portion of the polygon, is less heterogenous yet also very diverse, dominated by Ohio goldenrod, tussock sedge. Marl flats are dominated by beaked spikerush. Streamside sedge meadow (Photo 6) is



Figure 7. Territorial Road Fen (EOID 16989) and Range 13 Barrens (EOID23951).

Page-19 - Natural Features Inventory of Fort Custer Training Center 2018-2021



Photo 6. Sedge-dominated portion of Territorial Road Fen.

dominated by tussock sedge, with rice cut-grass (Leersia oryzoides) and bur-reed (Sparganium sp.) common in standing water. Associated shrub-carr is dominated by dogwoods (Cornus amomum, C. foemina, C. sericea), and Bebb's willow (Salix bebbiana), poison sumac, and bog birch are common associates. The uncommon hybrid birch, Betula X purpusii, was also observed here (Photo 7). It is a hybrid between bog birch, which is common in the fen, and yellow birch (Betula allegheniensis) which is known from swamp forest to the north and west in the same drainage basin. Beavers are active in this wetland complex, although almost entirely within the Eagle Creek. Because of the breadth of this wetland basin, occasional ponding associated with beaver dams generally does not extend to the raised sections of peat mound supporting the majority of the plant diversity in Territorial Road Fen, or the marl flats associated with broad seepage areas along the margins of the mound.

Rare species documented in Territorial Road Fen include the vascular plants, state-threatened cutleaved water parsnip and state special concern prairie dropseed (*Sporobolus heterolepis*); and state special concern vertebrate animals, Blanding's turtle and eastern box turtle.

Management Recommendations: Narrow-leaved cattail is well-established in patches throughout, include the diverse peat mound in the east of the fen. While regular prescribed fire is recommended for managing woody encroachment in this and other fens, narrow-leaved cattail often spreads more aggressively after fire. Therefore, it is recommended that narrow-leaved cattail be treated through direct

application with herbicides (taking care to limit collateral damage to native species) prior to using prescribed fire in fens threatened by this invasive species. Other invasives include locally established reed canary grass, particularly in inundated margins of the stream, including portions affected by water level fluctuations associated with beaver damming. Waterlevel fluctuations associated with beaver activity have facilitated the establishment of invasive species in streamside sedge meadow, however, the peat mounds and adjacent marl flats that harbor the majority of the diversity are positioned above the typical high-water level and are not directly impacted. Reed canary grass should be controlled where observed to limit its spread into high quality areas.



Photo 7. Betula X purpusii, a hybrid of yellow (*B. allegheniensis*) and bog (*B. pumila*) birch, in Territorial Road Fen.



Photo 8. Tamarack-dominated portion of Whitman Lake Fen.

3. Whitman Lake Fen (EOID 7503) **Size:** 6.9 ha (17.1 A) **EO Rank:** BC **FQI:** 50.6 (: 4.4) **Species Richness:** 132 (91.7% native)

Site Description: Whitman Lake Fen occurs on sloping peat and marl flats adjacent to Whitman Lake in TA8 and a small feeder stream from the southwest and is punctuated by multiple seeps and spring runs (Figure 6). Whitman Lake Fen is comprised of multiple non-contiguous habitat patches within a structurally heterogenous wetland basin containing generally degraded submergent and emergent marsh, southern shrub-carr, and wet meadow. The boundaries of each patch, as described below, were adjusted during this study to include all areas of prairie fen more accurately and to distinguish between prairie fen and adjacent degraded communities. The majority of Whitman Lake Fen occurs on sloping peat and peat mounds. Portions of the fen with deeper peat are the most variable in structure in composition, although invasion by glossy buckthorn has homogenized large portions. These areas are dominated by tussock sedge, shrubby cinquefoil, and marsh fern, with frequent clumps of Sphagnum moss and scattered shrubs, such as willows (Salix spp.), poison sumac, and the non-native invasive glossy buckthorn. Other areas of sloping peat are bisected by spring runs and

characterized by unstable substrates and are dominated by tussock sedge with frequent clumps of tufted hairgrass (Deschampsia cespitosa), forbs such as Ohio goldenrod (Solidago ohiensis), and expanding fronts of non-native invasive narrow-leaved cattail and native opportunist tall goldenrod. Areas of marl flat closer to Whitman Lake are dominated by beaked spikerush and threesquare (*Schoenoplectus pungens*) (PHOTO). We mapped a sparsely canopied patch of tamarack (Larix laricina) in the southwest of the fen that was previously not included in the EO. This understory of this tamarack swamp inclusion is dominated by tussock sedge and several shrub species (Photo 8). In the tamarack swamp inclusion, the tree canopy ranges from 0-40% cover (about 10% overall) and is composed entirely of tamarack ranging in size from 12 to 45 cm DBH, and in age from 25 to 64 years. Some standing dead trees are also present. Shrub cover is generally sparse, averaging about 30% cover. Poison sumac is the dominant shrub, although dogwood (Cornus amomum, C. foemina), willow (Salix bebbiana, S. discolor, S. lucida), and other species are present. The ground layer ranges from 60-100% cover, averaging about 90%, and is alternately thatchy, moist with seepage and mosses, and dense with sedges (mostly Carex stricta, C. lasiocarpa, and C. sterilis). There is patchy seepage, especially within the tamarack zone, alternating with dense sedge cover over solid peat. Several large Sphagnum mounds are present. The boundaries of the fen were adjusted to

more accurately to reflect this inclusion and some adjacent marl flat and seep. Beaver activity is apparent throughout the basin containing Whitman Lake Fen, with periodic inundation mostly of lower-lying portions of the wetland basin that are not mapped as part of Whitman Lake Fen. These lower areas may have historically supported a stable fen community, likely a diverse sedge meadow, but at the time of surveys support fast-growing opportunistic species that have recently established after the breaking of several dams, such as Joe-Pye weed (*Eutrochium maculatum*), boneset (*Eupatorium perfoliatum*), rice cut-grass, and nodding beggar-ticks (*Biden cernua*).

Rare species documented in Whitman Lake Fen include the vascular plants, state-threatened cut-leaved water parsnip and queen-of-the-prairie (*Filipendula rubra*), and state special concern prairie dropseed; state special concern vertebrate animals, eastern box turtle and pickerel frog; and state special concern invertebrate animal, watercress snail (*Fontigens nickliniana*).

Management Recommendations: Invasive species are the primary threat to biodiversity in many areas of this fen. These areas should be monitored annually for outbreaks of invasive species that may establish readily with the flush of available resources. Narrowleaved cattails and hybrid are well-established, often

in large patches throughout the fen. Control efforts should focus on small patches within high-quality fen, subsequently moving outward toward dense cattails on the margins of high-quality fen. A patch of invasive common reed is also well-established in the central northern portion of the fen. Recent efforts to control this species have been partially effective but will require annual treatments and monitoring. There are also patches of native common reed (*P*. australis var. americanus), so managers should take care to treat only the invasive species. Glossy buckthorn is well-established in dense monocultures within the fen and in adjacent degraded shrub-carr or wet meadow, particularly on peat mounds along the northern edge of the fen. Despite significant control efforts, the abundance of glossy buckthorn continues to degrade this fen and should remain a primary focus of control efforts, starting from highquality fen closer to Whitman Lake and moving outward toward the adjacent upland slopes. Notably, a previously thriving population of state special concern prairie dropseed has been reduced by aggressive encroachment of glossy buckthorn over a very short period of time. Thorough control of glossy buckthorn in this fen should be a high priority, and this EO could be upranked if significant progress was made. As Whitman Lake Fen occurs largely on raised peat that remains above flood level, beaver activity is not a major threat to existing fen as currently mapped.



Photo 9. Mucky streambank with spicebush (*Lindera benzoin*), grasses and sedges along stream connecting two patches of 42nd Street Seeps.

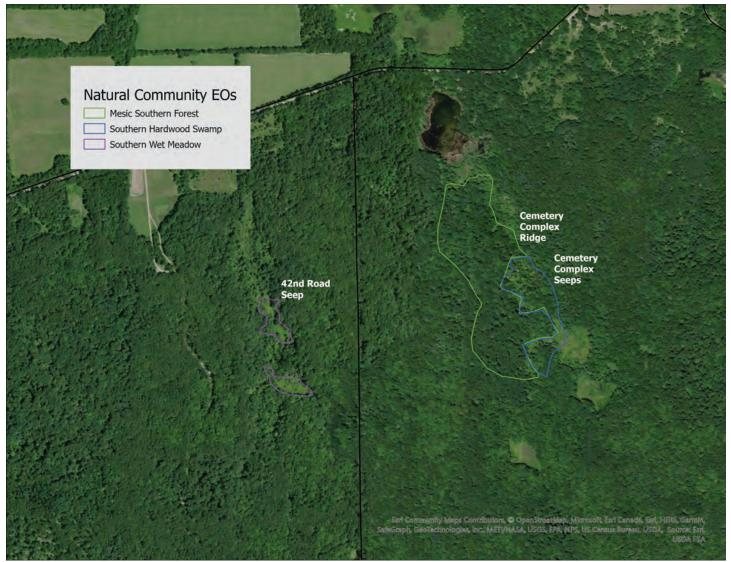


Figure 8. 42nd Road Seeps (EOID 9307), Cemetery Complex Seeps (EOID 3092), and Cemetery Complex Ridge (EOID 8692).

Southern Wet Meadow

Apparently Secure Globally (G4?) and Vulnerable (S3) in Michigan

1. 42nd Road Seep (EOID 9307) Size: 1.7 ha (4.2 A) EO Rank: C FQI: 37.8 (: 3.6) Species Richness: 110 (90.9% native)

Site Description: 42nd Road Seep occurs in a narrow drainage channel originating from a series of uphill groundwater seeps in eastern TA3 (Figure 8). It is composed of two patches, separated by a band of disturbed soil, possibly an anthropogenic berm, dominated by invasive honeysuckle (*Lonicera morrowii, L. tatarica*) and other shrubs. Southern wet meadow is a relatively common natural community

in Michigan, although high-quality occurrences are few, with only 30 documented EOs in Michigan. This EO is transitional between southern wet meadow and southern shrub-carr. Structure is heterogenous throughout, with several large patches of native shrubs, especially spicebush (Lindera benzoin) and hazelnut (Corylus americana) (Photo 9), alternating with open sedge- and forb-dominated patches. Tussock sedge and lake sedge are common dominants. Common, weedy forbs such as jewelweed (Impatiens capensis), cleavers (Galium aparine), and rice cut-grass are locally dominant, while conservative species such as Riddell's goldenrod, swamp betony (Pedicularis lanceolata), and brown-eyed Susan (Rudbeckia fulgida) occur locally at low density. Several small seeps occur throughout and are likely responsible for maintaining heterogeneity by reducing shrub density locally.

Rare species documented in 42^{nd} Road Seeps include a state special concern vertebrate animal, eastern box turtle. A population of goldenseal (*Hydrastis canadensis*) occurs south of this EO on the moist slopes of the basin, and may spread to the north, where suitable habitat occurs in seepy mineral soil along the shaded margins of 42^{nd} Road Seeps.

Management Recommendations: Managing invasive species and woody encroachment overall are high priorities in the 42nd Road Seeps. The basin in which 42nd Road Seep occurs is very narrow with a high edge-to-area ratio, providing many points of entry from the adjacent forested slopes, which are degraded with a high density of invasive species such as multiflora rose (Rosa multiflora). A proliferation of invasive species from apparent soil disturbances within the wetland itself, and woody encroachment associated with the natural process of succession, are also contributing to the degradation of this southern wet meadow. Invasive bush honeysuckles (Lonicera spp.), glossy buckthorn, autumn olive, and multiflora rose occur throughout this wet meadow and are sometimes locally abundant. Invasive species should be managed mechanically and treated with herbicides. Additionally, including 42nd Road Seeps in landscapescale prescribed fires used to manage the surrounding uplands should help to reduce encroachment of both native and invasive shrubs.

Submergent Marsh

Unrankable Globally (GU) and Apparently Secure in Michigan (G4)

1. Bullfrog Marsh (EOID 23900) Size: 4.5 ha (11.2 A) EO Rank: BC FQI: 37.9 (: 5.6) Species Richness: 53 (92.5% native)

Site Description: Bullfrog Marsh was newly documented during this study. This small marsh occurs in an isolated shallow kettle-hole depression in a band of coarse-textured end moraine in the northeast of TA8 (Figure 6). Submergent marsh occurs along the margins of most lakes and streams in Michigan, and far less commonly in isolated depressions where peat accumulation generally leads to the development of emergent plant communities like fens, wet meadows, bogs, and shrub-carr. This marsh, which is therefore a unique variant of this community type, is spring fed and has no apparent outlet. Seeps occur at the south end in a meadow on sloping highly alkaline (pH 7.5) peat, dominated by tussock sedge, bluejoint grass, and other wet meadow species, and likely occur locally throughout the marsh itself. In addition to the meadow at the south end, there are three welldefined zones. A narrow band of shrubs rings much of the perimeter. This zone is dominated by buttonbush and winterberry, with rice cut-grass and smartweeds (Perscaria punctata, P. amphibium) as common associates. The submergent zone that comprises the majority of the marsh is dominated by yellow water lily (Nuphar advena) in 1 to 2 meters of water, with locally abundant patches of another floating-leaved aquatic, water-shield (Brasenia schreberi) (Photo



Photo 10. Submergent and emergent vegetation in Bullfrog Marsh, dominated by yellow water lily (Nuphar advena).

10). Deeper troughs occur throughout, some likely excavated by beaver. There is a diverse submergent macrophyte community, including three pondweed species (Potamogeton zosteriformis, P. natans, and an unidentified narrow-leaved species), coontail and spiny hornwort, two bladderwort species (Utricularia vulgaris and U. intermedia), two duckweed species (Lemna trisulca, Spirodela polyrhiza), and species of the macroalga Chara. Soils are very deep, welldecomposed, circumneutral (pH 7.0) sapric peat. A small, isolated sphagnum mat occupies less than one acre near the northeast corner (Photo 11). This somewhat acidic (pH 4.5-5.5), sedge-dominated peatland is a very small poor fen (Cohen and Kost 2008b). Wiregrass sedge (Carex lasiocarpa) and marsh fern are the dominant vascular plants, sharing dominance of this zone with Sphagnum mosses. This poor fen inclusion contributes significantly to the diversity of Bullfrog Marsh. Forbs such as purple gerardia (Agalinis purpurea) and swamp thistle (Cirsium muticum), graminoids such as fringed brome (Bromus ciliatus) and the sedge Carex atlantica, and shrubs such as poison sumac and bog willow (Salix pedicellaris) occur nowhere else in the marsh. Soils in the center of the sphagnum mat are fibric peat (pH 4.5) to 50 cm deep, over hemic peat (pH 5.5). Soils in the

shrubby border of the mat are loose hemic peat (pH 7.5). Two beaver lodges were observed on the margins of Bullfrog Marsh. Because there is no stream or other outlet from this marsh, beaver do not appear to be drastically modifying the hydrology and are instead relying on the naturally stable water levels.

Rare species documented in Bullfrog Marsh include state threatened Blanchard's cricket frog (EOID 11297). This species has not been documented calling here since 1994, however habitat still exists and future surveys should be conducted to document this species.

Management Recommendations: Invasive species were only observed on the poor fen mat. Narrowleaved cattail, purple loosestrife, and glossy buckthorn all occur at very low densities there. Control of these species is recommended in the next 2-3 years, before these populations expand. Annual or bi-annual monitoring for invasive species is recommended. In particular, hybrid and narrow-leaved cattails can form monocultures in submergent and emergent marsh communities and exclude other species, especially in marshes exposed to excess nutrients. Avoid clearcutting the surrounding uplands, particular steep slopes, to reduce the input of excess nutrients into this



Photo 11. Peat island in northern portion of Bullfrog Marsh.



Photo 12. Large patch of Longman Road Swamps east of Longman Road, with buttonbush (Cephalanthus occidentalis).

marsh.

Inundated Shrub Swamp

Apparently Secure Globally (G4) and Vulnerable (S3) in Michigan

1. Longman Road Swamps (EOID 23901) Size: 2.1 ha (5.3 A) EO Rank: BC FQI: 28.6 (: 4.7) Species Richness: 37 (94.6% native)

Site Description: Longman Road Swamps were first documented during this study. This inundated shrub swamp EO is distributed among four isolated kettle-hole depressions and totals 5.3 acres (individual patches of 0.5, 1.1, 1.7, and 1.9 A) across TA 5, 6, and 8 (Figure 5). Inundated shrub swamps occur frequently in large and small kettlehole depressions in end moraines and glacial outwash in southern Michigan. The smallest patch (0.5 A) is directly west of Longman Road in TA5, north of the intersection with Sand Trail. It occupies a round depression surrounded by steep slopes. Zonation is well-defined,

with a dense center of buttonbush in 0.5-1 meter of water densely covered in pointed watermeal and duckweeds (Lemna trisulca, L. turionifera, and *Spirodela polyrhiza*). The center zone is ringed with an emergent community dominated by smartweed (Persicaria punctata) and tickseed (Bidens connata and *B. frondosa*). Soils in this patch are mildly acidic (pH 6.0) deep clay with a thin layer of peat and leaf litter on top. The next largest patch (1.1 A) occurs between Engineer and Perimeter Roads in TA5 in a shallow depression. There are several dense patches of buttonbush and scattered winterberry in 1-2 meters of water, and several areas of open water. The open water supports a sparse aquatic macrophyte community of common duckweed (Lemna minor), coontail, and the aquatic liverwort, Riccia fluitans. Soils were not sampled in this swamp. The next largest swamp (1.7 A) occurs east of Longman in TA8, just north of Sand Trail, in a long narrow depression surrounded by steep slopes dominated by large-diameter oaks. Buttonbush clearly dominates this swamp, at approximately 75% cover, growing in water at a consistent depth of about 0.5 meters (Photo 12). The remainder includes some

open water with red duckweed (Lemna turionifera), greater duckweed, and common bladderwort (Utricularia vulgaris), and dense beds of pondweeds, Potamogeton illinoensis and P natans. Soils here are deep, circumneutral (pH 7.0) clay in the middle, with sandy-gravelly, slightly acidic (pH 6.5-7.0) clay along the margins. The largest swamp (1.9 A) occurs east of Longman Road in TA6, south of the intersection with Sand Trail, in the same depression and continuous with the moat of one of the Longman Road Bogs (EOID 17650). Buttonbush occurs in scattered, dense patches. The open water community has a dense cover of common, star, and great duckweed, dotted and common watermeal (Wolffia borealis and W. columbiana), as well as coontail, and humped and common bladderwort (Utricularia gibba and U. vulgaris). Soil here was mucky, loosely consolidated,

circumneutral (pH 7.0) clay.

Rare species documented in Longman Road Swamps include state-threatened vascular plant, pointed watermeal; and state special concern vertebrate animals, Blanding's turtle and eastern box turtle.

Management Recommendations: Invasive species occur at very low density and are limited to narrowleaved cattail on the margins of the smallest patch (directly west of Longman Road in TA5). No invasive species were observed in other swamps, however, glossy buckthorn is established in adjacent bogs. The primary recommendations are to monitor for invasive species annually or bi-annually, and to avoid logging in surrounding forests, particularly on steep slopes.



Photo 13. Patch of narrow-leaved spleenwort (Homalosorus pycnocarpos) in Cemetery Ridge Complex Seeps.

Southern Hardwood Swamp

Globally Vulnerable (G3) and Vulnerable (S3) in Michigan

1. Cemetery Complex Seeps (EOID 3093) **Size:** 3.7 ha (9.2 A) **EO Rank:** B **FQI:** 55.9 (: 4.3) **Plant Species Richness:** 169 (92.3% native)

Site Description: Cemetery Complex Seeps occurs within the floodplain of a narrow stream in central TA4 that spans over 30 meters in elevation, and in

adjacent broad areas of groundwater seepage on steep forested slopes as well as localized flat areas of shrubcarr or sparse forest over deep peat deposits (Figure 8). Soils in a large proportion of Cemetery Complex Seeps are underlain by a dense layer of tufa, porous rocks formed from oxidized carbonate minerals (e.g., calcium, magnesium) precipitated from groundwater. Multiple spring runs bisect Cemetery Complex Seeps, leading to fine-scale structural heterogeneity. The southern shrub-carr is a characterized by sparse canopy of American elm (*Ulmus americana*) over shrub-carr dominated by spicebush, poison sumac, and red-osier dogwood (*Cornus sericea*), and a rich ground layer dominated by sedges (Carex bromoides and C. stricta). The slopes below have a mixed canopy including red oak (Quercus rubra), tulip poplar (Liriodendron tulipifera), and basswood (Tilia americana), a dense shrub layer of musclewood (Carpinus caroliniana), spicebush, prickly gooseberry (Ribes cynosbati), and green ash (Fraxinus pennsylvanica) saplings. These slopes also support a hyper-diverse plant community, dominated by longawned wood grass (Brachyelytrum erectum), bellwort (Uvularia grandiflora), richweed (Collinsonia canadensis), and early meadow rue (Thalictrum dioicum), with an abundance of ferns such as narrowleaved spleenwort (Homalosorus pycnocarpos) (Photo 13), Goldie's fern (Dryopteris goldiana), and silvery spleenwort (Deparia acrostichoides). The narrow lower slopes along the stream include walnut and pawpaw (Asimina triloba) in the canopy and subcanopy, prickly ash (*Zanthoxylum americanum*) in the shrub layer, and a ground layer dominated by golden ragwort (Packera aurea) and black snakeroot (Sanicula odorata), and a diversity of other species, including Michigan lily (Lilium michiganense). The boundary between the Cemetery Complex Seeps and Ridge Mesic Southern Forest EO to the west is gradual and not very well-defined.

Rare plant species documented in Cemetery Complex Seeps include state threatened vascular plants cut-leaved water parsnip, showy orchis (*Galearis spectabilis*), red mulberry (*Morus rubra*), and an expansive population of goldenseal, and state special concern wahoo (*Euonymus atropurpurea*); state special concern vertebrate species eastern box turtle; and state special concern invertebrate species watercress snail. The populations of many of these species extend into the adjacent Cemetery Ridge Mesic Southern Forest EO along the steep slopes to the west.



Photo 14. Spring ephemeral plant community in Cemetery Complex Ridge.

Management Recommendations: Maintaining hydrology, controlling invasive species, and conserving the inordinately high concentration of rare species are all important management priorities in Cemetery Complex Seeps. In the context of FCTC as a whole, Cemetery Complex Seeps is a high priority for management, in large part due to high plant species diversity, and in particular the abundance of rare species. Its uniqueness in structure and hydrology, when compared to other occurrences of Southern Hardwood Swamp in Michigan, adds emphasis to that prioritization. The groundwater discharge that underlies the uniqueness and integrity of this swamp depends upon maintaining a continuous tree canopy on slopes directly adjacent to areas of groundwater discharge. Avoid or limit canopy thinning along the steep slopes above Cemetery Complex Seeps, and in the degraded forests in the surrounding landscape. Canopy mortality of green and black ash (Fraxinus nigra) due to the invasive insect emerald ash borer (Agrilus planipennis) has already led to sudden canopy gaps and associated increases in invasive species density. While they do not generally occur at high densities, invasive species are a primary and growing threat to plant diversity here, especially multiflora rose, but including Japanese barberry (Berberis thunbergii), oriental bittersweet (Celastrus orbiculatus), invasive bush honeysuckles, autumn olive, and glossy buckthorn. Monitoring and managing this and other invasive species should be a high priority in Cemetery Complex Seeps. Due to a preponderance of fire-sensitive species, prescribed fire should be avoided and mechanical control should be utilized. The investment of resources while invasive species are at low to moderate density increases the probability of controlling these species and prevents the need for much more costly investment of labor and materials to control dense infestations in the future.

Mesic Southern Forest

Imperiled to Vulnerable Globally (G2G3) and Vulnerable (S3) in Michigan

1. Cemetery Complex Ridge (EOID 8692) Size: 13.4 ha (33.2 A) EORank: BC FQI: 43.4 (: 4.6) Species Richness: 89 (93.3% native)

Site Description: Cemetery Complex Ridge occurs

on the shaded, east-facing slopes above Cemetery Complex Seeps in TA4 (Figure 8). This former dry-mesic southern forest EO was reclassified as a mesic southern forest based on the prevalence and diversity of spring ephemeral and mesophytic ground layer forbs and other plant species that are characteristic of mesic southern forest in Michigan (Photo 14). Natural communities occur as a continuum along several environmental gradients (e.g., soils, community composition), and this forest could arguably be considered on the "mesic extreme" of dry-mesic southern forest, or the "dry-mesic extreme" of mesic southern forest. It was initially classified as a dry-mesic southern forest (Legge et al. 1995) due to the dominance of red oak of the canopy, at about 60% overall and locally at 90%. Red oak is often prevalent in the canopy of both mesic and drymesic southern forests but typically only dominant in the latter. While red oak is dominant in the canopy of Cemetery Complex Ridge, the combined abundance of mesophytic species in the canopy is about 20%, including the typical mesic southern forest dominant, sugar maple (Acer saccharum), in addition to (Celtis occidentalis), basswood, tulip tree, and bitternut hickory (Carya cordiformis). The presence of a representative mesophytic ground layer strongly suggests that this EO should be classified and managed as a mesic forest. Mesophytic ground layer species present here include wooly bear sedge (Carex albursina), showy orchis, goldenseal, great waterleaf (Hydrophyllum appendiculatum), ginseng (Panax quinquefolius), wild blue phlox (Phlox divaricata), Christmas fern (Polystichum acrostichoides), and bloodroot (Sanguinaria canadensis). These mesophytic species depend upon the maintenance of a moist microclimate at ground level, which is maintained in part by the accumulation of leaf litter on the forest floor. Fire, a typical management tool for dry-mesic and not mesic communities, reduces the density of leaf litter and limits the microclimate on which these fire-sensitive species depend and is not appropriate here.

Rare species documented in Cemetery Complex Ridge include state threatened vascular plant species showy orchis, goldenseal, and ginseng; state special concern vertebrate species eastern box turtle and state threatened cerulean warbler (*Setophaga cerulea*). Cerulean warblers depend on the large patch of mature forest of Cemetery Seeps and Cemetery Ridge and especially the high dense canopy of red oak in Cemetery Complex Ridge. Large patches of forest with mature canopy that cerulean warbler and other neo-tropical migrant birds depend on are extremely rare in southern Michigan.

Management Recommendations: Invasive species, including non-native earthworms, constitute the most direct threat to species diversity and composition in Cemetery Complex Ridge, and maintaining closedcanopied conditions is also vital for maintaining appropriate light, temperature, and moisture conditions in mesic forest. Leaf litter maintains a moist microclimate at the ground level, which many mesophytic species and tree seedlings depend upon. Leaf decomposition is also important for building up soil organic matter and nutrient cycling. The presence of non-native earthworms can consume leaf litter at rates faster than they are deposited, leading to stressed conditions for native herbaceous ground layer species and tree seedlings, and facilitating the spread of invasive species such as garlic mustard (Alliaria petiolata) (Bohlen et al. 2004, Nuzzo et al. 2009). There is no known effective management for nonnative earthworms. While occasional canopy gaps are important for allowing tree saplings to recruit into the canopy, large canopy gaps can also lead to conditions that are too warm and dry for many mesophytic species, as well as providing a large burst of light for invasive species to become firmly established in the understory. Similar to Cemetery Complex Seeps, the invasive shrub multiflora rose is a primary threat in Cemetery Complex Ridge, although autumn olive and Japanese barberry are also established and should be managed. Garlic mustard is also present, at densities low enough to be manageable. Invasive species within Cemetery Complex Ridge and Cemetery Complex Seeps and in forests immediately surrounding them should be managed simultaneously to reduce propagule pressure and limit reestablishment.

Dry-mesic Southern Forest

Apparently Secure Globally (G4) and Vulnerable (S3) in Michigan

1. Whitman Lake Woods (EOID 3628) Size: 30.4 ha (75.1 A) EO Rank: B FQI: 57.7 (: 4.0) Species Richness: 208 (87% native)

Page-29 - Natural Features Inventory of Fort Custer Training Center 2018-2021



Photo 15. Diverse, fire-dependent ground layer in Whitman Lake Woods; northern bedstraw (Galium boreale) and others.

Site Description: Whitman Lake Woods is comprised of four patches, an 8.9 ha (22.1 A) patch on slopes above bogs in TA5 and 8 spanning Longman Road (Figure 5), and patches of 16.0, 4.9, and 2.5 ha (39.5, 12.1, and 6.1 A) in TA8 on slopes above Whitman Lake (Figure 6). Two existing polygons representing the boundaries of this EO were remapped and two new polygons were added. With these changes, the EO reduced in size from 114 acres to 75 acres overall but the overall condition of the EO is higher as portions of the EO that contained younger, more disturbed forest were removed. The two existing polygons (southern and central) were remapped to exclude younger forest with a sparse canopy in 1938 imagery and currently have higher invasive species densities. A small area in the southwestern edge was also excluded where a large contiguous patch of canopy trees was felled by straight-line winds associated with a derecho in July 2011. The southern polygon delineates the slopes above Longman Road Bogs (EOID 17650) on either side of Longman Road. White oak (Quercus alba) is abundant in the canopy of the western half of the southern polygon, particularly along a low flattish ridge between two bogs. The remainder of this polygon is dominated by a red and black oak. Repeated prescribed fires have maintained a diverse and generally open understory with a fair amount of oak regeneration, however, saplings of sassafras, cherry and red maple are becoming moderately

dense in areas. Garlic mustard and other invasive species are beginning to encroach form the southern margin near the blowdown and should be monitored annually. The central polygon delineates an area south of Whitman Lake, including some mildly rolling topography dominated by black oak in the canopy, Pennsylvania sedge (Carex pensylvanica) in the ground layer, and including a small shallow kettle with a particularly high density of ferns such as interrupted fern (Osmunda claytoniana) and maidenhair fern (Adiantum pedatum). The north-facing slopes above Whitman Lake Fen (EOID 7503) are also very diverse, supporting a community of species with savanna affinities, including culver's root, alum root (Heuchera americana), hairy goldenrod (Solidago hispida), northern bedstraw (Galium boreale), and others (Photo 15). Mesophication, the shift from fire-dependent oak ecosystems to fire-sensitive mesic ecosystems that occurs when fire is suppressed long-term (see General Management Recommendations for a more detailed discussion), is not advanced in much of this polygon, except for some locally abundant wild black cherry saplings. Oak regeneration, which is limited in ecosystems experiencing mesophication, is sparse as well. Invasive species are encroaching from the more disturbed forest to the south. Two additional polygons were added to this EO during this study, a 4.7 A (1.9 ha) patch directly northeast of Whitman Lake and an 8.8 A (3.6 ha) northern patch on the south-facing slopes above Whitman Lake. This was based on field



Photo 16. Dappled light reaching ground and supporting ground layer diversity in Whitman Lake Woods. Note yellow flowers of downy false foxglove (*Aureolaria virginica*) in bottom center.

observations (e.g., canopy age and composition) and aerial imagery interpretation indicating these patches have been continually forested since at least 1938. The northeast polygon is an uneven-aged forest patch with moderate slopes facing primarily northwest, and a canopy co-dominated by red and black oak. Ground layer diversity is exceptionally high (85 native species recorded in this small patch). Oak regeneration is minimal to moderate, composed mostly of seedlings, while mesophication is moderate, composed mostly of cherry and sassafras. Some recently fallen trees at the top of the slope have increased light availability, and Japanese barberry and other invasives appear to be spreading in response to this sudden pulse of resources. The northern polygon, a steep, south-facing slope, is dominated by white oak. The understory is relatively open and ground layer composition includes many species with savanna affinities, including woodland sunflower (Helianthus divaricatus), rough hawkweed (Hieracium scabrum), violet bush clover (Lespedeza violacea), downy false foxglove (Aureolaria virginica), and others (Photo 16). Regeneration of both oaks and mesophytic species are relatively high in this portion of the EO. Invasive shrubs multiflora rose, autumn olive, and barberry are all locally abundant. The south-facing aspect, and additional light availability from recently downed canopy trees, contribute significantly to this regeneration.

Rare species documented in Whitman Lake Woods include state threatened vascular plant species beaked agrimony (*Agrimonia rostellata*) and upland boneset (*Eupatorium sessilifolium*), and state special concern species (recommended; see *Plant Surveys*) shining wedgegrass (*Sphenopholis nitida*); state threatened vertebrate animal cerulean warbler and state special concern hooded warbler (*Setophaga citrina*), eastern box turtle, and Blanding's turtle. See comments about cerulean warblers under Cemetery Complex Ridge.

Management Recommendations: Controlling invasive woody species and using prescribed fire to maintain and expand plant species diversity and oak regeneration are the primary management goals in Whitman Woods. Invasive shrubs are only very locally common or abundant and absent from Iarge swaths of Whitman Woods, but multiflora rose, Japanese barberry, and autumn olive are dense in a swale north of Whitman Lake, in gently rolling ground far back from the slopes south of the lake, and frequently along the edges of Whitman Lake Woods, adjacent to degraded forest stands. Annual or bi-annual monitoring for invasives, combined with concentrated efforts to reduce the density of invasive shrubs and mesophytic species, is recommended. The combination of manual control and regular prescribed fire is required to manage these infestations. Regular



Photo 17. Ground layer vegetation in central plateau of Saddleback Woodland.

prescribed fire, ideally every 3-5 years, should be continued to maintain and expand the ground layer plant diversity, open understory, and regeneration of oak saplings that are all characteristics of ecological integrity in this forest. Mesophytic trees wild black cherry and red maple, are locally dense in the sapling layers. Consider managing these species mechanically, concurrently with woody invasive species. As with other forested EOs at FCTC, white-tailed deer (*Odocoileus virginianus*) densities are likely limiting canopy regeneration and ground layer plant species diversity.

2. Saddleback Woodland (EOID 23953) Size: 8.1 ha (20.1 A) EO Rank: BC FQI: 44.8 (: 4.8) Species Richness: 87 (94.3% native)

Site Description: This is a newly documented EO occurring in central TA7 (Figure 4). On a broad ridge and adjacent sloping bowl between a fen complex to the west and a narrow stream valley to the north, Saddleback Woodland spans a range of slope, aspect, soil texture, and light availability over a relatively small area. Oak regeneration is notable in the understory, mesophytic trees are uncommon

in the sapling layer, and the herbaceous component of the ground layer is abundant or dense in much of Saddleback Woodland. These indicators of ecological integrity are in part a response to the application of prescribed fire at FCTC. With an estimated dominant age of 170-180 years, multiple age classes were represented (92-268 years), suggesting long term pattern of canopy mortality and replacement (between 1920s and 1700s), due to windfall, disease, and fire mortality. Some dead-standing and large downed trees, moderate coarse woody debris, but also a few stumps indicating light thinning historically. This dry-mesic southern forest has inclusions of both oak barrens and dry southern forest. The core of the EO is a level plateau in the central-west and associated north- and east-facing slopes wrapping around a small boggy wetland dominated by lake sedge with patches of shrubs, including poison sumac, highbush blueberry, and winterberry. There is a patchy understory of Pennsylvania sedge and scattered shrubs and nearly closed-canopied conditions (estimated at 90%), maintaining moist conditions and a ground flora with forest affinities, such as wild geranium (Geranium maculatum), may apple (Podophyllum peltatum), and bluestem goldenrod (Solidago caesia) (Photo 17). Red oak and pignut hickory (Carya glabra) are prominent in the canopy here, although white and



Photo 18. Burn scars on oak (Quercus spp.) and hickory (Carya spp.) species in eastern portion of Saddleback Woodland.

black are co-dominant. Soils here rich sandy loam (pH 6.5) down to 10-12 cm, over ferric sand (pH 6.5), with a thin O-horizon. A small patch of 70-yr old bigtooth aspen (Populus grandidentata) in the west of this plateau corresponds with an old field visible in 1938 imagery. On the steep west-facing slope on the western extent of the EO, black oak is dominant and white oak co-dominant in the sparse canopy (50-60%), with very high oak regeneration in the understory. With high light availability, this slope supports a diverse community of species with savanna affinities, including woodland sunflower, dwarf dandelion (Krigia biflora), hairy bush clover (Lespedeza hirta), black oatgrass (Piptochaetium avenaceum) and a significant population of state threatened slender yellow flax (Linum virginianum). There are patches of bare soil due to erosion along the steep slope. Soils here are rocky loamy sand (pH 6.5) to 4-6 cm, over sand (pH 5.5). The O-horizon is negligible, and the A-horizon of loamy sand may be erodible due to steep

slopes. In the east of the EO is a sloping bowl and associated west-facing slope with a drier microhabitat, an understory dominated by Pennsylvania sedge and a canopy (70-85%) dominated by black oak and containing likely Hill's oak (*Quercus ellipsoidalis*) (may be *Q. rubra*, *Q. velutina*, or hybrid *Q.* X *hawksiniae*) (Photo 18). Soils here are loamy sand (pH 5.5) to 6-8 cm, over sand. (pH 5.5). This dry southern forest inclusion occupies one-third to one-half of this EO and could be mapped separately.

Rare species documented in Saddleback Woodland include state threatened vascular plant species slender yellow flax, and (recommended; see *Plant Surveys*) shining wedgegrass. State special concern vertebrates, eastern box turtle and Blanding's turtle, also have been documented within this natural community or in the wetland immediately adjacent to it.

Management Recommendations: Prescribed fire

has been effective at creating an open understory by reducing understory woody density and increasing light availability to the ground layer. Maintain regular (every 3-5 years) prescribed fire to maintain an open understory, limit mesophytic species, and encourage oak regeneration and recruitment into the overstory. Consider adjusting the timing and extent of fire and potential impacts on eastern box turtles and Blanding's turtles. An increasingly heterogenous light environment due to scattered canopy mortality, due in part to prescribed fire and potentially select canopy thinning of mesophytic species, should be a secondary but important priority. The degree of canopy removal should depend on monitoring the ground layer response to management with fire, particularly the increasing abundance of ground layer species with savanna affinities. Herbicides should be applied with extra caution to not harm the state special concern black-and-gold bumble bee, documented in the nearby Mott Road Fen and likely forages in Mott Road Prairie, either through direct impacts or by reducing floral resources.

Oak Barrens

Possibly Imperiled Globally (G2?) and Critically Imperiled in Michigan (S1)

1. Range 13 Barrens (EOID 23951) **Size:** 17.4 ha (43.1 A) **EO Rank:** CD

FQI: 36.1 (: 4.2) **Species Richness:** 75 (90.5% native)

Site Description: Range 13 Barrens is a newly documented EO occurring in southwestern TA9 near Range 13 (Figure 8). The canopy, which on average is at least 60% cover and patchy with multiple open gaps, is dominated by black oak, with occasional white oak, sassafras, and wild black cherry. Comparison of current and historical aerial imagery shows considerable canopy closure since 1998 when canopy cover was 30-40%. According to 1938 aerial imagery, Range 13 Barrens has a history of tillage agriculture, which presumably led to local extirpation of many ground layer species. However, many characteristic barrens species occur here today, having persisted in the seedbank or dispersed into the site after the cessation of agriculture, which likely occurred in the 1940s. The dominant canopy trees are less than 80 years old, consistent with this timing. The generally sparse ground layer is locally dominated by patches of different species - Kentucky and Canada bluegrass (Poa pratensis and P. compressa), Pennsylvania sedge, dewberry (Rubus flagellaris), little bluestem, and black oak seedlings and leaf litter, in decreasing order of frequency. Patches of bare soil are common, generally associated with local dominance of non-vascular taxa such as reindeer lichen (Cladonia spp.) and haircap moss (Polytrichum spp.) (Photo 19). Recent prescribed fire has been



Photo 19. Sparsely vegetation ground layer in Range 13 Barrens, dominated by non-vascular plants.

partially effective at slowing woody encroachment, although clones of sassafras and shining sumac (Rhus copallina) are dense in areas and locally shade out conservative barrens species. Some characteristic conservative forbs such as rough blazing star (Liatris aspera), wild lupine (Lupinus perennis), and green milkweed (Asclepias viridiflora) occur occasionally, as well as other fire-dependent, conservative species such as black oatgrass and New Jersey tea (Ceanothus americanus). A large population of state special concern leadplant (Amorpha canescens) is thriving here, primarily associated with former tree rows. Oak regeneration is high, contains multiple age classes, is dominated by black oak but contains white oak of multiple classes. Autumn olive is dense in occasional clumps; multiflora rose, Japanese barberry and Morrow's honeysuckle (Lonicera morrowii) are uncommon but found throughout; and spotted knapweed (Centaurea stoebe) occurs rarely. Soils are sandy loam or loamy sand up to 13 cm, over loamy sand or sand (pH 5.5) with minimal detectable O-horizon.

Rare species documented in Range 13 Barrens include state special concern vascular plant species leadplant. Leadplant is the larval host for the state endangered leadplant moth (*Schinia lucens*), and the abundance of its host species at FCTC (as well as in the adjacent FCRA), suggests the potential for the presence of this rare insect.

Management Recommendations: Regular

prescribed fire is vital for the persistence of this oak barrens. Expanding some of the openings containing heliophytic ground flora may be beneficial for several of these species, especially where the canopy is expanding into gaps and increasing shade. Dominance by bluegrass species higher in areas of high shade, so could be reduced by increasing canopy openness and repeated prescribed fire. The subcanopy is fairly dense (upwards of 75% cover).

INTRODUCTION

A diversity of vascular plant species thrive at FCTC due to large patches of contiguous habitat with a diversity of natural communities. This diversity is supported by a long history of prudent ecological management. As of 2009 (Cohen et al.), 839 vascular plant species had been documented at FCTC, including 18 species listed as threatened, endangered, or special concern in Michigan and tracked in MNFI's Natural Heritage Database (MNFI 2021), accounting for a total of 36 vascular plant element occurrences (EOs). However, given the large area covered and the diversity of habitats therein, it is unrealistic to assume that previous surveys have documented every plant species that the natural communities of FCTC can support. The size and detectability of many plant populations fluctuate demographically and in response to succession as a natural ecological process or in response to ongoing ecosystem management such as fire. Additionally, the protected status of several plant species has changed since MNFI surveys in 2007-2008, resulting in species that are both newly tracked and those that are no longer tracked as state-listed species (MNFI 2021). The decline or expansion of rare species populations can also serve as an indicator for the ecological integrity of natural communities. Updating the status of the flora of FCTC, especially that of listed species, is vital to guiding ecosystem management. Plant surveys were conducted to achieve the following objectives: 1) update known existing occurrences of listed plant species, 2) document any new occurrences of listed species; and 3) document the presence of non-listed species previously not documented at FCTC.

METHODS

Prior to conducting surveys, we reviewed all known listed plant EOs and examined the habitat types and natural community EOs at FCTC to assemble a list of potential survey targets (Cohen et al. 2009, Thomas et al. 2009, INRMP 2020, MNFI 2021). We also reviewed data from surveys conducted since 2009 for reports of additional species or occurrences (INRMP 2020). Plant surveys were focused on updating occurrences of previously documented listed species, documenting new occurrences of listed species, and documenting non-listed vascular

plant species not previously documented at FCTC. We conducted targeted meander surveys for listed species within known and likely occupied habitat, as well as recording incidental observations made during ecological and animal surveys. We did not conduct targeted surveys for non-listed species. Using existing spatial and tabular data on the locations and habitat descriptions from the MNFI Natural Heritage Database (2021) and other sources, we used georeferenced maps to aid in navigation and relocation of existing EOs. When observations of listed species were made, we recorded the location with the Avenza application on a Samsung Galaxy 8A tablet, or noted the location in field notebooks in reference to a landmark such as a road, water body, or MiFI stand (see Figures A2-4). We collected data on the population size, ecological condition, and landscape context for each rare plant occurrence, noting associated species, threats to the viability of populations, and overall habitat quality. When observations were made of listed or non-listed species not previously documented at FCTC, we recorded the location as above, and documented the occurrence with a photograph or by collecting a voucher specimen. Specimens are vouchered at the Michigan State University Herbarium, and where collection of multiple specimens were made, additional vouchers provided to the University of Michigan Herbarium and FCTC.

RESULTS AND DISCUSSION

Rare plant surveys

We documented nine new and updated 32 existing EOs of 18 listed vascular plant species, including four EOs we were unable to relocate (Table 6). Two of the 18 species are newly documented at FCTC, including pale avens (Geum virginianum, state threatened) and pointed watermeal (Wolffia brasiliensis, state threatened). Additionally, we documented three populations of shining wedgegrass (*Sphenopholis nitida*, not listed), which is believed to be in decline and has been recommended for listing by the rare plant technical advisory committee (Reznicek et al. 2019). Pointed watermeal has recently been recommended for delisting, because many recent reports indicate this species are more common than previously believed

Training State						
Scientific Name	Common Name	Areas	Status	Updates	New	Located
Agrimonia rostellata	Beaked agrimony	5, 8, 9	T**	2	1	
Amorpha canescens	Leadplant	9	SC	2		
	Cut-leaved water	4, 5, 7, 8,				
Berula erecta	parsnip	9	T**	4		
		1, 2, 4, 7,				
Corydalis flavula	Yellow fumewort	8,9	Т	6		
Cuscuta pentagona	Dodder	7	SC	1		
Euonymus atropurpureus	Wahoo	4	SC			1
Eupatorium sessilifolium	Upland boneset	8,9	Т	1	1	
Filipendula rubra	Queen-of-the-prairie	7,8	Т	1		1
Galearis spectabilis	Showy orchis	4,7	Т	1		1
Gentianella quinquefolia	Stiff gentain	4, 5, 6	Т	2		
Geum virginianum*	Pale avens	9	SC**		1	
Hydrastis canadensis	Goldenseal	3, 4, 5	Т	3		
Linum virginianum	Virginia flax	7,9	Т	1		1
Morus rubra	Red mulberry	4	Т	1		
Panax quinquefolius	Ginseng	4	Т	1		
Sphenopholis nitida*	Shining wedgegrass	7, 8, 9	NA**		3	
Spiranthes ovalis	Oval ladie's-tresses	4	T**	1		
Sporobolus heterolepis	Prairie dropseed	8,9	SC	1		
Wolffia brasiliensis*	Pointed water meal	5, 6, 9	T**		3	

Table 6. Summary of rare plant element occurrences at Fort Custer Training Cen
--

*newly documented species at FCTC

** status change recommended (see text)

(Reznicek et al. 2019). We include pointed watermeal here as this is the first report of this species from FCTC.

Modifications have been made to the list of species tracked in MNFI's Natural Heritage Database since 2009. Two species that were included in the previous study are not included here. Purple twayblade (*Liparis liliifolia*), formerly a species of special concern, was delisted in 2009. Chestnut (*Castanea dentata*) is not included here despite being listed as endangered in Michigan. The native range of chestnut is now considered to be limited to the southeastern portion of the state and occurrences outside its native range are considered to result from cultivation and therefore are not afforded legal protection (Voss and Reznicek 2012).

Below, we summarize the *distribution and status* of each listed plant species at FCTC, provide context on the statewide *significance* of FCTC occurrences, and give recommendations on the *conservation and management* of each species. The value of FCTC occurrences to statewide conservation is best considered in the context of those EOs represented by extant populations. When taking the statewide significance of FCTC occurrences of each species into account, we refer to the number of occurrences of each species that are *likely extant* in Michigan. Occurrences are considered to not be likely extant if they were previously documented but are now considered *extirpated* (i.e., due to development) or *historical*, species that have not been observed in at least 30 years. FCTC occurrences may be a small proportion of total EOs, but a large proportion of likely extant EOs, so including extirpated and historical EOs in the comparison may underestimate the importance of FCTC for the conservation of each rare species.

Beaked agrimony (Agrimonia rostellata)

Globally secure (G5); Imperiled (S2) and listed as Threatened (T) in Michigan

Beaked agrimony is a perennial forb associated with upland forests in southern Michigan, primarily but not exclusively those dominated by oak species, and



Photo 20. Beaked agrimony, showing glandular and essentially hairless axis of inflorescence.

shadier portions of barrens and savannas. It is common across much of eastern North America and considered imperiled or vulnerable in Delaware, Michigan, Nebraska, and New York (NatureServe 2021).

FCTC Distribution and Status: We documented one new occurrence of beaked agrimony (EOID 23660), additional sub-populations associated with a second occurrence (EOID 960), and confirmed the persistence of a third (EOID 8680). Beaked agrimony is mostly associated with high-quality dry-mesic southern forest at FCTC and elsewhere in southern Michigan but appears to also persist in degraded forests under largediameter oaks in old tree rows and uncut margins of lakes and swamps. Two occurrences, in Whitman Woods west of Longman Road in TA5 and on slopes above Hart's Lake in TA9, comprise large populations, both totaling nearly one hundred individuals within a relatively small area (< 1 ha). Additional observations near Hart's Lake, in degraded forest to the north and south, are composed of widely scattered individuals and small discrete patches of a few individuals.

occurrences of beaked agrimony occur at FCTC (MNFI 2021). Therefore, conservation of this species at FCTC contributes significantly to its status in Michigan. While populations of this species may be expanding at FCTC due to prescribed fire and invasive species management, beaked agrimony may also be more common than was once thought but has escaped detection in the past. Multiple sub-populations occur in degraded forests, although likely associated with old tree rows. The ability of this species to disperse into regenerating, post-agricultural forests and establish stable sub-populations is not clear. The Technical Committee has recommended that the state status of beaked agrimony be changed from threatened to special concern (Reznicek et al. 2019).

Conservation and Management: With the addition of new sub-populations and one new EO, further monitoring and surveys for beaked agrimony is warranted to better characterize the extent of the species at FCTC. Focused surveys in existing populations and other likely habitat are needed to better understand the population status of this species at FCTC. Beaked agrimony likely benefits from prescribed fire and invasive species control that allow light penetration to the ground layer, reduces leaf litter and competition from fire-sensitive species, and stimulates germination.

Leadplant (Amorpha canescens)

Globally secure (G5); Vulnerable (S2) and listed as Special Concern (SC) in Michigan

Leadplant is a long-lived perennial shrub associated with prairies and open savannas, concentrated in southwestern Michigan, particularly in dry, sandy soils, and can persist for long periods of time in a great deal of shade (Penskar 2008). In Michigan, leadplant is rare due to the degradation of prairie and savanna habitat. It is common across much of the Great Plains and considered imperiled or vulnerable in Arkansas, Manitoba, Michigan, Montana, Ontario, and Wyoming. (NatureServe 2021).

FCTC Distribution and Status: We updated two EOs of leadplant in dry southern forest and oak barrens in TA9, occurring north (EOID 16936) and south (EOID 7094) of Eagle Creek, respectively. Both EOs are comprised of multiple sub-populations, each containing multiple individuals. The northern EO

Significance: Statewide, three of the ten likely extant



Photo 21. Leadplant, blooming in filtered light following prescribed fire.

contained three sub-populations, including one newly documented in 2019. We did not relocate the eastern sub-population along Reese Road, but the central sub-population at the north end of an old field persists and we documented a third along an old tree row to the west. The southern EO, to the east and southeast of Range 13, contains four sub-populations. We were unable to relocate the two southern sub-populations in this EO, although the northern two sub-populations were composed of nearly 150 individuals, including a few seedlings. However, due to competition for light from encroaching trees and shrubs, only approximately 10 individuals among the 100s at FCTC were observed flowering or fruiting.

Significance: Statewide, two of 36 likely extant EOs occur at FCTC, with an additional two at the adjacent FCRA. Collectively, these four EOs represent a significant concentration of large populations with the potential to thrive under ongoing prescribed fire management. Several other EOs in Michigan are comprised of very few individuals in areas such as road rights-of-way that limit management opportunities. Leadplant is the sole larval food plant

for the state endangered leadplant moth (*Schinia lucens*). Surveys for this rare moth are encouraged, considering the large concentration of leadplant at FCTC and FCRA.

Conservation and Management: Throughout Michigan, leadplant is threatened by loss and degradation of its habitat (Penskar 2008). Prescribed fire management is essential to the persistence of leadplant in Michigan. Despite liberal use of fire, leadplant is threatened by shade from tree and shrub encroachment where it persists at FCTC. Consider focused woody species management in all areas where leadplant is found, focusing on all shrub and sapling stems around leadplant individuals, as well as mesophytic canopy trees such as wild black cherry (*Prunus serotina*).

Cut-leaved water parsnip (Berula erecta)

Globally apparently secure to secure (G4G5); Imperiled (S2) and listed as Threatened (T) in Michigan

Cut-leaved water parsnip is a low-statured perennial forb associated with cool, alkaline seeps and spring runs in prairie fens and hardwood and conifer swamps. The species is found throughout much of the southern Lower Peninsula. It is common in western North America to the Great Plains but occurs sparingly in the Midwest. It is considered imperiled or vulnerable in Arizona, British Columbia, Iowa, Minnesota, Michigan, Oklahoma, and Wyoming (NatureServe 2021).

FCTC Distribution and Status: We updated four EOs of cut-leaved water parsnip at FCTC, each composed of multiple small and large sub-populations found in individual seeps or spring runs. The four EOs correspond to three major sub-watersheds: one along Eagle Creek in TAs 8 and 9 including Whitman Lake and Territorial Road fens (EOID 1148); two associated with unnamed seeps and spring runs in TAs 5 and 7, one in Mott Road fen (EOID 5164) and one in areas downstream of Mott Road fen including Mitchell's Pond (EOID 10329); and one associated with Cemetery Complex Seeps in TA4 (EOID 8104). Significance: Statewide, four of the 44 likely extant EOs of this species occur within FCTC. The species is widespread, with 64 documented EOs (including those not likely extant) in the western half of Michigan's

Page-39 - Natural Features Inventory of Fort Custer Training Center 2018-2021



Photos 22 and 23. Cut-leaved water parsnip basal leaves (below) and flowering stalks (above).

Lower Peninsula, and 23 of these EOs in Kalamazoo County. While regionally common, cut-leaved water parsnip is limited to sensitive microhabitats dependent on the maintenance of groundwater hydrology, which FCTC is uniquely positioned to do by managing large areas of wetlands and contiguous uplands. The Technical Committee has recommended that the state status of cut-leaved water parsnip be changed from threatened to special concern (Reznicek et al. 2019).

Conservation and Management: Cut-leaved water parsnip is limited to localized areas of groundwater discharge, or spring runs, so is highly dependent on maintaining groundwater recharge in the surrounding landscape by limiting impervious surfaces and overall maintaining vegetated land cover to capture precipitation and limit runoff (Abbas 2011). Spring runs receive water from both local "groundwater mounds" and from multiple regional groundwater sources, making it difficult to predict which recharge areas (e.g., upland habitats receiving precipitation) are contributing to a specific discharge area such as a seep or spring (Sampath et al. 2016). FCTC manages large contiguous areas of the landscape that serve as the recharge areas for groundwater-dependent wetlands both on and off site. Maintaining native vegetated upland cover, ideally diverse high quality native habitats, is vital for reducing runoff and increasing infiltration into groundwater aquifers that ensure the long-term persistence of cut-leaved water parsnip (Dripps and Bradbury 2010, Schenk et al. 2020).


Yellow fumewort (Corydalis flavula)

Globally secure (G5); Imperiled (S2) and listed as Threatened (T) in Michigan

Yellow fumewort is known in Michigan from floodplain forests and early successional upland forests dominated by black locust (*Robinia psuedoacacia*) and is limited in distribution to two southwestern counties, Berrien and Kalamazoo. The majority of Michigan occurrences are known from black locust stands in FCTC, FCRA, and FCNC. It is common in floodplains and throughout eastern North America, and considered imperiled or vulnerable in Connecticut, Delaware, Georgia, Michigan, Nebraska, New Jersey, New York, and Ontario (NatureServe 2021).

FCTC Distribution and Status: We updated six yellow fumewort EOs at FCTC, modifying

boundaries and adding sub-populations to some of the occurrences. These EOs occur in TAs 4 and 7 along Augusta-Climax Road (EOID 2240), in TA2 (EOID 6949), in TA1 near the armory (EOID 8958), in TA9 along Armstrong Road (EOID 620), in TAs 7, 8, and 9 along Territorial and Longman Roads near their intersection (EOID 7763), and in TA9 on either side of Reese Road (EOID 11994). All populations of yellow fumewort, which are almost entirely limited to stands



Photos 24 and 25. Yellow fumewort in flower (below) and in fruit (below).

dominated by the invasive tree black locust in areas historically supporting oak barrens, appear secure. Across FCTC, there are likely hundreds of thousands of individuals, and populations do not appear to fluctuate greatly from year to year, regardless of management history (i.e., fire).

Significance: Statewide, all but two likely extant EOs of yellow fumewort occur at FCTC, FCRA, or FCNC (MNFI 2021). Yellow fumewort was not documented during recent surveys in likely habitat associated with the adjacent Kalamazoo River floodplain in FCRA and the Augusta Floodplain-Emmons Preserve managed by the Southwest Michigan Land Conservancy (Bassett 2021). Continued efforts to understand the ecology of the species in the novel habitat of black locust stands should shed light on the curious distribution of this species in Michigan (Bassett 2021).

Conservation and Management: The consistent association with the problematic invasive black locust, which appears to facilitate yellow fumewort growth, is a conundrum (Slaughter 2009). The results of the current study, as well as ongoing research suggest that yellow fumewort is secure at FCTC and adjacent areas, with or without management (Bassett 2021).

Dodder (Cuscuta pentagona)

Globally apparently secure to secure (G4G5); Critically imperiled (S1) and listed as Special Concern (SC) in Michigan

Dodder is an annual, parasitic vine, known in Michigan only from sandy fields and woods in Kalamazoo County. Dodder species are difficult to distinguish, however, nearly all Michigan species are extremely rare. Additionally, despite their rarity, no legal protection is afforded to dodder because all species are prohibited noxious weeds under Michigan State law – Michigan Seed Law (Act 329 of 1965) and Regulations 715 (Under Act 329) Seed Law Implementation, and the Noxious Weeds Act 359 of 1941. This species of dodder is found throughout much of North America, and considered imperiled or vulnerable in Colorado, Michigan, North Carolina, Ohio, Saskatchewan, and Wisconsin (NatureServe 2021).

FCTC Distribution and Status: Dodder is known from a small portion of a single sandy degraded oak



Photo 26. Dodder parasitizing flowering spurge (*Euphorbia corollata*) and spotted knapweed (*Centaurea stoebe*).

barrens in TA7, directly to the east of Mott Road Prairie (EOID 19122), where it has been observed within the same roughly 150 m² since its original discovery in 2009 (MNFI 2021). This dodder species has been documented growing on many host species. Host species for this occurrence include spotted knapweed (*Centaurea stoebe*), yellow hawkweed (*Hieracium caespitosum*), flowering spurge (*Euphorbia corollata*), ox-eye daisy (*Leucanthemum vulgare*), round-fruited panic grass (*Dichanthelium sphaerocarpon*), and slender sand sedge (*Cyperus lupulinus*).

Significance: This is the only known extant occurrence of this dodder species in Michigan. Managing this species and its habitat is of paramount importance. Prescribed fire, which is vital for the maintenance of the oak barrens natural community where this EO occurs, may also have direct positive effects on this species, such as through stimulating seed germination (T. Bassett, pers obs).

Conservation and Management: This species was documented 2009 shortly after a prescribed fire

program had been initiated at FCTC. As an annual species, it may depend on the disturbance of fire to stimulate seed germination, in addition to importance of fire for reducing the encroachment of woody species. In particular, high densities of sprouts of sassafras (*Sassafras albidum*) threaten to shade out this valuable occurrence. Both frequent prescribed fire and manual control of this and other woody species should remain a high priority here.



Photo 27. Wahoo, showing bright pink arils.

<u>Wahoo (Euonymus atropurpureus)</u> Globally secure (G5); Vulnerable (S3) and listed as Special Concern (SC) in Michigan

Eastern wahoo is a perennial shrub that occurs in floodplain and hardwood swamp forests throughout southern Michigan. It is found throughout eastern North America and into the Great Plains, and is considered imperiled or vulnerable in Alabama, Delaware, Florida, Georgia, Louisiana, Mississippi, Michigan, North Carolina, North Dakota, Ontario, and South Carolina (NatureServe 2021).

FCTC Distribution and Status: This species was reported as occurring only locally in the Cemetery Complex Seeps in TA4 (EOID 16937) in 1994, based on a single specimen. We were unable to relocate this species during surveys in October of 2019 and 2020, when the pink arils surrounding the fruits would have made the species detectable. Sufficient suitable habitat exists for this species, and it may be found during future surveys.

Significance: Statewide, there are 28 EOs that are likely extant, however the FCTC EO is not one of them. Many occurrences represent recent observations, suggesting that with focused surveys additional EOs may be discovered (or re-discovered).

Conservation and Management: Continued surveys are needed for this species. Often associated with floodplain forests, surveys should include adjacent areas of the Kalamazoo River floodplain.

Upland boneset (Eupatorium sessilifolium)

Globally secure (G5); Critically imperiled (S1) and listed as Threatened (T) in Michigan

Upland boneset is a colonial, perennial forb found in dry to mesic forests and savannas in southern Michigan. It occurs across much of eastern North America and a few Great Plains states, and is considered imperiled or vulnerable in Delaware, Georgia, Iowa, Nebraska, New Hampshire, Maine, Michigan, Minnesota, and Vermont (NatureServe 2021).

FCTC Distribution and Status: Upland boneset occurs along the top of steep, mostly south-facing slopes in dry and dry-mesic southern forests in three locations in TAs 8 (EOID 16935) and 9 (EOID 23651). The occurrence in TA9 was discovered during the current study. Two sub-populations, one directly to the east of the intersection of Longman and Mott roads in TA8 and the new occurrence just south of Range 1 in TA9, are comprised of dozens of plants and hundreds of stems. A third sub-population, directly to the west of Whitman Lake, is comprised of only four plants. While multiple stems flowered in each population, the majority of those stems were grazed by white-tailed deer (*Odocoileus virginianus*) prior to setting fruit.

Significance: Statewide, two of the ten likely extant EOs occur in FCTC, with an additional EO occurring on a south-facing slope above Hart's Lake directly east of FCTC. As a result, management of this species at FCTC, particularly through the continued application of prescribed fire and invasive species management, is very important for the conservation of upland boneset in Michigan.

Conservation and Management: Upland boneset appears to thrive with prescribed fire, which is ultimately necessary for the persistence of this species. The institution of a regular prescribed fire program at FCTC is responsible for the reduction of understory shrub density that allowed upland boneset



Photos 28 and 29. Upland boneset in flower (above), and after apparent deer herbivory (below).

to be detectable, leading to its discovery at FCTC in 2007 (MNFI 2021). Regular prescribed fire (2-3 fires per decade) is recommended in the burn units where upland boneset is found. White-tailed deer herbivory, however, is dramatically reducing flower, fruit, and seed production of upland boneset. Efforts to reduce the density of deer at FCTC would benefit the fitness of upland boneset populations. The westernmost sub-population near Longman Road is also threatened by an expanding population of the invasive tree, tree-of-heaven (*Ailanthus altissima*).

Queen-of-the-prairie (Filipendula rubra)

Globally apparently secure to secure (G4G5); Imperiled (S2) and listed as Threatened (T) in Michigan



Photo 30. Queen-of-the-prairie in early fruit.

Queen-of-the-prairie is a perennial forb of prairie fens and sedge meadows in Michigan, and additionally found in blacksoil prairies elsewhere in its range in northeastern North America. It is considered imperiled or vulnerable in much of its range, including Illinois, Indiana, Iowa, Maryland, Massachusetts, Michigan, Missouri, New Jersey, North Carolina, and Virginia (NatureServe 2021). **FCTC Distribution and Status:** There is one extant population of queen-of-the-prairie at FCTC in the northeastern corner the Whitman Lake Fen in TA8 (EOID 9696). This population is large, covering about 1,000 m² and containing hundreds of individuals, including many flowering individuals and many apparent seedlings. An additional occurrence in a wetland complex in the northwestern corner of TA7 (EOID 898) has not been observed since water levels were raised in that wetland (now referred to as "Mitchell's Pond"), presumably extirpating the plants through inundation.

Significance: The extant occurrence of queen-of-theprairie at FCTC is one of 16 likely extant occurrences in Michigan. Kalamazoo and Calhoun counties together support the majority of EOs of this species in Michigan, with 16 of the total 21 documented (including EOs in the state.

Conservation and Management: Despite the apparent ability to persist in partial light of sparse shrub thickets, ultimately the conservation of this species requires limiting shrub and tree encroachment (O'Connor and Penskar 2007). Regular prescribed fire is recommended to limit woody encroachment. While woody encroachment has not apparently become dense enough to negatively impact queen-of-the-prairie at Whitman Lake Fen, shrub density around this occurrence should be monitored, and treated accordingly, particularly the invasive glossy buckthorn (*Frangula alnus*).

<u>Showy orchis (Galearis spectabilis)</u>

Globally secure (G5); Imperiled (S2) and listed as Threatened (T) in Michigan

Showy orchis is a short-statured but large-flowered, perennial orchid of mesic forests and occasionally cool, moist microhabitats in drier forests in southern Michigan and the western Upper Peninsula. Widespread across much of eastern North America and parts of the Great Plains, it is however considered imperiled or vulnerable in large portions of its range, including Alabama, Connecticut, Delaware, Georgia, Illinois, Kansas, Maine, Michigan, Mississippi, Nebraska, Newfoundland, New Brunswick, New Hampshire, New York, Nova Scotia, Quebec, and Rhode Island (NatureServe 2021).



Photo 31. Showy orchis in bloom.

FCTC Distribution and Status: There is one extant EO comprised of a large population in Cemetery Complex Ridge and Seeps in TA4 (EOID 3822), and one EO in southeastern TA7 that has not been observed since 1994 (EOID 3821) (MNFI 2021). The Cemetery Ridge and Seeps occurrence totals nearly 100 individuals (78 plants were observed during this study, including 37 flowering or fruiting individuals). Mostly limited to cool and moist microhabitats near springs and cool streams, during this study we documented a few newly observed individuals in relatively drier microhabitats upslope from previously documented observations.

Significance: The extant showy orchis EO at FCTC is one of 22 likely extant EOs in Michigan. Showy orchis is fairly widespread in Michigan, occurring throughout the southern lower peninsula and in scattered locations in the northern lower and western upper peninsulas. However, it is limited to specific if poorly defined microhabitats, and so each occurrence is likely very sensitive to habitat alterations as well as being valuable for understanding this cryptic species.

Conservation and Management: Conservation of showy orchis is dependent on maintaining cool, moist conditions (Higman and Penskar 1997). Avoid use of canopy removal and prescribed fire in Cemetery Complex Ridge where this population occurs to avoid desiccation.



Photo 32. Stiff gentian in bloom.

<u>Stiff gentian (Gentianella quinquefolia)</u>

Globally secure (G5); Imperiled (S2) and listed as Threatened (T) in Michigan

Stiff gentian is a diminutive annual forb found in calcareous soils in a diversity of open and partially shaded habitats in Michigan. Known from much of eastern North America, it is considered imperiled or vulnerable in Connecticut, Iowa, Kentucky, Maryland, Massachusetts, Michigan, Mississippi, Ontario, and Vermont (NatureServe 2021).

FCTC Distribution and Status: Stiff gentian is known from the margins of groundwater seeps in ecotones between moist thinly wooded areas and open fens in TAs 4 (EOID 1663), 5 and 7 (EOID 744). While population estimates have ranged from

50-100 plants in previous surveys, we only observed small clumps of 1-5 plants during this study. An annual species, population fluctuations are not uncharacteristic.

Significance: FCTC supports two of only nine likely extant EOs, and 18 total documented EOs of stiff gentian in Michigan. The conservation of these occurrences is therefore quite important for the conservation of the species in the state. Many records are very old, and likely extirpated.

Conservation and Management: Stiff gentian appears to have microhabitat requirements related to calcareous soils, partial light, and possibly proximity to groundwater and seeps. Avoiding heavy soil disturbance (e.g., vehicle traffic) is recommended, although light soil disturbance may stimulate seedbank germination. Focused surveys for additional populations and monitoring of known populations is the highest priority for this species.

Pale avens (Geum virginianum)

Globally secure (G5); Critically imperiled to imperiled (S1S2) and listed as Special Concern (SC) in Michigan

Pale avens is a perennial forb from dry-mesic southern forest in southern Michigan. Widespread in eastern North America, it is considered imperiled or vulnerable on the edges of its range in Alabama, Arkansas, Delaware, Massachusetts, Michigan, Missouri, New Jersey, New York, and Ontario (NatureServe 2021).

FCTC Distribution and Status: One new occurrence was documented during this study (EOID 23658), comprised of a single small population (up to 10 individuals) on a south-facing slope above Hart's Lake in southeastern TA9. In this location, pale avens is associated with two other rare plant species of open oak woodlands, beaked agrimony and upland boneset.

Significance: Statewide, only 12 EOs of pale avens have been documented, with only eight EOs likely extant. Conservation of this occurrence, and additional surveys at FCTC, are important for the conservation of this species in Michigan. This species is likely overlooked due to the presence of similar species in our flora. Pale avens is distinguished from the similar and ubiquitous white avens (*Geum canadense*) by dense pubescence on the flowering stalk, as well as much large stipules or bracts at the base of leaves. The Technical Committee has recommended that the state status of pale avens be changed from special concern to threatened (Reznicek et al. 2019).

Conservation and Management: Known from a range of fire-dependent oak ecosystems in Michigan, pale avens likely depends on regular to occasional prescribed fire for persistence. Mechanically reducing the density of invasive shrubs will likely benefit this species.

Goldenseal (Hydrastis canadensis)

Globally vulnerable to apparently secure (G3G4); Imperiled (S2) and listed as Threatened (T) in Michigan



Photo 33. Pale avens, showing creamy white petals and densely short-hairy stems.



Photo 34. Goldenseal in bloom. Note lack of petals.

Goldenseal is an aggressively colonial, perennial forb of moist soils in mesic and swamp forests, often found in calcareous soils near springs and seeps. This species is sought after for the supposed medicinal qualities of the knotty rhizome, so is at risk of overharvesting throughout its range in eastern North America. It is considered imperiled or vulnerable in Alabama, Connecticut, Delaware, Georgia, Indiana, Iowa, Kansas, Maryland, Massachusetts, Michigan, Minnesota, Mississippi, New Jersey, New York, North Carolina, Ontario, South Carolina, Vermont, Virginia, and West Virginiana (NatureServe 2021).

FCTC Distribution and Status: There are three EOs of goldenseal, in moist forests above springs and seeps in three different sub-watersheds in TAs 3 (EOID 16933), 4 (EOID 10268), and 5 (EOID 16978), respectively. The populations near the springs that feed into Mott Road Fen South in TA5 and the 42nd Road Seeps in TA3 are relatively small, occupying 10s of square meters. In Cemetery Seeps in TA4, in contrast, goldenseal covers 1,000s of square meters distributed among much of the area.

Significance: Statewide, FCTC supports three of 75 likely extant EOs. Despite a large number of occurrences statewide, many are not on protected land and therefore susceptible to habitat degradation and overharvesting. Therefore, FCTC can play an important role in the conservation of this species in Michigan.

Conservation and Management: Protecting goldenseal habitat is the most important conservation measure (Penskar et al. 2001). The cool, moist microhabitats where goldenseal is generally found are sensitive to the reduction of forest canopy that moderates climate, so limit or avoid canopy thinning in the habitats supporting goldenseal. This species is also at risk from overharvesting, so measures should be considered to limit access to habitats where it is found.

<u>Slender yellow flax (Linum virginianum)</u>

Globally apparently secure to secure (G4G5); Imperiled (S2) and listed as Threatened (T) in Michigan

Slender yellow flax is diminutive perennial forb (20-40 cm in height) of dry, sandy hillsides in oak forests and savannas. Secure throughout much of its range in eastern North America and the southern Great Plains, slender yellow flax is considered imperiled or vulnerable in Michigan, New Jersey, North Carolina, and Ontario (NatureServe 2021).

FCTC Distribution and Status: A small population in oak uplands adjacent to the Territorial Road Fen in TA9 was not relocated during this survey (EOID 16932), but an EO first documented in 2009 on a west facing slope above a large sedge meadow in the center of TA7 was updated (EOID 17050). This population was comprised of at least 65 individuals scattered across a lower slope associated with species of oak barrens (e.g., *Piptochaetium avenaceum, Viola pedata*) and dry-mesic southern forest (e.g., *Hylodesmum nudiflorum, Muhlenbergia tenuiflora*).

Significance: Statewide, two of nine likely extant EOs of slender yellow flax occur at FCTC, including one EO that was not relocated during this survey but was observed as recently as 2008, so is likely to persist (MNFI 2021). One additional EO occurs



Photo 35. Slender yellow flax in bloom directly to the west at FCRA. Efforts to conserve these populations are therefore extremely important for the conservation of this species in the state.

Conservation and Management: Slender yellow flax thrives in communities and landscape positions with high light availability. As a diminutive species, shade from even limited woody encroachment can threaten the persistence of this species. Prescribed fire is therefore an essential management tool for slender yellow flax. Aggressively reducing woody species where it occurs is also recommended, including invasive shrubs such as bush honeysuckle (*Lonicera* spp.) and native tree saplings such as wild black cherry, red maple (*Acer rubrum*) and in some cases, oak species (*Quercus* spp.).

Red mulberry (Morus rubra)

Globally secure (G5); Imperiled (S2) and listed as Threatened (T) in Michigan

Red mulberry is a small understory tree of swamp and



Photo 36. Red mulberry, viewed from below. Note the minimal lobing of leaves.

floodplain forests in southern Michigan. Widespread in eastern North America and the southern Great Plains, this species is rare in the northern part of its range, considered imperiled or vulnerable in Delaware, Massachusetts, Michigan, Minnesota, Ontario, Pennsylvania, and Vermont (NatureServe 2021).

FCTC Distribution and Status: Only a single individual of red mulberry has ever been observed at FCTC, in the Cemetery Seeps in TA4, and was relocated during the survey (EOID 16934). Despite extensive searches in 2019 and 2020, no additional seedlings, saplings or other individuals were observed. The superficially similar, exotic white mulberry (*Morus alba*) is widespread at FCTC in disturbed habitats, and care should be taken not to confuse the two species.

Significance: Statewide, one of 24 likely extant EOs of red mulberry occurs at FCTC.

Conservation and Management: The highest priority for red mulberry at FCTC is continued surveys for more individuals and protection of the single extant individual. Competition from woody invasive species is a threat, so control efforts in Cemetery Complex Seeps will likely benefit red mulberry (Penskar 2009a).

Ginseng (Panax quinquefolius)

Globally vulnerable to apparently secure (G3G4); Imperiled to vulnerable (S2S3) and listed as Threatened (T) in Michigan

Ginseng is a perennial herb of rich forests mostly in the Lower Peninsula of Michigan. As with goldenseal, this species is sensitive to overharvesting for its purported medicinal value. Occurring throughout eastern North America and the eastern Great Plains, it is considered imperiled or vulnerable in much of its range, including Connecticut, Delaware, District of Columbia, Georgia, Illinois, Indiana, Iowa, Kansas, Kentucky, Louisiana, Maine, Maryland, Massachusetts, Michigan, Minnesota, Mississippi, Nebraska, New Hampshire, New Jersey, North Carolina, Oklahoma, Ontario, Quebec, Rhode Island, South Dakota, Tennessee, Vermont, Virginia, and West Virginia (NatureServe 2021).

FCTC Distribution and Status: There is a single



Photo 37. Ginseng, showing bright red fruits.

EO of ginseng at FCTC (EOID 2483), comprised of approximately 20 individuals scattered among upper slopes of the Cemetery Ridge Mesic Southern Forest. This is a decline from about 50 individuals observed in 2008. Potential causes for this decline include the loss of insulating leaf litter and humous layer due to earthworm activity or the use of prescribed fire in Cemetery Complex Ridge.

Significance: The occurrence of ginseng at FCTC is one of 102 likely extant EOs in Michigan. While this suggests that ginseng is relatively secure in the state, as with goldenseal it is vulnerable to overharvesting for its purported medicinal benefits, so populations in managed and protected areas like FCTC are very important for the persistence of the species in Michigan.

Conservation and Management: This species is sensitive to ground-level moisture fluctuations so benefits greatly from the retention of leaf litter and rich humus layer. Reductions of leaf litter where ginseng occurs at FCTC, which could be caused by prescribed fire or exotic earthworms, should be minimized. This species is also at risk from overharvesting, so measures should be considered to limit access to habitats where it is found (Penskar and Higman 1996).



Photo 38. Shining wedgegrass (narrow grass in bottom center and scattered around central individual).

Shining wedgegrass (Sphenopholis nitida)

Globally secure (G5); Not ranked (SNR) and proposed to be listed as Special Concern (SC) in Michigan

Shining wedgegrass is a sparse grass found in dry, open oak forests, particularly on bluffs and slopes (Voss and Reznicek 2012). Occurring in eastern North America and the southern Great Plains, it is considered imperiled or vulnerable in Illinois, Massachusetts, and Ontario (NatureServe 2021). This species is not currently listed in Michigan but has been recommended for listing as recent collections are few.

FCTC Distribution and Status: Three sparse populations of this species were documented during this study, the first time shining wedgegrass has been reported from FCTC.

Significance: The status of this species has not been formally assessed in Michigan, although it is believed to be rare. The Technical Committee has recommended that the state status of shining wedgegrass be changed from unlisted to special concern (Reznicek et al. 2019). Management and monitoring of these populations will greatly benefit our understanding of its ecology and distribution and help with such an assessment.

Conservation and Management: Little is known about management of shining wedgegrass, but given its sparse low growth form subject to shading from competitive shrubs and saplings, and associated with fire-dependent oak ecosystems, it likely responds well to management with prescribed fire that maintains an open understory.



Photo 39. Oval ladie's-tresses in bloom.

Oval ladies'-tresses (Spiranthes ovalis)

Globally secure (inexact) (G5?); Critically imperiled (S1) and listed as Threatened (T) in Michigan

Oval ladies'-tresses is a diminutive orchid of dry, sandy forests and savannas in southern Michigan. Ranging across much of eastern North America and the southern Great Plains, it is considered imperiled or vulnerable in the District of Columbia, Florida, Georgia, Illinois, Iowa, Michigan, Mississippi, North Carolina, Pennsylvania, Tennessee, and West Virginia (NatureServe 2021). **FCTC Distribution and Status:** Oval ladies'-tresses was documented in 1994 (EOID 702) in disturbed sand near the shores of a pond in northern TA4 below Cemetery Complex Seeps, and not documented there since that time (Legge et al. 1995, Cohen et al. 2009). In 2019 we observed 2 individuals in a transitional forest uphill from that location, directly above Cemetery Complex Seeps.

Significance: The occurrence of oval ladies'-tresses is one of only 13 likely extant EOs in Michigan. While dramatic population fluctuations are typical in this and other orchids, most occurrences are comprised of only a few individuals. However, most occurrences are found in disturbed habitats, and 8 of the 13 EOs are new reports, observed only in the last decade (MNFI 2021). This suggests that the species may be expanding its range somewhat in Michigan. The Technical Committee has recommended that the state status of oval ladies'-tresses be changed from threatened to special concern (Reznicek et al. 2019).

Conservation and Management: Little is known about management needs for this species. Its consistent association with disturbed habitat suggests that some form of disturbance such as fire or canopy thinning to reduce woody encroachment and expose bare soil for germination will benefit oval ladies'tresses. Continued surveys for this species to better understand its distribution at FCTC would be beneficial as well.

Prairie dropseed (Sporobolus heterolepis)

Globally secure (G5); Vulnerable (S3) and listed as Special Concern (SC) in Michigan

Prairie dropseed occurs mostly in prairie fens in southern Michigan and various prairie-like habitats in northern Michigan. It is known primarily from dry to mesic prairies in much of its range, which centers on the Great Plains but extends eastward sporadically. It is considered imperiled or vulnerable in Connecticut, Georgia, Illinois, Kansas, Kentucky, Manitoba, Maryland, Massachusetts, Michigan, New York, North Carolina, Ohio, Oklahoma, Ontario, Pennsylvania, Quebec, Saskatchewan, Tennessee, Virginia, and Wyoming (NatureServe 2021).

FCTC Distribution and Status: A single EO occurs at FCTC (EOID 3974), occurring in both Whitman



Photos 40 and 41. Prairie dropseed bearing seeds (above) and showing characteristic dense basal clump (below).

Lake and Territorial prairie fens (EOIDs 7503 and 16989). In fens, prairie dropseed is often limited to areas of deep peat accumulation known as peat mounds. The northern population centered on a peat mound in Territorial Road fen appears stable, but there have been significant declines in the Whitman Lake population, the invasive shrub glossy buckthorn is well-established on peat mounds.

Significance: The FCTC occurrence of prairie dropseed represents one of 31 likely extant EOs in Michigan, and one of 18 in southern Michigan. This occurrence is one of several in protected locations in Michigan.

Conservation and Management: Competition from invasive species is perhaps the greatest threat to prairie dropseed at FCTC and elsewhere in Michigan, including non-native common reed, narrow-leaved cattail, and glossy buckthorn. Continued management of these species is strongly encouraged, especially in Whitman Lake fen where recent invasive species management has made extensive progress. Continued application of prescribed fire in these fens is also essential (Higman and Penskar 1999).

Pointed water meal (Wolffia brasiliensis)

Globally secure (G5); Critically imperiled (S1) and listed as Threatened (T) in Michigan

Pointed water meal is found in a variety of non-acidic or mildly acidic aquatic habitats (pH > 6.0), often in bog moats or inundated shrub swamps (Penskar 2009b). It is considered imperiled or vulnerable in California, Georgia, Illinois, Kansas, Maryland, Michigan, Minnesota, Montana, Nebraska, North Carolina, and West Virginia (NatureServe2021).

FCTC Distribution and Status: Pointed water meal was documented in several ponds at FCTC, including the Cemetery Complex Seeps Pond in TA4 (EOID 23902), Mitchell's Pond in TA7 (EOID 23903), Longman Road swamp in TA5 (EOID 23904), and in the moats of several of the Longman Road bogs in TAs 5 and 8 (EOID 23904). The species appears to be well established, having been overlooked in previous surveys.

Significance: Containing three of 11 likely extant EOs in Michigan, the FCTC is a significant contributor to




Photo 42. Pointed water meal, showing characteristic pointed back.

the conservation of pointed water meal in the state. There are several new reports of this species, so it is unclear how vital these occurrences are to the conservation of the species in the state. The Technical Committee has recommended that pointed water meal be delisted entirely (Reznicek et al. 2019).

Conservation and Management: Additional surveys are the highest priority for this species.

New species added to flora

We documented 40 vascular plant species or subspecific taxa that represent new reports for FCTC (Table 7), bringing the total number of taxa to 879 (Appendix D). Three of these species are of conservation concern, including state threatened pale avens and pointed water meal, and shining wedgegrass, which has been recommended for listing in Michigan. See above under Rare plant *surveys* for discussion of those species. There were two non-native species added to the flora of FCTC. A few pear (Pyrus communis) trees were observed, in young forest in TAs 1 and 8, likely persisting from cultivation. An exotic willow-herb (Epilobium parviflorum) was collected in Whitman Lake Fen, where it was uncommon. The remainder of the newly documented taxa are native species. Four native species were added to the flora of FCTC due to recent nomenclatural changes. For example, a tick-trefoil (Desmodium perplexum) was formerly included in the concept of *D. paniculatum*, and both D. perplexum and D. paniculatum occur at FCTC. Similarly, the common reed (*Phragmites australis*) is now considered to be represented by two varieties, one non-native (P. australis var. australis) and the recently segregated native (P. australis var. americanus).

The remainder of the native species represent new observations of relatively small populations that were simply overlooked during previous surveys. Examples include a hawthorn (*Crataegus macrosperma*), shining clubmoss (*Huperzia lucidula*), and New York fern (*Thelypteris noveboracensis*), and nine species first observed at FCTC during a 2020-21 study focusing on documenting aquatic macrophytes (Cole-Wick et al. 2021). Finally, the semi-aquatic species *Alisma plantago-aquatica* is now considered to be represented in Michigan by two separate species, *A. subcordatum* and *A. triviale*. We did not encounter this species during this study, so we were unable to confirm which of these two species occurs at FCTC.



Photo 43. Bulrush (*Bolboschoenus fluviatilis*), newly documented at FCTC in TA 7 near Mott Road Fen.

		Native/			Source of	
Scientific Name	Common Name	Adventive	TA	Collected	Novelty	Note
						Split from A
Allium burdickii	Wild leek	Ν	4	Yes	Taxonomic	tricoccum
Alnus incana	Speckled alder	Ν	7	No	Observation	
	Short-awned					
Alopecurus aequalis	foxtail	Ν	8	Yes	Observation	
Betula allegheniensis	Yellow birch	Ν	9	No	Observation	
Betula X purpusii	Hybrid birch	Ν	9	No	Observation	pic on file
Bolboschoenus fluviatilis	Bulrush	Ν	7	Yes	Observation	pic on file **Cole-Wic
Brasenia schreberi	Water-shield	Ν	2, 8	Yes	Observation	et al. 2021 Split from <i>B</i>
Bromus nottowayanus	Satin brome	Ν	4	No	Taxonomic	pubescens
Carex atlantica	sedge	N	8	Yes	Observation	pic on file
Carex canescens	sedge	N	7	Yes	Observation	pic on file
Carex lasiocarpa	Sedge	Ν	8	No	Observation	1
Chaerophyllum	C					
procumbens	Wild-chervil	Ν	9	Yes	Observation	
Crataegus macrosperma	Hawthorn	Ν	8	Yes	Observation	
			_			Split from <i>L</i>
Desmodium perplexum	Tick-trefoil	Ν	7	Yes	Taxonomic	paniculatun
	Northern panic					
Dichanthelium boreale	grass	Ν	8	Yes	Observation	
Epilobium parviflorum	Willow-herb	А	8	Yes	Observation	
Erigeron pulchellus	Robin's-plantain	Ν	8	No	Observation	
Geum virginianum*	Pale avens	Ν	9	No	Observation	
	Floating manna					
Glyceria septentrionalis	grass	Ν	8	Yes	Observation	
						**Cole-Wic
Heteranthera dubia	Water star-grass	Ν	4	Yes	Observation	et al. 2021
Hieracium kalmii	Canada hawkweed	Ν	7	No	Observation	
Huperzia lucidula	Shining clubmoss	Ν	8	Yes	Observation	
						Split from <i>L</i>
Lemna turionifera	Red duckweed	Ν	ALL	No	Taxonomic	minor
	Spiked water					**Cole-Wic
Myriophyllum sibricum	milfoil	Ν	2	Yes	Observation	et al. 2021 **Cole-Wic
Nuphar variegata	Yellow pond-lily	Ν	6, 8	No	Observation	et al. 2021
Phragmites australis var.	- the point my	- 1	-, -	- 10	Sector anon	Split from <i>F</i>
americanus	Common reed	Ν	8	No	Taxonomic	australis
Poa languida	Bluegrass	N	o 5,8, 9		Observation	unsiruns
ου πηλητη	Woodland	1N	5,0,9	105		
Dag subjectivis		N	7	No	Observation	
Poa sylvestris	bluegrass	Ν	7	No	Observation	

Table 7. Vascular plant species newly documented at Fort Custer Training Center during this study, either through direct observation, or because of taxonomic reorganization.

Page-53 - Natural Features Inventory of Fort Custer Training Center 2018-2021

		Native/			Source of	
Scientific Name	Common Name	Adventive	TA	Collected	Novelty	Note
	Large-leaved					**Cole-Wick
Potamogeton amplifolius	pondweed	Ν	8	No	Observation	et al. 2021
Pyrus communis	Common pear	А	1,8	Yes	Observation	
Salix pedicellaris	Bog willow	Ν	8	Yes	Observation	
	Shining					
Sphenopholis nitida*	wedgegrass	Ν	7,8,9	Yes	Observation	pic on file
	Narrow-leaved		4, 7,			**Cole-Wick
Stuckenia filiformis	pondweed	Ν	8,9	Yes	Observation	et al. 2021
Thelypteris						
noveboracensis	New York fern	Ν	5	Yes	Observation	pic on file
						**Cole-Wick
Utricularia geminiscapa	Bog bladderwort	Ν	8	No	Observation	et al. 2021
	Purple					**Cole-Wick
Utricularia purpurea	bladderwort	Ν	7	No	Observation	et al. 2021
	Lowbush					
Vaccinium angustifolium	blueberry	Ν	7,8	No	Observation	
Viola labradorica	Dog vioet	Ν	9	Yes	Observation	
	Pointed water		4, 5,			**Cole-Wick
Wolffia brasiliensis*	meal	Ν	7	No	Observation	et al. 2021
00						**Cole-Wick
Zannichellia palustris	Horned pondweed	Ν	4	Yes	Observation	et al. 2021

*Listed plant species

Several observations made during aquatic macrophyte surveys (Cole-Wick et al. 2021)



Photo 44. New York fern (Thelypteris noveboracensis), newly documented at FCTC in TA 5, south of Mott Road Fen..

INTRODUCTION

In this section we present methods and findings for the rare mollusk, fish, herpetofauna, and insect species we surveyed between 2018 and 2021 (Tables 8, C1). We identified survey targets by examining federally- or state-listed species known or likely to occur at FCTC, their historical distributions within Michigan, and presence of potential habitat. A variety of data sources were used to determine if potential habitats were present, including natural community occurrences, aerial photography interpretation, and our knowledge of the sites. We conducted surveys for species in potential habitats during time periods when targets were expected to be most active and detectable (e.g., adult flight period for insects). There are several EOs of rare bird species at FCTC (Table 8). We did not conduct surveys for rare bird species, as annual surveys are conducted by KNC (INRMP 2020). We also did not conduct surveys for tiger spiketail (Cordulegaster erronea, special concern) because documentation of this rare dragonfly was current at the time we began our study. Tiger spiketail was thought to be extirpated from Michigan but was recently rediscovered at FCTC in 2016 (EOID 21346) in TA5 just of the southern portion of Mott Road Fen (O'Brien et al. 2017). MNFI concurrently conducted a separate population assessment the prairie vole (Microtus ochrogaster, state endangered) confirming the continued presence of this rare mammal at FCTC, results of which are presented in a separate report (Cole-Wick et al. 2022).

METHODS

Survey methods differs among animal taxa, so we present methods separately for each group of species. When methods for multiple species were similar, or when multiple taxa were targeted in the same surveys, methods for those species are presented together. While most surveys were timed for the probability of observing focal species, we also present findings on incidental observations of other animal species.

Snails, mussels & fish



Photo 45. Watercress snail.
Watercress snail (*Fontigens nickliniana*)
Globally secure (G5); Imperiled to vulnerable (S2S3) and listed as Special Concern (SC) in Michigan

The watercress snail is an aquatic snail that lives in headwater seeps, springs, and small streams where it is strongly associated with the semi-aquatic plant species, watercress (Nasturtium officinale; Berry 1943). They are thought to graze on epiphytic diatoms and detritus rather than the watercress plant itself. The hard water of seeps provides calcium that watercress snails use to produce their shells. There are three EOs of watercress snail at FCTC, which have not been documented since 1994 (EOID 4908 in the Cemetery Complex Seeps; and EOID 10435 in Whitman Lake Fen) or 1995 (EOID 6641 in the wetland basin containing Mott Road Fen) (MNFI 2021; Table 8). We focused survey effort at nine sites, within existing EOs and in additional locations supporting large populations of watercress (Figure 9, Table C1). We conducted surveys by locating small headwater streams, where we hiked upstream while visually searching substrate, aquatic vegetation, and semiaquatic vegetation. Search effort was concentrated on watercress and other emergent plants with similar structure. Empty snail shells and live snails were collected in polyethylene bags with ethanol and labeled. Due to the very small size (3-5 mm in length) of watercress snails, species identifications were made in the lab with the aid of a stereoscope at 10-20x magnification.

Scientific Name	Common Name	Training	State	EO ID	EO	Last
		Areas	Status		Rank	Observed
Acris blanchardi	Blanchard's Cricket Frog	4, 5, 7	Т	2650	AB	2016
Acris blanchardi	Blanchard's Cricket Frog	1, 2	Т	11297	Н	1994
Acris blanchardi	Blanchard's Cricket Frog	8	Т	2949	BC	2016
Ammodramus henslowii	Henslow's warbler	6	E	6788	D	2007
Ammodramus savannarum	Grasshopper sparrow	1,9	SC	6235	Η	1974
Ammodramus savannarum	Grasshopper sparrow	6	SC	15997	CD	2007
Bombus auricomus*	Black and Gold Bumble Bee	7	SC	23639	B?	2019
Bombus auricomus*	Black and Gold Bumble Bee	3	SC	23638	С	2020
Chondestes grammacus	Lark sparrow	2,9	Х	20400	Е	2015
Cordulegaster erronea	Tiger spiketail	5	SC	21346	Е	2016
Emydoidea blandingii	Blanding's Turtle	2, 5, 6, 7, 8, 9	SC	3052	AB	2021
Flexamia reflexa	Leafhopper	2	SC	14424	Н	1994
Fontigens nickliniana	Watercress Snail	5,7	SC	6641	BC	2019
Fontigens nickliniana	Watercress Snail	4	SC	4908	BC	2019
Fontigens nickliniana	Watercress Snail	8	SC	10435	BC	2019
Haliaeetus leucocephalus	Bald eagle	8	SC	19363	Е	2019
Lithobates palustris	Pickerel Frog	3, 5, 7, 8, 9	SC	23002	AB	2021
Microtus ochrogaster	Prairie vole	7	Е	9949	C?	2006
Notropis anogenus	Pugnose shiner	8	Е	3569	Н	1994
Papaipema cerina*	Golden Borer Moth	7	SC	23849	BC	2019
Pygarctia spraguei	Sprague's pygarctia	5	SC	10138	Н	1994
Setophaga cerulea	Cerulean warbler	1, 3, 4, 5, 6, 7, 8, 9	Т	2951	BC	2019
Setophaga citrina	Hooded warbler	4	SC	11526	Н	1994
Setophaga citrina	Hooded warbler	3	SC	9385	Н	1994
Setophaga citrina	Hooded warbler	6, 8	SC	3450	Н	1994
Setophaga citrina	Hooded warbler	4, 5, 6	SC	8400	Н	1994
Spiza americana	Dickcissel	6	SC	16003	C?	2007
Terrapene carolina carolina	Eastern Box Turtle	ALL	SC	1660	AB	2021

Table 8. Rare animal element occurrences at Fort Custer Training Center.

Last observed dates in **bold** observed during this studay.

Footnote: surveys for eastern massasauga rattlesnake (*Sistrurus catenatus catenatus*; state special concern, federally threatened), slippershell (*Alasmindonta viridis*; state threatened), frosted elfin (*Callphyrs irus*; state threatened), Karner blue (*Lycaeides melissa samuelis*; state threatened, federally endangered), persius dusky wing (*Erynnis persius persius*), Sanderson's and American bumble bee (*Bombus sandersoni and B. pensylvanicus*), and regal fern and blazing star borer moths (*Papaipema speciosissima and P. beeriana*) were unsuccessful.



Photo 46. Slippershell.

Slippershell (Alasmidonta viridis)

Globally apparently secure to secure (G4G5); Imperiled to vulnerable (S2S3) and listed as Threatened (T) in Michigan

The slippershell is a freshwater mussel that inhabits small streams with sand and gravel substrates. It is one of the smallest native mussel species in Michigan with a maximum length around 6 cm and a life span of up to 10 years. There were no EOs for state-listed mussel species prior to this study, however, the slippershell is the most likely rare mussel species to occur in FCTC considering the presence of small headwater stream habitat. We conducted mussel surveys targeting slippershell and other native unionid mussel species at four sites within FCTC (Figure 9, Table C1). Site 1 was in an unnamed stream running north-south through Cemetery Complex Seeps. Survey sites 2 and 3 are located in Eagle Creek in TA8 near Territorial Road Fen (EOID 16989), about 250 m and 450 m north of Territorial Road respectively. A visual survey in the outlet stream northeast of Whitman Lake was also performed (site 4).

Mussel surveys took place in wadable habitats, where we surveyed from bank to bank to include the widest range of microhabitats. We measured the search area at each site to standardize sampling. Visual surveys for live unionids and shells use glass bottom buckets, as well as tactile searches by running hands over and into the stream substrate to ensure that buried individuals are detected, including smaller sized mussels such as slippershell. We recorded habitat data to describe and document stream conditions at the time of the surveys. Habitat data included substrate particle size, woody debris, aquatic vegetation, exposed solid clay substrate, and eroded banks. We visually estimated percentage of the search area with pool, riffle, and run habitat, and a rough characterization of current speed by recording the length of time suspended particles travel a known distance. Conductivity and pH of stream water were recorded with an Oakton handheld meter and water alkalinity and hardness were measured with LaMotte kits.



Photo 47. Pugnose shiner.

Pugnose shiner (Notropis anogenus)

Globally vulnerable (G3); Critically imperiled to imperiled (S1S2) and listed as Endangered (E) in Michigan

The pugnose shiner is a small (4-6 cm) fish in the minnow family (Cyprinidae). It lives in clear vegetated lakes and vegetated pools and runs of low gradient streams and rivers. Pugnose shiner has not been documented in Kalamazoo County since 2002 (MNFI 2021, Table 8). It was found in Hart's Lake (Calhoun County) in 1994, when Hart's Lake was a part of FCTC (Figure 1). We surveyed four lakes (Vlug Lake in TA2, Lawler Lake in TA4, Whitman Lake in TA8, and Platform Lake in TA4) using baited minnow traps set with the aid of a paddleboard (Figures 1 and 9, Table C1). Nine traps were baited with crackers and distributed along the margins of each lake at varying depths (Photo 54). Depth of traps set in Vlug Lake, Lawler Lake, and Whitman Lake ranged from 0.5 m to 1.5 m, and in Platform Lake ranged from 0.5 m to 2 m. All traps were checked and removed from the lake the same day, except for those in Whitman Lake where the traps were checked the same day, reset, and left overnight to be rechecked and removed the next day. Fish were photographed, identified, and returned to the spot they were found. Due to the calm, clear water of the lakes we also employed visual detection and identification of fish.

Amphibians and reptiles (Herpetofauna)

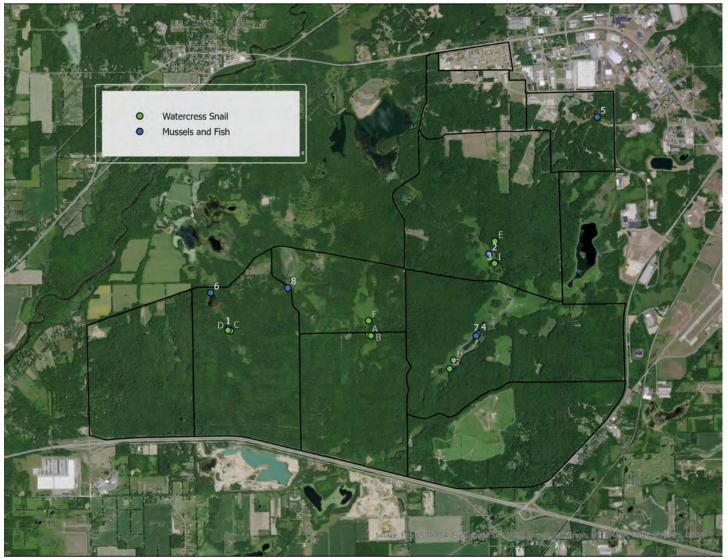


Figure 9. Sampling locations for watercress snail (A-I), slippershell (1-4), and pugnose shiner (5-8).

Eastern massasauga rattlesnake

(Sistrurus catenatus)

Globally vulnerable (G3); Federally Threatened (T); Vulnerable (S3) and listed as Special Concern (SC) in Michigan

The eastern massasauga rattlesnake is found in a variety of wetland and upland habitats including undisturbed groundwater-fed wetlands with adjacent sandy uplands, of which there are an abundance at FCTC (Legge et al. 1995, Szymanski 1998, Tobin 2005, Cohen et al. 2009, Szymanski et al. 2016). In 2018 and 2021, we conducted massasauga surveys in previously identified priority survey sites (Lee and DLZ 2020; Figure 10). Herpetofaunal surveys focused on the eastern massasauga, although other herpetofauna were documented incidentally during these and other surveys (see below).

(Photo 48) for massasaugas in seven of the 13 priority survey sites identified in 2017 as a part of an earlier FCTC-funded project to identify high priority areas for massasauga surveys: Territorial Road Wetland North, Territorial Road Wetland South, Mott Road Fen North A and B, Mott Road Fen South, Whitman Lake Fen North A, Whitman Lake Fen South A (Lee and DLZ 2020, Figure 10, Table C1). The sampling locationWhitman Lake Fen North A is equivalent to the natural community EO, Territorial Road Fen (EOID 16989). Surveys were conducted on May 16-19 and May 23, 2018. KNC staff assisted with these surveys and recruited volunteers to assist in the blitzstyle surveys. A total of seven MNFI and KNC science staff and 102 volunteers participated in the surveys, including 28 high school students and two teachers from KNC's Heronwood Field Station. These surveys consisted of teams ranging in size from 5 to 15 people (except for one team of 32) walking slowly 2-3 m apart through suitable habitat while visually searching

In 2018, we conducted blitz-style visual surveys

for snakes basking, resting, or moving. We surveyed each site 1-4 times, as military activities allowed. We recorded survey effort, surveyor information, weather conditions, as well as presence and quality of suitable habitat. Survey locations and routes were recorded on a GPS unit and/or tablet.

In 2021, we again conducted blitz-style visual surveys for eastern massasaugas. Surveys were conducted from May 11-15, 2021. Because of the ongoing Covid-19 pandemic, we decided to limit the number of surveyors overall and per team to facilitate physical distancing during field surveys and indoors to ensure the safety of surveyors and reduce the risk of transmission of Covid-19. Surveyors consisted of six MNFI staff and AmeriCorps members, seven KNC staff, and three volunteers recruited by KNC. Surveyors were separated into two teams ranging in size from 4 to 8 people, with each team surveying a unit in the morning and afternoon. Surveys consisted of surveyors walking slowly through suitable habitat, looking for massasaugas basking, resting, or moving on or under vegetation, woody debris, or other cover. Survey data, locations, and routes were recorded with a GPS unit or on a Samsung Galaxy tablet using a combination of ArcGIS Survey123 app data form, the FieldMaps app, other mobile apps.

Surveys in 2021 focused primarily on four survey units: Whitman Lake Fen North A, Whitman Lake Fen South A, Mott Road Fen North A, and Territorial Road Wetland South. Each of these units were surveyed 3-4 times during the survey period. Three additional units - Whitman Lake Fen South B, Mott Road Fen North B, and Territorial Road Wetland North - were surveyed only once or twice during the survey week. The habitats in these three units were less suitable or lower quality for massasaugas and/or were more

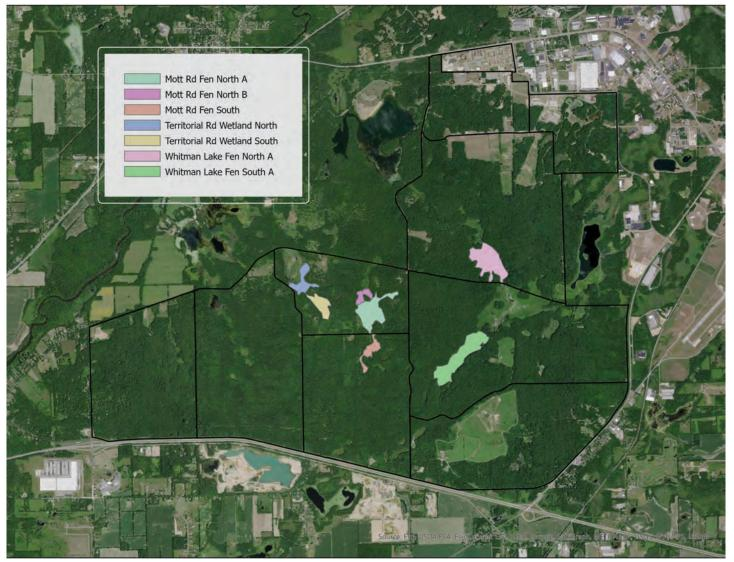


Figure 10. Sampling locations for eastern massasauga rattlesnake. The sampling location Whitman Lake Fen North A is equivalent to the natural community EO, Territorial Road Fen (EOID 16989).



Photo 48. Volunteers conducting eastern massasauga surveys in Territorial Road South (see Figure 10).

challenging to survey and detect snakes (e.g., denser shrubby vegetation and/or wetter). Mott Road Fen South was surveyed in 2018 but was not surveyed in 2021 because the unit had been flooded by a beaver dam and was too wet for surveys.

Other herpetofauna

We documented other rare amphibian and reptile species when observed incidentally during eastern massasauga surveys, as well as while conducting other surveys detailed in this report. Additional herptile species with previously documented occurrences at FCTC include: Blanding's turtle (*Emydoidea blandingii*, state special concern and federal candidate species; G4, S2S3), eastern box turtle (*Terrapene carolina carolina*, state special concern; G5T5, S2S3), pickerel frog (*Lithobates palustris*, state special concern; G5, S3S4), and Blanchard's cricket frog (*Acris blanchardi*, state threatened; G5, S2S3) (Table 8). Species observed were photographed when possible, and locations were recorded with a GPS unit or on a Samsung Galaxy tablet using the Avenza or Survey 123 applications.

Insects

We conducted rare insect surveys for one butterfly species, one leafhopper species, and three moth species. Additionally, we conducted bumble bee surveys focused on four rare species with added goal of documenting all common and rare bumble bee species. Butterfly, bumble bee, and leafhopper surveys were conducted in similar ideal weather conditions on days with no precipitation, temperatures above 15° C, and when winds were ≤ 25 kph. Moth surveys were conducted via blacklight surveys at night and are described in greater detail below.

Bumble bees (Bombus spp.)

Bumble bees are important pollinators of flowering plants and can play critical roles in the stability of plant-pollinator communities. Historically, at least 20 species of bumble bees occupied Michigan, while recent assessments place the current number closer to 15 (Rowe et al. 2019). Documented declines in bumble bee abundance and species richness are attributed to increases in pesticides, parasites, pathogens, and habitat loss (NRC 2007). Reductions in bumble bee populations lead to a decrease in ecosystem services or reduced fitness of flowering plants that rely on them for pollination (Biesmeijer et al. 2006).

FCTC is within the historic range of the Federally endangered rusty patched bumble bee (*Bombus affinis*, state special concern; G2, SH) and the current ranges of three state special concern species: black-and-gold bumble bee (*B. auricomus*; G5, S2), American bumble bee (*B. pensylvanicus*; G3G4, S1), and Sanderson's bumble bee (*B. sandersoni*; G5, S2S3). None of these species have been historically documented at FCTC, with the exception of a historical collection of American bumble bee from 1963 (MNFI 2021). While these species were our primary targets, the goal of bumble bee surveys was to collect data on all common and rare bumble bee species. FCTC is predominately forested but contains many open habitats with ample floral resources that may support common and rare bumble bees. As generalist foragers, bumble bees do not require specific species of flowering plants, however, populations are generally stronger in habitats that provide diverse and consistently abundant floral resources (Wood et al. 2019).

Surveys for bumble bees have not previously been conducted at FCTC. We identified suitable habitat at FCTC by examining aerial imagery and referencing previous natural community surveys (e.g., Cohen et al. 2009) to identify herbaceous-dominated habitat that had a high likelihood of containing floral resources.

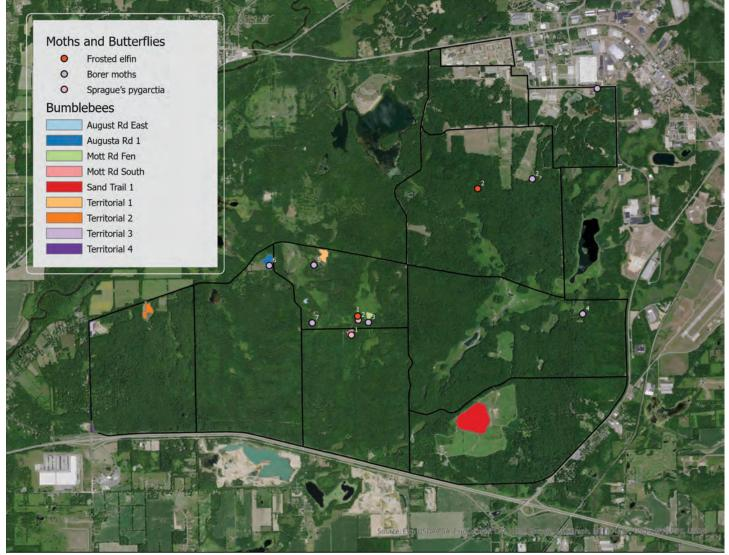


Figure 11. Sampling locations for moths, butterflies, and bumblees. Sampling location for *Flexamia reflexa* in TA 2 (Photo 49) not shown here.



Photo 49. Survey location for *Flexamia reflexa* in TA 2.

Site visits were made prior to surveys to assess the quality of the floral habitat at each location. We then selected 10 survey locations for bumble bee surveys (Figure 11, Table C1). Each site was surveyed by conducting a 30-minute meander walk, focusing survey efforts where floral resources were most abundant, and were surveyed 1-3 in both 2019 and 2020. Bumble bees were collected using an aerial net, placed in a plastic vial, and held until the end of the 30-minute survey. For each bee, we recorded the date, site, species, and the plant species from which it was collected. All bees were then released unless a voucher specimen was needed to confirm identification in the lab.

<u>A leafhopper (*Flexamia reflexa*)</u>

Globally not ranked (GNR); Critically imperiled (S1) and listed as Special Concern (SC) in Michigan

Flexamia reflexa is a rare leafhopper that is found in habitat supporting its host plant, Indian grass (Sorghastrum nutans). Indian grass, and therefore this leafhopper, may be found in prairies, prairie fens, rights-of-way, and savannas. One EO of this leafhopper species was last observed in 1994 (EOID 14424) at FCTC in prairie habitat in the extreme northeast corner of TA2 (Figure 1, Photo 49). This site was partially destroyed by the construction of the Navy Operational Support Center in 2012. We did not find Indian grass in this area, however we conducted sweep netting here in prairie habitat dominated by big and little bluestem (Andropogon gerardii and Schizachyrium scoparium) on August 15, 2019. We used a standard insect sweep net, collected all plant material and insects, transferred to plastic bags,

placed them in coolers. We processed the bags in the lab, sorting all insects from plant materials prior to identifying insects under 10-20x magnification.

Frosted elfin (Callophyrs irus)

Globally imperiled to vulnerable (G2G3); Imperiled to vulnerable (S2S3) and listed as Threatened (T) in Michigan

Frosted elfin is a rare Lycaenid butterfly found throughout the eastern United States. This species has undergone significant range reduction in Michigan in recent decades (Gehring 2006). Michigan populations are concentrated in the southwestern portion of the state and often co-occur with the Karner blue butterfly (Lycaeides melissa samuelis, state threatened and federally endangered) and the Persius duskywing (Erynnis persius persius, state threatened), as they share the host plant wild lupine (Lupinus perennis). The frosted elfin also feeds on wild indigo (Baptisia *tinctoria*) where it occurs in suitable habitat, although wild indigo has never been documented at FCTC. Frosted elfin is found in open habitats such as oak savannas, oak-pine barrens, openings within oak and pine forests, and forest edges - which are maintained by fire or sometimes incidentally through anthropogenic disturbances other than fire (Nielsen 1999, Glassberg 1999). In Michigan, frosted elfin has one flight in spring, typically from the first week of May through the first week of June (Gehring 2006).

We surveyed for the frosted elfin three times during



Photo 50. Frosted elfin in oak-pine barrens, Allegan State Game Area.

the flight season in 2019 (May 14, 16, 23) after verifying that the species' flight had begun at nearby known occupied sites (Allegan State Game Area, Allegan County, Michigan; May 14, 2019). There are no records of this rare butterfly at FCTC, despite the presence of its host plant in appropriate habitat. We conducted meander surveys in suitable habitat where lupine grows. Lupine has historically been found in four locations at FCTC, however only two populations are currently large enough to potentially support lupine feeders such as the frosted elfin, so we focused surveys in these two locations in TA7 and TA9 (Figure 11, Table C1). We also concurrently surveyed for the presence of frequently co-occuring rare lepidopterans, Karner blue and Persius duskywing.

Borer moths (Papaipema spp.)

Borer moths in the genus *Papaipema* are nocturnal owlets in the family Noctuidae. Adults lay their eggs on or near larval host plants in the late summer and early fall. Upon emergence, caterpillars bore into the roots, rhizomes, and stems of their host plant, where they forage on plant material until they pupate in summer and emerge later in the same year (Cuthrell 1999). Many borer moths are specialist feeders, relying on native plant species found in high-quality natural areas, such as wet and dry prairies. Habitat destruction or degradation has reduced host plant abundance across historic species' ranges, which has led to decreases in the numbers of associated borer moths. Host plants for the regal fern borer moth (Papaipema speciosissima, state special concern; G3, S3), the blazing star borer moth (P. beeriana, state special concern; G2G3, S2), Culver's root borer (P. sciata, state special concern; G3, S3) occur at FCTC - regal fern (Osmunda regalis), rough blazing star (Liatris aspera), and Culver's root (Veronicastrum virginicum), respectively. Prior surveys for P. beeriana and P. sciata, but not P. speciosissima, have been conducted at FCTC, although no rare borer moths in the genus Papaipema were documented during these surveys (Cohen et al. 2009). We conducted surveys for *P. beeriana* and *P. speciosissima* during this study, identifying seven locations for these surveys at FCTC (one for P. speciosissima - site 3 or Mott Rd Fen - and six for *P. beeriana*) (Figure 11, Table C1). We did not conduct surveys for *P. sciata* during this study because populations of the host plant Culver's root were too few, widely scattered, and comprised of too few individuals. Blacklight surveys for borer moths were




Photo 51. Borer moths: *Papaipema beeriana* (top), *P. sciata* (middle), and *P. speciosissima* (bottom).

conducted during mid-September and early October. See below under Sprague's pygarctia for detailed blacklight sampling methods.

Sprague's pygarctia (Pygarctia spraguei)

Globally secure (G5); Imperiled to vulnerable (S2S3) and listed as Special Concern (SC) in Michigan

Sprague's pygarctia is a moth in the family Erebidae that uses flowering spurge (*Euphorbia corollata*) as a host plant (Photo 52). Larvae feed on the leaves and stems in the spring, while adults can be observed late May through the first week of August. It is restricted primarily to openings in oak barrens and oak-pine



Photo 52. Flowering spurge (white flowers), the host plant for Sprague's pygarctia.

barrens in Michigan. Across its geographic range, it has been found associated with prairie and savanna, as well as managed areas such as low intensity fields and right-of-way lines. FCTC has one historic occurrence (EOID 10138), last observed in 1994 in a field in north-central TA5 near Mott Road. We conducted blacklight surveys for Sprague's pygarctia in two locations during June 2019 (Table C1). Additionally, we conducted larval searches on flowering spurge at two locations, one at the site of the existing EO, and one north across Mott Road in TA7 at a degraded oak barrens remnant, on August 15, 2019 (Table C1). Surveys were conducted for six hours and involved checking stems for damage associated with larval herbivory.

All moth surveys were conducted via blacklight, which consisted of a 2 m² metal conduit frame supporting a large white sheet that was used as a collecting surface (Photo 53). For the light attractant we used standard mercury-vapor and UV lights powered by a portable generator. Moths attracted to the lights were collected directly off the sheet or the ground near the sheet. The setup was placed with larval hostplants on all sides to maximize the likelihood of attracting adults (Figure/Photo 1). All moth surveys were conducted on nights with low wind, no precipitation, and generally high humidity levels (usually 70% or greater). For *Papaipema* spp., we conducted surveys in mid-September to early October between 8:00pm and 1:00am with temperatures between 9°C and 18°C. For Sprague's pygarctia, we conducted surveys in mid-June between 9:00pm and 2:00am with temperatures ranging from 20°C to 23°F.



Photo 53. Blacklighting for moths in Mott Road Fen.

RESULTS AND DISCUSSION

Snails, mussels & fish

See Appendix C for select photos of snails, mussels, and fish observed.

Watercress snail (Fontigens nickliniana)

We documented watercress snails at six of the nine sites surveyed, including all three existing EOs. (Tables 8 and 9, Figure 9). Live watercress snails were located on stems and leaves of watercress but were most abundant in the tiny mud and silt flats under and around watercress plants (approximately 1 m² area around plants). The watercress snails documented in these surveys update 3 EOs, last documented in 1994 or 1995, and expand the known geographic extent of each EO as well (Table 8). These findings also expand the known geographic extent of each three previously known occurrences. We did not find snails at the location of a known occurrence in South Mott Road Fen, likely because of the construction of a relatively recent beaver dam, which has flooded suitable habitat.

We also documented 9 other aquatic and 5 terrestrial snail species during surveys for watercress snails, as well as incidentally when conducting other surveys (Tables 9, 10). These additional observations all represent common species. Since survey methods for this project were designed to target watercress snails it is likely the full diversity of terrestrial and aquatic snails at these sites was not detected. It is likely the watercress snail populations extend upstream and downstream of the locations they were found, and there are additional potential sites not surveyed in the scope of this project. Additional watercress snail surveys would allow the true geographic extent of the species in FCTC to be determined and documented. While this snail is considered a species of special concern in Michigan, its actual status may be much less secure. Its range in the state is restricted mainly to southwest Michigan and it has only been recorded in three counties since 2000 (MNFI 2021). The occurrences documented in these surveys are the first in Kalamazoo County in 24 years. Due to relatively high abundance of watercress snail habitat, FCTC may be one of a few strongholds for the species in Michigan. Additional surveys would allow for a more accurate assessment of the species' status in Michigan and help provide information needed to guide management efforts at the local and state level before it becomes threatened or endangered.

Table 9. Snalls documented during watercress snail surveys. See Figure 9 for locations, Appendix C for photos.

		Survey Site								
Scientific Name	Common Name	Α	B	С	D	Ē	F	G	H	I
Aquat	Aquatic Snails									
Campeloma decisum	Pointed campeloma					x				х
Elimia livescens Fontigens	Liver elimia					x				x
nickliniana	Watercress snail	х		х	х		х	х	х	
Fossaria exigua	Graceful fossaria						х		х	
Fossaria obrussa	Golden fossaria							x		
Gyraulus deflectus	Flexed gyro							x	х	
Helisoma anceps	Two-ridge rams-horn					х		х	х	х
Physella acuta	Pewter physa			Х			х	х	х	
Planorbella trivolvis Planorbella	Marsh rams-horn					X			x	
campanulata	Bellmouth rams-horn								х	х
	rial Snails									
Anguispira alternata	Flamed tigersnail									x
Cochlicopa lubrica	Glossy pillar						x			
Mesodon thyroidus	White-lip globe								х	x
Oxyloma retusum Webbhelix	Blunt ambersnail			х						
multilineata	Striped whitelip			х			х			

Watercress snails require the cool wet environment of small headwater streams and seeps to survive. The natural canopy cover, vegetation, and hydrology, surrounding these areas regulates the temperature and moisture within levels this species has adapted to live. Shade from the tree canopy and hydrology (groundwater upwelling) of the seeps and headwater streams are critical habitat components. Maintaining the seeps and streams, and as large a buffer around them as possible unaltered will maximize the chances these watercress snail populations will persist. Snail species can be impacted by herbicides, heavy metals, and other toxins. Invasive plants that may outcompete watercress and change the vegetative structure of the snail's microhabitats should be controlled. For example purple loosestrife (Lythrum salicaria) and narrow-leaved cattail (Typha angustifolia) occur near seeps with watercress and watercress snails in Mott Road Whitman Lake, and Territorial Road Fens. However, care should be taken to avoid exposing snails to herbicide when conducting control efforts.

<u>Slippershell (Alasmidonta viridis)</u>

No live mussels were observed at the four sites surveyed during this study. However, shells of Wabash pigtoe (Fusconaia flava) and cylindrical papershell (Anodontoides ferrussacianus) were found in a brief visual survey of the outlet stream of Whitman Lake (site 4 in Table C1). We found no mussels while visually surveying the stream reach between site 2 and site 3 when walking between sites. Aquatic snails were noted as incidental finds at all four sites and unidentified sphaeriid clams were found at sites 2 and 3, indicating generally suitable conditions for mollusks. Largemouth bass (Micropterus salmoides), which can serve as a host for many mussel species, were seen at site 2. Additionally, giant floater (Pyganodon grandis) was found during aquatic plant surveys of Lawler Pond. All three of these mussel species are relatively common and are native to Michigan.

Most native mussel species are found in medium to large rivers, habitats that are lacking at FCTC, rather than the small headwater streams that are frequent at FCTC. The slippershell is found almost exclusively in the latter and has one of the strongest associations to headwater habitats of any freshwater mussel species (Carman 2002). Other mussels that can sometimes occur in smaller streams, in addition to the Wabash pigtoe and cylindrical papershell that we observed, include creek heelsplitter (Lasmigona compressa, state special concern) and spike (Eurynia dilatata). Given the available habitat at FCTC it is expected that the mussel fauna would be restricted to these species, but it is somewhat surprising that no live specimens of any species were observed. Physical stream habitat and water chemistry at mussel survey sites was generally suitable for mussels (Table C2), so these do not appear to be a limiting factor for their presence. Given that empty shells of Wabash pigtoe and cylindrical papershell were observed at the outlet of Whitman Lake, future surveys downstream of where these shells were found could reveal live populations of these or additional species, including the state-listed slippershell and creek heelsplitter.

Pugnose shiner (Notropis anogenus)

We documented six fish species during minnow trap surveys (Table 10, Figure 9). No pugnose shiners were confirmed, however underwater photographs taken during visual surveys revealed a group of fish in Platform Lake that closely resembled pugnose shiner. Identification was not conclusive based on the photos. We documented numerous red-bellied dace (*Phoxinus eos*) in Platform Lake, along with one brook stickleback (Culaea inconstans). Vlug Lake was dominated by pumpkinseed (Lepomis gibbosus). Lawler Lake was dominated by largemouth bass (Micropterus salmoides) and bluegill (Lepomis machrochirus). We documented only largemouth bass in Whitman Lake, many of which were of an older and larger size class. These were not captured in traps but were detected and identified visually. Traps were checked, reset, and left overnight in Whitman Lake, but no fish were captured. No fish other than largemouth bass were seen in visual surveys in Whitman Lake. The dominance of largemouth bass in Lawler Lake and Whitman Lake may be excluding smaller prey fish like pugnose minnow. The establishment of a large red-bellied dace population in Platform Lake, also a smaller prey fish, is likely attributable to the lack of largemouth bass. This suggests the potential for pugnose shiner to occur in Platform Lake. No fish mortality occurred during the surveys.

			Lawler	Whitman	Platform
Scientific Name	Common Name	Vlug Lake	Lake	Lake	Lake
F	lish				
Culaea inconstans	Brook stickleback				Х
Esox americanus vermiculatu	s Grass Pickerel	Х			
Lepomis gibbosus	Pumpkinseed	х			
Lepomis macrochirus	Bluegill		Х		
Micropterus salmoides	Largemouth bass		Х	Х	
Phoxinus eos	Northern red-belly dace				Х
Aquat	ic Snails				
Campeloma decisum	Pointed campeloma			x*	
Elimia livescens	Liver elimia			x*	
Helisoma anceps	Two-ridge rams-horn			x*	Х
Physella acuta	Pewter physa			x*	Х
Planorbella trivolvis	Marsh rams-horn	х		x*	Х
Planorbella campanulata	Bellmouth rams-horn	х	Х		Х
Terrest	rial Snails				
Webbhelix multilineata	Striped whitelip		Х		
Mu	issels				
Anodontoides ferrussacianus	Cylindrical papershell			x*	
Fusconaia flava	Wabash pigtoe			X*	
Pyganodon grandis	Giant floater		Х		
Fingern	ail Clams				
Sphaeriidae	Unidentified fingernail clams	Х		x*	

 Table 10. Fish, snails, and mussels documented during slippershel and pugnose shiner surveys. See Figure 9 for locations, Appendix C for photos.

 Lowler
 Whitman

* incidental finds in outlet stream



Photo 54. An example of a set baited minnow trap in Vlug Lake.

Amphibians and reptiles (Herpetofauna)

Eastern massasauga rattlesnake (Sistrurus catenatus)

No eastern massasauga rattlesnakes were documented during surveys in FCTC in 2018 or 2021, despite

over 280 person-hours and over 143 person-hours of searching, respectively. High-quality eastern massasauga habitat, based on vegetation type and structure, appears to be present in four of the seven priority areas that were surveyed in 2018 and 2021, Whitman Lake Fen North A, Whitman Lake Fen South A, Mott Road Fen North A, and Territorial Road Wetland South (Figure 10). Patches of high-quality massasauga habitat also appear to occur in Whitman Lake Fen North B, Whitman Lake Fen South B, Mott Road Fen North B, and Mott Road Fen South (at least in 2018 prior to flooding by beavers). In 2018, Whitman Lake Fen South A and Mott Road Fen North A and B were surveyed three to four times, but Whitman Lake Fen North A was surveyed once. This area was surveyed several times in 2017 but with only 1-2 surveyors during each visit. Additionally, Mott Road Fen North A and B and Territorial Road Wetland South had been burned for habitat management just prior to massasauga surveys in 2018. While reduced vegetative cover in the recently burned areas may have made it easier to see animals on the surface, massasaugas may not have been active or basking in the recently burned areas or may have moved to areas with more protective ground cover. In 2021, we were able to survey Whitman Lake Fen South A, Mott Road Fen North A, Whitman Lake Fen North A, and Territorial Road Wetland South three or four times over the course of two days with survey teams of 4-8 people, resulting in between 21 and 40 person-hours of surveys in each of these units. Additionally, in 2021, none of these areas had been burned immediately prior to the surveys. In 2018, Mott Road Fen South and Territorial Road Wetland North contained suitable habitat for massasaugas, but the available habitat

Table 11. Herpetofauna documented during eastern massasauga surveys. See Figure 10 for locations.

Scientific Name	Common name	Year	Territorial Rd North	Territorial Rd South		Mott Road Fen South		Whitman Lake Fen South A
Sistrurus	Eastern	2018	0	0	0	0	0	0
catenatus	massasauga	2021	0	0	0	0	0	0
Terrapene carolina	Eastern box	2018	0	7-8	13	1	1	3
carolina	turtle	2021	0	4	0	0	1	1
Emydoidea	Blanding's	2018	0	1	1	0	1	0
blandingii	turtle	2021	0	0	0	0	0	0
Lithobates	Pickerel frog	2018	0	Several	1	0	1	Several
palustris	r ickeiel nog	2021	0	0	1	0	0	6

was smaller and shrub densities were higher, which likely resulted in limited basking opportunities for snakes and reduced their detectability (Lee and Legge 2000). In 2021, Mott Road Fen South was flooded due to a beaver dam and could not be surveyed, and a large portion of Territorial Road Wetland North was very dense with shrubs and/or very wet and was very difficult to survey.

Although suitable habitat for eastern massasaugas is available, surveys to date have not documented this species at FCTC (Legge et al. 1995, Tobin 2005, Tobin 2016). This is particularly puzzling given two reports of massasaugas in the FCRA within the last 15 years (MNFI 2021). Given the cryptic nature of eastern massasaugas, Casper et al. (2001) recommended a minimum of forty person hours of surveys distributed over a standard field season (April-October) before determining that massasaugas are absent from a given site. Most of these survey hours should be expended in two time-windows reflecting presumed maximum activity levels of the massasauga, spring emergence and mid- to late summer basking (Casper et al. 2001). Massasauga populations can persist at low densities for long periods of time and can be very difficult to detect at low densities (Casper et al. 2001). As a result, Casper et al. (2001) recommend that continuing negative results after five survey years (with a minimum effort of 40 person hours per year, appropriately spread throughout the field season of April-October) should be interpreted to mean that the population is "of questionable viability" or "potentially extirpated." Further recommendations at that stage suggest convening a panel of experts to assess habitat quality and identify additional factors that may be contribute to species absence or population declines (such as poaching), and assessment and implementation of appropriate habitat improvement actions, with continuing periodic surveys to detect response to habitat improvements (Casper et al. 2001). Continuing negative results after ten survey years should be interpreted to mean that the population can be considered "extirpated for management purposes", and that no management response is recommended (Casper et al. 2001). Continuing negative results after fifteen survey years should be reviewed by a panel of experts to make final determination of species absence or permanent population extirpation (Casper et al. 2001).

While significant survey effort to document eastern massasaugas at FCTC has been conducted for over 15 years, the minimum of 40 person hours of surveys recommended by Casper (2001) may not have been conducted within all areas of suitable habitat each year. Prior to the 2018 and 2021 surveys reported here, surveys were generally conducted by one or two observers, which may reduce detectability of this cryptic snake. However, additional natural features surveys and research have been conducted within the massasauga survey sites by qualified scientists, with no confirmed reports of the species. The blitzstyle surveys in 2018 and 2021 were conducted in mid-late May during appropriate survey conditions. Blitz-style surveys have been implemented at several known massasauga populations in Michigan and have been successful at documenting large numbers of massasaugas at occupied sites (Bradke et al. 2018a and 2018b, Hileman et al. 2018, Lee 2020). Based on the long history of surveys for massasauga rattlesnakes and in potential habitat, it is likely that eastern massasaugas do not occur within FCTC. If they do, they occur at extremely low densities or may be transient individuals from FCRA. Although the massasauga reports from FCRA were provided by sources familiar with massasaugas, these reports have not been verified with photo documentation or by a species expert (MNFI 2021). Additional surveys should be conducted in FCRA to confirm the presence and extent of the distribution of massasaugas within FCRA and adjacent areas with suitable habitat.

Other herpetofauna

We documented several rare herptile species during massasauga surveys in 2018 and 2021 including 30 eastern box turtles in five sites, three Blanding's turtles in three sites, and several pickerel frogs (Photo 57) in four sites (Figure 10, Table C1). Additionally, an eastern box turtle (Photo 55) and two Blanding's turtle (Photo 56) were encountered during ecological and botanical surveys in 2020 and 2021. These observations represent updates of previously documented occurrences of each of these species, often expanding the known extent of these occurrences by identifying specific sites or adding additional sites (Table 8; MNFI 2021). Given the number and distribution of observations and extended history of occurrence (i.e., 15-46 years) of these species within FCTC (MNFI 2021), long-lived nature of eastern box turtles and Blanding's turtles (i.e., typically at least



Photo 55. Eastern box turtle.

40-50 years; Harding and Mifsud 2017), extensive available habitat for these species, and protected nature of FCTC and adjacent state recreation area, populations of these three rare species within FCTC have been estimated to have excellent to good viability (Table 8; MNFI 2021). The box turtle population at FCTC which includes box turtles within the Fort Custer State Recreation Area and other adjacent areas is particularly significant. However, the box turtle, Blanding's turtle and pickerel frog populations at FCTC continue to face threats to long-term persistence or viability (see below). Three previously documented EOs for Blanchard's cricket frogs (Acris blanchardi, state threatened) were not surveyed nor reconfirmed during this study (Table 8). These were all last observed in 1994 in TA8, directly south of Territorial Road between Whitman Lake and Territorial Road Fens (EOID 11297), in Bullfrog Marsh (EOID 12647), and in a marsh due east of Perimeter Road Bog (EOID 23896). However, the Michigan Herp Atlas has reports of Blanchard's cricket frogs occurring in other parts of FCTC in TA2, TA4, TA5, and TA7 from 2004 to 2016 (Michigan Herp Atlas 2019, MNFI 2021).

There are many potential threats to rare herptile species, although these threats have not been systematically assessed at FCTC. Potential threats include: 1) habitat loss and degradation through vegetative succession, invasion by non-native plant species, and hydrological alterations, particularly loss and degradation of suitable nesting habitat for turtles that are safe from predators; 2) direct mortality or other adverse impacts to health or fitness of adults or juveniles due to roads, land use and land management activities (e.g., training activities, prescribed



Photo 56. Blanding's turtle.

fire, forest management activities), and chemical contaminants; 3) lack of population recruitment due to nest predation; and 4) climate change. These threats have been documented in other populations of these species, particularly the eastern box turtle and Blanding's turtle (Hyde 1999, Lee 1999, Congdon and Keinath 2006, Compton 2007, Gibson 2009, Erb 2012, Willey and Jones 2014, Harding and Mifsud 2017, Melvin 2017, Laarman et al. 2018), and have been documented or may be occurring within the populations of these species in FCTC. For long-lived species characterized by late sexual maturity and low reproductive success such as the eastern box turtle and Blanding's turtle, populations of these species are extremely vulnerable to increases in adult and, to a lesser degree, juvenile mortality rates (Congdon et al. 1993, Erb 2011). Studies on box turtle and Blanding's turtle population dynamics suggest that high levels of reproduction, high adult population densities and low adult mortality are needed to ensure viability (Congdon et al. 1993, Doroff and Keith 1990, Hall et al. 1999). The threats noted above should be examined and addressed, and population recruitment should be examined and addressed. Pickerel frogs and Blanchard's cricket frogs appear to prefer clean and cool water, may be intolerant of pollution, and may be particularly sensitive to chemical contamination in aquatic and wetland habitats (Lee et al. 2000, Harding and Mifsud 2017). Disease (e.g., Chytridiomycosis in frogs, ranavirus in turtles and amphibians) and illegal collection or poaching of turtles are additional threats that could impact populations of these species (e.g., eastern box turtles; Erb 2012) and should be monitored within FCTC.



Photo 57. Pickerel frog.

Additional, non-listed species observed during this study include northern leopard frogs (Lithobates pipiens), eastern American toads (Anaxyrus americanus americanus), American bullfrogs (Lithobates catesbeianus), green frogs (Lithobates clamitans), spring peepers (Pseudacris crucifer), wood frogs (Lithobates sylvaticus), eastern garter snakes (Thamnophis sirtalis sirtalis), eastern hog-nosed snakes (Heterodon patirhinos), northern watersnakes (Nerodia sipedon sipedon), northern ribbonsnakes, DeKay's brown snakes (Storeria dekayi), an eastern milksnake (Lampropeltis triangulum), blue racers (Coluber constrictor foxii), spiny softshell turtles (Apalone spinifera) and snapping turtles (Chelydra serpentina). The northern ribbonsnake and blue racer have been identified as species of greatest conservation need in Michigan's Wildlife Action Plan (Derosier et al. 2015).

Insects

Bumble bees (Bombus spp.)

In 2019 and 2020, we conducted 37 bumble bee surveys at ten locations. During these surveys we recorded 698 bumble bees, representing seven species (Table 12), including the black-and-gold bumble bee (Photo 58), a species that had not previously been documented at FCTC (Table 8). We recorded the black-and-gold bumble bee five times during this study, comprising two new EOs, including one near Mott Road Fen north of Mott Road (EOID 23639), and one distributed among two fields along Territorial Road (Territorial Road 2 and 3 in Table C1) in the north of TA3 (EOID 23638). As generalist foragers, bumble bees will visit diverse assemblage of flowering plants throughout their flight duration



Photo 58. Black-and-gold bumble bee.

from May to October. Therefore, it is crucial that a variety of pollen and nectar species are available for their entire flight season for forage to support colony growth and reproduction. Many restoration and conservation programs that target high-quality natural communities such as wet and dry prairies will likely benefit numerous species of bumble bees. During the late spring, foragers rely heavily on flowering shrubs and trees associated with forest edges, while in the summer, they rely more heavily on herbaceously dominated species growing in open areas. At FCTC, these areas generally contain a mix of non-native and native flowering species such as wild bergamot (Monarda fistulosa), spotted knapweed (Centaurea stoebe), goldenrods (Solidago spp.), and clovers (Trifolium spp.). Application of herbicides should be limited and are discouraged in areas that are occupied by rare bumblebee species. Application of such chemicals should be limited and are discouraged in areas that are occupied by rare species. Any activity the reduces the availability of flowering plants will likely harm populations of bumble bees. Reduced mowing, removal of shrubby invasive species, and targeted restoration that includes forbs can all benefit bumble bees. Given the presence of the black-andgold bumble bee, habitat management should focus on areas occupied by this rare species. Additional surveys are needed to determine the full extent of this species (and presence of other rare bumble bee species). See Rowe 2020 for a comprehensive report on this portion of the study.

<u>A leafhopper (*Flexamia reflexa*)</u>

No *Flexamia* species or other rare insects were observed during our sweepnet surveys of historically occupied habitat. This negative survey result is

Table 11. Bumbless observed during surveys in 2019-2020. See Figure 11 for locations

Scientific Name	Common Name	Year # ob	served
Bombus auricomus	Disak and cold humble has	2019	4
Bombus auricomus	Black-and-gold bumble bee	2020	1
Bomhus himaculatus	True anothed humble has	2019	82
Bombus bimaculalus	Two-spotted bumble bee	2020	39
D	Townson and the bound to be	2019	11
Bombus citrinus	Lemon cuckoo bumble bee	2020	13
Derechaus Comider	Valler, humble hee	2019	8
Bombus fervidus	Yellow bumble bee	2020	16
Danshara ania ang allia	Brown-belted bumble bee	2019	68
Bombus griseocollis	Brown-bened bumble bee	2020	11
D i	Common costom bumble boo	2019	242
Bombus impatiens	Common eastern bumble bee	2020	121
D	Helf block burghle bee	2019	34
Bombus vagans	Half-black bumble bee	2020	48
	Totals:	2019	449
		2020	249

not surprising, given the absence of its host plant, Indian grass, from the survey site, and the significant reduction in habitat area due to the construction of the Navy Operational Support Center. This leafhopper species may still occur at the survey site at low density or elsewhere at FCTC in habitats that support Indian grass. Additional surveys are recommended for this species where the host plants are abundant (see *Future Steps*, below).

Frosted elfin (Callophyrs irus)

No frosted elfin, nor other rare butterflies, were documented during our surveys. Previous investigations have also failed to find these rare butterfly species (Cohen et al. 2009, Cole-Wick 2018). Extant wild lupine populations at FCTC occur in degraded oak-barrens and openings in dry southern forest, however lupine has declined in recent years due to increasing canopy cover and understory encroachment of early successional woody species, in particular the clonal tree sassafras (Sassafras albidum). Additionally, we were unable to locate historical lupine populations in TA8. Prescribed fire and mechanical removal of early successional plants that outcompete wild lupine is likely necessary to ensure its continued presence at these sites. Due the lack of occurrences of frosted elfin, despite many years of searching, we do not recommend further surveys for this species.

Borer moths (Papaipema spp.)

We documented 24 individuals of *Papaipema* moths during surveys in 2019 and 13 individuals in 2020 (Table 13). We did not observe regal fern borer

moth (P. speciosissima) nor blazing star borer moth (P. beeriana), however, we did document a new occurrence of golden borer (P. cerina, state special concern, EOID 23849) at Mott Road Fen North (Photo 59). The golden borer relies on its host plants: lilies (Lilium michiganense and likely others), May-apple (Podophyllum peltatum), bottlebrush grass (Elymus *hystrix*), and dark green bulrush (*Scirpus atrovirens*) and the primary habitat with which this borer is associated is dry-mesic forests and hydric grasslands (Rare Species Explorer 2021). However, it has been discovered in other habitats across its geographic range. Little is known about this species' ecology and the occurrence at FCTC is one of five in Michigan. We recommend further surveys to determine the extent of this species at FCTC.

In general, rare *Papaipema* moths occupy a variety of habitats, depending on host plant location. While their populations tend to be strongly associated with high-quality natural communities, observations occur in other areas, both natural and managed. Since most species are tied to specific host plants, ensuring that populations of these are hosts are abundant is crucial. Managing habitats in a way that encourages new growth is ideal. At FCTC, the primary habitats containing host plants for rare Papaipema spp. include dry mesic southern forest, prairie fen, and oak barrens, but also include managed fields that contain prairie host plant species such as rough blazing star. It is recommended that the survey locations in this study be a starting point for conservation of existing host plant populations. Then, habitat restoration at FCTC should be prioritized in dry-mesic southern forests, emergent marshes, oak openings, and prairie fens. Since populations of rare borer moths at FCTC are small, beginning a management program is imperative to their recovery and conservation.



Photo 59. Golden borer moth.

<u>Sprague's pygarctia (Pygarctia spraguei)</u>

We did not observe Sprague's pygarctia during surveys in 2019 nor did we find evidence of larval herbivory at either survey site. However, populations of the host plant flowering spurge are still abundant at survey locations, and in multiple open fields at FCTC. Management recommendations for this species are the same as that of the frosted elfin, as they share habitat at FCTC. Prescribed burning with ample refugia will benefit this species. Additional surveys are recommended for this species where host plants are abundant (see *Future Steps*, below).

		2019 Surveys					2020 Surveys						
Scientific	Common	Denso		Mott Rd			Territorial	Augusta	Mott Rd	Total			
Name	Name	Rd	Rd	Fen	Brady	2019	Rd	Rd	West	2020			
D 1 . 1.	Umbeliffer	0			0	•	0	0	0	0			
P. birdi	borer	0	1	1	0	2	0	0	0	0			
Р.	Burdock												
cataphracta	borer	0	0	0	1	1	0	0	1	1			
	Golden												
P. cerina (SC)	borer	0	0	1	0	1	0	0	0	0			
	Ironweed												
P. cerussata	borer	0	0	0	0	0	0	0	1	1			
	Joe-pye												
P. eupatorii	weed borer	0	0	2	0	2	0	0	0	0			
Р.													
impecuniosa	Aster borer	0	0	1	0	1	0	0	0	0			
1	Sensitive												
P. inquaesita	fern borer	1	0	8	4	13	1	0	9	10			
P. nebris	Stalk borer	0	2	0	0	2	0	0	1	1			
		č	-	÷	Ũ	-	~	č	-	-			
Р.	Turtle head												
nepheleptena	borer	0	0	1	1	2	0	0	0	0			
	Site totals:	1	3	14	6	24	1	0	12	13			

 Table 13. Borer moths observed during 2019-2020 surveys. See Figure 11 for locations.

Surveys conducted between 9/18-24/19 (Denso Rd, Range Rd, Mott Rd Fen, Hill Brady) and 9/14-23/20 (Territorial Rd, Augusta Rd, Mott Rd West)

GENERAL MANAGEMENT RECOMMENDATIONS

We suggest management recommendations with an adaptive management framework in mind. Adaptive management, to the extent possible, has explicit goals, although articulating specific goals is beyond the scope of this report. Each goal should have associated monitoring component to assess the effectiveness of management and allow for strategies to adapt to changing ecological conditions and new research. We suggest some key monitoring priorities in the next section.

Prescribed fire

The ongoing prescribed fire program at FCTC has yielded and will continue to yield many positive outcomes for biodiversity and ecosystem management, specifically because of the abundance of firedependent species and ecosystems. Plant species diversity is positively linked with fire in most of the natural communities occurring at FCTC, including the oak ecosystems (i.e., dry-mesic southern forest, dry southern forest, oak barrens) that dominate the landscape (Leach and Givnish 1999, Cohen 2001, Lee and Kost 2007, Ladwig et al. 2018). Many rare, fire-dependent species of oak ecosystems at FCTC have flourished in recent years. For example, the recent documentation of the plants upland boneset (Eupatorium sessilifolium), slender yellow flax (Linum virginianum), shining wedgegrass (Sphenopholis nitida), and pale avens (Geum avens) at FCTC is at



Photo 60. Prescribed fire in Training Area 6.

least in part attributable to fire (Cohen et al. 2009, *this study*). Restoration of the open understory structure through reductions in woody species density, combined with population-level effects including increased germination and viability, likely increased the size and detectability of these populations (Tester et al. 1989, Briggs et al. 2005, Peterson and Reich 2008). These fire effects not only benefit rare species but underpin the maintenance of understory plant diversity overall (Vander Yacht et al. 2017, Bassett et al. 2020). In a landscape that evolved with fire, conducting landscape-scale fires has also been beneficial, for example "softening" the transition between open ecosystems such as prairie fen and forested oak ecosystems. These ecotones support communities of species that may not be found in abundance in either adjacent community but thrive with intermediate light availability or soil moisture.

There will always be challenges with applying prescribed fire at FCTC. The response of problematic and invasive species to fire, articulated in Cohen et al. (2009) and long since acknowledge by managers at FCTC, continues to be an impediment to achieving management goals. The expansion of native, clonal woody species sassafras (Sassafras albidum) and staghorn and shining sumac (*Rhus typhina* and *R*. copallina) following fires confounds efforts to use fire to reduce woody species density and increasing light availability in prairie and barrens ecosystems. Areas threatened by encroachment of these clonal species include Mott Road Prairie (EOID 10017) and the degraded oak barrens to the east in TA7, Range 13 Oak Barrens (EOID 23951), a barrens opening in TA9 south of Reese Road and west of Armstrong Road, and occupied prairie vole (Microtus ochrogaster) habitat in TA7. We encourage continued experimentation with varied prescribed fire seasonality, specifically growing season burns. Supplementing prescribed fire with mechanical treatments, as was recently implemented at the Mott Road oak barrens site in TA7, will probably be an ongoing requirement in many areas. Some invasive species also increase in density or abundance in response to prescribed fire. For example, narrowleaved and hybrid cattail (Typha angustifolia and T. X glauca) invade high quality prairie fen and have been shown to spread rapidly from rhizomes following

Page-73 - Natural Features Inventory of Fort Custer Training Center 2018-2021



Photo 61. Transition from prairie fen (Whitman Lake Fen) in foreground, to dry-mesic southern forest (Whitman Lake Woods) in background.

initially reduced cover after prescribed fire (Bansal et al. 2019). Woody species like oriental bittersweet (*Celastrus orbiculatus*) may either resprout or respond with dense seedling recruitment after fire. Consider focused monitoring of these species after fire, in conjunction with existing fire response management conducted by KNC, to prioritize follow herbicide treatments and other management options.

Avoiding fire-sensitive areas and accommodating fire-sensitive species, particularly herptiles, may also be necessary. The Cemetery Complex Seeps (EOID 3093) and Ridge (EOID 8692) is a high-quality fire sensitive ecosystem complex surrounded by degraded, fire-dependent oak ecosystems. Allowing fires to extend into these areas in the past has potentially harmed rare species such as the state-threatened tree red mulberry (Morus rubra; Cohen et al. 2009), as well as the mesophytic ground layer (pers obs, T. Bassett). The reclassification of Cemetery Complex Ridge from dry-mesic southern forest to mesic southern forest emphasizes the fact that the natural disturbance regime in this forest community is not fire. Rather, excluding fire and allowing for regular windfall will allow for the long-term recruitment of mesophytic canopy tree species and maintain the most humous and leaf litter that the diverse mesophytic ground layer plant community relies on.

While prescribed fire enhances habitat for herptile species that utilize fire-dependent upland ecosystems, such as the eastern box turtle and Blanding's turtle, fire can also lead to mortality or otherwise adversely impact individuals and populations of these species if conducted during key stages of their active season (April-October) (Hyde 1999, Lee 1999). If prescribed fires need to occur during spring and early summer, it is recommended that prescribed fires avoid the early spring emergence period (April to mid-May) when turtles and other herptiles may be lethargic or less active after emerging from their winter hibernacula. Instead, fires should be conducted later in the spring or into the growing season when turtles are fully active and may be able to evade slow-moving flames or find suitable refugia during prescribed fires (Melvin 2017). These growing season burns may also be consistent with other goals, including reducing encroachment by clonal woody species (e.g., sassafras, sumac). Burning in early to mid-July to mid-August would reduce the potential for adversely impacting turtles, particularly in upland nesting habitats (Laarman et al. 2018). This avoids emergence, nesting season (mid-May to late June), and hatchling emergence (mid-August through October) (Melvin 2017, Laarman et al. 2018). If these seasons cannot be avoided, conducting slow-moving fires such as backburns is recommended so individuals have time to avoid fire, as well as dividing occupied habitat into multiple burn units and leaving at least

one burn unit unburned at a time to serve as refugia for turtles during fires.

Mesophication

The dominant land cover types at FCTC are oak ecosystems, primarily the natural community drymesic southern forest but including dry southern forest and oak barrens. Oak ecosystems throughout the eastern United States are undergoing a successional process called "mesophication" due to a century or more of fire-suppression (Nowacki and Abrams 2008). Understory tree composition in many oak ecosystems has shifted from fire-dependent but shadeintolerant oak and hickory species, to fire-sensitive and shade-tolerant species (e.g., maples, cherries) typical of mesic forests, with corresponding shifts in ground layer vegetation (Abrams 1992, Nowacki and Abrams 2008). The result is a growing "regeneration debt" in oak ecosystems, where oak seedling and sapling densities are insufficient to replace overstory oaks over the long term (Miller and McGill 2019, Vickers et al. 2019). In southern Michigan in particular, oak regeneration is limited by competition with mesophytic species such as red maple (Acer rubrum) and wild black cherry (Prunus serotina), particularly in more productive soils along ice-contact ridges and moraines, landforms that are prominent at FCTC (Iverson et al. 2008, Lee and Kost 2008). Browse pressure from white-tailed deer (Odocoileus *virginianus*) is another major limiting factor in oak




Photo 62. Maples in understory providing dense shade associated with mesophication.

regeneration (Rooney and Waller 2003, Dey 2014, McWilliams et al. 2018).

Despite the inextricable link between mesophication and fire suppression, fire alone is not sufficient for reversing its effects, except potentially in sites with droughty soils where oaks have a competitive edge (Brose et al. 2013, Bowles et al. 2017, Iverson et al.

2017, Bassett et al. 2020). Oak ecosystems undergoing mesophication are not able to sustain the fire intensity to cause mortality in all but the smallest stems of most species (generally, stems that are pole-sized, ~ 12 cm DBH, and above are not susceptible), including fire-sensitive species like red maple. Mesophication increases ground-level moisture levels and alters ground layer fuels, particularly through the build-up of humus, that limit the spread and intensity of fire and maintain conditions suitable for mesophytic species. With mesophication, ground layer conditions are characterized by a sparse ground layer and flat, matforming, and moisture-retaining leaf litter of maple and other mesophytic tree species (and an associated humus layer); in the absence of mesophication, the ground layer is characterized by a continuous, often graminoid-dominated herbaceous community and dry, flammable oak leaf litter. Overcoming mesophication requires a combination of prescribed fire with silviculture and small-scale understory management (Dey et al. 2017). Successful management for oak regeneration requires paying close attention to demography, targeting management to benefit key life history stages in oak species, emphasizing acorn, seedling, and sapling success during appropriate stages of the management process (Dey 2014). For example, opening the overstory to increase light availability in the ground layer will not be effective if a sufficient density of oak advance regeneration (e.g., saplings and older seedlings) is not available to take advantage of that light (Dey 2014). Approaches to reverse mesophication are well-studied in parts of the eastern United States, including Missouri (Dey 2014, Fan et al. 2015) and Pennsylvania (Brose et al. 2008), but not in Michigan. Adapting these approaches will require additional research.

Invasive species

The density and abundance of invasive species is in large part a legacy of the intersection between land use patterns and the movement of organisms by human cultures (Foley et al. 2005). This legacy can be hard to reverse, but understanding it is necessary for successful invasive species management. The recent decimation of ash (*Fraxinus* spp.) in southern Michigan and beyond with the spread of the emerald ash borer (*Agrilus planipennis*) is an example of a species whose impact is large and apparent, but because its introduction occurred only in the early 2000s, the extent of its impact is still not known. Other invasive species became established decades ago, and more gradually. Invasive plant species such as multiflora rose (*Rosa multiflora*) and autumn olive (*Elaeagnus umbellata*) were distributed and planted by conservation organizations and governmental agencies in the decades following WWII for soil conservation and wildlife benefits. Others are escapes from landscape plantings, including Japanese barberry (*Berberis thunbergii*), bush honeysuckles (*Lonicera* spp.), common privet (*Ligustrum vulgare*), common buckthorn (*Rhamnus cathartica*), and glossy buckthorn (*Frangula alnus*). The establishment and spread of these and other invasive species coincided with increasing rates of rural and suburban spawl in



Photo 63. Densely invaded post-agricultural forest in TA 8, with black locust (*Robinia psuedoacacia*) in canopy, and Japanese barberry (*Berberis thunbergii*) in understory.

the Midwestern United States following World War II, which heralded increased rates of habitat loss, degradation, and fragmentation (Radeloff et al. 2005).

This pattern is apparent at FCTC, where the abandonment of many former agriculture fields after WWII (likely due to low productivity in sandy soils and increased availability of food imports for troops) has resulted in regenerating forests with dense populations of these same invasive shrubs in the understory. Indeed, the dominant age of most forested stands that were in active agriculture in 1938, which was a large percentage of the land cover of FCTC, is generally between 70 and 80 years – placing their origin between 1940 and 1950 (Figure 2). Because these species are widespread at FCTC with likely robust seed banks, our recommendation is to focus on managing these species aggressively only in highquality natural communities (including, but not limited to EOs), reduce their density in areas adjacent to highquality natural communities, and avoid managing these species aggressively in degraded communities except for the goal of increasing connectivity between

high-quality patches of a natural community (Figures A2 and A3). The ongoing prescribed fire program will likely help to reduce the density of these species in degraded areas and reduce the dispersal of these species into high-quality areas.

Another priority for invasive species control is the early detection of new species and infestations, and a prudent management response when those species are detected (i.e., "early detection and rapid response" or EDRR; Pysek and Richardson 2010, Reaser 2020). One component of the response may include taking the time to study a potentially invasive species or the impact of that species on a particular ecosystem. However, monitoring for several known invasive plant species is recommended, specifically those that are known to occur in Kalamazoo, Calhoun, or adjacent counties; have been documented spreading in southern Michigan or adjacent areas of Indiana, Ohio, and Illinois; and for which habitat occurs at FCTC. When detected, the following species should be eradicated without delay: black and pale swallow-wort (Vincetoxicum nigrum and V. rossicum), Japanese stilt-grass (*Microstegium vimineum*), Chinese yam (Dioscorea oppositifolia), and mile-aminute weed (Persicaria perfoliata), and wild parsnip (Pastinaca sativa), primarily in upland habitats; fanwort (Cabomba caroliniana), hydrilla (Hydrilla verticillata), and flowering rush (Butomus umbellatus (flowering rush) in wetlands. The likelihood of these regional priority species invading FCTC habitats is high. A small population of black swallow-wort is established in TA2, and was observed along Vlug Road. Small, individual populations of Japanese stiltgrass and mile-a-minute weed have recently been documented and rapidly eradicated in in Kalamazoo and Calhoun counties, respectively.

The above list is by no means exhaustive – there are certainly additional species that should be a high priority for eradication if detected. There are also several fungal and viral pathogens and insect pests that should be the focus of monitoring and rapid response if detected: beech leaf disease (associated with the nematode *Litylenchus crenatae*), beech bark disease (caused by fungi *Neonectria faginata* and *Neonectria ditissima* and spread by beech scale insect, *Cryptococcus fagisuga*), sudden oak death (caused by fungus *Phytophthora ramorum*), and oak wilt (caused by the fungus *Ceratocystis*

fagacearum); and the insects Asian longhorned beetle (Anoplophora glabripennis) and spotted lanternfly (Lycorma delicatula). Oak wilt would be particularly damaging to the overall ecological integrity of FCTC. Best practices for avoiding oak wilt include avoiding injuring (including logging) oak trees from April through July. Tree-of-heaven (Ailanthus altissima), an invasive tree with several known established populations at FCTC, is the preferred host species for spotted lanternfly, which may also feed on both economically important, horticultural species and native species of crabapple (Malus spp.), cherry (Prunus spp.), and grape (Vitis spp.). Southern Michigan is at particularly high risk for invasion by spotted lanternfly, so controlling tree-of-heaven is vital to reduce the risk of invasion (Rowe et al. 2020).

Deer overabundance

High white-tailed deer (*Odocoileus virginianus*) densities generally degrade ecosystems and can be a barrier to management success (Rooney and Waller 2003, Cote et al. 2004). Through preferential browsing of tree seedlings and palatable understory herbs, high deer herbivory reduces understory plant diversity, altering herbaceous composition and limiting the recruitment of particular tree species to the canopy. Deer herbivory can also facilitate establishment and population growth of invasive species by reducing competition from native species and creating bare ground for seed establishment (Knight et al. 2009). At FCTC, the viability of rare plant species populations in particular are threatened by deer herbivory, for example upland boneset and show orchis (Galearis spectabilis) (Figure pic of EUPSES). The regeneration of oak ecosystems also appears to be impacted by deer herbivory on oak seedlings (Rooney and Waller 2003, Dey 2014, McWilliams et al. 2018). These impacts of deer overabundance may not be easily reversible if population growth in native plants is depressed for a long period, so efforts to reduce deer densities are urgent (Cote et al. 2004).

Depending on the density and longevity of deer overabundance, removing deer alone may result in noticeable benefits to the restoration of native herbaceous species (Kalisz et al. 2014). Managers can mediate the impacts of deer overabundance by increasing the resiliency of ecosystems as well as by directly reducing the density or abundance of deer. For example, managing large blocks of mature contiguous forest reduces the tendency for deer to congregate in that landscape, by reducing the density of low browse associated with clearcuts edge habitat. Large habitat patches also increase the resiliency and viability of plant populations, including understory herbs (MacArthur and Wilson 1967). The ideal deer density for canopy regeneration and thriving understory plant



Photo 64. Deer herbivory on forest understory herbs: (L ro R) smooth false foxglove (*Aureolaria flava*), richweed (*Collinsonia canadensis*) and state threatened upland boneset (*Eupatorium sessilifolium*).

populations requires focused research to determine but may be as low as 5-10 deer/km²(15-25/mi²) (Ristau et al. 2012, McWilliams et al. 2018). Antlerless hunts (i.e., hunting does rather than bucks) may be necessary to reduce population growth (Cote et al. 2004).

Biodiversity and water quality in aquatic habitats

Managing both uplands and wetlands to maximize water quality will be beneficial for a wide variety of aquatic and semi-aquatic fish, mussels, snails, herptiles, and plant species. Maintaining free flowing streams is essential to the long-term viability of mussel, fish, and other riverine species. Avoiding the creation of barriers to fish passage can allow for the migration of individuals to new habitats and the exchange of genes between populations. Since unionid mussels are reliant on fish hosts to transport them, barriers to fish movement are also barriers to mussel migration and gene flow among mussel populations. Gene flow among populations prevents negative impacts from inbreeding and genetic isolation of populations (Watters 1996, Haag 2012). Maintaining naturally vegetated buffers in uplands adjacent to wetland ecosystems, and in wetland ecosystems themselves, controls the flow, nutrient-



Photo 65. Maintaining wooded uplands protects water quality. Biodiversity in the moats on the borders of Longman Road Bogs (foreground) are protected by the ecological integrity of Whitman Lake Woods (background).

levels, and temperature of surface water into wetlands, streams, and ponds. Both naturally forested uplands and naturally vegetated wetlands can greatly benefit stream ecosystems and contribute to the long-term viability of native mussels, fish, and other species that are part of these systems. Riparian buffers regulate temperature through shade, contribute energy through the input of leaves, and create habitat for fish and aquatic macroinvertebrates with large woody debris. Many cyprinid fish, and pugnose shiners (Notropis anogenus) in particular, are intolerant of turbid water. Maintaining as much natural vegetation in the watershed as possible can help to minimize erosion, siltation, and turbidity that can negatively impact this species. Impervious surfaces like roads and parking lots contribute to flashiness (extreme changes in flow) of streams and rivers, which leads to increased erosion and turbidity in streams and lakes, reducing the density of aquatic vegetation. These overall reductions in both water quality and aquatic vegetation are likely to negatively impact several rare species, including the Blanding's turtle (Emydoidea blandingii) (Lee 1999) and Blanchard's cricket frog (Acris blanchardii) (Lee et al. 2000). Maintaining natural vegetation and reducing impervious surfaces also stabilizes groundwater hydrology that rare natural communities like prairie fen and rare plant species such as cutleaved water parsnip (Berula erecta) rely on.

FURTHER STEPS

We recommend expanded rare species surveys and long-term rare species and ecosystem monitoring. Rare species that would benefit from expand surveys include newly documented species, to better understand their abundance and distribution to inform management, and species for which suitable habitat exists but which have not previously been the focus of surveys. Long-term species and ecosystem monitoring is necessary for managers to gauge the effectiveness of management such as prescribed fire, silviculture, and invasive species management, and to know when and how to adapt management to changing conditions. FCTC has existing long-term monitoring programs, including the Range and Training Land Assessment implemented in 1998 and executed by Envirologic that utilizes a coarse vegetation monitoring protocol to track broad vegetation trends and Fire Effects Monitoring implemented in 2016 by the Kalamazoo Nature Center that specifically focuses on the response of species composition and vegetative structure to prescribed fire (INRMP 2020). Oak ecosystem issues and deer overabundance are two additional acute management priorities facing FCTC.

Rare insect surveys

Additional surveys for rare insects at FCTC are needed to better understand rare insect populations

and are likely to lead to the documentation of new EOs, specifically for bumblebees (Bombus spp.) and several species that rely on larval host species known to occur at FCTC. This study documented the presence of black-and-gold (Bombus auricomus) at FCTC, but their extent is poorly known. Ongoing survey work is needed to attain better population estimates and to better understand the ways in which bumble bees (particularly declining species) interact with their environments, including foraging preferences and nesting locations. The areas surveyed in 2019 and 2020 represent a small fraction of the overall area of FCTC and were completed during the time when bumble bee workers are most active (late June - late August). Future survey work should prioritize additional survey locations with abundant floral resources. These efforts should contain both spring and fall surveys when bumble bees may be foraging from plant species not blooming during the survey timeframe in this study. This would allow for a better representation of bumble bee diets at FCTC and help in the identification of additional floral resources used by bumble bees within the base. By identifying additional locations at FCTC with occurrences of atrisk bumble bee species, targeted habitat management plans can be developed to enhance season long foraging resource availability to fit the dietary needs of bumble bees and to increase the connectedness of utilized floral habitats. In addition to regularly monitoring of their populations and managing habitat, increasing nectar resources throughout FCTC and FCRA through expanded efforts to replace monocultures of invasive species such as spotted knapweed (Centaurea stoebe) with diverse, forb-rich native grassland plantings will help these and other bumblebee species.

Larval host species for several moths and other insects occur at FCTC, often at densities that may be sufficient to support viable populations of those insect species. We first documented golden borer moths (*Papaipema cerina*) during this study (EOID 23849), and additional populations may occur at FCTC in habitats supporting its likely larval host species, probably one of the lilies (*Lilium michiganense* and likely others), May-apple (*Podophyllum peltatum*), bottlebrush grass (*Elymus hystrix*), and dark green bulrush (*Scirpus atrovirens*). Conducting additional surveys in the same or nearby locations would help to better understand the status of the documented



Photo 66. Richweed (*Collinsonia canadensis*) is the larval host for astute stonewood borer (*Papaipema astuta*).

occurrences, and expanding surveys into other areas supporting the putative larval host species may reveal additional occurrences. We did not observe four other Papaipema spp. during this and previous studies that have the potential to occur at FCTC, blazing star, regal fern, Culver's root, and astute stoneroot borers (P. beeriana, P. speciosissima, P. sciata, and P. astuta). Surveys have been conducted for all but P. astuta in the past, but negative survey results are probably because populations of the host plants were too infrequent at FCTC and sparse where they occurred. If these borer moth species currently occur at FCTC at low detectability, increased population sizes of their host plant species may reveal occurrences of blazing star and Culver's root borer. Regal fern borer should be targeted in swamps where its host species royal fern (Osmunda regalis) is abundant, whereas astute stoneroot borer should be sought where its host plant richweed (Collinsonia canadensis) is abundant, such as in the western extent of Whitman Lake Woods.

We did not rediscover the rare moth flowering spurge borer (Pygarctia spraguei) where it was last observed in an old field in 1994, despite the presence of its host plant, flowering spurge (Euphorbia corollata). Future surveys should target flowering spurge populations in higher quality oak barrens and other habitats. Doll's merolonche (Merolonche dolli) is a moth species known only from the northern lower peninsula in Michigan, but as a blueberry (Vaccinium spp.) feeder its host plants occur throughout the state. Surveys for this moth should focus on areas where blueberry species are abundant, including Perimeter Road Bog (EOID 23896) and the margins of dry-mesic southern forest adjacent to fen, such as portions of Whitman Lake Woods (EOID 3628). Great Plains spittlebug (Lepyronia gibbosa) is found associated with various prairie grasses such as big bluestem (Andropogon gerardii), little bluestem, and



Photo 67. MNFI Zoologist Ashley Cole-Wick conducting watercress snail surveys. Note tiny watercress snail, barely visible on her fingertip.

Indian grass (*Sorghastrum nutans*). These species occur in dense patches in several locations at FCTC, including the "tank range" in TA6, the field adjacent to Lawler Cemetery in TA4, and several locations throughout TAs 2 and 7. Finally, an EO of a rare leafhopper (*Flexamia reflexa*) last observed in 1994 (EOID 14424) was not relocated during this study in the northeast corner of TA2, most likely due to the absence of its host species, Indian grass. Future surveys are warranted in dense stands of Indian grass in other areas at FCTC. Surveys should also target the state endangered leadplant moth (*Schinia lucens*) where its hostplant leadplant (*Amorpha canescens*) is abundant in TA9.

Watercress snail and land snail surveys

We recommend additional rare snail surveys, focusing on watercress snail specifically and rare land snails in general. Watercress snail (Fontigens nickliniana) is a species of special concern in Michigan, however its actual status may be much less secure. Its distribution in Michigan is restricted mainly to the southwestern part of the state and it has only been recorded in three counties since 2000, Cass, Kalamazoo, and St. Joseph (MNFI 2021). Surveys at FCTC in 2019 confirmed the species persists in the same habitats where originally documented in 1994 and 1995. FCTC, which contains an abundance of watercress snail habitat, may be one of just a few strongholds for the species in Michigan. Expanded surveys for this species will allow for a more accurate status assessment and help provide information needed to guide management efforts before it becomes threatened or endangered.

Documented occurrences of rare land snails in Michigan (e.g., *Catinella protracta*, *Glyphyalinia solida*) are even more sparse, with no occurrences known from FCTC and no known occurrences in Michigan for some species (MNFI 2021). The abundance of habitat data generated during this study and detailed in this report can facilitate identifying potential survey sites, and provides an opportunity to document rare land snail species at FCTC.

Rare herptile surveys

We documented several occurrences of two rare herptile species during this study, eastern box turtle (Terrapene carolina carolina) and Blanding's turtle. Based on nearby documented occurrences and the presence of available habitat at FCTC, we recommend future surveys for additional rare herptile species, including spotted turtles (Clemmys guttata, state threatened) and Kirtland's snakes (Clonophis kirtlandii, state endangered) in prairie fens and other emergent wetlands and vernal pools; marbled salamanders (Ambystoma opacum, state endangered) in the vernal pools and surrounding upland and lowland forests; gray ratsnakes (Pantherophis spiloides, state special concern) in upland and lowland forests; and mudpuppies (Necturus maculosus, state special concern) in Hart's Lake and potentially Whitman Lake. Surveys also are needed to determine if Blanchard's cricket frog (Acris blanchardi, state threatened) still occurs in several locations in the north of TA8 (EOID 12297), as the species was last reported from that area in 1994 and to clarify the species' distribution and extent at FCTC. Additional monitoring and research are needed to assess and clarify the status, trends, and long-term viability of these populations and inform management efforts for currently documented species. Identifying critical habitats for these species (e.g., breeding, nesting, and overwintering areas) would help inform their management and protection. Information on threats facing these populations also is needed to determine their impacts on long-term population viability and if additional management actions are needed. A comprehensive assessment of the eastern box turtle at FCTC is also warranted. The eastern box turtle population at FCTC appears to be large and may be one of the largest populations in southwest Michigan and potentially the state. This species utilizes a variety of upland and wetland habitats for different life stages that are utilized by other herp species and other taxa

groups and face similar threats as some of these other species. Monitoring and managing the box turtle population can inform and benefit management of the box turtle and other herptile species, and inform conservation and management of box turtles at other sites in Michigan.

Oak ecosystems

Monitoring for issues that threaten the future of oak ecosystems should be a high priority for ecosystem management at FCTC, given the preponderance of oak ecosystems at FCTC. This monitoring priority encompasses mesophication in general, and specifically oak regeneration, oak wilt and sudden oak death, and the management of diverse ground layer plant communities. Benchmarks for monitoring oak regeneration have not been set for southern Michigan. In other words, the threshold size- or ageclass distribution of oak seedlings and saplings to ensure replacement of existing canopy oaks has not been determined. However, assigning the appropriate metrics for monitoring should be straightforward, based on protocols developed for other regions of the Eastern United States, as well as an understanding of the process of mesophication (Nowacki and Abrams 2008, Brose et al. 2013, Dey 2014). Monitoring should include multiple size-classes (from seedlings to canopy trees) of at least oak and hickory species and typical mesophytic species (i.e., red maple and wild black cherry) known inhibit oak recruitment, although monitoring all woody species would allow for detecting the influence of other species on oak recruitment. Leaf litter cover and depth, light availability, and soil texture and productivity may all play a role in how recruitment varies in oak ecosystems (Lee and Kost 2007). Establishing replicated monitoring plots across management regimes (fire frequency, silvicultural prescriptions, deer exclosures, etc.) would allow for an adaptive management approach, and contribute to the regional effort managing for oak regeneration (Michigan DNR, US Forest Service, consulting foresters). The regeneration of oak species is only one component of ensuring the future of oak ecosystems. Including a component for monitoring ground layer plant diversity would broaden the scope of such a monitoring effort and facilitate a finer-scale assessment of the ecological integrity of oak ecosystems moving forward. Monitoring for the response of key animal species such as red-headed woodpecker (Melanerpes



Photo 68. Prescribed fire (left, see burn scars at base of white oak) and silviculture (right) are important tools for encouraging oak regeneration when applied prudently.

erythrocephalus) or eastern box turtle would add value to the effort. Finally, the loss of oak species from the canopy of forests and barrens at FCTC due to the diseases oak wilt and sudden oak death would certainly endanger the future of oak ecosystems at FCTC. A parallel, annual effort to survey for these threats would be compatible with the broader goal of managing for the future of oak ecosystems.

Deer exclosures

We frequently encountered the impacts of white-tailed deer overabundance during surveys, in particular selective browsing of rare and common herbaceous plant species and seedlings of canopy trees, but the severity of those impacts on populations and ecosystems is not clear. More aggressive action to ameliorate the impacts of deer on ecological integrity may be necessary, for example through increased hunting pressure, especially on antlerless deer. Without establishing a baseline for where those impacts are greatest, and which species or natural communities are most impacted, it will be difficult to demonstrate the effectiveness of any change in deer management. A series of experimental exclosures with paired sampling inside and outside of the exclosures would achieve this goal. Exclosures should be placed in multiple natural communities across multiple Training Areas, to better understand how deer impacts are distributed. Including deer exclosures in oak ecosystem monitoring plots (previous paragraph) would facilitate an assessment of the role deer herbivory plays in limiting oak regeneration.

Standardized monitoring

FCTC has the wealth of biodiversity, management infrastructure, and long-term commitment to conservation to support a standardized monitoring program. Monitoring of rare species and natural communities is often reactive, established in response to acute threats and focused on one or a few targets at a time (Parrish et al. 2003, Lindenmayer et al. 2012, Faber-Langendoen et al. 2016). Standardized long-term monitoring programs for multiple taxonomic groups at the same site, in contrast, can identify threats and forecast species declines as early-warning indicators and management approaches can be adjusted promptly to avoid drastically negative ecosystem impacts (Schmeller et al. 2018). Coordinating monitoring efforts among different taxonomic groups that respond to different environmental cues can serve as indicators of ecological integrity of natural communities, especially

when paired with monitoring key environmental variables. This ability to detect fine-scale changes to ecological integrity provides a feedback mechanism that leads to effective management that can benefit both target species and other associated species. For example, monitoring data indicating declining plant species diversity in prairies and barrens would hypothetically be an early warning for potential declines in the rare black-and-gold bumblebee. Subsequent changes to management that increase plant species diversity would bolster the entire pollinator community in addition to rare bumblebee populations. FCTC can serve as a testing ground and a model for other conservation organizations managing similar ecosystems and landscapes and similar scales in southern Michigan and elsewhere. For example, the prescribed fire program at FCTC has. An effective monitoring program hinges on setting clear conservation goals and establishing accurate metrics. In other words, monitoring should focus on species and ecological processes that reflect overall ecological integrity (Lindenmayer et al. 2012). The information and insights in this and other reports provides a sufficient foundation for determining the right goals and metrics for FCTC (Legge et al. 1995, Cohen et al. 2009, Bassett 2020, Cole-Wick et al. 2020, INRMP 2020, Rowe 2020).



Photo 69. Sunset over wetland complex and oak woodland in Training Area 8, with eastern extent of Territorial Road in the right of the frame.

Acknowledgements

The staff at the Fort Custer Training Center Environmental Department are incredible in so many ways. Thank you to Brian Huggett, Michele Richards, and Curt Roebuck for securing access and facility use, supplying data and site leads in support of surveys, and remaining in engaged and interested in the outcome of our work. We thank Nathan Poley, Brian Maki, Jason Stephens from the Michigan Department of Natural Resources, Wildlife Division for providing support for the MiFI platform. John Brenneman, Holly Hooper, Rich and Brenda Keith, Ryan Koziatek, Kyle Martin and others from the Kalamazoo Nature Center, as well as Dan Zay of the Natural Resources Conservation Service, shared their knowledge of the site freely, which we appreciate. MNFI Ecologists Jesse Lincoln, Aaron Kortenhoven, Clay Wilton conducted MiFI surveys, and they and MNFI Ecologist Josh Cohen offered insights on the ecology of Fort Custer Training Center that greatly improved the report. MNFI Zoologist Daria Hyde assisted with watercress snail surveys. We received invaluable administrative support from Ashley Adkins, Sarah Carter, Brian Klatt, and Nancy Toben.

Eastern massasauga rattlesnake surveys in 2018 and 2021 required a massive mobilization of collaborators and volunteers. In 2018, Dan Earl, Kailyn Atkinson, Paul Meyer, Sarah Mensinger, and Charlotte Robinson served as team leads, coordinating the efforts of a number of volunteers (Adrienne Evans, Amanda Castrp, Amber Walker, Ann Marie Hollister, Anthony Schnotala, Ben Eiler, Benjamin James Kolar, Bob Nixon, Brendan Reid, Chester B. McMannis, Collin Klute, Corey Merkins, Craig Matthew Sherwood, Daniel Burton, Danielle H. Kuzma, David Watkins, Donald Egge, Eleanor Hollister, Elizabeth Field, Ethan Liggett, Harley Davis, Harry Bird, Heather Bell, Helen Haddad, Jacob Robbins, James Kelecava, Jason Combs, Jessica Burton, Jill Cribbs, Jim Justics, Jim Kolar, Karen Douglas, Karen Kolbasa, Kyra Niehus-Staab, Levi Rood, Logan Norman, Lori Loparo, Macy Walters, Matt Mercer, Matthew Brandt, Megan Nichols, Michael Ball, Mike Ravesi, Mitchell Lettow, Nathaniel Ossino, Nicole Bays, Paige Burtis, Patrice Escandon, Remington Matthews, Robert Brandt, Ryan Holem, Ryan Kirkbride, Ryan Wurster, Sara Ensing, Sarah Cohen, Sean Murphy, Sky Trucky, Sydney Ferry, Tanner Clements, Terry Coleman, Theodore Cambert, Thomas Koffel, Tim Vanderhoof, Todd Alfes, Travis Wilcox, Walker Truckey, Wes Knollberg, Will Code, William Robbins, and students and teachers from Heronwood Field Station). In 2021, surveyors included MNFI's Courtney Ross, Charlotte Brennan, Molly Fava, Diana Digges, and Rebecca Hippensteel; Kalamazoo Nature Center staff Jessica Simons, Kyle Martin, Holly Hooper, Stephanie Bradshaw, Zach Whitacre, Leona Addie, Tyler Allyn-White, and Alyssa Tittle; and volunteers Bill Flanagan, Jim Kolar, Sara Shlaffer. Brian Huggett assisted with surveys and Michele Richards coordinated room use for surveyors.

All photos by Tyler Bassett, except: Peter Badra (1, 45, 46, 54, all photos in Appendix C), Ashley Cole-Wick (50), David Cuthrell (49, 51, 52), Dave Dister (42), Yu Man Lee (48, 55-57), Charles Pearson (27), Logan Rowe (53, 58, 59), Konrad Schmidt (47).

Literature Cited

Albert, D.A. 1995. Regional landscape ecosystems of Michigan, Minnesota, and Wisconsin: A working map and classification. USDA, Forest Service, North Central Forest Experiment Station, St. Paul, MN.

Abbas, H. 2011. Prairie fen hydrology. PhD dissertation, Michigan State University, East Lansing, MI. 191 pp.

Abrams, M.D., 1992. Fire and the development of oak forests: In eastern North America, oak distribution reflects a variety of ecological paths and disturbance conditions. Bioscience 42:346–353.

Bansal, S., S.C. Lishawa, S. Newman, B.A. Tangen, D. Wilcox, D. Albert, M.J. Anteau, M.J. Chimney, R.L. Cressey, E. DeKeyser et al. 2019. *Typha* (cattail) invasion in North American wetlands: biology, regional problems, impacts, ecosystem services, and management. Wetlands 39:645-684.

Bassett, T.J. 2021. Native and novel habitat assessment and impact of fire on yellow fumewort (Corydalis flavula). Michigan Natural Features Inventory, Report No. 2021-02, Lansing, MI.

Bassett, T.J., D.A. Landis, and L.A. Brudvig. 2020. Effects of experimental prescribed fire and tree thinning on oak savanna understory plant communities and ecosystem structure. Forest Ecology and Management 464:118047.

Berry, E.G. 1943. The Amnicolidae of Michigan: distribution, ecology, and taxonomy. Miscellaneous Publications of the Museum of Zoology, University of Michigan 57: 1-68.

Biesmeijer, J. C., Roberts, S. P., Reemer, M., Ohlemüller, R., Edwards, M., Peeters, T., et. al., (2006). Parallel declines in pollinators and insect-pollinated plants in Britain and the Netherlands. Science 313: 351-354.

Bohlen, P. J., S. Scheu, C.M. Hale, M. A. McLean, S. Migge, P. M. Groffman, and D. Parkinson. 2004. Nonnative invasive earthworms as agents of change in northern temperate forests. Frontiers in Ecology and the Environment 2:427–435.

Bowles, M.L., B.A. Lawrence, and D.J. Antlitz. 2017. Thinning effects on canopy structure and ground layer diversity in a burned mesic oak savanna. Journal of the Torrey Botanical Society 144:191–205.

Bradke, D.R., E.T. Hileman, J.F. Bartman, L.J. Faust, R.B. King, N. Kudla, and J.A. Moore. 2018a. Implications of small population size in a threatened pitviper species. Journal of Herpetology 52:387-397.

Bradke, D.R., R.L. Bailey, J.F. Bartman, H. Campa, III, E.T. Hileman, C. Krueger, N. Kudla, Y. Lee, A.J. Thacker, and J.A. Moore. 2018b. Sensitivity analysis using site-specific demographic parameters to guide research and management of threatened eastern massasaugas. Copeia 106:600-610.

Briggs, J.M., A.K. Knapp, J.M. Blair, J.L. Heisler, G.A. Hoch, M.S. Lett, and J.K. McCarron. 2005. An ecosystem in transition. Causes and consequences of the conversion of mesic grassland to shrubland. Bioscience 55:243–254.

Brose, P.H., K.W. Gottschalk, S.B. Horsley, P.D. Knopp, J.N. Kochenderfer, B.J. McGuinness, G.W. Miller, et al. 2008. Prescribing regeneration treatments for mixed-oak forests in the Mid-Atlantic region. USDA For. Serv., Gen. Tech. Rep. NRS-33, Northern Research Station, Newtown Road, PA. 100 pp.

Brose, P.H., D.C. Dey, R.J. Phillips, and T.A. Waldrop. 2013. A meta-analysis of the fire-oak hypothesis: Does prescribed burning promote oak reproduction in eastern North America? Forest Science 59:322-334.

Carman, Stephanie M. 2002. Special Animal Abstract for Alasmidonta viridis (Slippershell mussel). Michigan Natural Features Inventory. Lansing, MI. 3 pp.

Casper, G. S., Anton, T. G., Hay, R.W., Holycross, A. T., King, R. S., Kingsbury, B. A., Mauger, D., Parent, C., Phillips, C. A., Resetar, A., Seigel, R. A., and Wilson, T. P. 2001. Recommended Standard Survey Protocol for the Eastern Massasauga, *Sistrurus catenatus catenatus*. Prepared for the U.S. Fish and Wildlife Service Midwest Region, Bloomington, Minnesota. 10 pp.

Cohen, J.G. 2001. Natural community abstract for oak barrens. Natural Features Inventory, Lansing, MI. 10 pp.

Cohen, J.G. 2004. Natural community abstract for mesic southern forest. Michigan Natural Features Inventory, Lansing, MI. 13 pp.

Cohen, J.G., and M.A. Kost. 2008a. Natural community abstract for bog. Michigan Natural Features Inventory, Lansing, MI. 21 pp.

Cohen, J.G., and M.A. Kost. 2008b. Natural community abstract for poor fen. Michigan Natural Features Inventory, Lansing, MI. 17 pp.

Cohen, J.G., R.P. O'Connor, B.J. Barton, D.L. Cuthrell, P.J. Higman, and H.D. Enander. 2009. Fort Custer Vegetation and Natural Features Survey 2007-2008 Report. Michigan Natural Features Inventory, Report Number 2009-04, Lansing, MI. 46 pp plus 2 appendices.

Cohen, J.G., M.A. Kost, B.S. Slaughter, and D.A. Albert. 2014. A field guide to the natural communities of Michigan. Michigan State University Press, East Lansing, MI. 362 pp. + xlii.

Cole-Wick, A. 2018. Evaluation of Fort Custer Training Center for Presence of the Federally Endangered Karner Blue Butterfly. 2018 Kalamazoo Nature Center Report.

Cole-Wick, A.A., T.J. Bassett, E.L. Elgin, P.J. Higman. 2021. Surveys of aquatic macrophytes at Fort Custer Training Center 2020-2021. Michigan Natural Features Inventory, Report Number 2021-11, Lansing, MI.

Cole-Wick, A.A., C. Brennan, C.M. Wilton. 2022. Prairie Vole (*Microtus ochrogaster*) Population Monitoring at Fort Custer Training Center: 2020-2021. Michigan Natural Features Inventory Report Number 2022-01, Lansing, MI.

Comer, P.J., D.A. Albert, H.A. Wells, B.L. Hart, J.B. Raab, D.L. Price, D.M. Kashian, R.A. Corner, and D.W. Schuen. 1995. Michigan's presettlement vegetation, as interpreted from the General Land Office Surveys 1816-1856. Michigan Natural Features Inventory, Lansing, MI. Digital map.

Compton, B.W. 2007. Status assessment for the Blanding's turtle (*Emydoidea blandingii*) in the Northeast. University of Massachusetts, Amherst, MA. 118 pp. Available: <u>http://www.blandingsturtle.org/uploads/3/0/4/3/30433006/embl_status_assessment_30jul07.pdf</u>

Congdon, J.D., A.E. Dunham, and R.C. van Loben Sels. 1993. Delayed sexual maturity and demographics of Blanding's turtles (*Emydoidea blandingii*): implications for conservation and management of long-lived

organisms. Conservation Biology 7: 826-833.

Congdon, J.D. and D.A. Keinath. 2006. Blanding's Turtle (*Emydoidea blandingii*): a technical conservation assessment. [Online]. USDA Forest Service, Rocky Mountain Region. 55 pp. Available: <u>http://www.fs.fed.us/r2/</u>projects/scp/assessments/blandingsturtle.pdf

Costanza, J.K., A. Moody, and R.K. Peet. 2011. Multi-scale environmental heterogeneity as a predictor of plant species richness. Landscape Ecology 26: 851-864.

Cote, S.D., T.P. Rooney, J. Tremblay, C. Dussault, and D.M. Waller. 2004. Ecological impacts of deer overabundance. Annual Review of Ecology, Evolution, and Systematics 35:113-147.

Cuthrell, D.L. 1999. Special animal abstract for Papaipema beeriana (blazing star borer). Michigan Natural Features Inventory, Lansing, MI. 3 pp.

Derosier, A. L., S. K. Hanshue, K. E. Wehrly, J. K. Farkas, and M. J. Nichols. 2015. Michigan's Wildlife Action Plan. Michigan Department of Natural Resources, Lansing, MI. <u>www.michigan.gov/dnrwildlifeactionplan</u>

Dey, D.C. 2014. Sustaining oak forests in eastern North America: Regeneration and recruitment, the pillars of sustainability. Forest Science 60:926-942.

Dey, D.C., J.M. Kabrick, and C.J. Schweitzer. 2017. Silviculture to restore oak savannas and woodlands. Journal of Forestry 115:202–211.

Doroff, A.M., and L.B. Keith. 1990. Demography and ecology of an ornate box turtle (*T. ornata*) population in south-central Wisconsin. Copeia 1990:387-399.

Dripps, W.R. and K.R. Bradbury. 2010. The spatial and temporal variability of groundwater recharge in a forested basin in northern Wisconsin. Hydrological Processes 24:383–392.

Erb, L. 2011. Use of population viability and habitat capability analyses to estimate land area requirements: for a single isolated population of eastern box turtle in Massachusetts. Natural Heritage and Endangered Species Program, Massachusetts Division of Fisheries and Wildlife, Westborough, Massachusetts.

Erb, L. 2012. Eastern box turtle conservation plan for Massachusetts. Massachusetts Division of Fisheries and Wildlife, Natural Heritage & Endangered Species Program, Westborough, MA. 64 pp.

Faber-Langendoen, D., W. Nichols, J. Rocchio, K. Walz, and J. Lemly. 2016. An Introduction to NatureServe's Ecological Integrity Assessment Method. NatureServe, Arlington, VA. 33 pp.

Fan, Z.F., Q. Yao, D. Dey, M. Spetich, A. Ezell, S. Shifley, J. Kabrck, and R. Jensen. 2015. Efficacy and associated factors of even- and uneven-aged management to promote oak regeneration in the Missouri Ozarks. Forest Science 61: 397-408.

Foley, J.A., R. Defries, G.P. Asner, C. Barford, S.R. Carpenter, F.S. Chapin, M.T. Coe, G.C. Daily, H.K. Gibbs, J.H. Helkowski, T. Holloway, E.A. Howard, C.J Kucharik, C. Monfreda, J.A. Patz, I.C. Prentice, N. Ramankutty, and P.K. Snyder. 2005. Global consequences of land use. Science 309: 570-574.

Gehring, J. L. 2006. Special animal abstract for *Incisalia irus* (Godart) (frosted elfin). Michigan Natural Features Inventory, Lansing, MI. 3 pp.

Gibson, J. 2009. Influence of prescribed fire on a Midwestern population of the eastern box turtle, *Terrapene c. carolina*. Thesis, Purdue University, Indiana, USA.

Gillis, P.L., and G.L. Mackie. 1994. Impact of the zebra mussel, Dreissena polymorpha, on populations of Unionidae (Bivalvia) in Lake St. Clair. Canadian Journal of Zoology 2: 1260-1271.

Glassberg, J. 1999. Butterflies through Binoculars: The East. Oxford University Press, New York. 242pp.

Haag, W.R. 2012. North American freshwater mussels: Natural history, ecology, and conservation. Cambridge University Press. New York.

Hall, R.J., P.F. Henry, and C.M. Bunck. 1999. Fifty-year trends in a box turtle population in Maryland. Biological Conservation 88: 165-172.

Harding, J.H. and D.A. Mifsud. 2017. Amphibians and reptiles of the Great Lakes region, revised edition. University of Michigan Press, Ann Arbor, MI. 408 pp.

Herman, K.D., L.A. Masters, M.R. Penskar, A.A. Reznicek, G.S. Wilhelm, W.W. Brodovich, and K.P. Gardiner. 2001. Floristic quality assessment with wetland categories and examples of computer applications for the state of Michigan – Revised, 2nd edition. Michigan Department of Natural Resources, Wildlife, Natural Heritage Program. Lansing, MI.

Higman, P.J. and M.R. Penskar. 1997. Special plant abstract for Galearis spectabilis (showy orchis). Michigan Natural Features Inventory, Lansing, MI. 2 pp.

Higman, P.J. and M.R. Penskar. 1999. Special plant abstract for Sporobolus heterolepis (prairie dropseed). Michigan Natural Features Inventory, Lansing, MI. 2 pp.

Hileman, E. T., R. B. King, and L. J. Faust. 2018. Eastern massasauga demography and extinction risk under prescribed fire scenarios. The Journal of Wildlife Management 82:977-990.Hyde, D.A. 1999. Special animal abstract for Terrapene c. carolina (eastern box turtle). Michigan Natural Features Inventory, Lansing, MI. 3 pp.

Howe, H.F. 1995. Succession and fire season in experimental prairie plantings. Ecology 76:1917-1925.

Huberty, L.E., K.L. Gross, and C.J. Miller. 1998. Effects of nitrogen addition on successional dynamics and species diversity in Michigan old-fields. Journal of Ecology 86:794-803.

INRMP [Integrated Natural Resource Management Plan]. 2020. Fort Custer Training Center Integrated Natural Resources Management Plan Updated April 2020. Michigan Department of Military and Veterans Affairs Construction and Facilities Management Office Environmental Division 3423 North Martin Luther King Jr Boulevard Lansing, Michigan 48906.

Iverson, L.R. T.F. Hutchinson, A.M. Prasad, M.P. Peters. 2008. Thinning, fire, and oak regeneration across a heterogeneous landscape in the eastern U.S.: 7-year results. Forest Ecology and Management 255:3035-3050.

Iverson, L.R., T.F. Hutchinson, M.P. Peters, and D.A. Yaussy. 2017. Long-term response of oak-hickory regeneration to partial harvest and repeated fires: influence of light and moisture. Ecosphere 8:e01642

Kalisz, S., R.B. Spigler, and C.C. Horvitz. 2014. In a long-term experimental demography study, excluding ungulates reversed invader's explosive population growth rate and restored natives. Proceedings of the National Academy of Sciences 111:4501-4506.

Knight, T.M., J.L. Dunn, L.A. Smith, J. Davis, and S. Kalisz. 2009. Deer Facilitate Invasive Plant Success in a Pennsylvania Forest Understory. Natural Areas Journal, 29:110-116.

Kost, M.A., D.A. Albert, J.G. Cohen, B.S. Slaughter, R.K. Schillo, C.R. Weber, and K.A. Chapman. 2007. Natural Communities of Michigan: Classification and Description. Michigan Natural Features Inventory, Report Number 2007-21, Lansing, MI. 314 pp.

Kost, M.A., and B.S. Slaughter. 2009. Natural community abstract for mesic sand prairie. Michigan Natural Features Inventory, Lansing, MI. 10 pp.

Laarman, P.B., P.W. Keenlance, J.T. Altobelli, C.M. Schumacher, P. Huber, J.J. Jacquot, and J.A. Moore. 2018. Ecology of neonate eastern box turtles with prescribed fire implications. The Journal of Wildlife Management 82(7):1385-1395.

Ladwig, L.M., E.I. Damschen, and D.A. Rogers. 2018. Sixty years of community change in the prairie-savannaforest mosaic of Wisconsin. Ecology and Evolution 8:8458–8466.

Leach, M.K. and T.J. Givnish. 1999. Gradients in the composition, structure, and diversity of remnant oak savannas in southern Wisconsin. Ecological Monographs 69:353–374.

Lee, J.G. 2007. Natural community abstract for dry-mesic southern forest. Michigan Natural Features Inventory, Lansing, MI. 16 pp.

Lee, Y. and DLZ. 2020. Eastern massasauga rattlesnake surveys and habitat searches at Fort Custer Training Center. Report to the Michigan Department of Military and Veterans Affairs, Fort Custer Training Center, Augusta, MI. 31 pp.

Lee, J.G., and M.A. Kost. 2008. Systematic evaluation of oak regeneration in Lower Michigan. Report to the Michigan Department of Natural Resources Wildlife Division. Report Number 2008-13. Michigan Natural Features Inventory, Lansing, MI. 127 pp + appendices.

Lee, Y. 1999. Special animal abstract for Emydoidea blandingii (Blanding's turtle). Michigan Natural Features Inventory. Lansing, MI. 4 pp.

Lee, Y. 2020. Assistance with the Eastern massasauga (*Sistrurus catenatus*) population survey and education and outreach for the Camp Grayling Joint Military Training Center. Michigan Natural Features Inventory Report No. 2020-04, Lansing, MI. 38 pp.

Lee, Y., D.A. Hyde and J. Legge. 2000. Special animal for Acris crepitans blanchardi (Blanchard's cricket frog). Michigan Natural Features Inventory. Lansing, MI. 4 pp.

Legge, J., P.J. Higman, P.J. Comer, M.R. Penskar, and M.L. Rabe. 1995. A Floristic and Natural Features Inventory of Fort Custer Training Center, Augusta, Michigan. Report to the Michigan Department of Military Affairs and the Michigan Department of Natural Resources, Lansing, MI. Michigan Natural Features Inventory Report Number 1995-13. 151 pp. plus 8 appendices. MacArthur, R.H. and E.O. Wilson. 1967. The theory of island biogeography. Princeton, N.J.: Princeton University Press, 203 p.

McWilliams, W.J., J.A. Westfall, P.H. Brose, D.C. Dey, A.W. D'Amato, Y.L. Dickinson, M. Fajvan, L.S. Kenefic, C.C. Kern, K.M. Laustsen, S.L. Lehman, R.S. Morin, T.E. Ristau, A.A. Royo, A.M. Stoltman, and S.L. Stout. 2018. Subcontinental-scale patterns of large-ungulate herbivory and synoptic review of restoration management implications for midwestern and northeastern forests. Forest Service Northern Research Station General Technical Report NRS-182, October 2018. https://www.nrs.fs.fed.us/pubs/57317.

Melvin, T.A. 2017. Prescribed fire effects on eastern box turtles in southwestern Michigan. M.S. Thesis, Michigan State University, East Lansing, MI. 105 pp.

Michigan Herp Atlas. 2019. Michigan Herp Atlas - A Statewide Herpetological Atlas and Data Hub. Michigan, U.S.A. [Available <u>http://www.miherpatlas.com</u>.]

Michigan Natural Features Inventory (MNFI). 2021. Michigan Natural Heritage Database, Lansing, MI.

Miller, K.M. and B.J. McGill. 2019. Compounding human stressors cause major regeneration debt in over half of eastern US forests. Journal of Applied Ecology 56:1355–1366.

NatureServe. 2021. NatureServe Explorer: An online encyclopedia of life [web application]. Version 7.1. NatureServe, Arlington, Virginia. Available http://www.natureserve.org/explorer.

Nielsen, M.C. 1999. Michigan butterflies and skippers: A field guide and reference. Michigan State University Extension Bulletin E-2675, East Lansing. 248pp. Nowacki, G.J. and M.D. Abrams. 2008. The demise of fire and "mesophication" of forests in the eastern United States. Bioscience 58:123–138.

National Resource Council. 2007. Status of Pollinators in North America. Washington, D.C.: The National Academies Press.

Nuzzo, V.A, J.C. Maerz, and B. Blossey. 2009. Earthworm invasion as the driving force behind plant invasion and community change in northeastern North American forests. Conservation Biology 23: 966-974.

O'Brien, M.F., D.S. O'Brien, and J.A. Craves. 2017. *Cordulegaster erronea* Hagen *in* Selys (Tiger Spiketail) rediscovered in Michigan (Odonata: Cordulegastridae). The Great Lakes Entomologist 50:1-5.

O'Connor, R.P. and M.R. Penskar. 2007. Special Plant Abstract for Filipendula rubra (Queen-of-the-prairie). Michigan Natural Features Inventory. Lansing, MI. 3 pp.

Penskar, M.R. 2008. Special Plant Abstract for leadplant (Amorpha canescens). Michigan Natural Features Inventory, Lansing, MI. 4 pp.

Penskar, M.R. 2009a. Special Plant Abstract for Morus rubra (red mulberry). Michigan Natural Features Inventory, Lansing, MI. 3 pp.

Penskar, M.R. 2009b. Special Plant Abstract for Wolffia papulifera (watermeal). Michigan Natural Features Inventory, Lansing, MI. 3 pp.

Penskar, M.R., E.G. Choberka, and P.J. Higman. 2001. Special Plant Abstract for Hydrastis canadensis

Page-89 - Natural Features Inventory of Fort Custer Training Center 2018-2021

(goldenseal). Michigan Natural Features Inventory. Lansing, MI. 3 pp.

Penskar, M.R. and P.J. Higman. 1996. Special plant abstract for Panax quinquefolius (ginseng). Michigan Natural Features Inventory, Lansing, MI. 3 pp.

Peterson, D.W. and P.B. Reich. 2008. Fire frequency and tree canopy structure influence plant species diversity in a forest-grassland ecotone. Plant Ecology 194:5–16.

Pysek, P. and D.M. Richardson. 2010. Invasive species, environmental change and management, and health. Annual Review of Environment and Resources 35: 25-55.

Radeloff, V.C., R.B. Hammer, and S.I. Stewart. Rural and suburban sprawl in the U.S. Midwest from 1940 to 2000 and its relation to forest fragmentation. Conservation Biology 19:793-805.

Reaser, J.K, S.W. Burgiel, J. Kirkey, K.A. Brantley, S.D. Veatch, and J. Burgos-Rodriguez. 2020. The early detection and rapid response (EDRR) to invasive species: a conceptual framework and federal capacities assessment. Biological Invasions 22:1-19.

Reznicek, A.A., M.R. Penskar, B.S. Walters, and B.S. Slaughter. 2014. Michigan Floristic Quality Assessment Database. Herbarium, University of Michigan, Ann Arbor, Michigan and Michigan Natural Features Inventory, Michigan State University, East Lansing, Michigan, USA.

Reznicek, A.A., D. Henson, E.J. Judziewicz, M.R. Penskar, L.A. Prather, B.S. Slaughter, B.S. Walters, and G.S. Wilhelm. 2019. Rare plant technical advisory committee recommendations, updated to September 15, 2019.

Ristau, T.E, A.A. Royo, S.S. Stout, S.H. Stoleson, M.B. Adams, and W.K. Moser. 2012. Deer can be too many, too few, or just enough for healthy forests. Research Review no. 16, Spring 2012, U.S. Forest Service Northern Research Station, Newtown Road, PA. 3 pp.

Rooney, T.P. and D.M. Waller. 2003. Direct and indirect effects of white-tailed deer in forest Ecosystem. Forest Ecology and Management 181:165-176.

Rowe, L. M., D.L. Cuthrell, and H.D. Enander. 2019. Assessing Bumble Bee Diversity, Distribution, and Status for the Michigan Wildlife Action Plan. Michigan Natural Features Inventory, Report No. 2019-33, Lansing, MI.

Rowe, L. M. 2020. A Survey of Bumble Bees and Associated Floral Resources at Fort Custer Training Center. Michigan Natural Features Inventory, Report No. 2020-28, Lansing, MI.

Rowe, L. M., P. J. Higman, H. D. Enander 2020. Screening the Michigan Forest Inventory and Midwest Invasive Species Network databases to locate host plants of *Lycorma delicatula* (Spotted Lanternfly) in Michigan. Michigan Natural Features Inventory, Report No. 2020-11, Lansing, MI.

Sampath, P.V., H. Liao, Z.K. Curtis, S. Li, and C. Deloria. 2016. Modeling fen hydrology to inform recovery of the endangered Hine's emerald dragonfly. Journal of Hydrologic Engineering 21:05015029.

Schenk, E.R., F. O'Donnell, A.E. Springer, L.E. Stevens. 2020. The impacts of tree stand thinning on groundwater recharge in aridland forests. Ecological Engineering 145:105701.

Slaughter, B.S. 2009. Special Plant Abstract for yellow fumewort (Corydalis flavula). Michigan Natural

Features Inventory, Lansing, MI. 4 pp.

Spieles, J.B., P.J. Comer, D.A. Albert, and M.A. Kost. 1999. Natural community abstract for prairie fen. Michigan Natural Features Inventory, Lansing, MI. 5 pp.

Szymanski, J. A. 1998. Status assessment for the eastern massasauga (Sistrurus c. catenatus). U. S. Fish and Wildlife Service, Fort Snelling, MN. 19 pp + apps

Szymanski, J. A., C. Pollack, L. Ragan, M. Redmer, L. Clemency, K. Voorhies, and J. JaKa. 2016. Species Status Assessment for the Eastern Massasauga Rattlesnake (*Sistrurus catenatus*). SSA Report Version 2 July 2016. 103 pp.

Tester, J.R. 1989. Effects of fire frequency on oak savanna in east-central Minnesota. Bulletin of the Torrey Botanical Club 116:134-144.

Thomas, S.A., J.G. Cohen, and H.D. Enander. 2009. Mapping Plant Alliances of the Fort Custer Training Center. Michigan Natural Features Inventory, Report Number 2009-10, Lansing, MI. 35 pp.

Tobin, E. 2005. Herps of Fort Custer. Unpublished report to the Michigan Department of Military and Veterans Affairs, Fort Custer Training Center, Augusta, Michigan. 25 pp.

Tobin, E. 2016. Fort Custer Massasauga Surveys 2014-2016. Unpublished report to the Michigan Department of Military and Veterans Affairs, Fort Custer Training Center, Augusta, Michigan. 2 pp. USNVC [United States National Vegetation Classification]. 2021. United States National Vegetation Classification Database, V2.031. Federal Geographic Data Committee, Vegetation Subcommittee, Washington DC. [usnvc.org] (accessed 13 November 2021).

Vander Yacht, A.L., Barrioz, S.A., Keyser, P.D., Harper, C.A., Buckley, D.S., Buehler, D.A., Applegate, R.D., 2017. Vegetation response to canopy disturbance and season of burn during oak woodland and savanna restoration in Tennessee. Forest Ecology and Management 390:187–202.

Vickers, L.A., W.H. McWilliams, B.O. Knapp, A.W. D'Amato, D.C. Dey, Y.L. Dickinson, J.M. Kabrick, L.S. Kenefic, C.C. Kern, D.R. Larsen, A.A. Royo, M.R. Saunders, S.R. Shifley, and J.A. Westfall. 2019. Are current seedling demographics poised to regenerate northern U.S. forests? Journal of Forestry 117:592–612.

Voss, E.G., and A.A. Reznicek. 2012. Field Manual of Michigan Flora. University of Michigan Press, Ann Arbor, MI. 990 pp. + xiii,

Watters, G.T., M.A. Hoggarth, and D.H. Stansbery. 2009. The Freshwater Mussels of Ohio. The Ohio State University Press, Columbus.

Wedel, E.R., J.B. Nippert, D.C. Harnett. 2021. Fire and browsing interact to alter intra-clonal stem dynamics of an encroaching shrub in tallgrass prairie. Oceologia 196: 1039-1048.

Willey, L.L. and M.T. Jones. 2014. Conservation plan for the Blanding's turtle and associated species of conservation need in the northeastern United States. Prepared on behalf of Northeast Blanding's Turtle Working Group for the New Hampshire Fish and Game Department and U.S. Fish and Wildlife Service New England Office. University of Massachusetts, Amherst, MA. 132 pp.

Appendix A. Land Cover Summaries

Stand Summ	ary					Participant /	1	19 1 3	AV AND	58.46	0000		101 -
	to the second second	6-17-10-1	and the state	In the		1.6	19		P Ko	220	Langer 1	ap a chill is	and the second
Survey Type Cano Field Close		antiment Str 009 11	and mamber	Acres Status 62.47 Valida	1	No. of Lot of Lot	AS AN	1	18	A Ca	1733		2 3 m
Field 75-	100 7909	ry3 11		62.47 Valida			C.C.A		A. 18 12 .	200		1 10 10 10 A	no del
Cover Type			Survey De	te Examiner			2.20			0000	and the second s	THE OWN H	Fred T
MD9 4199 - Ot	ther Mixed I minut	ed.	05/28/201		lar			C. MT	PE IST O			2 Para antos	10.68
Deciduous		ia.	05/28/201	a passett, i	HEL.	Contra Contra	E he was	A. 1996			2000		12.5
						-Y	19 Jan 18			1. Tot	2 L> Ant	S LOS CONTRACTOR	ale san
Overeli Size	Planted/N	atoral	BA nend		100	1 59		Child?		7 San	W713		
Log	Natural		111-14	40 Uneven	Aged	130 A 100		3-18 T. 15 -	Conser,	478 YE	2 81-1	En Con	
Dominant Age	Dominant Age 5	surce Sem	ind Age	Second Age Source			sen of	A	Section	N		AZ a	
137	Current	104		Current		Xe. P		4572	42.7	2-2-3	A start	100	T I
					_	6 3	2	C. Carl		J Th	21241		_ <u>/ </u>
UpLow S Upland	inv Criteria Hag							State State		2 Mar 1			
Upland	es .					A starter a		S.LOT	A LA LA	<u> </u>	2244	2000	
						A DE COMPANY OF THE OWNER	- Caraller	the second			170	REL R	
							40.000	1. 712	8-3) = 70 \$s	Sel -	STOTA		
Stand Docum	nents					Left 2	ETAN		A PARTY	2 - 9			1.00
Contractor Charles	No file chosen				-	TE SY	CHAR A			N L	10 and 1 114	14-17-	
Click 'Choose I		n 'Save F	dite' to Sh	and the button	will not	- Jan -		6700	marian	74	CHICK	and the second	
add a file.	rie mst, me	n Save L	uns to sta	and. + porto	warnot			247 24	たいたい	Xer a	See 1	16 . 3	
File fiame	~	amenta .	Interes	n Date	1.1	Pro - Man		200 31	2 Acard	antic 1	かくてい	- "S	101000
The House	Lon	Page 7	ata erel	No rec	rds found	and a	the set to	1 mart	1. 21 .	Cast	to most with	ليستعشرو	-
		and a second second				200	- A A	2	2 3	1 44	A mart	1	1
Comments						-C.L.		Land Contraction		in the	1 11		many
Canopy		10 15 Ke	maining B Co	anmori D.Scientif		1212/12/		and the second second	MAL L		255 00	-1	4.00
Code Co	minon Name	%	DEH	Ste	Age	5-7 - 63	Surgar A. Debau	1 00 m	- (2)-	12-	1 00 T		65.2
637 Black Oak	Sec	35	23 X	109	137	1989	10 10	and and			2° 20 20		1
403 Pignut Hid	kory	15		Log/Lóg		Charles and	-	10	- Come Cont			2151	
8 Red Oak		15		109	1	Martin Carlos	- 520 -	10	-	and the second	2.F2		
9 White Oak		15		Log/Log	150	1- P TOPE	States and States				100 0 0 00 00	10	
3 Red Maple		10		Log/Lóg	100	(ES	MD7	1 A 4	TOTO	27 MD 9	6 M	9 60 -42	25
49 Black Cher		5		Log/Log	1000		N-L				MD B		LIN.
407 Shagbark		2		ng		~	26 83 MD		30 MD 9	2 20	0	. 60	AN
	plar (Tulip Tree)	2	1.	Log	104		LS MD 9 MD	в		- (~~)	25 35	39	
1 Sugar Mag	pie	1	26 ×	109		6.1	30 6 1		~		DE REO	Go MD 8	231
		Fage 1	of 1	16				-	and the second s	11	- LLL	1 13	1 NO.
		reys .						-		1 1		No No	21 MD 9
Sub-Canopy	-		Common O	Scientific	-	$\vee \mathbb{R} \to \mathbb{R}$	MD 9 MD MD7			1 1	Cha /	15	MD a
tor serie d		-			-	12.00			,	0	AZ	10	
199 Glossy I	Buckthorm	Trace	Shrub	< 5 feet	Age	- 17 0 9	MD B			60	1		~
225 Multifior		Full	Shrub	5 - 10 feet		09	$\pi/$		11			MD a	20
		High	Shrub	5 - 10 feet		1 second	NO	47			66	5 AB	0 00 M
931 Sassafr	85	High	Sapling	Variable	1	Contraction of the		MD 9	48 MD 9	(00 00	10.0		MD
		High	Vine	Unspecified			ða 27		1 mm	GO			O N
837 Black O	iek:	Nedium	Seedling	< 5 feet	1			1			1000		100
220 Pasture	Rose	Medium	Shrub	< 5 feet		a sel-	500					an	
49 Black C		Medium	Seedling	< 5 feet			\mathcal{V}	no	161	49 60	00		C 100
403 Pignut i		Medium	Seedling	< 5 feat				· ·			1 9		Ч
3 Red Mar	pie	LÓW	Seedling	< \$ feet		MD 9		17 MD 9	75 MD 0		MB.	~	
		Page 1	d2 ++++	Very	- 10 of 18		YLAD	MOB	ZMOP_		MD 9		ST YS
						1774	Inte		X	B2 MD 9		5	
Comments -		-			-	40 Y (51	V/			1. A. M.	
MNFI Community	Classification: Dry	-mesic south	ern forest. Ecc	Score: 4 5/5.		M 9	VER M	D9 NO	-	-	TY	1	
							Ser	72	- <u></u>	5B MD B		56 A 9	100
Forested in 1938.1	Large-diameter oa	ins dominate	old second-gr	owth canopy Black 30 to 40 years ago	supperting	MD9	100	-			- the	Strange State	
either they teached	d canopy or there	was a select	ive thinning (of	f white oak?).	and Automid			STO		1.1			
					and the second		- in-	MD I			e 1		
				ar ground layer div mon in areas, and i				~	MD 9		- N		
and barberry very	dense overall, but	not in all are	Sas	mon an endes, and i	Contraction of Tuble	10			0.9 MD 9	-			1000
						MD 20	n can	MD 9 15	101	1	MD9	-	
Diverse ground lay							23 MD 6	(MD 9 E 8	MD/9 7			IN	
macrophylla, Care: dense patches) O	x pensylvanica, H ismorbiza clavtonii	Galium triffe	aricatus, Ascle	plas exaltata (seve lanceolatum, Gerar	al large		MD B		LO		-	90	
maculatum, Dichar	nthelium latifolium	Brachyelytr	um erectum, H	hylodesmum nudific	um,	MD 9		\sim	and the second	\mathbb{N}	~ ~	100.01	100
Lysimachia quadri	folia, Maianthemu	m canadense	e, Hylodesmun	n glutinosum, Galiu			Yo	1A	200	4 (61 63 MD 9 40	1000	24
circaezans, Malant Polygonatum pube							10	70/	La La V				XO
Carex gracilima, S	Solidago ulmitolia	Lysimachia I	anceolata	note mose, made	C. Martin		12 MD 9	5	50 - ~	52 4		39 MD 9	100
						a l	XO	- me	Mo Mo-	20-9') M	19	(26)	100
							1	1	MD 0	SC	(Day	7 100	
							MD 9	HOLES Z	F	- Con	30. 100		
Draft Treatme	ent Notes -								MD B		TLO 5 8	$\int d\omega d\omega$	21
							-	1	$\sim \sim$	215	THE LEG	2 MD 9	
					1		MDB	(48 2	N 5-5		C MD 9	Composed C	- MO
						/	45 MD 8		MOA C		MD9		no.
						6				55	MD O	ed MDs	NO CON

Figure A1. Example MiFI interface.

 Table A1 (next page). Hierarchy of MiFI cover types.

1 Urban

11 Low Intensity Urban

12 High Intensity Urban

121 Airport

122 Roads/Parking Lot

123 Other High Intensity Urban

2 Agricultural

21 Herbaceous Agriculture

211 Cropland

- 2111 Non-vegetated Farmland
- 2112 Row Crop
- 2113 Forage Crop
- 2114 Other Cropland

212 Non-tilled Herbaceous Agriculture

22 Non Herbaceous Agriculture

221 Christmas tree plantation

222 Orchard/Vineyard/Nursery

3 Upland Openland

310 Herbaceous Openland

510 Herbaceous Openiand
3101 Poverty Grass, Cladonia
3102 Grass
31021 Cool Season Grass
31022 Warm Season Grass
3103 Rubus, Fern
3104 Degraded
3105 Mixed Upland Herbaceous
320 Upland Shrub
3201 Sweet Fern
3202 Autumn Olive/Honeysuckle
3203 Upland Blueberry
3204 Mast Producing Shrub
3205 Mixed Upland Shrub
330 Low Density Trees
3301 Low Density Deciduous Trees
3302 Low Density Conifer Trees
3303 Mixed Low Density Trees
350 Parks/Golf Courses
•

4 Upland Forest

41 Upland Deciduous Forest

411 Northern Hardwood

4110 Sugar Maple Association

4111 Sugar Maple, Hard Mast Association

4112 Maple Association

LEVEL I LEVEL II LEVEL III LEVEL IV LEVEL V

4113 Red Maple, Conifer 4114 Beech, Hemlock 4115 Yellow Birch, Hemlock 4116 Mixed Northern Hardwood – Aspen 4117 Mixed Northern Hardwood - Pine 4119 Mixed Northern Hardwoods 412 Oak 4120 Oak, Hickory 4121 Oak, Aspen 4122 Oak, Pine 4123 Red Oak 4124 Red with White Oak 4125 Black, Northern Pin Oak 4126 White, Black, Northern Pin Oak 4129 Mixed Oak 413 Aspen 4130 Aspen 4131 Aspen, Oak 4132 Aspen, Jack Pine 4133 Aspen, Mixed Pine 4134 Aspen, Spruce/Fir 4135 Aspen, Cedar 4136 Aspen, Mixed Conifer 4137 Aspen, Birch 4139 Aspen, Mixed Deciduous 414 Other Upland Deciduous 4140 Paper Birch 419 Mixed Upland Deciduous 4190 Mixed Upland Deciduous with Cedar 4191 Mixed Upland Deciduous with Conifer 4192 Mixed Southern Upland Deciduous 4193 Birch, Aspen 4199 Other Mixed Upland Deciduous 42 Upland Coniferous Forest 421 Planted Pines 4210 Planted White Pine types 42100 Planted White Pine 42101 Planted White Pine, Mixed Deciduous 4211 Planted Red Pine types 42110 Planted Red Pine 42111 Planted Red Pine, Mixed Deciduous 4212 Planted Jack Pine 42120 Planted Jack Pine 42121 Planted Jack Pine, Mixed Deciduous 4213 Planted Scotch Pine types 42130 Planted Scotch Pine 4214 Planted Mixed Pine types 42140 Planted Mixed Pine Appendices - Fort Custer Natural Features Inventory 2018-2021

LEVEL I LEVEL II LEVEL III LEVEL IV LEVEL V

42141 Planted Mixed Pine, Mixed Deciduous 422 Natural Pines 4220 Natural White Pine types 42200 Natural White Pine 42201 Natural White Pine, Mixed Deciduous 4221 Natural Red Pine Types 42210 Natural Red Pine 42211 Natural Red Pine, Mixed Deciduous 4222 Natural Jack Pine types 42220 Natural Jack Pine 42221 Natural Jack Pine, Mixed Deciduous 4226 Natural Mixed Pine Types 42290 Natural Mixed Pine 42250 Natural Pine, Oak 42260 Natural Mixed Pine, Mixed Deciduous 423 Other (Non-Pine) Upland Conifers Planted Upland Conifers 42300 Planted Larch 42301 Planted Larch, Mixed Deciduous 42310 Planted Spruce 42311 Planted Spruce, Mixed Deciduous Non-planted Upland Conifers 42320 Upland Spruce 42330 Upland Fir 42340 Upland Spruce/Fir 42350 Upland Hemlock 42360 Upland Cedar 42370 Upland Cedar, Aspen 42380 Non-Pine Upland Conifer, Mxd Deciduous 42390 Mixed Non-Pine Upland Conifers

429 Mixed Upland Conifers

43 Upland Mixed Forest

4310 Pine, Oak Mix4311 Pine, Aspen Mix4312 Hemlock, Mixed Deciduous4319 Mixed Upland Forest

5 Water

50 Water

6 Wetlands

61 Lowland Forest

611 Lowland Deciduous Forest

- 6110 Cottonwood
 - 6111 Lowland Balsam Poplar
 - 6112 Lowland Aspen
 - 6113 Lowland Maple
 - 6114 Lowland Oak

LEVEL I LEVEL II LEVEL III LEVEL IV LEVEL V

6115 Lowland Ash 6116 Lowland Birch

6117 Lowland Deciduous, Mixed Coniferous

6118 Lowland Deciduous with Cedar

6119 Mixed Lowland Deciduous Forest

612 Lowland Coniferous Forest

6120 Lowland Cedar

6121 Tamarack

6122 Black Spruce

6123 Lowland Fir

6124 Lowland Spruce-Fir

6125 Lowland Black Spruce, Jack Pine

6126 Lowland Jack Pine

6127 Lowland Pine

6128 Lowland Coniferous, Mixed Deciduous

6129 Mixed Coniferous Lowland Forest

613 Lowland Mixed Forest

6130 Fir, Aspen, Maple

6131 Hemlock, White Pine, Maple, Birch

6132 Mixed Lowland Forest with Cedar

6139 Mixed Lowland Forest

62 Nonforested Wetlands

621 Floating Aquatic

622 Lowland Shrub

6220 Alder/Willow

6221 Fen

6222 Shrub-Carr

6223 Inundated Shrub Swamp

6224 Treed Bog

6225 Bog

6229 Mixed Lowland Shrub

623 Emergent Wetland

6230 Cattail

6231 Phragmites

6232 Wet Prairie

6233 Wet Meadow

6239 Mixed Emergent Wetland

629 Mixed Non-forest Wetland

7 Bare/Sparsely Vegetated

710 Sand, Soil

720 Exposed Rock

730 Mud Flats

790 Other Bare/Sparsely Vegetated

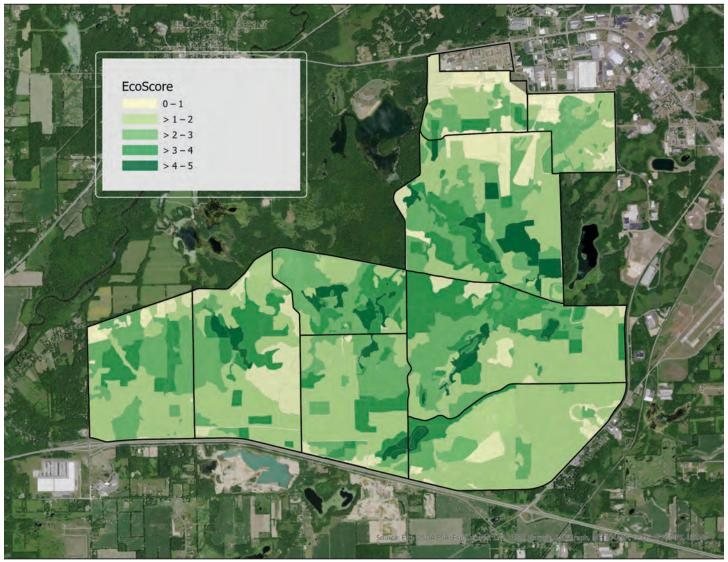


Figure A2. Distribution of Eco Scores across MiFI Stands (see Table 1, pg 7 and included below for convenience).

EcoScore	Stands	Acres
0	40 8%	530 7%
1	40 8%	435 6%
1.5	25 5%	513 7%
2	124 25%	2,550 35%
2.5	54 11%	958 13%
3	90 18%	830 11%
3.5	45 9%	820 11%
4	50 10%	384 5%
4.5	14 3%	190 3%
5	16 3%	179 2%
Total:	498	7,387
(0-2)	229 46%	4027 55%
(2.5-4.0)	239 48%	2992 41%
(4.5-5.0)	30 6%	369 5%
Total:	498	7,387

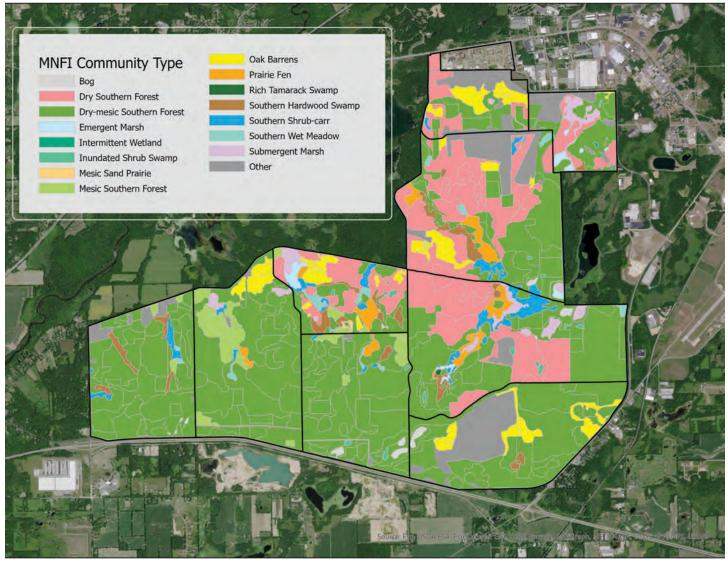


Figure A3. Distribution of MNFI Natural Community types across MiFI Stands (see Table 2, pg 7 and included below for convenience).

MNFI Community	S	tands	А	cres
Terrestrial (Upland) Class				
Dry Southern Forest	49	9.84%	1,200	16.24%
Dry-mesic Southern Forest	213	42.77%	4,249	57.51%
Mesic Sand Prairie	1	0.20%	4	0.05%
Mesic Southern Forest	24	4.82%	186	2.52%
Oak Barrens	29	5.82%	329	4.45%
Subtotal:	316	63%	5967	81%
Palustrine (Wetland) Class				
Bog	6	1.20%	28	0.37%
Emergent Marsh	10	2.01%	42	0.57%
Intermittent Wetland	1	0.20%	1	0.01%
Inundated Shrub Swamp	15	3.01%	21	0.29%
Prairie Fen	10	2.01%	129	1.75%
Rich Tamarack Swamp	1	0.20%	2	0.02%
Southern Hardwood Swamp		4.62%	147	1.99%
Southern Shrub-carr	26	5.22%	154	2.08%
Southern Wet Meadow	13	2.61%	46	0.62%
Submergent Marsh	16	3.21%	121	1.64%
Subtotal:	121	24%	691	9%
No Class				
NA	61	12.25%	730	9.88%
Total:	498		7,387	

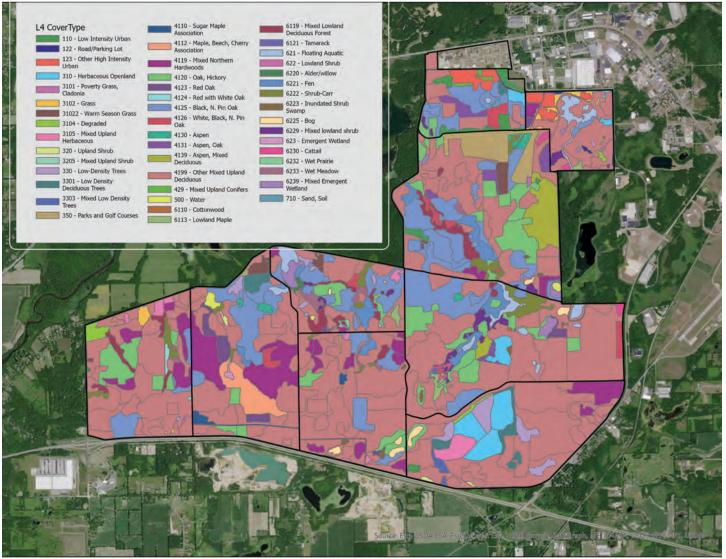


Figure A4. Distribution of L4 cover types across MiFI Stands (see Table 3, pg 8).

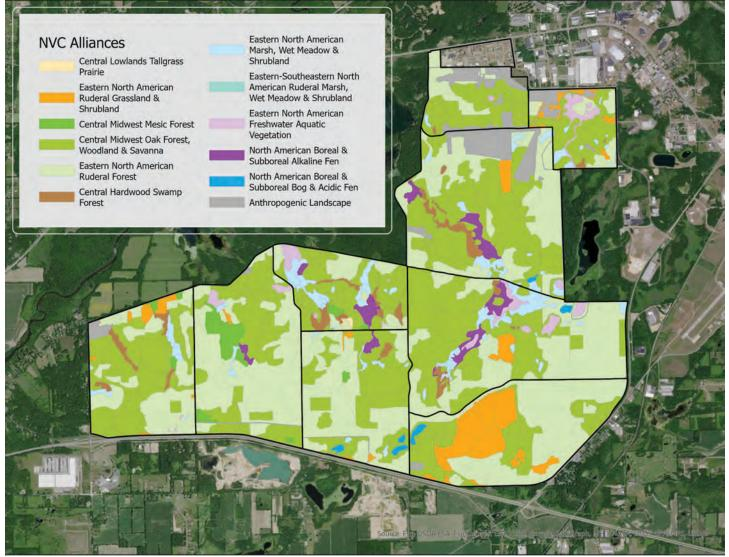


Figure A5. Distribution of NVC Alliances across MiFI Stands (see Table 4, pg 10).

Table A2. Hierarchy of NVC Alliances within Groups and Macrogroups, and crosswalk to MNFI Natural Community Classification.

	Macrogroup or Group Name	
Code	Alliance Name	MNFI Community
M012	Central Midwest Oak Forest, Woodland & Savanna Macrogroup	Č.
G181	Central Midwest Oak Openings & Barrens Group	
A1492	Black Oak - Northern Pin Oak Wooded Grassland Alliance	Oak barrens
G649	North-Central Oak - Hickory Forest & Woodland Group	
		Dry-mesic
A3323	White Oak - Northern Red Oak - Hickory species North-Central Forest Alliance	southern forest
		Dry and Dry-
		mesic southern
A3326	Black Oak - White Oak North-Central Forest Alliance	forest
M013	Eastern North American Ruderal Forest Macrogroup	
G030	Eastern North American Native Ruderal Forest Group	
A3228	Tuliptree - Black Walnut - Black Locust Ruderal Forest Alliance	NA
A3229	Red Maple - Black Cherry - Eastern White Pine Ruderal Forest Alliance	NA
A4183	Box-elder - Green Ash - Quaking Aspen Ruderal Forest Alliance	NA
M054	Central Lowlands Tallgrass Prairie Macrogroup	
G333	Central Tallgrass Prairie Group	
0000		Mesic sand
A4057	Big Bluestem - Indiangrass - Stiff Tickseed Central Grassland Alliance	prairie
M069	Eastern North American Marsh, Wet Meadow & Shrubland Macrog	1
G125	Eastern North American Freshwater Marsh Group	IUUP
0120		Emergent
		marsh/Southern
A1436	Narrowleaf Cattail - Broadleaf Cattail - Bulrush species Deep Marsh Alliance	wet meadow
M1430	Wartowiear Cattain - Dioactear Cattain - Dunush species Deep Warsh Amarice	wet meadow
A3664	Hardstem Bulrush - River Bulrush - Softstem Bulrush Marsh Alliance	Emergent marsh
G770	Midwest Wet Prairie, Wet Meadow & Shrub Swamp Group	0
		Southern wet
A4105	Sedge species - Canada Bluejoint Midwest Wet Meadow Alliance	meadow
		Southern shrub
	Red-osier Dogwood - Gray Alder - Common Buttonbush Midwest Shrub Swamp	carr/Inundated
A4378	Alliance	shrub swamp
M108	Eastern North American Freshwater Aquatic Vegetation Macrogre	
G114	Eastern North American Freshwater Aquatic Vegetation Group	
	American White Water-lily - Pond-lily species - Watershield Aquatic Vegetation	Submergent
A4064	Alliance	marsh
121001	Pondweed species - Hornwort species - Waterweed species Aquatic Vegetation	Submergent
A4066	Alliance	marsh
111000	Duckweed species - Watermeal species - Common Duckmeat Aquatic Vegetation	Submergent
A4147	Alliance	marsh
M123	Eastern North American Ruderal Grassland & Shrubland Macrogr	
G059	Eastern North American Ruderal Meadow & Shrubland Group	<u>own</u>
0037	Lastern Horm American Kaderai Medalow & Shrubiana Group	
A1190	Orchardgrass - Fescue species - Canada Goldenrod Ruderal Mesic Meadow Alliance	NA
A1170	Canada Bluegrass - Gray Goldenrod - Spotted Knapweed Ruderal Dry Meadow &	11/1
	\sim analy for stars - view viewer of - should be bladweet blue at the weather α	
A3934	Shrubland Alliance	NA

	Macrogroup or Group Name	
		MNFI
Code	Alliance Name	Community
	Common Buckthorn - Multiflora Rose - Autumn-olive Ruderal Mesic Shrubland	
A3935	Alliance	NA
M303	Eastern-Southeastern North American Ruderal Marsh, Wet Meadow & Shrubl	and Macrogroup
G556	Eastern Ruderal Wet Meadow & Marsh Group	
A1381	Reed Canarygrass Ruderal Marsh Alliance	NA
M503	Central Hardwood Swamp Forest Macrogroup	
G918	Central Appalachian-Northeast Alkaline Swamp Group	
		Southern
		hardwood
A3881	Red Maple - Ash species - Swamp White Oak Swamp Forest Alliance	swamp
		Rich tamarack
A4397	Tamarack - White Pine - Red Maple Midwest Swamp Alliance	swamp
M876	North American Boreal & Subboreal Bog & Acidic Fen Macrogro	oup
G748	Eastern North American Boreal-Subboreal Bog & Acidic Fen Group	0
A4399	Leatherleaf / Few-seed Sedge Bog Alliance	Bog
M877	North American Boreal & Subboreal Alkaline Fen Macrogroup	<u>)</u>
G183	Midwest Prairie Alkaline Fen Group	
A3704	Shrubby-cinquefoil / Riddell's Goldenrod - Big Bluestem Graminoid Fen Alliance	Prairie fen
M882	Central Midwest Mesic Forest Macrogroup	
G021	North-Central Beech - Maple - Basswood Forest Group	
		Mesic southern
A0220	Sugar Maple - American Basswood - Northern Red Oak Forest Alliance	forest

 Table A3. Descriptions of NVC Alliances (see https://usnvc.org/explore-classification/).

Alliance AKA	Acode	Description
Black Oak - Northern Pin Oak Barrens	A1492	
		This fire-dependent oak barrens alliance is found in the Great Lakes region and northeastern Great Plains. Herbaceous species dominate this alliance, but trees and shrubs are common and can be abundant in the prolonged absence of fire. Trees and shrubs may be scattered across the landscape or clumped. The most abundant trees are <i>Quercus macrocarpa</i> and <i>Quercus ellipsoidalis</i> , which have a height of 5-15 m and an open canopy (10-60%). Cover in the tall-shrub and low-shrub layers varies from 0-40%. Short-shrub species include <i>Amorpha canescens, Corylus americana, Rhus glabra</i> , and <i>Toxicodendron radicans</i> . <i>Symphoricarpos occidentalis</i> can be common on heavier soils. The herb layer is dominated by graminoids, with forbs more prominent in shaded areas. Herbaceous species include <i>Ambrosia psilostachya, Amphicarpaea bracteata, Andropogon gerardii, Artemisia ludoviciana, Calamovilfa longifolia, Carex pensylvanica, Carex</i> spp., <i>Comandra umbellata, Hesperostipa spartea, Parthenocissus quinquefolia, Schizachyrium scoparium</i> , and <i>Sorghastrum nutans</i> . Stands of this alliance are found on well-drained, coarse-textured sandy soils derived from glacial outwash or end moraine formations. Soils range from almost pure sand, to loamy sand, to sandy loam. The soils have low fertility, organic matter, and moisture-retention capacity. Factors which affect seasonal soil moisture are strongly related to variation in this type; slope, aspect, topographic position, elevation, depth to water table, and presence or absence of less permeable soil layers are among these factors. The conditions were also favorable to periodic fires, necessary to maintain the open structure and floristic composition.
North-Central White Oak - Hickory Forest	A3323	This dry-mesic oak forest alliance is widely distributed in the central Midwest region of the United States and possibly in southwest Ontario, Canada. Stands are 15-25 m tall, with a closed, deciduous canopy. The shrub and herbaceous strata are typically well-developed. <i>Quercus alba</i> usually dominates, either alone or in combination with <i>Quercus rubra</i> (especially on moister sites) and sometimes <i>Quercus velutina</i> and <i>Quercus falcata</i> (especially on drier sites). <i>Carya</i> species (particularly <i>Carya</i> <i>tomentosa</i> , <i>Carya glabra</i> , or <i>Carya ovata</i>) are typically common either in the canopy or subcanopy. Other associates include <i>Fraxinus americana</i> , <i>Ulmus</i> <i>americana</i> , <i>Tilia americana</i> , <i>Acer saccharum</i> , <i>Acer rubrum</i> , and more locally, <i>Quercus macrocarpa</i> and <i>Quercus ellipsoidalis</i> . Stands are found on gentle to moderately steep lower to upper slopes on uplands and on steep valley sides. The soils are moderately deep to deep and vary from silts to clays and loams. The parent material ranges from glaciated till to unglaciated soils over limestone, shale, sandstone and other bedrock types. Stands are fire-dependent, and in its absence, many stands are succeeding to types dominated by <i>Acer saccharum</i> , <i>Tilia americana</i> , <i>Acer rubrum</i> , and other mesic tree associates.

Alliance AKA	Acode	Description
North-Central Black Oak - White Oak Forest	A3326	This dry oak forest alliance is found throughout the central midwestern United States and southwestern Ontario, Canada. The tree canopy is moderately closed, occasionally scrubby, and with typically 60-100% cover. <i>Quercus velutina</i> is the dominant tree species with <i>Quercus alba</i> and <i>Carya</i> spp. as common associates. Typical shrubs and small trees include <i>Cornus florida, Corylus americana, Ostrya</i> <i>virginiana, Sassafras albidum, Vaccinium</i> spp., <i>Viburnum acerifolium</i> , and <i>Hamamelis virginiana</i> . Some common herbs (but this list is incomplete) include <i>Amphicarpaea bracteata, Danthonia spicata, Antennaria plantaginifolia,</i> <i>Desmodium nudiflorum</i> , and <i>Prenanthes altissima</i> . Stands can be found on mid to upper slopes and terraces where dry or dry-mesic conditions persist and where soils are more sandy and/or rocky. Many stands are found on coarser-textured soils. These forests require a combination of drought and fire to persist.
Ruderal	A3228	
Tuliptree - Black		
Walnut - Black		
Locust Forest		This alliance includes deciduous forests dominated by <i>Gleditsia triacanthos, Juglans</i> <i>nigra, Liriodendron tulipifera</i> , or <i>Robinia pseudoacacia</i> primarily in areas which were once clearcut, old fields, or cleared by fire or other natural disturbances, and then planted to these species, but with no regular maintenance. Three suballiances are recognized based on dominant species: (1) <i>Liriodendron tulipifera</i> stands occur on old clearcut sites and old fields. This suballiance includes pure, often even-aged stands of <i>Liriodendron tulipifera</i> . Associated species vary with geographic location. Throughout most of the range of this suballiance <i>Acer rubrum, Robinia</i> <i>pseudoacacia, Betula lenta, Acer saccharum</i> , and <i>Acer negundo</i> are common components. (2) <i>Juglans nigra</i> - <i>Gleditsia triacanthos</i> stands are often associated with former homesites or other disturbances on fertile alluvial deposits. Associated canopy trees vary from site to site and can include <i>Liriodendron tulipifera, Juglans</i> <i>cinerea, Robinia pseudoacacia, Fraxinus americana, Ulmus americana, Platanus</i> <i>occidentalis, Acer saccharum, Acer nigrum</i> , and <i>Morus rubra</i> . The shrub layer may or may not be well-developed; common species include <i>Asimina triloba, Viburnum</i> <i>prunifolium, Lindera benzoin, Corylus americana</i> , and the exotic invasive <i>Rosa</i> <i>multiflora</i> . (3) <i>Robinia pseudoacacia</i> stands occur in pure stands or makes up the majority of the canopy. These are short-lived forests that typically result from planting or invasion following land abandonment or fire, or from other severe disturbance.

Description

Alliance AKA Acode

Northeastern A3229 Ruderal Conifer -Hardwood Forest

> This early-successional forest vegetation of the northeastern United States occurs on sites that are becoming reforested after having been cleared for agriculture or otherwise heavily modified in the past. Environmental setting varies, but generally sites are dry-mesic to mesic, with small seepage inclusions in some examples. Physiognomy of this vegetation is highly variable, ranging from closed forest to open woodland and scrub. The generalist set of native, non-planted species include a combination of tree species, such as Acer rubrum, Fraxinus americana, Liriodendron tulipifera, Pinus strobus, and Prunus serotina. Other associates can include Acer negundo, Acer saccharinum, Ailanthus altissima, Amelanchier spp., Betula lenta, Betula populifolia, Juglans nigra, Juniperus virginiana, Pinus strobus, Populus grandidentata, Quercus spp., Robinia pseudoacacia, Sassafras albidum, and Ulmus americana. The low-shrub layer, if present, is usually characterized by the presence of *Rubus* spp. such as *Rubus allegheniensis*, *Rubus flagellaris*, *Rubus* hispidus, or Rubus phoenicolasius. This layer is often dominated by exotic species such as Berberis thunbergii, Crataegus spp., Lonicera morrowii, Lonicera tatarica, Rhamnus cathartica, and Rosa multiflora. The herbaceous layer is variable, often containing grasses and forbs of both native and exotic origin. The invasive species Alliaria petiolata, Microstegium vimineum, and Polygonum cespitosum can be abundant in this disturbed forest type. These forests are often young and resulted from the colonization of old agricultural fields by woody species. Recent disturbance or abundant invasive species give these forest stands a weedy character. It is unlikely that these stands will succeed to a natural plant community dominated by native species.

Ruderal Box- A4183 elder - Green

Ash - Quaking Aspen Forest This upland forest alliance is found in the north-central United States. The moderately open to closed tree canopy is dominated by early-successional native trees, particularly *Acer negundo, Fraxinus pennsylvanica*, and *Populus tremuloides*. *Prunus serotina* can be common and many other native or exotic species can be present at lower levels, including planted conifers in some stands.

Alliance AKA Central Mesic Tallgrass Prairie	Acode A4057	Description
		This mesic tallgrass prairie alliance occurs mainly in the glaciated midwestern United States and southern Ontario with outliers in north-central Kansas and adjacent Nebraska. Tallgrasses dominate the moderate to dense vegetation cover. <i>Andropogon gerardii</i> and <i>Sorghastrum nutans</i> are the most widespread and common species. <i>Panicum virgatum, Schizachyrium scoparium</i> , and <i>Sporobolus heterolepis</i> are frequent associated grasses. Forb composition tends to vary more than the grasses with a wide variety possible. <i>Aletris farinosa, Coreopsis palmata, Dalea candida, Eryngium yuccifolium, Helianthus pauciflorus ssp. pauciflorus, Liatris pycnostachya, Liatris spicata, Oligoneuron rigidum, Ratibida pinnata, Rosa carolina, Rudbeckia hirta, and Symphyotrichum ericoides are a few. Amorpha canescens</i> , a sub-shrub species, and <i>Salix humilis</i> are also typically present. This alliance is found on flat to rolling landscapes. Soils are usually fine-textured but one variant occurs on sandy soils near the southern Great Lakes.
Eastern Cattail - Bulrush Deep Marsh	A1436	
Eastern Bulrush Deep Marsh	A3664	
		This alliance is found in the northeastern United States and adjacent southern Canada. Vegetation is characterized by medium to tall graminoids which typically range from 1 to over 2 m. The vegetation is moderately dense to dense. Some stands are heavily dominated by one or two <i>Schoenoplectus</i> spp., while others have several graminoids common throughout the stand. The most abundant species are typically <i>Schoenoplectus acutus, Bolboschoenus fluviatilis</i> , and <i>Schoenoplectus</i> <i>tabernaemontani</i> . Species composition and abundance can vary from year to year depending mostly on water level fluctuations. In most years, typical species include <i>Lemna</i> spp., <i>Phragmites australis, Schoenoplectus americanus</i> (in alkaline stands), <i>Triglochin maritima</i> (in alkaline stands), <i>Typha latifolia</i> , and <i>Utricularia</i> <i>macrorhiza</i> . <i>Potamogeton</i> spp. often occur in the deeper parts of stands of this alliance and where emergent species are not densely packed. Shrubs, such as <i>Salix</i> spp., are not common but may become established in shallow water areas. During droughts, species more tolerant of low water, such as <i>Polygonum amphibium</i> , may invade and alter the species composition of stands. Stands of this alliance are flooded for most or all of the growing season and can range from having no water (exposed soil) to water approximately 1.5 m deep, but usually it is less than 1 m. Within a stand, water levels can vary by up to 1 m during the year. The water can be fresh to mildly saline throughout most of this alliance's range. Across its range, soils are deep, poorly drained, muck, peat, or mineral.
Midwest Sedge - Bluejoint Wet Meadow	A4105	DESCRIPTION NOT AVAILABILE
Midwest Mixed Shrub Swamp	A4378	DESCRIPTION NOT AVAILABILE

Alliance AKA Water-lily - Pond-	Acode A4064	Description
lily Aquatic Vegetation		This alliance, common throughout most of the eastern and central United States and adjacent Canadian provinces, contains vegetation which may occur in a variety of slow-moving waterbodies, including rivers, millponds, streams, shallow ponds or lakes, or on shores of deeper waterbodies including freshwater tidal areas. Stands are dominated by hydromorphic-rooted aquatic plants, typically <i>Nuphar</i> spp., with or without <i>Nymphaea odorata</i> and <i>Nymphoides aquatica</i> . Emergent vegetation is less than 25%, and typically plant species diversity is low. Other species present may include <i>Utricularia</i> spp., <i>Potamogeton</i> spp., and others. In the north, <i>Brasenia schreberi</i> may be locally dominant. Other characteristic northern species include <i>Nymphaea tetragona</i> and <i>Potamogeton amplifolius</i> . Associates found in the Midwest include <i>Polygonum amphibium</i> . Stands of this alliance are permanently to semipermanently flooded, and water depth is generally greater than 0.5 m and up to 2 m.
Pondweed - Hornwort - Waterweed Aquatic Vegetation	A4066	This alliance is widespread in the eastern United States and adjacent Canada from the western tallgrass prairies to the Atlantic Coast. Submergent vegetation dominates. Typical dominants are <i>Potamogeton</i> spp., including <i>Potamogeton</i> natans, <i>Potamogeton</i> zosteriformis, and <i>Potamogeton</i> richardsonii; Ceratophyllum spp., including Ceratophyllum demersum; Elodea spp., including Elodea canadensis; and Myriophyllum spp., including Myriophyllum verticillatum. Other associated species include emergents such as Zizania palustris, Utricularia macrorhiza, Nuphar spp., Ranunculus longirostris, Chara spp., Lemna spp., Spirodela polyrrhiza, and Vallisneria americana. This common alliance is found in permanently flooded wetlands with water usually less than 2 m deep.
Duckweed Aquatic Vegetation	A4147	This aquatic association of floating vegetation is known to occur throughout temperate eastern North America. <i>Lemna</i> spp. <i>Spirodela polyrrhiza</i> , and <i>Wolffia</i> spp. typically dominate but may be mixed with other plant taxa. These small plants may float on the water's surface or become stranded and possibly rooted during drawdown periods. The composition of examples varies across this wide distributional range. Associated rooted floating aquatics include <i>Potamogeton</i> spp., <i>Sagittaria</i> spp., or <i>Polygonum</i> spp. While these latter species are rooted submerged species, and technically not part of the strictly floating community, they do intermingle. Biomass can be abundant under eutrophic conditions. This alliance occupies wetlands that are permanently, semipermanently or seasonally flooded. Water chemistry is fresh. The standing water habitat is relatively shallow, generally less than 2-4 m and occurs as ponds, lakes, ditches, stock ponds, and backwater sloughs of river and stream channels. Standing water for much or most of the growing season is characteristic. Depth of the water is of no consequence to floating plants; they occur where the wind pushes them.

Alliance AKA	Acode	Description
Northern & Central Ruderal Mesic Old-field Meadow	A1190	
Meduow		This broadly defined type includes mesic abandoned pastures and agricultural fields and is largely composed of non-native cool-season grasses and herbs (generally of European origin) in the early stages of succession. The fields are typically mowed every one to five years. Physiognomically, these grasslands are generally composed of mid-height (0.5 to 1 m tall) grasses and forbs, with occasional scattered shrubs (<25%). Species composition varies from site to site, depending on land-use history and perhaps soil type, but in general this vegetation is quite wide-ranging in northeastern and midwestern states and at higher elevations (610-1220 m [2000-4000 feet]) in the southeastern states. Dominant grasses vary from site to site but generally include the exotic grasses <i>Agrostis stolonifera</i> , <i>Agrostis hyemalis</i> , <i>Anthoxanthum</i> <i>odoratum</i> , <i>Bromus inermis</i> , <i>Bromus tectorum</i> , <i>Dactylis glomerata</i> , <i>Schedonorus</i> <i>arundinaceus</i> , <i>Lolium perenne</i> , <i>Phleum pratense</i> as well as weedy natives such as <i>Elymus repens</i> , <i>Poa pratensis</i> , and, less commonly, <i>Schizachyrium scoparium</i> . Forbs may be minor or dominant and include the exotic forbs <i>Achillea millefolium</i> , <i>Cerastium arvense</i> (and hybrids), <i>Daucus carota</i> , <i>Hieracium</i> spp., <i>Vicia cracca</i> , as well as weedy natives such as <i>Ambrosia artemisiifolia</i> , <i>Asclepias syriaca</i> , <i>Euthamia</i> <i>graminifolia</i> , <i>Oenothera biennis</i> , <i>Potentilla simplex</i> , <i>Solidago altissima</i> , <i>Solidago</i> <i>canadensis</i> , <i>Solidago juncea</i> , <i>Solidago nemoralis</i> , <i>Solidago rugosa</i> , <i>Trifolium</i> spp., <i>Symphyotrichum lanceolatum</i> , <i>Symphyotrichum lateriflorum</i> , <i>Symphyotrichum novae- angliae</i> , and many others. This vegetation is quite wide-ranging in northeastern and midwestern states and possibly occurs at higher elevations in the southeastern states and southern Canada.
Northern & Central Ruderal Dry Old-field	A3934	This alliance includes three variants of dry ruderal grasslands: (1) Dry semi-natural
Meadow & Shrubland		grasslands found on sandy or rock substrates and includes weedy native grasses <i>Festuca</i> spp., <i>Poa compressa</i> , and <i>Schizachyrium scoparium</i> , and an assortment of dry invasive forbs such as <i>Centaurea stoebe ssp. micranthos</i> and <i>Solidago</i> <i>nemoralis</i> ; (2) Vegetation dominated by the weedy native <i>Andropogon virginicus</i> <i>var. virginicus</i> that occurs on old fields, pastures, and rocky sites. Associated species vary with geography and habitat and include a mix of native and exotic species; and (3) Invasive grass dune vegetation, including stands of the non-native sedge <i>Carex</i> <i>kobomugi</i> that invades and overtakes coastal sand dunes dominated by <i>Ammophila</i> <i>breviligulata</i> and/or <i>Panicum amarum var. amarum</i> . It is reported along the central

New Jersey coast and at First Landing/Seashore State Park in Virginia.

Alliance AKA	Acode	Description
Northern & Central Ruderal Mesic Old-field Shrubland	A3935	
		This alliance is common in former agricultural areas in the northeastern and midwestern United States and temperate regions of eastern Canada. It comprises primarily shrubby old fields dominated by exotic shrubs, such as <i>Berberis</i> thunbergii, Elaeagnus angustifolia, Euonymus alatus, Lonicera japonica, Lonicera morrowii, Ligustrum vulgare, Rhamnus cathartica, and Rosa multiflora, as well as weedy natives, such as <i>Cornus racemosa, Rhus glabra, Rhus typhina</i> , and Viburnum prunifolium Less commonly, Gaylussacia baccata, Vaccinium pallidum, Vaccinium stamineum, and/or Vaccinium angustifolium may be dominant. Sapling or small trees are often present but form <10% cover; they include exotic trees such as Robinia pseudoacacia, and many weedy natives, such as <i>Acer rubrum, Betula populifolia, Cornus florida, Fraxinus americana, Juglans nigra, Juniperus virginiana, Populus deltoides, Prunus serotina</i> , and <i>Prunus virginiana</i> . The herbaceous layer is variable depending on the density of shrub cover. Common species include exotics such as <i>Achillea millefolium, Agrostis gigantea, Alliaria petiolata, Anthoxanthum odoratum, Bromus inermis, Centaurea</i> spp., <i>Daucus carota, Galium mollugo, Schedonorus arundinaceus, Trifolium repens</i> , as well as weedy natives such as <i>Euthamia graminifolia, Festuca rubra, Monarda fistulosa, Oxalis stricta, Poa pratensis, Solidago rugosa, Solidago gigantea</i> , and <i>Solidago nemoralis</i> , among many others. Vines can be absent or dominant, sometimes covering the tall and short shrubs. Common vines are exotic <i>Celastrus orbiculatus</i> and <i>Lonicera japonica</i> , and weedy natives such as <i>Parthenocissus quinquefolia, Toxicodendron radicans, Vitis aestivalis</i> , and Vitis labrusca.
Eastern Ruderal Reed	A1381	
Canarygrass Marsh		This alliance is found throughout the northeastern and midwestern United States, but its distribution as a natural type is complicated elsewhere. Stands are typically minerotrophic wetlands rather than river shores. Stands are dominated by <i>Phalaris</i> <i>arundinacea</i> , which tends to occur in monocultures or associated with <i>Calamagrostis canadensis</i> . Other associates in the Northeast include <i>Agrostis</i> <i>gigantea</i> , <i>Alnus incana</i> or <i>Alnus serrulata</i> , <i>Viburnum dentatum</i> , and <i>Viburnum</i> <i>nudum</i> . Western stands tend to be monotypic. Further work is required to resolve the natural versus introduced nature of this type in North America before a thorough alliance description can be completed.
Midwest Red	A3881	
Maple - Ash Rich Swamp		This alliance includes shallow depressional or seepage swamp forests in the north- central region of the U.S. Hardwood swamp stands are dominated by <i>Acer rubrum</i> , <i>Acer saccharinum</i> , <i>Fraxinus pennsylvanica</i> , and <i>Ulmus americana</i> . Other swamp tree species that may be present include <i>Fraxinus nigra</i> and <i>Quercus bicolor</i> . Swamps are seasonally wet. Flooding typically occurs during the winter and spring and often extends into the growing season; water may be ponded for most of the year in shallow depressions.

Alliance AKAAcodeDescriptionMidwest ConiferA4397Hardwood Rich
SwampDESCRIPTION NOT AVAILABILEEastern Boreal-
Subboreal BogA4399Midwest Prairie
FenA3704

This alliance is currently found in the north-central Midwest of the United States and perhaps in southwestern Ontario, Canada. Stands are a variable combination of low shrubs and herbs on minerotrophically rich mucks, often called prairie fens. The shrub layer is low (0.5-1 m) and varies from scattered to dense cover over a dense herbaceous layer. Patterning within large fens may occur, leading to recognizable zones, such as sedge flats, which occur around the spring discharge; fen meadows, which occur in the adjacent saturated zone as a variable combination of shrubs and herbs; and tall-shrub fens, which occur on more elevated portions or edges of the fen. The most consistent shrub dominant is Dasiphora fruticosa ssp. floribunda, but other shrubs include Salix candida. Typical herbaceous associates include a variety of sedges that vary across the range of the alliance, including *Carex sterilis*, *Carex* lasiocarpa, and Carex stricta. Many prairie species may be typically associated, including Andropogon gerardii, Oligoneuron ohioense, Sorghastrum nutans, Sporobolus heterolepis, and others. Fire probability is higher in prairie fens than in most other fens. Soils are saturated mucks, neutral to alkaline, marly, and with excessive water-retaining capacity.

	Acode	Description
Sugar Maple - American Basswood - Northern Red Oak Forest	A0220	This alliance, found in the midwestern United States, forms the westernmost portion of the mesic deciduous forests that occupy much of the eastern United States. Stands of this alliance are found on well-drained, nutrient-rich loamy soils to dry-mesic fine sandy loams and loamy sands and have a moderately dense to dense tree canopy dominated by some combination of <i>Acer saccharum, Quercus rubra</i> , and <i>Tilia americana</i> . Other common canopy species include <i>Acer rubrum, Carya</i> spp., <i>Celtis occidentalis, Fraxinus pennsylvanica, Quercus alba</i> , and <i>Ulmus</i> spp. <i>Carpinus caroliniana</i> (in the southern half of this alliance's range) and <i>Ostrya virginiana</i> are characteristic subcanopy trees. The dense canopy tends to inhibit the formation of a significant shrub layer. Scattered shrubs of <i>Acer spicatum</i> (in the north), <i>Corylus americana, Hamamelis virginiana, Ribes</i> spp., <i>Sambucus</i> spp., <i>Viburnum acerifolium</i> (in the north), and <i>Zanthoxylum americanum</i> may be found in stands of this alliance. Spring ephemerals are a distinctive part of the herbaceous layer, especially in the southern part of this alliance's range. Common herbaceous species include <i>Anemone quinquefolia, Carex pensylvanica, Claytonia</i> spp., <i>Dicentra cucullaria, Erythronium</i> spp., <i>Eurybia macrophylla</i> (in the north), <i>Hepatica nobilis var. acuta, Laportea canadensis, Polygonatum pubescens, Sanicula odorata, Trillium grandiflorum</i> , and <i>Uvularia grandiflora</i> . This alliance tends to be more intolerant of fire than forests on more droughty soils to the south and west. Along the western edge of its range, stands are found on sites protected from fire. The most common disturbance is a single-tree or small-group gap dynamic. Larger windthrow events or fire can occur but typically on a 500- to 1000-year cycle. Those stands with <i>Quercus rubra</i> as the predominant canopy species may result from a combination of natural disturbances, such as slightly more frequent fire, and human-caused disturbances. Conversion to agriculture, logging, and urban developmen
1 0	ADEG	
Landscape Alliance		This alliance is not included in the NVC. It is a placeholder for severely anthropogenically altered elements of the landscape. Stands mapped to this alliance include paved and gravel roads and parking lots, buildings, and mowed lawns.

	MiFI (various			Allianc
Community	categories)	Canopy	Subcanopy	Code
IF Community = Rich				
Famarack Swamp, THEN	I			A4397
F Community = Oak	•			
Barrens, THEN				A1492
IF Community =				
Southern Hardwood				
Swamp, THEN				A3881
		Canopy species $>= 40 \% =$		
		Quercus velutina OR Quercus		
		alba OR Quercus velutina X		
		rubra OR Quercus		
IF Community = Dry		ellipsoidalis OR Carya glabra,		
Southern Forest, AND		THEN Canopy species >= 40 % =		A3326
		Canopy species $\geq 40\%$ = Quercus velutina OR Quercus		
		alba OR Quercus velutina X		
IF Community = Dry-		rubra OR Quercus		
mesic Southern Forest,		ellipsoidalis OR Carya glabra,		
AND		THEN		A3326
				110020
		Canopy species >= 40 % =		
IF Community = Dry-		Quercus alba OR Quercus		
mesic Southern Forest,		rubra OR Quercus macrocarpa		
AND		or Carya glabra, THEN		A3323
		Canopy species >= 40 % =		
		Quercus rubra OR Acer		
IF Community = Mesic		saccharum OR Celtis		
Southern Forest, AND		occidentalis		A0220
	IF $Up_Low = Upland$	Canopy species >= 40 % =		
	OR Upland w/ Low,	Acer rubrum OR Prunus		
	AND	serotina		A3229
		Canopy species $>= 40 \% =$		
		Robinia pseudoacacia OR		
	IF Up_Low = Upland OP_{1} Upland (I)	Juglans nigra OR		
	OR Upland w/ Low,	Liriodendron tuliperfia OR		1 2220
	AND IF Up_Low = Upland	Picea abies Canopy species >= 40 % =		A3228
	OR Upland w/ Low,	Callopy species $>= 40\%$ = Populus tremuloides OR		
	AND	Populus grandidentata		A4183
IF Community = Mesic		r opunus granunuuntata		114105
Sand Prairie, THEN				A4057
IF Community =Prairie				
Fen, THEN				A3704
IF Community =Bog,				
THEN				A4399
IF Community =	Low_Shrub = Medium:			
Inundated Shrub Swamp	10-40% OR High: 40-			
OR Southern Shrub-carr,	70% OR Full: >70%,			
AND	THEN			A4378

	MiFI (various			Alliance
Community	categories)	Canopy	Subcanopy	Code
IF Community =				
Southern Wet Meadow				
OR Emergent Marsh OR				
Intermittent Wetland,			Subcanopy species = Full:	
AND			>70% = Typha spp.	A1436
IF Community =				
Southern Wet Meadow				
OR Emergent Marsh,			Subcanopy species = Full:	1 4 9 0 4
AND			>70% = Phalaris arundinacea	A1381
IF Community = Southern Wet Meadow				
			Subconceru creaciae — Fully	
OR Emergent Marsh,			Subcanopy species = Full: > 70% = Luthrum soliconia	A3030
AND IF Community =			>70% = Lythrum salicaria	A3030
Southern Wet Meadow				
OR Emergent Marsh,			Subcanopy species = Full:	
AND			>70% = Phragmites australis	A1431
AND			Subcanopy species <= High:	A1431
			40-70% = Phragmites	
IF Community =			australis OR Phalaris	
Southern Wet Meadow,			arundinacea OR Lythrum	
AND			salicaria OR Typha spp.	A4105
			Subcanopy species <= High:	
			40-70% = Phragmites	
			australis OR Phalaris	
IF Community =			arundinacea OR Lythrum	
Emergent Marsh, AND			salicaria OR Typha spp.	A3664
IF Community =			Subcanopy species	
Submergent Marsh, AND			INCLUDES Nymphaea spp.	A4064
			Subcanopy species	
			INCLUDES Potamogeton	
IF Community =			spp. and DOES NOT	
Submergent Marsh, AND			INCLUDE Nymphaea spp.	A4066
			Subcanopy species	
			INCLUDES Lemna spp. and	
IF Committee			DOES NOT INCLUDE	
IF Community =			Nymphaea spp. OR	
Submergent Marsh, AND	IF L4 = "310 -		Potamogeton spp.	A4147
IE Communiter NA on				
IF Community = NA or $(h l = h)$ AND	Herbaceous Openla	na ,		A 1100
no call or (blank), AND	AND IF L4 = "310 -			A1190
IF Community = NA or	Herbaceous Openla	nd"		
no call <i>or</i> (<i>blank</i>), AND	AND	uu ,		A3934
no can or (brank), AND	IF $L4 = "320 - Upla$	nd		A3734
	Shrub" OR "3205 -			
IF Community = NA or	Mixed Upland Shru	h"		
no call <i>or</i> (<i>blank</i>), AND	THEN	σ,		A3935
	1111/13			110700

	MiFI (various			Alliance
Community	categories)	Canopy	Subcanopy	Code
	L4 = "330 - Low			
	Density Trees" OR			
	"3301 - Low Density			
	Decidous Trees" OR			
IF Community $=$ NA or	"3303 - Mixed Low			
no call or (blank), AND	Density Trees", THEN			A3935
	IF L4 = "3104 -			
	Degraded" OR "122 -			
	Road/Parking Lot" OR			
	"110 - Low Intensity			
	Urban" OR "123 -			
	Other High Intensity			
	Urban", THEN			ADEG

Table B1. Global element ranking definitions.

	Global Rank	DEFINITION
GX	Presumed Extinct (species) or Eliminated(ecosystems)	Not located despite intensive searches and virtually no likelihood of rediscovery (species); Eliminated throughout its range, due to loss of key dominant and characteristic taxa and/or elimination of the sites and ecological processes on which the type depends (ecosystems).
GH	Possibly Extinct (species) or Eliminated (ecosystems)	Known from only historical occurrences but still some hope of rediscovery. Examples of evidence include (1) that a species has not been documented in approximately 20-40 years despite some searching and/or some evidence of significant habitat loss or degradation; (2) that a species or ecosystem has been searched for unsuccessfully, but not thoroughly enough to presume that it is extinct or eliminated throughout its range.
G1	Critically Imperiled	At very high risk of extinction or elimination due to very restricted range, very few populations or occurrences, very steep declines, very severe threats, or other factors.
G2	Imperiled	At high risk of extinction or elimination due to restricted range, few populations or occurrences, steep declines, severe threats, or other factors.
G3	Vulnerable	At moderate risk of extinction or elimination due to a fairly restricted range, relatively few populations or occurrences, recent and widespread declines, threats, or other factors.
G4	Apparently Secure	At fairly low risk of extinction or elimination due to an extensive range and/or many populations or occurrences, but with possible cause for some concern as a result of local recent declines, threats, or other factors.
G5	Secure	At very low risk or extinction or elimination due to a very extensive range, abundant populations or occurrences, and little to no concern from declines or threats.

	Global Rank	DEFINITION
GX	Presumed Extinct (species) or Eliminated(ecosystems)	Not located despite intensive searches and virtually no likelihood of rediscovery (species); Eliminated throughout its range, due to loss of key dominant and characteristic taxa and/or elimination of the sites and ecological processes on which the type depends (ecosystems).
GH	Possibly Extinct (species) or Eliminated (ecosystems)	Known from only historical occurrences but still some hope of rediscovery. Examples of evidence include (1) that a species has not been documented in approximately 20-40 years despite some searching and/or some evidence of significant habitat loss or degradation; (2) that a species or ecosystem has been searched for unsuccessfully, but not thoroughly enough to presume that it is extinct or eliminated throughout its range.
G1	Critically Imperiled	At very high risk of extinction or elimination due to very restricted range, very few populations or occurrences, very steep declines, very severe threats, or other factors.
G2	Imperiled	At high risk of extinction or elimination due to restricted range, few populations or occurrences, steep declines, severe threats, or other factors.
G3	Vulnerable	At moderate risk of extinction or elimination due to a fairly restricted range, relatively few populations or occurrences, recent and widespread declines, threats, or other factors.
G4	Apparently Secure	At fairly low risk of extinction or elimination due to an extensive range and/or many populations or occurrences, but with possible cause for some concern as a result of local recent declines, threats, or other factors.
G5	Secure	At very low risk or extinction or elimination due to a very extensive range, abundant populations or occurrences, and little to no concern from declines or threats.

Appendix C. Animal Surveys, Auxiliary Information

Table C1. Sampling locations for rare animal species. See Figures 9-11.

AQUATIC SURVEYS (Mollusks and Fish)

Site Site Name TA Latitude Longitude EOID
A Mott Road Fen South 5 42.296460 -85.324100 6641
B Mott Road Fen South 5 42.296410 -85.323670 N/A
C Cemetery Complex Seeps 4 42.297210 -85.349720 4908
D Cemetery Complex Seeps 4 42.297310 -85.350190 4908
E Territorial Road Fen 9 42.309220 -85.300580 N/A
F Mott Road Fen North 7 42.298460 -85.324100 6641
G Whitman Lake Fen 8 42.291750 -85.309170 10435
H Whitman Lake Fen 8 42.292940 -85.308410 10435
I Territorial Road Fen 9 42.306170 -85.300670 N/A

Slippershell and fish survey locations

Site	Site Name	TA	Latitude	Longitude	Survey target
1	Cemetery Complex Seeps	4	42.297550	-85.350140	Slippershell
2	Territorial Road Fen	9	42.307530	-85.301720	Slippershell
3	Territorial Road Fen	9	42.306220	-85.300580	Slippershell
4	Whitman Lake Fen	8	42.296535	-85.303873	Incidental mussel observation
5	Vlug Lake	2	42.326210	-85.281400	Pugnose shiner
6	Lawler Lake	4	42.302512	-85.353299	Pugnose shiner
7	Whitman Lake	8	42.296290	-85.304190	Pugnose shiner
8	Platform Lake	4	42.303070	-85.339020	Pugnose shiner

HERPETILE SURVEYS (Snakes, turtles, and frogs)

Massa	asauga survey locations				
Site	Site Name	ТА	Latitude	Longitude	Survey Dates
1	Territorial Road Wetland North	7	42.303647	-85.3368143	5/16-17/2018; 5/13/2021
2	Territorial Road Wetland South	7	42.301014	-85.3336527	5/16 & 18/2018, 5/13 & 15/2021
3	Mott Road Fen North A and B	7	42.300140	-85.324529	5/16 & 18 & 23/2018, 5/13-14/2021
4	Mott Road Fen South	5	42.294748	-85.3244806	5/18-19/2018
5	Whitman Lake Fen North A	9	42.306615	-85.3024443	5/17/2018, 5/11-12/2021
6	Whitman Lake Fen South A	8	42.293581	-85.3079893	5/17-/19/2018, 5/11-12/2021

INSECT SURVEYS (Moths and Bees)

F roste	ea enin survey locations				
Site	Site Name	TA	Latitude	Longitude	
1	Mott Road Barrens	7	42.298534	-85.326479	
2	Armstrong Road Barrens	9	42.315893	-85.304050	

Papaipema survey locations

TA Latitude Longitude Date

1	Denso Rd	2 42.329530 -85.281730 09/18/2019	
2	Range Rd	9 42.317170 -85.293920 09/19/2019	
3	Mott Rd Fen	7 42.297670 -85.324530 09/23/2019	
4	Hill Brady	8 42.298590 -85.284790 09/24/2019	
5	Territorial Rd	7 42.305580 -85.334510 09/14/2020	
6	Augusta Rd	4 42.305580 -85.342780 09/17/2020	
7	Mott Rd West	7 42.297670 -85.334950 09/23/2020	

Sprague's pygarctia survey locations

Site Site Name TA Latitude Longitude Date
1 Mott Rd South 5 42.295952 -85.327698 08/15/2019
2 Mott Rd Barrens 7 42.297997 -85.326383 08/15/2019

Bumblee survey locations

Site	Site Name	TA	Latitude	Longitude	# B. auricomus
5	Augusta Rd 1	4	42.306515	-85.342505	
6	Augusta Rd East	7	42.300798	-85.336094	
7	Mott Rd Fen	7	42.298159	-85.324930	1 (EOID 23639)
9	Mott Rd South	5	42.296429	-85.327871	
8	Sand Trail 1	6	42.283659	-85.306832	
1	Territorial Rd 1	7	42.307376	-85.333267	
2	Territorial Rd 2	3	42.300238	-85.365089	3 (EOID 23638)
3	Territorial Rd 3	3	42.296752	-85.375350	1 (EOID 23638)
4	Territorial Rd 4	3	42.283528	-85.375531	

Table C2. Environmental parameters for mussel sampling locations. See Table C1 and Figure 9.

	Site 1	Site 2	Site 3
pН	8.00	8.23	8.27
Conductivity (µS)	-	496	527
Alkalinity (mg/l CaCO ₃)	280	204	196
Hardness (mg/l)	240	195	196
Water temp. (C)	-	26.0	26.7
Boulder	2	-	-
Cobble	30	-	10
Pebble	30	5	20
Gravel	20	-	30
Sand	16	15	30
Silt	2	80	10
Current speed (m/second)	0.33-1	< 0.1	0.5-1
Aquatic vegetation?	Y	Y	Y
Woody debris?	Y	Y	Y
Eroded banks?	Ν	Ν	Ν
%Pool	5	10	33
%Riffle	50	-	34
%Run	45	90	33





Watercress snail (Fontigens nickliniano), SC

Watercress snail (Fontigens nickliniona), SC





Pointed campeloma (Campeloma decisum)

A REAL PROPERTY AND A

Figure C1





Graceful fossaria (Fossaria exigua)



Figure C2



o-ridge rams-horn (Helisoma anceps)






Figure C4

Figures C1-4. Aquatic and terrestrial snail species found during watercress snail (*Fontigens nickliniana*) surveys within Fort Custer Training Center, Summer 2019. Bar in snail photos is 5mm long. Photos by Peter J. Badra.



Brook stickleback (Culaea inconstans)







Pumpkinseed (Lepomis gibbosus)



Figure C6





Figure C7

Figures C5-7. Fish species found during pugnose shiner (*Notropis anogenus*) surveys within Fort Custer Training Center, Summer 2020. Photos by Peter J. Badra.

Table C3. Rare herptiles observed during eastern massasauga rattlesnake surveys..

Survey Site	Survey Date	Eastern Massasauga	Eastern Box Turtle	Blanding's Turtle	Pickerel Frog
Territorial Road Wetland North	05/16/2018	0	0	0	0
Territorial Road Wetland North	05/17/2018	0	0	0	0
Territorial Road Wetland North	05/13/2021	0	0	0	0
Territorial Road Wetland South	05/16/2018	0	6-7	1	Several
Territorial Road Wetland South	05/18/2018	0	1	0	1
Territorial Road Wetland South	05/13/2021	0	1	0	0
Territorial Road Wetland South	05/15/2021	0	3	0	0
Mott Road Fen North A and B	05/16/2018	0	5	0	0
Mott Road Fen North A and B	05/18/2018	0	1	1	1
Mott Road Fen North A and B	05/23/2018	0	7	0	0
Mott Road Fen North A and B	05/13/2021	0	0	0	0
Mott Road Fen North A and B	05/14/2021	0	0	0	1
Mott Road Fen South	05/18/2018	0	1	0	0
Mott Road Fen South	05/19/2018	0	0	0	0
Whitman Lake Fen North A	05/17/2018	0	1	1	1
Whitman Lake Fen North A	05/11/2021	0	1	0	0
Whitman Lake Fen North A	05/12/2021	0	0	0	0
Whitman Lake Fen South A	05/17/2018	0	0	0	5-6
Whitman Lake Fen South A	05/18/2018	0	0	0	Several
Whitman Lake Fen South A	05/19/2018	0	3	0	20+
Whitman Lake Fen South A	05/11/2021	0	1	0	6
Whitman Lake Fen South A	05/12/2021	0	0	0	0

Family	Scientific name	Common name	Status Native	Native/Adventive
Adoxaceae				
	Sambucus canadensis L.	elderberry		Z
	Viburnum acerifolium L.	maple-leaved arrow-wood		Z
	Viburnum lentago L.	nannvberrv		Z
	Viburnum opulus L.	European highbush cranberry		A
	Viburnum trilobum Marshall	highbush cranberry		Z
	Viburnum rafinesquianum Schult.	downy arrow-wood		Z
Agavaceae				
	Yucca filamentosa L.	yucca		А
Alismataceae				
	Alisma plantago-aquatica L.	water-plantain		Z
	Sagıttarıa latifolia Wılld.	common arrowhead		Z
Alliaceae				
	Allium burdickii (Hanes) A. G. Jones	wild lek		Z ;
	Allium tricoccum Aiton	wild leek		z ·
1	Allium vineale L.	field garlic		A
Amaranthaceae				
	Amaranthus albus L.	tumbleweed		Z
	Chenopodium album L.	lamb's quarters		A
	Chenopodium hybridum L.	maple-leaved goosefoot		Z
	Cycloloma atriplicifolium (Sprengel) Coulter	winged pigweed		А
Anacardiaceae				
	Rhus copallina L.	winged sumac		Z
	Rhus glabra L.	smooth sumac		Z
	Rhus typhina L.	staghorn sumac		Z
	Toxicodendron radicans (L.) Kuntze	poison-ivy		Z
	Toxicodendron vernix (L.) Kuntze	poison sumac		Ν
Annonaceae				
	Asimina triloba (L.) Dunal	pawpaw		Z
Apiaceae				
	Angelica atropurpurea L.	angelica		Z
	Berula erecta (Hudson) Cov.	water-parsnip	L	Z
	Chaerophyllum procumbens (L.) Crantz	wild-chervil		Z
	Cicuta bulbifera L.	water hemlock		Z
	Cicuta maculata L.	water hemlock		Z
	Cryptotaenia canadensis (L.) DC.	honewort		Z
	Daucus carota L.	Queen-Anne's-lace		A
	Erigenia bulbosa (Michaux) Nutt.	harbinger-of-spring		Z
	Osmorhiza claytonii (Michaux) C. B. Clarke	hairy sweet-cicely		Z
	Osmorhiza longistylis (Torrev) DC.	smooth sweet-cicelv		Z

Appendix D. Vascular Plant Species Observed at FCTC, 1993-2021

Oxypolis rigidior (L.) Raf. Samicula canadensis L. Samicula condensis L. Samicula rifolizara Bickn. Taemida integrima (L.) Drude Sini zurea (L.) Koch Apocynaceae Apocynaceatin (L.) Drude Torilis japonica (Houtt.) DC. Zizia aurea (L.) Koch Apocynaceatins Sm. Apocynaceatins Sm. Apocynaceatins Sm. Asclepias amplericautis Sm. Asclepias amplericautis Sm. Asclepias incarnata L. Asclepias incarna L. Asclepias incar	cowbane black snakeroot black snakeroot black snakeroot yellow-pimpernel hedge-parsley golden Alexanders Indian hemp clasping milkweed poke milkweed swamp milkweed common milkweed	2 Z Z Z Z Z Z	
	black snakeroot black snakeroot black snakeroot yellow-pimpernel hedge-parsley golden Alexanders Indian hemp clasping milkweed poke milkweed swamp milkweed common milkweed	X Z Z Z Z	
	black snakeroot black snakeroot yellow-pimpernel hedge-parsley golden Alexanders Indian hemp clasping milkweed poke milkweed swamp milkweed common milkweed	2 Z Z Z < Z	
	black snakeroot black snakeroot yellow-pimpernel hedge-parsley golden Alexanders Indian hemp clasping milkweed poke milkweed swamp milkweed common milkweed	u	
	black snakeroot yellow-pimpernel hedge-parsley golden Alexanders Indian hemp clasping milkweed poke milkweed swamp milkweed common milkweed	X X X	
	yellow-pimpernel hedge-parsley golden Alexanders Indian hemp clasping milkweed poke milkweed swamp milkweed common milkweed	A A X	
	hedge-parsley golden Alexanders Indian hemp clasping milkweed poke milkweed swamp milkweed common milkweed	A	
	golden Alexanders Indian hemp clasping milkweed poke milkweed swamp milkweed common milkweed	N	
	Indian hemp clasping milkweed poke milkweed swamp milkweed common milkweed		
	Indian hemp clasping milkweed poke milkweed swamp milkweed common milkweed		
e e e e e e e e e e e e e e e e e e e	clasping milkweed poke milkweed swamp milkweed common milkweed	Z	
	poke milkweed swamp milkweed common milkweed	Z	
	swamp milkweed common milkweed	Z	
	common milkweed	N	
eg l		Z	
	butterfly-weed	Z	
ee	green milkweed	Ν	
ese ese	periwinkle	A	
	American holly	A	
	Michigan holly	Ν	
	green dragon	Z	
	jack-in-the-pulpit	Z	
	small duckweed	Z	
	star duckweed	Z	
	red duckweeed	Z	
	arrow-arum	Z	
	great duckweed	Z	
	skunk-cabbage	Ν	
	ex Gandhi, Wiersema		
	dotted water meal	N	
	pointed watermeal	Z	
A relieved	common water meal	N	
Aralia nudicaulis L.	wild sarsaparilla	Z	
Aralia racemosa L.	spikenard	Z	
Panax quinquefolius L.	ginseng	T	
Panax trifolius L.	dwarf ginseng	Ν	
Aristolochiaceae			
Asarum canadense L.	wild-ginger	N	

Family	Scientific name	Common name	Status Native/Adventive
	Asparagus officinalis L.	asparagus	A
Aspleniaceae	Asplenium platyneuron (L.) Oakes ex D. C. Eaton	ebonv spleenwort	Z
Asteraceae			
	Achillea millefolium L.	yarrow	N
	Ageratina altissima (L.) R. M. King & H. Rob.	white snakeroot	N
	Ambrosia artemisiifolia L.	common ragweed	Z
	Ambrosia trifida L.	giant ragweed	Z
	Antennaria neglecta Greene	cat's foot	Z
	Antennaria parlinii Fern.	smooth pussytoes	Z
	Arctium minus Schk.	common burdock	A
	Artemisia campestris L.	wormwood	Z
	Doellingeria umbellata (Mill.) Nees	tall flat-top white aster	Z
	Bidens cernua L.	nodding bur-marigold	Z
	Bidens connata Muhl.	purple-stemmed tickseed	Z
	Bidens frondosa L.	common beggar-ticks	Z
	Bidens polylepis S. F. Blake	Ozark tickseed sunflower	A
	Bidens trichosperma (Michx.) Britton	tall swamp-marigold	Z
	Centaurea jacea L.	brown knapweed	A
	Centaurea stoebe L.	spotted knapweed	A
	Chondrilla juncea L.	skeleton-weed	A
	Cichorium intybus L.	chicory	A
	Cirsium arvense (L.) Scop.	Canadian-thistle	A
	Cirsium discolor (Muhl.) Spreng.	pasture-thistle	Z
	Cirsium muticum Michaux	swamp-thistle	Z
	Cirsium vulgare (Savi) Tenore	bull-thistle	A
	Conyza canadensis (L.) Cronq.	horseweed	Z
	Coreopsis tripteris L.	tall coreopsis	Z
	Crepis capillaris (L.) Wallr.	hawk's beard	A
	Erechtites hieraciifolia (L.) Raf.	fireweed	Z
	Erigeron annuus (L.) Pers.	annual fleabane	Z
	Erigeron philadelphicus L.	marsh fleabane	Z
	Erigeron pulchellus Michx.	Robin's-plantain	Z
	Erigeron strigosus Muhl.	daisy fleabane	Z
	Eupatorium perfoliatum L.	common boneset	Z
	Eupatorium sessilifolium L.	upland boneset	T N
	Eurybia macrophylla (L.) Cass.	big-leaved aster	Z
		grass-leaved goldenrod	Z
		Joe-pye weed	Z
	<i>Eutrochium purpureum</i> (L.) E. E. Lamont	purple Joe-pye weed	Z

Helenium flexuosum Raf. Helianthus decapetalus L. Helianthus divaricatus I	sneezeweed	A
Helianthus decapetalus L. Helianthus divaricatus I		
Holianthus divaricatus I	pale sunflower	Z
	woodland sunflower	Z
Helianthus giganteus L.	tall sunflower	Z
Helianthus strumosus L.	pale-leaved sunflower	Z
Hieracium aurantiacum L.	orange hawkweed	A
Hieracium caespitosum Dumort	king-devil	Α
Hieracium gronovii L.	hairy hawkweed	Z
Hieracium kalmii L.	Canada hawkweed	Z
Hieracium longipilum Torrey	long-bearded hawkweed	Z
Hieracium piloselloides Villars	glaucous king-devil	A
Hieracium scabrum Michaux	rough hawkweed	Z
Hypochaeris radicata L.	spotted cat's-ear	A
Krigia biflora (Walter) Blake	false dandelion	Z
Krigia virginica (L.) Willd.	dwarf dandelion	Z
Lactuca biennis (Moench) Fern.	tall blue lettuce	Z
Lactuca canadensis L.	tall lettuce	Z
Lactuca saligna L.	willow lettuce	A
Leucanthemum vulgare Lam.	ox-eye daisy	A
Liatris aspera Michaux	rough blazing star	Z
Liatris scariosa (L.) Willd.	northern blazing star	Z
Matricaria discoidea D.C.	pineapple-weed	A
Polymnia canadensis L.	leafcup	Z
Prenanthes altissima L.	tall white lettuce	Z
Pseudognaphalium macounii (Greene) Kartesz	clammy cudweed	Z
Pseudognaphalium obtusifolium (L.) Hilliard & B. L. Burtt	old-field balsam	Z
Ratibida pinnata (Vent.) Barnh.	yellow coneflower	Z
Rudbeckia fulgida Aiton	black-eyed Susan	Z
Rudbeckia hirta L.	black-eyed Susan	Z
Rudbeckia laciniata L.	cut-leaved coneflower	Z
Rudbeckia triloba L.	three-lobed coneflower	Z
Packera aurea (L.) Á. Löve & D. Löve	golden ragwort	Z
Packera paupercula Michx.	balsam ragwort	Z
Solidago altissima L.	tall goldenrod	Z
Solidago caesia L.	blue-stemmed goldenrod	Z
Solidago canadensis L.	Canada goldenrod	Z
Solidago gigantea Ait.	late goldenrod	Z
Solidago hispida Muhl.	white goldenrod	Z
Solidago juncea Ait.	early goldenrod	N
Solidago nemoralis Ait.	old-field goldenrod	Z

Family	Scientific name	Common name	Status Native/Adventive
	Solidago ohioensis RIddell	Ohio goldenrod	Z
	Solidago patula Muhl.	swamp goldenrod	Z
	Solidago riddellii Frank	Riddell's goldenrod	Z
	Solidago rugosa Miller	rough goldenrod	Z
	Solidago speciosa Nutt.	showy goldenrod	Z
	Solidago uliginosa Nutt.	bog goldenrod	Z
	Solidago ulmifolia Muhl.	elm-leaved goldenrod	Z
	Sonchus arvensis L.	perennial sow thistle	Α
	Sonchus asper (L.) Hill	prickly sow thistle	A
	Symphyotrichum cordifolium (L.) G. L. Nesom	heart-leaved aster	Z
	Symphyotrichum laeve (L.) G. L. Nesom	smooth aster	Z
	Symphyotrichum lanceolatum (Willd.) G. L. Nesom	eastern lined aster	Z
	Symphyotrichum lateriflorum (L.) Á. Löve & D. Löve	side-flowering aster	Z
	Symphyotrichum novae-angliae (L.) G. L. Nesom	New England aster	Z
	Symphyotrichum oolentangiense (Riddell) G. L. Nesom	prairie heart-leaved aster	Z
	Symphyotrichum pilosum (Willd.) G. L. Nesom	hairy aster	Z
	Symphyotrichum puniceum (L.) Á. Löve & D. Löve	swamp aster	Z
	Symphyotrichum urophyllum (DC.) G. L. Nesom	arrow-leaved aster	Z
	Taraxacum officinale L.	common dandelion	А
	Tragopogon dubius Scop.	goat's-beard	А
	Tragopogon pratensis L.	common goat's-beard	Α
	Vernonia missurica Raf.	Missouri ironweed	Z
Athyriaceae			
	Athyrium filix-femina (L.) Roth Denaria accostichaidas (Michy) Desv	lady fern silværy snleenwort	ZZ
Ralcaminaceae	. LOAD (WINTER COMMONDATION MININGO		
Daisaimiaccac	Impatiens capensis Meerb.	spotted touch-me-not	Z
Berberidaceae			
	Berberis thunbergii DC.	Japanese barberry	A
	Caulophyllum thalictroides (L.) Michaux	blue cohosh	N
Dotulozooo	Podophyllum peltatum L.	may-apple	Z
Delulaceae	Alnus elutinosa (L.) Gaertner	black alder	Α
	Alnus incana (L.) Moench	speckled alder	Z
	Betula alleghaniensis Britton	yellow birch	N
	Betula pendula Roth	European white birch	А
	Betula pumila L.	bog birch	Ζ;
	<i>Betula × purpusi</i> i C. K. Schneid <i>Carninus caroliniana</i> Walter	hybrid birch hlue-heech	ZZ
	Corylus americana Walter	hazelnut	ZZ

Ostrya virginiana (Miller) K. Ko. Bignoniaceae Campsis radicans (L.) Bureau Catalpa speciosa Warder Catalpa speciosa Warder Blechnaceae Woodwardia virginica (L.) Smith Boraginaceae Hackelia virginiana (L.) Johnst. Hydrophyllum appendiculatum M Myosotis scorpioides L. Brassicaceae Alliaria petiolata (Bieb.) Cavara (Alysum alyssoides (L.) L. Arabidopsis thaliana (L.) DC. Berteroa incana (L.) DC. Berteroa incana (L.) DC. Bocchera canadensis (L.) Al-Shel Capsella bursa-pastoris (L.) Med Capsella bursa-pastoris (L.) Med	Ostrya virginiana (Miller) K. Koch Campsis radicans (L.) Bureau Catalpa speciosa Warder Woodwardia virginica (L.) Smith Hackelia virginiana (L.) Johnst. Hydrophyllum appendiculatum Michaux Myosotis scorpioides (L.) Johnst. Aliaria petiolata (Bieb.) Cavara & Grande Alyssum alyssoides (L.) L. Arabidopsis thaliana (L.) Heynh. Barbarea vulgaris R. Br. Berteroa incana (L.) DC. Boechera canadensis (L.) Al-Shehbaz Capsella bursa-pastoris (L.) Medicus Cardamine bulbosa (Muhl.) BSP. Cardamine concatenata (Michx.) O. Schwarz	ironwood; hop-hornbeam trumpet vine northern catalpa Virginia chain-fern beggar's lice great waterleaf forget-me-not garlic mustard pale alyssum mouse-ear cress yellow rocket hoary alyssum sickle-pod shepherd's purse spring cress cut-leaved toothwort	X Y Y X Y Y
	<i>s</i> (L.) Bureau <i>t</i> Warder <i>ginica</i> (L.) Smith <i>ma</i> (L.) Johnst. <i>pendiculatum</i> Michaux <i>ides</i> L. <i>i</i> (Bieb.) Cavara & Grande <i>les</i> (L.) L. <i>iana</i> (L.) Heynh. <i>is</i> R. Br. (L.) DC. <i>is</i> R. Br. (L.) DC. <i>ensis</i> (L.) Medicus <i>is</i> (Muhl.) BSP. <i>iatenata</i> (Michx.) O. Schwarz	trumpet vine northern catalpa Virginia chain-fern beggar's lice great waterleaf forget-me-not garlic mustard pale alyssum mouse-ear cress yellow rocket hoary alyssum sickle-pod shepherd's purse spring cress cut-leaved toothwort	Y Y Z Z Y Y
	s (L.) Bureau r Warder ma (L.) Johnst. ppendiculatum Michaux ides L. i (Bieb.) Cavara & Grande les (L.) Heynh. is R. Br. (L.) DC. mis (L.) Medicus oastoris (L.) Medicus osa (Muhl.) BSP. atenata (Michx.) O. Schwarz	trumpet vine northern catalpa Virginia chain-fern beggar's lice great waterleaf forget-me-not garlic mustard pale alyssum mouse-ear cress yellow rocket hoary alyssum sickle-pod shepherd's purse spring cress cut-leaved toothwort	A A Z Z A A
	r Warder ginica (L.) Smith ma (L.) Johnst. ppendiculatum Michaux pides L. i (Bieb.) Cavara & Grande les (L.) Heynh. is R. Br. (L.) DC. mis (L.) Meynh. is R. Br. (L.) DC. (L.) DC. ensis (L.) Medicus soa (Muhl.) BSP. atenata (Michx.) O. Schwarz	northern catalpa Virginia chain-fern beggar's lice great waterleaf forget-me-not garlic mustard pale alyssum mouse-ear cress yellow rocket hoary alyssum sickle-pod shepherd's purse spring cress cut-leaved toothwort	V N N A A
	<i>ginica</i> (L.) Smith <i>ma</i> (L.) Johnst. <i>ppendiculatum</i> Michaux <i>ppendiculatum</i> Michaux <i>ides</i> L. <i>i</i> (Bieb.) Cavara & Grande <i>les</i> (L.) L. <i>iama</i> (L.) Heynh. <i>is</i> R. Br. (L.) DC. (L.) DC. <i>is</i> R. Br. (L.) DC. <i>is</i> R. Br. (L.) DC. <i>is</i> R. Br. (L.) DC. <i>is</i> R. Br. (L.) DC. <i>atanis</i> (L.) Medicus <i>is</i> (Muhl.) BSP. <i>iatanata</i> (Michx.) O. Schwarz	Virginia chain-fern beggar's lice great waterleaf forget-me-not garlic mustard pale alyssum mouse-ear cress yellow rocket hoary alyssum sickle-pod shepherd's purse spring cress cut-leaved toothwort	X X X A
	<i>ginica</i> (L.) Smith <i>tha</i> (L.) Johnst. <i>pendiculatum</i> Michaux <i>ides</i> L. <i>i</i> (Bieb.) Cavara & Grande <i>les</i> (L.) L. <i>iana</i> (L.) Heynh. <i>is</i> R. Br. <i>iana</i> (L.) Heynh. <i>is</i> R. Br. (L.) DC. <i>is</i> R. Br. (L.) DC. <i>ensis</i> (L.) Medicus <i>soa</i> (Muhl.) BSP. <i>atenata</i> (Michx.) O. Schwarz	Virginia chain-fern beggar's lice great waterleaf forget-me-not garlic mustard pale alyssum mouse-ear cress yellow rocket hoary alyssum sickle-pod shepherd's purse spring cress cut-leaved toothwort	Z Z Z Z Z
Ð	ma (L.) Johnst. <i>ppendiculatum</i> Michaux <i>ides</i> L. <i>i</i> (Bieb.) Cavara & Grande <i>les</i> (L.) L. <i>iana</i> (L.) Heynh. <i>is</i> R. Br. (L.) DC. (L.) DC. <i>msis</i> (L.) Al-Shehbaz <i>astoris</i> (L.) Medicus <i>soa</i> (Muhl.) BSP. <i>atenata</i> (Michx.) O. Schwarz	beggar's lice great waterleaf forget-me-not garlic mustard pale alyssum mouse-ear cress yellow rocket hoary alyssum sickle-pod sickle-pod shepherd's purse spring cress cut-leaved toothwort	N N A
	<i>tna</i> (L.) Johnst. <i>pendiculatum</i> Michaux <i>iides</i> L. <i>i</i> (Bieb.) Cavara & Grande <i>les</i> (L.) L. <i>iana</i> (L.) Heynh. <i>iana</i> (L.) Heynh. <i>is</i> R. Br. (L.) DC. <i>is</i> R. Br. (L.) DC. <i>ensis</i> (L.) Medicus <i>ostoris</i> (L.) Medicus <i>osta</i> (Muhl.) BSP. <i>atenata</i> (Michx.) O. Schwarz	beggar's lice great waterleaf forget-me-not garlic mustard pale alyssum mouse-ear cress yellow rocket hoary alyssum sickle-pod shepherd's purse spring cress cut-leaved toothwort	X X A
	<pre>ppendiculatum Michaux iides L. i (Bieb.) Cavara & Grande les (L.) L. iama (L.) Heynh. is R. Br. (L.) DC. (L.) DC. msis (L.) Al-Shehbaz astoris (L.) Medicus ssa (Muhl.) BSP. atenata (Michx.) O. Schwarz</pre>	great waterleaf forget-me-not garlic mustard pale alyssum mouse-ear cress yellow rocket hoary alyssum sickle-pod shepherd's purse spring cress cut-leaved toothwort	Z Z Z
	 1 (Bieb.) Cavara & Grande les (L.) L. liana (L.) Heynh. lis R. Br. (L.) DC. (L.) DC. ensis (L.) Al-Shehbaz bastoris (L.) Medicus osa (Muhl.) BSP. atenata (Michx.) O. Schwarz 	forget-me-not garlic mustard pale alyssum mouse-ear cress yellow rocket hoary alyssum sickle-pod shepherd's purse spring cress cut-leaved toothwort	A A
	<i>i</i> (Bieb.) Cavara & Grande <i>les</i> (L.) L. <i>iana</i> (L.) Heynh. <i>is</i> R. Br. (L.) DC. <i>msis</i> (L.) Al-Shehbaz <i>astoris</i> (L.) Medicus <i>osa</i> (Muhl.) BSP. <i>atenata</i> (Michx.) O. Schwarz	garlic mustard pale alyssum mouse-ear cress yellow rocket hoary alyssum sickle-pod shepherd's purse spring cress cut-leaved toothwort	A
Alyssum alyssoid Arabidopsis thali Barbarea vulgari Berteroa incana Boechera canade Capsella bursa-p Cardamine bulbo	les (L.) L. iana (L.) Heynh. is R. Br. (L.) DC. ensis (L.) Al-Shehbaz astoris (L.) Medicus osa (Muhl.) BSP. atenata (Michx.) O. Schwarz	pale alyssum mouse-ear cress yellow rocket hoary alyssum sickle-pod shepherd's purse spring cress cut-leaved toothwort	
Arabidopsis thali Barbarea vulgari Berteroa incana Boechera canade Capsella bursa-p Cardamine bulbo	iana (L.) Heynh. is R. Br. (L.) DC. ensis (L.) Al-Shehbaz bastoris (L.) Medicus bastoris (L.) Medicus bastoris (L.) O. Schwarz	mouse-ear cress yellow rocket hoary alyssum sickle-pod shepherd's purse spring cress cut-leaved toothwort	A
Barbarea vulgari Berteroa incana Boechera canade Capsella bursa-p Cardamine bulbo	is R. Br. (L.) DC. ensis (L.) Al-Shehbaz aastoris (L.) Medicus 5sa (Muhl.) BSP. atenata (Michx.) O. Schwarz	yellow rocket hoary alyssum sickle-pod shepherd's purse spring cress cut-leaved toothwort	Α
Berteroa incana Boechera canade Capsella bursa-p Cardamine bulbo	(L.) DC. ensis (L.) Al-Shehbaz aastoris (L.) Medicus osa (Muhl.) BSP. atenata (Michx.) O. Schwarz	hoary alyssum sickle-pod shepherd's purse spring cress cut-leaved toothwort	Α
Boechera canade Capsella bursa-p Cardamine bulbo	arsis (L.) Al-Shehbaz aastoris (L.) Medicus osa (Muhl.) BSP. atenata (Michx.) O. Schwarz	sickle-pod shepherd's purse spring cress cut-leaved toothwort	A
Capsella bursa-p Cardamine bulbo	aastoris (L.) Medicus 25a (Muhl.) BSP. atenata (Michx.) O. Schwarz	shepherd's purse spring cress cut-leaved toothwort	Z
Cardamine bulbo	osa (Muhl.) BSP. atenata (Michx.) O. Schwarz	spring cress cut-leaved toothwort	Α
	atenata (Michx.) O. Schwarz	cut-leaved toothwort	Z
Cardamine conce			Z
Cardamine diphy	<i>Cardamine diphylla</i> (Michx.) Alph. Wood	two-leaved toothwort	Z
Cardamine douglassii Britton	lassii Britton	pink spring cress	Z
Cardamine hirsuta L.	ta L.	hoary bitter cress	Y
Cardamine pensylvanica Willd.	vlvanica Willd.	Pennsylvania bitter cress	Z
Cardamine pratensis L.	nsis L.	cuckoo-flower	Z
Hesperis matronalis L.	alis L.	dame's rocket	A
Lepidium campestre (L.) R. Br	stre (L.) R. Br.	field cress	A
Lepidium densiflorum Schrader	orum Schrader	small peppergrass	Υ
Lepidium virginicum L.	cum L.	common peppergrass	Z
Nasturtium officinale R. Br.	nale R. Br.	watercress	A
Rorippa palustris	Rorippa palustris L. Besser var. hispida (Desv.) Rydb.	yellow cress	Z
Rorippa palustris	Rorippa palustris L. Besser var. fernaldiana (Butters & Abbe)	yellow cress	Ν
Sisymbrium altissimum L.	simum L.	tumble mustard	A
Sisymbrium officinale L.	inale L.	hedge mustard	A
		tower mustard	Ν
Cabombaceae Reasonia schreheri 1 F Gmel	ii E Gmel	water-chield	Z
Campanilaceae	11 J. I. OIIICI.	Much Public	KT
Campanula aparinoides Pursh	<i>inoides</i> Pursh	marsh bellflower	N

Family	Scientific name	Common name	Status Native/Adventive
	Campanula rotundifolia L.	harebell	Ν
	Campanulastrum americanum (L.) Small	tall bellflower	Z
		Indian tobacco	Z
	Lobelia kalmii L.	bog lobelia	Z
	Lobelia siphilitica L.	great blue lobelia	Z
	Lobelia spicata Lam.	pale spiked lobelia	Z
	Triodanis perfoliata (L.) Nieuwl.	Venus's looking glass	Ν
Cannabaceae			
	Celtis occidentalis L.	hackberry	Z
	Humulus lupulus L.	common hop	Z
Capparaceae			
:::::::::::::::::::::::::::::::::::::::	Polanisia dodecandra (L.) DC.	clammy-weed	Z
Caprifoliaceae		:	
	Lonicera dioica L.	red honeysuckle	Ζ
	<i>Lonicera maackii</i> Maxim.	Amur honeysuckle	Α
	Lonicera morrowii A. Gray	Morrow honeysuckle	Α
	Lonicera xbella Zabel	hybrid honeysuckle	А
Caryophyllaceae			
	Arenaria serpyllifolia L.	thyme-leaved sandwort	А
	Dianthus armeria L.	deptford pink	А
	Saponaria officinalis L.	bouncing bet	Α
	Scleranthus annuus L.	knawel	Α
	Silene antirrhina L.	sleepy catchfly	Z
	Silene pratensis (Rafn.) Godron & Gren.	white catchfly	A
	Silene vulgaris (Moench) Garcke	bladder campion	A
	Stellaria longifolia Willd.	long-leaved chickweed	Ν
	Stellaria media (L.) Vill.	common chickweed	Α
Celastraceae			
	Celastrus orbiculatus Thunb.	Oriental bittersweet	Α
	Celastrus scandens L.	American bittersweet	Z
	Euonymus alata (Thunb.) Siebold	winged wahoo	Α
	Euonymus atropurpurea Jacq.	wahoo; burning-bush	SC N
	Euonymus obovata Nutt.	running strawberry-bush	N
Ceratophyllaceae			
	Ceratophyllum demersum L.	coontail	Z
	Ceratophyllum echinatum A. Gray	spiny hornwort	N
Cistaceae			
	Crocanthemum canadense (L.) Britton	common rockrose	Z
	Lechea mucronata Raf.	hairy pinweed	Ν
Commelinaceae			

Family	Scientific name	Common name	Status	Native/Adventive
	Tradescantia ohiensis Raf.	common spiderwort		Ν
Convallariaceae				
	Convallaria majalis L.	lily-of-the-valley		А
	Maianthemum canadense Desf.	Canada mayflower		Z
	Maianthemum racemosum (L.) Link	false spikenard		Z
	Maianthemum stellatum (L.) Link	starry false Solomon-seal		N
	Polygonatum biflorum (Walter) Ell.	Solomon-seal		Ν
	Polygonatum pubescens (Willd.) Pursh	downy Solomon-seal		N
	Uvularia grandiflora Sm.	bellwort		Ν
Convolvulaceae				
	Calystegia sepium (L.) R. Br.	hedge bindweed		N
	Cuscuta campestris Yuncker	field dodder	SC	Ν
	Cuscuta cephalanthi Engelm.	buttonbush dodder		N
	Cuscuta gronovii Willd.	common dodder		Ν
Cornaceae				
	Cornus alternifolia L. f.	alternate-leaved dogwood		N
	Cornus amomum Miller	silky dogwood		N
	Cornus florida L.	flowering dogwood		N
	Cornus foemina Miller	grav dogwood		Z
	Cornus sericea L.	red-osier dogwood		Z
Crassulaceae		2		
	Sedum telephium L.	live forever		A
Cucurbitaceae				
	Sicyos angulatus L.	bur-cucumber		N
Cupressaceae				
	Juniperus virginiana L.	red-cedar		N
	Thuja occidentalis L.	northern white-cedar; arborvitae		N
Cyperaceae				
	Bolboschoenus fluviatilis (Torr.) Soják	bulrush		Ν
	Carex aggregata Mack.	sedge		N
	Carex albursina Sheldon	sedge		N
	Carex amphibola Steudel	sedge		Ν
	Carex annectens (Bickn.) Bickn.	sedge		Ν
	Carex aquatilis Wahl.	sedge		N
	Carex atlantica L. H. Bailey	sedge		Ν
	Carex bebbii (Bailey) Fern.	sedge		N
	Carex bicknellii Britton	sedge		N
	Carex blanda Dewey	sedge		Z
	Carex brevior (Dewey) Mack.	sedge		Ν
	Carex bromoides Willd.	sedge		Ν

Cares functionants in the selection of t	
بن. بن	
ž	
<u>v</u>	edge
ž	
	styled wood sedge
	yled wood sedge
1ack.	
. Mack.	
. Mack.	

Family	Scientific name	Common name	Status Native/Adventive
	Carex tribuloides Wahl.	sedge	Z
	Carex utriculata F. Boott	sedge	Z
	Carex vulpinoidea Michaux	sedge	Z
	Cladium mariscoides (Muhl.) Torrey	twig-rush	Z
	Cyperus diandrus Steudel	umbrella sedge	Z
	Cyperus lupulinus (Spreng.) Marcks	slender sand sedge	Z
	Cyperus bipartitus Kunth	brook nut sedge	Z
	Cyperus strigosus L.	long scaled nut sedge	Z
	Dulichium arundinaceum (L.) Britton	three-way sedge	Z
	Eleocharis elliptica Kunth	golden-seeded spike rush	Z
	Eleocharis erythropoda Steudel	spike-rush	Z
	Eleocharis intermedia Schultes	spike-rush	Z
	Eleocharis obtusa (Willd.) Schultes	spike-rush	Z
	Eleocharis rostellata Torrey	spike-rush	Z
	Eriophorum viridi-carinatum (Engelm.) Fern.	green-keeled cotton-grass	Z
	Rhynchospora capillacea Torrey	beak-rush	Z
	Schoenoplectus acutus (Muhl. Ex Bigelow) A.&D. Love	hardstem bulrush	Z
	Schoenoplectus pungens (Vahl) Palla	three-square	Z
	Schoenoplectus tabernaemontani (K.C. Gmel.) Palla	softstem bulrush	Z
	Scirpus atrovirens Willd.	bulrush	Z
	Scirpus cyperinus (L.) Kunth	wool-grass	Z
	Scirpus pendulus Muhl.	bulrush	Z
	Scleria verticillata Willd.	nut-rush	Ν
Cystopteridaceae	Cvstopteris bulbifera (L.) Bernh.	bulblet fern	Z
Dioscoreaceae			
	Dioscorea villosa L.	wild yam	Ν
Diplaziopsidaceae			
	Homalosorus pycnocarpos (Spreng.) Pic. Serm.	narrow-leaved spleenwort	Ν
Droseraceae			
	Drosera rotundifolia L.	round-leaved sundew	Z
Dryopteridaceae	Drvonteris carthusiana (D snindosa) (Vill)H P Fuchs	snimt/ose woodfern	Z
	Dryonteris cristata (I) A Grav	created shield fern	ZZ
	Dryopter is cristian (E.) 11. Mult Dryopteris coldiana (Hooker) & Grav	Goldie's woodfern	
	Dryonteris intermedia (Muhl ex Willd) A Grav	everyreen woodfern	z Z
	Polystichum acrostichoides (Michaux) Schott.	Christmas fern	ZN
Elaeagnaceae			
	<i>Elaeagnus umbellata</i> 1 hunb.	autumn-olive	A

	•			
	Equisetum arvense L.	common horsetail		Z
	Equisetum fluviatile L.	water horsetail		Z
	Equisetum laevigatum A. Br.	smooth scouring rush		Z
	Equisetum variegatum Schleich.	variegated scouring rush		N
Ericaceae				
	Chamaedaphne calyculata (L.) Moench	leatherleaf		Z
	Chimaphila maculata (L.) Pursh	spotted wintergreen		Z
	Gaylussacia baccata (Wang) K.Koch	huckleberry		Z
	Hypopitys monotropa Crantz	pinesap		Z
	Monotropa uniflora L.	Indian pipe		Z
	Pyrola elliptica Nutt.	large-leaved shinleaf		Z
	Vaccinium angustifolium Aiton	lowbush blueberry		Z
	Vaccinium corymbosum L.	smooth highbush blueberry		Z
	Vaccinium myrtilloides Michaux	Canada blueberry		Z
Euphorbiaceae				
	Acalypha rhomboidea Raf.	three-seeded mercury		Z
	Euphorbia corollata L.	flowering spurge		Z
	Euphorbia cyparissias L.	Cypress spurge		А
	Euphorbia maculata L.	nodding spurge		Z
	Euphorbia nutans Lag.	eyebane		Z
	Euphorbia vermiculata Raf.	hairy spurge		A
Fabaceae				
	Amorpha canescens Pursh	lead plant	SC	Z
	Amphicarpaea bracteata (L.) Fern.	hog-peanut		Z
	Apios americana Medicus	groundnut		Z
	Cercis canadensis L.	redbud		Z
	Desmodium canadense (L.) DC.	showy tick-trefoil		Z
	Desmodium ciliare (Willd.) DC.	hairy tick-trefoil		Z
	Desmodium illinoense A. Gray	prairie tick-trefoil		Z
	Desmodium marilandicum (L.) DC.	small-leaved tick trefoil		Z
	Desmodium paniculatum (L.) DC.	panicled tick-trefoil		Z
	Desmodium perplexum B. G. Schub.	panicled tick-trefoil		Z
	Desmodium rotundifolium DC.	round-leaved tick-trefoil		Z
	Desmodium sessilifolium (Torrey) T. & G.	sessile-leaved tick-trefoil		Z
	Hylodesmum glutinosum (Willd.) H. Ohashi & R. R. Mill	clustered-leaved tick-trefoil		Z
	Hylodesmum nudiflorum (L.) H. Ohashi & R. R. Mill	naked tick-trefoil		Z
	Gleditsia triacanthos L.	honey locust		N
	Lathyrus latifolius L.	everlasting pea		A
	Lathyrus palustris L.	marsh pea		Z
	Lathyrus venosus Willd.	veiny pea		Z

	Lespedeza capitata Michaux	round-headed bush-clover	Z	
	Lespedeza hirta (L.) Hornem.	hairv bush-clover		
	Lespedeza intermedia (Watson) Britton	bush-clover	Z	
	Lespedeza virginica (L.) Britton	slender bush-clover	Z	
	Lupinus perennis L.	wild lupine	N	
	Medicago lupulina L.	black medick	Α	
	Robinia hispida L.	bristly locust	A	
	Robinia pseudoacacia L.	black locust	Α	
	Securigera varia (L.) Lassen	crown-vetch	A	
	Tephrosia virginiana (L.) Pers.	goat's-rue	Z	
	Trifolium arvense L.	rabbitfoot clover	A	
	Trifolium campestre Schreber	low hop clover	A	
	Trifolium dubium Sibth.	little hop clover	Α	
	Trifolium hybridum L.	alsike clover	A	
	Trifolium pratense L.	red clover	A	
	Trifolium repens L.	white clover	V	
	Vicia americana Willd.	American vetch	N	
	Vicia caroliniana Walter	pale or wood vetch	Z	
	Vicia villosa Roth	hairy vetch	A	
Fagaceae				
	Castanea dentata (Marsh.) Borkh.	American chestnut	Z	
	Fagus grandifolia Ehrh.	American beech	Z	
	Quercus alba L.	white oak	Z	
	Quercus macrocarpa Michaux	bur oak	Z	
	Quercus rubra L.	red oak	Z	
	Quercus velutina Lam.	black oak	N	
Gentianaceae				
	Frasera caroliniensis (Walter)	American columbo	Z	
	Gentiana andrewsii Griseb.	bottle gentian		
	Gentianella quinquefolia (L.) Small	stiff gentian	L	
	Gentianopsis crinita (Froel.) Ma	fringed gentian	Z	
	Gentianopsis procera (Holm.) Ma	small fringed gentian	Z	
Geraniaceae				
	Erodium cicutarium L'Her.	storksbill; alfileria	Α	
	Geranium maculatum L.	wild geranium	Z	
Grossulariaceae			;	
	Ribes americanum Miller	wild black currant	Z	
	Ribes cynosbati L.	prickly or wild gooseberry	Z	
	Ribes hirtellum Michaux	swamp gooseberry	Z	

Family	Scientific name	Common name St	Status Native/Adventive
9	Wyrionhyllum eibirieum Komarov	fail	
	Myriophylum verticillatum L.	water-milfoil	ZZ
Hamamelidaceae			
	Hamamelis virginiana L.	witch-hazel	Ν
Hemerocallidaceae			
	Hemerocallis fulva (L.) L.	orange day-lily	А
Hyacinthaceae			
	Muscari botryoides (L.) Miller	grape-hyacinth	Α
	Ornithogalum umbellatum L.	star-of-Bethlehem	Α
Hydrocharitaceae			
	Elodea canadensis Michaux	common waterweed	Z
	Najas flexilis (Willd.) Rostk. & Schmidt	slender naiad	Z
	Najas guadalupensis (Sprengel) Magnus	southern naiad	Z
Hunaninggood	ıyayas martıta L.	ършу пагац	Y
III bellcaceae			ĨŴ
	Hypericum ascyron L.	glant St. John s-wort	Z
	Hypericum majus (A. Gray) Britton	larger Canada St. John's-wort	Z
	Hypericum mutilum L.	weak St. John's-wort	Z
	Hypericum perforatum L.	common St. John's-wort	А
	Hypericum punctatum Lam.	spotted St. John's-wort	Z
	Triadenum fraseri (Spach) Gl.	marsh St. John's-wort	Ν
Hypoxidaceae			
	Hypoxis hirsuta (L.) Cov.	star-grass	Z
Iridaceae			
	Iris virginica L.	southern blue flag	Z
Juglandaceae			
	Carya cordiformis (Wang.) K.Koch	bitternut hickory	Z
	Carya glabra (Miller) Sweet	pignut hickory	N
	Carya ovata (Miller) K. Koch	shagbark hickory	Z
	Juglans cinerea L.	butternut	Z
	Juglans nigra L.	black walnut	Z
Juncaceae			
	Juncus acuminatus Michaux	sharp-fruited rush	Z
	Juncus brachycephalus (Engelm.) Buch.	rush	Z
	Juncus dudleyi Wieg.	Dudley's rush	Z
	Juncus effusus L.	soft-stemmed rush	Z
	Juncus nodosus L.	joint rush	Z
	Juncus tenuis Willd.	path rush	Z
	Juncus torregi Cov.	Torrey's rush	Z
	Luzuta mutuftora (Ketz.) Lej.	COUNTROL WOOD LUSH	N

Family	Scientific name	Common name	Status Native/Adventive	lventive
Juncaginaceae				
	Triglochin palustre L.	slender bog arrow-grass	Ν	
Lamiaceae				
	Clinopodium vulgare (L.) Fritsch	wild basil	Z	
	Collinsonia canadensis L.	richweed	N	
	Glechoma hederacea L.	ground ivy	A	
	Lamium purpureum L.	purple dead-nettle	A	
	Leonurus cardiaca L.	motherwort	A	
	Lycopus americanus Muhl.	common water horehound	N	
	Lycopus uniflorus Michaux	northern bugle weed	N	
	Mentha canadensis L.	wild mint	N	
	Mentha spicata L.	spearmint	A	
	Monarda fistulosa L.	wild bergamot	N	
	Monarda punctata L.	horsemint	Ν	
	Nepeta cataria L.	catnip	A	
	Prunella vulgaris L.	lawn prunella	N	
	Pycnanthemum virginianum (L.) Durand & Jackson	common mountain mint	Ν	
	Satureja hortensis L.	savory	A	
	Scutellaria galericulata L.	common skullcap	Ν	
	Scutellaria lateriflora L.	mad-dog skullcap	Ν	
	Stachys hyssopifolia Michaux	hyssop hedge nettle	Ν	
	Teucrium canadense L.	wood sage	Ν	
Lauraceae				
	Lindera benzoin (L.) Blume	spicebush	N	
	Sassafras albidum (Nutt.) Nees	sassafras	Ν	
Lentibulariaceae				
	Utricularia geminiscapa Benj.	bog bladderwort	N	
	Utricularia gibba L.	humped bladderwort	N	
	Utricularia intermedia Hayne	flat-leaved bladderwort	Z	
	Utricularia minor L.	small bladderwort	N	
	Utricularia purpurea Walter	purple bladderwort	N	
	Utricularia vulgaris L.	great bladderwort	Ν	
Liliaceae	Lilium michioanense Farw.	Michigan lilv	Z	
Limnanthaceae		СО	i	
	<i>Floerkea proserpinacoides</i> Willd.	false mermaid	Ν	
Linaceae				
,	Linum virginianum L.	Virginia flax	T N	
Linderneaceae	<i>Lindernia dubia</i> (L.) Pennell	false pimpernel	Z	
		4		

			DIALUS INALINI	TAULY CIAU VEILUY C
Lycopodiaceae				
4	Diphasiastrum digitatum (Dillenius ex. A. Braun) Holub	ground-cedar		Z
	Huperzia lucidula (Michx.) R.Trevis.	shining clubmoss		Ν
Lythraceae				
	Decodon verticillatus (L.) Ell.	whorled or swamp loosestrife		Z
	Lythrum salicaria L.	purple loosestrife		А
Magnoliaceae	Liviodena tulinifera I	tulin tree		Z
Malvaceae	ENTOUCIMI ON THINPYOLD TO			KT .
	Abutilon theophrasti Medicus	velvetleaf		A
	Malva neglecta Wallr.	cheeses		A
	Tilia americana L.	basswood		Ν
Melanthiaceae	A letris farinosa 1	colic root		Z
Menispermaceae				
	Menispermum canadense L.	moonseed		N
Molluginaceae				
	Mollugo verticillata L.	carpet-weed		A
Moraceae				
	Maclura pomifera (Raf.) Schneider	osage orange		A
	Morus alba L.	white mulberry		A
	Morus rubra L.	red mulberry	Т	Ν
Nymphaeaceae				
	Nuphar advena (Aiton) Aiton f.	yellow pond-lily		Z
	Nuphar variegata Durand	yellow pond-lily		Z
	Nymphaea odorata Aiton	sweet-scented waterlily		Ν
Oleaceae				
	Fraxinus americana L.	white ash		N
	Fraxinus nigra Marsh.	black ash		Z
	Fraxinus pennsylvanica Marsh.	red ash		Z
	Fraxinus quadrangulata Michaux	blue ash		Z
	Syringa vulgaris L.	common lilac		A
Onagraceae				
	Circaea canadensis (L.) Hill	enchanter's-nightshade		Z
	Epilobium coloratum Biehler	cinnamon willow-herb		Z
	Epilobium hirsutum L.	great hairy willow-herb		A
	Epilobium leptophyllum Raf.	fen willow-herb		Z
	Epilobium parviflorum Schreb.	willow-herb		A
	Epilobium strictum Sprengel	downy willow-herb		ZZ
	Ludwigia palustris (L.) Ell.	water-purslane		Z

Oenothera biennis L. Onocleaceae Matteuccia struthiopteris (L.) Todaro Onoclea sensibilis L. Ophioglossaceae Borrypus virginianus (L.) Michx. Sceptridium multifidum (S. G. Gmel.) M. Nishli Orchidaceae Aplectrum hysenale (Willd.) Torrey Corallorhiza maculata Raf. Corallorhiza odontorhiza (Willd.) Nutt. Cypripedium parviflorum Salisb. var. pubescens Knight Cypripedium parviflorum Salisb. var. pubescens Kinght Cypripedium parviflorum Salisb. var. Inde Cypripedium reginae (Mathera <th>Oenothera biennis L. Matteuccia struthiopteris (L.) Todaro Onoclea sensibilis L. Botrypus virginianus (L.) Michx. Sceptridium dissectum (Spreng.) Lyon Sceptridium multifidum ((S. G. Gmel.) M. Nishida Aplectrum hyemale (Willd.) Torrey Corallorhiza maculata Raf. Corallorhiza odontorhiza (Willd.) Nutt. Corallorhiza odontorhiza (Willd.) Nutt. Cypripedium parviflorum Salisb. var. makasin (Farw.) Sheviak Cypripedium parviflorum Salisb. var. pubescens (Willd.) O. W. Knight Cypripedium reginae Walter Galearis spectabilis (Orchis s.) (L.) Raf. Liparis litifolia (L.) Rich. ex Lindl. Liparis losselii (L.) Rich.</th> <th>common evening-primrose ostrich fern sensitive fern rattlesnake fern cut-leaved grape-fern leather grape-fern putty root spotted coral-root fall coral-root fa</th> <th>F</th> <th>z zz zzz zzz zz</th>	Oenothera biennis L. Matteuccia struthiopteris (L.) Todaro Onoclea sensibilis L. Botrypus virginianus (L.) Michx. Sceptridium dissectum (Spreng.) Lyon Sceptridium multifidum ((S. G. Gmel.) M. Nishida Aplectrum hyemale (Willd.) Torrey Corallorhiza maculata Raf. Corallorhiza odontorhiza (Willd.) Nutt. Corallorhiza odontorhiza (Willd.) Nutt. Cypripedium parviflorum Salisb. var. makasin (Farw.) Sheviak Cypripedium parviflorum Salisb. var. pubescens (Willd.) O. W. Knight Cypripedium reginae Walter Galearis spectabilis (Orchis s.) (L.) Raf. Liparis litifolia (L.) Rich. ex Lindl. Liparis losselii (L.) Rich.	common evening-primrose ostrich fern sensitive fern rattlesnake fern cut-leaved grape-fern leather grape-fern putty root spotted coral-root fall coral-root fa	F	z zz zzz zzz zz
ceae sae	s (L.) Todaro) Michx. Spreng.) Lyon ((S. G. Gmel.) M. Nishida ((S. G. Gmel.) M. Nishida ((S. G. Gmel.) M. Nishida after a (Willd.) Nutt. a (Willd.) Nutt. b (Tub.) Sheviak a fter chis s.) (L.) Raf. b. (L.) Lindl. a (L.) Lindl.	ostrich fern sensitive fern rattlesnake fern cut-leaved grape-fern leather grape-fern putty root spotted coral-root fall coral-root fall coral-root small yellow lady-slipper small yellow lady-slipper large yellow lady-slipper showy or queen's lady-slipper showy orchis lily-leaved twayblade	F	zz zzz zzz z zz
ceae case	s (L.) Todaro) Michx. Spreng.) Lyon ((S. G. Gmel.) M. Nishida ((S. G. Gmel.) M. Nishida ((S. G. Gmel.) M. Nishida aff. a (Willd.) Nutt. a (Willd.) Nutt. a (Willd.) Nutt. a (Willd.) O. W. Salisb. var. makasin (Farw.) Sheviak n Salisb. var. pubescens (Willd.) O. W. after chis s.) (L.) Raf. h. ex Lindl. 1.	ostrich fern sensitive fern rattlesnake fern cut-leaved grape-fern leather grape-fern putty root spotted coral-root fall coral-root fall coral-root fall coral-root fall coral-root fall sper spotted coral-root fall coral-root fall coral-root fall coral-root fall coral-root fall coral-root fall coral-root fall coral-root fall sper spowy orchis lily-leaved twayblade	F	zz zzz zzz z zz
Eae Bae	.) Michx. Spreng.) Lyon ((S. G. Gmel.) M. Nishida ((S. G. Gmel.) M. Nishida ((S. G. Gmel.) M. Nishida alld.) Torrey & af. a (Willd.) Nutt. a (Willd.) Nutt. a (Willd.) Nutt. a Salisb. var. makasin (Farw.) Sheviak a Salisb. var. pubescens (Willd.) O. W. alter chis s.) (L.) Raf. h. ex Lindl.	sensitive fern rattlesnake fern cut-leaved grape-fern leather grape-fern putty root spotted coral-root fall coral-root fall coral-root fall coral-root fall coral-root fall spotted coral-root fall spotted for a lady-slipper showy or queen's lady-slipper showy orchis lily-leaved twayblade	F	z zzz zzz z zz
ceae	.) Michx. Spreng.) Lyon ((S. G. Gmel.) M. Nishida ((S. G. Gmel.) M. Nishida ((S. G. Gmel.) M. Nishida af. a (Willd.) Nutt. af. m Salisb. var. makasin (Farw.) Sheviak m Salisb. var. pubescens (Willd.) O. W. alter chis s.) (L.) Raf. h. ex Lindl.	rattlesnake fern cut-leaved grape-fern leather grape-fern putty root spotted coral-root fall coral-root fall coral-root anall yellow lady-slipper large yellow lady-slipper showy or queen's lady-slipper showy orchis lily-leaved twayblade	F	zzz zzz z zz
a B B B B B B B B B B B B B B B B B B B	.) Michx. Spreng.) Lyon ((S. G. Gmel.) M. Nishida ((S. G. Gmel.) M. Nishida af. a (Willd.) Nutt. af. af. a (Willd.) Nutt. af. b Salisb. var. makasin (Farw.) Sheviak af. after after chris s.) (L.) Raf. h. ex Lindl.	rattlesnake fern cut-leaved grape-fern leather grape-fern putty root spotted coral-root fall c	F	zzz zzz z zz
a a a a a a a a a a a a a a a a a a a	Spreng.) Lyon ((S. G. Gmel.) M. Nishida Ild.) Torrey Raf. a (Willd.) Nutt. a (Willd.) Nutt. a Salisb. var. makasin (Farw.) Sheviak n Salisb. var. pubescens (Willd.) O. W. alter chis s.) (L.) Raf. h. ex Lindl.	cut-leaved grape-fern leather grape-fern putty root spotted coral-root fall co	F	zz zzz z zz
a a a a a a a a a a a a a a a a a a a	((S. G. Gmel.) M. Nishida Ild.) Torrey Raf. a (Willd.) Nutt. a Salisb. var. makasin (Farw.) Sheviak n Salisb. var. pubescens (Willd.) O. W. alter chis s.) (L.) Raf. h. ex Lindl.	leather grape-fern putty root spotted coral-root fall coral-root small yellow lady-slipper large yellow lady-slipper showy or queen's lady-slipper showy orchis lily-leaved twayblade	F	z zzz z zz
Sa c	lld.) Torrey Raf. a (Willd.) Nutt. n Salisb. var. makasin (Farw.) Sheviak n Salisb. var. pubescens (Willd.) O. W. alter chis s.) (L.) Raf. h. ex Lindl. 1.	putty root spotted coral-root fall coral-root small yellow lady-slipper large yellow lady-slipper showy or queen's lady-slipper showy orchis lily-leaved twayblade	H	zzz z zz
	lld.) Torrey Raf. a (Willd.) Nutt. n Salisb. var. makasin (Farw.) Sheviak n Salisb. var. pubescens (Willd.) O. W. alter chis s.) (L.) Raf. h. ex Lindl.	putty root spotted coral-root fall coral-root small yellow lady-slipper large yellow lady-slipper showy or queen's lady-slipper showy orchis lily-leaved twayblade	H	zzz z zz
	 Raf. a (Willd.) Nutt. n Salisb. var. makasin (Farw.) Sheviak n Salisb. var. pubescens (Willd.) O. W. alter chis s.) (L.) Raf. h. ex Lindl. h. 	spotted coral-root fall coral-root small yellow lady-slipper large yellow lady-slipper showy or queen's lady-slipper showy orchis lily-leaved twayblade	F	zz z zz
	a (Willd.) Nutt. n Salisb. var. makasin (Farw.) Sheviak n Salisb. var. pubescens (Willd.) O. W. alter chis s.) (L.) Raf. i. ex Lindl. 1.	fall coral-root small yellow lady-slipper large yellow lady-slipper showy or queen's lady-slipper showy orchis lily-leaved twayblade	F	z z zz
	 n Salisb. var. makasin (Farw.) Sheviak n Salisb. var. pubescens (Willd.) O. W. alter alter chis s.) (L.) Raf. h. ex Lindl. h. 	small yellow lady-slipper large yellow lady-slipper showy or queen's lady-slipper showy orchis lily-leaved twayblade	L	z zz
	n Salisb. var. makasın (Farw.) Shevlak n Salisb. var. pubescens (Willd.) O. W. alter chis s.) (L.) Raf. h. ex Lindl. 1.	small yellow lady-slipper large yellow lady-slipper showy or queen's lady-slipper showy orchis lily-leaved twayblade	Т	z zz
	alter chis s.) (L.) Raf. h. ex Lindl. 1.	large yellow lady-slipper showy or queen's lady-slipper showy orchis lily-leaved twayblade	L	ΧZ
	alter chis s.) (L.) Raf. h. ex Lindl. 1.	targe yenow tady-surpret showy or queen's lady-slipper showy orchis lily-leaved twayblade	T	ΖZ
	alter chis s.) (L.) Raf. h. ex Lindl. 1.	showy or queen's lady-shpper showy orchis lily-leaved twayblade	T	Z
	chis s.) (L.) Raf. h. ex Lindl. h.	showy orchis lily-leaved twayblade	Ξ	
	h. ex Lindl. h. (L.) Lindl.	lily-leaved twayblade		Z
	n. (L.) Lindl.			Z
	(L.) Lindl.	Loesel's twayblade		Z
		tall northern bog orchid		Z
	haux) G. Donn in Sweet	green-fringed orchid		Z
) Lindl.	small purple-fringed orchid		Z
	Rich.	nodding ladies'-tresses		Z
	Raf.	slender ladies'-tresses		Z
	Rydb.) Rydb.	yellow ladies'-tresses		Z
	ÿ	oval ladies'-tresses	Т	N
Agalinis purpurea (Gera Aureolaria flava (L.) Fa				
Aureolaria flava (L.) Fa	<i>ardia p.</i>) (L.) Pennell	purple gerardia		Z
		smooth false foxglove		Z
Aureolaria pedicularia (L.) Raf.	(L.) Raf.	annual false foxglove		N
Conopholis americana (L.) Wallr.	(L.) Wallr.	squawroot		Z
Epifagus virginiana (L.) Bart.	Bart.	beech drops		N
Pedicularis canadensis L.	Ľ	wood-betony		Z
Pedicularis lanceolata Michaux	Michaux	swamp-betony		N
Osmundaceae				
Osmundastrum cinnamomeum (L.) C. Presl	meum (L.) C. Presl	cinnamon fern		Z
Osmunda claytoniana L.		interrupted fern		Z
Osmunda regalis L.		royal fern		Z

Cadits finance Bange padlow word-sorrel Constaint Structure L. common yellow word-sorrel Exercise Constaint Structure (Raf.) DC. Dicertro conduction (Oddie), Walp. spallow handengin Dicertro conduction (Oddie), Walp. spallow handengin Dicertro conduction (Oddie), Walp. pagimurel. Dicertro conduction (Oddie), Walp. pollow handengin Sanguinular conduction (Oddie), Walp. pollow handengin Annualor rigger. Duchmum Strucches Annualor rigger. Duchmum Strucches Phynul leposuchy L. pole of the monokey-flower Phynul leposuchy L. pole of the monokey-flower Phynul leposuchy L. pole of the monokey flower Phynul leposuchy L. </th <th>Family</th> <th>Scientific name</th> <th>Common name</th> <th>Status Native/Adventive</th> <th>ntive</th>	Family	Scientific name	Common name	Status Native/Adventive	ntive
Outlin streten L. Continue selection Outlin streten L. Contradianta (Bat) DC. yellow hatequin suprements condurate (D.) Bernh. T Discentre condurate (L.) Bernh. Douthman's breeches agrituation condurate (D.) Bernh. Douthman's breeches breatment condurate (D.) Bernh. T Certa Parmosite glatera R.f. Description conduration (D.) Bernh. Douthman's breeches breatment condurate (D.) Bernh. T Certa Parmosite glatera R.f. Conduction T Suprements Cond Parmosite glatera R.f. Douthon activity is presented and the structurate of the st	•	Oxalis fontana Bunge	vellow wood-sorrel	z	
Constraint Constraint Televalue Televalue <td></td> <td>Oxalis stricta L.</td> <td>common yellow wood-sorrel</td> <td>Z</td> <td></td>		Oxalis stricta L.	common yellow wood-sorrel	Z	
Corputis franda (Rat) DC. yellow hallequin T Dicentra canadensis (Goldis) Walp. Duchmark breeches Duchmark breeches Dicentra canadensis (Goldis) Walp. Duchmark breeches Duchmark breeches Dicentra canadensis (Goldis) Walp. Duchmark breeches Duchmark breeches Dicentra canadensis (Goldis Vieto Duchmark breeches Duchmark breeches Ret Permacui glance Raf. Intervieto Intervieto Ret Minulus ringen L Intervieto Ducken Afric Administic Rational L. Dipendent Ducken Afric Administ ringen L Dipendent Ducken Afric Administ ringen L Dipendent Ducken Afric Administ ringen L Dipendent Dipendent Afric Administ ringen L Distant fin Ducken Afric Administ ringen L Dipendent Dipendent Phynal Canadensis (L) Nills Dutken Distant fin Laris intrictional Lanis Distant fin Dimensione Phynal Canadensis (L) Mills Ducken Distant fin Phynal Canadensis (L) D. A. Sutton Distant fin Dimensione Phanas restance Distant fin Distant fin Phynal Canadensis (L) D. A. Sutton Distant fin Distant fin Phana	Papaveraceae				
Divertra canadensis (Goldis Wap, Divertra canadensis L. Durchman's hreeches buochman's hreeches Exertra canadensis L. Durchman's hreeches buochman's hreeches Exertra canadensis L. Durchman's hreeches Ranassia glanca Raf. Durchman's hreeches Ranassia glanca Raf. Durchman's hreeches Rate Pentiorim sedoides L. Incomposition Atte Pentiorim sedoides L. Incomposition Atte Pentiorim sedoides L. Incomposition Atte Pentiorim sedoides L. Incomectop Atte Pentiorin (Disonal) Non-systeme Physicing (Disonal) Non-systeme Incomectop Recete Provide approximation L. Dose word Attice radiem (L). Non-systeme Non-systeme Pinan system Lamb. Non-systeme Non-systeme Pinan system Lamb. Non-systeme Non-systeme Pinan systeme (L).	I	Corydalis flavula (Raf.) DC.	yellow harleguin		
Dicentra cacularia (L.) Benh, Duchmar's breeches Earta Earnassia glateer Raf, bioodroot Eete Pantineria cenadensis L. gittes hastaneerop Eute Pentineria cenadensis L. gittes hastaneerop Eute Minulus ringen L. ditch stoneerop Africa grass-of-Parnassus Eute Minulus ringen L. monkey-flower Africa provine globarcia L. nonkey-flower Africa Minulus ringen L. posteed Africa Minulus ringen L. posteed Africa Minus ringen L. posteed Africa Minus ringen L. posteed Africa Minus ringen Law Norwy spruce Pirua Pirua resinoar Ation Norwy spruce Pirua resinoar Ation Norwy spruce Nintalierof Pirua resinoar Ation Norwy spruce Nintaliero		Dicentra canadensis (Goldie) Walp.	squirrel-corn	Z	
Songularic condensis L, bloodroot ceste Pernassia glatea Raf, grass-of-Parnassus cete Penhorum sekoides L, ditch stonecrop are Minula ringens L, ditch stonecrop are Minula ringens L, nonkey-flower Phynula ringens L, popeced Aries balsamea (L) Miller monkey-flower Phynolacce americana L, pokeweed Aread Phynolacce americana L, pokeweed Aread Norwy spruce numarek Prior diaction (DuRo) K, Koch Norwy spruce numarek Prior diaction (DuRo) K, Soch Norwy spruce numarek Prior diaction (DuRo) K, Soch Norwy spruce numarek Prior diaction (DuRo) K, Soch Norwy spruce numarek Prior diarion (DuRo) K, Soch Norwy spruce numarek Prior diare diare (L), D, A, Suton Norwy spruce		Dicentra cucullaria (L.) Bernh.	Dutchman's breeches	Z	
cease permassing planca Raf, grass-of-Parmassus Exer Permhoram sedoides L. ditch stonecoop Are Minutlas ringens L. monkey-flower Phynolacca americana L. popeed monkey-flower Arise balsame (L) Miller monkey-flower bytone Arise balsame (L) Miller bolsan fir lowered Arise balsame (L) Miller bolsan fir bolsan fir Laris durian (DNRoi) K. Koch Norway spruce bolsan fir Pinor proceadiners (L) Karsen Norway spruce bolsan fir Price diver (L) Karsen Norway spruce withe spruce Price diver (L) Karsen Norway spruce bolsan fir Price diver (L) Karsen Norway spruce with espruce Price diver (L) Karsen Norway spruce with espruce Price diver (L) Karsen Norway spruce Norway spruce Price diver (L) Karsen Norway spruce with espruce Price diver (L) Karsen Norway spruce with espruce Price diver (L) Karsen Norway spruce with espruce Price diver (L		Sanguinaria canadensis L.	bloodroot	Ν	
cest innulas ringens L. dirk stonectop Re Minulas ringens L. monkey-flower Phynua legnostachya L. nonkey-flower Phynua legnostachya L. pokeweed Abies balsamea (L) Miller balsam fir Lareat Phynua legnostachya L. pokeweed Abies balsamea (L) Miller balsam fir balsam fir Laris laricina (Dutkoi) K. Koch Norway sprue Norway sprue Pieze abies (L) Karsten Norway sprue Norway sprue	Parnassiaceae	Parnassia elanca Raf.	prass-of-Parnassus	Z	
Penthoram seducites L. dich stonecop are Minutas ringens L. monkey-flower Area Minutas ringens L. monkey-flower Phynolacea americana L. polseed monkey-flower Arise balsame (L.) Miller manarack balsam fir Arise balsame (L.) Miller balsam fir balsam fir Phynolacea americana L. poleweed poleweed Pisca afract darcina DuRoi) K, koch Norvay spruce marask Pisca afract darcina DuRoi) K, koch Norvay spruce marask Pisca afract darcina L. poleweed Norvay spruce marask Pisca afract Michan Unarranter Dole toolffax marask Pisca afract Michan Norvay spruce white pince marask Pinus servas Aiton Norvay spruce white pince mole and/ongue Pinus servas Aiton Norvay spruce white pince mole and/ongue Pinus servas Aiton Norvay spruce white pince mole and/ongue Pinus servas Aiton Norvay spruce white pince mole and/ongue	Penthoraceae				
ate monkey-flower <i>Phymal eposachya</i> L. popseed <i>Phymal eposachya</i> L. popseed <i>Ates balsamea</i> (L.) Miller pokeweed <i>Ates balsamea</i> (L.) Miller balsam fir Larris larricina (DuRoi) K. Koch balsam fir tarris larricina (DuRoi) K. Koch Abies balsamea (L.) Miller balsam fir Larris larricina (DuRoi) K. Koch balsam fir tarrack Piece abies (L.) Karsten Norway spruce Pinas offaction Larris Norway spruce Pinas seriosac Aiton Norway spruce Pinas stochas L. scotch pine Pinas sprobas L. scotch pine Pinas probas L. scotch pine Pinas probas L. scotch pine Pinas probas L. bit to adfins Pennago areata Michaan forgito addita Pennago areata Michaan forgito addita Pennago areata Michaan red-s		Penthorum sedoides L.	ditch stonecrop	Ν	
Minulus ringens L. monkey-flower Phynulus ringens L. lopeed Actes Phynolacca americana L. pokeweed Anies balsamea (L) Miller balsam fir pokeweed Pirario (DRO) (K. Scoh) Norway spruce pokeweed Pinus strohus L. soutch pine pokeweed Pinus strohus L. white pine pokeweed Pinus strohus L. soutch pine pokeweed Pinus strohus L. soutch pine pokeweed Pinus strohus L. condensis (L.) N. Alton pokeweed Pennago areaden	Phrymaceae				
Phyma leptostachya L. Dopsed accest Phynal leptostachya L. poseweed Abies balsamea (L) Miller balsam fir balsam fir Arier larricus (DR80) K. Koch balsam fir balsam fir Arier larricus (DR80) K. Koch Norway spruce white spruce Prava status Norway spruce white spruce Prava strobus L. Norway spruce white spruce Prava strobus L. Norway spruce white spruce Prava strobus L. white spruce white spruce Prava strobus L. white spruce white spruce Prava strobus L. white spruce white spruce Prava strobus L. scotch pire prace Prava strobus L. scotch pire white spruce Prava strobus L. scotch pire prace Prava strobus L. condensis (L.) D. A. Sutton prace Pranago franzeofinis L.	·	Mimulus ringens L.	monkey-flower	N	
aceae Phylolacca americana L. pokewed Abies balsamea (L) Miller balsan fir Larix taricina (DuRoi) K. Koch balsan fir Pricea abies (L) Karsten balsan fir Pricea abies (L) Karsten balsan fir Pricea abies (L) Karsten bolsam fir Pricea abies (L) Karsten Norway spruce Pricea abies (L) Karsten Norway spruce Prins punksiona Lamb. pine Prins probas L. soch pine Prins sprobus L. soch pine Antallanthus canadensis (L.) D. A. Sutton while pine Natrallanthus canadensis (L.) D. A. Sutton bile toadflax Persterion digitalis Nut. bile toadflax Persterion digitalis L. bile toadflax Veronica argeli Dene bile toadflax Veronica argeli Dene		Phryma leptostachya L.	lopseed	Ν	
Phytolacca americana L. pokewed Abies balsamea (L.) Miller balsam fir Lariz laricina (DuRoi) K. Koch balsam fir Lariz laricina (DuRoi) K. Koch Abies balsamea (L.) Kansten Noway spruce Piras adias (L.) Kansten Noway spruce Noway spruce Pinus panksiana Lamb. jack pine Noway spruce Pinus panksiana Lamb. jack pine Noway spruce Pinus resinosa Aiton jack pine ine Pinus strobus L. sottch pine ine Pinus strobus L. blue toadflax ine toadflax Penstemon digitalis Nutt. four talatat forsylove beard-tongue Penstemon digitalis Nutt. four talatat forsylove beard-tongue Pantago aristata Michaux blue toadflax forsylove beard-tongue Plantago arageli's optone var	Phytolaccaceae	•		;	
Abies balsamea (L.) Miller balsam fir Larrix laricina (DuRoi), K. Koch balsam fir Tarrix laricina (DuRoi), K. Koch Norway spruce Picea abies (L.) Karsen Norway spruce Pinus banksiana Lamb. Norway spruce Pinus banksiana Lamb. Norway spruce Pinus banksiana Lamb. Norway spruce Pinus value (Moench) A. Voss Norway spruce Pinus values Norway spruce Pinus value Norway spruce Pinus sylvestris L. sed pine Pinus sylvestris L. turtlehead Nutadlandhux bulk toffic head Penstemon hirstung (L.) Nilld. bulk toffic head Penstemon hirstung (L.) Nilld. bulk toffic head Pantago argelitis Dene. hurt spead-tongue Pantago incolata L. ede-stongue Pantago incolata L. ede-stongue Pantago incolata L. buckthorn Pantago incolating L. varte speedwell Veronica arrearisi L. corn speedwell <		Phytolacca americana L.	pokeweed	Z	
Abies balsame (L.) Miller balsam fr Larix laricina (DuRoi) K. Koch tamarack Piera abies (L.) Karsten Norway spruce Piera glauca (Moench) A. Voss white spruce Pinus strobus L. set pine Pinus strobus L. pine Pinus strobus L. white pine Pinus strobus L. scotch pine Pinus strobus L. white pine Pinus strobus L. scotch pine Pinuago arisata Michaux for scote beard-tongue Plantago arisata Michaux bulk tonglialis Nut. Plantago arisata Michaux bulk tonglialis Plantain Plantago arisata Michaux bulk tonglialis Plantain Plantago arisata Michaux bulk tonglialis Plantain Plantago arisata Michaux bulk tonglialis Plantain <tr< td=""><td>Pinaceae</td><td></td><td></td><td></td><td></td></tr<>	Pinaceae				
Larix laricina (DuRoi) K. KochtamarackPrice abies (L.) KarstenNorway sprucePrice abies (L.) KarstenNorway sprucePrice abies (L.) KarstenNorway sprucePrins banksiana Lamb.Norway sprucePrins standom (More abies (L.) Karsten)Norway sprucePrins strobus L.Norway sprucePrins sylvestris L.Norway sprucePerstenon digitalis Nut.Norway spruceParatago argelii Dene.Norway spruceVeronica argelii Dene.Norway spruceVeronica argelii Scientia L.Norway speedwellVeronica perst		Abies balsamea (L.) Miller	balsam fir	Z	
Picea abies (L.) KarstenNorway sprucePicea abies (L.) KarstenNorsPines barksiana Lamb.isek pinePinus barksiana Lamb.isek pinePinus strobus L.red pinePinus strobus L.white sprucePinus strobus L.white sprucePinus strobus L.scotch pinePinus strobus L.scotch pinePensenon digitalis Nut.blue toadflaxPerstenon digitalis Nut.pine toadflaxPerstenon distrobust L.pine toadflaxPerstenon digitalis L.pine toadflaxVeronica argalis-aquatica L.pine toadflax <t< td=""><td></td><td>Larix laricina (DuRoi) K. Koch</td><td>tamarack</td><td>Z</td><td></td></t<>		Larix laricina (DuRoi) K. Koch	tamarack	Z	
Picea glauca (Moench) A. Vosswhite sprucePinus banksiana Lamb.jack pinePinus banksiana Lamb.jack pinePinus strobus L.white pinePinus strobus L.white pinePinus strobus L.white pinePinus strobus L.scotch pinePinus strobus L.blue toadflaxPensemon digitalis Nut.blue toadflaxPensemon digitalis Nut.foxglove beard-tonguePenstemon hirsutus (L.) Willd.blue toadflaxPenstemon hirsutus (L.) Willd.blue toadflaxPenstemon hirsutus (L.) Willd.blue toadflaxPenstemon digitalis Nut.foxglove beard-tonguePenstemon hirsutus (L.) Willd.blue toadflaxPenstemon hirsutus (L.) Willd.blue toadflaxPenstemon hirsutus (L.) Willd.blue toadflaxPenstemon hirsutus (L.) Farw.com speedwellVeronica orgenina L.common speedwellVeronica peregrina L.common speedwellVeronica peregrina L.contano virginicum (L.) Farw.Planus occidentalis L.systemorePlanus occidentalis L.systemorePlanus occidentalis L.systemore		Picea abies (L.) Karsten	Norway spruce	A	
Pinus banksiana Lamb.jack pinePinus banksiana Lamb.pinus resinosa AitonPinus seriosa Aitonwhite pinePinus strobus L.scotch pinePinus sylvestris L.blue toadflaxChelone glabra L.hlue toadflaxPenstemon digitalis Nutt.blue toadflaxPenstemon digitalis Nutt.blue toadflaxPenstemon disgualis Nutt.blue toadflaxPenstemon disgualis Nutt.blue toadflaxPenstemon disgualis Nutt.blue toadflaxPenstemon disgualis CL.) Willd.blue toadflaxPenstemon disgualis-aquatica L.blue toadflaxPlantago aristata MichauxEnglish plantainVeronica angedlis-aquatica L.common speedwellVeronica arrensis L.common speedwellVeronica pregrina L.common speedwellVeronica pregrina L.purslane speedwellVeronica pregrina L.common speedwellVeronica pregrina L.purslane speedwellVeron		Picea glauca (Moench) A. Voss	white spruce	Z	
Pinus resinosa Aitonred pinePinus strobus L.white pinePinus strobus L.white pinePinus sylvestris L.scotch pineChelone glabra L.white pineChelone glabra L.turtleheadNutrallamhus canadensis (L.) D. A. Suttonblue toadflaxFenstemon digialis Nut.blue toadflaxPenstemon hirsutus (L.) Willd.blue toadflaxPenstemon hirsutus (L.) Willd.blue toadflaxPenstemon hirsutus (L.) Willd.blue toadflaxPenstemon hirsutus (L.) Willd.blue toadflaxPensteron hirsutus (L.) Willd.blue toadflaxPantago aristata Michauxblue toadflaxPlantago aristata MichauxbuckthornPlantago aristata MichauxbuckthornPlantago aristata MichauxbuckthornVeronica argelis-aquatica L.com speedwellVeronica arrensis L.common speedwellVeronica arrensis L.cuther's rootVeronica arrensis L.cuther's rootVeronica arrensis L.putanus occidentalis L.Platanus occidentalis L.systamorePlatanus occidentalis L.systamore		Pinus banksiana Lamb.	jack pine	Z	
Pinus strobus L.white pinePinus sylvestris L.ecotch pineChelone glabra L.scotch pineChelone glabra L.nuttallanthus canadensis (L.) D. A. SuttonThe concernation of gitalis Nutt.blue toadflaxPensternon digitalis Nutt.blue toadflaxPensternon hirsuus (L.) Wild.blue toadflaxPensternon hirsuus (L.) Wild.blue toadflaxPensternon hirsuus (L.) Wild.blue toadflaxPensternon hirsuus (L.) Wild.blue toadflaxPensternon digitalis Nutt.blue toadflaxPensternon digitalis Nutt.blue toadflaxPlantago aristata Michauxblue toadflaxPlantago aristata Michauxblue toadflaxPlantago rugelii Done.buckthornVeronica angallis-aquatica L.com speedwellVeronica officinalis L.common speedwellVeronica pregrina L.contron speedwellVeronica pregrina L.purslane speedwellVeronica pregrina L.purslane speedwellVeronica pregrina L.culver's rootPlatanus occidentals L.sycanore		Pinus resinosa Aiton	red pine	Z	
Pinus sylvestris L.scotch pineChelone glabra L.turtallanthus canadensis (L.) D. A. SuttonturtleheadNuttallanthus canadensis (L.) D. A. Suttonblue toadflaxPenstemon digitalis Nutt.blue toadflaxPenstemon hirsuns (L.) Willd.blue toadflaxPenstemon hirsuns (L.) Farw.common speedwellVeronica pregrina L.culver's rootVeronicastrum virginicum (L.) Farw.sycamorePlantas occidentals L.sycamore		Pinus strobus L.	white pine	Z	
Chelone glabra L.turtleheadNuttallanthus canadensis (L.) D. A. Suttonblue toadflaxNuttallanthus canadensis (L.) D. A. Suttonblue toadflaxPenstemon digitalis Nutt.blue toadflaxPenstemon hirsutus (L.) Willd.foxglove beard-tonguePantago aristata MichauxbuckthornPlantago lanceolata L.English plantainPlantago rugelii Dcne.water speedwellVeronica angallis-aquatica L.corn speedwellVeronica arvensis L.corn speedwellVeronica peregrina L.purslane speedwellVeronica peregrina L.purslane speedwellVeronica peregrina L.purslane speedwellVeronica notica lis L.purslane speedwellVeronica peregrina L. <t< td=""><td></td><td>Pinus sylvestris L.</td><td>scotch pine</td><td>Α</td><td></td></t<>		Pinus sylvestris L.	scotch pine	Α	
Chelone glabra L.turtleheadNuttallanthus canadensis (L.) D. A. Suttonblue toadflaxPenstemon digitalis Nutt.blue toadflaxPenstemon hirsutus (L.) Willd.blue toadflaxPenstemon hirsutus (L.) Willd.blue toadflaxPenstemon hirsutus (L.) Willd.blue toadflaxPenstemon hirsutus (L.) Willd.blue toadflaxPantago aristata Michauxblue toadflaxPlantago aristata MichauxbluckthornPlantago lanceolata L.bluckthornPlantago lanceolata L.English plantainPlantago rugelii Dcne.vater speedwellVeronica angallis-aquatica L.vater speedwellVeronica application L.common speedwellVeronica peregrina L.purslane speedwellVeronica peregrina L.common speedwellVeronica peregrina L.Culver's rootPlatnus occidentals L.purslane speedwell	Plantaginaceae				
Nutrallanthus canadensis (L.) D. A. Suttonblue toadflaxPenstemon digitalis Nutt.foxglove beard-tonguePenstemon hirsutus (L.) Willd.foxglove beard-tonguePenstemon hirsutus (L.) Willd.buckthornPlantago aristata MichauxbuckthornPlantago aristata MichauxbuckthornPlantago aristata MichauxbuckthornPlantago lanceolata L.buckthornPlantago lanceolata L.red-stalked plantainVeronica argallis-aquatica L.red-stalked plantainVeronica arvensis L.corn speedwellVeronica officinalis L.corn speedwellVeronica pregrina L.purslane speedwellVeronica pregrina L.purslane speedwellVeronica strum virginicum (L.) Farw.culver's rootPlatanus occidentalis L.sycamore		Chelone glabra L.	turtlehead	Z	
Penstemon digitalis Nutt.foxglove beard-tonguePenstemon hirsutus (L.) Willd.hairy beard-tonguePenstemon hirsutus (L.) Willd.hairy beard-tonguePlantago aristata MichauxbuckthornPlantago aristata MichauxbuckthornPlantago rargelii Dene.buckthornPantago rugelii Dene.buckthornVeronica anagallis-aquatica L.erd-stalked plantainVeronica angallis-aquatica L.vater speedwellVeronica officinalis L.common speedwellVeronica peregrina L.purslane speedwellVeronica peregrina L.purslane speedwellVeronica tota peregrina L.purslane speedwellVeronica tota L.purslane speedwellVeronicata L.purslane speedwellVeronica tota L.purslane speedwellVeronica tota totapurslane speedwellVeronica totapurslane speedwellVeronicata L.purslane speedwellVeronica totapurslane speedwellVeronica totapursl		Nuttallanthus canadensis (L.) D. A. Sutton	blue toadflax	Z	
Penstemon hirsutus (L.) Willd.hairy beard-tonguePlantago aristata MichauxbluckthornPlantago aristata MichauxbuckthornPlantago aristata MichauxbuckthornPlantago aristata MichauxbuckthornPlantago aristata L.buckthornVeronica argallis-aquatica L.buckthornVeronica argallis-aquatica L.corn speedwellVeronica officinalis L.corn speedwellVeronica pregrina L.purslane speedwellVeronica pregrina L.common speedwellVeronica pregrina L.purslane speedwellVeronica trum virginicum (L.) Farw.culver's rootPlatanus occidentalis L.sycamore		Penstemon digitalis Nutt.	foxglove beard-tongue	Z	
Plantago aristata MichauxbuckthornPlantago lanceolata L.English plantainPlantago rugelii Dcne.red-stalked plantainVeronica anagallis-aquatica L.red-stalked plantainVeronica arvensis L.corn speedwellVeronica officinalis L.corn speedwellVeronica peregrina L.purslane speedwellVeronica peregrina L.purslane speedwellVeronica turn virginicum (L.) Farw.Culver's rootPlatanus occidentalis L.sycamore		Penstemon hirsutus (L.) Willd.	hairy beard-tongue	Z	
Plantago lanceolata L. English plantain Plantago rugelii Dcne. red-stalked plantain Veronica anagallis-aquatica L. water speedwell Veronica arvensis L. corn speedwell Veronica officinalis L. common speedwell Veronica peregrina L. purslane speedwell		Plantago aristata Michaux	buckthorn	A	
Plantago rugelii Dcne. red-stalked plantain Veronica anagallis-aquatica L. water speedwell Veronica arvensis L. corn speedwell Veronica officinalis L. common speedwell Veronica peregrina L. purslane speedwell		Plantago lanceolata L.	English plantain	Α	
Veronica anagallis-aquatica L. water speedwell Veronica arvensis L. corn speedwell Veronica officinalis L. common speedwell Veronica peregrina L. purslane speedwell Veronicastrum virginicum (L.) Farw. Culver's root Platanus occidentalis L. sycamore		Plantago rugelii Dcne.	red-stalked plantain	Z	
Veronica arvensis L. corn speedwell Veronica officinalis L. common speedwell Veronica peregrina L. purslane speedwell or neckweed Veronicastrum virginicum (L.) Farw. Culver's root Platanus occidentalis L. sycamore		Veronica anagallis-aquatica L.	water speedwell	Z	
Veronica officinalis L. common speedwell Veronica peregrina L. purslane speedwell or neckweed Veronicastrum virginicum (L.) Farw. Culver's root Platanus occidentalis L. sycamore		Veronica arvensis L.	corn speedwell	A	
Veronica peregrina L. purslane speedwell or neckweed Veronicastrum virginicum (L.) Farw. Culver's root Platanus occidentalis L. sycamore		Veronica officinalis L.	common speedwell	Α	
Veronicastrum virginicum (L.) Farw. Culver's root Platanus occidentalis L. sycamore		Veronica peregrina L.	purslane speedwell or neckweed	Z	
Platanus occidentalis L. sycamore		Veronicastrum virginicum (L.) Farw.	Culver's root	N	
sycamore	Platanaceae				
		Platanus occidentalis L.	sycamore	Ν	

Family	Scientific name	CUILITUUI IIAILE	A LEATER ANT A LEATER AND A LEADER AND A LEA
Poaceae			
	Agrostis gigantea Roth	redtop	А
	Agrostis hyemalis (Walter) BSP.	ticklegrass	Z
	Agrostis perennans (Walter) Tuckerman	autumn bent grass	Z
	Alopecurus aeaualis Sobol.	short-awned foxtail	Z
	Andropogon gerardii Vitman	big bluestem	Z
	Andropogon virginicus L.	broom-sedge	Z
	Anthoxanthum odoratum L.	sweet vernal grass	Α
	Aristida basiramea Vasey	fork-tipped three-awned grass	Z
	Aristida purpurascens Poiret	three-awned grass	Z
	Arrhenatherum elatius (L.) Presl	tall oatgrass	Α
	Avenella flexuosa (L.) Drejer	hair grass	Z
	Brachyelytrum erectum (Roth) Beauv.	long-awned wood grass	Z
	Bromus ciliatus L.	fringed brome	Z
	Bromus inermis Leysser	smooth brome	А
	Bromus japonicus Murray	Japanese brome	A
	Bromus latiglumis (Shear) Hitchc.	ear-leaved brome	Z
	Bromus mollis L.	soft chess	Α
	Bromus nottowayanus	satin brome	Z
	Bromus pubescens Willd.	Canada brome	Z
	Bromus racemosus L.	smooth chess	А
	Bromus squarrosus L.	brome	Α
	Bromus tectorum L.	cheat grass	A
	Calamagrostis canadensis (Michaux) Beauv.	blue-joint grass	Z
	Calamagrostis stricta (Timm) Koeler ssp. inexpansa (A. Gray)		
	C.W. Greene	bog reedgrass	Z
	Cenchrus longispinus (Hackel) Fern.	sandbur	Z
	Cinna arundinacea L.	wood reedgrass	Z
	Coelorachis cylindrica (Michx.) Nash	joint grass	А
	Dactylis glomerata L.	orchard grass	А
	Danthonia spicata (L.) R. & S.	poverty grass; oatgrass	Z
	Deschampsia cespitosa (L.) Beauv.	hair grass	Z
	Dichanthelium boreale (Nash) Freckmann	northern panic grass	Z
	Dichanthelium clandestinum (L.) Gould	panic grass	Z
	Dichanthelium depauperatum (Muhl.) Gould	panic grass	Z
	Dichanthelium dichotomum (L.) Gould	panic grass	Z
	Dichanthelium implicatum (Scribn.) Kerguélen	panic grass	Z
	Dichanthelium latifolium (L.) Harvill	broad-leaved panic grass	Z
	Dichanthelium oligosanthes (Schult.) Gould	panic grass	Z
		-	

Family	Scientific name	Common name	Status Native/Adventive
,	Dichanthelium sphaerocarpon (Elliott) Gould	round-fruited panic grass	Z
	Digitaria cognata (Schult.) Pile.	fall witch grass	Z
	Digitaria ischaemum (Schreber) Muhl.	smooth crab grass	A
	Digitaria sanguinalis (L.) Scop.	hairy crab grass	А
	Echinochloa crusgalli (L.) Beauv.	barnyard grass	А
	Echinochloa muricata (Beauv.) Fern.	barnyard grass	Z
	Echinochloa walteri (Pursh) Heller	salt-marsh cockspur grass	Z
	Eleusine indica (L.) Gaertner	goose grass	A
	Elymus repens (L.) Gould	quack grass	A
	Elymus riparius Wieg.	riverbank wild-rye	Z
	Elymus trachycaulus (Link) Gould	slender wheat grass	Z
	Elymus villosus Willd.	silky wild-rye	Z
	Elymus virginicus L.	Virginia wild-rye	Z
	Eragrostis cilianensis (All.) Mosher	stink grass	A
	Eragrostis minor Host	low love grass	A
	Eragrostis pectinacea (Michaux) Nees	love grass	Z
	Eragrostis spectabilis (Pursh) Steudel	purple love grass	Z
	Festuca octoflora Walter	six-weeks fescue	Z
	Festuca rubra L.	red fescue	A
	Festuca subverticillata (F. obtusa) (Persh.) E. Alexeev.	nodding fescue	Z
	Festuca trachyphylla (Hack.) Krajina	sheep fescue	A
	Glyceria canadensis (Michaux) Trin.	rattlesnake grass	Z
	Glyceria septentrionalis Hitchc.	floating manna grass	Z
	Glyceria striata (Lam.) Hitchc.	fowl manna grass	Z
	Hystrix patula Moench	bottlebrush grass	Z
	Leersia oryzoides (L.) Sw.	cut grass	Z
	Leersia virginica Willd.	white grass	Z
	Lolium arundinaceum (Schreb.) Darbysh.	tall fescue	A
	Lolium perenne L.	perennial rye grass	A
	Lolium pratense (Huds.) Darbysh.	meadow fescue	A
	Muhlenbergia frondosa (Poiret) Fern.	common satin grass	Z
	Muhlenbergia glomerata (Willd.) Trin.	marsh wild-timothy	Z
	Muhlenbergia mexicana (L.) Trin.	leafy satin grass	Z
	Muhlenbergia schreberi J. F. Gmelin	nimblewill	Z
	Panicum capillare L.	witch grass	Z
	Panicum dichotomiflorum Michaux	panic grass	Z
	Panicum virgatum L.	switch grass	Z
	Pascopyrum smithii (Rydb.) Barkworth & D. R. Dewey	Smith's wheat grass	A
	Paspalum ciliatifolium Michaux	hairy lens grass	ZŽ
	Phanarys animamacea L.	reed canary grass	Z

Family	Scientific name	Common name St	oratus	TAUTYC/MUVCHUVC
	Phleum pratense L.	timothy		А
	Phragmites australis (Cav.) Steudel subsp. americanus Saltonst.,	2		
	P. M. Peterson & Soreng	reed		Z
	Phraemites australis (Cav.) Steudel subsp. australis	reed		
	Pintochastium avenaceum (I.) Parodi	black oatorass		Ż
		ound hinamore		< <
	D_{22}	Gundo huregrass		¢ <
		Callaua Uluegrass		
	Poa languida Hitchc.	bluegrass		Z
	Poa pratensis L.	Kentucky bluegrass		A
	Poa sylvestris A. Gray	woodland bluegrass		Z
	Poa trivialis L.	bluegrass		A
	Puccinellia pallida (Torrey) Clausen	puccinellia		Z
	Schizachyrium scoparium (Michx.) Nash	little bluestem grass		Z
	Setaria glauca (L.) Beauv.	yellow foxtail		A
	Setaria viridis (L.) Beauv.	green foxtail		A
	Sorghastrum nutans (L.) Nash	Indian grass		N
	Spartina pectinata Link	cordgrass		Z
	Sphenopholis intermedia (Rydb.) Rydb.	slender wedgegrass		Z
	Sphenopholis nitida (Biehler) Scribn.	shining wedgegrass		Z
	Sporobolus cryptandrus (Torrey) A. Gray	sand dropseed		Z
	Sporobolus heterolepis (A. Gray) A. Gray	prairie dropseed	SC	Z
	Sporobolus neglectus Nash	small rush grass		Z
	Tridens flavus (L.) Hitchc.	purpletop		Ν
Polemoniaceae				
	Phlox divaricata L.	woodland phlox		Z
	Phlox paniculata L.	garden phlox		А
	Phlox pilosa L.	prairie phlox		N
Polygalaceae				
	Polygala polygama Walter	racemed milkwort		Z
	Polygala sanguinea L.	field milkwort		N
Polygonaceae				
	Fallopia convolvulus (L.) A. Love	Talse buckwheat		A
	Fallopia scanaens (L.) Holub Dareioaria amuhihia (I-) Delehere var amarca (Michy-) I-C	raise buckwneat		Z
	I EFSICUTU UMPRIVIU (L.) DOMOCO VAL. EMERSU (INITATIA.) S. C. Utalimon			N
	<i>Persicaria amphibia</i> (L.) Delabare var. <i>stipulacea</i> (N. Coleman)	ward siliar wood		7
	H. Hara	water smartweed		Z
	Persicaria hydropiper (L.) Delabare	water-pepper		N
	Persicaria hydropiperoides (Michx.) Small	water-pepper		Z
	Persicaria lapathifolia (L.) Delabare	nodding smartweed		Z

Lomily	Coimtific nama	Common nomo	Statue Nativa/Advantiva
rauny			
	Persicaria maculosa Gray	lady's-thumb	Α
	Persicaria pensylvanica (L.) M. Gómez	bigseed smartweed	Z
	Persicaria punctata (Elliott) Small	smartweed	N
	Persicaria sagittata (L.) H. Gross	arrow-leaved tear-thumb	N
	Persicaria virginiana (L.) Gaertn.	jumpseed	Z
	Polygonum aviculare L.	knotweed	A
	Polygonum tenue Michaux	slender knotweed	Z
	Rumex acetosella L.	sheep sorrel	A
	Rumex crispus L.	curly dock	A
	Rumex obtusifolius L.	bitter dock	A
	Rumex orbiculatus A. Gray	great water dock	Z
Pontederiaceae			
	Heteranthera dubia (Jacq.) MacMill.	water star-grass	N
	Pontederia cordata L.	pickerel weed	Z
Portulacaceae	Classica sinoiniza 1	the head of the	N
	Cueptonue vueguncue L.	spinig-deauty	N
Potamogetonaceae			
	Potamogeton amplifolius Tuck.	large-leaved pondweed	Z
	Potamogeton foliosus Raf.	leafy pondweed	Z
	Potamogeton friesii Rupr.	Fries's pondweed	Z
	Potamogeton gramineus L.	pondweed	Z
	Potamogeton illinoensis Morong	Illinois pondweed	Z
	Potamogeton natans L.	pondweed	Z
	Potamooeton nusillus 1.	small nondweed	Z
	Dotamonaton rostoniformis Barn	flat stammad nondward	
	Foutmogeton zosterijormus retu.		~ ;
	<i>Stuckenia filiformis</i> (Pers.) Börner	narrow-leaved pondweed	Z
	Stuckenia pectinata (L.) Börner	sago pondweed	Z
	Zannichellia palustris L.	horned pondweed	Z
Primulaceae			
	Lysimachia ciliata L.	fringed loosestrife	Z
	Lysimachia lanceolata Walter	lance-leaved loosestrife	Z
	Lysimachia quadriflora Sims	whorled loosestrife	Z
	Lysimachia quadrifolia L.	four-leaved loosestrife	Z
	Lysimachia terrestris (L.) BSP.	swamp candles	Z
	Lysimachia thyrsiflora L.	tufted loosestrife	Ν
Pteridaceae			
	Adiantum pedatum L.	maidenhair fern	N
	Pteridium aquilinum (L.) Kuhn	bracken fern	Ν
Ranunculaceae			
	Actaea pachypoda Ell.	doll's-eyes	Z

r anny	Scientific name	Common name	Status	Native/Adventive
	Actaea rubra (Aiton) Willd.	red baneberry		N
	Anemone cylindrica A. Gray	thimbleweed		N
	Anemone auinauefolia L	wood anemone		Z
	Anomono quantaciona I	thimhlamaad		N
	Aquilegia canadensis L.	wild columbine		Z
	Caltha palustris L.	marsh-marigold		N
	Clematis virginiana L.	virgin's bower		N
	Hepatica americana (DC.) Ker	round-lobed hepatica		Z
	Hydrastis canadensis L.	goldenseal	Τ	N
	Isonvrum hiternatum (Raf.) T. & G.	false rue anemone		Z
		small-flowered buttercup		Z
		surveying hutter of the second s		N
	Δυπιπιστιμό πιδριαμό Ινμισμάτις			
	Kanunculus pensylvanicus L. I.	DIISULY CrowTool		Z
	Ranunculus recurvatus Poiret	hooked crowfoot		Z
	Ranunculus sceleratus L.	cursed crowfoot		N
	Thalictrum dasycarpum Fisch. & Ave-Lall.	purple meadow-rue		N
	Thalictrum dioicum L.	early meadow-rue		N
	Thalictrum thalictroides (L.) Eames & B. Boivin	rue anemone		N
Rhamnaceae				
	Ceanothus americanus L.	New Jersey-tea		N
	Frangula alnus Mill.	glossy buckthorn		A
	Rhamnus alnifolia L'Her.	alder-leaved buckthorn		Z
	Rhamnus cathartica L.	common buckthorn		A
Rosaceae				
	Agrimonia gryposepala Wallr.	tall agrimony		N
	Agrimonia parviflora Aiton	swamp agrimony		Z
	Agrimonia pubescens Wallr.	soft agrimonv		Z
	A orimonia rostellata Wallr	heaked agrimony	E	Z
	Amelanchier arbarea (Michaux f) Fern	inneherry	(Z
	Amelanchier laevis Wiea	smooth shadhush		Z
	Amelanchier curves areas.	shadhuch serviceherry		zZ
	Comarum palustre L.	marsh cinquefoil		Z
	Crataegus calpodendron (Ehrh.) Medicus	hawthorn		Z
	Crataegus crus-galli L.	cockspur thorn		Z
	Crataeeus holmesiana Ashe	hawthorn		Z
	Crataegus macrosperma Ashe	hawthorn		Z
	Crataegus margaretta Ashe	hawthorn		Z
	C. monoevna X punctata	hvbrid hawthorn		
	Dasinhara fruticasa (I) Rudh	shruhby cinquefoil		Z
	Drymocallis arouta (Dirch Rydh	tall or mairie cinquefoil		ZZ
	The proceeding on Same (I arou) is an	moton hun of the min		

Family	Scientific name	Common name	Status	Native/Adventive
•	Filinendula ruhra (Hill) Rohinson	aneen-of-the-nrairie	F	Z
			-	
	Fragaria virginiana Miller	wild strawberry		Z
	Geum aleppicum Jacq.	yellow avens		Z
	Geum canadense Jacq.	white avens		N
	Geum virginianum L.	pale avens	SC	Z
	Malus coronaria (L.) Miller	American crab		Z
	Malus pumila Miller	apple		А
	Malus sieboldi Regel	toringo crab		А
	Potentilla argentea L.	silvery cinquefoil		А
	Potentilla norvegica L.	rough cinquefoil		Z
	Potentilla recta L.	rough-fruited cinquefoil		А
	Potentilla simplex Michaux	old-field cinquefoil		Z
	Prunus avium (L.) L.	sweet cherry		А
	Prunus mahaleb L.	perfumed cherry		А
	Prunus serotina Ehrh.	wild black cherry		N
	Prunus virginiana L.	choke cherry		Z
	Pyrus communis L.	common pear		А
	Rosa carolina L.	pasture rose		N
	Rosa multiflora Murray	multiflora rose		А
	Rosa palustris Marsh.	swamp rose		Z
	Rubus allegheniensis Porter	common blackberry		N
	Rubus flagellaris Willd.	northern dewberry		Z
	Rubus hispidus L.	swamp dewberry		N
	Rubus occidentalis L.	black raspberry		Z
	Rubus pensylvanicus Poiret	dewberry		N
	Rubus pubescens Raf.	dwarf raspberry		Ν
	Rubus strigosus Michaux	wild red raspberry		Z
	Sorbus decora (Sarg.) C. K.Schneid.	mountain-ash		Z
	<i>Spiraea alba</i> Du Roi	meadowsweet		N
	Spiraea tomentosa L.	steeplebush		N
	Spiraea x vanhouttei (Briot) Carr.	bridal-wreath		А
Rubiaceae	-			;
	Cephalanthus occidentalis L.	buttonbush		Z
	Galium aparine L.	annual bedstraw		Z
	Galium asprellum Michaux	rough bedstraw		Z
	Galium boreale L.	northern bedstraw		Z
	Galium circaezans Michaux	white wild licorice		Z
	Galium lanceolatum Torrey	yellow wild licorice		Z
	Galium obtusum Bigel.	wild madder		Z
	Galium pilosum Ait.	hairy bedstraw		N

Galium 1 Galium 1 Galium 1 Galium 1 Galium 1 Mitchell Mitchell Zanthox Saliun 2 Populus Populus Salix bel Salix cu	Galium tinctorium L. Galium triftdum L. Galium triftorum Michaux Mitchella repens L.	stiff bedstraw small bedstraw	ZZ
	rrifidum L. triftorum Michaux a repens L.	small bedstraw	M
	<i>triflorum</i> Michaux a repens L.	f 1 1	
	a repens L.	Iragrant bedstraw	Z
		partridge berry	Ν
	Zanthoxylum americanum Miller	prickly-ash	Ν
Populus Populus Populus Salix bel Salix car			
Populus Populus Salix bei Salix tei	Populus deltoides Marsh.	cottonwood	Z
Populus Salix bel Salix cu	Populus grandidentata Michaux	big-toothed aspen	N
Salix bel Salix car	Populus tremuloides Michaux	quaking aspen	Z
Salix can	Salix bebbiana Sarg.	Bebb's willow	Z
	Salix candida Willd.	hoary willow	Z
Salix ais	Salix discolor Muhl.	pussy willow	Z
Salix eri	Salix eriocephala Michaux	willow	Z
Salix exi	Salix exigua [®] Nutt.	sandbar willow	Z
Salix X 1	Salix X rubens Shrank	hybrid willow	Z
Salix pee	Salix pedicellaris Pursh	bog willow	N
Salix ser	Salix sericea Marsh.	silky willow	Ν
	Salix serissima (Bailey) Fern.	autumn willow	N
Santalaceae			
	Comandra umbellata (L.) Nutt.	bastard-toadflax	Ν
Sapindaceae			
	Acer negundo L.	box elder	Z
Acer nig	Acer nigrum Michaux f.	black maple	Z
Acer pla	Acer platanoides L.	Norway maple	A
Acer rubrum L.	orum L.	red maple	N
Acersac	Acer saccharinum L.	silver maple	Z
	Acer saccharum Marsh.	sugar maple	Ν
Saxifragaceae			
Heucher	Heuchera americana L.	alum root	Z
Micrant	Micranthes pensylvanica (L.) Haw.	swamp saxifrage	Z
	<i>Mitella diphylla</i> L.	bishop's cap	Ν
Scrophulariaceae			
Scrophu	Scrophularia lanceolata Small	early figwort	N
Scrophu	Scrophularia marilandica L.	late figwort	Z
Verbasci	Verbascum blattaria L.	moth mullein	A
Verbasc	Verbascum thapsus L.	common mullein	А
Selaginellaceae		:	;
Selagine	Selaginella eclipes Buck.	selaginella	Z

Family	Scientific name	Common name	Status Native/Adventive
	Ailanthus altissima (Miller) Swingle	tree-of-heaven	Α
Smilicaceae			
	Smilax lasioneura Hooker	carrion-flower	Z
	Smilax hispida Raf.	bristly green-brier	Ν
Solanaceae			
	Physalis heterophylla Nees	clammy ground-cherry	N
	Solanum carolinense L.	horse nettle	A
	Solanum dulcamara L.	bittersweet nightshade	A
	Solanum physalifolium Rusby	hairy nightshade	Α
	Solanum ptychanthum Dunal	black nightshade	Ν
Staphyleaceae			
	Staphylea trifolia L.	bladdernut	Z
Thelypteridaceae			
	Phegopteris hexagonoptera Fée	broad beech-fern	Z
	Thelypteris noveboracensis (L.) Nieuwl.	New York fern	N
	Thelypteris palustris Schott	marsh fern	N
Trilliaceae			
	Trillium cernuum L.	nodding trillium	N
	Trillium grandiflorum (Michaux) Salisb.	common trillium	Ν
Typhaceae			
	Sparganium americanum Nutt.	American bur-reed	Z
	Sparganium emersum Rehm.	green-fruited bur-reed	Z
	Typha angustifolia L.	narrow-leaved cat-tail	Α
	Typha latifolia L.	broad-leaved cat-tail	Ν
Ulmaceae			
	Ulmus americana L.	American elm	Z
	Ulmus glabra Huds.	wych elm	A
	Ulmus rubra Muhl.	slippery elm	Ν
Urticaceae			
	Boehmeria cylindrica (L.) Sw.	false nettle	Z
	Laportea canadensis (L.) Wedd.	wood nettle	N
	Parietaria pensylvanica Willd.	pellitory	Z
	Pilea fontana (Lunell) Rydb.	bog clearweed	Z
	Urtica dioica L.	nettle	Ν
Valerianaceae	: : : : : :		,
	Valeriana uliginosa (T. & G.) Rydb.	bog valerian	Z
Verbenaceae			
	Verbena bracteata Lag. & Rodr.	creeping vervain	A
	Verbena hastata L. Verbona stricta Vent	blue vervain home vorvoin	2, 2
	V EL DENIG MILLIG V CIII.	IIOALY VELVAIII	~1

Family	Scientific name	Common name	Status Nativ	Native/Adventive
	Verbena urticifolia L.	white vervain		Ν
Violaceae				
	Viola arvensis Murray	field pansy		А
	Viola canadensis L.	Canada violet		Z
	Viola cucullata Aiton	marsh violet		Z
	Viola labradorica Schrank	dog violet		Z
	Viola lanceolata L.	lance-leaved violet		Z
	Viola macloskeyi F. E. Lloyd	smooth white violet		Z
	Viola pubescens Aiton	yellow violet		Z
	Viola rostrata Pursh	long-spurred violet		Z
	Viola sagittata Aiton	arrow-leaved violet		Z
	Viola sororia Willd.	common blue violet		Z
	Viola striata Aiton	cream violet		Ν
Vitaceae				
	Parthenocissus inserta (A. Kerner) Fritsch	thicket creeper		Z
	Parthenocissus quinquefolia (L.) Planchon	Virginia creeper		Z
	Vitis aestivalis Michaux	summer grape		Z
	Vitis riparia Michaux	riverbank grape		Z

Appendix E. Floristic Quality Assessment Summaries

Mott Road Prairie EO ID 1								
08/01/2018								
Other Notes:	Also 9/11/20							
Concernations Deced								
Conservatism-Based								
Metrics:	2.4							
Total Mean C:	3.:							
Native Mean C:	3.9							
Total FQI:	38.							
Native FQI:	41.0							
Adjusted FQI:	36.1							
% C value 0:	16.5							
% C value 1-3:	36.8							
% C value 4-6:	36.8							
% C value 7-10:	9.8							
Native Tree Mean C:	4.5							
Native Shrub Mean C:	3.2	2						
Native Herbaceous Mean								
C:	3.9	9						
Out of the Distance								
Species Richness:	4.00							
Total Species:	133							
Native Species:	114							
Non-native Species:	19	14.30%						
Species Wetness:								
Mean Wetness:	-0.2	2						
Native Mean Wetness:	-0.6	6						
Physiognomy Metrics:								
Tree:	1(7.50%						
Shrub:								
Vine:	10							
Forb:	6							
Grass:	1							
Sedge:	1							
Rush:		3 2.30%						
Fern:		4 <u>3%</u>						
Bryophyte:		0%						
Duration Metrics:								
Annual:								
Perennial:	123							
Biennial:		5 3.80%						
Native Annual:		4 3%						
Native Perennial:	107							
Native Biennial:	;	3 2.30%						
Species:						Dhuning		
Scientific Name	Family	Acronym	Native?	С	W	Physiog nomy	Duration	Common Name
Acer rubrum	Sapindaceae	ACERUB	native	1		tree	perennial	red maple
Agrimonia gryposepala	Rosaceae	AGRGRY	native	2		forb		tall agrimony
ginnerna gijpotopala			non-	-			P. C. CI MIGI	
Agrostis gigantea	Poaceae	AGRGIG	native	0	-3	grass	perennial	redtop
			•					

Ambrosia artemisiifolia	Asteraceae	AMBART	native	0	3	forb	annual	common ragweed
Amphicarpaea bracteata	Fabaceae	AMPBRA	native	5	0	vine	annual	hog-peanut
Anemone cylindrica	Ranunculaceae	ANECYL	native	6			perennial	thimbleweed
Anemone virginiana	Ranunculaceae	ANEVIR	native	3		forb	perennial	thimbleweed
			Tiadivo		0	1010	pororiniai	
Apocynum cannabinum;								
a. sibiricum	Apocynaceae	APOCAN	native	3		forb	perennial	indian-hemp
Asclepias incarnata	Apocynaceae	ASCINC	native	6	-5	forb	perennial	swamp milkweed
Asclepias syriaca	Apocynaceae	ASCSYR	native	1			perennial	common milkweed
Asclepias tuberosa	Apocynaceae	ASCTUB	native	5	5	forb	perennial	butterfly-weed
			non-					
Asparagus officinalis	Asparagaceae	ASPOFF	native	0		forb	perennial	garden asparagus
Bromus ciliatus	Poaceae	BROCIL	native	6	-3	grass	perennial	fringed brome
Calamagrostis	_				_			
canadensis	Poaceae	CALCAN	native	3		grass	perennial	blue-joint
Carex cristatella	Cyperaceae	CXCRIS	native	3		sedge	perennial	sedge
Carex gracillima	Cyperaceae	CXGRAA	native	4		sedge		
Carex granularis	Cyperaceae	CXGRAN	native	2		sedge	perennial	sedge
Carex hystericina	Cyperaceae	CXHYST	native	2		sedge	perennial	sedge
Carex pensylvanica	Cyperaceae	CXPENS	native	4	5	sedge	perennial	sedge
			non-					
Carex spicata	Cyperaceae	CXSPIC	native	0		sedge	perennial	
Carex swanii	Cyperaceae	CXSWAN	native	4		sedge	perennial	sedge
Carex vulpinoidea	Cyperaceae	CXVULP	native	1	-5	sedge	perennial	sedge
			non-					
Celastrus orbiculatus	Celastraceae	CELORB	native	0	5	vine	perennial	oriental bittersweet
			non-					
Centaurea cyanus	Asteraceae	CENCYA	native	0		forb	annual	bachelors-button
Cicuta maculata	Apiaceae	CICMAC	native	4		forb	biennial	water hemlock
Cinna arundinacea	Poaceae	CINARU	native	7	-3	grass	perennial	wood reedgrass
Circaea canadensis; c.								enchanters-
lutetiana	Onagraceae	CIRCAN	native	2		forb	perennial	nightshade
Cirsium muticum	Asteraceae	CIRMUT	native	6	-5	forb	biennial	swamp thistle
Coreopsis tripteris	Asteraceae	CORTRP	native	7	0	forb	perennial	tall coreopsis
Cornus florida	Cornaceae	CORFLO	native	8		tree	perennial	flowering dogwood
Cornus foemina	Cornaceae	CORFOE	native	1	0	shrub	perennial	gray dogwood
Cornus sericea; c.								
stolonifera	Cornaceae	CORSER	native	2		shrub	perennial	
Cuscuta gronovii	Convolvulaceae	CUSGRO	native	3	-3	vine	annual	common dodder
								long scaled nut
Cyperus strigosus	Cyperaceae	CYPSTR	native	3	-3	sedge	perennial	sedge
Dasiphora fruticosa;								
potentilla f.	Rosaceae	DASFRU	native	8	-3	shrub	perennial	shrubby cinquefoil
			non-					
Daucus carota	Apiaceae	DAUCAR	native	0		forb	biennial	queen-annes-lace
Desmodium canadense	Fabaceae	DESCAD	native	3	0	forb	perennial	showy tick-trefoil
Desmodium paniculatum	Fabaceae	DESPAN	native	4	3	forb	perennial	panicled tick-trefoil
Desmodium perplexum;		D			_			
d. paniculatum	Fabaceae	DESPER	native	5	5	forb	perennial	tick-trefoil

Dichanthelium	1							
implicatum; panicum i.	Poaceae	DICIMP	native	3	0	grass	perennial	panic grass
	1 000000	DIOINI	non-	5	0	grass	pererinar	parite grass
Elaeagnus umbellata	Elaeagnaceae	ELAUMB	native	0	3	shrub	perennial	autumn-olive
Elymus riparius	Poaceae	ELYRIP	native	8		grass	perennial	riverbank wild-rye
Elymus virginicus	Poaceae	ELYVIR	native	4	-3	grass	perennial	virginia wild-rye
Equisetum hyemale		EQUHYE	native	4		fern		
	Equisetaceae	ERIANN	native	2		forb	perennial	v
Erigeron annuus	Asteraceae	EUPPER				forb	biennial	daisy fleabane
Eupatorium perfoliatum	Asteraceae		native	4			perennial	boneset
Euphorbia corollata	Euphorbiaceae	EUPCOR	native	4	5	forb	perennial	flowering spurge
					~			grass-leaved
Euthamia graminifolia	Asteraceae	EUTGRA	native	3	0	forb	perennial	goldenrod
Eutrochium maculatum;								
eupatorium m.	Asteraceae	EUTMAC	native	4		forb	perennial	joe-pye-weed
Fragaria virginiana	Rosaceae	FRAVIR	native	2	3	forb	perennial	wild strawberry
Frangula alnus; rhamnus			non-					
frangula	Rhamnaceae	FRAALN	native	0		shrub	perennial	glossy buckthorn
Fraxinus pennsylvanica	Oleaceae	FRAPEN	native	2	-3	tree	perennial	red ash
Gentianella quinquefolia	Gentianaceae	GENQUI	native	9	0	forb	annual	stiff gentian
Geum aleppicum	Rosaceae	GEUALE	native	3	0	forb	perennial	yellow avens
Glyceria striata	Poaceae	GLYSTR	native	4	-5	grass	perennial	fowl manna grass
			non-			0		0
Helenium flexuosum	Asteraceae	HELFLE	native	0	0	forb	perennial	sneezeweed
Hieracium gronovii	Asteraceae	HIEGRO	native	5		forb	perennial	hairy hawkweed
llex verticillata	Aquifoliaceae	ILEVER	native	5		shrub	perennial	michigan holly
Juncus brachycephalus	Juncaceae	JUNBRP	native	7		rush	perennial	rush
Juncus dudleyi	Juncaceae	JUNDUD	native	1		rush	perennial	dudleys rush
	Gundaddad	0011202	naaro			10011	pororiniai	
Juncus effusus	Juncaceae	JUNEFF	native	3	-5	rush	perennial	soft-stemmed rush
Leersia virginica	Poaceae	LEEVIR	native	5		grass	perennial	white grass
Lindera benzoin	Lauraceae	LINBEN	native	7		shrub	perennial	spicebush
Liriodendron tulipifera	Magnoliaceae	LIRTUL	native	9		tree	perennial	tulip tree
Lobelia siphilitica	Campanulaceae	LOBSIP	native	4		forb	perennial	great blue lobelia
	Campanulaceae	LODGIE	nauve	4	-5	1010	pereriniai	great blue lobella
l obalia opianta	Componulación	LOBSPI	notivo	4	0	forb	noronnial	nala anikad lahalia
Lobelia spicata	Campanulaceae	LUDSFI	native	4	0	0101	perennial	pale spiked lobelia common water
			n oti vo	2	F	forb	noronaiol	horehound
Lycopus americanus	Lamiaceae	LYCAME	native	2		forb	perennial	
Lysimachia ciliata	Myrsinaceae	LYSCIL	native	4	-3	forb	perennial	fringed loosestrife
			non-		_			
Lythrum salicaria	Lythraceae	LYTSAL	native	0	-5	forb	perennial	purple loosestrife
			non-		_			
Malus prunifolia	Rosaceae	MALPRU	native	0	5	tree	perennial	crabapple
			non-					yellow sweet-
Melilotus officinalis	Fabaceae	MELLOF	native	0		forb	biennial	clover
Monarda fistulosa	Lamiaceae	MONFIS	native	2	3	forb	perennial	wild-bergamot
								common satin
Muhlenbergia frondosa	Poaceae	MUHFRO	native	3	-3	grass	perennial	grass
Muhlenbergia mexicana	Poaceae	MUHMEX	native	3	-3	grass	perennial	leafy satin grass
Oenothera fruticosa	Onagraceae	OENFRU	native	7		forb	perennial	sundrops
Onoclea sensibilis	Onocleaceae	ONOSEN	native	2		fern	perennial	sensitive fern
Osmunda regalis	Osmundaceae	OSMREG	native	5		fern	perennial	
Oxypolis rigidior	Apiaceae	OXYRIG	native	6		forb	perennial	cowbane
Oxypoils rigialor	Aplaceae	UATRIG	native	6	-5	QIOI	perennial	ensavos

Packera aurea; senecio						1		
a.	Asteraceae	PACAUR	native	5	-3	forb	perennial	golden ragwort
Panicum virgatum	Poaceae	PANVIR	native	4		grass	perennial	switch grass
Pedicularis canadensis	Orobanchaceae	PEDCAN	native	10		forb	perennial	wood-betony
Pedicularis lanceolata	Orobanchaceae	PEDLAN	native	8		forb	perennial	swamp-betony
	Crobanonaccac		nauvo		0	1010	pororiniai	foxglove beard-
Penstemon digitalis	Plantaginaceae	PENDIG	native	2	0	forb	perennial	tongue
Persicaria virginiana;	1 lanaginaocae	I ENDIO	nauve	~	0	1010	pererinar	tonguo
polygonum v.	Polygonaceae	PERVIR	native	4	0	forb	perennial	jumpseed
	rolygonacoac		non-		0	1010	pororiniai	Jampoood
Phleum pratense	Poaceae	PHLPRA	native	0	3	grass	perennial	timothy
	1 000000		non-		0	grado	pororiniai	announy
Poa compressa	Poaceae	POACOM	native	0	3	grass	perennial	canada bluegrass
	1 000000	1 0/1001	non-		0	grado	pororiniai	kentucky
Poa pratensis	Poaceae	POAPRA	native	0	3	grass	perennial	bluegrass
Populus grandidentata	Salicaceae	POPGRA	native	4		tree	perennial	big-tooth aspen
Prunella vulgaris	Lamiaceae	PRUVUL	native	0		forb	perennial	self-heal
Pycnanthemum	Lamacouo	110101	naaro	-	Ũ	1010	pororiniai	common mountain
virginianum	Lamiaceae	PYCVIR	native	5	-3	forb	perennial	mint
Quercus velutina	Fagaceae	QUEVEL	native	6		tree	perennial	black oak
	1 agaooao	402722	non-		Ŭ		pororiniai	common
Rhamnus cathartica	Rhamnaceae	RHACAT	native	0	0	tree	perennial	buckthorn
	1 mannaoodo		non-	-	Ũ		pororiniai	buokaioni
Rosa multiflora	Rosaceae	ROSMUL	native	0	3	shrub	perennial	multiflora rose
				-	-	0111010	p 0. 0	common
Rubus allegheniensis	Rosaceae	RUBALL	native	1	3	shrub	perennial	blackberry
	110000000		nauvo	· ·	0	ornuo	pororiniai	Sidolibolity
Rubus flagellaris	Rosaceae	RUBFLA	native	1	3	shrub	perennial	northern dewberry
Rudbeckia hirta	Asteraceae	RUDHIR	native	1		forb	perennial	black-eyed susan
Salix bebbiana	Salicaceae	SALBEB	native	1		shrub	, perennial	
Salix discolor	Salicaceae	SALDIS	native	1		shrub	, perennial	
Salix exigua	Salicaceae	SALEXI	native	1		shrub		sandbar willow
Sassafras albidum	Lauraceae	SASALB	native	5	3	tree	, perennial	sassafras
Schizachyrium								
scoparium; andropogon								
s.	Poaceae	SCHSCO	native	5	3	grass	perennial	little bluestem
Scirpus atrovirens	Cyperaceae	SCIATV	native	3		sedge	perennial	bulrush
Scirpus pendulus	Cyperaceae	SCIPEN	native	3	-5	sedge	perennial	bulrush
Smilax hispida; s.								
tamnoides	Smilacaceae	SMIHIS	native	5	0	vine	perennial	bristly greenbrier
Solidago altissima	Asteraceae	SOLALT	native	1	3	forb	perennial	tall goldenrod
Solidago gigantea	Asteraceae	SOLGIG	native	3	-3	forb	perennial	late goldenrod
Solidago juncea	Asteraceae	SOLJUN	native	3	5	forb	perennial	early goldenrod
Solidago patula	Asteraceae	SOLPAT	native	6	-5	forb	perennial	swamp goldenrod
Solidago riddellii	Asteraceae	SOLRID	native	6	-5	forb	perennial	riddells goldenrod
								rough-leaved
Solidago rugosa	Asteraceae	SOLRUG	native	3		forb	perennial	goldenrod
Sorghastrum nutans	Poaceae	SORNUT	native	6	3	grass	perennial	indian grass
Spiraea alba	Rosaceae	SPIALB	native	4		shrub	, perennial	meadowsweet
Symphyotrichum								
cordifolium; aster c.	Asteraceae	SYMCOR	native	4	5	forb	perennial	heart-leaved aster
Symphyotrichum firmum;								smooth swamp
aster puniceus	Asteraceae	SYMFIR	native	4	-3	forb	perennial	aster
Symphyotrichum laeve;								
	Asteraceae	SYMLAE	native	5	~	forb	perennial	smooth aster

Symphyotrichum								
lateriflorum; aster I.	Asteraceae	SYMLAT	native	2	0	forb	perennial	calico aster
Symphyotrichum novae-								
angliae; aster n.	Asteraceae	SYMNOV	native	3	-3	forb	perennial	new england aster
Symphyotrichum								
puniceum; aster p.	Asteraceae	SYMPUN	native	5	-5	forb	perennial	swamp aster
Symphyotrichum								
urophyllum; aster								
sagittifolius	Asteraceae	SYMURO	native	2		forb	perennial	arrow-leaved aster
Thelypteris palustris	Thelypteridaceae	THEPAL	native	2	-3	fern	perennial	marsh fern
Toxicodendron radicans	Anacardiaceae	TOXRAD	native	2		vine	perennial	poison-ivy
Toxicodendron vernix	Anacardiaceae	TOXVER	native	6	-5	shrub	perennial	poison sumac
								common
Tradescantia ohiensis	Commelinaceae	TRAOHI	native	5	3	forb	perennial	spiderwort
			non-					
Trifolium hybridum	Fabaceae	TRIHYB	native	0	3	forb	perennial	alsike clover
			non-					
Trifolium pratense	Fabaceae	TRIPRA	native	0		forb	perennial	red clover
Ulmus americana	Ulmaceae	ULMAME	native	1		tree	perennial	american elm
Verbena hastata	Verbenaceae	VERHAS	native	4		forb	perennial	blue vervain
Verbena urticifolia	Verbenaceae	VERURT	native	4	0	forb	perennial	white vervain
Vernonia missurica	Asteraceae	VERMIS	native	4	0	forb	perennial	missouri ironweed
Veronicastrum virginicum	-	VERVIR	native	8		forb	perennial	culvers-root
Viburnum lentago	Adoxaceae	VIBLEN	native	4		shrub	perennial	nannyberry
Vitis riparia	Vitaceae	VITRIP	native	3	0	vine	perennial	river-bank grape
Zizia aurea	Apiaceae	ZIZAUR	native	6	0	forb	perennial	golden alexanders

Longman Road Bogs EC	DID 17650							
08/20/2020								
	Also: Riccia,							
	Ricciopsis,							
Other Notes:	Sphagnum							
Other Notes.	opnagnum							
Conservatism-Based								
Metrics:								
Total Mean C:	5							
Native Mean C:	5.4				-			
Total FQI:	32.8							
Native FQI:	34.2				_			
Adjusted FQI:	52.1							
% C value 0:	7							
% C value 1-3:	20.9							
% C value 4-6:	48.8							
% C value 7-10:	23.3							
Native Tree Mean C:	1							
Native Shrub Mean C:	6.3							
Native Herbaceous								
Mean C:	5.3							
Species Richness:								
Total Species:	43							
Native Species:	40	93%						
Non-native Species:	3	7%			-			
Non-native Opecies.	5	1 70						
Species Wetness:								
Mean Wetness:	-4.2							
Native Mean Wetness:	-4.4							
Physiognomy Metrics:								
Tree:	1	2.30%						
Shrub:	7	16.30%						
Vine:	1	2.30%						
Forb:	29	67.40%						
Grass:	1	2.30%						
Sedge:	3	2.30%		-				
Rush:	3	2.30%						
Fern:		2.30%						
Bryophyte:	0	0%		<u> </u>				
ы уорпусе.	0	0%						
Duration Metrics:				<u> </u>				
Annual:	7	16.30%		-				
Perennial:				<u> </u>				
	36	83.70%		<u> </u>				
Biennial:	0	0%		<u> </u>				
Native Annual:	7	16.30%						
Native Perennial:	33	76.70%						
Native Biennial:	0	0%						
Species:				-				
						Physiog		
Scientific Name	Family	Acronym	Native?		W	nomy	Duration	Common Name
Acer rubrum	Sapindaceae	ACERUB	native	1	0	tree	perennial	red maple

								purple-stemmed
Bidens connata	Asteraceae	BIDCON	native	5	-3	forb	annual	tickseed
								common beggar-
Bidens frondosa	Asteraceae	BIDFRO	native	1	-3	forb	annual	ticks
Bidens trichosperma; b.								
coronatus	Asteraceae	BIDTRI	native	7		forb	annual	tickseed-sunflower
Carex lacustris	Cyperaceae	CXLACU	native	6	-5	sedge	perennial	sedge
Cephalanthus								
occidentalis	Rubiaceae	CEPOCC	native	7	-5	shrub	perennial	buttonbush
Ceratophyllum								
echinatum	Ceratophyllaceae	CERECH	native	10	-5	forb	perennial	spiny hornwort
Chamaedaphne								
calyculata	Ericaceae	CHACAL	native	8	-5	shrub	perennial	leatherleaf
Comarum palustre;								
potentilla p.	Rosaceae	COMPAL	native	7	-5	forb	perennial	marsh cinquefoil
			_		_			whorled or swamp
Decodon verticillatus	Lythraceae	DECVER	native	7	-5	shrub	perennial	loosestrife
Dulichium					_			
arundinaceum	Cyperaceae	DULARU	native	8	-5	sedge	perennial	three-way sedge
				_	_			cinnamon willow-
Epilobium coloratum	Onagraceae	EPICOL	native	3		forb	perennial	herb
Epilobium leptophyllum	Onagraceae	EPILEP	native	6		forb	perennial	fen willow-herb
Erechtites hieraciifolius	Asteraceae	EREHIE	native	2	3	forb	annual	fireweed
Frangula alnus;	Dhammanaa		non-	~	~			
rhamnus frangula	Rhamnaceae	FRAALN	native	0		shrub	perennial	glossy buckthorn
Galium tinctorium	Rubiaceae	GALTIN	native	5		forb	perennial	stiff bedstraw
llex verticillata	Aquifoliaceae	ILEVER	native	5	-3	shrub	perennial	michigan holly
Impationa cononcia	Balsaminaceae	IMPCAP	native	2	2	forb	oppuol	spotted touch-me-
Impatiens capensis	Daisaminaceae	INFCAP	nalive	2	-3	1010	annual	not
Juncus effusus	Juncaceae	JUNEFF	native	3	-5	rush	perennial	soft-stemmed rush
Leersia oryzoides	Poaceae	LEEORY	native	3		grass	perennial	cut grass
,						0		common
Lemna minor	Araceae	LEMMIN	native	5	-5	forb	perennial	duckweed
Lemna turionifera; I.								
minor	Araceae	LEMTUR	native	5	-5	forb	perennial	red duckweed
								northern bugle
Lycopus uniflorus	Lamiaceae	LYCUNI	native	2	-5	forb	perennial	weed
			non-					
Lythrum salicaria	Lythraceae	LYTSAL	native	0	-5	forb	perennial	purple loosestrife
Persicaria amphibia;								
polygonum a.	Polygonaceae	PERAMP	native	6	-5	forb	perennial	water smartweed
Persicaria punctata;								
polygonum p.	Polygonaceae	PERPUN	native	5	-5	forb	annual	smartweed
Persicaria sagittata;								arrow-leaved tear-
polygonum s.	Polygonaceae	PERSAG	native	5	-5	forb	annual	thumb
Potamogeton								flat-stemmed
zosteriformis	Potamogetonaceae	POTZOS	native	5		forb	perennial	pondweed
Scirpus cyperinus	Cyperaceae	SCICYP	native	5	-5	sedge	perennial	wool-grass
			non-					bittersweet
Solanum dulcamara	Solanaceae	SOLDUL	native	0	0	vine	perennial	nightshade
Sparganium	L				_			
americanum	Typhaceae	SPAAME	native	6		forb	perennial	american bur-reed
Spiraea tomentosa	Rosaceae	SPITOM	native	5	-3	shrub	perennial	steeplebush

Spirodela polyrhiza	Araceae	SPIPOL	native	6	-5	forb	perennial	greater duckweed
Toxicodendron vernix	Anacardiaceae	TOXVER	native	6	-5	shrub	perennial	poison sumac
								marsh st. johns-
Triadenum fraseri	Hypericaceae	TRIFRA	native	6	-5	forb	perennial	wort
								broad-leaved cat-
Typha latifolia	Typhaceae	TYPLAT	native	1	-5	forb	perennial	tail
Utricularia geminiscapa	Lentibulariaceae	UTRGEM	native	8	-5	forb	perennial	bog bladderwort
Utricularia minor	Lentibulariaceae	UTRMIN	native	10	-5	forb	perennial	small bladderwort
								common
Utricularia vulgaris	Lentibulariaceae	UTRVUL	native	6	-5	forb	perennial	bladderwort
Viola macloskeyi	Violaceae	VIOMAC	native	6	-5	forb	perennial	smooth white violet
Wolffia borealis; w.								
punctata	Araceae	WOLBOR	native	5	-5	forb	perennial	dotted water meal
Wolffia brasiliensis; w.								
papulifera	Araceae	WOLBRA	native	10	-5	forb	perennial	pointed water meal
								common water
Wolffia columbiana	Araceae	WOLCOL	native	5	-5	forb	perennial	meal

Perimeter Road Bog								
08/10/2020								
	Also Riccia, mat-							
	forming Eleocharis							
Other Notes:	(E. acicularis?)							
Private/Public:	Public							
Private/Public.	Public							
Conservatism-Based								
Metrics:								
Total Mean C:	5.6							
Native Mean C:	5.6							
Total FQI:	26.9							
Native FQI:	26.9							
Adjusted FQI:	56							
% C value 0:	0							
% C value 1-3:	17.4							
% C value 4-6:	60.9							
% C value 7-10:	21.7							
Native Tree Mean C:	1							
Native Shrub Mean C:	5.8				1			
Native Herbaceous Mean								
C:	5.8							
Species Richness:								
Total Species:	23							
Native Species:	23	100%						
Non-native Species:	0	0%						
Non-nalive Species.	0	070						
Species Wetness:								
Mean Wetness:	-4.3							
Native Mean Wetness:								
Native Mean Wetness:	-4.3							
Dhuaia na ann Matria a								
Physiognomy Metrics:		1.000/						
Tree:	1	4.30%						
Shrub:	5	21.70%						
Vine:	0	0%						
Forb:	15	65.20%						
Grass:	0	0%						
Sedge:	1	4.30%						
Rush:	0	0%						
Fern:	1	4.30%						
Bryophyte:	0	0%						
Duration Metrics:								
Annual:	1	4.30%						
Perennial:	22	95.70%						
Biennial:	0	0%			1			
Native Annual:	1	4.30%						
Native Perennial:	22	95.70%						
Native Biennial:	0	0%						
		0,0						
Species:								
						Physiog		
Scientific Name	Family	Acronym	Native?	C	w	nomy	Duration	Common Name
	r anniy	Actoriym		U	vv	попту	Duration	Common Name

Acer rubrum	Sapindaceae	ACERUB	native	1	0	tree	perennial	red maple
Aronia prunifolia	Rosaceae	AROPRU	native	5	-3	shrub	, perennial	chokeberry
· ·								nodding beggar-
Bidens cernua	Asteraceae	BIDCER	native	3	-5	forb	annual	ticks
Brasenia schreberi	Cabombaceae	BRASCH	native	6	-5	forb	perennial	water-shield
Cephalanthus								
occidentalis	Rubiaceae	CEPOCC	native	7	-5	shrub	perennial	buttonbush
Ceratophyllum								
demersum	Ceratophyllaceae	CERDEM	native	1		forb	perennial	coontail
Cicuta bulbifera	Apiaceae	CICBUL	native	5	-5	forb	perennial	water hemlock
Dulichium arundinaceum	Cyperaceae	DULARU	native	8	-5	sedge	perennial	three-way sedge
Galium trifidum	Rubiaceae	GALTRD	native	6		forb	perennial	small bedstraw
Ilex verticillata	Aquifoliaceae	ILEVER	native	5		shrub	perennial	michigan holly
Lemna turionifera; I.	Aquilollaceae		nauve	5	0	311100	perennia	menigan nony
minor	Araceae	LEMTUR	native	5	-5	forb	perennial	red duckweed
	Aldeede	LEIVITOR	nauve	5	-0	1010	perenniai	
Liparis loeselii	Orchidaceae	LIPLOE	native	5	-3	forb	perennial	loesels twayblade
Persicaria								
hydropiperoides;								
polygonum h.	Polygonaceae	PERHYS	native	5	-5	forb	perennial	mild water-pepper
Scutellaria lateriflora	Lamiaceae	SCULAT	native	5	-5	forb	perennial	mad-dog skullcap
	_ .				_			
Sparganium americanum		SPAAME	native	6	-5	forb	perennial	american bur-reed
Spirodela polyrhiza	Araceae	SPIPOL	native	6	-5	forb	perennial	greater duckweed
Stuckenia pectinata;	Potamogetonacea				_			
potamogeton p.	е	STUPEC	native	3		forb	perennial	sago pondweed
Toxicodendron vernix	Anacardiaceae	TOXVER	native	6		shrub	perennial	poison sumac
Utricularia geminiscapa	Lentibulariaceae	UTRGEM	native	8		forb	perennial	bog bladderwort
Utricularia minor	Lentibulariaceae	UTRMIN	native	10	-5	forb	perennial	small bladderwort
								common
Utricularia vulgaris	Lentibulariaceae	UTRVUL	native	6	-5	forb	perennial	bladderwort
		140005		~	~			
Vaccinium corymbosum	Ericaceae	VACCOR	native	6		shrub	perennial	highbush blueberry
Woodwardia virginica	Blechnaceae	WOOVIR	native	10	-5	fern	perennial	virginia chain-fern

Mott Road Fen EOID 5258	3							
09/05/2019				1				
00/00/2019	Also surveyed							
	9/22/20;							
	Also: Sphagnum							
Other Notes:	sp., Chara sp.							
	sp., Onaia sp.				-			
Conservatism-Based								
Metrics:								
Total Mean C:	5							
Native Mean C:	5.2							
Total FQI:	45.6							
Native FQI:	46.5							
Adjusted FQI:	51.1							
% C value 0:	3.6							
% C value 1-3:	30.1							
% C value 4-6:	38.6							
% C value 7-10:	27.7							
Native Tree Mean C:	3.3							
Native Shrub Mean C:	5.5							
Native Herbaceous Mean	5							
C:	5.4							
0.	5.4							
Species Richness:								
Total Species:	83							
Native Species:	80	96.40%						
	3	3.60%						
Non-native Species:	3	3.00%						
Species Wetness:								
Mean Wetness:	-3.3							
Native Mean Wetness:	-3.4							
Physiognomy Metrics:								
Tree:	3	3.60%						
Shrub:	18	21.70%						
Vine:	2	2.40%						
Forb:	40	48.20%						
Grass:	8	9.60%			-			
Sedge:	10	12%						
Rush:	10	1.20%						
Fern:	1	1.20%						
Bryophyte:	0	0%						
	0	070						
Duration Metrics:								
Annual:	4	4.80%						
Perennial:	78	94%						
Biennial:	1	1.20%						
Native Annual:	4	4.80%						
Native Perennial:	75	90.40%		-				
Native Biennial:	1	1.20%						
	1	1.2070			-			
Species:								
				-		Physiog		
Scientific Name	Family	Acronym	Native?	С	W	nomy	Duration	Common Name
	- J	,		-	1.1.2			

				1 1				
Alnus incana; a. rugosa	Betulaceae	ALNINC	native	5	-3	shrub	perennial	speckled alder
Andropogon gerardii	Poaceae	ANDGER	native	5	0	grass	perennial	big bluestem
Apocynum cannabinum;								
a. sibiricum	Apocynaceae	APOCAN	native	3		forb	perennial	indian-hemp
Asclepias incarnata	Apocynaceae	ASCINC	native	6		forb	perennial	swamp milkweed
Bromus ciliatus	Poaceae	BROCIL	native	6	-3	grass	perennial	fringed brome
Calamagrostis								
canadensis	Poaceae	CALCAN	native	3		grass	perennial	blue-joint
Carex aquatilis	Cyperaceae	CXAQUA	native	7		sedge	perennial	sedge
Carex hystericina	Cyperaceae	CXHYST	native	2		sedge	perennial	sedge
Carex lasiocarpa	Cyperaceae	CXLASI	native	8		sedge	perennial	sedge
Carex sterilis	Cyperaceae	CXSTER	native	10		sedge	perennial	sedge
Carex stricta	Cyperaceae	CXSTRI	native	4		sedge	perennial	sedge
Carpinus caroliniana	Betulaceae	CARCAO	native	6		tree	perennial	blue-beech
Chelone glabra	Plantaginaceae	CHEGLB	native	7		forb	perennial	turtlehead
Cirsium muticum	Asteraceae	CIRMUT	native	6		forb	biennial	swamp thistle
Cornus foemina	Cornaceae	CORFOE	native	1	0	shrub	perennial	gray dogwood
Cornus sericea; c.								
stolonifera	Cornaceae	CORSER	native	2		shrub	perennial	red-osier
Cuscuta gronovii	Convolvulaceae	CUSGRO	native	3	-3	vine	annual	common dodder
Dasiphora fruticosa;								shrubby
potentilla f.	Rosaceae	DASFRU	native	8	-3	shrub	perennial	cinquefoil
Deschampsia cespitosa	Poaceae	DESCES	native	9		grass	perennial	hair grass
Desmodium canadense	Fabaceae	DESCAD	native	3	0	forb	perennial	showy tick-trefoil
Doellingeria umbellata;								flat-topped white
aster u.	Asteraceae	DOEUMB	native	5	-3	forb	perennial	aster
								round-leaved
Drosera rotundifolia	Droseraceae	DROROT	native	6	-5	forb	perennial	sundew
								golden-seeded
Eleocharis elliptica	Cyperaceae	ELEELL	native	6		sedge	perennial	spike rush
Eleocharis rostellata	Cyperaceae	ELEROS	native	10	-5	sedge	perennial	spike-rush
Elymus trachycaulus;								slender
agropyron t.	Poaceae	ELYTRA	native	8	3	grass	perennial	wheatgrass
Eupatorium perfoliatum	Asteraceae	EUPPER	native	4	-3	forb	perennial	boneset
Eutrochium maculatum;								
eupatorium m.	Asteraceae	EUTMAC	native	4	-5	forb	perennial	joe-pye-weed
Frangula alnus; rhamnus			non-					
frangula	Rhamnaceae	FRAALN	native	0	0	shrub	perennial	glossy buckthorn
Galium asprellum	Rubiaceae	GALASP	native	5	-5	vine	perennial	rough bedstraw
								northern
Galium boreale	Rubiaceae	GALBOR	native	3	0	forb	perennial	bedstraw
Gentianopsis crinita	Gentianaceae	GENCRI	native	8	-3	forb	annual	fringed gentian
Gentianopsis virgata; g.								small fringed
procera	Gentianaceae	GENVIR	native	8	-5	forb	annual	gentian
Helianthus giganteus	Asteraceae	HELGIG	native	5	-3	forb	perennial	tall sunflower
Juncus brachycephalus	Juncaceae	JUNBRP	native	7		rush	, perennial	rush
Lindera benzoin	Lauraceae	LINBEN	native	7		shrub	, perennial	spicebush
Lobelia kalmii	Campanulaceae	LOBKAL	native	10		forb	perennial	bog lobelia
								common water
Lycopus americanus	Lamiaceae	LYCAME	native	2	-5	forb	perennial	horehound

								northern bugle
Lycopus uniflorus	Lamiaceae	LYCUNI	native	2	-5	forb	perennial	weed
	Lamacouo	2.0011	nauvo	-	Ŭ	1010	perennai	whorled
Lysimachia quadriflora	Myrsinaceae	LYSQUR	native	10	-5	forb	perennial	loosestrife
			non-					
Lythrum salicaria	Lythraceae	LYTSAL	native	0	-5	forb	perennial	purple loosestrife
Maianthemum stellatum;								starry false
smilacina s.	Convallariaceae	MAISTE	native	5	0	forb	perennial	solomon-seal
Mentha canadensis; m.								
arvensis	Lamiaceae	MENCAS	native	3	-3	forb	perennial	wild mint
Monarda fistulosa	Lamiaceae	MONFIS	native	2	3	forb	perennial	wild-bergamot
								marsh wild-
Muhlenbergia glomerata	Poaceae	MUHGLO	native	10	-5	grass	perennial	timothy
Muhlenbergia mexicana	Poaceae	MUHMEX	native	3	-3	grass	perennial	leafy satin grass
Oxypolis rigidior	Apiaceae	OXYRIG	native	6	-5	forb	perennial	cowbane
	Aplaceae		nauve	0	0	1010	perenniai	grass-of-
Parnassia glauca	Parnassiaceae	PARGLA	native	8	-5	forb	perennial	parnassus
Persicaria sagittata;	1 411433140646	TAROLA	nauve	0	-0	1010	perenniai	arrow-leaved
polygonum s.	Polygonaceae	PERSAG	native	5	-5	forb	annual	tear-thumb
Populus tremuloides	Salicaceae	POPTRE	native	1		tree	perennial	quaking aspen
Pycnanthemum	Jailcaceae	FOFTIL	nauve	1	0	uee	perenniai	common
virginianum	Lamiaceae	PYCVIR	native	5	2	forb	perennial	mountain mint
Virginianum	Lamaceae	FICVIK	native	5	-3		perenniai	alder-leaved
Rhamnus alnifolia	Phompson	RHAALN	notivo	8	F	shrub	noronnial	buckthorn
Rhamhus ainiiolia	Rhamnaceae	RHAALN	native	0	-5	Shrub	perennial	DUCKINOM
Rhynchospora capillacea	Cyperaceae	RHYCAL	native	10	-5	sedge	perennial	beak-rush
Ribes americanum	Grossulariaceae	RIBAME	native	6		shrub	perennial	wild black currant
	Crooodianacoao		nauvo		0	onnab	pororinal	swamp
Ribes hirtellum	Grossulariaceae	RIBHIR	native	6	-3	shrub	perennial	gooseberry
	Crooodianacoao		non-		0	onnab	pororina	goodobolly
Rosa multiflora	Rosaceae	ROSMUL	native	0	3	shrub	perennial	multiflora rose
Rubus pubescens	Rosaceae	RUBPUB	native	4		shrub	perennial	dwarf raspberry
	110000000		nauvo		Ŭ	011100	perennai	peach-leaved
Salix amygdaloides	Salicaceae	SALAMY	native	3	-3	tree	perennial	willow
Salix bebbiana	Salicaceae	SALBEB	native	1		shrub	perennial	bebbs willow
Salix candida	Salicaceae	SALCAN	native	9		shrub	perennial	hoary willow
Salix discolor	Salicaceae	SALDIS	native	1		shrub	perennial	pussy willow
Salix eriocephala	Salicaceae	SALERI	native	2		shrub	perennial	willow
Salix sericea	Salicaceae	SALSEC	native	6		shrub	perennial	silky willow
Salix serissima	Salicaceae	SALSES	native	8		shrub	perennial	autumn willow
Schoenoplectus acutus;	Canoaccac	0,12020	nauvo	-	Ŭ	011100	perennai	hardstem
scirpus a.	Cyperaceae	SCHACU	native	5	-5	sedge	perennial	bulrush
Schoenoplectus	Cyperaeeae		liaavo		Ŭ	cougo	perenna	buildon
tabernaemontani; scirpus								
validus	Cyperaceae	SCHTAB	native	4	-5	sedge	perennial	softstem bulrush
Solidago altissima	Asteraceae	SOLALT	native	1		forb	perennial	tall goldenrod
Solidago ohioensis	Asteraceae	SOLOHI	native	8		forb	perennial	ohio goldenrod
Solidago patula	Asteraceae	SOLPAT	native	6		forb	perennial	swamp
Solidago riddellii	Asteraceae	SOLRID	native	6		forb	perennial	riddells
			Tiativo	0	0		pororinial	rough-leaved
Solidago rugosa	Asteraceae	SOLRUG	native	3	Ω	forb	perennial	goldenrod
Solidago uliginosa	Asteraceae	SOLULI	native	4		forb	perennial	bog goldenrod
Sorghastrum nutans	Poaceae	SORNUT	native	6		grass	perennial	indian grass
oorginastrum nutaris	1 Jaceae		native	U	3	yıass	perennial	inulan yiass

Symphyotrichum boreale;								northern bog
aster b.	Asteraceae	SYMBOR	native	9	-5	forb	perennial	aster
Symphyotrichum firmum;								smooth swamp
aster puniceus	Asteraceae	SYMFIR	native	4	-3	forb	perennial	aster
Symphyotrichum								
lanceolatum; aster l.	Asteraceae	SYMLAN	native	2	-3	forb	perennial	panicled aster
Symphyotrichum novae-								new england
angliae; aster n.	Asteraceae	SYMNOV	native	3	-3	forb	perennial	aster
Symphyotrichum								
puniceum; aster p.	Asteraceae	SYMPUN	native	5	-5	forb	perennial	swamp aster
								purple meadow-
Thalictrum dasycarpum	Ranunculaceae	THADAS	native	3	-3	forb	perennial	rue
Thelypteris palustris	Thelypteridaceae	THEPAL	native	2	-3	fern	perennial	marsh fern
Toxicodendron vernix	Anacardiaceae	TOXVER	native	6	-5	shrub	perennial	poison sumac
								broad-leaved cat-
Typha latifolia	Typhaceae	TYPLAT	native	1	-5	forb	perennial	tail
Valeriana uliginosa	Valerianaceae	VALULI	native	10	-5	forb	perennial	swamp valerian
Viola cucullata	Violaceae	VIOCUC	native	5	-5	forb	perennial	marsh violet

Territorial Rd Fen EOID 10	6989							
08/08/2018					-			
00/00/2010		<u> </u>			-			
	Additional surveys:							
Other Notes:	8/19/19; 9/5/19	ļ						
		ļ						
Conservatism-Based								
Metrics:								
Total Mean C:	4.7							
Native Mean C:	5.1							
Total FQI:	57.8							
Native FQI:	60.6							
Adjusted FQI:	49.3							
% C value 0:	7.3							
% C value 1-3:	25.8							
% C value 4-6:	44.4							
% C value 4-6. % C value 7-10:	22.5	<u> </u>			-			
Native Tree Mean C:		<u> </u>						
	4.4				<u> </u>			
Native Shrub Mean C:	4.7	 						
Native Herbaceous Mean								
C:	5.2							
Species Richness:								
Total Species:	151							
Native Species:	141	93.40%						
Non-native Species:	10	6.60%						
•								
Species Wetness:								
Mean Wetness:	-2.6							
Native Mean Wetness:	-2.8							
Native Mean Wethess.	2.0							
Physiognomy Metrics:		<u> </u>						
Tree:	10	6.60%						
		6.60%						
Shrub:	26	17.20%						
Vine:	8	5.30%						
Forb:	71	47%						
Grass:	12	7.90%						
Sedge:	16	10.60%						
Rush:	3	2%						
Fern:	5	3.30%						
Bryophyte:	0	0%						
	1							
Duration Metrics:								
Annual:	6	4%			<u> </u>			
Perennial:	144	95.40%						
Biennial:	1	0.70%			-			
Native Annual:	6	4%						
Native Perennial:	134	88.70%			-			
Native Biennial:					-			
	1	0.70%						
0								
Species:					<u> </u>			
				-		Physiog		
Scientific Name		Acronym	Native?		W	nomy	Duration	Common Name
Acer rubrum	Sapindaceae	ACERUB	native	1	0	tree	perennial	red maple

								purple false
Agalinis purpurea	Orobanchaceae	AGAPUR	native	7	-3	forb	annual	foxglove
• • •			non-					
Agrostis gigantea	Poaceae	AGRGIG	native	0	-3	grass	perennial	redtop
Amphicarpaea bracteata	Fabaceae	AMPBRA	native	5	0	vine	annual	hog-peanut
Andropogon gerardii	Poaceae	ANDGER	native	5		grass	perennial	big bluestem
	1 000000	/ ITDOLIC	naavo	Ŭ	-	grubb	pororiniar	purplestem
Angelica atropurpurea	Apiaceae	ANGATR	native	6	-5	forb	perennial	angelica
Apios americana	Fabaceae	APIAME	native	3		vine	perennial	groundnut
Apios americana	Tabaceae		nauve	5	-5	VILLE	perenniai	groundriat
Apocynum cannabinum;								
a. sibiricum	Apocynaceae	APOCAN	native	3	0	forb	nerennial	indian-hemp
Arisaema triphyllum	Araceae	ARITRI	native	5		forb	perennial	jack-in-the-pulpit
Asclepias incarnata	Apocynaceae	ASCINC	native	6		forb	perennial	swamp milkweed
Asciepias incarriata	Аросупасеае	ASCINC	nauve	0	-5	1010	pereriniai	Swamp mikweeu
Asclepias syriaca	Apocynaceae	ASCSYR	native non-	1	5	forb	perennial	common milkweed
Berberis thunbergii	Berberidaceae	BERTHU	native	0		shrub	perennial	japanese barberry
Berula erecta	Apiaceae	BERERE	native	10		forb	perennial	water-parsnip
Betula alleghaniensis	Betulaceae	BETALL	native	7	0	tree	perennial	yellow birch
Betula pumila	Betulaceae	BETPUM	native	8		shrub	perennial	bog birch
Boehmeria cylindrica	Urticaceae	BOECYL	native	5		forb	perennial	false nettle
Bromus ciliatus	Poaceae	BROCIL	native	6	-3	grass	perennial	fringed brome
Bromus latiglumis	Poaceae	BROLAT	native	6	-3	grass	perennial	ear-leaved brome
Calamagrostis								
canadensis	Poaceae	CALCAN	native	3	-5	grass	perennial	blue-joint
Caltha palustris	Ranunculaceae	CALPAR	native	6		forb	perennial	marsh-marigold
Campanula aparinoides	Campanulaceae	CAMAPA	native	7	-5	forb	perennial	marsh bellflower
Carex aquatilis	Cyperaceae	CXAQUA	native	7	-5	sedge	perennial	sedge
Carex bebbii	Cyperaceae	CXBEBB	native	4		sedge	perennial	
Carex cryptolepis	Cyperaceae	CXCRYP	native	8		sedge	, perennial	sedge
Carex lacustris	Cyperaceae	CXLACU	native	6		sedge	, perennial	sedge
Carex lasiocarpa	Cyperaceae	CXLASI	native	8		sedge	perennial	sedge
Carex lurida	Cyperaceae	CXLURI	native	3	-5	sedge	perennial	sedge
Carex pellita; c.					-			
lanuginosa	Cyperaceae	CXPELL	native	2	-5	sedge	perennial	sedae
Carex sterilis	Cyperaceae	CXSTER	native	10		sedge	perennial	•
Carex stricta	Cyperaceae	CXSTRI	native	4		sedge	perennial	
Carpinus caroliniana	Betulaceae	CARCAO	native	6		tree	perennial	blue-beech
Chelone glabra	Plantaginaceae	CHEGLB	native	7		forb	perennial	
Cicuta bulbifera	Apiaceae	CICBUL	native	5		forb	perennial	water hemlock
	Aplaceae	OIODOL	non-		0	1010	perennia	water normook
Cirsium arvense	Asteraceae	CIRARV	native	0	2	forb	perennial	canada thistle
Cirsium muticum	Asteraceae	CIRMUT	native	6		forb	biennial	swamp thistle
Cladium mariscoides	Cyperaceae	CLAMAR	native	10		sedge	perennial	twig-rush
Clematis virginiana	Ranunculaceae	CLEVIR	native	4		vine	perennial	virgins bower
	Natiuticulaceae	GLEVIK	nauve	4	0	VIIIE	perenniai	virgins bower
Comandra umbellata	Santalaceae	COMUMB	native	5	3	forb	perennial	bastard-toadflax
Cornus amomum	Cornaceae	CORAMO	native	2	-3	shrub	perennial	silky dogwood
Cornus foemina	Cornaceae	CORFOE	native	1		shrub	perennial	gray dogwood
Cornus sericea; c.				· ·	Ŭ		pororindi	g. a, acgircoa
Soniao Sonoca, c.					-			red-osier
stolonifera	Cornaceae	CORSER	native	2	-3	shrub	perennial	rea-osier

Cuscuta gronovii	Convolvulaceae	CUSGRO	native	3	-3	vine	annual	common dodder
Cyperus bipartitus; c.								
rivularis	Cyperaceae	CYPBIP	native	3	-3	sedge	annual	brook nut sedge
Dasiphora fruticosa;	51					0		Ŭ
potentilla f.	Rosaceae	DASFRU	native	8	-3	shrub	perennial	shrubby cinquefoil
				-		00	perennea	
Deschampsia cespitosa	Poaceae	DESCES	native	9	-3	grass	perennial	hair grass
Desmodium canadense	Fabaceae	DESCAD	native	3		forb	, perennial	showy tick-trefoil
Doellingeria umbellata;								flat-topped white
aster u.	Asteraceae	DOEUMB	native	5	-3	forb	perennial	aster
								round-leaved
Drosera rotundifolia	Droseraceae	DROROT	native	6	-5	forb	perennial	sundew
			non-					
Elaeagnus umbellata	Elaeagnaceae	ELAUMB	native	0	3	shrub	perennial	autumn-olive
	U							golden-seeded
Eleocharis elliptica	Cyperaceae	ELEELL	native	6	-5	sedge	perennial	spike rush
Eleocharis rostellata	Cyperaceae	ELEROS	native	10		sedge	, perennial	spike-rush
						0		cinnamon willow-
Epilobium coloratum	Onagraceae	EPICOL	native	3	-5	forb	perennial	herb
Equisetum hyemale	Equisetaceae	EQUHYE	native	2	0	fern	, perennial	scouring rush
Eupatorium perfoliatum	Asteraceae	EUPPER	native	4	-3	forb	, perennial	boneset
· ·								grass-leaved
Euthamia graminifolia	Asteraceae	EUTGRA	native	3	0	forb	perennial	goldenrod
				-	-		P • • • • • • • • • • • • • • • • • • •	9
Eutrochium maculatum;								
eupatorium m.	Asteraceae	EUTMAC	native	4	-5	forb	perennial	joe-pye-weed
Frangula alnus; rhamnus	1000000	20110/0	non-		0	1010	pororinai	
frangula	Rhamnaceae	FRAALN	native	0	0	shrub	perennial	glossy buckthorn
Galium asprellum	Rubiaceae	GALASP	native	5		vine	perennial	rough bedstraw
Gentianopsis crinita	Gentianaceae	GENCRI	native	8		forb	annual	fringed gentian
Geum aleppicum	Rosaceae	GEUALE	native	3	0	forb	perennial	yellow avens
Glyceria striata	Poaceae	GLYSTR	native	4		grass	perennial	
Helianthus giganteus	Asteraceae	HELGIG	native	5		forb	perennial	tall sunflower
				-	-		pererinai	northern st. johns-
Hypericum boreale	Hypericaceae	HYPBOR	native	5	-5	forb	perennial	wort
Ilex verticillata	Aquifoliaceae	ILEVER	native	5	-3	shrub		michigan holly
Iris virginica	Iridaceae	IRIVIR	native	5		forb	perennial	v ,
Juncus brachycephalus	Juncaceae	JUNBRP	native	7		rush	perennial	rush
Juncus canadensis	Juncaceae	JUNCAN	native	6		rush	perennial	canadian rush
Juncus dudleyi	Juncaceae	JUNDUD	native	1		rush	perennial	dudleys rush
Lathyrus palustris	Fabaceae	LATPAL	native	7		vine	perennial	marsh pea
					-			
Liatris spicata	Asteraceae	LIASPI	native	8	0	forb	perennial	marsh blazing-star
Lindera benzoin	Lauraceae	LINBEN	native	7		shrub	perennial	spicebush
Lobelia kalmii	Campanulaceae	LOBKAL	native	10		forb	perennial	bog lobelia
			non-		-			morrow
Lonicera morrowii	Caprifoliaceae	LONMOR	native	0	3	shrub	perennial	honeysuckle
					0		i	common water
Lycopus americanus	Lamiaceae	LYCAME	native	2	-5	forb	perennial	horehound
							per er indi	northern bugle
Lycopus uniflorus	Lamiaceae	LYCUNI	native	2	-5	forb	perennial	weed
yeepee annotate							1	
Lysimachia quadriflora	Myrsinaceae	LYSQUR	native	10	-5	forb	perennial	whorled loosestrife
Lysimachia thyrsiflora	Myrsinaceae	LYSTHY	native	6		forb		tufted loosestrife
_jennaenia aryreinera				5			Pororinal	

			non-					
Lythrum salicaria	Lythraceae	LYTSAL	native	0	-5	forb	perennial	purple loosestrife
Maianthemum stellatum;								starry false
smilacina s.	Convallariaceae	MAISTE	native	5	0	forb	perennial	solomon-seal
Mentha canadensis; m.								
arvensis	Lamiaceae	MENCAS	native	3	-3	forb	perennial	wild mint
			non-	-	-		F	
Mentha ×piperita	Lamiaceae	MENPIP	native	0	-5	forb	perennial	peppermint
	Lamacouc		nativo		Ŭ		perennai	popportinit
Micranthes pensylvanica;								
saxifraga p.	Saxifragaceae	MICPEN	native	10	-5	forb	perennial	swamp saxifrage
Monarda fistulosa	Lamiaceae	MONFIS	native	2		forb	perennial	wild-bergamot
Inonarua fistulosa	Lailliaceae	WONF13	Halive	2	3	1010	perenniai	wild-berganiot
Muhlapharaja alamarata	Decesso	MUHGLO	notivo	10	F	arooo	noronnial	march wild timathy
Muhlenbergia glomerata	Poaceae		native	10		grass forb	perennial	
Nasturtium officinale	Brassicaceae	NASOFF	native	4			perennial	
Onoclea sensibilis	Onocleaceae	ONOSEN	native	2			perennial	
Osmunda cinnamomea	Osmundaceae	OSMCIN	native	5	-3	fern	perennial	cinnamon fern
					_			
Osmunda regalis	Osmundaceae	OSMREG	native	5	-5	fern	perennial	
Oxypolis rigidior	Apiaceae	OXYRIG	native	6	-5	forb	perennial	
								grass-of-
Parnassia glauca	Parnassiaceae	PARGLA	native	8	-5	forb	perennial	parnassus
Parthenocissus								
quinquefolia	Vitaceae	PARQUI	native	5	3	vine	perennial	virginia creeper
Pedicularis lanceolata	Orobanchaceae	PEDLAN	native	8	-3	forb	perennial	swamp-betony
Persicaria amphibia;							•	. ,
polygonum a.	Polygonaceae	PERAMP	native	6	-5	forb	perennial	water smartweed
				-	-		F	
Phalaris arundinacea	Poaceae	PHAARU	native	0	-3	grass	perennial	reed canary grass
Pilea pumila	Urticaceae	PILPUM	native	5		forb	annual	clearweed
Populus tremuloides	Salicaceae	POPTRE	native	1	0	tree	perennial	
Pycnanthemum	Calibaceae	I OI IIILE	nauvo		0	100	perennia	common mountain
virginianum	Lamiaceae	PYCVIR	native	5	-3	forb	perennial	mint
Quercus bicolor	Fagaceae	QUEBIC	native	8		tree	perennial	swamp white oak
	Fagaceae	QUEMAC	native	5				bur oak
Quercus macrocarpa Quercus rubra	v	QUERUB		5		tree tree	perennial perennial	
	Fagaceae	QUERUB	native	5	3	liee	perenniai	
Dhamana alaifalia	Dhammanaa				_			alder-leaved
Rhamnus alnifolia	Rhamnaceae	RHAALN	native	8	-5	shrub	perennial	buckthorn
					~			
Ribes hirtellum	Grossulariaceae	RIBHIR	native	6	-3	shrub	perennial	swamp gooseberry
			non-		_			
Rosa multiflora	Rosaceae	ROSMUL	native	0		shrub		multiflora rose
Rosa palustris	Rosaceae	ROSPAL	native	5		shrub	perennial	
Rubus occidentalis	Rosaceae	RUBOCC	native	1		shrub	perennial	
Rubus pubescens	Rosaceae	RUBPUB	native	4	-3	shrub	perennial	dwarf raspberry
Rudbeckia hirta	Asteraceae	RUDHIR	native	1	3	forb	perennial	black-eyed susan
Rudbeckia laciniata	Asteraceae	RUDLAC	native	6		forb	perennial	cut-leaf coneflower
Rumex verticillatus	Polygonaceae	RUMVER	native	7		forb	perennial	water dock
							1	common
Sagittaria latifolia	Alismataceae	SAGLAT	native	4	-5	forb	perennial	arrowhead
Salix bebbiana	Salicaceae	SALBEB	native	1		shrub	perennial	bebbs willow
Salix candida	Salicaceae	SALCAN	native	9		shrub		hoary willow
Sambucus canadensis	Adoxaceae	SAMCAN	native	3		shrub	perennial	
Sassafras albidum	Lauraceae	SASALB	native	5		tree	perennial	
	Lauraceae	JAJALD	nauve	5	3	100	perennial	303301103

Schoenoplectus acutus;								
scirpus a.	Cyperaceae	SCHACU	native	5	-5	sedge	perennial	hardstem bulrush
Schoenoplectus	Cyperaceae	SCHACO	nauve	5	-0	seuge	pererinai	
tabernaemontani; scirpus								
validus	Cyperaceae	SCHTAB	native	4	-5	sedge	perennial	softstem bulrush
Scirpus atrovirens	Cyperaceae	SCIATV	native	3		sedge	perennial	bulrush
Scutellaria galericulata	Lamiaceae	SCUGAL	native	5		forb	perennial	marsh skullcap
Solidago altissima	Asteraceae	SOLALT	native	1		forb	perennial	tall goldenrod
Solidago canadensis	Asteraceae	SOLCAN	native	1			perennial	canada goldenrod
Solidago ohioensis	Asteraceae	SOLOHI	native	8		forb	perennial	ohio goldenrod
Solidago patula	Asteraceae	SOLDAT	native	6			perennial	swamp goldenrod
Solidago riddellii	Asteraceae	SOLFAT	native	6		forb	perennial	riddells goldenrod
	Asteraceae	SOLIND	nauve	0	-5	1010	pererinai	rough-leaved
Solidago rugosa	Asteraceae	SOLRUG	native	3	0	forb	noronnial	goldenrod
Solidago uliginosa		SOLULI	native	4		forb	perennial	•
	Asteraceae Poaceae	SORNUT	native	4			perennial	
Sorghastrum nutans		SPAPEC				grass	perennial	indian grass
Spartina pectinata	Poaceae		native	5	-0	grass shrub	perennial	cordgrass
Spiraea tomentosa	Rosaceae	SPITOM	native	5			perennial	steeplebush
Sporobolus heterolepis	Poaceae	SPOHET	native	10	3	grass	perennial	prairie dropseed
Symphyotrichum boreale;	A			_	-	الم الم		a suth sus h s s s st s s
aster b.	Asteraceae	SYMBOR	native	9	-5	forb	perennial	northern bog aster
Symphyotrichum	•	0.44.44						
lanceolatum; aster I.	Asteraceae	SYMLAN	native	2	-3	forb	perennial	panicled aster
Symphyotrichum								
lateriflorum; aster I.	Asteraceae	SYMLAT	native	2	0	forb	perennial	calico aster
Symphyotrichum novae-	_				-			
angliae; aster n.	Asteraceae	SYMNOV	native	3	-3	forb	perennial	new england aster
Symphyotrichum								
puniceum; aster p.	Asteraceae	SYMPUN	native	5		forb	perennial	swamp aster
Symplocarpus foetidus	Araceae	SYMFOE	native	6		forb	perennial	skunk-cabbage
Thelypteris palustris	Thelypteridaceae	THEPAL	native	2		fern	perennial	marsh fern
Tilia americana	Malvaceae	TILAME	native	5		tree	perennial	basswood
Toxicodendron vernix	Anacardiaceae	TOXVER	native	6	-5	shrub	perennial	poison sumac
								marsh st. johns-
Triadenum fraseri	Hypericaceae	TRIFRA	native	6	-5	forb	perennial	wort
Triantha glutinosa;								
tofieldia g.	Melanthiaceae	TRIGLU	native	10	-5	forb	perennial	false asphodel
			non-					narrow-leaved cat-
Typha angustifolia	Typhaceae	TYPANG	native	0	-5	forb	perennial	tail
Ulmus americana	Ulmaceae	ULMAME	native	1	-3	tree	perennial	american elm
Vaccinium corymbosum	Ericaceae	VACCOR	native	6	-3	shrub	perennial	highbush blueberry
Vaccinium myrtilloides	Ericaceae	VACMYR	native	4		shrub	, perennial	canada blueberry
Valeriana uliginosa	Valerianaceae	VALULI	native	10		forb	perennial	swamp valerian
Verbena hastata	Verbenaceae	VERHAS	native	4		forb	, perennial	blue vervain
Vernonia missurica	Asteraceae	VERMIS	native	4	0	forb	perennial	missouri ironweed
Viola cucullata	Violaceae	VIOCUC	native	5		forb	perennial	marsh violet
Vitis riparia	Vitaceae	VITRIP	native	3		vine	perennial	river-bank grape
Zanthoxylum					•		r e. er in idi	grapo
americanum	Rutaceae	ZANAME	native	3	3	shrub	perennial	prickly-ash
anonoanan			10070	0	0		Poronnul	

Whitman Lake Fen EOID 7 08/22/2018								
	Also: Chara,							
	Sphagnum							
Other Notes.	Spriagnum							
Conservatism-Based								
Metrics:								
Total Mean C:	4.4							
Native Mean C:	4.4							
Total FQI:								
	50.6							
Native FQI:	52.8							
Adjusted FQI:	46							
% C value 0:	9.8							
% C value 1-3:	28							
% C value 4-6:	40.9							
% C value 7-10:	21.2							
Native Tree Mean C:	5							
Native Shrub Mean C:	4							
Native Herbaceous Mean								
C:	5							
Species Richness:								
Total Species:	132							
Native Species:	121	91.70%						
Non-native Species:	11	8.30%						
		0.0070						
Species Wetness:								
Mean Wetness:	-3							
Native Mean Wetness:	-3.2							
	0.2							
Physiognomy Metrics:								
Tree:	3	2.30%						
Shrub:	19	14.40%						
Vine:	6	4.50%						
Forb:	65	49.20%						
Grass:	14	10.60%						
Sedge:	18	13.60%						
Rush:	2	1.50%				1		
Fern:	5	3.80%						
Bryophyte:	0	0%						
	0	0 /0						
Duration Metrics:								
Annual:	8	6.10%						
Perennial:	 123	93.20%						
Biennial:								
	1	0.80%						
Native Annual:	8	6.10%						
Native Perennial:	112	84.80%						
Native Biennial:	1	0.80%						
Creation								
Species:								
						Physiog		
		Acronym	Native?			nomy	Duration	Common Name
Acer rubrum	Sapindaceae	ACERUB	native	1	0	tree	perennial	red maple
								purple false
Agalinis purpurea	Orobanchaceae	AGAPUR	native	7	-3	forb	annual	foxglove

Andropogon gerardii	Poaceae	ANDGER	native	5	0	grass	perennial	big bluestem
						-		purplestem
Angelica atropurpurea	Apiaceae	ANGATR	native	6	-5	forb	perennial	angelica
Asclepias incarnata	Apocynaceae	ASCINC	native	6	-5	forb	perennial	swamp milkweed
Asclepias syriaca	Apocynaceae	ASCSYR	native	1		forb	perennial	common milkweed
Berula erecta	Apiaceae	BERERE	native	10	-5	forb	perennial	water-parsnip
Betula pumila	Betulaceae	BETPUM	native	8	-5	shrub	perennial	bog birch
								nodding beggar-
Bidens cernua	Asteraceae	BIDCER	native	3		forb	annual	ticks
Boehmeria cylindrica	Urticaceae	BOECYL	native	5			perennial	false nettle
Bromus ciliatus	Poaceae	BROCIL	native	6	-3	grass	perennial	fringed brome
Calamagrostis								
canadensis	Poaceae	CALCAN	native	3		grass	perennial	blue-joint
Caltha palustris	Ranunculaceae	CALPAR	native	6		forb	perennial	marsh-marigold
Calystegia sepium	Convolvulaceae	CALSEP	native	2	0	vine	perennial	hedge bindweed
Campanula aparinoides	Campanulaceae	CAMAPA	native	7			perennial	marsh bellflower
Carex aquatilis	Cyperaceae	CXAQUA	native	7		sedge	perennial	sedge
Carex bebbii	Cyperaceae	CXBEBB	native	4		sedge	perennial	sedge
Carex comosa	Cyperaceae	CXCOMO	native	5		sedge	perennial	sedge
Carex flava	Cyperaceae	CXFLAV	native	4		sedge	perennial	sedge
Carex hystericina	Cyperaceae	CXHYST	native	2		sedge	perennial	sedge
Carex lasiocarpa	Cyperaceae	CXLASI	native	8		sedge	perennial	sedge
Carex leptalea	Cyperaceae	CXLEPA	native	5	-5	sedge	perennial	sedge
Carex pellita; c.								
lanuginosa	Cyperaceae	CXPELL	native	2		sedge	perennial	sedge
Carex stricta	Cyperaceae	CXSTRI	native	4		sedge	perennial	sedge
Chelone glabra	Plantaginaceae	CHEGLB	native	7		forb	perennial	turtlehead
Cicuta bulbifera	Apiaceae	CICBUL	native	5	-5	forb	perennial	water hemlock
			non-					
Cirsium arvense	Asteraceae	CIRARV	native	0		forb	perennial	canada thistle
Cirsium muticum	Asteraceae	CIRMUT	native	6		forb	biennial	swamp thistle
Cladium mariscoides	Cyperaceae	CLAMAR	native	10		sedge	perennial	twig-rush
Clematis virginiana	Ranunculaceae	CLEVIR	native	4	0	vine	perennial	virgins bower
Cornus amomum	Cornaceae	CORAMO	native	2		shrub		silky dogwood
Cornus foemina	Cornaceae	CORFOE	native	1	0	shrub	perennial	gray dogwood
Cornus sericea; c.								
stolonifera	Cornaceae	CORSER	native	2	-3	shrub	perennial	red-osier
Cyperus bipartitus; c.								
rivularis	Cyperaceae	CYPBIP	native	3	-3	sedge	annual	brook nut sedge
								long scaled nut
Cyperus strigosus	Cyperaceae	CYPSTR	native	3	-3	sedge	perennial	sedge
Dasiphora fruticosa;								
potentilla f.	Rosaceae	DASFRU	native	8	-3	shrub	perennial	shrubby cinquefoil
Deschampsia cespitosa	Poaceae	DESCES	native	9	-3	grass	perennial	hair grass
Dichanthelium								
implicatum; panicum i.	Poaceae	DICIMP	native	3	0	grass	perennial	panic grass
Doellingeria umbellata;								flat-topped white
aster u.	Asteraceae	DOEUMB	native	5	-3	forb	perennial	aster
					_			spinulose
Dryopteris carthusiana	Dryopteridaceae	DRYCAR	native	5	-3	fern	perennial	woodfern
			non-		_			
Elaeagnus umbellata	Elaeagnaceae	ELAUMB	native	0	3	shrub	perennial	autumn-olive

Eleocharis rostellata	Cyperaceae	ELEROS	native	10	-5	sedge	perennial	spike-rush
						Ŭ		cinnamon willow-
Epilobium coloratum	Onagraceae	EPICOL	native non-	3	-5	forb	perennial	herb
Epilobium parviflorum	Onagraceae	EPIPAR	native	0	-5	forb	perennial	willow-herb
	Onagradeae		nauvo	0	0	1010	pererinai	
Epilobium strictum	Onagraceae	EPISTR	native	8		forb	perennial	downy willow-herb
Eupatorium perfoliatum	Asteraceae	EUPPER	native	4	-3	forb	perennial	boneset
· · · · · · · · · · · · · · · · · · ·								grass-leaved
Euthamia graminifolia	Asteraceae	EUTGRA	native	3	0	forb	perennial	goldenrod
Eutrochium maculatum;								
eupatorium m.	Asteraceae	EUTMAC	native	4	-5	forb	perennial	
								queen-of-the-
Filipendula rubra	Rosaceae	FILRUB	native	10	-3	forb	perennial	prairie
Frangula alnus; rhamnus			non-					
frangula	Rhamnaceae	FRAALN	native	0		shrub	perennial	glossy buckthorn
Galium asprellum	Rubiaceae	GALASP	native	5		vine	perennial	rough bedstraw
Gentianopsis crinita	Gentianaceae	GENCRI	native	8		forb	annual	fringed gentian
Geum aleppicum	Rosaceae	GEUALE	native	3		forb	perennial	yellow avens
Helianthus giganteus	Asteraceae	HELGIG	native	5	-3	forb	perennial	tall sunflower
								northern st. johns-
Hypericum boreale	Hypericaceae	HYPBOR	native	5		forb	perennial	wort
llex verticillata	Aquifoliaceae	ILEVER	native	5	-3	shrub	perennial	michigan holly
								spotted touch-me-
Impatiens capensis	Balsaminaceae	IMPCAP	native	2	-3	forb	annual	not
Juncus brachycephalus	Juncaceae	JUNBRP	native	7	-5	rush	perennial	rush
Juncus dudleyi	Juncaceae	JUNDUD	native	1	-3	rush	perennial	dudleys rush
Larix laricina	Pinaceae	LARLAR	native	5	-3	tree	perennial	tamarack
Lathyrus palustris	Fabaceae	LATPAL	native	7	-3	vine	perennial	marsh pea
Leersia oryzoides	Poaceae	LEEORY	native	3	-5	grass	perennial	cut grass
Lindera benzoin	Lauraceae	LINBEN	native	7	-3	shrub	perennial	spicebush
Liriodendron tulipifera	Magnoliaceae	LIRTUL	native	9	3	tree	perennial	tulip tree
Lobelia kalmii	Campanulaceae	LOBKAL	native	10		forb	perennial	bog lobelia
Lobelia siphilitica	Campanulaceae	LOBSIP	native	4	-3	forb	perennial	great blue lobelia
			non-					morrow
Lonicera morrowii	Caprifoliaceae	LONMOR	native	0	3	shrub	perennial	honeysuckle
								common water
Lycopus americanus	Lamiaceae	LYCAME	native	2	-5	forb	perennial	horehound
								northern bugle
Lycopus uniflorus	Lamiaceae	LYCUNI	native	2	-5	forb	perennial	weed
Lysimachia quadriflora	Myrsinaceae	LYSQUR	native	10	-5	forb	perennial	whorled loosestrife
			non-					
Lythrum salicaria	Lythraceae	LYTSAL	native	0	-5	forb	perennial	purple loosestrife
Mentha canadensis; m.]				
arvensis	Lamiaceae	MENCAS	native	3	-3	forb	perennial	wild mint
~			non-					
Mentha ×piperita	Lamiaceae	MENPIP	native	0		forb	perennial	peppermint
Mimulus ringens	Phrymaceae	MIMRIN	native	5		forb	perennial	monkey-flower
Monarda fistulosa	Lamiaceae	MONFIS	native	2	3	forb	perennial	wild-bergamot
Muhlenbergia glomerata	Poaceae	MUHGLO	native	10	-5	grass	perennial	marsh wild-timothy
Muhlenbergia mexicana	Poaceae	MUHMEX	native	3	-3	grass	perennial	leafy satin grass

Nasturtium officinale	Draggiogogo	NASOFF	notivo	1	F	forb	noronnial	watararaaa
Onoclea sensibilis	Brassicaceae Onocleaceae	ONOSEN	native native	4	-5 -3	fern	perennial	watercress sensitive fern
Osmunda cinnamomea	Osmundaceae	OSMCIN	native	2 5		fern	perennial	cinnamon fern
Osmunua cinnamomea	Osmunuaceae	USIVICIIN	nauve	5	-3	lem	perennial	CITINATION TETT
Osmunda regalis	Osmundaceae	OSMREG	native	5	-5	fern	perennial	royal fern
Oxypolis rigidior	Apiaceae	OXYRIG	native	6		forb	perennial	cowbane
Packera aurea; senecio					•		pererman	
a.	Asteraceae	PACAUR	native	5	-3	forb	perennial	golden ragwort
Parthenocissus					•		pererman	genderraghen
quinquefolia	Vitaceae	PARQUI	native	5	3	vine	perennial	virginia creeper
Pedicularis lanceolata	Orobanchaceae	PEDLAN	native	8		forb	perennial	swamp-betony
Persicaria amphibia;								
polygonum a.	Polygonaceae	PERAMP	native	6	-5	forb	perennial	water smartweed
Persicaria lapathifolia;	,,,							nodding
polygonum I.	Polygonaceae	PERLAP	native	0	-3	forb	annual	smartweed
Persicaria punctata;								
polygonum p.	Polygonaceae	PERPUN	native	5	-5	forb	annual	smartweed
Phalaris arundinacea	Poaceae	PHAARU	native	0	-3	grass	perennial	reed canary grass
Phragmites australis var.			non-			-		
australis	Poaceae	PHRAUU	native	0	-3	grass	perennial	reed
Pilea pumila	Urticaceae	PILPUM	native	5		forb	annual	clearweed
Pycnanthemum								common mountain
virginianum	Lamiaceae	PYCVIR	native	5	-3	forb	perennial	mint
Rhynchospora capillacea		RHYCAL	native	10	-5	sedge	perennial	beak-rush
Ribes americanum	Grossulariaceae	RIBAME	native	6	-3	shrub	perennial	wild black currant
			non-					
Rosa multiflora	Rosaceae	ROSMUL	native	0		shrub	perennial	multiflora rose
Rosa palustris	Rosaceae	ROSPAL	native	5	-5	shrub	perennial	swamp rose
								common
Rubus allegheniensis	Rosaceae	RUBALL	native	1		shrub	perennial	blackberry
Rudbeckia fulgida	Asteraceae	RUDFUL	native	9		forb	perennial	black-eyed susan
Rudbeckia hirta	Asteraceae	RUDHIR	native	1	3	forb	perennial	black-eyed susan
Rumex verticillatus	Polygonaceae	RUMVER	native	7		forb	perennial	water dock
Salix bebbiana	Salicaceae	SALBEB	native	1		shrub		bebbs willow
Salix discolor	Salicaceae	SALDIS	native	1		shrub	perennial	
Salix eriocephala	Salicaceae	SALERI	native	2	-3	shrub	perennial	willow
Schizachyrium								
scoparium; andropogon	5	0011000		_	~			
S.	Poaceae	SCHSCO	native	5	3	grass	perennial	little bluestem
Schoenoplectus acutus;	0			_	_			
scirpus a.	Cyperaceae	SCHACU	native	5	-5	sedge	perennial	hardstem bulrush
Schoenoplectus								
pungens; scirpus		SCHPUN	in a til va	-	F		noronnial	the second second
americanus	Cyperaceae	SCHPUN	native	5	-5	sedge	perennial	threesquare
Schoenoplectus								
tabernaemontani; scirpus validus		SCHTAB	notivo	л	F	sodaa	perennial	softstem bulrush
Scirpus atrovirens	Cyperaceae Cyperaceae	SCIATV	native native	4		sedge sedge	perennial	
Scutellaria galericulata	Lamiaceae	SCIATV	native	3 5		forb		
Scutellaria galericulata	Lailliauede	SCUGAL	nalive non-	5	-0		perennial	bittersweet
Solanum dulcamara	Solanaceae	SOLDUL	native	0	0	vine	perennial	nightshade
Solidago altissima	Asteraceae	SOLDUL	native	1		forb	perennial	tall goldenrod
Solidago ohioensis	Asteraceae	SOLALI	native	8		forb	perennial	ohio goldenrod
Solidayo Uliberisis	NOICIALEAE	JULUNI	nauve	0	-0	1010	herennigi	unio goluentou

Solidago patula	Asteraceae	SOLPAT	native	6	-5	forb	perennial	swamp goldenrod
Solidago riddellii	Asteraceae	SOLRID	native	6		forb	perennial	riddells goldenrod
								rough-leaved
Solidago rugosa	Asteraceae	SOLRUG	native	3	0	forb	perennial	goldenrod
Solidago uliginosa	Asteraceae	SOLULI	native	4	-5	forb	perennial	bog goldenrod
Sorghastrum nutans	Poaceae	SORNUT	native	6	3	grass	perennial	indian grass
Spartina pectinata	Poaceae	SPAPEC	native	5	-3	grass	perennial	cordgrass
Spiraea tomentosa	Rosaceae	SPITOM	native	5	-3	shrub	perennial	steeplebush
								nodding ladies-
Spiranthes cernua	Orchidaceae	SPICER	native	4	-3	forb	perennial	tresses
Sporobolus heterolepis	Poaceae	SPOHET	native	10	3	grass	perennial	prairie dropseed
Symphyotrichum boreale;								
aster b.	Asteraceae	SYMBOR	native	9	-5	forb	perennial	northern bog aster
Symphyotrichum firmum;								smooth swamp
aster puniceus	Asteraceae	SYMFIR	native	4	-3	forb	perennial	aster
Symphyotrichum								
lanceolatum; aster l.	Asteraceae	SYMLAN	native	2	-3	forb	perennial	panicled aster
Symphyotrichum								
lateriflorum; aster I.	Asteraceae	SYMLAT	native	2	0	forb	perennial	calico aster
Symphyotrichum novae-								
angliae; aster n.	Asteraceae	SYMNOV	native	3	-3	forb	perennial	new england aster
Symphyotrichum								
puniceum; aster p.	Asteraceae	SYMPUN	native	5	-5	forb	perennial	swamp aster
Thelypteris palustris	Thelypteridaceae	THEPAL	native	2	-3	fern	perennial	marsh fern
Toxicodendron vernix	Anacardiaceae	TOXVER	native	6	-5	shrub	perennial	poison sumac
			non-					narrow-leaved cat-
Typha angustifolia	Typhaceae	TYPANG	native	0		forb	perennial	tail
Verbena hastata	Verbenaceae	VERHAS	native	4		forb	perennial	blue vervain
Viola cucullata	Violaceae	VIOCUC	native	5	-5	forb	perennial	marsh violet

42nd Rd Seeps EOID 9307 08/15/2018 Other Notes: Conservatism-Based Metrics: Total Mean C: Native Mean C:		.6							
Other Notes: Conservatism-Based Metrics: Total Mean C:	3	.6							
Conservatism-Based Metrics: Total Mean C:	3	.6							
Metrics: Total Mean C:	3	.6					1		
Metrics: Total Mean C:	3	.6							
Total Mean C:	3	.6							
	3	.6							
Native Mean C:		-							
	27								
Total FQI:									
Native FQI:		39							
Adjusted FQI:	37								
% C value 0:	10	.9							
% C value 1-3:	34	.5							
% C value 4-6:	49	.1							
% C value 7-10:	5	.5							
Native Tree Mean C:		4							
Native Shrub Mean C:	3	.8							
Native Herbaceous Mean		-			-	-			
C:	3	.9							
<u> </u>	0				-	-			
Species Richness:					-				
Total Species:	1.	0			-	-			
Native Species:		0	90.90%						
Non-native Species:	·	0	9.10%						
Species Wetness:									
Mean Wetness:	-1	7							
Native Mean Wetness:		-2							
Native Mean Wethess.		-2							
Physiognomy Metrics:									
Tree:		3	11.80%						
Shrub:									
		6	14.50%						
Vine:		8	7.30%						
Forb:	k i i i i i i i i i i i i i i i i i i i	54	49.10%						
Grass:		7	6.40%						
Sedge:		8	7.30%						
Rush:		1	0.90%						
Fern:		3	2.70%						
Bryophyte:		0	0%						
Duration Matrice									
Duration Metrics:		c	E E00/			<u> </u>			
Annual:		6	5.50%						
Perennial:	10		91.80%		<u> </u>	<u> </u>			
Biennial:		3	2.70%						
Native Annual:		6	5.50%						
Native Perennial:	Q	91	82.70%						
Native Biennial:		3	2.70%						
Species:									
					-		Physiog		
	Family		Acronym	Native?			nomy	Duration	Common Name
	Sapindaceae		ACERUB	native	1	0	tree	perennial	red maple
Acer saccharum	Sapindaceae	[ACESAU	native	5	3	tree	perennial	sugar maple
				non-					
Agrostis gigantea	Poaceae		AGRGIG	native	0	-3	grass	perennial	redtop

Amphicarpaea bracteata	Fabaceae	AMPBRA	native	5	0		annual	hog-peanut
Apios americana	Fabaceae	APIAME	native	3	-3	vine	perennial	groundnut
Arisaema triphyllum	Araceae	ARITRI	native	5	0	forb	perennial	jack-in-the-pulpit
Asclepias incarnata	Apocynaceae	ASCINC	native	6	-5	forb	perennial	swamp milkweed
Asclepias syriaca	Apocynaceae	ASCSYR	native	1	5	forb	perennial	common milkweed
Calamagrostis								
canadensis	Poaceae	CALCAN	native	3		grass	perennial	blue-joint
Caltha palustris	Ranunculaceae	CALPAR	native	6		forb	perennial	marsh-marigold
Campanula aparinoides	Campanulaceae	CAMAPA	native	7		forb	perennial	marsh bellflower
Carex bebbii	Cyperaceae	CXBEBB	native	4		sedge	perennial	sedge
Carex bromoides	Cyperaceae	CXBROM	native	6		sedge	perennial	sedge
Carex gracillima	Cyperaceae	CXGRAA	native	4	3	sedge	perennial	sedge
Carex hystericina	Cyperaceae	CXHYST	native	2		sedge	perennial	sedge
Carex leptalea	Cyperaceae	CXLEPA	native	5		sedge	perennial	sedge
Carex stricta	Cyperaceae	CXSTRI	native	4		sedge	perennial	sedge
Carex vulpinoidea	Cyperaceae	CXVULP	native	1	-5	sedge	perennial	sedge
Carpinus caroliniana	Betulaceae	CARCAO	native	6	0	tree	perennial	blue-beech
Carya cordiformis	Juglandaceae	CARCOR	native	5	0	tree	perennial	bitternut hickory
Chelone glabra	Plantaginaceae	CHEGLB	native	7	-5	forb	perennial	turtlehead
Cicuta maculata	Apiaceae	CICMAC	native	4	-5	forb	biennial	water hemlock
Cirsium muticum	Asteraceae	CIRMUT	native	6	-5	forb	biennial	swamp thistle
Clematis virginiana	Ranunculaceae	CLEVIR	native	4	0	vine	perennial	virgins bower
Cornus foemina	Cornaceae	CORFOE	native	1	0	shrub	perennial	gray dogwood
Cornus sericea; c.								
stolonifera	Cornaceae	CORSER	native	2	-3	shrub	perennial	red-osier
Corylus americana	Betulaceae	CORAMA	native	5	3	shrub	, perennial	hazelnut
Cryptotaenia canadensis	Apiaceae	CRYCAN	native	2	0	forb	perennial	honewort
Cuscuta gronovii	Convolvulaceae	CUSGRO	native	3	-3	vine	annual	common dodder
Desmodium paniculatum	Fabaceae	DESPAN	native	4	3	forb	perennial	panicled tick-trefoil
								•
Desmodium perplexum;								
d. paniculatum	Fabaceae	DESPER	native	5	5	forb	perennial	tick-trefoil
Doellingeria umbellata;					-		P	flat-topped white
aster u.	Asteraceae	DOEUMB	native	5	-3	forb	perennial	aster
			non-	-	-			
Elaeagnus umbellata	Elaeagnaceae	ELAUMB	native	0	3	shrub	perennial	autumn-olive
Elymus hystrix; hystrix					-		P	
patula	Poaceae	ELYHYS	native	5	3	grass	perennial	bottlebrush grass
Elymus riparius	Poaceae	ELYRIP	native	8	-3	grass	perennial	riverbank wild-rye
					•	9.000	pereritai	cinnamon willow-
Epilobium coloratum	Onagraceae	EPICOL	native	3	-5	forb	perennial	
Equisetum hyemale	Equisetaceae	EQUHYE	native	2		fern	perennial	
Eupatorium perfoliatum	Asteraceae	EUPPER	native	4		forb	perennial	boneset
	7.000100000	LOITER	naavo	· ·	0	1010	pororiniai	grass-leaved
Euthamia graminifolia	Asteraceae	EUTGRA	native	3	0	forb	perennial	goldenrod
gramma gramminona					0		perorindi	3010011100
Eutrochium maculatum;								
eupatorium m.	Asteraceae	EUTMAC	native	4	_두	forb	nerennial	joe-pye-weed
Frangula alnus; rhamnus	, GIUTAUEAE		non-	-+	-5	1010	perennial	loc hie-meen
•	Phampacasa	FRAALN	native	0	^	chrub	perophic	aloccy buckthorn
frangula Fravious pigra	Rhamnaceae			-		shrub	perennial	glossy buckthorn
Fraxinus nigra	Oleaceae	FRANIG	native	6	-3	tree	perennial	black ash

	Oleaceae	FRAPEN	native	2	2	tree	noronnial	rod ach
Fraxinus pennsylvanica Galium aparine	Rubiaceae	GALAPA	native	0		forb	perennial annual	annual bedstraw
Gailum aparine Geum canadense	Rosaceae	GEUCAN	native	1		forb	perennial	white avens
llex verticillata		ILEVER	native	5		shrub		
	Aquifoliaceae	ILEVER	native	5	-3	SHIUD	perenniai	michigan holly spotted touch-me-
Impotione cononcia	Balaaminaaaaa		notivo	2	2	forb	oppuel	•
Impatiens capensis	Balsaminaceae	IMPCAP	native	2		forb	annual	not
Juncus dudleyi	Juncaceae	JUNDUD	native	1		rush	perennial	dudleys rush
Lactuca canadensis	Asteraceae	LACCAN	native	2		forb	biennial	tall lettuce
Laportea canadensis	Urticaceae	LAPCAN	native	4		forb	perennial	wood nettle
Leersia virginica	Poaceae	LEEVIR	native	5		grass	perennial	white grass
Lemna trisulca	Araceae	LEMTRI	native	6		forb	perennial	star duckweed
Lilium michiganense	Liliaceae	LILMIC	native	5		forb	perennial	michigan lily
Lindera benzoin	Lauraceae	LINBEN	native	7	-3	shrub	perennial	spicebush
Liparis loeselii	Orchidaceae	LIPLOE	native	5	-3	forb	perennial	loesels twayblade
Lobelia siphilitica	Campanulaceae	LOBSIP	native	4		forb	perennial	great blue lobelia
	Campandiaceae	LODOII	non-	-	0	1010	perennia	morrow
Lonicera morrowii	Caprifoliaceae	LONMOR	native	0	3	shrub	perennial	honeysuckle
	Capillollaceae	LONNOR		0	5	511100	pererinai	tartarian
Lopicoro totorioo	Conrifoliogogo		non- native	0	2	ahruh	noronnial	
Lonicera tatarica	Caprifoliaceae	LONTAT	native	0	3	shrub	perennial	
	1			_	_	6 J		common water
Lycopus americanus	Lamiaceae	LYCAME	native	2	-5	forb	perennial	horehound
					_			northern bugle
Lycopus uniflorus	Lamiaceae	LYCUNI	native	2		forb	perennial	weed
Lysimachia ciliata	Myrsinaceae	LYSCIL	native	4	-3	forb	perennial	fringed loosestrife
			non-					
Lythrum salicaria	Lythraceae	LYTSAL	native	0	-5	forb	perennial	purple loosestrife
Mentha canadensis; m.								
arvensis	Lamiaceae	MENCAS	native	3		forb	perennial	wild mint
Mimulus ringens	Phrymaceae	MIMRIN	native	5	-5	forb	perennial	monkey-flower
Muhlenbergia mexicana	Poaceae	MUHMEX	native	3		grass	perennial	leafy satin grass
Onoclea sensibilis	Onocleaceae	ONOSEN	native	2		fern	perennial	sensitive fern
Oxypolis rigidior	Apiaceae	OXYRIG	native	6	-5	forb	perennial	cowbane
Packera aurea; senecio								
a.	Asteraceae	PACAUR	native	5	-3	forb	perennial	golden ragwort
Parthenocissus								
quinquefolia	Vitaceae	PARQUI	native	5	3	vine	perennial	virginia creeper
Pedicularis lanceolata	Orobanchaceae	PEDLAN	native	8	-3	forb	perennial	swamp-betony
Persicaria sagittata;								arrow-leaved tear-
polygonum s.	Polygonaceae	PERSAG	native	5	-5	forb	annual	thumb
Persicaria virginiana;	,,,							
polygonum v.	Polygonaceae	PERVIR	native	4	0	forb	perennial	jumpseed
Pilea pumila	Urticaceae	PILPUM	native	5		forb	annual	clearweed
			non-	-	-			kentucky
Poa pratensis	Poaceae	POAPRA	native	0	3	grass	perennial	bluegrass
Populus grandidentata	Salicaceae	POPGRA	native	4	3	tree	perennial	•
Populus tremuloides	Salicaceae	POPTRE	native	1		tree	•	quaking aspen
Prunella vulgaris	Lamiaceae	PRUVUL	native	0		forb	perennial	
Prunus serotina	Rosaceae	PRUSER	native	2		tree		wild black cherry
		QUEMAC	native	5		tree	perennial	-
Quercus macrocarpa	Fagaceae	QUERUB		5		tree	-	
Quercus rubra	Fagaceae	QUERUB	native	С	3	uee	perennial	red oak
Basa multiflara	Baaaaaa		non-	_	2	obruk	noronalal	multiflara raca
Rosa multiflora	Rosaceae	ROSMUL	native	0		shrub	perennial	multiflora rose
Rosa palustris	Rosaceae	ROSPAL	native	5	-5	shrub	perennial	swamp rose

Rudbeckia fulgida	Asteraceae	RUDFUL	native	9	-5	forb	perennial	black-eyed susan
Rudbeckia laciniata	Asteraceae	RUDLAC	native	6	-3	forb	perennial	cut-leaf coneflower
			non-					
Rumex obtusifolius	Polygonaceae	RUMOBT	native	0		forb	perennial	bitter dock
Salix exigua	Salicaceae	SALEXI	native	1		shrub	perennial	sandbar willow
Salix lucida	Salicaceae	SALLUC	native	3	-3	shrub	perennial	shining willow
Salix nigra	Salicaceae	SALNIG	native	5	-5	tree	perennial	black willow
Sambucus canadensis	Adoxaceae	SAMCAN	native	3	-3	shrub	perennial	elderberry
Sanicula odorata; s.								
gregaria	Apiaceae	SANODO	native	2		forb	perennial	black snakeroot
Scirpus atrovirens	Cyperaceae	SCIATV	native	3	-5	sedge	perennial	bulrush
			non-					bittersweet
Solanum dulcamara	Solanaceae	SOLDUL	native	0		vine	perennial	nightshade
Solidago canadensis	Asteraceae	SOLCAN	native	1		forb	perennial	canada goldenrod
Solidago gigantea	Asteraceae	SOLGIG	native	3		forb	perennial	late goldenrod
Solidago patula	Asteraceae	SOLPAT	native	6	-5	forb	perennial	swamp goldenrod
Solidago riddellii	Asteraceae	SOLRID	native	6	-5	forb	perennial	riddells goldenrod
								rough-leaved
Solidago rugosa	Asteraceae	SOLRUG	native	3	0	forb	perennial	goldenrod
Symphyotrichum								
lateriflorum; aster I.	Asteraceae	SYMLAT	native	2	0	forb	perennial	calico aster
Symphyotrichum								
puniceum; aster p.	Asteraceae	SYMPUN	native	5		forb	perennial	swamp aster
Symplocarpus foetidus	Araceae	SYMFOE	native	6		forb	perennial	skunk-cabbage
Thelypteris palustris	Thelypteridaceae	THEPAL	native	2		fern	perennial	marsh fern
Tilia americana	Malvaceae	TILAME	native	5	3	tree	perennial	basswood
Toxicodendron radicans	Anacardiaceae	TOXRAD	native	2		vine	perennial	poison-ivy
Toxicodendron vernix	Anacardiaceae	TOXVER	native	6	-5	shrub	perennial	poison sumac
								broad-leaved cat-
Typha latifolia	Typhaceae	TYPLAT	native	1		forb	perennial	tail
Verbena hastata	Verbenaceae	VERHAS	native	4	-3	forb	perennial	blue vervain
Vernonia missurica	Asteraceae	VERMIS	native	4		forb	perennial	
Viburnum lentago	Adoxaceae	VIBLEN	native	4		shrub	perennial	
Viola cucullata	Violaceae	VIOCUC	native	5		forb	perennial	
Vitis riparia	Vitaceae	VITRIP	native	3	0	vine	perennial	river-bank grape

Bullfrog Marsh EOID 23900 06/24/2021 With Erick Elgin; named after the abundance and volume of bullfrogs present during survey; also: narrow-leaved Potamogeton, Image: Conservation of the servet of the	
With Erick Elgin; named after the abundance and volume of bullfrogs present during survey; also: narrow-leaved Potamogeton, Chara,Image: Chara and the second seco	
named after the abundance and volume of bullfrogs present during survey; also: narrow-leaved Potamogeton, Chara,Image: Chara and a second and a sec	
named after the abundance and volume of bullfrogs present during survey; also: narrow-leaved Potamogeton, Chara,Image: Chara and a second and a sec	
abundance and volume of bullfrogs present during survey; also: narrow-leaved Potamogeton, Chara,abundance and volume of bullfrogs present during survey; also: narrow-leaved Potamogeton, Chara,abundance and potamogeton, chara,Other Notes:Chara,abundance and Potamogeton, Chara,abundance and potamogeton, chara,Conservatism-Based Metrics:abundance and Potamogeton, Chara,abundance and potamogeton, chara,Conservatism-Based Metrics:abundance and Potamogeton, Chara,abundance and potamogeton, chara,Total Mean C:5.2abundance and Potamogeton, Potamogeton,abundance and potamogeton, chara,Total Mean C:5.2abundance and Potamogeton, Potamogeton,abundance and potamogeton, potamogeton, potamogeton, potamogeton, potamogeton, potamogeton, Potamogeto	
volume of bullfrogs present during survey; also: narrow-leaved Potamogeton, Chara,Image: Second S	
present during survey; also: narrow-leaved Potamogeton, Chara,Image: Chara,Other Notes:Chara,Conservatism-Based Metrics:Image: Chara,Total Mean C:5.2Native Mean C:5.6Total FQI:37.9Native FQI:39.2Adjusted FQI:53.8% C value 0:7.5% C value 1-3:15.1	
survey; also: narrow-leaved Potamogeton, Chara,Image: Second Se	
survey; also: narrow-leaved Potamogeton, Chara,Image: Second Se	
narrow-leaved Potamogeton, Chara,narrow-leaved Potamogeton, Chara,Other Notes:Chara,Conservatism-Based Metrics:Image: Conservatism-Based Metrics:Total Mean C:5.2Native Mean C:5.6Total FQI:37.9Native FQI:39.2Adjusted FQI:53.8% C value 0:7.5% C value 1-3:15.1	
Other Notes:Potamogeton, Chara,Image: Chara,Conservatism-Based Metrics:Image: Chara,Image: Chara,Total Mean C:5.2Image: Chara,Total Mean C:5.6Image: Chara,Native Mean C:5.6Image: Chara,Total FQI:37.9Image: Chara,Native FQI:39.2Image: Chara,Adjusted FQI:53.8Image: Chara,% C value 0:7.5Image: Chara,% C value 1-3:15.1Image: Chara,	
Other Notes:Chara,Conservatism-Based Metrics:Image: Conservatism-Based Metrics:Total Mean C:5.2Total Mean C:5.6Total FQI:37.9Native FQI:39.2Adjusted FQI:53.8% C value 0:7.5% C value 1-3:15.1	
Conservatism-Based 5.2 6 Metrics: 5.2 6	
Metrics: 5.2 6 Total Mean C: 5.6 6 Native Mean C: 5.6 6 Total FQI: 37.9 6 Native FQI: 39.2 6 Adjusted FQI: 53.8 6 % C value 0: 7.5 6 % C value 1-3: 15.1 6	
Metrics: 5.2 6 Total Mean C: 5.6 6 Native Mean C: 5.6 6 Total FQI: 37.9 6 Native FQI: 39.2 6 Adjusted FQI: 53.8 6 % C value 0: 7.5 6 % C value 1-3: 15.1 6	
Total Mean C: 5.2 Image: Constraint of the state	
Native Mean C: 5.6 Image: Constraint of the state of	
Total FQI: 37.9 Image: Constraint of the state o	
Native FQI: 39.2 Image: Constraint of the state of t	
Adjusted FQI: 53.8 % C value 0: 7.5	
% C value 0: 7.5 6 7.5 7 <th7< th=""> <th7< th=""> <th7< th=""> <</th7<></th7<></th7<>	
% C value 1-3: 15.1	
% C value 4-6: 50.9	
% C value 7-10: 26.4	
Native Tree Mean C: 1	
Native Shrub Mean C: 6	
Native Herbaceous Mean	
C: 5.6	
Species Richness:	
Total Species: 53	
Native Species: 49 92.50% 1	
Non-native Species: 4 7.50% 6	
Species Wetness: -4.5	
Native Mean Wetness: -4.5	
Physiognomy Metrics:	
Vine: 0 0%	
Forb: 33 62.30%	
Grass: 3 5.70%	
Sedge: 8 15.10%	
Rush: 0 0%	
Fern: 1 1.90%	
Bryophyte: 0 0%	
Duration Metrics:	
Annual: 3 5.70%	
Perennial: 49 92.50%	
Biennial: 1 1.90%	
Native Annual: 3 5.70%	
Native Perennial: 45 84.90%	

Native Biennial:	1	1.90%						
Species:								
Species.						Physiog		
Scientific Name	Family	Acronym	Native?	C	W	nomy	Duration	Common Name
Acer rubrum	Sapindaceae	ACERUB	native	1		tree	perennial	red maple
	Capilluaceae	ACENOD	nauve	1	0	1100	pererinai	purple false
Agalinis purpurea	Orobanchaceae	AGAPUR	native	7	_2	forb	annual	foxglove
Asclepias incarnata	Apocynaceae	ASCINC	native	6		forb	perennial	swamp milkweed
Brasenia schreberi	Cabombaceae	BRASCH	native	6		forb	perennial	water-shield
Bromus ciliatus	Poaceae	BROCIL	native	6		grass		fringed brome
Calamagrostis		DITOOLE	nativo	0	0	grubb	perennia	ininged bronne
canadensis	Poaceae	CALCAN	native	3	-5	grass	perennial	blue-joint
Carex aquatilis	Cyperaceae	CXAQUA	native	7		sedge	perennial	sedge
	Cyperaeeae	0/0/00/1	nativo	,	•	oougo	pororiniai	cougo
Carex atlantica; c. howei	Cyperaceae	CXATLA	native	7		sedge	perennial	
Carex lacustris	Cyperaceae	CXLACU	native	6		sedge	perennial	sedge
Carex lasiocarpa	Cyperaceae	CXLASI	native	8		sedge	perennial	sedge
Carex stricta	Cyperaceae	CXSTRI	native	4	-5	sedge	perennial	sedge
Cephalanthus								
occidentalis	Rubiaceae	CEPOCC	native	7	-5	shrub	perennial	buttonbush
Ceratophyllum								
demersum	Ceratophyllaceae	CERDEM	native	1	-5	forb	perennial	coontail
Ceratophyllum echinatum	Ceratophyllaceae	CERECH	native	10	-5	forb	perennial	spiny hornwort
Cicuta bulbifera	Apiaceae	CICBUL	native	5		forb	perennial	water hemlock
Cirsium muticum	Asteraceae	CIRMUT	native	6		forb	biennial	swamp thistle
Comarum palustre;				•	•			
potentilla p.	Rosaceae	COMPAL	native	7	-5	forb	perennial	marsh cinquefoil
<u> </u>					-		P	spatulate-leaved
Drosera intermedia	Droseraceae	DROINT	native	8	-5	forb	perennial	sundew
Dulichium arundinaceum	Cyperaceae	DULARU	native	8	-5	sedge	perennial	three-way sedge
								golden-seeded
Eleocharis elliptica	Cyperaceae	ELEELL	native	6		sedge	perennial	spike rush
Eleocharis erythropoda	Cyperaceae	ELEERY	native	4	-5	sedge	perennial	spike-rush
Eutrochium maculatum;								
eupatorium m.	Asteraceae	EUTMAC	native	4	-5	forb	perennial	joe-pye-weed
Frangula alnus; rhamnus			non-		_			
frangula	Rhamnaceae	FRAALN	native	0		shrub	perennial	0,
llex verticillata	Aquifoliaceae	ILEVER	native	5	-3	shrub	perennial	michigan holly
				_	-			spotted touch-me-
Impatiens capensis	Balsaminaceae	IMPCAP	native	2		forb	annual	not
Leersia oryzoides	Poaceae	LEEORY	native	3		grass	perennial	cut grass
Lemna trisulca	Araceae	LEMTRI	native	6	-5	forb	perennial	star duckweed
1				~	-	foul-		northern bugle
Lycopus uniflorus	Lamiaceae	LYCUNI	native	2	-5	forb	perennial	weed
Lythrum colicorio	Lythroppen		non-	0	E	forb	noronnici	nurnia lacasstrifa
Lythrum salicaria	Lythraceae Manyanthaaaaa		native	0		forb	perennial	purple loosestrife
Menyanthes trifoliata	Menyanthaceae	MENTRI	native	8	-5	forb	perennial	buckbean
Microphoo popolylyopico								
Micranthes pensylvanica;	Sovifragoose		notive	10	F	forb	noronalal	owome opvifrage
saxifraga p.	Saxifragaceae		native	10		forb	•	swamp saxifrage
Nuphar advena	Nymphaeaceae	NUPADV	native	8	-D	forb	perennial	yellow pond-lily

Persicaria amphibia;								
polygonum a.	Polygonaceae	PERAMP	native	6	-5	forb	perennial	water smartweed
Persicaria punctata;								
polygonum p.	Polygonaceae	PERPUN	native	5	-5	forb	annual	smartweed
	Potamogetonacea							
Potamogeton natans	е	POTNAT	native	5	-5	forb	perennial	pondweed
Potamogeton	Potamogetonacea							flat-stemmed
zosteriformis	е	POTZOS	native	5	-5	forb	perennial	pondweed
Rosa palustris	Rosaceae	ROSPAL	native	5	-5	shrub	perennial	swamp rose
								common
Sagittaria latifolia	Alismataceae	SAGLAT	native	4		forb	perennial	arrowhead
Salix pedicellaris	Salicaceae	SALPED	native	8		shrub	perennial	bog willow
Scutellaria galericulata	Lamiaceae	SCUGAL	native	5	-5	forb	perennial	marsh skullcap
Sparganium emersum; s.								green-fruited bur-
chlorocarpum	Typhaceae	SPAEME	native	6		forb	perennial	reed
Spiraea tomentosa	Rosaceae	SPITOM	native	5		shrub	perennial	steeplebush
Spirodela polyrhiza	Araceae	SPIPOL	native	6		forb	perennial	greater duckweed
Symplocarpus foetidus	Araceae	SYMFOE	native	6		forb	perennial	skunk-cabbage
Thelypteris palustris	Thelypteridaceae	THEPAL	native	2		fern	perennial	marsh fern
Toxicodendron vernix	Anacardiaceae	TOXVER	native	6	-5	shrub	perennial	poison sumac
								marsh st. johns-
Triadenum fraseri	Hypericaceae	TRIFRA	native	6	-5	forb	perennial	wort
			non-					narrow-leaved cat-
Typha angustifolia	Typhaceae	TYPANG	native	0	-5	forb	perennial	tail
~			non-					
Typha ×glauca	Typhaceae	TYPGLA	native	0		forb	perennial	hybrid cat-tail
Urtica dioica	Urticaceae	URTDIO	native	1		forb	perennial	stinging nettle
Utricularia minor	Lentibulariaceae	UTRMIN	native	10	-5	forb	perennial	small bladderwort
				$ \top$				common
Utricularia vulgaris	Lentibulariaceae	UTRVUL	native	6	-5	forb	perennial	bladderwort
Viola cucullata	Violaceae	VIOCUC	native	5	-5	forb	perennial	marsh violet

Longman Road Swamps	EOID 23901							
06/24/2021								
00/24/2021	Also - Riccia							
	fluitans, Chara sp.							
Other Notes:	aquatic moss							
Conservatism-Based								
Metrics:								
Total Mean C:	4.7							
Native Mean C:	5							
Total FQI:	28.6							
Native FQI:	29.6							
Adjusted FQI:	48.6							
% C value 0:	5.4							
% C value 1-3:	24.3							
% C value 4-6:	51.4							
% C value 7-10:	18.9	<u> </u>			-			
Native Tree Mean C:	n/a							
Native Shrub Mean C:	6	ļ						
Native Herbaceous Mean								
C:	4.9							
Species Richness:								
Total Species:	37							
Native Species:	35	94.60%						
Non-native Species:	2							
		0.1070						
Species Wetness:								
Mean Wetness:	-4.1							
Native Mean Wetness:	-4.3							
	4.0							
Physiognomy Metrics:								
Tree:	0	0%						
	0							
Shrub:	3							
Vine:	1	2.70%						
Forb:	27	73%						
Grass:	2							
Sedge:	2							
Rush:	1							
Fern:	1							
Bryophyte:	0	0%						
Duration Metrics:								
Annual:	3	8.10%						
Perennial:	34							
Biennial:	0				-			
Native Annual:	3							
Native Perennial:	32				-			
Native Biennial:	0				-			
	0	0%						
Species								
Species:								
						Physiog		
Scientific Name		Acronym	Native?			nomy	Duration	Common Name
Athyrium filix-femina	Athyriaceae	ATHFIL	native	4	0	fern	perennial	lady fern

			non-					
Berberis thunbergii	Berberidaceae	BERTHU	native	0	3	shrub	perennial	japanese barberry
					-		F	purple-stemmed
Bidens connata	Asteraceae	BIDCON	native	5	-3	forb	annual	tickseed
					-			common beggar-
Bidens frondosa	Asteraceae	BIDFRO	native	1	-3	forb	annual	ticks
Carex tribuloides	Cyperaceae	CXTRIB	native	3	-3	sedge	perennial	sedge
Cephalanthus						U		
occidentalis	Rubiaceae	CEPOCC	native	7	-5	shrub	perennial	buttonbush
Ceratophyllum								
demersum	Ceratophyllaceae	CERDEM	native	1	-5	forb	perennial	coontail
Ceratophyllum echinatum	Ceratophyllaceae	CERECH	native	10		forb	perennial	spiny hornwort
Cinna arundinacea	Poaceae	CINARU	native	7		grass	perennial	wood reedgrass
llex verticillata	Aquifoliaceae	ILEVER	native	5	-3	shrub	perennial	michigan holly
Juncus effusus	Juncaceae	JUNEFF	native	3		rush	perennial	soft-stemmed rush
Leersia oryzoides	Poaceae	LEEORY	native	3	-5	grass	perennial	cut grass
								common
Lemna minor	Araceae	LEMMIN	native	5		forb	perennial	duckweed
Lemna trisulca	Araceae	LEMTRI	native	6	-5	forb	perennial	star duckweed
Lemna turionifera; I.								
minor	Araceae	LEMTUR	native	5		forb	perennial	red duckweed
Ludwigia palustris	Onagraceae	LUDPAL	native	4	-5	forb	perennial	water-purslane
								northern bugle
Lycopus uniflorus	Lamiaceae	LYCUNI	native	2		forb	perennial	weed
Nuphar advena	Nymphaeaceae	NUPADV	native	8		forb	perennial	yellow pond-lily
Nuphar variegata	Nymphaeaceae	NUPVAR	native	7	-5	forb	perennial	yellow pond-lily
								sweet-scented
Nymphaea odorata	Nymphaeaceae	NYMODO	native	6		forb	perennial	waterlily
Penthorum sedoides	Penthoraceae	PENSED	native	3	-5	forb	perennial	ditch stonecrop
Persicaria amphibia;								
polygonum a.	Polygonaceae	PERAMP	native	6	-5	forb	perennial	water smartweed
Persicaria								
hydropiperoides;					_			
polygonum h.	Polygonaceae	PERHYS	native	5	-5	forb	perennial	mild water-pepper
Persicaria sagittata;					_			arrow-leaved tear-
polygonum s.	Polygonaceae	PERSAG	native	5	-5	forb	annual	thumb
	Potamogetonacea				_			
Potamogeton illinoensis	e	POTILL	native	5	-5	forb	perennial	illinois pondweed
	Potamogetonacea			_	_			
Potamogeton natans	e	POTNAT	native	5		forb	perennial	pondweed
Scirpus cyperinus	Cyperaceae	SCICYP	native	5		sedge	perennial	wool-grass
Scutellaria lateriflora	Lamiaceae	SCULAT	native	5		forb	perennial	mad-dog skullcap
Spirodela polyrhiza	Araceae	SPIPOL	native	6	-5	forb	perennial	greater duckweed
Turnha an an at if a l' a	Turnhassas		non-		~	for		narrow-leaved cat-
Typha angustifolia	Typhaceae	TYPANG	native	0		forb	perennial	tail
Urtica dioica	Urticaceae	URTDIO	native	1	U	forb	perennial	stinging nettle
Iltriouloric sibbs	Loptibularia		noti	_	~	forb	poren: isl	humped
Utricularia gibba	Lentibulariaceae	UTRGIB	native	8	-5	forb	perennial	bladderwort
I Itrioularia vulgaria	Loptibulariassas		notive	~	F	forb	noronaial	common
Utricularia vulgaris	Lentibulariaceae		native	6		forb	perennial	bladderwort
Vitis riparia	Vitaceae	VITRIP	native	3	U	vine	perennial	river-bank grape
Wolffia borealis; w.	Araaaaa		noti in	-	F	forb	noronnici	dottod water man-
punctata	Araceae	WOLBOR	native	5	-D	forb	perennial	dotted water meal

Wolffia brasiliensis; w. papulifera	Araceae	WOLBRA	native	10	-5	forb	perennial	pointed water meal
								common water
Wolffia columbiana	Araceae	WOLCOL	native	5	-5	forb	perennial	meal

Cemetery Complex Seeps	EOID 3093								
09/11/2018									
Other Notes:	Also 8/18/20								
Conservatism-Based									
Metrics:									
Total Mean C:		4.3							
Native Mean C:		4.7							
Total FQI:	5	55.9							
Native FQI:	5	58.7							
Adjusted FQI:	۷	15.2							
% C value 0:		8.3							
% C value 1-3:	2	24.9							
% C value 4-6:		52.1							
% C value 7-10:		4.8							
Native Tree Mean C:		5.1							
Native Shrub Mean C:		3.7							
Native Herbaceous Mean		0.1							
C:		4.7							
0.		4.7							
Species Richness:									
Total Species:		169							
Native Species:		156	92.30%						
Non-native Species:		13	7.70%						
		10	1.1070						
Species Wetness:									
Mean Wetness:		-0.4							
Native Mean Wetness:		-0.5							
Physiognomy Metrics:									
Tree:		18	10 700/						
			10.70%						
Shrub:		17	10.10%						
Vine:		6	3.60%						
Forb:		87	51.50%						
Grass:		13	7.70%						
Sedge:		14	8.30%						
Rush:		1	0.60%						
Fern:		13	7.70%						
Bryophyte:		0	0%						
Duration Metrics:									
Annual:		7	4.10%						
Perennial:		, 157	92.90%						
Biennial:									
		5	3%						
Native Annual:			4.10%						
Native Perennial:		145	85.80%						
Native Biennial:		4	2.40%						
Species:									
							Physiog		
Scientific Name	Family		Acronym	Native?	С	W	nomy	Duration	Common Name
Acer nigrum; a.									
saccharum	Sapindaceae		ACENIG	native	4	3	tree	perennial	black maple
Acer rubrum	Sapindaceae		ACERUB	native	1		tree	perennial	red maple
Acer saccharum	Sapindaceae		ACESAU	native	5		tree	perennial	sugar maple
							-	1	

Adiantum pedatum	Pteridaceae	ADIPED	native	6	3	fern	perennial	maidenhair fern
Ageratina altissima;					-	-		
eupatorium rugosum	Asteraceae	AGEALT	native	4	3	forb	perennial	white snakeroot
Agrimonia gryposepala	Rosaceae	AGRGRY	native	2		forb	perennial	tall agrimony
Agrimonia pubescens	Rosaceae	AGRPUB	native	5		forb	perennial	soft agrimony
			non-					,
Agrostis gigantea	Poaceae	AGRGIG	native	0	-3	grass	perennial	redtop
Amphicarpaea bracteata	Fabaceae	AMPBRA	native	5	0	vine	annual	hog-peanut purplestem
Angelica atropurpurea	Apiaceae	ANGATR	native	6	-5	forb	perennial	angelica
Apios americana	Fabaceae	APIAME	native	3		vine	perennial	groundnut
	1 4546646		nauvo		0	VIIIO	pororiniai	groundride
Apocynum cannabinum;								
a. sibiricum	Apocynaceae	APOCAN	native	3	0	forb	perennial	indian-hemp
Aquilegia canadensis	Ranunculaceae	AQUCAN	native	5		forb	perennial	wild columbine
Aralia nudicaulis	Araliaceae	ARANUD	native	5		forb	perennial	wild sarsaparilla
Aralia racemosa	Araliaceae	ARARAC	native	8		forb	perennial	spikenard
	Arallaceae		non-	0	0	1010	pererina	Spikenaru
Arctium minus	Asteraceae	ARCMIN	native	0	3	forb	biennial	common burdock
Arisaema triphyllum	Araceae	ARCIVIIN	native	5		forb	perennial	jack-in-the-pulpit
Ansaema mpriyilum Asarum canadense	Aristolochiaceae	ASACAN	native	5		forb	perennial	wild-ginger
Asclepias exaltata		ASCEXA	native	6		forb		poke milkweed
•	Apocynaceae	ASCEXA	native	6		forb	perennial	swamp milkweed
Asclepias incarnata Asimina triloba	Apocynaceae	ASCINC	native	9		tree	perennial	
Asimina thioda	Annonaceae	ASITRI		9	0	liee	perennial	pawpaw
Deale ania, thu and a south	Deule enisie e e e e	DEDTUU	non-	_	~			les en este le entre en e
Berberis thunbergii	Berberidaceae	BERTHU	native	0		shrub	perennial	
Berula erecta	Apiaceae	BERERE	native	10	-5	forb	perennial	water-parsnip
D	A . 1			_	_	C 1		nodding beggar-
Bidens cernua	Asteraceae	BIDCER	native	3		forb	annual	ticks
Botrypus virginianus	Ophioglossaceae	BOTVIR	native	5	3	fern	perennial	rattlesnake fern
	D			-	_			long-awned wood
Brachyelytrum erectum	Poaceae	BRAERE	native	7	5	grass	perennial	grass
Bromus nottowayanus; b.	_				-			
pubescens	Poaceae	BRONOT	native	7	0	grass	perennial	satin brome
Campanulastrum								
americanum; campanula								
a.	Campanulaceae	CAMAME	native	8		forb	biennial	tall bellflower
Carex albursina	Cyperaceae	CXALBU	native	5		sedge	perennial	sedge
Carex bromoides	Cyperaceae	CXBROM	native	6		sedge	perennial	sedge
Carex communis	Cyperaceae	CXCOMM	native	2		sedge	perennial	sedge
Carex gracillima	Cyperaceae	CXGRAA	native	4		sedge	perennial	sedge
Carex hirtifolia	Cyperaceae	CXHIRI	native	5		sedge	perennial	sedge
Carex hystericina	Cyperaceae	CXHYST	native	2		sedge	perennial	sedge
Carex laxiflora	Cyperaceae	CXLAXF	native	8		sedge	perennial	sedge
Carex leptalea	Cyperaceae	CXLEPA	native	5		sedge	perennial	sedge
Carex pedunculata	Cyperaceae	CXPEDU	native	5		sedge	perennial	sedge
Carex scabrata	Cyperaceae	CXSCAB	native	4		sedge	perennial	sedge
Carex stipata	Cyperaceae	CXSTIP	native	1		sedge	perennial	sedge
Carex stricta	Cyperaceae	CXSTRI	native	4	-5	sedge	perennial	sedge
Carpinus caroliniana	Betulaceae	CARCAO	native	6		tree	perennial	blue-beech
Carya cordiformis	Juglandaceae	CARCOR	native	5	0	tree	perennial	bitternut hickory
Caulophyllum								
thalictroides	Berberidaceae	CAUTHA	native	5	_	forb	perennial	blue cohosh

			non-					
Celastrus orbiculatus	Celastraceae	CELORB	native	0	5	vine	perennial	oriental bittersweet
Celtis occidentalis	Cannabaceae	CELOCC	native	5		tree	perennial	hackberry
Chelone glabra	Plantaginaceae	CHEGLB	native	7		forb	perennial	turtlehead
Cicuta maculata	Apiaceae	CICMAC	native	4		forb	biennial	water hemlock
Cinna arundinacea	Poaceae	CINARU	native	7		grass	perennial	wood reedgrass
Circaea canadensis; c.	1 000000		naaro		•	9.400	perennar	enchanters-
lutetiana	Onagraceae	CIRCAN	native	2	3	forb	perennial	nightshade
	Onagracoao		non-	-	0	1010	pororinar	Ingritoridado
Cirsium arvense	Asteraceae	CIRARV	native	0	3	forb	perennial	canada thistle
Cirsium muticum	Asteraceae	CIRMUT	native	6		forb	biennial	swamp thistle
Clematis virginiana	Ranunculaceae	CLEVIR	native	4		vine	perennial	virgins bower
Collinsonia canadensis	Lamiaceae	COLCAN	native	8		forb	perennial	•
	Lamacoac	0020/11	nauvo	Ŭ	0	1010	pororiniai	alternate-leaved
Cornus alternifolia	Cornaceae	CORALT	native	5	З	tree	perennial	dogwood
Cornus foemina	Cornaceae	CORFOE	native	1		shrub	perennial	gray dogwood
	Comaccac	OOIN OL	nauve		0	Shirub	perennia	gray abgwood
Cryptotaenia canadensis	Apiaceae	CRYCAN	native	2	0	forb	perennial	honewort
Cuscuta gronovii	Convolvulaceae	CUSGRO	native	3		vine	annual	common dodder
	Convolvulaceae	0000110	nauve	5	-0	VILLE	annuar	
Cypripedium parviflorum;								
c. calceolus	Orchidaceae	CYPPAR	native	5	0	forb	perennial	yellow lady-slipper
Cystopteris bulbifera	Cystopteridaceae	CYSBUL	native	5		fern	perennial	bulblet fern
Deparia acrostichoides	Athyriaceae	DEPACR	native	6		fern	perennial	silvery spleenwort
	Alliynaceae	DEFACI	native	0	0	IEIII	perenniai	spinulose
Dryopteris carthusiana	Dryopteridaceae	DRYCAR	native	5	2	fern	perennial	woodfern
Dryopteris goldiana	Dryopteridaceae	DRYGOL	native	10		fern	perennial	goldies woodfern
	Diyoplendaceae	DRIGOL	nauve	10	0	lein	perenniai	golules woodlem
Dryopteris marginalis	Dryopteridaceae	DRYMAR	native	5	З	fern	perennial	marginal woodfern
	Diyopichaaccac	DICTIMAT	non-	0	0	ICIII	perenniai	
Elaeagnus umbellata	Elaeagnaceae	ELAUMB	native	0	2	shrub	perennial	autumn-olive
Elymus hystrix; hystrix	Lideagrideede	LEAONID	nauve	0	5	SILIUD	perenniai	autumin-onve
patula	Poaceae	ELYHYS	native	5	2	grass	perennial	bottlebrush grass
Elymus riparius	Poaceae	ELYRIP	native	8	2	grass	perennial	riverbank wild-rye
Elymus villosus	Poaceae	ELYVIL	native	5		grass	perennial	silky wild-rye
Epilobium ciliatum	-	EPICIL	native	3		forb	perennial	
Equisetum hyemale	Onagraceae Equisetaceae	EQUHYE	native	2		fern		scouring rush
	Lyuiselaceae	LQUITL	nauve	2	0	IEIII	perenniai	wahoo; burning-
	Celastraceae	EUOATR	native	0	2	shrub	noronnial	bush
Euonymus atropurpureus Eupatorium perfoliatum	Asteraceae	EUPPER		8		forb	perennial	
	ASIEIaceae	EUFFER	native	4	-3	0101	perennial	boneset grass-leaved
Futhemic grominifelie	Actorococc	EUTGRA	notivo	3	0	forb	noronnial	•
Euthamia graminifolia	Asteraceae	EUIGRA	native	3	0		perennial	goldenrod
Eutrochium maculatum;	Actorocco		n ati ya	4	F	forb	noronaiol	ico nuo uvood
eupatorium m.	Asteraceae	EUTMAC	native	4	-5	forb	perennial	
Eutrochium purpureum;	Actorococ		n ati ya	-	0	forb	noronaiol	green-stemmed
eupatorium p.	Asteraceae	EUTPUR	native	5	0	forb	perennial	joe-pye-weed
Festuca subverticillata; f.	Decesso	FEOOLID	notive.	-	2	arocc	porchala	nodding forest
obtusa	Poaceae	FESSUB	native	5	3	grass	perennial	nodding fescue
Frangula alnus; rhamnus	Dhamaraaaa		non-		~	المتعام		
frangula	Rhamnaceae	FRAALN	native	0		shrub	perennial	glossy buckthorn
Fraxinus nigra	Oleaceae	FRANIG	native	6		tree	perennial	
Fraxinus pennsylvanica	Oleaceae	FRAPEN	native	2		tree	perennial	red ash
Fraxinus quadrangulata	Oleaceae	FRAQUA	native	8		tree	perennial	
Galium circaezans	Rubiaceae	GALCIR	native	4	3	forb	perennial	white wild licorice

Galium triflorum	Rubiaceae	GALTRR	native	4	3	forb	perennial	fragrant bedstraw
Geum canadense	Rosaceae	GEUCAN	native	1		forb	perennial	white avens
Glyceria striata	Poaceae	GLYSTR	native	4		grass	perennial	fowl manna grass
Helianthus decapetalus	Asteraceae	HELDEC	native	5		forb	perennial	pale sunflower
	1010100000		nativo		-	1010	pororiniai	round-lobed
Hepatica americana	Ranunculaceae	HEPAME	native	6	5	forb	perennial	hepatica
Homalosorus	1 tananoulaooao		naavo		0	1010	pororiniai	narrow-leaved
pycnocarpos	Diplaziopsidaceae	HOMPYC	native	10	0	fern	perennial	spleenwort
Hydrastis canadensis	Ranunculaceae	HYDCAS	native	10		forb	perennial	goldenseal
	Randheddede	IIIDOAO	nauve	10	0	1010	perenniai	goldenseal
Hylodesmum glutinosum;								clustered-leaved
desmodium g.	Fabaceae	HYLGLU	native	5	5	forb	perennial	tick-trefoil
desinoulum g.		IIILOLO	nauve	5	5	1010	perenniai	spotted touch-me-
Impatiens capensis	Balsaminaceae	IMPCAP	native	2	-3	forb	annual	not
Juglans nigra	Juglandaceae	JUGNIG	native	5		tree	perennial	black walnut
	Jugianuaceae	300110	nauve	5	5	1100	perenniai	
Juncus effusus	Juncaceae	JUNEFF	native	3	-5	rush	perennial	soft-stemmed rush
Lactuca biennis	Asteraceae	LACBIE	native	2		forb	biennial	tall blue lettuce
Laportea canadensis	Urticaceae	LAPCAN	native	4		forb	perennial	wood nettle
Leersia oryzoides	Poaceae	LEEORY	native	3		grass	perennial	cut grass
Leersia virginica	Poaceae	LEEVIR	native	5	-3	grass	perennial	white grass
Lilium michiganense	Liliaceae	LILMIC	native	5		forb	perennial	michigan lily
Lindera benzoin	Lauraceae	LINBEN	native	7		shrub	perennial	spicebush
Liriodendron tulipifera	Magnoliaceae	LIRTUL	native	9		tree	perennial	tulip tree
Lobelia siphilitica	Campanulaceae	LOBSIP	native	4		forb	perennial	great blue lobelia
	Campanalaocae	LODON	non-	-	0	1010	perenna	morrow
Lonicera morrowii	Caprifoliaceae	LONMOR	native	0	З	shrub	perennial	honeysuckle
	Capillollaceae	LONNOR	non-	0	5	Shirub	perenniai	tartarian
Lonicera tatarica	Caprifoliaceae	LONTAT	native	0	3	shrub	perennial	honeysuckle
	Capillollaceae	LONIAT	nauve	0	3	SHIUD	perenniai	common water
	Lamiaceae	LYCAME	native	2	Б	forb	noronnial	horehound
Lycopus americanus	Lamaceae	LICAME	nauve	2	-0	1010	perennial	northern bugle
	Lomiococo	LYCUNI	notivo	2	Б	forb	noronnial	weed
Lycopus uniflorus Lysimachia ciliata	Lamiaceae	LYSCIL	native native	2		forb	perennial	fringed loosestrife
	Myrsinaceae	LISUL		4	-3		perennial	ininged ioosestille
Lythrum colicorio	Lythroppop	LYTSAL	non-	0	F	forb	noronnial	nurnia laggastrifa
Lythrum salicaria	Lythraceae	LTISAL	native	0	-5	forb	perenniai	purple loosestrife
Maianthemum								
racemosum; smilacina r.	Convallariaceae	MAIRAC	native	5	2	forb	poroppial	false spikenard
Maianthemum stellatum;	Convalianaceae	MAINAC	nauve	5	3	1010	perenniai	starry false
smilacina s.	Convallariaceae	MAISTE	native	5	0	forb	perennial	solomon-seal
Mentha canadensis; m.	Convalianaceae	MAISTE	nauve	5	0	1010	perenniai	SUIUITIUTI-Seal
arvensis	Lomiacoao	MENCAS	native	3	2	forb	poroppial	wild mint
	Lamiaceae						perennial	
Mitella diphylla	Saxifragaceae	MITDIP	native	8		forb	perennial	bishops-cap
Morus rubra	Moraceae	MORRUB	native	9	3	tree	perennial	red mulberry
Muhlanhargia maviaana	Decesso		notivo	2	2	arooo	noronnial	loofy optin groop
Muhlenbergia mexicana	Poaceae	MUHMEX	native	3	-3	grass	perennial	
Muhlophorgio outratiog	Decesso	MILLOVI	notive	0	2	arcoc	noronalal	woodland satin
Muhlenbergia sylvatica	Poaceae	MUHSYL	native	8		grass	perennial	grass
Nasturtium officinale	Brassicaceae	NASOFF	native	4		forb	perennial	
Onoclea sensibilis	Onocleaceae	ONOSEN	native	2		fern	perennial	
Osmunda cinnamomea	Osmundaceae	OSMCIN	native	5		fern	perennial	
Oxypolis rigidior	Apiaceae	OXYRIG	native	6	-5	forb	perennial	cowbane
Packera aurea; senecio	Asteraceae	PACAUR	native	5	2	forb	norennial	golden ragwort
a.	ASIEIALEAE	FACAUR	nauve	5	-3		perennial	goluen ragwort

Panax quinquefolius	Araliaceae	PANQUI	native	10	5	forb	perennial	ginseng
Pedicularis lanceolata	Orobanchaceae	PEDLAN	native	8		forb	perennial	swamp-betony
Persicaria punctata;	Croballollabeac		nauvo	0	0	1010	pererinai	Swamp betony
polygonum p.	Polygonaceae	PERPUN	native	5	-5	forb	annual	smartweed
Persicaria virginiana;	i olygonaceae		nauve	5	0	1010	annuar	Sinartweed
polygonum v.	Polygonaceae	PERVIR	native	4	0	forb	nerennial	jumpseed
Pilea fontana	Urticaceae	PILFON	native	5		forb	annual	bog clearweed
Pilea pumila	Urticaceae	PILPUM	native	5		forb	annual	clearweed
Polymnia canadensis	Asteraceae	POLCAN	native	6		forb	perennial	leaf-cup
Polystichum	ASIEIACEAE	FOLCAN	nauve	0	3	1010	pererinai	leal-cup
acrostichoides	Dryoptoridação	POLACR	native	6	2	fern	poroppial	christmas fern
	Dryopteridaceae Salicaceae			1			perennial	
Populus deltoides		POPDEL PREALT	native			tree	perennial	cottonwood
Prenanthes altissima	Asteraceae		native	5		forb	perennial	tall white lettuce
Prunella vulgaris	Lamiaceae	PRUVUL	native	0	0	forb	perennial	self-heal
Pycnanthemum	Landaraa			_	~	f a sla		common mountain
virginianum	Lamiaceae	PYCVIR	native	5		forb	perennial	mint
Quercus rubra	Fagaceae	QUERUB	native	5		tree	perennial	red oak
Ranunculus hispidus	Ranunculaceae	RANHIS	native	5		forb	perennial	swamp buttercup
Ranunculus recurvatus	Ranunculaceae	RANREC	native	5	-3	forb	perennial	hooked crowfoot
					-			prickly or wild
Ribes cynosbati	Grossulariaceae	RIBCYN	native	4	3	shrub	perennial	gooseberry
			non-					
Rosa multiflora	Rosaceae	ROSMUL	native	0	3	shrub	perennial	multiflora rose
								common
Rubus allegheniensis	Rosaceae	RUBALL	native	1		shrub	perennial	blackberry
Rubus occidentalis	Rosaceae	RUBOCC	native	1		shrub	perennial	black raspberry
Rudbeckia fulgida	Asteraceae	RUDFUL	native	9	-5	forb	perennial	black-eyed susan
Rudbeckia laciniata	Asteraceae	RUDLAC	native	6	-3	forb	perennial	cut-leaf coneflower
			non-					
Rumex obtusifolius	Polygonaceae	RUMOBT	native	0		forb	perennial	bitter dock
Rumex verticillatus	Polygonaceae	RUMVER	native	7		forb	perennial	water dock
Salix discolor	Salicaceae	SALDIS	native	1		shrub	perennial	
Sambucus canadensis	Adoxaceae	SAMCAN	native	3	-3	shrub	perennial	elderberry
Sanguinaria canadensis	Papaveraceae	SANCAA	native	5	3	forb	perennial	bloodroot
Sanicula odorata; s.								
gregaria	Apiaceae	SANODO	native	2	0	forb	perennial	black snakeroot
Schoenoplectus								
tabernaemontani; scirpus								
validus	Cyperaceae	SCHTAB	native	4		sedge	perennial	softstem bulrush
Scirpus atrovirens	Cyperaceae	SCIATV	native	3	-5	sedge	perennial	bulrush
								upright carrion-
Smilax ecirrata	Smilacaceae	SMIECI	native	6	5	forb	perennial	flower
							ŀ	bluestem
Solidago caesia	Asteraceae	SOLCAE	native	6	3	forb	perennial	goldenrod
Solidago canadensis	Asteraceae	SOLCAN	native	1		forb	perennial	canada goldenrod
Solidago gigantea	Asteraceae	SOLGIG	native	3		forb	perennial	late goldenrod
Solidago patula	Asteraceae	SOLPAT	native	6		forb	perennial	swamp goldenrod
Symphyotrichum				-	-	-	1	1 0 1 1 1 1
lateriflorum; aster I.	Asteraceae	SYMLAT	native	2	0	forb	perennial	calico aster
Symphyotrichum novae-					v		P.C. STITION	
angliae; aster n.	Asteraceae	SYMNOV	native	3	-3	forb	perennial	new england aster
Symphyotrichum					0		Pororiniul	
puniceum; aster p.	Asteraceae	SYMPUN	native	5	-5	forb	perennial	swamp aster
IDANIOCANI, ASICI D.	1010100000		nauve	J	-0	1010	Pereinidi	swamp aster

	î.	1	1	1 1		1	1	
Symplocarpus foetidus	Araceae	SYMFOE	native	6	-5	forb	perennial	skunk-cabbage
Thalictrum dioicum	Ranunculaceae	THADIO	native	6	3	forb	perennial	early meadow-rue
Thelypteris palustris	Thelypteridaceae	THEPAL	native	2	-3	fern	perennial	marsh fern
Tilia americana	Malvaceae	TILAME	native	5	3	tree	perennial	basswood
Toxicodendron vernix	Anacardiaceae	TOXVER	native	6	-5	shrub	perennial	poison sumac
								broad-leaved cat-
Typha latifolia	Typhaceae	TYPLAT	native	1	-5	forb	perennial	tail
			non-					
Typha ×glauca	Typhaceae	TYPGLA	native	0	-5	forb	perennial	hybrid cat-tail
Ulmus americana	Ulmaceae	ULMAME	native	1	-3	tree	perennial	american elm
Urtica dioica	Urticaceae	URTDIO	native	1	0	forb	perennial	stinging nettle
Uvularia grandiflora	Convallariaceae	UVUGRA	native	5	5	forb	perennial	bellwort
Verbena hastata	Verbenaceae	VERHAS	native	4	-3	forb	perennial	blue vervain
Vernonia missurica	Asteraceae	VERMIS	native	4	0	forb	perennial	missouri ironweed
Viburnum lentago	Adoxaceae	VIBLEN	native	4	0	shrub	perennial	nannyberry
Viburnum trilobum; v.								american highbush-
opulus	Adoxaceae	VIBTRI	native	5	-3	shrub	perennial	cranberry
Vitis riparia	Vitaceae	VITRIP	native	3	0	vine	perennial	river-bank grape

Cemetery Complex Ridge	FOID 6892							
09/11/2018				-				
00,11,2010	Also 8/18/20;							
Other Notes:	4/23/21							
Other Notes.	4/23/21							
Conservatism-Based								
Metrics:								
Total Mean C:	4.6	<u> </u>						
Native Mean C:	4.0							
Total FQI:	43.4	<u> </u>						
Native FQI:	45.6							
Adjusted FQI:	43.0							
% C value 0:	6.7							
% C value 1-3:	18							
% C value 4-6:	57.3							
% C value 7-10:	18							
Native Tree Mean C:	5.2							
Native Tree Mean C. Native Shrub Mean C:	3.2			-				
Native Herbaceous Mean	3							
	E 1							
C:	5.1							
Species Richness:								
Species Richness:								
Total Species: Native Species:	89 83							
Non-native Species:	6	6.70%						
Species Wetness:								
Mean Wetness:	2.5							
Native Mean Wetness:	2.3							
	2.4	<u> </u>						
Physiognomy Metrics:								
Tree:	18	20.20%						
Shrub:	10	11.20%						
Vine:	5	5.60%						
Forb:	41	46.10%						
Grass:	5	5.60%						
Sedge:	5							
Rush:	0	0%						
Fern:	5							
Bryophyte:	0			-				
	0	0 /0		-				
Duration Metrics:		<u> </u>		-				
Annual:	1	1.10%						
Perennial:	86	96.60%		-				
Biennial:	2	2.20%						
Native Annual:	1	1.10%		-				
Native Perennial:	81	91%		-				
Native Biennial:	1							
	I	1.1070						
Species:				-				
						Physiog		
Scientific Name	Family	Acronym	Native?	C	W	nomy	Duration	Common Name
Acer rubrum	Sapindaceae	ACERUB	native	1		tree	perennial	red maple
Acer saccharum	Sapindaceae	ACESAU	native	5		tree	perennial	sugar maple
Actaea pachypoda	Ranunculaceae	ACTPAC	native	7		forb	perennial	dolls-eyes
	- and to the cas	AGT AU	native	'	5	1010	Perennial	

Adiantum pedatum	Pteridaceae	ADIPED	native	6	3	fern	perennial	maidenhair fern
			non-					
Alliaria petiolata	Brassicaceae	ALLPET	native	0	3	forb	biennial	garlic mustard
Allium burdickii; a.								-
tricoccum	Alliaceae	ALLBUR	native	7	3	forb	perennial	wild leek
Arisaema triphyllum	Araceae	ARITRI	native	5	0	forb	, perennial	jack-in-the-pulpit
Asarum canadense	Aristolochiaceae	ASACAN	native	5	5	forb	perennial	wild-ginger
Asimina triloba	Annonaceae	ASITRI	native	9	0	tree	, perennial	pawpaw
Athyrium filix-femina	Athyriaceae	ATHFIL	native	4	0	fern	perennial	lady fern
	-		non-					-
Berberis thunbergii	Berberidaceae	BERTHU	native	0	3	shrub	perennial	japanese barberry
Botrypus virginianus	Ophioglossaceae	BOTVIR	native	5	3	fern	perennial	rattlesnake fern
								long-awned wood
Brachyelytrum erectum	Poaceae	BRAERE	native	7	5	grass	perennial	grass
Bromus nottowayanus; b.						•		-
pubescens	Poaceae	BRONOT	native	7	0	grass	perennial	satin brome
Carex albursina	Cyperaceae	CXALBU	native	5	5	sedge	perennial	sedge
Carex communis	Cyperaceae	CXCOMM	native	2	5	sedge	perennial	sedge
Carex hitchcockiana	Cyperaceae	CXHITC	native	5	5	sedge	perennial	sedge
Carex laxiculmis	Cyperaceae	CXLAXC	native	8	3	sedge	perennial	sedge
								curly-styled wood
Carex rosea; c. convoluta	Cyperaceae	CXROSE	native	2	5	sedge	perennial	sedge
Carpinus caroliniana	Betulaceae	CARCAO	native	6	0	tree	perennial	blue-beech
Carya cordiformis	Juglandaceae	CARCOR	native	5	0	tree	perennial	bitternut hickory
Caulophyllum								
thalictroides	Berberidaceae	CAUTHA	native	5	5	forb	perennial	blue cohosh
			non-					
Celastrus orbiculatus	Celastraceae	CELORB	native	0	5	vine	perennial	oriental bittersweet
Celtis occidentalis	Cannabaceae	CELOCC	native	5	0	tree	perennial	hackberry
Circaea canadensis; c.								enchanters-
lutetiana	Onagraceae	CIRCAN	native	2	3	forb	perennial	nightshade
Collinsonia canadensis	Lamiaceae	COLCAN	native	8	0	forb	perennial	richweed
Conopholis americana	Orobanchaceae	CONAME	native	10	5	forb	perennial	squaw-root
Cornus foemina	Cornaceae	CORFOE	native	1	0	shrub	perennial	gray dogwood
Dioscorea villosa;								
dioscorea villosa	Dioscoreaceae	DIOVIL	native	4	0	forb	perennial	wild yam
								spinulose
Dryopteris carthusiana	Dryopteridaceae	DRYCAR	native	5	-3	fern	perennial	woodfern
Elymus hystrix; hystrix								
patula	Poaceae	ELYHYS	native	5	3	grass	perennial	bottlebrush grass
Elymus villosus	Poaceae	ELYVIL	native	5	3	grass	perennial	silky wild-rye
						-		running strawberry-
Euonymus obovatus	Celastraceae	EUOOBO	native	5	3	shrub	perennial	bush
Eurybia macrophylla;								
aster m.	Asteraceae	EURMAC	native	4	5	forb	perennial	big-leaved aster
Fagus grandifolia	Fagaceae	FAGGRA	native	6	3	tree	perennial	american beech
Festuca subverticillata; f.								
	Poaceae	FESSUB	native	5	3	grass	perennial	nodding fescue
Fraxinus americana	Oleaceae	FRAAME	native	5		tree	, perennial	white ash
			nativa	6	-3	tree	, perennial	black ash
Fraxinus nigra	Oleaceae	FRANIG	native	0				
Fraxinus nigra Galearis spectabilis;	Oleaceae	FRANIG	nauve					
Galearis spectabilis;	Oleaceae Orchidaceae	FRANIG	native	10		forb	perennial	showy orchis
Galearis spectabilis; orchis s.					3			showy orchis white wild licorice
Galearis spectabilis; orchis s.	Orchidaceae	GALSPE	native	10	3	forb	perennial	

Hydrastis canadensis	Ranunculaceae	HYDCAS	native	10	3	forb	perennial	goldenseal
Hydrophyllum	Randheddede	IIIDOAO	nauve	10	0	1010	perennia	goldenseal
appendiculatum	Boraginaceae	HYDAPP	native	7	3	forb	biennial	great waterleaf
Hylodesmum glutinosum;								clustered-leaved
desmodium g.	Fabaceae	HYLGLU	native	5	5	forb	perennial	tick-trefoil
g.				-	-			
Hylodesmum nudiflorum;								
desmodium n.	Fabaceae	HYLNUD	native	7	5	forb	perennial	naked tick-trefoil
Laportea canadensis	Urticaceae	LAPCAN	native	4		forb	perennial	wood nettle
			non-		-			
Leonurus cardiaca	Lamiaceae	LEOCAR	native	0	5	forb	perennial	motherwort
Lindera benzoin	Lauraceae	LINBEN	native	7		shrub	, perennial	
Liriodendron tulipifera	Magnoliaceae	LIRTUL	native	9	3	tree	, perennial	tulip tree
Osmorhiza claytonii	Apiaceae	OSMCLI	native	4	3	forb	perennial	hairy sweet-cicely
								ironwood; hop-
Ostrya virginiana	Betulaceae	OSTVIR	native	5	3	tree	perennial	hornbeam
Panax quinquefolius	Araliaceae	PANQUI	native	10	5	forb	perennial	ginseng
Parthenocissus								
quinquefolia	Vitaceae	PARQUI	native	5	3	vine	perennial	virginia creeper
Persicaria virginiana;								
polygonum v.	Polygonaceae	PERVIR	native	4	0	forb	perennial	jumpseed
Phlox divaricata	Polemoniaceae	PHLDIV	native	5	3	forb	perennial	wild blue phlox
Pilea pumila	Urticaceae	PILPUM	native	5	-3	forb	annual	clearweed
								downy solomon
Polygonatum pubescens	Convallariaceae	POLPUB	native	5		forb	perennial	seal
Polymnia canadensis	Asteraceae	POLCAN	native	6	3	forb	perennial	leaf-cup
Polystichum								
acrostichoides	Dryopteridaceae	POLACR	native	6		fern	perennial	christmas fern
Populus grandidentata	Salicaceae	POPGRA	native	4		tree	perennial	•
Potentilla simplex	Rosaceae	POTSIM	native	2		forb	perennial	
Prenanthes altissima	Asteraceae	PREALT	native	5		forb		tall white lettuce
Prunus serotina	Rosaceae	PRUSER	native	2		tree	perennial	
Quercus alba	Fagaceae	QUEALB	native	5		tree	perennial	
Quercus rubra	Fagaceae	QUERUB	native	5		tree	perennial	
Quercus velutina	Fagaceae	QUEVEL	native	6	5	tree	perennial	
								prickly or wild
Ribes cynosbati	Grossulariaceae	RIBCYN	native	4	3	shrub	perennial	gooseberry
	_		non-		_			
Rosa multiflora	Rosaceae	ROSMUL	native	0	3	shrub	perennial	multiflora rose
	5				~			
Rubus flagellaris	Rosaceae	RUBFLA	native	1		shrub	perennial	
Rubus occidentalis	Rosaceae	RUBOCC	native	1		shrub	perennial	black raspberry
Rubus pensilvanicus	Rosaceae	RUBPEN	native	2		shrub	perennial	dewberry
Sambucus racemosa	Adoxaceae	SAMRAC	native	3	3	shrub	perennial	red-berried elder
Conquinaria considenti	Depayoresses		notive	-	2	forb	norennici	bloodroot
Sanguinaria canadensis Sanicula odorata; s.	Papaveraceae	SANCAA	native	5	3	forb	perennial	bloodroot
	Aniaceae	SANODO	native	2	0	forb	noronnial	black snakeroot
gregaria Sassafras albidum	Apiaceae			2		tree	perennial	
	Lauraceae	SASALB	native	c	3	uee	perennial	sassafras
Smilax hispida; s.	Smilacasas	SMILLO	notive	F	~	vine	poronalal	briathy groonbrier
tamnoides Symphystrichum	Smilacaceae	SMIHIS	native	5	0	vine	perennial	bristly greenbrier
Symphyotrichum	Antorocco	OVAL AT	notive	0	~	forh	poronalal	colico cotor
lateriflorum; aster I.	Asteraceae	SYMLAT	native	2	U	forb	perennial	calico aster

			non-					
Taraxacum officinale	Asteraceae	TAROFF	native	0	3	forb	perennial	common dandelion
Thalictrum dioicum	Ranunculaceae	THADIO	native	6	3	forb	perennial	early meadow-rue
Thalictrum thalictroides;								
anemonella t.	Ranunculaceae	THATHA	native	8	3	forb	perennial	rue-anemone
Tilia americana	Malvaceae	TILAME	native	5	3	tree	perennial	basswood
Toxicodendron radicans	Anacardiaceae	TOXRAD	native	2	0	vine	perennial	poison-ivy
Trillium grandiflorum	Trilliaceae	TRIGRA	native	5	3	forb	perennial	common trillium
Uvularia grandiflora	Convallariaceae	UVUGRA	native	5	5	forb	perennial	bellwort
Viola canadensis	Violaceae	VIOCAN	native	5	3	forb	perennial	canada violet
Viola pubescens	Violaceae	VIOPUB	native	4	3	forb	perennial	yellow violet
								common blue
Viola sororia	Violaceae	VIOSOR	native	1	0	forb	perennial	violet
Vitis aestivalis	Vitaceae	VITAES	native	6	3	vine	perennial	summer grape

Whitman Lake Woods EC	D 3628				
07/14/2020					
01/14/2020					
	Combined from				
	lists generated for				
	Whitman Woods				
	West, Central,				
	East (stand 38),				
	East (stand 55),				
	and NE Annex				
Other Notes:	(Stand 36)				
Conservatism-Based					
Metrics:					
Total Mean C:	4				
Native Mean C:	4.5				
Total FQI:	4.5				
Native FQI:	60.5				
Adjusted FQI:	42				
% C value 0:	15.4				
% C value 1-3:	20.7				
% C value 4-6:	49.5				
% C value 7-10:	14.4				
Native Tree Mean C:	4.7				
Native Shrub Mean C:	3.9				
Native Herbaceous Mean					
C:	4.6				
Species Richness:					
Total Species:	208				
Native Species:	181	87%			
Non-native Species:	27	13%			
Species Wetness:					
Mean Wetness:	2.6				
Native Mean Wetness:	2.5				
	2.0				
Physiognomy Metrics:					
Tree:	20	9.60%			
Shrub:	26	12.50%			
Vine:	11	5.30%			
Forb:	113	54.30%			
Grass:	17	8.20%			
Sedge:	8	3.80%			
Rush:	2	1%			
Fern:	11	5.30%			
Bryophyte:	0	0%			
	0	0 /0			
Duration Metrics:					
Annual:	6	2.90%			
Perennial:	196	94.20%			
Biennial:	6	2.90%			
Native Annual:	4	1.90%			
Native Annual: Native Perennial:	173	83.20%		 	
Native Biennial:	4	1.90%			

Species:								
- 1						Physiog		
Scientific Name	Family	Acronym	Native?	С	W	nomy	Duration	Common Name
Acer rubrum	Sapindaceae	ACERUB	native	1		tree	perennial	red maple
Acer saccharum	Sapindaceae	ACESAU	native	5		tree	perennial	sugar maple
Achillea millefolium	Asteraceae	ACHMIL	native	1		forb	perennial	yarrow
Actaea pachypoda	Ranunculaceae	ACTPAC	native	7		forb	perennial	dolls-eyes
Adiantum pedatum	Pteridaceae	ADIPED	native	6		fern	perennial	maidenhair fern
Agrimonia gryposepala	Rosaceae	AGRGRY	native	2		forb	perennial	tall agrimony
Agrimonia pubescens	Rosaceae	AGRPUB	native	5		forb	perennial	soft agrimony
Agrimonia rostellata	Rosaceae	AGRROS	native	8		forb	perennial	beaked agrimony
			non-		-			la conte a organitation,
Agrostis gigantea	Poaceae	AGRGIG	native	0	-3	grass	perennial	redtop
Agrostis perennans	Poaceae	AGRPER	native	5	3	grass	perennial	autumn bent
	1 000000		non-		•	grade	pororinai	
Alliaria petiolata	Brassicaceae	ALLPET	native	0	3	forb	biennial	garlic mustard
Amelanchier arborea	Rosaceae	AMEARB	native	4		tree	perennial	juneberry
	110000000	,	nativo		•		pororinai	Janoborry
Amelanchier laevis	Rosaceae	AMELAE	native	4	5	tree	perennial	smooth shadbush
	10000000	/ (/// 2/ /2	nauvo	-	0	100	pererinai	
Amphicarpaea bracteata	Fabaceae	AMPBRA	native	5	0	vine	annual	hog-peanut
Anemone quinquefolia	Ranunculaceae	ANEQUI	native	5		forb	perennial	wood anemone
Anemone virginiana	Ranunculaceae	ANEVIR	native	3		forb	perennial	thimbleweed
	Randhoulaceae		nauve	0	0		pererinai	animbleweed
Antennaria parlinii	Asteraceae	ANTPAL	native	2	5	forb	perennial	smooth pussytoes
Apocynum	Asteraceae		nauve	2	5		pererinai	Sinootii pussytoes
androsaemifolium	Apocynaceae	APOAND	native	3	5	forb	perennial	spreading dogbane
Aralia nudicaulis	Araliaceae	ARANUD	native	5		forb	perennial	wild sarsaparilla
Aralia racemosa	Araliaceae	ARARAC	native	8		forb	perennial	spikenard
Arisaema triphyllum	Araceae	ARITRI	native	5		forb	perennial	jack-in-the-pulpit
Asclepias exaltata	Apocynaceae	ASCEXA	native	6		forb	perennial	poke milkweed
Asplenium platyneuron	Aspleniaceae	ASPPLA	native	2		fern	perennial	ebony spleenwort
Athyrium filix-femina	Athyriaceae	ATHFIL	native	4		fern	perennial	lady fern
	Alliynaceae	ATTIFIL	nalive	4	0	lein	pereriniai	smooth false
Aureolaria flava	Orabanahaaaaa		notivo	0	Б	forb	poroppial	foxglove
	Orobanchaceae	AURFLA	native	8	С	forb	perennial	0
	Orabanahaaaaa		n otiv (o	10	F	forb	noronnial	downy false
Aureolaria virginica	Orobanchaceae	AURVIR	native	10	5	forb	perennial	foxglove
Parharia thughargii	Darbaridaaaaa	рертин	non-	0	2	abrub	noronnial	iononono horborru
Berberis thunbergii	Berberidaceae	BERTHU	native	0	3	shrub	perennial	japanese barberry
Boechera canadensis; arabis c.	Dressiesses	DOFOAN	n ati ya	-	F	forth	hinnial	
	Brassicaceae	BOECAN	native	7		forb	biennial	sickle-pod
Botrypus virginianus	Ophioglossaceae	BOTVIR	native	5	3	fern	perennial	rattlesnake fern
Build to a south a	D			-	_			long-awned wood
Brachyelytrum erectum	Poaceae	BRAERE	native	7		grass	perennial	grass
Bromus pubescens	Poaceae	BROPUB	native	5		grass	perennial	canada brome
Campanula rotundifolia	Campanulaceae	CAMROT	native	6		forb	perennial	harebell
Carex blanda	Cyperaceae	CXBLAN	native	1		sedge	perennial	sedge
Carex cephalophora	Cyperaceae	CXCEPP	native	3		sedge	perennial	sedge
Carex digitalis	Cyperaceae	CXDIGI	native	5		sedge	perennial	sedge
Carex gracillima	Cyperaceae	CXGRAA	native	4		sedge	perennial	sedge
Carex pensylvanica	Cyperaceae	CXPENS	native	4	5	sedge	perennial	sedge
								curly-styled wood
Carex rosea; c. convoluta		CXROSE	native	2		sedge	perennial	sedge
Carex sparganioides	Cyperaceae	CXSPAR	native	5	3	sedge	perennial	sedge

Carex swanii	Cyperaceae	CXSWAN	native	4	3	sedge	perennial	sedge
Carpinus caroliniana	Betulaceae	CARCAO	native	6		tree	perennial	blue-beech
Carya glabra	Juglandaceae	CARGLA	native	5		tree	perennial	pignut hickory
Calya glabia	Jugianuaceae	CAROLA	non-	5	5	1100	perenniai	pignat mekory
Celastrus orbiculatus	Celastraceae	CELORB	native	0	5	vine	perennial	oriental bittersweet
Celtis occidentalis	Cannabaceae	CELOCC	native	5		tree	perennial	hackberry
	Carmabaccac	OLLOOD	nauve	5	0	100	perenniai	spotted
Chimaphila maculata	Ericaceae	CHIMAC	native	8	5	shrub	perennial	wintergreen
Cinna arundinacea	Poaceae	CINARU	native	7		grass	perennial	wood reedgrass
Circaea canadensis; c.	1 Udcede	CINARO	nauve	1	-0	yiass	perenniai	enchanters-
lutetiana	Onagraceae	CIRCAN	native	2	З	forb	perennial	nightshade
Clinopodium vulgare	Lamiaceae	CLIVUL	native	3		forb	perennial	wild-basil
Collinsonia canadensis	Lamiaceae	COLCAN	native	8		forb	perennial	richweed
	Lamaceae	COLOAN	nauve	0	0	1010	perenniai	nenweed
Comandra umbellata	Santalaceae	COMUMB	native	5	З	forb	perennial	bastard-toadflax
Coreopsis tripteris	Asteraceae	CORTRP	native	7		forb	perennial	tall coreopsis
	Asteraceae	OORTRI	nauve	'	0	1010	perenniai	alternate-leaved
Cornus alternifolia	Cornaceae	CORALT	native	5	З	tree	perennial	dogwood
	Comaceae	CONALI	nauve	5	5	1100	perenniai	uogwoou
Cornus florida	Cornaceae	CORFLO	native	8	З	tree	perennial	flowering dogwood
Cornus foemina	Cornaceae	CORFOE	native	1		shrub	perennial	gray dogwood
Corylus americana	Betulaceae	CORAMA	native	5		shrub	perennial	hazelnut
	Detulaceae	CONAMA	non-	5	5	SHIUD	perenniai	Παζθηται
Dactylis glomerata	Poaceae	DACGLO	native	0	3	grass	perennial	orchard grass
	FUACEAE	DACGLO	nauve	0	3	yiass	perenniai	poverty grass;
Danthonia spicata	Poaceae	DANSPI	native	4	Б	aracc	perennial	oatgrass
Dendrolycopodium	FUACEAE	DANSFI	nauve	4	5	grass	perenniai	Ualyrass
dendroideum;								
-	Luconodicacao	DENDEN	notivo	F	S	fern	noronnial	traa alubmaaa
lycopodium d.	Lycopodiaceae	DENDEN	native	5	3	lem	perennial	tree clubmoss
Desmodium paniculatum	Fabaceae	DESPAN	native	4	3	forb	perennial	panicled tick-trefoil
		DESPAN	nauve	4	5	1010	perenniai	
Desmodium perplexum;								
d. paniculatum	Fabaceae	DESPER	native	5	5	forb	perennial	tick-trefoil
		DESPER	non-	5	5	1010	perenniai	
Dianthus armeria	Caryophyllaceae	DIAARM	native	0	5	forb	annual	deptford pink
	Caryophynaceae		nauve	0	5	1010	annuar	
Dichanthelium								
dichotomum; panicum d.	Poaceae	DICDIC	native	7	0	grass	perennial	panic grass
Dichanthelium latifolium;	FUACEAE	DICDIC	nauve	1	0	yiass	perenniai	broad-leaved panic
panicum I.	Paacaaa	DICLAT	native	5	2	aracc	noronnial	
Dioscorea villosa;	Poaceae	DICLAT	nalive	5	3	grass	perennial	grass
dioscorea villosa	Dioscoreaceae	DIOVIL	nativo	4	0	forb	poroppial	wild yom
	Dioscoreaceae	DIOVIL	native	4	0	0101	perennial	
Dryantaria corthusiana	Drucenterideesee		notivo	F	2	form	noronnial	spinulose woodfern
Dryopteris carthusiana	Dryopteridaceae	DRYCAR	native	5	-3	fern	perennial	woodiem
			non-	0	S	obrub	noronnial	outumn olivo
Elaeagnus umbellata	Elaeagnaceae	ELAUMB	native	0	3	shrub	perennial	autumn-olive
Elymus hystrix; hystrix	D			_	~			
patula	Poaceae	ELYHYS	native	5	3	grass	perennial	bottlebrush grass
			non-		~	6 - 1		1 - 11 - 1 - 2
Epipactis helleborine	Orchidaceae	EPIHEL	native	0		forb	perennial	
Erigeron annuus	Asteraceae	ERIANN	native	0		forb	biennial	daisy fleabane
Erigeron pulchellus	Asteraceae	ERIPUL	native	5	3	forb	perennial	robins-plantain
_			non-					
Euonymus alatus	Celastraceae	EUOALA	native	0	5	shrub	perennial	winged euonymus

Eupatorium sessilifolium	Asteraceae	EUPSES	native	10		forb	perennial	upland boneset
Euphorbia corollata	Euphorbiaceae	EUPCOR	native	4	5	forb	perennial	flowering spurge
Eurybia macrophylla;								
aster m.	Asteraceae	EURMAC	native	4	5	forb	perennial	big-leaved aster
								grass-leaved
Euthamia graminifolia	Asteraceae	EUTGRA	native	3	0	forb	perennial	goldenrod
Fagus grandifolia	Fagaceae	FAGGRA	native	6		tree	perennial	american beech
Festuca subverticillata; f.	. agaeeae			-			pereritai	
obtusa	Poaceae	FESSUB	native	5	3	grass	perennial	nodding fescue
Fragaria virginiana	Rosaceae	FRAVIR	native	2	3	forb	perennial	wild strawberry
Frangula alnus; rhamnus	1105000000		non-	~	0	1010	perennia	wild Strawberry
frangula	Rhamnaceae	FRAALN	native	0	Δ	shrub	perennial	glossy buckthorn
Fraxinus americana	Oleaceae	FRAAME	native	5		tree	perennial	white ash
	Oleaceae	FRAPEN	native	2		tree		
Fraxinus pennsylvanica			native	0		forb	perennial	
Galium aparine	Rubiaceae	GALAPA	native	0	3	0101	annual	annual bedstraw
Galium boreale	Rubiaceae	GALBOR	native	3	0	forb	perennial	northern bedstraw
Galium circaezans	Rubiaceae	GALCIR	native	4		forb	perennial	white wild licorice
Galidin circaezans	Tublaceae	UALOIN	nauve		5	1010	perenniai	
Galium lanceolatum	Rubiaceae	GALLAN	native	4	5	forb	perennial	yellow wild licorice
Galium triflorum	Rubiaceae	GALTRR	native	4		forb	perennial	fragrant bedstraw
Gaylussacia baccata	Ericaceae	GAYBAC	native	7		shrub	perennial	
Geranium maculatum	Geraniaceae	GERMAC	native	4		forb	perennial	wild geranium
Geum canadense	Rosaceae	GEUCAN	native	1		forb	perennial	white avens
Hackelia virginiana	Boraginaceae	HACVIR	native	1		forb	biennial	beggars lice
	Hamamelidaceae	HACVIR	native	5		shrub		witch-hazel
Hamamelis virginiana	Паптаптелиасеае		nalive	5	3	SHIUD	perennial	woodland
	Actorococ		n ati ya	-	~	forb	n a ra n n i a l	
Helianthus divaricatus	Asteraceae	HELDIV	native	5	Э	forb	perennial	sunflower
					_	<i>.</i> .		pale-leaved
Helianthus strumosus	Asteraceae	HELSTR	native	4	5	forb	perennial	sunflower
					_			round-lobed
Hepatica americana	Ranunculaceae	HEPAME	native	6		forb	perennial	hepatica
Heuchera americana	Saxifragaceae	HEUAME	native	8	3	forb	perennial	alum root
			non-					
Hieracium caespitosum	Asteraceae	HIECAE	native	0		forb		king devil
Hieracium gronovii	Asteraceae	HIEGRO	native	5	5	forb	perennial	hairy hawkweed
			non-					mouse-ear
Hieracium pilosella	Asteraceae	HIEPIA	native	0		forb	perennial	hawkweed
Hieracium scabrum	Asteraceae	HIESCA	native	3	5	forb	perennial	rough hawkweed
Hylodesmum glutinosum;								clustered-leaved
desmodium g.	Fabaceae	HYLGLU	native	5	5	forb	perennial	tick-trefoil
Hylodesmum nudiflorum;								
desmodium n.	Fabaceae	HYLNUD	native	7	5	forb	perennial	naked tick-trefoil
			non-					common st. johns-
Hypericum perforatum	Hypericaceae	HYPPER	native	0	5	forb	perennial	wort
71	71			-	-		1	spotted touch-me-
Impatiens capensis	Balsaminaceae	IMPCAP	native	2	-3	forb	annual	not
Juncus tenuis	Juncaceae	JUNTEN	native	1		rush	perennial	path rush
Krigia biflora	Asteraceae	KRIBIF	native	5		forb	perennial	false dandelion
Laportea canadensis	Urticaceae	LAPCAN	native	4		forb	perennial	wood nettle
Lathyrus venosus	Fabaceae	LATVEN	native	8		vine		
*			-				perennial	veiny pea
Lespedeza hirta	Fabaceae	LESHIR	native	7	Э	forb	perennial	hairy bush-clover

Lespedeza violacea; I.	1							
intermedia	Fabaceae	LESVIO	native	7	5	forb	perennial	bush-clover
Lindera benzoin	Lauraceae	LINBEN	native	7		shrub	perennial	spicebush
			non-		•	0	pereiniai	japanese
Lonicera japonica	Caprifoliaceae	LONJAP	native	0	3	vine	perennial	honeysuckle
	Capinonaccac	20110/ 1	non-		•	1110	pororinar	nonoyouonio
Lonicera maackii	Caprifoliaceae	LONMAA	native	0	5	shrub	perennial	amur honeysuckle
	Capinonaccac	20110.01	non-		•	onnab	pororinar	morrow
Lonicera morrowii	Caprifoliaceae	LONMOR	native	0	3	shrub	perennial	honeysuckle
	Capillollacodo	Londinon	nativo		0	onnab	pororinar	common wood
Luzula multiflora	Juncaceae	LUZMUL	native	5	3	rush	perennial	rush
	ounouocuc	LOZINOL	nauve	0	0	10011	perennia	lance-leaved
Lysimachia lanceolata	Myrsinaceae	LYSLAN	native	9	0	forb	perennial	loosestrife
	Wyrsinaeeae	LIGEAN	nauve	5	0	1010	perennia	four-leaved
Lysimachia quadrifolia	Myrsinaceae	LYSQUL	native	8	З	forb	perennial	loosestrife
Maianthemum	wyrsinaceae	LISQUE	nauve	0	5	1010	perenniai	1003631116
canadense	Convallariaceae	MAICAN	native	4	3	forb	perennial	canada mayflower
	Convalianaceae	MAICAN	nauve	4	5	1010	perenniai	canada mayilowei
Maianthemum								
racemosum; smilacina r.	Convallariaceae	MAIRAC	native	5	2	forb	noronnial	false spikenard
		MITREP		5		forb	perennial	
Mitchella repens	Rubiaceae		native	5 5			perennial	partridge-berry
Monotropa uniflora	Ericaceae	MONOUN	native	Э	3	forb	perennial	indian-pipe
	Decese		n ati ya	0	F	~~~~~	noronial	alandar actin areas
Muhlenbergia tenuiflora Onoclea sensibilis	Poaceae	MUHTEN	native	8		grass fern	perennial	slender satin grass sensitive fern
Onociea sensibilis	Onocleaceae	ONOSEN	native	2	-3	Tern	perennial	sensitive tern
	A			4	0	f a sh		h aim a success a la a h a
Osmorhiza claytonii	Apiaceae	OSMCLI	native	4		forb	perennial	
Osmunda cinnamomea	Osmundaceae	OSMCIN	native	5		fern	perennial	cinnamon fern
Osmunda claytoniana	Osmundaceae	OSMCLN	native	6	0	fern	perennial	interrupted fern
Parthenocissus	X. (%)	DADOUN		_	~			
quinquefolia	Vitaceae	PARQUI	native	5		vine	perennial	virginia creeper
Pedicularis canadensis	Orobanchaceae	PEDCAN	native	10	3	forb	perennial	wood-betony
Persicaria virginiana;	_ .							
polygonum v.	Polygonaceae	PERVIR	native	4		forb	perennial	· ·
Phryma leptostachya	Phrymaceae	PHRLEP	native	4		forb	perennial	lopseed
Phytolacca americana	Phytolaccaceae	PHYAME	native	2		forb		pokeweed
Pilea pumila	Urticaceae	PILPUM	native	5	-3	forb	annual	clearweed
			non-					
Poa compressa	Poaceae	POACOM	native	0		grass	perennial	canada bluegrass
Poa languida	Poaceae	POALAN	native	6	5	grass	perennial	bluegrass
			non-					kentucky
Poa pratensis	Poaceae	POAPRA	native	0		grass	perennial	bluegrass
Podophyllum peltatum	Berberidaceae	PODPEL	native	3		forb	perennial	may-apple
Polygonatum biflorum	Convallariaceae	POLBIF	native	4	3	forb	perennial	solomon-seal
								downy solomon
Polygonatum pubescens	Convallariaceae	POLPUB	native	5	5	forb	perennial	seal
Potentilla simplex	Rosaceae	POTSIM	native	2		forb	, perennial	old-field cinquefoil
Prenanthes alba	Asteraceae	PREALB	native	5		forb	, perennial	white lettuce
Prunella vulgaris	Lamiaceae	PRUVUL	native	0		forb	perennial	self-heal
	1	_	non-		-			
Prunus avium	Rosaceae	PRUAVI	native	0	5	tree	perennial	sweet cherry
Prunus serotina	Rosaceae	PRUSER	native	2		tree	perennial	wild black cherry
Prunus virginiana	Rosaceae	PRUVIR	native	2		shrub	perennial	choke cherry
					-			
Pteridium aquilinum	Dennstaedtiaceae	PTEAQU	native	0	3	fern	perennial	bracken fern
		1		I			1.5	1

								large-leaved
Pyrola elliptica	Ericaceae	PYRELL	native	6	3	forb	perennial	shinleaf
Quercus alba	Fagaceae	QUEALB	native	5	3	tree	perennial	white oak
Quercus rubra	Fagaceae	QUERUB	native	5	3	tree	perennial	red oak
Quercus velutina	Fagaceae	QUEVEL	native	6	5	tree	perennial	black oak
								small-flowered
Ranunculus abortivus	Ranunculaceae	RANABO	native	0	0	forb	perennial	buttercup
Ranunculus recurvatus	Ranunculaceae	RANREC	native	5	-3	forb	perennial	hooked crowfoot
			non-					common
Rhamnus cathartica	Rhamnaceae	RHACAT	native	0	0	tree	perennial	buckthorn
								prickly or wild
Ribes cynosbati	Grossulariaceae	RIBCYN	native	4	3	shrub	perennial	gooseberry
Rosa carolina	Rosaceae	ROSCAR	native	4	3	shrub	perennial	pasture rose
			non-					
Rosa multiflora	Rosaceae	ROSMUL	native	0	3	shrub	perennial	multiflora rose
								common
Rubus allegheniensis	Rosaceae	RUBALL	native	1	3	shrub	perennial	blackberry
Rubus flagellaris	Rosaceae	RUBFLA	native	1		shrub	perennial	northern dewberry
Rubus occidentalis	Rosaceae	RUBOCC	native	1	5	shrub	perennial	black raspberry
Rubus pensilvanicus	Rosaceae	RUBPEN	native	2	3	shrub	perennial	dewberry
			non-					
Rumex acetosella	Polygonaceae	RUMACL	native	0	3	forb	perennial	sheep sorrel
			non-					
Rumex crispus	Polygonaceae	RUMCRI	native	0	0	forb	perennial	curly dock
· · ·			non-					
Rumex obtusifolius	Polygonaceae	RUMOBT	native	0	0	forb	perennial	bitter dock
Sambucus racemosa	Adoxaceae	SAMRAC	native	3	3	shrub	perennial	red-berried elder
Sanicula canadensis	Apiaceae	SANCAS	native	8	3	forb	biennial	black snakeroot
Sanicula marilandica	Apiaceae	SANMAR	native	4	3	forb	perennial	black snakeroot
Sassafras albidum	Lauraceae	SASALB	native	5	3	tree	perennial	sassafras
Scrophularia lanceolata	Scrophulariaceae	SCRLAN	native	5	3	forb	perennial	early figwort
•	•							upright carrion-
Smilax ecirrata	Smilacaceae	SMIECI	native	6	5	forb	perennial	flower
Smilax hispida; s.								
tamnoides	Smilacaceae	SMIHIS	native	5	0	vine	perennial	bristly greenbrier
Smilax lasioneura	Smilacaceae	SMILAS	native	5		vine	perennial	carrion-flower
								bluestem
Solidago caesia	Asteraceae	SOLCAE	native	6	3	forb	perennial	goldenrod
•						forb	perennial	late goldenrod
Solidago gigantea	Asteraceae	SOLGIG	native	3	-3		perenniai	
Solidago gigantea Solidago hispida	Asteraceae Asteraceae	SOLGIG SOLHIS	native	3		forb	perennial	hairy goldenrod
Solidago gigantea Solidago hispida Solidago juncea					5			hairy goldenrod early goldenrod
Solidago hispida	Asteraceae	SOLHIS	native	3	5	forb	perennial	
Solidago hispida Solidago juncea	Asteraceae	SOLHIS	native	3	5 5	forb	perennial	early goldenrod rough-leaved
Solidago hispida	Asteraceae Asteraceae	SOLHIS SOLJUN	native native	3	5 5 0	forb forb	perennial perennial	early goldenrod
Solidago hispida Solidago juncea Solidago rugosa	Asteraceae Asteraceae Asteraceae	SOLHIS SOLJUN SOLRUG	native native native	3 3 3	5 5 0	forb forb forb	perennial perennial perennial	early goldenrod rough-leaved goldenrod
Solidago hispida Solidago juncea Solidago rugosa Solidago speciosa	Asteraceae Asteraceae Asteraceae Asteraceae	SOLHIS SOLJUN SOLRUG SOLSPE	native native native native	3 3 3	5 5 0 5	forb forb forb forb	perennial perennial perennial perennial	early goldenrod rough-leaved goldenrod showy goldenrod elm-leaved
Solidago hispida Solidago juncea Solidago rugosa	Asteraceae Asteraceae Asteraceae	SOLHIS SOLJUN SOLRUG	native native native	3 3 3 5	5 5 0 5	forb forb forb	perennial perennial perennial	early goldenrod rough-leaved goldenrod showy goldenrod
Solidago hispida Solidago juncea Solidago rugosa Solidago speciosa Solidago ulmifolia	Asteraceae Asteraceae Asteraceae Asteraceae	SOLHIS SOLJUN SOLRUG SOLSPE	native native native native	3 3 3 5	5 5 5 5	forb forb forb forb forb	perennial perennial perennial perennial perennial	early goldenrod rough-leaved goldenrod showy goldenrod elm-leaved goldenrod slender
Solidago hispida Solidago juncea Solidago rugosa Solidago speciosa	Asteraceae Asteraceae Asteraceae Asteraceae Asteraceae	SOLHIS SOLJUN SOLRUG SOLSPE SOLULM	native native native native native	3 3 3 5 5 5	5 5 5 5	forb forb forb forb	perennial perennial perennial perennial	early goldenrod rough-leaved goldenrod showy goldenrod elm-leaved goldenrod slender wedgegrass
Solidago hispida Solidago juncea Solidago rugosa Solidago speciosa Solidago ulmifolia Sphenopholis intermedia	Asteraceae Asteraceae Asteraceae Asteraceae Asteraceae Poaceae	SOLHIS SOLJUN SOLRUG SOLSPE SOLULM SPHINT	native native native native native	3 3 3 5 5 5 4	5 5 5 5 0	forb forb forb forb forb grass	perennial perennial perennial perennial perennial perennial	early goldenrod rough-leaved goldenrod showy goldenrod elm-leaved goldenrod slender wedgegrass shining
Solidago hispida Solidago juncea Solidago rugosa Solidago speciosa Solidago ulmifolia Sphenopholis intermedia Sphenopholis nitida	Asteraceae Asteraceae Asteraceae Asteraceae Asteraceae	SOLHIS SOLJUN SOLRUG SOLSPE SOLULM	native native native native native	3 3 3 5 5 5	5 5 5 5 0	forb forb forb forb forb	perennial perennial perennial perennial perennial	early goldenrod rough-leaved goldenrod showy goldenrod elm-leaved goldenrod slender wedgegrass
Solidago hispida Solidago juncea Solidago rugosa Solidago speciosa Solidago ulmifolia Sphenopholis intermedia Sphenopholis nitida Symphyotrichum	Asteraceae Asteraceae Asteraceae Asteraceae Asteraceae Poaceae Poaceae	SOLHIS SOLJUN SOLRUG SOLSPE SOLULM SPHINT SPHNIT	native native native native native native	3 3 5 5 4 8	5 5 0 5 5 0 5	forb forb forb forb grass grass	perennial perennial perennial perennial perennial perennial perennial	early goldenrod rough-leaved goldenrod showy goldenrod elm-leaved goldenrod slender wedgegrass shining wedgegrass
Solidago hispida Solidago juncea Solidago rugosa Solidago speciosa Solidago ulmifolia Sphenopholis intermedia Sphenopholis nitida	Asteraceae Asteraceae Asteraceae Asteraceae Asteraceae Poaceae	SOLHIS SOLJUN SOLRUG SOLSPE SOLULM SPHINT	native native native native native	3 3 3 5 5 5 4	5 5 0 5 5 0 5	forb forb forb forb forb grass	perennial perennial perennial perennial perennial perennial	early goldenrod rough-leaved goldenrod showy goldenrod elm-leaved goldenrod slender wedgegrass shining

Symphyotrichum								
lateriflorum; aster I.	Asteraceae	SYMLAT	native	2	0	forb	perennial	calico aster
Symphyotrichum	Asteraceae	STIMLAT	nauve	2	0	1010	pererinai	Called aster
urophyllum; aster	Astoropoo	SYMURO	native	2	F	forb	noronnial	arrow looved ester
sagittifolius	Asteraceae			2		forb	perennial	arrow-leaved aster
Taenidia integerrima	Apiaceae	TAEINT	native	8	-		perennial	yellow-pimpernel
Thalictrum dioicum	Ranunculaceae	THADIO	native	6	3	forb	perennial	early meadow-rue
Thalictrum thalictroides;								
anemonella t.	Ranunculaceae	тнатна	native	8	3	forb	perennial	rue-anemone
Thelypteris			nauvo		0	1010	pororina	
noveboracensis	Thelypteridaceae	THENOV	native	5	0	fern	perennial	new york fern
Tilia americana	Malvaceae	TILAME	native	5		tree	perennial	basswood
	Marvaccac		non-	0	0	100	perennai	00000
Torilis inconica	Aniacana	TORJAP	native	0	2	forb	annual	hedge-parsley
Torilis japonica	Apiaceae	TORJAF	nauve	0	3	1010	annuar	neuge-paisiey
Toxicodendron radicans	Anacardiaceae	TOXRAD	native	2	0	vine	perennial	poison-ivy
	Anacardiaceae	TOXICAD	nauve	~	0	VIIIC	perennai	common
Tradescantia ohiensis	Commelinaceae	TRAOHI	native	5	3	forb	perennial	spiderwort
Trillium grandiflorum	Trilliaceae	TRIGRA	native	5		forb	perennial	common trillium
Urtica dioica	Urticaceae	URTDIO	native	1		forb		
	Convallariaceae			5		forb	perennial	stinging nettle
Uvularia grandiflora	Convalianaceae	UVUGRA	native	5	Э	dior	perennial	bellwort
					~			low sweet
Vaccinium angustifolium	Ericaceae	VACANG	native	4		shrub	perennial	blueberry
Vaccinium myrtilloides	Ericaceae	VACMYR	native	4	-3	shrub	perennial	canada blueberry
			non-					
Verbascum thapsus	Scrophulariaceae	VERTHA	native	0		forb	biennial	common mullein
Verbena urticifolia	Verbenaceae	VERURT	native	4	0	forb	perennial	white vervain
			non-					common
Veronica officinalis	Plantaginaceae	VEROOF	native	0	3	forb	perennial	speedwell
	Diantaninggan				~	f e ule		autore as at
Veronicastrum virginicum	Plantaginaceae	VERVIR	native	8	0	forb	perennial	culvers-root
	Adayooooo		n ati ya	~	~		noronnial	maple-leaved
Viburnum acerifolium	Adoxaceae	VIBACE	native	6		shrub	perennial	viburnum
Viburnum lentago	Adoxaceae	VIBLEN	native	4	0	shrub	perennial	nannyberry
Viburnum trilobum; v.								american highbush-
opulus	Adoxaceae	VIBTRI	native	5	2	shrub	perennial	cranberry
Vicia americana		VICAME		5		vine	•	american vetch
	Fabaceae	VICANE	native	5 4		forb	perennial	
Viola pubescens	Violaceae	VIUPUD	native	4	ა	1010	perennial	yellow violet common blue
Viola sororia	Violaceae	VIOSOR	native	1	0	forb	perennial	violet
Vitis aestivalis	Vitaceae	VITAES	native	6		vine	perennial	summer grape
Vitis riparia	Vitaceae	VITRIP	native	3		vine	perennial	river-bank grape
		+	-	+ -+	-		+	3 - 17 -

Saddleback Woodland EC	JID 22052				
08/10/2020					
08/10/2020			 		
	Most of list reflects				
	2019 survey (date				
	not recorded),				
	some 6/18/20				
Other Notes:	survey by Lincoln				
Conservatism-Based					
Metrics:					
Total Mean C:	4.8				
Native Mean C:	5.1				
Total FQI:	44.8				
Native FQI:	44.0				
Adjusted FQI:	49.5				
% C value 0:	5.7		 		
% C value 1-3:	19.5		 		
% C value 4-6:	51.7				
% C value 7-10:	23				
Native Tree Mean C:	4.7				
Native Shrub Mean C:	4				
Native Herbaceous Mean					
C:	5.3				
Species Richness:					
Total Species:	87				
Native Species:	82	94.30%			
Non-native Species:	5	5.70%			
		011 0 / 0			
Species Wetness:					
Mean Wetness:	3.2				
Native Mean Wetness:	3.3				
Native Mean Wethess.	0.0				
Physiognomy Metrics:					
Tree:	11	12.60%			
Shrub:	14	16.10%			
Vine:	1	1.10%			
Forb:	37	42.50%			
Grass:	14	16.10%			
Sedge:	9	10.30%			
Rush:	1	1.10%			
Fern:	0	0%			
Bryophyte:	0	0%			
Duration Metrics:					
Annual:	3	3.40%			
Perennial:	84	96.60%			
Biennial:	0	0%			
Native Annual:	3	3.40%			
Native Perennial:	79	90.80%			
Native Biennial:	0	0%			
	0	070			
Species:					

F						Physiog		
Scientific Name	Family	Acronym	Native?	С	W	nomy	Duration	Common Name
Acer rubrum	Sapindaceae	ACERUB	native	1		tree	perennial	red maple
Actaea pachypoda	Ranunculaceae	ACTPAC	native	7		forb	perennial	dolls-eyes
Agrimonia pubescens	Rosaceae	AGRPUB	native	5		forb	perennial	soft agrimony
Agrostis perennans	Poaceae	AGRPER	native	5		grass	perennial	autumn bent
Agrostis perennans	FUACEAE	AGREER	nauve	5	3	yiass	perenniai	
Amphicarpaea bracteata	Fabaceae	AMPBRA	native	5	0	vine	annual	hog popput
Amphicarpaea bracleata	Fabaceae	AIVIF DRA	nauve	5	0	VIIIE	annuar	hog-peanut
androsaemifolium	Apocynaceae	APOAND	native	3	5	forb	perennial	spreading dogbane
Asclepias exaltata	Apocynaceae	ASCEXA	native	6		forb	perennial	1 0 0
	Аросупасеае	AGOLAA	nauve	0	5	1010	perenniai	annual false
Aureolaria pedicularia	Orobanchaceae	AURPED	native	7	5	forb	annual	foxglove
	Olopanchaceae	AURFED	nauve	/	5		annuar	long-awned wood
Brachyelytrum erectum	Poaceae	BRAERE	native	7	Б	aracc	noronnial	grass
Bromus pubescens	Poaceae	BROPUB	native	5		grass grass	perennial perennial	canada brome
Carex albursina	Cyperaceae	CXALBU	native	5		sedge	perennial	sedge
Carex blanda		CXALBO	native	1		sedge		sedge
Carex cephalophora	Cyperaceae	CXCEPP		3		sedge	perennial	•
Carex grisea; c.	Cyperaceae	CACEFF	native	3	3	seuge	perennial	sedge
amphibola	Curporococo	CXGRIS	notivo	3	0	oodaa	noronnial	aadaa
Carex laxiflora	Cyperaceae	CXLAXF	native	3 8		sedge	perennial	-
	Cyperaceae		native			sedge	perennial	sedge
Carex pensylvanica	Cyperaceae	CXPENS	native	4	Э	sedge	perennial	sedge
		OVDOOL	n otivo		F	aadaa	n e renniel	curly-styled wood
Carex rosea; c. convoluta		CXROSE	native	2		sedge	perennial	sedge
Carex sparganioides	Cyperaceae	CXSPAR	native	5		sedge	perennial	sedge
Carex swanii	Cyperaceae	CXSWAN	native	4		sedge	perennial	sedge
Carya glabra	Juglandaceae	CARGLA	native	5		tree	perennial	pignut hickory
Ceanothus americanus	Rhamnaceae	CEAAME	native	8		shrub	perennial	new jersey tea
Cornus foemina	Cornaceae	CORFOE	native	1		shrub	perennial	gray dogwood
Corylus americana	Betulaceae	CORAMA	native	5	3	shrub	perennial	hazelnut
	Anionan		n otivo		0	fort	n e reneiel	hanaurant
Cryptotaenia canadensis	Apiaceae	CRYCAN	native	2	0	forb	perennial	honewort
Death ania aniasta	Desses	DANODI			_			poverty grass;
Danthonia spicata	Poaceae	DANSPI	native	4	5	grass	perennial	oatgrass
Desmodium glabellum; d.				_	_	الم الم		tials trafail
paniculatum	Fabaceae	DESGLA	native	5	5	forb	perenniai	tick-trefoil
	F abaaaa	DEODAN			~	f a ula		
Desmodium paniculatum	Fabaceae	DESPAN	native	4	3	forb	perennial	panicled tick-trefoil
Desmodium	F abaaaa	DEODOT			_	الم الم		round-leaved tick-
rotundifolium	Fabaceae	DESROT	native	8	5	forb	perennial	trefoil
Disk sy the lives								
Dichanthelium	Deeee		and the second	_	~			
dichotomum; panicum d.	Poaceae	DICDIC	native	7	0	grass	perennial	panic grass
Dichanthelium	Deeeee		n ative	_	~	au a c -	n a sa mula la	
implicatum; panicum i.	Poaceae	DICIMP	native	3	0	grass	perennial	panic grass
Dichanthelium latifolium;	Deserves			_	~			broad-leaved panic
panicum I.	Poaceae	DICLAT	native	5	3	grass	perennial	grass
D'al a di all'								
Dichanthelium	D	DIOCUL		_	~			
oligosanthes; panicum o.	Poaceae	DICOLI	native	5	3	grass	perennial	panic grass
Dichanthelium								
sphaerocarpon; panicum		DIGGEN			-			round-fruited panic
S.	Poaceae	DICSPH	native	5	3	grass	perennial	grass

			non-					
Elaeagnus umbellata	Elaeagnaceae	ELAUMB	native	0	3	shrub	perennial	autumn-olive
Euphorbia corollata	Euphorbiaceae	EUPCOR	native	4		forb	perennial	flowering spurge
Eurybia macrophylla;								010
aster m.	Asteraceae	EURMAC	native	4	5	forb	perennial	big-leaved aster
Festuca subverticillata; f.					•		pererman	long lour ou doto!
obtusa	Poaceae	FESSUB	native	5	3	grass	perennial	nodding fescue
Frangula alnus; rhamnus			non-	-	•	9.000	pererman	ine damig recede
frangula	Rhamnaceae	FRAALN	native	0	0	shrub	perennial	glossy buckthorn
		11001211	nativo		•	0111010	pororinai	globby buokaronn
Galium boreale	Rubiaceae	GALBOR	native	3	0	forb	perennial	northern bedstraw
Galium circaezans	Rubiaceae	GALCIR	native	4		forb	perennial	white wild licorice
		0, 12011	nauvo		•	1010	pororinai	
Galium lanceolatum	Rubiaceae	GALLAN	native	4	5	forb	perennial	yellow wild licorice
Galium pilosum	Rubiaceae	GALPIL	native	6		forb	perennial	,
Gaylussacia baccata	Ericaceae	GAYBAC	native	7		shrub	perennial	,
Geranium maculatum	Geraniaceae	GERMAC	native	4		forb	perennial	wild geranium
	Ocramaccae	OLIVIAO	nauve		0	1010	pererinai	woodland
Helianthus divaricatus	Asteraceae	HELDIV	native	5	5	forb	perennial	sunflower
	Asteraceae	TILLDIV	nauve	5	5	1010	pererinai	round-lobed
Honotico omoricono	Ranunculaceae	HEPAME	native	6	Б	forb	perennial	hepatica
Hepatica americana	Kanunculaceae	TIEFAIVIE	nauve	0	5	1010	pererinai	nepalica
								clustered-leaved
Hylodesmum glutinosum;	Tabaaaaa		n otivo	-	F	forth	n ara a nial	
desmodium g.	Fabaceae	HYLGLU	native	5	Э	forb	perennial	tick-trefoil
Hylodesmum nudiflorum;	F . I			-	_	6 1		
desmodium n.	Fabaceae	HYLNUD	native	7		forb	perennial	naked tick-trefoil
Krigia biflora	Asteraceae	KRIBIF	native	5	3	forb	perennial	false dandelion
	0		non-		~			
Ligustrum vulgare	Oleaceae	LIGVUL	native	0	3	shrub	perennial	common privet
					~			
Linum virginianum	Linaceae	LINVIR	native	9		forb	perennial	slender yellow flax
Liriodendron tulipifera	Magnoliaceae	LIRTUL	native	9	3	tree	perennial	
			non-		-			morrow
Lonicera morrowii	Caprifoliaceae	LONMOR	native	0	3	shrub	perennial	honeysuckle
								common wood
Luzula multiflora	Juncaceae	LUZMUL	native	5	3	rush	perennial	rush
								lance-leaved
Lysimachia lanceolata	Myrsinaceae	LYSLAN	native	9	0	forb	perennial	loosestrife
								four-leaved
Lysimachia quadrifolia	Myrsinaceae	LYSQUL	native	8	3	forb	perennial	loosestrife
Maianthemum								
racemosum; smilacina r.	Convallariaceae	MAIRAC	native	5	3	forb	perennial	false spikenard
Muhlenbergia tenuiflora	Poaceae	MUHTEN	native	8	5	grass	perennial	slender satin grass
						-		smooth sweet-
Osmorhiza longistylis	Apiaceae	OSMLON	native	3	3	forb	perennial	cicely
	1							ironwood; hop-
Ostrya virginiana	Betulaceae	OSTVIR	native	5	3	tree	perennial	hornbeam
, , ,					-	-		tall forked
Paronychia canadensis	Caryophyllaceae	PARCAN	native	8	5	forb	annual	chickweed
Piptochaetium					-			
avenaceum; stipa a.	Poaceae	PIPAVE	native	10	3	grass	perennial	black oatgrass
s. shacean, oipu u	. 540040		1101170	10	0	3.000	p or or and	2.aon outgrado

								woodland
Poa sylvestris	Poaceae	POASYL	native	8	0	grass	perennial	bluegrass
Podophyllum peltatum	Berberidaceae	PODPEL	native	3	3	forb	perennial	may-apple
								downy solomon
Polygonatum pubescens	Convallariaceae	POLPUB	native	5	5	forb	perennial	seal
Populus grandidentata	Salicaceae	POPGRA	native	4	3	tree	perennial	big-tooth aspen
Potentilla simplex	Rosaceae	POTSIM	native	2	3	forb	perennial	old-field cinquefoil
Prunus serotina	Rosaceae	PRUSER	native	2	3	tree	perennial	wild black cherry
Quercus alba	Fagaceae	QUEALB	native	5	3	tree	perennial	white oak
Quercus rubra	Fagaceae	QUERUB	native	5	3	tree	perennial	red oak
Quercus velutina	Fagaceae	QUEVEL	native	6	5	tree	perennial	black oak
			non-					
Rosa multiflora	Rosaceae	ROSMUL	native	0	3	shrub	perennial	multiflora rose
								common
Rubus allegheniensis	Rosaceae	RUBALL	native	1		shrub	perennial	blackberry
Rubus occidentalis	Rosaceae	RUBOCC	native	1	5	shrub	perennial	black raspberry
Sambucus racemosa	Adoxaceae	SAMRAC	native	3		shrub	perennial	red-berried elder
Sassafras albidum	Lauraceae	SASALB	native	5		tree	perennial	sassafras
Scrophularia lanceolata	Scrophulariaceae	SCRLAN	native	5	3	forb	perennial	early figwort
								upright carrion-
Smilax ecirrata	Smilacaceae	SMIECI	native	6	5	forb	perennial	flower
								bluestem
Solidago caesia	Asteraceae	SOLCAE	native	6	3	forb	perennial	goldenrod
								shining
Sphenopholis nitida	Poaceae	SPHNIT	native	8	5	grass	perennial	wedgegrass
Symphyotrichum								prairie heart-
oolentangiense; aster o.	Asteraceae	SYMOOL	native	4	5	forb	perennial	leaved aster
Thalictrum thalictroides;								
anemonella t.	Ranunculaceae	THATHA	native	8		forb	perennial	rue-anemone
Tilia americana	Malvaceae	TILAME	native	5	3	tree	perennial	basswood
								common
Tradescantia ohiensis	Commelinaceae	TRAOHI	native	5	3	forb	perennial	spiderwort
								low sweet
Vaccinium angustifolium	Ericaceae	VACANG	native	4	3	shrub	perennial	blueberry
								maple-leaved
Viburnum acerifolium	Adoxaceae	VIBACE	native	6		shrub	perennial	viburnum
Viola pedata	Violaceae	VIOPET	native	9	5	forb	perennial	birdfoot violet

Range 13 Barrens EOID 2	3951							
06/12/2020								
00/12/2020		<u> </u>						
Other Neter	Alea Crate a rue an							
Other Notes:	Also Crataegus sp.							
Conservatism-Based								
Metrics:								
Total Mean C:	4.2							
Native Mean C:	4.7							
Total FQI:	36.1							
Native FQI:	38.5							
Adjusted FQI:	44.7							
% C value 0:	9.5							
% C value 1-3:	29.7							
% C value 4-6:	36.5							
% C value 7-10:	24.3							
Native Tree Mean C:	4.4	<u> </u>						
Native Shrub Mean C:	3.9							
Native Herbaceous Mean	0.0							
C:	4.8							
U.	4.0							
Species Dishpass								
Species Richness:	74							
Total Species:	74							
Native Species:	67	90.50%						
Non-native Species:	7	9.50%						
Species Wetness:								
Mean Wetness:	3.5							
Native Mean Wetness:	3.5							
Physiognomy Metrics:								
Tree:	8	10.80%						
Shrub:	13	17.60%						
Vine:	0	0%						
Forb:	29	39.20%						
Grass:	15	20.30%						
Sedge:	8	10.80%						
Rush:	0	1.40%						
Fern:	0	0%						
Bryophyte:	0	0%						
Duration Metrics:	-	•••						
Annual:	0	0%						
Perennial:	70	94.60%						
Biennial:	4	5.40%						
Native Annual:	0	0%						
Native Perennial:	64	86.50%						
Native Biennial:	3	4.10%						
Species:								
						Physiog		
Scientific Name	Family	Acronym	Native?	С	W	nomy	Duration	Common Name
Acer rubrum	Sapindaceae	ACERUB	native	1		tree	perennial	red maple
Achillea millefolium	Asteraceae	ACHMIL	native	. 1		forb	perennial	yarrow
					0		r of official	,

Agrostis scabra; a.	1							
hyemalis	Poaceae	AGRSCA	native	4	0	grass	perennial	ticklegrass
Amorpha canescens	Fabaceae	AMOCAN	native	8		shrub	perennial	lead-plant
Antennaria neglecta	Asteraceae	ANTNEG	native	3		forb	perennial	cats foot
	Asteraceae	ANTINEO	nauve	5	0	1010	perenniai	
Antennaria parlinii	Asteraceae	ANTPAL	native	2	5	forb	perennial	smooth pussytoes
Asclepias tuberosa	Apocynaceae	ASCTUB	native	5		forb	perennial	butterfly-weed
Asclepias viridiflora	Apocynaceae	ASCVIR	native	8		forb	perennial	green milkweed
	Лросупасеае	AGOVIN	non-	0	5		perenniai	green mikweed
Berberis thunbergii	Berberidaceae	BERTHU	native	0	3	shrub	perennial	japanese barberry
	Derbendabede	DEIXING	nauvo		0	Shirdb	perennia	long-awned wood
Brachyelytrum erectum	Poaceae	BRAERE	native	7	5	grass	perennial	grass
Carex cephalophora	Cyperaceae	CXCEPP	native	3		sedge	perennial	sedge
Carex gracillima	Cyperaceae	CXGRAA	native	4		sedge	perennial	sedge
Carex laxiculmis	Cyperaceae	CXLAXC	native	8		sedge	perennial	sedge
Carex muehlenbergii	Cyperaceae	CXMUEH	native	7		sedge	perennial	sedge
Carex pensylvanica	Cyperaceae	CXPENS	native	4		sedge	perennial	sedge
	Сурегасеае	CAPENS	nauve	4	5	seuge	perenniai	curly-styled wood
Corox roood: a convoluta	Cuparagaga	CYBOSE	notivo	2	5	oodao	noronnial	
Carex rosea; c. convoluta Carex swanii		CXROSE	native	2		sedge	perennial	sedge
	Cyperaceae	CXSWAN	native	4	3	sedge	perennial	sedge
Carex tonsa; c.	0	OVTONO		_	_			
rugosperma	Cyperaceae	CXTONS	native	5		sedge	perennial	sedge
Carya glabra	Juglandaceae	CARGLA	native	5		tree	perennial	pignut hickory
Ceanothus americanus	Rhamnaceae	CEAAME	native	8	5	shrub	perennial	new jersey tea
Centaurea stoebe; c.			non-	~	_			
maculosa	Asteraceae	CENSTO	native	0	5	forb	biennial	spotted knapweed
				~	~			
Cornus florida	Cornaceae	CORFLO	native	8		tree	perennial	flowering dogwood
Corylus americana	Betulaceae	CORAMA	native	5	3	shrub	perennial	hazelnut
	_				_			poverty grass;
Danthonia spicata	Poaceae	DANSPI	native	4	5	grass	perennial	oatgrass
Desmodium					_			small-leaved tick-
marilandicum	Fabaceae	DESMAR	native	7	5	forb	perennial	trefoil
			_		_			
Desmodium paniculatum	Fabaceae	DESPAN	native	4	3	forb	perennial	panicled tick-trefoil
Desmodium								round-leaved tick-
rotundifolium	Fabaceae	DESROT	native	8	5	forb	perennial	trefoil
Dichanthelium								
depauperatum; panicum								
d.	Poaceae	DICDEP	native	4	5	grass	perennial	panic grass
Dichanthelium								
dichotomum; panicum d.	Poaceae	DICDIC	native	7	0	grass	perennial	panic grass
Dichanthelium								
implicatum; panicum i.	Poaceae	DICIMP	native	3	0	grass	perennial	panic grass
Dichanthelium								
oligosanthes; panicum o.	Poaceae	DICOLI	native	5	3	grass	perennial	panic grass
Dichanthelium								
sphaerocarpon; panicum								round-fruited panic
S.	Poaceae	DICSPH	native	5	3	grass	perennial	grass
			non-					
Elaeagnus umbellata	Elaeagnaceae	ELAUMB	native	0	3	shrub	perennial	autumn-olive
Elymus hystrix; hystrix	-							
patula	Poaceae	ELYHYS	native	5	3	grass	perennial	bottlebrush grass
patula	roaceae	ELTHYS	native	5	3	grass	perennial	bottlebrush grass

Fundardia aarallata	Funharbiagaaa		notivo	4	F	forb	noronnial	flowering onurge
Euphorbia corollata	Euphorbiaceae	EUPCOR	native	4	5	forb	perennial	flowering spurge
Festuca subverticillata; f.	Deserves	FEOOLID		_	0			a a dalla a fa a ava
obtusa	Poaceae	FESSUB	native	5	3	grass	perennial	nodding fescue
Fragaria virginiana	Rosaceae	FRAVIR	native	2		forb	perennial	wild strawberry
Galium pilosum	Rubiaceae	GALPIL	native	6		forb	perennial	hairy bedstraw
Hieracium gronovii	Asteraceae	HIEGRO	native	5	5	forb	perennial	hairy hawkweed
Hylodesmum nudiflorum;	F abaaaa			-	-	f a ula		a also al tinto trafa il
desmodium n.	Fabaceae	HYLNUD	native	7		forb	perennial	naked tick-trefoil
Juncus tenuis	Juncaceae	JUNTEN	native	1		rush	perennial	path rush
Juniperus virginiana	Cupressaceae	JUNVIR	native	3		tree	perennial	red-cedar
Lactuca canadensis	Asteraceae	LACCAN	native	2	3	forb	biennial	tall lettuce
				_	~			round-headed
Lespedeza capitata	Fabaceae	LESCAP	native	5		forb	perennial	bush-clover
Lespedeza hirta	Fabaceae	LESHIR	native	7	5	forb	perennial	hairy bush-clover
Lespedeza violacea; I.		. = 0. // 0			_			
intermedia	Fabaceae	LESVIO	native	7	5	forb	perennial	bush-clover
L'atria anno 1	A			4	_	f a ula		an an blaning star
Liatris aspera	Asteraceae	LIAASP	native	4	5	forb	perennial	rough blazing-star
			non-		~			morrow
Lonicera morrowii	Caprifoliaceae	LONMOR	native	0		shrub	perennial	honeysuckle
Lupinus perennis	Fabaceae	LUPPER	native	7	5	forb	perennial	wild lupine
								lance-leaved
Lysimachia lanceolata	Myrsinaceae	LYSLAN	native	9	0	forb	perennial	loosestrife
					_			
Muhlenbergia tenuiflora	Poaceae	MUHTEN	native	8	5	grass	perennial	slender satin grass
Piptochaetium								
avenaceum; stipa a.	Poaceae	PIPAVE	native	10	3	grass	perennial	black oatgrass
_			non-					
Poa compressa	Poaceae	POACOM	native	0	3	grass	perennial	canada bluegrass
			non-					kentucky
Poa pratensis	Poaceae	POAPRA	native	0	3	grass	perennial	bluegrass
Prunus serotina	Rosaceae	PRUSER	native	2		tree	perennial	wild black cherry
Quercus alba	Fagaceae	QUEALB	native	5		tree	perennial	white oak
Quercus velutina	Fagaceae	QUEVEL	native	6		tree	perennial	black oak
Rhus copallina	Anacardiaceae	RHUCOP	native	3		shrub	perennial	winged sumac
Rosa carolina	Rosaceae	ROSCAR	native	4	3	shrub	perennial	pasture rose
			non-					
Rosa multiflora	Rosaceae	ROSMUL	native	0	3	shrub	perennial	multiflora rose
								common
Rubus allegheniensis	Rosaceae	RUBALL	native	1	3	shrub	perennial	blackberry
Rubus flagellaris	Rosaceae	RUBFLA	native	1		shrub	perennial	northern dewberry
Rubus pensilvanicus	Rosaceae	RUBPEN	native	2		shrub	perennial	dewberry
Sanicula canadensis	Apiaceae	SANCAS	native	8		forb	biennial	black snakeroot
Sassafras albidum	Lauraceae	SASALB	native	5	3	tree	perennial	sassafras
Schizachyrium								
scoparium; andropogon								
S	Poaceae	SCHSCO	native	5		grass	perennial	little bluestem
Solidago altissima	Asteraceae	SOLALT	native	1	3	forb	perennial	tall goldenrod
Solidago juncea	Asteraceae	SOLJUN	native	3	5	forb	perennial	early goldenrod
			1					
Solidago nemoralis	Asteraceae	SOLNEM	native	2	5	forb	perennial	old-field goldenrod
Solidago nemoralis	Asteraceae	SOLNEM	native	2	5	forb	perennial	old-field goldenrod rough-leaved

Solidago speciosa	Asteraceae	SOLSPE	native	5	5	forb	perennial	showy goldenrod
Turritis glabra; arabis g.	Brassicaceae	TURGLA	native	3	5	forb	biennial	tower mustard
Vernonia missurica	Asteraceae	VERMIS	native	4	0	forb	perennial	missouri ironweed
Zanthoxylum								
americanum	Rutaceae	ZANAME	native	3	3	shrub	perennial	prickly-ash