The Grand Valley Ledger

Volume 9, Issue 14

Serving Lowell Area

February 20, 1985

Lowell Chamber of Commerce sets promotions schedule

Several members of the Low- merce's retail division met Tuesell Area Chamber of Com- day morning to put together a



DID YOU KNOW?

Science Olympiad has been organized to provide opportunitites for students to broaden their academic skills. It is being promoted nationally, but is particularly well received in Michigan. From its inception one year ago, it has grown from 600 students to 1500.

Science Olympiad is a competition based on contemporary game formats, such as "Password", "Name That Element", and "Science Trivia". Teams of fifteen students compete in several 'events' which cover many aspects of science: geology, astronomy, biology, chemistry, physics and metric measurement.

Teams selected by LMS teachers will represent our school on March 16, at the Regional Tournament, held at Grand Valley State College. A student's selection is based on their performance during preliminary contests held at the Middle School. If the team performs events during the year. Retail Division Chairman, Duane Lambert said that all the special events were penciled in on a calendar. The first event is the Spring 20% Off Night held by many participating downtown merchants. The sale is slated for Wednesday, March 25. The spring sidewalk sale is scheduled for Thursday, Friday, and Saturday, April 25, 26, and 27. The Commerce and the retailers agreed to put together some type of promotion in conjunction with the WCUZ/Budweiser Showboat Benefit over the Memorial Day weekend. The Fall Sidewalk sales was scheduled for Thursday, Friday, and Saturday, August 1, 2, and 3. The Fall 20% Off Night was penciled in for Wednesday, November 30. The annual Santa Claus parade is slated for Saturday, November 30. This parade has always been the first Saturday in December in the past, but that tradition would be a good project for the Chamber to undertake. Patton pointed out that there are three very good municipal parking lots, and if business owners and their employees would always make it a point to park to the rear of these lots, then more spaces closer to the businesses would open for customers.

now boasts 52 paid members. ships. Dues are just \$50.00 per year and are payable to Chuck Myers,c/o State Savings Bank, P.O. Box 58, Lowell, MI, 49331. All businesses; retail, commercial, industrial, and professional are encouraged to join now. Patton said the present membership represents a "good mix" of busines-Patton pointed out that the ses, and he is "very encouraged"

schedule of Chamber sponsored their neighbor's business would newly re-organized Chamber by the number of paid member-

Patton doffed his cap to the city, commending the Department of Public Works for their quick response to clearing snow banks from Main Street. Last week's snow storm required lots of overtime from the snow plow crews, but they got around this week to remove much of the piled white stuff.

4th of July Parade will again be sponsored by the Chamber of Last chance for LAAC play





well at Regionals, it may then participate in the State Finals at Lansing, and perhaps go on to the National Tournament later this year. This information has been supplied by the Lowell Citizens for Education.

KENT SKILLS CENTER INFORMATIONAL MEETING

Lowell High School sophomores and juniors along with their parents are invited to attend an informational meeting about the Kent Skills Center. The meeting will be held in the K-Quad of the Lowell High School on Wednesday, February 20 (tonite) at 7:00 P.M. The meeting will cover the programs available for the 1985-86 school year. This is an important meeting, and the first step in the application process for attending the Kent Skills Center.

FREESTYLE WRESTLING PRACTICE BEGINS

The Lowell Freestyle Wrestling Club will start parcticing every Tuesday and Wednesday evening beginning Tuesday, February 26 at 6:30 P.M. The practices will be held in the Lowell High School wrestling room. "Kids" class for age 5 through 14 and "Schoolboy" class age 15 and 16 sign-ups are also scheduled for the 26th. A parent's meeting is slated for Thursday, February 28 at 6:30 in the High School. Parents are asked to please bring birth certificates for signups. Further information can be obtained by calling 897-9085 after 6:00 P.M.

OFF THE BLOTTER

Julie Thomas, 20, of Lowell was involved in a property damage accident Monday, February 11 on M-21 at Valley Vista Drive. Thomas failed to yeild the right of way to a car driven by David Wilcox, 84, also of Lowell.

A truck driven by Larry North, 23, of Wyandotte, Michigan struck a utility pole on the corner of Avery and Grove Street. The accident occurred Wednesday afternoon, February 13, as North attempted to turn the corner.

Frederick Hardesty, 43, of Marne and Carl Price, 47, of Rockford collided in a property damage accident, Tuesday, February 12 at Main and West Streets.

Michael Ketchum, 18, of Lowell backed into a parked vehicle on Foreman near Beech Street, Friday, February 1. The parked car was owned by William and Gladys Hurt of Lowell. There were no injuries reported.

Rick Fonger, 38, of Lowell was injured Friday, February 15, when the car he was driving struck a car that was being towed by a wrecker at Main and Center Streets. The driver of the wrecker, Jeffrey Wolfe, 20, of Lowell was not injured.

A car driven by David Gerst Jr., 27, of Grand Rapids, struck the rear of a stopped vehicle on N. Hudson Street near Elm Street, Friday evening, February 15. A 16 year old Lowell youth was injured in the accident as she was exiting the stopped vehicle at the time of impact.

No injuries were reported in an accident which involved Suzanne Beute, 39, of Belding and Gary Timmermans 40, of Jenison. The accident occurred on Riverside Dr. and Hunt Street, Friday Febreuary 15.

Jeffery Lovett, 20, of Lowell, was cited by Lowell Officers, to appear in 63rd District Court at a later date on charges of possession of alcohol by a minor (under age 21).

have pushed the event all the way back to December 7 on the 1985 calendar. The retailers decided it would be better to move it up to the last Saturday in November.

The retailers also discussed the idea of sponsoring a food booth or hot dog and coke stand at such functions as the sidewalk sales and other events. They felt that the booth would create an additional draw to the downtown and generate some operating revenue for the Chamber coffers.

Another topic of discussion at Tuesday's meeting concerned an attempt to unify downtown shopping hours and establishing an evening when at least 75% of the merchants would be open. Wednesday evening seems to be the best bet as the car dealers and their service departments are open that evening. Lambert said he would pursue the idea.

The Lowell Chamber of Commerce phone was always located at, and answered by the staff at "That Special Place". Since that business closed last month, the phone has been relocated to an office in the old Sortex Building now occupied by The Lowell Area Arts Council. The phone is answered as "Lowell Chamber of Commerce and Lowell Area Arts Council". A part time employee and volunteers aided by an answering machine field the various calls that are received. Chamber of Commerce President Jerry Patton explained that the Chamber intends to work in cooperation with Arts Council to keep a staffed office and phone at the new headquarters for the Arts Council. Patton said that details have yet to be worked out, but he opportunity for such an office is very positive.

The issue of parking, a constant concern for downtown retailers, was discussed at Tuesday's meeting. Most retailers agreed that present parking is probably sufficient at most times, but a continuous program of making employers and their as not to hinder their business or rabies. If your dog is unsexed, Street, Lowell,

Jim Marron, George Dey, Tony Stencel and Jim White discuss the strange happenings on the Island.

weather, the Lowell Area Arts weekend's performances. Council winter play drew large audiences, especially the Friday ruary 21 are available at the door and Saturday night performances. This year's play, "Ten Little Indians", was warmly re- Tickets for Friday and Saturday

Despite last week's terrible ticket sales are brisk for this

Tickets for Thursday, Feband are priced at \$3.00 (senior citizens and students \$2.00). ceived by the audiences, and are \$4.00 and must be purchased

in advance. Box office phone numbers are 897-8421 and 897-7532. We are told that there is still an ample quanitity of reserved seats available for both Friday and Saturday.

people of the area. Suggestions

on the best way to use these

funds are needed. Any group or

organization with a suggestion

for these funds are asked to send

a written request, with detailed

information to: The Lowell Area

Jaycees Needs Committee, P.O.

Box 245, Lowell, 49331. Re-

quests must be received no later

than March 1, 1985.

Photo by Kevin Jung

Jaycees share in \$10,000 event

December saw the Lowell such causes as Special Olym-Area Jaycees most successful pics, Burns, Ronald McDonald project ever. Over 10,000 dol- House, M.S., New Dawn Day lars were raised at a concert Care, and pay off of the 1984 featuring the Osborn Bros., a July Fourth Fireworks. The repopular Bluegrass band. The people of the area were very re- \$5,000 has been allocated to stay ceptive and made it possible for in Lowell or the Lowell Area. hundreds of handicapped and elderly to see the concert at no cost

Funds have been distributed to tee is asking for the help of the

licenses this month Kenew you dog

mainder of the money, over

The Jaycees have established

a needs committee to investigate

needs in the area. This commit-

like to get through as quickly as spayed or neutered. If you rethis month. That's renewing nal, it will be returned. their dog license.

Every dog in the county over dog licenses: six months old must be licensed, and the deadline is March first. You can buy your dog license in 1C ENLARGEMENT SALE! Office or at the Animal Shelter. 6448, Grand Rapids, MI 49506.

February is a month most of us you need proof it has been possible. But, dog owners in quest your license by mail, you Kent county have an important may send photo-copies of these Fe responsibility that must be met certificates. If you send the origi-

Here is the fee schedule for

person at any city or township Buy 1 5X7 or 8X10 enlargehall, at the County Treasurer's ment and get the second for just a penny! (2 - 8X10's for An even easier way to license \$4.00, 2 - 5X7's for \$2.00) your pet is by mail at P.O. Box Offer good until Feb. 28th. (8X10's from disc and 110 When you buy your license, negatives are not available at you must provide proof that the this price) Modern Mini-Lab employees aware of parking so dog has been vaccinated against & Camera, 106 W. Main

	Owne	r 62 years
	Owne	or older
Make dog	\$8.00	\$4.00
Female	8.00	4.00
Unsexed	4.00	2.00

A \$5.00 late fee is charged for missing the March first deadline So, avoid extra expense and the last minute rush. get your dog license now!

PRECISION & FASHION HAIRSTYLING - For both men and women. Man's World Hairstyling. Phone 897-8102. Appointments not always needed at Vanity Hair Fashions, Open six days Lowell, 897-7506.



The Ledger's criteria for run- William D. Anderson of Grand both of Middleville; sister, Crys- Mt. Calvary Cemetery. Mr. OVERWAY-Mrs. Edna Over- Roberts of Grand Rapids, Mrs. from the Grand Rapids Press great-grandchildren; many also 15 grandchildren and nine Mortuary. obituaries that contain de- nieces and nephews. Funeral great-grandchildren. The Funwould be of interest to our Bible Church officiated. Inter- O'Brien-Gerst Funeral Home, preceded in death by a son readers, but is not listed in the ment Findlay Cemetery. Ar- Cascade. Press, please give us a call at rangements by Roth-Gerst Fun-897-9261. There is no charge eral Home, Lowell. for obituary notices in the Ledger.

letta) Grove of Greenville, Br. (Orpha) Dundas, Elmer Dundas St. Mary's Church. Interment

BARONE - Viola M. Barone, Rapids, passed away Wednes- Nachazel of Lowell; daughter- law, Mrs. Chester Fortuin, Cre-ANDERSON - George E. An- Dr., Alto, passed away Friday. operated the Hi-Lo Electric Co. of Ada; nine grandchildren and Memorial Service was held at aged 84, of North Shore Dr., away February 14. He is sur- (Shirley) Beamesderfer of Hiaeshutter of Grand Rapids, fered Monday at St. Mary's children. Fred L. of Mt. Pleas- lile of Alto, Mr. Frank Meulen- ter of Ada; nine grandchildren, Moran Celebrant. Interment St. ant, Eugena and Elva of Saranac, berg of Lake Okechobee, FL, eleven great-grandchildren; Patrick's Cemetery, Parnell, Ar-Camphill, PA, Mrs. Robert (Ar- Athens, AL; brothers, Lloyd eral Mass was offered Monday at eral Home, Lowell.

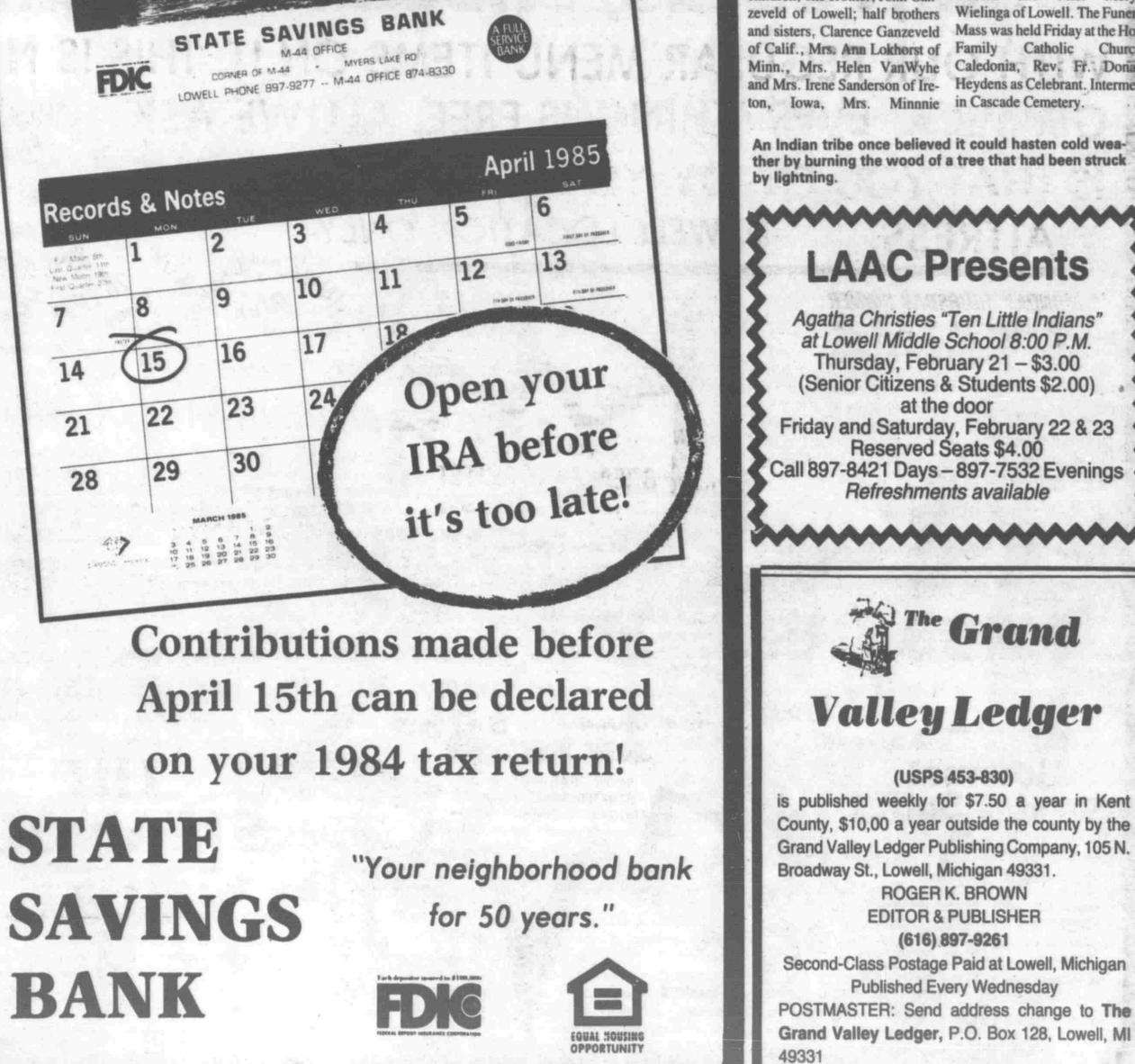
Obituaries

Hiaeshutter, aged 85, of Grand Lowell; sister, Mrs. Ellen grandchildren; and a sister-in- Cemetery.

Robert. He is survived by his wife, Carole; son and daughter-HIAESHUTTER - Edward J. in-law, Patrick and Marlene of

61, beloved husband and father. tives and friends. Services in- Park Cemetery. cluding Committal was held Fri-Memorial Park.

1985 and went to be with her ton, Iowa, Mrs.



ning obituary notices is to glean Rapids; 14 grandchildren; six tal Lancaster of Wyoming, MI; Hiaeshutter reposes at the Alt way, aged 82, a former resident Gertrude Dielman of Cedar of Michigan, passed away in Springs; brothers and sisters-in-Willston, FL, February 4, 1985. law, Edwar and Jeanette Dekker, ceased persons or relatives of Services were Saturday at the eral Services were held Monday MC CORMICK - James She is survived by her husband. Albert and Alice Dekker, Mrs. the deceased from Lowell, Roth-Gerst Funeral Home, 305 at St. Michael'a Episcopal McCormick, aged 80, of 150 Albert; two daughters, Mrs. Ger- Ida VanLaar, Mrs. Mildred De-Ada, Saranac and Alto, Should N. Hudson, Lowell. Rev. Church, Fr. Thomas Atamian of- Center Street, Lowell, passed rit (Mary) VanderMark of Low- kker, Clara and Howard Vanderyou know of an obituary that Ronald Tuinstra of South Boston ficiated. Arrangements by away February 14, 1985. He was ell, Mrs. Bruce (Ruth) Christen- Laan all of the Grand Rapids sen of Wyoming; two sons, Wil- area. Funeral Services were held liam Overway of Memphis, TN Friday at the DeVries Funeral and John Overway at home: ten Home. Rev. Calvin Bolt officiatgrandchildren, seven great- ing. Interment Woodlawn

aged 80, of 6725 Campau Lake day. Mr. Hiaeshutter owned and in-law, Mrs. Cleone McCormick mation has taken place and a LOWRY - O. William Lowry, derson, aged 73, of 5010 Grand She is survived by her husband, since 1982. He is survived by his five great-grandchildren. The DeVries Funeral Home, Rev. Holland, formerly of Grand Rap-River Ave., Saranac, passed Marion; children, Mrs. Richard family, Edward W. and Mary Mass of Christian Burial was of- Philip Carpenter officiating. - ids, died Tuesday, February 12, 1985 at his home. Surviving are vived by his wife, Beatrice; his Marne, Mrs. Jack (Naomi) Be- James B. and Patricia Hiaeshut- Church, Lowell, Msgr. James P. BAIRD - Moses N. Baird, aged his son, O. William Lowry Jr. of passed away unexpectedly Mon- (Ann) Swain of East Grand Rap-Mrs. Ralph (Barbara) Gillette of Mr. Michael (Lois) Barone of many nieces and nephews. Fun- rangements by Roth-Gerst Fun- day afternoon, February 11, ids; 10 grandchildren; one great-1985 at Blodgett Memorial Med- granddaugher, brother, Oliver ical Center, Surviving are his Lowry M.D. of St. Louis, MO; wife, Avis (DeRoos) of one sister, Mrs. James (Louise) Rockford; his children, Linda Thompson of Grand Rapids, Mr. and Steve Bronkar of Jenison. Lowry was the co-founder of Louise and Cal Kamphuis of Charles R. Sligh Furniture Co. in Lowell, Mary and Jack Looman Holland and founder of Kandu of Grand Rapids, Sandy and Ron Industries of Holland Funeral Smith of Detroit; a step-daugh- services were held Friday at St. ter, Ruth Long of Kentwood; a Marks Episcopal Church. The step-son, Bill Hoffert of Hast- Rev. Joseph Howell officiating. ings; 13 grandchildren; other rel- Interment Graceland Memorial

> day at the Zaagman Memorial ORLOP (Caledonia) - Mr. Chapel, Mr. Bill Varnell of- Kenneth W. Orlop, aged 79, a ficiating. Interment Rosedale retired Cascade Township farmer, passed away suddenly Tuesday afternoon, February 12, DEKKER - Mrs. Jennie De- 1985 at his home. He is survived kker, aged 82, passed away by his wife, Winifred M. Orlop; Monday evening, February 11, three sons, Jack and Janice Orlop of Middleville, Donald and Jean Lord. She is survived by her chil- Barnoski of Alto, Willis and Ardren, John and Marilyn Dekker deth Barnoski of Grand Rapids: of Denver, CO, Albert and Fr- eight grandchildren, nine greatances Dekker of Jenison: ten grandchildren; two sisters, Mrs. grandchildren, ten great-gran- Conrad (Mary) Lass of Lake children; one brother, John Gan- Odessa and Mrs. Mervle zeveld of Lowell; half brothers Wielinga of Lowell. The Funeral nd sisters, Clarence Ganzeveld Mass was held Friday at the Hol Catholic Church Mrs. Helen VanWyhe Caledonia, Rev. Fr. Donal Minnnie in Cascade Cemetery.

The Grand

s published weekly for \$7.50 a year in Kent ROGER K. BROWN

GRAND

OPENINI

WEST MICHIGAN FOR MAKING THE STEAK OUTS A SMASHING SUCCESS. WE ARE OFFERING A

Wed., Feb. 20, 11:30am - 7:30pm WITH OUR REGULAR MENU ITEMS ON IT. THIS IS NO GIMMICK, EVERYTHING IS FREE. ALL WE ASK IS THAT YOU ENJOY YOURSELF AND TIP THE -LOWELL LOCATION ONLY-WAITRESS.

MONDAY-THURSDAY DINNER Dinner Served 5:00pm till 7:30pm All Entrees include: Baked Potato or Rice Pilaf, Loaf of Bread & Salad Bar. SATURDAY **BREAKFAST BUFFET:** •10 oz. Prime Rib 8:00am thru 12:00noon •8 oz. Stuffed Sole Grand Opening \$749 Reg. •Sweet & Sour Shrimp .eventellinitativa. \$3.49 Special Price... YOUR CHOICE ... Kids under Age 10......99¢ \$ 195 SATURDAY SEAFOOD BUFFET: 5:00pm thru 9:00pm • Reg. \$9.95 Grand Opening \$695 INTRODUCING ... Special Price... Gourmet STUFFED SOLE. SCALLOPS. WILLING MULLING **Sunday Buffet** LEGS. ORANGE ROUGHY AND MANY MORE 10:30am - 3:00pn Barbecue Beef Ribs French Toast Burgundy Beef Tip Scrambled Eggs over noodles Ş**C**95 Sausage -Roast Beef ·Mashed Potetoes & Gravy Cheese Cake Chicken Cordon Bleu 16 - 6 oz. Pork Dressing **Chicken Kiev** Barbecue Pork Ribs Porketts Roast Per Case. ALL YOU CAN EAT ALSO OTHER SPECIALS ► STOP IN & SEE US AT EITHER OF OUR LOCATIONS ... LOWELL & IONIA



In the Service.



Larry W. Ranburger

Larry W. Ranburger, a 1980 of the quarter for the 357th Tacti-Lowell High School graduate cal Fighter Training Squadron at was recently promoted to Senior Davis-Monthan Air Force Base, Airman. Ranburger is serving Ariz.

with the U.S. Air Force in the The competition was based on Evangelist will be Dr. Quinton J. 27531.

Mrs. Larry Ranburger of 195 ments. Valley Vista Drive, Lowell. The Johnson is an administration Ranburgers received a con- specialist. gratulatory letter for Larry's He is a 1979 graduate of Lowcommanding officer stating that ell High School, Mich. his promotion stemmed from his devotion to duty and contribution to the Air Force.

Airman 1st Class Stewart F. Johnson, son of John A, and Charlene J. Butler of 9140 Bailey Drive, Ada, Mich., has been named outstanding airman

HOT LUNCH MENU WEEK OF FEBRUARY 25, 1985

MONDAY

Fruit Juice, Pizza w/meat and cheese, salad or veggie or carrot sticks, fruit or pudding or jello, milk. TUESDAY

Cheeseburgers or tuna salad sandwiches, tossed salad w/dressing, mixed veggies or beets, assorted fruits, bars or cookies, milk.

WEDNESDAY

Swiss steak or chopped steak, whipped potatoes or rice and gravy, buttered green beans or carrots, bread or rolls and p-nut butter, jello w/whip or fruit, milk. THURSDAY

Ravioli or cooks choice, garden salad, french bread, choice of fresh or canned fruit, milk. FRIDAY

Fishwiches or hot cheese sandwiches, potato chips and pickles, soup or salad or baked beans, chilled fruit or pudding, cookies or bars, milk.

Price of lunches to students includes milk. Elementary 75¢, Middle and Senior High 80¢.

440th Aircraft Generation job knowledge, significant self-Squadron (TAC), Seymour improvement, leadership qual-Johnson Air Force Base, NC ities, ability to be an articulate and positive spokesman for the Larry is the son of Mr. and Air Force and other accomplish- of the radio broadcast "Your

Keim/Schultz united in marriage



Mr. and Mrs. Randal Schultz

8, 1984 at 3:30 P.M. at the Frist monies. Church of the Nazarene, Flint, Diana is the daughter of Mrs. Michigan with Pastor Larry Marilyn Nickless and the late Fouts officiating.

were JoAnn Keim, Sharon Elmsford Dr. Flint Michi Keim, and Linda Keim.

Groomsmen were Allen Schultz, week they returned Momeyer

Bellflower, CA and Randal Lee lowing the ceremony with Mr. Schultz of Lakewood, CA, were and Mrs. Robert Strain acting as united in marriage on September Master and Mistress of Cere-

The Lowell Missionary Church will be having a Revival Campaign February 23-27. The

Everest of South Bend, Indiana.

Dr. Everest has had a long and

fruitful ministry as a pastor and

evangelist. He was the founder

Worship Hour", now in its 52nd

years. Through a network of

radio stations around the world.

millions of people are reached

with the Gospel each week.

Vern Keim of 13597 36th Street, The Matron of Honor was Lowell. Randal is the son of Mr. Mary Reynolds and Bridesmaids and Mrs. Ronald Schultz, 5311

After a honeymoon trip to Best mas was Jim Schultz and Northern California, for one Bob Reynolds and Greg Bellflower, CA, were they now reside



Dr. Everest has been very ac- begin with a get-aquainted dintive in the overseas ministry of ner at 6:00 P.M. Saturday, Feb-the Missionary Church, Chair- ruary 23. Services Sunday will man of the Board for 24 years. be at 11:00 A.M. and 6:00 P.M. He has made 9 trips to mission Monday, Tuesday and Wednesfields in various corners of the day, services will be at 7:30 earth. Bethel College in Mis- P.M. hawaka, Indiana, one of the de- Pastor Glenn Marks, who was nominational schools, was priviledged to have Dr. Everest founded largely through his as pastor of his home church leadership and inspiration. urges people to come hear this

Services at the Missionary godly man. Church at 10501 Settlewood will



nance upon thee, and give thee cide which should come first. I peace (Numbers 6:26). "Do you ever feel confused - to sit down with pencil and paper

like your brains were scram- and list each thing - big and

"Yes," I was able to reply. "I Somehow, if for no other reason, know just what you mean." There are some days when a person just doesn't know what to

ATTEND SERVICES

		and the second	
ALTON BIBLE CHURCH Lincoln Lake Ave. and Three Mile Rd. Lowell 897-5648 Sunday School 10:00 A.M. Morning Worship 11:10 A.M. Family Bible Hour 7:00 P.M. Wednesday Ministries 7:00 P.M. Wednesday Ministries 7:00 P.M. Applying God's Word to Daily Life and God's Love to Hurting Lives"	MISSIONARY CHURCH 10501 Settlewood Ph. 897-7185 Sunday School 9:45 A.M. Worship Service 11:00 A.M. Evening Service 6:00 P.M. Prayer and Bible Study-7:30 P.M. Wednesdays GLENN H. MARKS Foreman Road 897-9110	ADA CHRISTIAN REFORMED CHURCH 7152 Bradfield St., S.E. 676-1698 REV. BRIAN P. BOSSCHER Morning Worship 9:30 A.M. Sunday School 9:30 A.M. Evening Worship 6:00 P.M.	ADA COMMUNITY REFORMED CHURCH 7227 Thomapple River Dr. 676-1032 Pastor: JERRY L. JOHNSON Morning Worship 10:00 A.M. Sunday School 11:20 A.M. Evening Worship 6:00 P.M. WE INVITE YOU TO MAKE THIS COMMUNITY CHURCH YOUR CHURCH HOME. WELCOME TO ALL
FIRST BAPTIST CHURCH OF ALTO Comer of 60th Street & Bancroft Avenue Sunday School 10:00 A.M. Morning Worship 11:00 A.M. JrSr. High Young People 6:30 P.M. Evening Worship 7:00 P.M. Evening Worship 7:00 P.M. Wednesday Bible Study 7:00 P.M. REV. GEORGE L. COON 868-6403 or 868-6912	BETHANY BIBLE CHURCH 3900 East Fulton REV. RAYMOND E. BEFUS Morning Worship 9:50 A.M. (Broadcast 10 A.M. WMAX 1470) Sunday School 11:15 A.M. Evening Service 6:00 P.M. Wednesday Service 7:30 P.M.	CALVARY CHRISTIAN REFORMED CHURCH OF LOWELL 1151 West Main Street - 897-8841 REV. RICHARD VANDEKIEFT Worship Service 10 A.M. & 6 P.M. Sunday School 11:15 A.M. Supervised Nursery During *1 Services	CHURCH OF THE NAZARENE OF LOWELL 201 North Washington Street REV. WILLIAM F. HURT Church School 10:00 A.M Morning Worship 11:00 A.M Evening Service 6:00 P.M Wednesday Mid-Week Service Jr. Teens, Adults 7:00 P.M Nursery-Come & Worship With Us
FIRST CONGREGATIONAL CHURCH OF LOWELL (Member United Church of Christ) North Hudson at Spring St., Lowell 897-5906 DR. RICHARD GREENWOOD Morning Worship 10:00 A.M. Church School 10:00 A.M. (Cribbery & Nursery Provided)	FIRST UNITED METHODIST CHURCH OF LOWELL 621 E. Main Street 897-5936 REGULAR HOURS Morning Worship 9:00 A.M., 10:45 A.M., Church School 9:30 to 10:30 A.M. REV. WILLIAM AMUNDSEN, MINISTER Nursery available at both services	GOOD SHEPHERD LUTHERAN CHURCH Corner of Segwun & Grand River Morning Worship 11:00 A.M. Sunday School & Adult Bible Class 9:45 A.M. JOSEPH FREMER, PASTOR 897-8307	WHITNEYVILLE CHURCH OF JESUS CHRIST OF JESUS CHRIST UNDENOMINATIONAL 4935 Whitneyville Rd. Ada 49301 Sunday Morn. Worship Service 10:00 A.M. Sunday Morn. Worship Service 10:00 A.M. Sunday School 11:00 A.M. Sunday Evening Service 6:00 P.M. Wed. Evening Prayer Service 7:30 P.M. Challenger's Youth Group. Wed 7:30 P.M. PASTOR JAMES GROENDYK 10.00 A.M.
SARANAC COMMUNITY CHURCH (United Church of Christ) 125 Bridge St., Saranac, MI DIAL-A-PRAYER-642-9659 Morning Worship 10:00 A.M. Sunday School 11:15 A.M. THE REV. EDWIN MENDENHALL 642-6322	ST. MARY'S CATHOLIC CHURCH 402 N. Amity MSGNR. JAMES MORAN NEW HOURS Saturday Mass Saturday Mass Sunday Mass 9:00 & 11:00 A.M.	FIRST BAPTIST CHURCH OF LOWELL 2275 West Main Street Sunday School 9:45 A.M. Morning Worship 11:00 A.M. Word of Life 5:30 P.M. Evening Worship 7:00 P.M. Awana - Wednesday 6:45 P.M. Wednesday Family Hour 7:30 P.M. DR. DARRELL WILSON 897-5300	FRIENDSHIP COUNTRY CHAPEL Old Grange Hall 1019 Grand River Ave. Sunday Services 10:30 A.N Wednesday Bible Study 7:00 P.N BOB ROUSH, PASTOR 897-7489

Diana Jean Keim, of Kosman's Carriage House, fol-

The reception was held at

Evangelist to speak at Lowell Missionary Church

0

Evangelist, Dr. Quinton J. Everest

have found it helps tremendously

small - that needs attention.

this simple procedure clears my

mind. Then I begin on the list,

taking care of the items in order

how much more I am able to

There are times in our lives when we are thrown into temporary periods of indecision and confusion. But we need not stay n this state. God is not the author of confusion. He has promised

ccomplish and with greater

.

do first. It seems a million and of their importance. It's amazing one things scream to be done all



perfect peace to those who keep their minds on Him. Loving Him is most important of all. All esle is secondary. We can enjoy His peace when we honor God by putting "first things first." Prayer: Dear Lord, help me in this time of confusion. Just now Thy calmness is possessing me;

equanimity.

Thy peace floods my soul. I thank Thee for stilling the troubled waters. Amen. In hope that sends a shining

Far down the future's broadening way,

In peace that only Thou canst With Thee, O Master, let

me live? WASHINGTON GLADDEN

Happy Birthday

FEBRUARY 20: Mike Rivers, Betsy Dommer, Gary Kemp.

FEBRUARY -21: Chris Kloosterman, Gregory A. Eastmead, Jr. Cathy Kazemier. FEBRUARY 22: Lloyd Powell, Lisa Zigmont, Lynn Wilcox,

Donna Smit, Robert Tulecki, Steve Ralys. FEBRUARY 23: Dwight G. Frey, Sharon Leverence, Joe

ellis FEBRUARY 24: Toni Mil-

ler, Robert Curtiss, Cliff Mulder, Nathan Kalkman. FEBRUARY 25: Lorna

Franks, Jill Reinke.











Grand Valley Ledger - Wednesday, February 20, 1985 - Page 5

Coming Events

Lowell Area Arts Council pre- Tennis shoes or socks! Ages sents "Ten Little Indians" by 13 to 19. Information on Agatha Christie. Two Thurs- Dance or joining Teens day evening performances. United call 897-8238. Feb. 14 and 21 for \$3.00 each night \$2.00 senior citi- THE zens, purchase tickets at the SCHOOLS door. Friday and Saturday BOOSTERS: meet the 1st evenings, February 15, 16, Mon. of each month at 7:30 in 22 and 23 performances cost the K-Quad of the High \$4.00 each and are in a cafe School. style seating. All performances begin at 8:00 P.M. LOWELL Purchase your tickets at METHODIST Great Lakes Federal Sav- SCHOOL'S: second semesings or call Dee Doyle at 897- ter will begin soon. There are 7532.

FEB. 27 - MARCH 5: Paper following classes: Monday, Drive: sponsored by Cub Scout Pack 3188. Please dergarten; and Tuesday, leave papers in the semi- Thursday, three-year-olds. trailer located at Eberhard's Call parking lot.

THIRD SATURDAY of the month - January 19 - Steak Dinner at the Lowell V.F.W. Post 8303, Main St., Lowell 4 P.M. - 8 P.M. T-Bones: Ribeyes; Sirloin for Two; Sizzler. Live music and Dancing following dinner.

SATURDAY EVERY NIGHT: Teen Dance, sponsored by Teen's United, at the Lowell American Legion Roller Rink. 10:30 P.M. to

FEBRUARY 21, 22 and 23: 12:30 A.M. \$1.50 per person.


LOWELL AREA ATHLETIC

UNITED PRE-

currently afternoon openings (12 noon to 2:15 P.M.) in the Wednesday, Friday, pre-kinthe First United Methodist Church at 897-5936 to register.

ATTENTION NEEDLECRAFTERS Stretcher Bars For Sale 5x7 \$1.75 8x10 \$2.25 12x16 \$2.50 16x20 \$2.75 18x24 \$3.25 Special Sizes made to order. Available at the VALLEY GRAND

LEDGER.



On Friday, February 15, the Eighth Grade Drama Class participated in a special acting workshop, conducted by Michael Page, Associate Director of Grand Rapids Civic Theater, and funded by a Lowell Area Arts Council Mini-Grant.

The young actors were given the opportunity to develop their acting skills as Mr. Page directed them through small vignettes. Pictured are Chris Miller, Michael Page, and Jaimie Gauw, practicing various character interpretations of a single dialogue.

WMU announces dean's list

fall semester of the 1984-85 class work. academic year at Western Michi- Among them is Barry L. Sherstudents must have compiled at Saranac, Michigan. least a 3.5 grade point average

More than 862 students are in- (on a scale of 4.0 being all A's) cluded on the dean's list for the in at least 14 hours of graded

gan University. To be eligible, man, 248 Northland Drive,



Unknown until about 20 years ago, feline Leukemia virus (FeLV) infection is now regarded as a leading cause of death in cats. Cats persistently infected with FeLV rarely live more than three years, and most die of associated diseases before cancer develops.


The name "Feline Leukemia virus" gives merely a hint of just how much trouble this contagious virus can cause. Leukemia, a blood cell cancer, is only one of many outcomes of infectioni with FeLV. Another cancer, Lymphosarcoma, is actually a more common FeLV disease. Lymphosarcoma is a tumor that cann occur in almost any tissue or organ and is virtually always fatal. The cat with Lymphosarcoma may die quickly or after a lengthy period of suffering and deterioration.

Two actions can help protect a cat against FeLV. First is preventing the cat's exposure to other cats and thereby the exposure to the virus. In many situations, of course, this is totally impractical. The second is to vaccinate your cat against FeLV. A new vaccine, just licensed, is highly effective in preventing FeLV infection. The development of the vaccine, the first vaccine effective against cancer, has helped greatly in human cancer research. Vaccination consists of a series of 2-3 vaccinations (depending on the age of the cat) and an annual booster. If you have any questions concerning FeLV or any animal health question feel free to call our office any time. Our number is 897-8484.

We welcome any comments and/or questions you may have. Please send to Lowell Veterinary Clinic, 11650 E. Fulton, Lowell, Michigan



THAT'S OUR BUSINESS ...



We are known for our quality printing of business cards, letterheads and all types of office stationery. Our rates are reasonable and we can deliver when time presents a problem. Call today.

THE GRAND VALLEY LEDGER

105 N. Broadway, Lowell

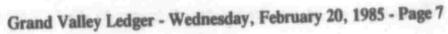
Phone 897-9261

0

Ø.

DELI: COLBY CHEESE

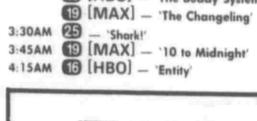




Open 7 Days A Week! 1400 W. Main, Lowell, 897-7049

Grand Valley Ledger - Wednesday, February 20, 1985 - Page 8

FRIDAY FRIDAY (CC) (MAX) Album Flash: Barry AFTERNOON Lone Ranger Action Sports of the 80's 12:30 (ABC Rocks 2/22/85 Flash Gordon Manilew (HBO) 12:00 1 [HBO] MOVIE: 'The Buddy Prime News A Name Of The Game 5:30 MOVIE-System' MORNING (1) (1) (10 Friday Night Pacific 8:30 ED [MAX] MOVIE: Mountain Rite' (CC) MOVIE: 'Guns of a Stranger' 5:00 (MAX) MOVIE: 'Drecule' D (23 Wall Street Week (B) (13 ABC News Nightline Family Robinson' 5.30 Aerobics-Bodies in Motion **Mousterpiece Theater** D Love That Bob A drifter arrives in a small western EVENING Great Adventure 6:00 (HBO) MOVIE: 'Woodplum A MOVIE: 'Green Berets' A town and influences one family. Skiing: 1985 World [MAX] MOVIE: 'Last 7:00 6:00 8 3 6 6 8 8 6 10 cynical war correspondent goes on Marty Robbins, Chill Wills, Davie Freestyle Invitational from special assignment to Vietnam with 7:30 (HBO) MOVIE: 'Tough Breckinridge, CO 3 3 6 Dallas (CC) 4 1 6 13 Street Hawk (CC) 8 9 10 10 V Beams, 1973. 3 News an army career man. John Wayne, B MOVIE: 'That Night in Rio (1) M*A*S*H Enough' 8:30 (D) (MAX) MOVIE: 'Strange 9:00 David Janssen, Jim Hutton. 1968. 12:45 (1) Tales from the Darkside Aerobics-Bodies in Motion D 17 Little House on 12:30 BESPN's Speedweek Prairie 1:00 B (13) ABC Rocks Invaders' (CC) (47) Love Connection 9:00 B MOVIE: 'Another Time, 1:00 D MOVIE: 'Lust For Gold' D 35 West Michigan Journal **Married** Joan (1) (35) MacNeil/Lehrer Newsh-P 23 Off the Record woman schemes to kill her husband Crossfire Another Place' A lady corresponin an effort to win the riches of the dent during World Was II engages (MAX) MOVIE: '10 **Sounds Magnificer** 23 Personal Finance famous Lost Dutchman gold mine. Midnight' Friday Night Boxing 1:30 13 News/Sign Off in a hopeless love affair with a mar Ida Lupino, Glenn Ford, Gig Down to Earth Cartoon Express ried man. Lana Turner, Barry Sulli Dobie Gillis Young. 1949. B MOVIE: 'Best Years of Our Newsnight Update MOVIE: 'Outlaw Blues' van, Glynis Johns. 1958. 60 MOVIE: 'Escape into New! Animal World SportsCenter 2:00 Jeopardy' College Basketball: UCLA at 9:30 @ Revco's World Class Women Hot Potato 2 700 Club The police are after an ex-con sin-10:00 1 [HBO] MOVIE: "Bill Cosby. Jeffersons Freeman Reports ger/songwriter accused of shoot-Prog Cont'd Out of Control 3 (1) (5) (5) CBS News (1) (5) (13) ABC News (CC) **Sounds Magnificent** 'Himself" ing the man who stole his song. (HBO] MOVIE: 'WarGames' 2:00 9:15 DUSA Mobil Indoor Track and (MAX) MOVIE: 'Eddie Peter Fonda, Susan Saint James. Field Championships 6:30 Macon's Run' [MAX] MOVIE: 'Last B MOVIE: 'So Dear B B News D People's Court B 23 Josef Gingold Musica B [HBO] MOVIE: The Buddy B MOVIE: 'Child of Glass' 23 PKA Full Contact Karate-System' 10:00 🗐 3 🐻 6 Falcon Crest (CC) D Caesar's Tahoe Billiards 23 Nightly Business Report World Light Heavyweight MOVIE (41) (B) (13) Matt Houston Gomer Pyle Championship 3:30 [MAX] MOVIE: 'Eddie EPCOT Magazine 11:30 (MAX) Album Flash: Barry 47 INN News B B B Miami Vice Rifleman Macon's Run' Manilow 4:00 1 Top Rank Boxing from ESPN's Horse Racing Alice 35 West Michigan Week 23 MOVIE: 'The Big Heat' Atlantic City, NJ Mazda SportsLook Weekly 5:00 (1) [HBO] Berenstain Bears Showbiz Today NICK ROCKS: Video to Go An angry cop is out to smash a discount . . . FRIDAY'S MOVIES 7.00 3 Joker's Wild mobster and break his hold on a **Entertainment Tonight** corrupt city administration. Glenn Dallas Ford, Gloria Grahame, Jocelyn Three's Company Brando. 1953. (HBO) MOVIE: 'Tough FRIDAY 7) Sale of the Century 2/22/85 Enough' Devening News D (7) INN News B (1) Wheel of Fortune (1) (35) Nightly Business Report (12) (23) MacNeil/Lehrer Newsh-5:00AM (9 [MAX] -– 'Dracula' 6:00AM 13 [HBO] -'Woodplum' 200 7:00AM (MAX) - Last Holiday B 13 Family Foud D Love That Bob 7:30AM (B [HBO] - 'Tough Enough' NBA Basketball: Detroit a 35 McLaughlin Group 8:30AM ([MAX] - 'Strange Invaders' hiladelphia D Radio 1990 **B** Jack Benny Show Caesar's Tahoe Billiords 9:00AM - 'Another Time, Another Place B MOVIE: 'North Avenue Classic 10:00AM (G [HBO] - 'Bill Cosby, 'Himself" rregulars' D Here Come the Brides Poets/Writers 11:00 0 3 0 6 0 8 0 10 [MAX] - 'Eddie Mocon's Run' **Barney Miller** News - 'So Dear to my Heart' **SportsCenter** M*A*S*H 12:00PM (B [HBO] - 'The Buddy System D Soop 47) Odd Couple Aoneyline [MAX] — 'Educating Rita' (CC) You Can't Do That On TV (3) (10) (10) Jeopardy **Dale Johnson** 7.30 0 35 Sportsweek - 'Guns of a Stranger 1940 28th St., S.E. MAX MOVIE: 'Fiong' 1) Anything for Money 'That Night in Rio' D Night Flight D Bill Cosby Show Taxi Grand Rapids, MI 49508) Tic Tac Dough 1:00PM - 'Lust For Gold' (616) 241-1609 Name That Tune WKRP in Cincinnati 'Escape into Jeopardy 5 Wild World of Animal Moneyline Performers' Showcase 2:00PM (B [HBO] - 'WorGames' (CC) 13 PM Magazine [MAX] - 'Last Haliday' MAX) MOVIE: 'Strange (3) (6) MOVIE: "Being nvaders' (CC) There' A childlike man meets im-- 'Child of Glass' Drognet NBA Basketball: Chicago at portant, powerful people who in-3:30PM (MAX) - 'Eddie Macon's Run' terpret his bewildered silence as 5:30PM (B [HBO] - 'South Pacific' brillionce. Peter Sellers, Shirley Boston [MAX] — Mountain Family Robinson 1 USFL '85 MacLaine, Melvyn Douglas. 1979. 28 Crossfire (41) Taxi **North Avenue Irregula** B:00 B 3 B 6 Bugs Bunny's 7:30PM (D [MAX] - 'Strange Invaders' Starsky and Hutch 47 Hawaii Five-O 3 6 6 10 Tonight Show 35 6 23 Latenight 8:00PM 5 (17) - 'Who Is Killing the Great Chefs of Europe?' Third Movie: 1001 Rabbit Tales 47) - 'Hard Country' [HBO] - 'Bill Cosby, 'Himself' (1) MOVIE: "Who Is Killing the Great Chefs of Europe?" 3 Barney Miller 9:00PM (MAX) - '10 to Midnight' fast-food mogul must do some fast B Night Tracks Best of Groucho - 'Best Years of Our Lives' thinking to save his ex-wife from an unknown killer. George Segal, Jacqueline Bisset, Robert Morley. 10:00PM (12) (23) - 'The Big Heat' Love Boat 16 [HBO] - 'Tough Enough' SportsCenter **Sports Tonight** 11:00PM (MAX - 'Fiong' (47) MOVIE: 'Hard Country' [HBO] The Hitchhiker 11:30PM 3 3 6 6 - 'Being There 12:00 (1) ABC News Nightline A young man becomes disillusioned 12:15AM (B [HBO] - 'The Big Brawl' with the 'hardhat days and honky-13 Hogan's Heroes tonk nights' that characterize the **Disney Family Album** [MAX] - 'D.C. Cob' (CC) modern Texas lifestyle. Jan-Burns & Allen 12:30AM 2 - 'Green Berets' Michael Vincent, Kim Basinger, 13 Top Rank Boxing from 2:00AM (3) - 'Outlaw Blues' Tanya Tucker. 1981. Atlantic City, NJ [HBO] - 'The Buddy System' Newsnight Foxfire (1) (35) (12) (23) Washington Jane Eyre (MAX) - 'The Changeling' 12:15 (HBO) MOVIE: 'The Big Week/Review



ACCOUNTING CENTER

John J. Richards, C.P.A.

120 West Main, Lowell

897-8947

TOWING

SERVING

Ada - Cascade - East Grand Rapids

Forest Hills - Kentwood - Suburban G.R.

'Complete Auto Repair

'Tune Ups 'Brakes

'Starters 'Alternators

(HBO] MOVIE: 'Bill Cosby "Himself"

BLUE

CROCODILE

CERAMICS

THOMET CHEVROLET

& BUICK

24 HOUR TOWING SERVICE

OTHER CERAMIC & ARTIST MATERIALS

GREENWARE CLASSES

897-5859

508 WEST MAIN LOWELL

. BRUSHES . GLAZES

· CANVAS · TOOLS

. STAINS

· PAINTS

(MAX) MOVIE: 'D.C. Cab'

B

GRUMBACHER

ARTISTS SUPPLIES

Dunca

FUEL SERVICE RETALER

PAPER

BRUSHES



THOMPSON

INTERIOR SERVICE

Carpeting

Linoleum

CUSTOM INTERIORS AUTO UPHOLSTERY DRIGINAL FABRIC REPLACEMENT VINYL TOPS SUNROOFS DALE DAWSON CARPETS CAR COVERS PINSTRIPES



CASCADE HILLS SHELL 1250 W. Main St., Lowell 140 N. WASHINGTON LOWELL, MI 49331 BUS, 897-9294 TONNEAU COVERS 949-9805 or call 949-1623 **BILL ELLISON** PH 897-9548 (616) 897-6546 4019 Cascade Rd S.E. (Cascade Rd at I-96-Next to Harley Hotel) PERFECT CIRCLE **AUTO PARTS** ACCESSORIES AUTOMOTIVE SUPPLY, INC 1450 W. Main St., Lowell Phone 897-9231 Paint and Body Shop Supplies

Grand Valley Ledger - Wednesday, February 20, 1985 - Page 9 10 You Can't Do That On TV saved from a rustler's wrath by a Outdoors (47) MOVIE: 'Tarzan and His wildcat he befriends. Peggy Ann Garner, Barry Coe. 1966. Bandstand Mate' Two hunters hope to have (B) (B) (D) (10) College Jane persuade Tarzan to lead them (47) Lone Range Basketball: Oklahoma at B Incredible Hulk to the sacred elephant burial 10 (10 Spectrum 12 (23 Motorweek ground. Johnny Wiessmuller, Mau-Konsos (1) (35) Antiques reen O'Sullivan. 1934. 23 International Edition 23 Magic of Oil Painting [HBO] Braingames D New! Animal World [HBO] Not Necessarily the Championship Wrestling B MOVIE: 'Broken Sabre' MOVIE: 'Vampire Circus' man who was branded a coward Vampire's curse on a small Serbian by the Army is asked to help break Donald Duck Presents a peace treaty with the Apaches. village comes true years later when a circus comes to town led by a Chuck Conners, John Carradine, gypsy. Adrienne Corri, Laurence Cesar Romero. 1964. Payne, 1972 Evans and Novak B MOVIE: 'I Wouldn't Leave Dangermouse 12:45 1 MOVIE: 'Journey to the Tereza for Any Other Girl' Road Runner MOVIE: 'American Empire' Center of Time' A group of travel ers is caught in a time trap as they Two Civil War veterans become (17) Championship Wrestling (23) Victory Garden cattle ranchers in Texas, but envisit the prehistoric jungles of one million B.C. Scott Brady, Gigi Per counter problems between them-(MAX) MOVIE: 'My Favorite reau, Anthony Eisley. 1967. 1:00 (3) (3) (6) Pole Position selves and with marauding cattle rustlers. Richard Dix, Preston Foster, 1942. (47) MOVIE: 'The Cat' A boy, B News/Sports/Weather who is lost in the mountains, is SATURDAY'S MOVIES **ESPN's Horse Racing** NICK ROCKS: Video to Go SATURDAY 2/23/85 10:30 (1) (1) (13 New Scooby Dec Mysteries 6:00AM (MAX) - 'Hans Christian Andersen' 6:30AM (HBO) - 'Kideo' 8:00AM (MAX) - 'Tootsie MOVIE: 'To Catch a Thief 8:30AM (HBO] - 'Yentl' (CC) An ex-convict and jewel thief falls in 9.30AM (47) - 'Tarzan and His Mate' love with a wealthy American girl 10:00AM (MAX) - 'My Favorite Year' and finds he is suspected of continuing his old thievery. Cary 10:30AM 1 - 'To Catch a Thief' Grant, Grace Kelly, Jessie Royce 'Boomerang, Dog of Many Talents' A Make it Microwave - 'Man or Gun' 11:00AM 7 (47) - 'The Rounders B MOVIE: 'Boomerang, Dog of (B [HBO] - 'Timerider A cow 11:30AM (MAX) - 'Westerner boy releases townspeople from the 12:00PM 5 (17) - 'The Time Machine' dictatorship of a powerful family. Macdonald Carey, Audrey Totter, 12:30PM 25 - 'Broken Sabre' 12:45PM D - 'Journey to the Center of Time' People to People 1:00PM (47) - 'The Cat' ESPN's Speedweek Style With Elsa Klensch 'Vampire Circus' 11:00 (1) (1) (13 Scary Scooby 2 - 'I Wouldn't Leave Tereza for Any Other Girl' Funnies (17) Lone Ranger (17) A7) MOVIE: 'The Rounders' 20 - 'American Empire' 1:30PM (13) - 'Not Guilty' [HBO] - 'Second Thoughts Ben and Howdy, two itinerant bronc-busters, sign up with a skin (MAX) - 'Never Say Never Again flint to break a string of horses. 2:30PM D - 'Daketa' Glenn Ford, Henry Fonda. 1965 3:00PM (7) (47) - 'The Daydreamer O Heckle and Jeckle 2 - 'Code of the Fearless' 23 House for All Seasons 3:30PM (HBO) - 'Kidco' [HBO] MOVIE: 'Timerider' 4:00PM (MAX] - 'My Foolish Heart' Sports Camera Int'l Wild Kingdom 5:00PM (23) - 'Lorna Doone' D Tennis: Davis Cup 5:30PM (B) [HBO] - 'Yentl' (CC) Championship 1984 6:30PM (MAX) - 'Things in Their Season 7:00PM 23 - 'Hans Christian Andersen' Standby... Lights! Camera! 7 (47) — 'National Lamp 11:15 2 Sci-Tech Week 11:30 3 3 6 6 Pryor's Place 4 1 8 13 Littles (CC) [HBO] - 'Lonely Guy' Battle Cry'
 [MAX] — 'First Blood' 17 Kids, Inc. 8 10 10 Mr. T 20 - 'Vampire Circus' 23 This Old House (CC) 20 - 'The Road to Denve [MAX] MOVIE: 'Westerne Seeing Stars - 'One Shoe Makes It Murder Hung Fu MCAA Preview - 'Overlord' (35) - 'In Which We Serve' AFTERNOON - 'Miracle of the White Stallion' (MAX) - 'Cujo' 12:00 🕄 🕄 🚺 🙆 Saturday 9:30PM 10:00PM (1) [HBO] - 'D.C. Cab' (CC) Supercade - 'Rainy Day Women Special (CC) :00PM (23) - 'The Notorious Landlady Time Machine' The inventor of the time 20 - 'Take Down' machine undertakes a journey into 30PM (4) - 'Telefon' the infinity of the fourth dimension. (MAX) - 'Tootsie Rod Taylor, Yvette Mimieux, Alan - 'Rooster Cogburn' 11:45PM [] [HBO] - 'Bad Boys' Young. 1960. (3) (8) Amazing Spiderman (10) (10) Comment 12:00AM (7) (47) - 'The Brides of Fu Manchu 23 New Tech Times - 'Overlord' D Commander USA's Groovy 12:30AM 🚯 3 - 'Rafferty and the Gold Dust Twins' Aovies B Carnival of Animals 1-30AM (MAX - 'Happy Birthday to Me' Best Kicks of '84 - PKA Full 1:45AM (B [HBO] - 'Kidco' 3:30AM (B [HBO] - 'Lonely Guy' Contact Karate Wews/Sports/Weather 2 - 'Operation Snafu' COUPON **CAR SERVICE** ANY **OIL CHANGE** Grease (lube) \$1 295 **Oil Filter** Including Parts & Oil EXCLUDES FOREIGN CARS

OFFER EXPIRES FEBRUARY 28, 1985-× Truck HRYSLEF \mathbf{x} Dodge LOWELL, MICHIGAN 897-9281 Plymouth "Dedicated 0 0 • 1 SERVICE **IFARING** Mopor Top Quality - to -USED CARS Excellence" SERVICE & PARTS: SALE HOURS: Mon. & Wed., Mon. thru Fri., 8am - 6pm 8am - 9pm; Tues., Thurs. & Fri., Wednesday till 7:45pm 8am - 6pm & Saturday till 3pm Grand Valley Ledger - Wednesday, February 20, 1985 - Page 10

Belle & Sebastian

Basketball: St.

1:30 3 3 6 College

John's at

SATURDAY CONT.

B MOVIE: 'Vampire Circus'

5 Jazz Excursions

News

35 Poldark

oire, 1962

M*A*S*H

Star Search

Night Flight MOVIE: 'Take Down'

Millionaire Maker

Twilight Zone

SportsCenter

Pinnacle

Lee Remick. 1977.

(13) Benny Hill Show

D John Ankerberg

Ministry Special

HBO Fraggle Rock

D Sportsweek

News/Sports/Weather

Notre Dame

G 6 Airwolf

B Five Mile Creek

Syracuse or Virginia 35 Magic of Oil Painting Memphis State HBO MOVIE: 'Kidco' **Clemson at North Carolina** AT Video Game D USFL '85 News/Sports/Weather 35 Crockett/Victory Rosie Mr. Wizard's World 4:00 D 6 College **Basketball**: 3 3 6 6 CBS News P 23 M.S.U. Magazine **Purdue at Indiana** Dance Fever 13 MOVIE: 'Not Guilty' D Puttin' on the Hits D 35 This Old House (CC) (23) Masterpiece Theatre HBO MOVIE: 'Second Thoughts' **B** 23 Sneak Previews (13) ABC News (CC) Portrait of America: Utah Never Again' (CC) D (MAX) MOVIE: 'My Foolish (MAX) MOVIE: Things College Basketball: Georgia **Their Season'** Tech at Duke Wonderful World of Disney Know Your Heritage Newsmaker Saturday Wyatt Earp Pinnacle **Lassie** College **Basketball**: 2:00 (1) 41 Solid Gold righam Young at Notre Dame 🛙 🕄 🕼 🙆 Hee Haw 5 17 U.S. National Ski College Basketball: Purdue Solid Gold 17) High School Basketbal at Indiana hampionships 35 Pet Action Line News Update 23 Living Planet D Saturday Concert: Bob Announced D College Basketball: LaSalle Welch and Friends (47) Star Search 4:15 27 Sports 4:30 29 3 CBS Sports Saturday 29 41 29 13 Wide World of t DePaul B Fame News Update 10 Muppet Show D Avengers of the Reef D 35 Battleline P (23) Tony Brown's Journal 2:15 Best Horse Second Look 13 Let's Make a Deal Health Week (D) 35 House for All Seasons B High Chaparral Seeing Stars 2:30 (1) 35 Earth Explored MOVIE: 'Dakota' During a Wegon Train B) MOVIE: 'Hans Christian Big Story land war, crooks try to burn out 4:45 DTV several wheat farmers. John Andersen' Wayne, Vera Raiston, Walter Bren-5:00 (17) Jeffersons 20 Laramie 7 A7 Solid Gold 1945. Puttin' on the Hits 3 8 Bighty-Five Call of the West Sports Saturday Style With Elsa Klensch 10 Vega\$ **Thompson Twins** 3:00 41 (B 13 PBA Tour: True 35 West Michigan Journal 10 10 Muppet Show P 23 MOVIE: 'Lorna Doone' Good Neighbors
 Z3 New York's Master Value Open 17 College Basketball: Oppressed English formers organ-Ferris State at Grand Valley ize and attack the Doones, a ruth less outlaw family. Barbara Hale, State 13 Too Close for Comfort D Cover Story MOVIE: 'The Richard Greene, William Bishop, Davdreamer' A series of adven-D At The Movies CNN Investigative Report D Fishin' w/Orlando Wilson tures leads a 13-year-old Hans B Steve Allen's Comedy Room Christian Andersen to meet several fairy tale characters he later writes B News/Sports/Weather about. Ray Bolger, Jack Gilford, Livewire 5:30 (47) MOVIE: 'National (8) At The Movies Margaret Hamilton, 1966 B Super Chargers 35 Motorweek Lampoon's Animal House' [HBO] MOVIE: 'Yenti' (CC) 10 SportsWorld feud erupts between rival fraterni 35 Painting with Elke Motorweek Illustrated ies. John Belushi, Tim Matheson, Donald Sutherland, 1978. D Newsmaker Saturday ommer 23 Nova (CC) B (B) (D) (O Diff'rent Strokes **EVENING** Pro Tennis: La Quinta Men's mi-finals D 35 Austin City Limits 6:00 3 3 6 6 8 8 10 10 A EPCOT Magazine 23 Profiles of Nature 13 News MOVIE: 'Code of the 41 ABC News (CC) Fearless' Courage and righteous MOVIE: 'Battle Cry' This 17 Greatest American Hero ness win over lawlessness. Fred drama traces the romances, train AT Dance Fever cott. 1939. ing and battles of a group of U.S. D 35 Secret Agent Marines during World War II. Van News Update World Championship 3:15 Ask CNN w/Dan Schorr Heflin, Aldo Ray, Mona Freeman, **Wrestling** 3:30 🚯 3 PGA Golf: Doral Open (MAX) Maxtrax

COUPON

To Be Announced

rofessional Ski Racing

B World Class



Specials 6:00 VALUABLE COUPON)-----MOTORCRAFT **OIL and OIL FILTER SPECIAL** 6:15 Includes up to 5 guarts of Motorcraft oil, Motorcraft oil filter and installation. Diesel-equipped vehicles slightly higher. Statistics R Manual P Repair Order No. FLA TOTAL SPECIAL PRICE – PARTS and LABOR \$11.95 7:00 ANY APPLICABLE TAXES EXTRA. VALID JANUARY-FEBRUARY, 1985 ______ ----- (VALUABLE COUPON) -----**ELECTRONIC ENGINE ANALYSIS** Jimmy Swaggart **Greatest Sports Legends** News/Sports/Weather Electronic scope check of engine. Also includes check Pinwheel of battery, hoses, belts, wipers, and tire wear. 7:15 0 10 With/Ring 7:30 (3) Channel 3 Clubhouse (41) Jerry Falwell 7) From the Editor's Desk TOTAL SPECIAL PRICE AS DESCRIBED 7 47 Underdog B B Dr. James Kennedy \$12.95 (10) Jimmy Swaggart D It Is Written Mousercise ANY APPLICABLE TAXES EXTRA. VALID JANUARY-FEBRUARY, 1985 Three Score SportsCenter Big Story 7:45 **9** What's Nu? 8:00 3 Hour of Power This limited warranty covers ve-Rev. Stanley LIFETIME hicles in normal use. And excludes SERVICE 6 Rex Humbard routine maintenance parts, belts, GUARANTEE 47 Dudley Do-Right hoses, sheet metal and upholstery 1 35 12 23 Sesame Street (13) Jimmy Swaggart Cartoon Carnival Good Morning Mickey! Dr. D. James Kennedy College Basketball: BYU a Notre Dame News/Sports/Weather C 41 To Be Announced 6 Oral Roberts -] = - -47 Uncle Waldo (8) Kenneth Copeland 10 10 B Robert Schuller 11979 East Fulton — Lowell, Michiga HBO MOVIE: 'C.H.O.M.P.S' D Lost in Space Sales: 897-8431 or 897-7934 Service: 897-5335 B Welcome to Pooh Corner

Dangermouse 11:45 B DTV AFTERNOON 12:00 (3) (3) (6) NBA Basketball Los Angeles Lakers at New (1) (1) This Week with David (17) MOVIE: 'Under the Yum Yum Tree' Two people in love agree to determine their 'character compatibility' by living together platonically. Jack Lemmon, Carolyn nley, Dean Jones, 1963. (47) Lone Ranger (B) Bowling (B) (35) West Michigan Week 23 Wall Street Week (13) World Tomorrow [HBO] MOVIE: 'Metalstorm All American Wrestling Wilderness Bound Honey, Honey Wild, Wild West **SportsCenter Plus** News/Sports/Weather You Can't Do That On TV (47) Taking Advantage 12.30 6 Meet the Press 10 Closer Look **0** (35) International Edition 2 23 B (1) This Week with David Brinkley D Leo the Lion NFL Superstars **CNN Investigative Report NICK ROCKS: Video to Go** 12:45 D Racing: Richmond 400 (1) Wild Kingdom 10:30 3 Lucy Show (47) Mass at St. Thomas 1) To Be Announced 6) Real to Reel 8) Day of Discovery Basketball: Georgia at Ken-10 World Tomorrow MOVIE: 'The African Queen 35 Moneymakers A spinster persuades a dissolute D 23 Presente! captain to try to destroy a German MAX MOVIE: 'Mother gunboat. Humphrey Bogart, Katherine Hepburn, Robert Morely (Kung Fu Theatre: 'Grand Masters of Shaolin' (MAX) Max Comedy B MOVIE: 'Smith!' Experiment **9** Flipper Davey & Goliath MOVIE: 'Charlie Chan At **B** Lone Ranger reasure Island' Charlie is called Fishin' Hole in to solve the murder of an author Newsmaker Sunday poisoned aboard a plane. Sidney Lassie oler, Cesar Romero. 1939. 3 Phil Silvers Action Sports of the 80's People Ask ... News/Sports/Weather 7) Buck Rogers 1:30 (1) (41) Sportsbeat **D Jimmy Swaggart** Wall Street Week 10 Day of Discovery 23) Working Women 5 Star Performance 13 Montage **23** Great Decisions [HBO] Day to Day Affairs B 13 Jerry Falwell Gentle Bon E MAX MOVIE: Friendl College Basketball: Wake Persuasion' Forest at Maryland Pay Day Money Week D Superbook Club lassie **B** Rawhide 2:00 (1) Babe Winkleman Wharton/ Business Times 17 MOVIE: 'My Six Loves' A Management Report 2 News Update Belle & Sebastian

11:00

11:15 @ Your Money

11:30 🕑 (3) Face the Nation

(1) World Tomorrow

6 Face the Nation

10 Ken Copeland

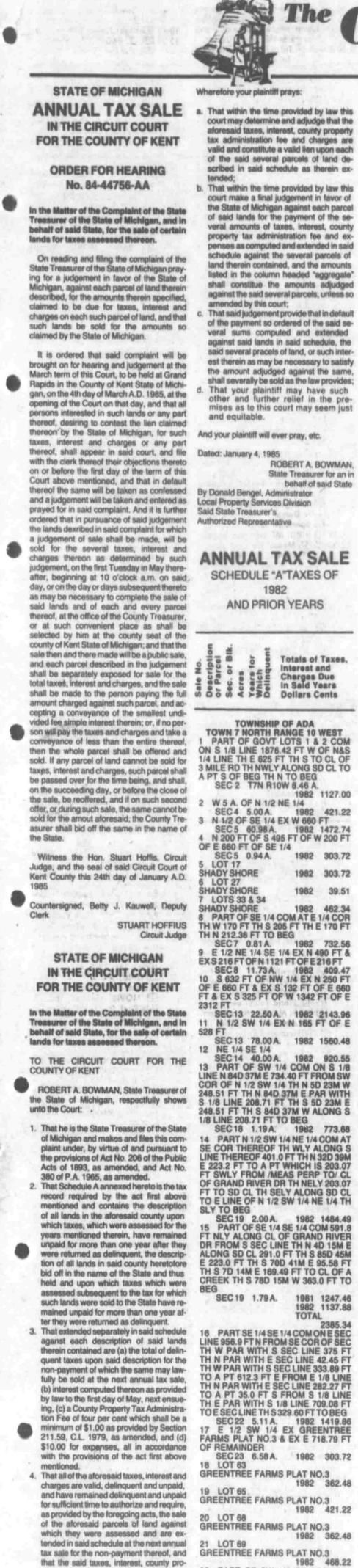
FT W FROM NE COR OF SW 1.4 SW 1.4

Alt Program Wildership was to ma

In a remote English village the tide ner, David Harries, Nicholas Ball of war paranaia turns neighbor against neighbor. Charles Dane, 12:15 12 Night Tracks 12:30 13 MOVIE: 'Rafferty and anne Bertish, Linsay Duncan. 10:30 (37) Tales from the Darkside the Gold Dust Twins' Two drifters kidnap a depressed drunk to make an odd threesome. Sally Kellermon, 0000000000 Mackenzie Phillips, Alan Arkin. Cover Úp
 S Hitch Hikers Guide/ AT) Jack Benny Show R (13) Rat Patrol **Evans and Novak** 23 MOVIE: 'The Notorious (17) Switch Landlady' A young state depart-(8) New York Hot Tracks ment official rents a flat in the home 3 (13) ABC News (CC) of a mysterious woman who is sus-Millionaire Maker pected of murdering her husband. News Update Kim Novak, Jack Lemmon, Fred As-B (13) News/Sign Off On the Menu (MAX) Assaulted Nuts 1:30 (1) ABC News (CC) Benny Hill Show 2 47) Puttin' on the Hits B (MAX) MOVIE: 'Happy Birthday to Me' **D** Conversation w/Fred Lewis **Tales from the Darkside** Night Tracks- -Chartbusters USFL '85 CNN Investigative Report (HBO) MOVIE: 'Kidco' (1) MOVIE: 'Telefon' A Russian secret agent and a beautiful 2:00 3 Movie Cont'd CIA agent are thrown together to 47) Fame stop a madman from triggering Night Tracks Cont'd World War III. Charles Bronson, D Prog Cont'd Zola Levitt D SportsCenter Crossfire A D Love That Bob
 B D D Saturday Night **Jewish Voice** World of Auto Racing: 984's Dashes and Smashes E [MAX] MOVIE: 'Tootsie' 3:00 Departs Latenight Night Flight MOVIE: 'Rooster Cogburn' A Best of 700 Club minister's daughter helps a former INN News deputy marshal win back his News/Sports/Weather adge. John Wayne, Katharine [] [HBO] MOVIE: 'Lonely Guy' Hepburn, Richard Jordan, 1075. B MOVIE: 'Operation Snafu' College Basketball: BYU at unit in Italy during World War II is ordered by the Allied generals to destroy a battery of German guns. Peter Falk, Martin Landau, Jason Robards Jr. 1972 (47) MOVIE: 'The Brides of Fu College Basketball: Manchu' Fu Manchu kidnaps 12 Michigan at Michigan State girls in an attempt to force their D Newsmaker Saturday athers to reveal an explosive (1) (1) Lifestyles of the Rich energy secret. Christopher Lee, and Famous Marie Versini, Douglas Wilner Freeman Reports 4:30 E Heritage Singers (35) Monty Python Flying "Knowledge and human power are synonymous." MOVIE: 'Overlard' Brian Stir Francis Bacon 12 23 Firing Line 13 MOVIE: To Be (1) (35) Sneak Previews (2) (23) Adam Smith's Money B MOVIE: 'Toughest Man in Arizona' A U.S. Marshal becomes involved in a war on frontier crime because of his love for a woman. Vaughn Monroe, Joan Leslie. Week In Review 1985 BMX World aionshin (3) (5) (6) CBS Sports 2:30 Sunday (1) USFL Football: New Jersey at Birmingham (47) MOVIE: 'Dark Victory' A successful career woman really doesn't learn how to live until she it told she is going to die. Elizabeth Montgomery, Anthony Hopkins, Michele Lee. 1975. (HBO] MOVIE: The Buddy B MOVIE: 'Beneath the 12-Mile Reef' Divers compete for rich but dangerous sponge beds. Terry Moore, Robert Wagner, Gilbert Roland, 1953. (Super Ted 3:00 (B) Super Chargers D (1) College Basketball: Louisville at UCLA 23 Ten Outstanding Young (MAX) MOVIE: 'Adventures of Marco Polo' Pro Tennis: La Quinta Men's Washington Week/ MOVIE: 'Lots of Luck' Freeman Reports UFO Kidnopped (B) (B) MOVIE: 'Green Berets' A 3:30 cynical war correspondent goes on special assignment to Vietnam with an army career man. John Wayne, David Janssen, Jim Hutton, 1968. D 35 Precious Legacy College Basketball: North Carolina State at Virginia 10 College 4:00 (3) (6) PGA Golf: Doral (17) Star Search 35 Back of the Book 23 Tax Break '85 (13) Blue Knight **O** Wagon Train News Update Standby... Lights! Cameral Action B NBA Basketball: Boston at 4:15 Sci-Tech Week 4:30 (1) (35) Great Decisions (HBO) So You Wanna Be a 28 Edison Twins AOVIE: 'Stowaway to the Moon' A boy hides aboard a command capsule before it blasts off for the moon. Lloyd Bridges, John Carradine, Peter Conrad. 1974. D Evans and Novak (17) Gunsmoke (47) Lifestyles of the Rich and Famous 10 Good Fishing- B. Winkleman (1) (35) All Creatures Great and 13 Rockford Files D [MAX] MOVIE: 'The Sting II' B MOVIE: 'From Disney with

۲

2 MOVIE: 'Song of Arizona' Roy thwarts a banker's plot to foreclose on an orphan's home. Roy Rogers, Gabby Hayes. 1946.



perty tax administration fee and exponses

c extended in said schedule against each

parcel of land therein described constitute

a valid lien upon each of the said several

parcels of land described in said schedule

as therein and against which extended in

lavor of the people of the State of Michi-

CHE OF THE REAL POINT AND A

1982 468.22 PART OF SW 1/4 OF SEC 23 & PART OF NW 1/4 OF SEC 26 COM AT SW COR OF SEC 23 TH N 0D 43M 30S V 445.88 FT TH N 89D 12M 45S E 295 0 FT TH N 0D 43M 30S W 175.0 FT TH N 89D 12M 45S E 357.07 FT TH S 69D 38M 100.42 FT TH S 11D 56M W 412.61

Interest and Charges Due in Said Years **Dollars** Cents OWNSHIP OF ADA **TOWN 7 NORTH RANGE 10 WEST** SWLY 113.53 FT ON A 100.0 FT RAD URVE TO RT /LONG CHORD BEARS 57D 28M 30S W 107.53 FT/ TO A PT ON W LINE OF SEC 26 WHICH IS 175 T FROM BEG TH N OD 00M 175.0 FT SEC'S 23 & 26 T7N R10W 7.05 A. 1982 5995.62 23 LOT 89 REENTREE FARMS PLAT NO.3 1982 526.95 4 LOT 87 REENTREE FARMS PLAT NO.3 1982 526.95 5 LOT 8 REENTREE FARMS PLAT NO.3 SREENTREE FARMS PLAT NO.3

1982 526.95

1982 362.48

1982 362.48

468.22

SEC 27 5.23 A. 1982 3452.42 OUTLOT B DEER RIDGE ESTATES

SEC 27 0.90 A.

1/4 SE 1/4 COM 192.5 FT NELY ONG CL OF HONEY CREEK AVE 293.3 FT TH N 4D 10M E 593.4 FT TH 85D 50M E 166.35 FT TH N 41D 10M 60.08 FT TH N 61D 02M W 35.81 FT S 85D 50M E 94.51 FT TH S 4D 10M 0 FT TH S 52D 37M W 113.06 F TH S 74D 43M W 102 75 FT TH S 4D 10M W 112.8 FT TH S 47D 18M E 368.2 TO CL OF HONEY CREEK AVE TH SLY ALONG SD CL277.49 FT TO BEG SEC 27 3.70 A. 1982 3557.21 S 20 FT OF W 55 FT OF E 1031 FT OF SE 1/4 SE 1/4 SEC 27 0.02 A. W 286 FT OF E 976 FT OF S 10 A

SEC 28 5.77 A. LOT 17

LOT 16 ADA WOODS NO.1 1982 366.34 1982 THAT PART E 1/2 SW 1/4 LYING S

SEC 28 16.10 A. 1982 2618.25 75 PART SE 1/4 COM 1672.2 FT SELY

LONG FORMER CL OF HWY M2 FROM N&S 1/4 LINE TH SELY ALONG SD CL 200 FT TH SWLY PERP TO SU 732.5 FT TO NLY LINE OF GTW RR /W /100 FT WIDE/ TH SWLY ALONG D RR R/W 217.14 FT TO A LINE BEAR-NG SWLY PERP TO SD CL FROM BED NELY 817 FT TO BEG EX THAT PART LYING NLY OF SLY LINE OF HWY M21 RELOCATED

SEC 30 1.40 A. 78 LOT 134

GREENTREE FARMS PLAT NO.3 1982 526.95 29 LOT 55 GREENTREE FARMS PLAT NO.3 10 LOT 54 GREENTREE FARMS PLAT NO.3 1982 479.95 LOT 72 GREENTREE FARMS PLAT NO.3 1982 362.48 LOT 73 **GREENTREE FARMS PLAT NO.3** 33 LOT 71 BREENTREE FARMS PLAT NO.3 1982 421.22 14 LOT 70 REENTREE FARMS PLAT NO.3 1982 421.22 35 LOT 74 **GREENTREE FARMS PLAT NO.3**

36 LOT 75

43 LOT 23

39.51

27 LOT 60

LOT 59

GREENTREE FARMS PLAT NO.3

REENTREE FARMS PLAT NO.3 468.22 GREENTREE FARMS PLAT NO.3 1982 468.22 REENTREE FARMS PLAT NO.3 1982 526.95 GREENTREE FARMS PLAT NO.3 468.22 41 LOT 80 REENTREE FARMS PLAT NO.3 1982 468.22 2 LOT 24 GREENTREE FARMS PLAT 1982 532.83

GREENTREE FARMS PLAT NO.3

GREENTREE FARMS PLAT 1982 526.95 GREENTREE FARMS PLAT NO.3 1982 468.22 5 LOT 41 REENTREE FARMS PLAT NO.2 1982 468.22 6 LOT 42 GREENTREE FARMS PLAT NO.2 1982 468.22 7 LOT 43 GREENTREE FARMS PLAT NO.2

1982 597.44 18 LOT 44 GREENTREE FARMS PLAT NO.2

1982 468.22 9 LOT 91 GREENTREE FARMS PLAT NO.3

1982 597.44 **GREENTREE FARMS PLAT NO.3** 1982 597.44

51 N 1/2 NW 1/4 SEC 24 80.00 A. 1982 5267.63 2 W 372.6 FT OF SE 1/4 NW 1/4 EX COM 384.0 FT S ALONG W 1/8 LINE ROM NW COR OF SE 1/4 NW 1/4 TH ALONG W 1/8 LINE 384.0 FT TO N 1/8 INE TH E ALONG N 1/8 LINE 372.6 FT O E LINE OF SD W 372.6 FT TH LONG SD E LINE 280.0 FT TH SWLY 391.65 FT TO BEG

SEC 24 8.45 A. 1982 485.84 S 567 FT OF N 600 FT OF NW 1/4 NE 1/4 EX S210.0 FT OF W 1037.15 FT SEC 24 12.83 A. 1982 685.57 4 N 456 FT OF E 382 FT OF S 3/4 E 2 SW 1/4

SEC 24 3.99 A. 1982 376.78 55 S 419.7 FT OF E 520 FT OF SW 1/4 SEC 24 5.02 A. 1982 738.44 66 PART SW 1/4 OF SEC 23 & PART NW 1/4 OF SEC 26 COM 956.87 FT M 89D 20M 20S E ALONG N 1/8 LINE O EC 26 & 438.26 FT N 00D 45M W FROM LINE OF SEC 26 TH S 89D 15M V 30.0 FT TH N 00D 45M W 997.77 FT O CL OF WILDERNESS DR TH S 67D 56M 55S E ALONG SD CL 303.90 FT TO SEC LINE OF SEC 26 TH N 89D 15M E ALONG SD N SEC LINE 209.89 FT TO A PT 1299.63 FT S 89D 15M W ALON LINE OF SEC 26 FROM N 1/4 COL OF SEC 26 TH S 00D 45M E 880.0 F TO A LINE BEARING N 89D 15M

FROM BEG TH S 89D 15M W 360.0 FT SEC'S 23 & 26 T7N R10W 10.28 A

1982 6154.23 PART SW 1/4 COM 708.42 FT LONG N&S 1/4 LINE FROM S 1/4 COR H S ALONG N&S 1/4 LINE 708.42 F TO S 1/4 COR TH W ALONG S SEC LINE 200 FT TO SW COR OF E 200 FT OF SW 1/4 TH N ALONG W LINE OF E 200 T OF SW 1/4 598.56 FT TH NELY 229.97 FT TO BEG

SEC 26 3.00 A. 1982 PART OF SE 1/4 COM AT S 1/4 COR TH N OD 24M 40S E ALONG N&S 1/4 LINE 708.42 FT TH N 60D 49M E 278.48 T TO BEG OF THIS DESC - TH N 14D 00M W 236.24 FT TH N 89D 14M 43S 8 474.03 FT TO A PT ON W LINE OF E 1/2 SW 1/4 SE 1/4 1071.0 FT N 0D 19M 425 ALONG SD W LINE FROM S SEC LINE TH S 0D 19M 42S W ALONG SD W LIN 230.0 FT TH S 89D 14M 43S W 415.55

T TO BEG SEC 26 2.35 A. 1982 PART OF SE 1/4 COM AT S 1/4 COR TH N OD 24M 40S E ALONG N&S 1/4 INE 708.42 FT TH N 60D 49M E 278.48 T TH N 89D 14M 43S E 415.55 FT LINE OF E 1/2 SW 1/4 SE 1/4 TH 1 D 19M 42S W ALONG SD W LINE 515. FT TO N LINE OF S 326.0 FT OF W 1 SW 1/4 SE 1/4 TH S 89D 14M 43S V LONG SD N LINE 200.0 FT TO W LINE OF E 200.0 FT OF W 1/2 SW 1/4 SE 1 TH S 0D 19M 42S W ALONG SD W LINE 326.0 FT TO S SEC LINE TH S 89D 14M 43S W ALONG S SEC LINE 458.97 FT

Totals of Taxes,

TOWNSHIP OF ADA TOWN 7 NORTH RANGE 10 WEST SEC 26 1.50 A. 1982 93.34 LOT 11 DEER RIDGE ESTATES

1982 243.43 PART SE 1/4 NW 1/4 COM 17 FT S 0 00M ALONG E LINE OF DEER RUN /66 FT WIDE/ FROM N LINE OF DEER RIDGE ESTATES TH N OD OOM 7.0 FT TO N LINE OF SD PLAT TH 90D 00M W ALONG N LINE OF SD PLAT 66.0 TTO W LINE OF SD DR TH N 0D 00M LONG W LINE OF SD DR EXT N 355.52 TH 90D 00M W 184.0 FT TH N 0D 00M 256.77 FT TO N LINE OF SE 1/4 NW 1/4 TH N 89D 08M E ALONG N 1/8

1982 1982 597.20

PART OF GOVT LOT 3 COM AT SE COR OF SEC TH W 1392 FT TO CL OF IVER ROAD TH N 39D 40M W ALONG SD ROAD 240 FT TO PLACE OF BEG TH N 39D 40M W 300 FT TH S 50D 20M W TO GRAND RIVER TH SELY ALONG RIVER 300 FT TH N 50D 20M E TO BEG PART OF GOVT LOT 3 & PART OF SE 1/4 SE 1/4 COM 1151.89 FT NELY LONG CL OF HONEY CREEK AVE FROM S SEC LINE TH NELY ALONG SD CL 273.3 FT TO S 1/8 LINE TH S 89D 4M W ALONG S 1/8 LINE 554.15 FT TO A PT 6 FT S 89D 54M W FROM NW COR OF SE 1/4 SE 1/4 TH S 2D 13M W 202.93 T TH N 89D 54M E 229.92 FT TO A PT 246.23 FT N 77D 17M W FROM BEG TH S 77D 17M E 246.23 FT TO BEG SEC 27 T7N R10W 2.56 A. 1982

PART OF GOVT LOT 3 & PART OF SE 1/4 SE 1/4 COM 312.25 FT S 89D 54M W ALONG N LINE OF SE 1/4 SE 14 FROM CL OF HONEY CREEK AVE TH S 5D 35M W 203.76 FT TO BEG OF IS DESC - TH S 5D 35M W 205.11 FT TH N 68D 50M W 14.27 FT TH N 85D 50M W 205.35 FT TH N 2D 13M E 182.67 TH N 89D 54M E 229.92 FT TO BEG SEC 27 0.98 A. 1982 PART OF GOVT LOT 3 & PART OF FROM S SEC LINE TH N 71D 27M W

OF THAT PART OF SE 1/4 SE 1/4 OF EC 27 LYING ELY OF HONEY CREEK AVE EX S 131 FT OF E 112 FT ALSO THAT PART OF NE 1/4 OF SEC 34 COM ON N SEC LINE 799.4 FT W FROM NE COR OF SEC TH W ALONG N SEC LINE 231.6 FT TH S 14.8 FT TO N LINE OF RMER STL M21 /100 FT WIDE/ ELY ALONG SD HWY TO A PT S 27D 07M W FROM BEG TH N 27D 07M E 95.9

SEC'S 27 & 34 T7N R10W 2.12 A. 1982 1836.95 PART OF SW 1/4 COM AT S 1/4

COR TH N 0D 19M 57S W ALONG N&S 1/4 LINE 1347.88 FT TH N 74D 44M 42S 226.43 FT TH N 15D 15M 18S E 139.1 FT TO BEG OF THIS DESC - TH NWLY 192.79 FT ON A 506.55 FT RAD CURVE TO LT /LONG CHORD BEARS N 36D 13M 38.6S W 191.63 FT/ TH N 42D 52M **IOS E TO CL OF GRAND RIVER DR T** NWLY ALONG SD CL TO A PT WHICH IS 198 FT E & 1131.75 FT N 46D 20M W **CL OF GRAND RIVER DR** FROM SE COR OF NE 1/4 SW 1/4 TH S 43D 56M W 492 FT TH S 70D 17M W TO NLY LINE OF HWY M21 RELOCATED SELY ALONG NLY LINE OF SD RE OCATED HWY TO A LINE BEARING S 64D 32M 58S W FROM BEG TH N 64D 32M 58S E TO BEG

AWOODSNO.1

ADA WOODS NO.1 OF S LINE OF GTW RR R/W /100 F WIDE/ EX ADATOWNE NO.1 & EX ADATOWNE NO.4 & EX ADATOWNE

SEC 29 2.50 A. 1982 2418.53

76 PART SE 1/4 COM 1872.2 FT SELY LONG FORMER CL OF HWY M21 FROM N&S 1/4 LINE TH SELY ALONG SD CL 107 FT TO A LINE WHICH IS PAF WITH & 360 FT W FROM E LINE OF V 3/4 E 1/2 SE 1/4 TH S PAR WITH SD E INE 655.83 FT TO NLY LINE OF GTW RR R/W /100 FT WIDE / TH SWLY ALONG SD R/W LINE TO A LINE BEAR ING SWLY PERP TO SD FORMER C FROM BEG TH NELY 732.5 FT TO BEG EX THAT PART LYING NLY OF SLY INE OF HWY M21 RELOCATED ALSO THAT PART OF W 5/6 E 3/4 SE 1/4

YING S OF S LINE OF GTW RR R/W 100 FT WIDE / EX W 30 A. SEC 29 23.62 A. 1982 2788.60 77 PART OF NE 1/4 COM AT INT OF LINE OF W 1/2 E 1/2 NE 1/4 & CL OI CARL DR TH N 340.84 FT TH S 44D 29M W 218 FT TH S 3D 11M E 285.75 FT TC OF CARL DR TH NELY ALONG SD 169.43 FT TO BEG

ORCHARD HOMES PL 79 LOT 164 **ORCHARD HOMES P**

80 LOT 242 ADACROFT COMMONS

Supplement To The Grand Valley Ledger - Wednesday, February 6, 13, 20, 1985 - Page 11

The Grand Valley Ledger

Totals of Taxes, interest and

LINE 470.0 FT TO NAS 1/4 LINE TH S 00M ALONG N&S 1/4 LINE 636.40 TO A LINE BEARING 90D 00M E FROM BEG TH 90D 00M W 220.0 FT TO

1982	288.80
1982	366.34

1982	1231.88
LAT 1982	349.96
LAT	701 97

	1000	1.01	.07
SI	NO.8		
	1000	1000	

- 1982 325.22

Totals of Taxes, Interest and Charges Due in Said Years

TOWNSHIP OF ADA

TOWN 7 NORTH RANGE	IO WEST
ADACROFT COMMONS NO. 198	7 325.22
83 LOT 226 ADACROFT COMMONS NO.	8 331.10
84 LOT 151 ADACROFT COMMONS NO.	
	90.25
ADACROFT COMMONS NO. 198	6 2 348.73
86 LOT 152 ADACROFT COMMONS NO.	
87 LOT 176	2 348.73
	325.22
88 LOT 175 ADACROFT COMMONS NO.	
89 S 213 FT OF W 104.5 FT OF NE 1/4	2 348.73 OF E 209.0
SEC 32 0.51 A. 198: 90 LOT 53	2 1026.44
ADACROFT COMMONS NO.	2 354.60
91 LOT 54 ADACROFT COMMONS NO.:	
	354.60
FOREST HILLS GARDENS N	0.1
1981	- mindering

FOREST HILLS GARDENS 1982 2442.7 PART SW 1/4 COM 235.0 FT N 64D 55M E ALONG NLY LINE OF FORES HILLS GARDENS NO.3 FROM INT OF NLY LINE OF SD PLAT & W SEC LINE H N 64D 55M E ALONG NLY LINE O D PLAT 150.0 FT TH N 5D 45M 51.58 FT TH N 70D 15M W 112.0 FT H N 87D 30M W 37.70 FT TH S 2D 30M 30.0 FT TH N 87D 30M W 100.0 FT TH S 2D 30M W 83.0 FT TH S 19D 32M 259.80 FT TO BEG

SEC 32 1.52 A. 1982 2682.8 PART NE 1/4 COM AT SE COR OF OT 78 OF ADATOWNE NO.2 TH LONG S LINE OF SD PLAT EXT E T LINE BEARING S 2D 00M E FROM MOST SLY COR OF LOT 75 OF SD PLAT TH N 2D 00M W 196.72 FT TO MOST SLY COR OF SD LOT 75 TH WLY O SE COR OF LOT 77 OF SD PLAT TH SWLY ALONG SLY LINE OF SD LOT 7 TO ELY LINE OF LOT 78 OF SD PLAT H SELY TO BEG SEC 33 1.77 A. 1982

LOT 25 ALSO SLY 1/2 OF THAT PART OF VAC ALLEY ADJ THERETO ON THE N BLK 2 CITIZENS' PLAT OF THE VILLAGE ADA

PART OF N 1/2 OF SEC COM AT INT OF SELY LINE OF ADA DR /66 FT WIDE/ & SLY LINE OF STL M21 /200 F WIDE/ TH S 80D 30M W ALONG SELV INE OF SD DR 150 FT TH S 9D 30M 150 FT TH \$ 85D 36M E 222.09 FT TH 17D 12M W 10.68 FT TO BEG OF THIS DESC - TH S 72D 48M E 145.0 FT TH N 17D 12M E 162.67 FT TO SWLY LINE OF STL M21 TH ELY ALONG SD HWY INF TO FORMER LT BANK OF THOR NAPPLE RIVER TH SWLY ALONG SD RIVER BANK TO A LINE BEARING S 17D 12M W FROM BEG TH N 17D 12M TO BEG EX THAT PART LYING E OF LINE BEARING S 22D 29M E FROM A PT WHICH IS 517 FT S 9D 25M E OF 330 FT N 80D 35M F FROM N 1/4 COR SEC 34 12.66 A. 1982 1753.95

LOTS 10 & 11 ALSO SELY 1/2 OF OT 12 ALSO NELY 91 FT OF LOTS 18 19 ALSO NELY 91 FT OF SELY 1/2 OF LOT 17 BLK 7 DALRYMPLE & DUNN'S PLAT OF THE VILLAGE OF ADA

1982 638.78 LOT 72 HORNAPPLEDOWNS 1982 891.52 THAT PART OF LOT 11 BLK 3 VIL

AGE OF SOUTH ADA & OF N 1/2 OF SEC 34 T7N R10W COM 18 FT NWLY LONG NLY LINE OF FASE ST FROM MOST SLY COR OF SD LOT 11 NWLY 80.2 FT TO MOST WLY COR (LOT 11 TH NELY PERP TO FASE 132 FT TH SELY PAR WITH FASE ST 80.2 FT TH SWLY PERP TO FASE ST 132 FT TO BEG 1982 1297.2

PART OF GOVT LOTS 2 & 3 COM ON CL OF STL M21 712.5 FT S 38D 44M ALONG SD CL FROM N LINE OF OVT LOT 2 TH S 38D 44M E 200 FT TH S 51D 16M W 1027 8 FT TO GRAND RIVER TH NWLY ALONG SD RIVER AP. PROX 200 FT THN 51D 16ME TO BEG

SEC35 4.65A. 1982 2271.66 102 PART OF GOVT LOTS 2 & 3 COM 1512.5 FT S 38D 44M F ALONG CL OF FULTON ST FROM N LINE OF GOVT 2 TH S 38D 44M E ALONG SD CL 200 FT TH S 51D 16M W 1069 FT M/L O RT BANK OF GRAND RIVER TH WLY ALONG SD RIVER BANK 100 FT M/L TO A LINE BEARING S 51D 16M W OF BEG TH N 51D 16M E 1058 FT M/L

SEC 35 4.88 A. 1982 227.36 103 PART OF GOVT LOT 3 COM ON CL OF STL M21 1712.5 FT S 38D 44M ALONG SD CL FROM N LINE OF 30VT LOT 2 TH S 38D 44M E 412 FT H S 51D 16M W 1059 FT TO GRAND RIVER TH NWLY ALONG SD RIVER 412.12 FT TH N 51D 16M E 1069 FT TC

SEC 35 10.00 A. 1982 920.55 104 PART OF GOVT LOT 3 COM ON CL OF STL M21 AT A PT 2124.5 FT S AND 44M E OF N LINE OF GOVT LOT TH S 51D 16M W 1059.2 FT TO BANK OF GRAND RIVER TH SELY ON SD BANK 205.6 FT TH NELY TO A PT 226 SELY OF BEG TH NWLY 226 FT TO

SEC 35 4.00 A 105 N 295 FT OF S 460 FT OF E 264 **T OF NE 1/4** SEC36 1.79 A. 1982 1771.64

106 N 1/2 SW 1/4 SE 1/4 SEC 36 20.00 A. 1982 1032.53

TOWNSHIP OF ADA

TOWN 6 NORTH RANGE 10 WEST 07 PART OF SE 1/4 COM AT E 1/4 COR TH W 990 FT TH S TO A PT 330 T N OF CL OF STL M21 TH SELY PAR VITH SD CL 660 FT TH N 41.25 FT TH SELY 467 FT TO A PT 307 FT NELY FROM A PT ON SD CL 272.25 FT NWLY LONG SD CL FROM E SEC LINE TH SWLY 307 FT TO SD PT ON SD CL SELY ON SD CL 272.25 FT TO E SEC LINE TH N TO BEG SEC1 37.00 A. 1982 1099.22

TOWNSHIP OF ALGOMA TOWN 9 NORTH RANGE 11 WEST 108 THAT PART OF S 693 FT OF SE 1/4 NW 1/4 LYING W OF W LINE OF PENN RR R/W /100 FT WIDE/ EX W 841.5 FT

Totals of Taxes, Interest and **Charges** Due

TOWNSHIP OF ALGOMA **TOWN 9 NORTH RANGE 11 WEST**

E 330 FT OF W 660 FT OF N 545 FT OF NEFRL 1/4 NEFRL 1/4 SEC 1 4.13 A. 1982 919.52 S 132 FT OF E 330 FT OF NE 1/4 SEC1 4.13 A.

SEC1 1.00 A. 1982 731.34 S 1/2 SE 1/4 EX W 1310 FT & EX S 23.5 ACRES OF REMAINDER SEC1 16.80 A. 1982 663.40 112 SW 1/4 NW 1/4 EX N 250 FT & EX S 300 FT OF W 295 FT & EX E 282 FT OF REMAINDER

SEC 3 23.40 A. 1982 903.84 113 S 132 FT OF N 792 FT OF E 330 FT OF SE 1/4 NE 1/4 SEC4 1.00 A. 1982

114 S 216.69 FT OF N 466.69 FT OF W 466.69 FT OF SW 1/4 NE 1/4 SEC 5 2.32 A. 1982 1077.0 W 300 FT OF E 897.4 FT OF S 396 FT OF SE 1/4 NWFRL 1/4

1982 575.86 SEC6 2.73A. 116 NWFRL 1/4 NEFRL 1/4 EX N 40 A. SEC 6 T9N R11W 8.28 A.

1982 225.58 117 SW 1/4 NEFRL 1/4 EX N 250 FT & EX S 350 FT OF E 225 FT SEC 6 30.48 A. 1982 689.03

118 PART GOVT LOT 1 COM AT W 1/4 COR TH S 89D 50M E 474.45 FT TH N 1D E 43 FT TH N 44D 42M E 153.75 FT O BEG THIS DESC - TH N 27D 52M F 66 FT TH S 60D 31M E 100 FT M/L T SHORE LINE OF CAMP LAKE TH SWL LONG SD SHORE LINE TO A LINE BEARING S 60D 31M E FROM BEG T 1 60D 31M W 100 FT M/L TO BEG

1982 737.5 SEC7 0.15 A. PART GOVT LOT 1 COM 366.4 F N OD 52M E ALONG W SEC LINE FROM W 1/4 COR TH S 89D 50M E 369.24 F PAR WITH S LINE OF GOVT LOT 1 T N 5D 10M E 90.91 FT TH N 83D 07M W 378.35 FT TO W SEC LINE TH S 0D 52M

W 133.6 FT TO BEG		
SEC7 1.12 A.	1982	1039.32
120 LOT 80 BLK A		
CAMPLAKE RESORT	1982	21.48
121 LOT 53 BLK A		
CAMPLAKE RESORT	1982	210.19
122 LOT 26 BLK A		
CAMPLAKE RESORT	1982	381.86
123 LOT 33 BLK A		
CAMP LAKE RESORT	1982	414.19
124 LOTS 17 & 19 BL	KA	
CAMP LAKE RESORT	1982	327.97
125 LOT 19 BLK B		
CAMP LAKE RESORT	1982	21.48
126 LOT 40 BLK C		

CAMPLAKE RESORT 1982 462.68 127 PART OF GOVT LOT 2 COM 35 FT S 6D 44M W ALONG W LINE OF BLK OF CAMP LAKE RESORT FROM N COR OF LOT 48 BLK C OF SD PLAT TH S 6D 44M W 71.7 FT TO NE COR O OT 63 BLK C TH N 89D 50M W ALONG N LINE OF SD LOT 66 FT TH N 6D 44M 71.7 FT TO A PT W FROM BEG TH E 66 FT TO BEG SEC 7 T9N R11W 0.10 A

ALSO LOTS 45 46 & 47 BLK C ALSO OT 48 EX NLY 35 FT BLK C ALSO LOT 56 TO 62 INCL BLK C ALSO PART O OT 63 BLK C DESC AS - COM AT NW COR OF SD LOT 63 TH S ALONG W LINE OF SD LOT TO SE COR OF LOT 62 BLK C TH ELY TO SW COR OF LOT 46 BLK C TH NLY ALONG E LINE O SD LOT 63 TO NE COR THEREOF T N TO BEG

CAMPLAKERESORT 1982 301.0 128 S 1/2 NW 1/4 EX N 624 FT OF W 600 FT & EX E 1050 FT SEC9 39.58 A. 1982 672.84 129 S 1/2 SW 1/4 NE 1/4 ALSO N 1/2

N 1/4 SE 1/4 SEC 9 40.00 A. 1982 459.53 130 E 247.5 FT OF W 412.5 FT OF S 528 FT OF E 50 A. OF W 1/2 SE 1/4 EX

> SEC 10 2.72 A. 1980 820.23 1981 839.86

TOTAL 1660.0

131 THAT PART OF FOL DESC LYING NLY OF NLY LINE OF STL M-57 BEL(CATED - S 1/2 SE 1/4 EX E 1930.5 FT SEC 12 13.81 A. 1982 4407.36 132 E 275.0 FT OF SE 1/4 SE 1/4 EX N 460 FT & EX S 562.5 FT & EX THAT PART OF REMAINDER LYING NLY OF SLY LINE OF STL M-57 RE LOCATED

SEC 12 1.71 A. 1982 1250.14 133 W 155.5 FT OF E 430.5 FT OF SE 1/4 SE 1/4 EX N 460 FT & EX S 562. FT & EX THAT PART OF RE MAINDER YING NLY OF SLY LINE OF STL M57 RELOCATED ALSO N 150 FT OF S 562.5 OF W 100.5 FT OF E 430.5 FT O

SEC 12 1.49 A. 1982 291.6 S 346.50 FT OF E 430.50 FT OF SEC 12 3.42 A. 1982 288.10

THAT PART OF \$ 412.5 FT OF W 869.5 FT OF SW 1/4 SE 1/4 LYING SLY **FSLY LINE OF STLM-57 RELOCATED** EX W 314.41 FT

SEC12 4.46A. 136 S 264 FT OF N 1105.5 FT OF SW 4 NW 1/4 E OF PENN RR SEC 13 4.00 A. 1982 940.23

THAT PART SE 1/4 NE 1/4 LYING W OF CL OF NORTHLAND DR & N OF OF PORTER HOLLOW DR EX I 77.5 FT OF E 280.5 FT & EX COM AT E COR THEREOF TH NLY ALONG CL OF NORTHLAND DR 96.2 FT TH N 80D 42M W 370 FT TH S 142 FT TO CL OF PORTER HOLLOW DR TH ELY ALONG CLOF PORTER HOLLOW DR TO BEG SEC13 15,94A, 1982 475,74

PART NE 1/4 COM ON CL OF NORTHLAND DR AT INT OF N 1/8 LINE TH W 280.5 FT TH SWLY PAR WITH SD CL 257.21 FT TH E 280.5 FT TO SD CL HNELY ON SD CL 257.21 FT TO BEG SEC13 1.65A. 1982 351.22 PART SE 1/4 NE 1/4 COM 257.21

SWLY ALONG CL OF NORTHLAND DR FROM N 1/8 LINE TH W PAR WITH N 1/8 LINE 280.5 FT TH SWLY PAR ITH SD CL 155.29 FT TH E PAR WITH N 1/8 LINE 280.5 FT TO SD CL TH NELY ALONG SD CL 155.29 FT TO BEG SEC 13 1.00 A. 1982 595.69

PART NE 1/4 COM AT INT OF CL OF NORTHLAND DR & CL OF PORTEF HOLLOW DR TH NLY ALONG CL OF NORTHLAND DR 96.2 FT TH N 80D 42M W 370 FT TH S 142 FT TO CL OF POR ER HOLLOW DR TH ELY ALONG CL F PORTER HOLLOW DR TO BEG SEC 13 1.00 A. 1982 1011.8

W 323.0 FT OF E 513.0 FT OF THAT PART OF E 1/2 SW 1/4 LYING NLY OF CL OF PORTER HOLLOW DR SEC 13 1.96 A. 1982 1401.78 142 S 115 FT OF E 207.8 FT OF W

1056 FT OF NW 1/4 SW 1/4 ALSO THAT PART OF N 33 FT OF SW 1/4 SW 1/4 YING W OF W LINE OF PENN RR R/W & E OF A LINE BEING 848.2 FT E OF W LINE OF SEC SEC 13 0.70 A. 1982 80.42

143 PART OF NW 1/4 SW 1/4 COM 264 FT W FROM NE COR OF SW 1/4 SW 1/4

Sale No. Description or Parcel Sec. or Bill Acres Sec. or Bill Acres Sec. or Bill Acres Parcel Description Cytates of Laxes Unterest and Cytates of Laxes Uninghen Cytates of Laxes Uninghen Cytates of Laxes Description Cytates of Laxes Description Cytates of Laxes Description Cytates of Laxes Description Cytates of Laxes Description Cytates of Laxes Description Cytates of Cytates Description Cytates of Cytates Cytates of Cytates Description Cytates of Cytates C	Sec. or Acres Acres Vests fo Which Delingu	Interest and Charges Due in Said Years Dollars Cents	Sale No. Description or Parcel Sec. or B Acres Vears for Which Delinquest	Totals of Taxes, Interest and Charges Due in Said Years Dollars Cents
--	---	---	--	---

TOWNSHIP OF ALGOM/ TOWN 9 NORTH RANGE 11 WEST

TH N TO ANGLING HWY TH SELY ALONG SD HWY TO S 1/8 LINE TH W

SEC 13 0.05 A. 1982 302.44 144 PART W 1/2 SW 1/4 COM AT SW COR OF SEC TH N ALONG W SEC LINE 339.3 FT TH E ALONG N LINE OF S 1339.3 FT OF SW 1/4 133 FT TH N 00D 18M 47S E 245.0 FT TO BEG OF THIS DESC - TH N 19D 28M 26S E 287.33 FT TO CL OF SUMMIT CT TH SELY ALONG SD CL 676 FT M/L TO CL OF STEGMAN REEK TH SWLY ALONG CL OF SD REEK 375 FT M/L TO A LINE BEARING S 79D 41M 13S E FROM BEG TH N 89D 41M 13S W 545 FT M/L TO BEG

SEC 13 2.95 A. 1982 286.19 145 THAT PART OF S 445.23 FT OF N 945.23 FT OF NE 1/4 SE 1/4 LYING OF W LINE OF NORTHLAND DR EX S 150 FT OF W 1018 FT & EX COM 30 FT SELY ALONG W LINE OF NORTH-LAND DR FROM A PT 795.23 FT S & 109.75 FT W FROM E 1/4 COR TH NWLY TO A PT 795.23 FT S & 131.75 FT W ROM E 1/4 COR TH N 20D 34M W 131.3 FT TH W 90.3 FT TH N 23D 22M W 186.7 T M/L TO A PT 500 FT S FROM E&W 1/4 LINE TH E TO W LINE OF SD DF TH SELY ALONG W LINE OF SD DR TO BEG & EX W 900 FT OF REMAINDER SEC 13 2.00 A. 1982 502.82

146 E 132 FT OF S 264 FT OF W 1/2 W 1/2 SE 1/4 SE 1/4

SEC 13 0.80 A. 1982 936.06 147 PART OF E 1/2 NE 1/4 SE 1/4 COM ON W LINE THEREOF & CL OF HWY H N 264 FT TH SELY PAR WITH SD CL 165 FT TH S 264 FT TO SD CL TH IWLY ON SD CL 165 FT TO BEG SEC 14 T9N R11W 1.00 A.

148 THAT PART OF S 7.50 A. OF N 1/2 SW 1/4 SW 1/4 LYING WLY OF CL OF CEDAR CREEK EX N 30 FT SEC 15 2.00 A. 1982 845.31 149 N 165 FT OF S 365 FT OF E 264

FT OF SW 1/4 SW 1/4 SEC16 1.00 A. 1982 963.85 150 PART OF GOVT LOTS 2 & 3 COM 1021.4 FT E ALONG N 1/8 LINE FROM W SEC LINE TH N PERP TO N 1/8 LINE 254.3 FT TH N 71D 40M E 145 FT M/L SHORE LINE OF CAMP LAKE TH SELY ALONG SD SHORE LINE TO N 1/8 LINE TH W TO BEG

SEC 18 2.59 A.	1982	1620.28	
TEBEAUPLAT 152 LOT 23	1982	1195.58	

TEBEAU PLAT 1982 53.12 153 THAT PART OF NWFRL 1/4 SWFRL 1/4 COM ON W SEC LINE 1791.25 FT N OF SW COR OF SEC TH S 210.65 FT M/L TO A PT 249.5 FT N OF SW COR OF NWFRL 1/4 SWFRL 1/4 H E 208.71 FT TH N 210.65 FT M/L TO PT 208.71 FT E OF BEG TH W 208.71

FT TO BEG 1982 63.90 154 E 325 FT OF N 1072.5 FT OF NW

4 SW 1/4 ALSO W 3 A. OF N 10 A. OF 1/2 SW 1/4 SEC 18 11.00 A. 1982 378.70 155 S 350 FT OF N 410 FT OF E 250

T OF E 1/2 W 1/2 NE 1/4 SEC 19 2.01 A. 1982 1583.58 156 PART OF SWFRL 1/4 COM AT SW COR OF SEC TH N 20 FT TH E 83 FT

TH N 105 FT TH E 600 FT TH S 125 FT H W 683 FT TO BEG SEC 19 1.76 A. 1982 2170.99 PART S 1/2 SWFRL 1/4 COM AT NW COR THEREOF TH E ALONG S 1/8 NE TO SHORE LINE OF NELSON AKE TH SLY ALONG SD LAKE SHORE O W 1/8 LINE TH S ALONG W 1/8 LINE O S SEC LINE TH W ALONG S SE TO A PT 683 FT E FROM W SEC INE TH N PAR WITH W SEC LINE 125 T TH W PAR WITH S SEC LINE TO W ANK OF MEEK CREEK TH NLY ALONG N BANK OF SD CREEK TO SHORE INE OF MEEK LAKE TH NLY ALONG SHORE LINE OF MEEK LAKE TO N LIN OF S 325 FT OF SWFRL 1/4 TH W PAR WITH S SEC LINE TO W SEC LINE TH N TO BEG

1982 683 6 158 N 105 FT OF S 125 FT OF W 83 T OF SWFRL 1/4 SEC 19 0.20 A. 1982 159 N 396 FT OF W 165 FT OF E 835

T OF NE 1/4 SEC 24 1.50 A. 1982 529.88 160 E 541 FT OF S 1/2 NE 1/4 SE 1/4 EX S 82.5 FT OF E 264 FT & EX N 200 T OF S 582.5 FT OF E 200 FT & EX N 00 FT OF S 382.5 FT OF E 435.6 FT & X N 110 FT OF S 492.5 FT OF W 196 FT OF E 396 FT

SEC 24 4.30 A 1982 226.63 N 90 FT OF S 582.5 FT OF E 200 FT OF NE 1/4 SE 1/4

SEC 24 0.41 A. 1982 686.95 162 PART OF S 1/2 N 1/2 OF SEC COM ON W 1/8 LINE 66 FT S FROM NW COR OF SE 1/4 NW 1/4 TH E PAR WITH N /8 LINE 890 FT TH S 257 FT TH W 252 FT TH S TO A PT 660 FT N FROM E&W 1/4 LINE TH W PAR WITH E&W 1/4 LINE O W 1/8 LINE TH N ALONG W 1/8 LINE

SEC 25 11.07 A. 1982 1715.87 E 205 FT OF W 249 FT OF S 440 FT OF SW 1/4 SE 1/4 SEC 28 2.07 A. 1982 820.38

S 165 FT OF W 264 FT OF N 1/2 SW 1/4 NE 1/4 SEC 29 1.00 A. 1982 689.02 165 THAT PART OF S 150 FT OF N 645 FT OF W 353 FT OF E 1156 FT OF

1/4 SW 1/4 LYING ELY OF CL OF SEC 29 1.18 A. 1982 1211.75

166 W 3 A. OF N 1/2 NE 1/4 SE 1/4 SEC 29 3.00 A. 1982 187.86 WFRL 1/2 NW 1/4 EX S 450 FT OF THAT PART LYING E OF A LINE WHICH S 575 FT E OF W SEC LINE ALSO NWFRL 1/4 SW 1/4 SEC 30 103.79 A. 1982 565.08

68 W 275 FT OF E 540 FT OF N 792 T OF E 1/2 SW 1/4 SEC 30 5.00 A. 1962 656.68 69 SFRL 1/2 NWFRL 1/4 EX N 330 FT

OF W 1122 FT & EX S 709.5 FT SEC 31 28.00 A. 1982 957.72 170 THAT PART OF E 1/2 E 1/2 NW 1/4 LYING S OF SELY LINE OF PINE SLAND DR /200 FT WIDE/ EX COM AT NT OF W LINE OF E 1/2 E 1/2 NW 1/4 SELY LINE OF SD DR TH S OD OOM LONG W LINE OF E 1/2 E 1/2 NW 1/4 50 FT TH N 48D 20M E 100 FT TH N 5D 42M E 100 FT TH N 54D 23M E 239.10 FT TH N 48D 45M 10S W 150 FT O SELY LINE OF SD DR TH SWLY LONG SELY LINE OF SD DR 320 FT

SEC 32 33.88 A. 1982 175.52 171 N 1/2 NW 1/4 NW 1/4 EX W 660 FT & EX S 132 FT OF E 330 FT & EX E 264 FT OF REMAINDER

SEC 33 5.80 A. 1982 155.51 172 PART OF NE 1/4 NW 1/4 COM AT PT ON W 1/8 LINE WHICH IS 1344.3 FT 90D 00M E ALONG N SEC LINE & 370 FT S 1D 39M W ALONG W 1/8 LINE ROM NW COR OF SEC TH S 73D 06M 616.39 FT M/L TO CL OF ROGUE IVER TH SWLY ALONG SD CL TO N 1/8 LINE TH WLY ALONG N 1/8 LINE TO N 1/8 LINE TH N ALONG W 1/8 LINE TO BEG

SEC 33 2.97 A. 1982 306.41

TOWNSHIP OF ALGOMA TOWN 9 NORTH RANGE 11 WEST 173 W 1/2 N 1/2 S 1/2 NE 1/4 NE 1/4 EX W 1 A. & EX E 100 FT

SEC 33 3.24 A. 1982 1147.27 N 210 FT OF S 940 FT OF NE 1/4 SEC33 6.36 A. 1982 1001.04 175 NE 1/4 NW 1/4 EX THAT PART LYING SELY OF NWLY LINE OF US131

RELOCATED & EX THAT PART OF 326.32 FT THEREOF LYING NLY OF A LINE 50 FT SLY FROM /MEAS PERP TO & PAR WITH/ RELOCATED CL OF 11

MILE-ELSTNER RD & EX W 20 A. SEC 34 19.53 A. 1982 1889.18 176 S 1/2 SW 1/4 NW 1/4 ALSO SE 1/4 NW 1/4 EX E 450 FT & EX THAT PART OF REMAINDER LYING SELY OF NWLY LINE OF US131 RELOCATED

SEC 34 42.45A. 1982 1699.63 177 W 10 A. OF NE 1/4 NW 1/4 SEC 34 10.00 A. 1982 1748.37 178 E 110 FT OF S 300 FT OF SE 1/4 SE 1/4 EX S 50 FT

SEC 34 0.55 A. 1982 179 PART NE 1/4 COM 1072.75 FT W LONG N SEC LINE FROM NE COR OF SEC TH W ALONG N SEC LINE 210.0 FT TH S PERP TO N SEC LINE 414.86 FT TH E PAR WITH N SEC LINE 210.0 FT TH N 414.86 FT TO BEG

SEC 35 2.00 A. 1982 908.97 W 1/2 SE 1/4 EX S 60 FT SEC 35 78.18 A. 1982 1688.80 E 231 FT OF S 160 FT OF N 379.5

OF NW 1/4 NW 1/4 SEC 36 0.85 A. 1982 882.80 182 PART NW 1/4 NW 1/4 COM ON W 1/8 LINE 379.5 FT S OF N SEC LINE TH

W 231 FT TH N TO A LINE EXT FROM NE COR OF NW 1/4 NW 1/4 TO A PT ON W SEC LINE 1053 FT S OF NW COR JF SEC TH SWLY ALONG SD EXT LINE TO A PT 500 FT N OF N 1/8 LINE TH E TO W 1/8 LINE TH N TO BEG SEC 36 8.81 A. 1982 1320.55

TOWNSHIP OF ALPINE TOWN & NORTH RANGE 12 WEST 183 COM ON N LINE OF SEC 132 FT W OF W LINE OF PM RR R/W TH W 132

TH SLY PAR TO PM RR R/W 330 FT TH E 132 FT TH NLY 330 FT TO BEG SEC1 1.00 A. 1982 643.40 184 COM ON N LINE OF SEC ON W LINE OF PM RR TH SLY ALONG RR 693 FT TH W 132 FT TH NLY PAR TO PM RR 693 FT TH E 132 FT TO BEG EX PARCEL OF LAND IN NE COR 23 FT

EAW & 99 FT NAS USED FOR RR SEC 1 2.00 A. 1982 1287.61 PART NWFRL 1/4 COM 256.2 FT S ALONG W SEC LINE FROM N 1/8 LINE TH S ALONG W SEC LINE 37 FT TH I PERP TO W SEC LINE 1087.89 FT TO W LINE OF C&O RR R/W /100 FT WIDE/ TH NWLY ALONG SD R/W LINE 37.2 FT TH W PERP TO W SEC LINE 1084.36

SEC 1 T8N R12W 0.92 A PART NWFRL 1/4 NEFRL 1/4 186

COM 521.75 FT E OF N 1/4 COR TH S 417.4 FT TH W 208.70 FT TH S 84 FT TH E 10.08 FT TH S TO A PT 686.4 FT N OF N 1/8 LINE TH E 370.30 FT M/L TO A PT 634.95 FT W OF E 1/8 LINE TH N TO A PT ON N SEC LINE 632.10 FT W OF E 1/8 LINE TH W 172.40 FT TO BEG SEC1 5.00 A. 1982 757.08

187 PART NE 1/4 COM ON N SEC LINE AT INT OF A LINE WHICH IS 158.4 FT W OF & PAR WITH E 1/8 LINE TH S PAR WITH E 1/8 LINE TO A PT 686.4 FT N OF N 1/8 LINE TH W PAR WITH N 1/8 LINE 158.4 FT TH N PAR WITH E 1/8 LINE TO N SEC LINE AT A PT 158.4 FT M/L W OF BEG TH E TO BEG SEC1 3.00 A

1982 1390.48 100 FT OF N 685.4 FT OF W 323.13 FT OF NWFRL 1/4 NEFRL 1/4 SEC1 0.74A. 1982 681.29 189 N 100 FT OF THAT PART N 1/2 S 1/2 SW 1/4 LYING W OF PM RR R/W

SEC 1 T8N R12W 3.00 A. 1982 1022.36 190 N 500 FT OF E 115 FT OF W 706 FT OF NWFRL 1/4 NEFRL 1/4 EX N 50

SEC2 1.19A. 191 N 500 FT OF W 243.5 FT OF E 313.5 FT OF NWFRL 1/4 NEFRL 1/4 EX

N 50 F SEC2 2.51 A. 1982 102.04 N 371 FT OF W 124 FT OF E 631 FT OF NEFRL 1/4 NEFRL 1/4 SEC2 1.06A. 1982 1414.36

193 NFRL 1/2 NWFRL 1/4 EX W 150 FT OF E 750 FT OF N 200 FT SEC3 98.31 A. 1982 2164.63 194 NW 1/4 NE 1/4 SEC4 47.00 A. 1982 4849.75

195 E 1/2 NE 1/4 NE 1/4 SEC 4 24.07 A. 1982 529.71 196 W 30 A. OF S 1/2 NE 1/4 ALSO E 30 A. OF NW 1/4 EX E 66 FT SEC4 56.00 A. SEC 4 56.00 A. 1982 1938.61 197 E 50 A. OF S 1/2 NE 1/4

SEC 4 50.00 A. 1982 957.39 198 NE 1/4 NW 1/4 EX N 232 FT OF E 492 FT & EX W 660 FT SEC 11 17.38 A. 1982 594.67 199 W 177.8 FT OF E 569.3 FT OF N 245 FT OF NE 1/4 NW 1/4

SEC 12 1.00 A. 1982 1033.17 200 E 1/2 SW 1/4 NE 1/4 EX S 233 FT OF W 214.5 FT & EX E 236 FT SEC 13 11.70 A. 1982 1412.13 201 S 233 FT OF W 214.5 FT OF E 1/2 SW 1/4 NE 1/4

1982 1395.88 1.15A. 202 PART SW 1/4 COM 67.8 FT N 3D 28M 45S E FROM A PT ON S SEC LIN VHICH IS 214.5 FT 90D 00M W FROM 1/4 COR TH N 3D 28M 45S E 152.57 FT TH N 56D 58M W 228.43 FT TH S 00 04M E 158.49 FT TH S 56D 58M E 217.12

SEC 13 0.78 A. 1982 474.30 203 N 385.6 FT OF S 435.6 FT OF E 300 FT OF SE 1/4 SW 1/4 SEC 14 2.65 A. 1982 1723.42 204 E 600 FT OF N 250 FT OF S 874.7

FT OF THAT PART OF SE 1/4 NE 1/4 YING W OF W LINE OF STL M37 SEC 23 3.44 A. 1982 14203.65

205 LOT 250 WESTGATE VILLAGE NO.5 1982 175.75

206 N 1/2 S 1/2 NE 1/4 NE 1/4 EX PM SEC 25 9.95 A. 1982 981.20

207 PART SW 1/4 COM AT INT OF W SEC LINE & S LINE OF WESTSHIRE DF 60 FT WIDE/ EXT W TH S ALONG W EC LINE 620.0 FT TO S LINE OF N 431 T OF SW 1/4 SW 1/4 TH E ALONG S LINE 213.0 FT TH N PAR WITH W SE TO S LINE OF SD DR TH W TO BEG EX N 175 FT & EX S 213.0 FT 1.09 A 1982 3216.88 208 THAT PART OF S 393 FT OF SW 1/4 SW 1/4 LYING W OF W LINE OF WESTGATE VILLAGE NO.4 EX COM 272.6 FT E & 248 FT N FROM SW COR F SEC TH S 248 FT TH W 272.6 FT TH 295 FT TH E 60 FT TH SELY 216.37 T TO BEG & EX N 52.83 FT OF E 120 T & EX COM ON S SEC LINE 272.60 T E FROM SW COR OF SEC TH E 100 FT TH N 170.0 FT TH W 100 FT TH S 170.0 FT TO BEG SEC25 4.78 A.

1982 1568.88 209 LOT 51

TOWNSHIP OF ALPINE TOWN & NORTH RANGE 12 WEST

WESTGATE MEADOWS NO.1 THAT PART OF SE 1/4 COM AT S 210 /4 COR OF SEC TH N 89D 54M 30S LONG S SEC LINE 303.6 FT TO BE OF THIS DESC - TH N OD 24M 30S 297 FT TH N 89D 54M 30S E 165 FT TH S OD 24M 30S W 297 FT TO S SEC LINE H S 89D 54M 30S W 165 FT TO BEG SEC25 1.13A. 1982 607.84 S 103 FT OF N 153 FT OF W 100

OF E 200 FT OF NW 1/4 NE 1/4 SEC 26 T8N R12W 0.24 A. 212 W 208.72 FT OF N 208.72 FT OF

12 W 208.72 FT OF N 208.72 FT OF 1700.28 FT OF SW 1/4 SEC 29 1.00 A. 1982 874.71 213 PART SW 1/4 NW 1/4 COM AT W 1/4 COR TH E ALONG E&W 1/4 LINE 1/4 COR TH E ALONG E&W 1/4 LINE 039.7 FT TO A PT 275.0 FT W FROM SE COR OF SW 1/4 NW 1/4 TH N PAR WITH W 1/8 LINE 300.0 FT TO CL OF HOPKINS CREEK TH NELY ALONG ST CL 191.4 FT TH E PAR WITH E&W 1/4 LINE 95.0 FT TO CL OF FRUITRIDGE TH NLY ALONG SD CL 125.0 FT TH S 60D 50M W 291.8 FT TH W PAR WITH E&W 1/4 LINE 974.0 FT TO W SEC INE TH S 414.1 FT TO BEG ALSO THAT PART OF N 247.0 FT OF NW 1/4 SW 1/4 YING WLY OF CL OF SAND CREEK SEC 32 13.60 A. 1982 3719.72 214 S 332.0 FT OF N 579.0 FT OF NW

SEC 32 10.06 A. 1982 73.39 215 S 170.9 FT OF N 749.9 FT OF NW 1/4 SW 1/4

SEC32 5.18 A. 1982 239.53 216 N 220 FT OF E 660 FT OF S 1650 FT OF SE 1/4

SEC 35 3.33 A. 1982 1716.24 217 LOT 13 HEATHERWOOD HILLS ALSO LOT 13A HEATHERWOOD HILLS EXTENSION

218 E 132 FT OF W 528 FT OF S 330 FT OF NW 1/4 NE 1/4 SEC 36 1 00 4 SEC 36 1.00 A. 1982 609.20 219 S 95 FT OF N 660 FT OF NE 1/4 NE 1/4 LYING W OF LAMOREAUX BLVD

EX W 200 FT SEC 36 0.62.A. 1982 524.99 220 N 150 FT OF S 515 FT OF E 150 FT OF W 559.5 FT OF SW 1/4 NE 1/4

SEC 36 0.51 A. 1982 92.88 HACHMUTHPLAT 1982 1513.35

222 LOT 3 HACHMUTHPLAT

223 PART OF SW 1/4 COM 606.0 FT N 89D 34M W ALONG S SEC LINE FROM 1/4 COR TH N 38D 49M E 93.02 F TH N 37D 47M W 288.4 FT TH N 28D 47M W 60.0 FT TO A PT 183.4 FT S 28D 47M E FROM CL OF 4 MILE RD TH SWLY PAR WITH CL OF SD RD 180.0 TH N 28D 43M 105 W 183.4 FT T L OF SD RD TH SWLY ALONG SD C OW 1/8 LINE TH S ALONG W 1/8 LINE 147.24 FT TO SW COR OF SE 1/4 SW /4 TH S 89D 34M E ALONG S SEC LINE TO BEG EX COM AT SW COR THEREOF TH S 89D 34M E ALONG S SEC LINE 357.4 FT TH N 7D 47M W 68.2 FT TH N 37D 47M W 185.0 FT TO CL OF 4 MILE RD TH SWLY ALONG ST W 1/8 LINE TH S ALONG W 1/8 LINE 147.24 FT TO BEG

SEC 36 2.54 A. 1982 429.56 PART OF LOT 8 COM AT SE COR OF SD LOT TH N ALONG E LOT LIN TO S LINE OF N 66 FT OF SD LOT W PAR WITH N LOT LINE TO SLY LOT LINE TH SELY TO BEG ALSO LOTS # 10 & 11 OAKRIDGE PLAT ALSO S 131 T OF E 60 FT OF W 524.68 FT OF THAT PART OF E 1/2 SE 1/4 LYING N OF STOWELL'S TERRACE ADD & S OF CL OF 4 MILE RD

SEC 36 0.19 A. 1982 726.22 225 LOTS 121 & 122 STOWELL TERRACE ADDITION

226 LOTS 129 & 130 EX E 22 FT OF LOT 129 STOWELL TERRACE ADD 1981 544.31

1982 541.02 TOTAL 1085.33

TOWNSHIP OF BOWNE TOWN 5 NORTH RANGE 9 WEST 227 W 1/2 OF LOTS 2 & 3

/ILLAGE OF ALTO 228 PART OF NW 1/4 COM 356 FT N F SE COR OF N 1/2 NW 1/4 TH N 128 TH W 290 FT TH S 113 FT TH E 125 T TH S 15 FT TH E 165 FT TO BEG

SEC4 1.04A. 1982 906 57 229 N 60 FT OF S 126 FT OF E 165 FT OF N 1/2 NW 1/4 SEC4 0.22 A 230 S 66 FT OF N 198 FT OF E 271 FT

OF SE 1/4 NW 1/4 SEC4 0.40 A 1982 1725.87 SE 1/4 EX N 1694.32 FT & EX S 473 FT

SEC 4 29.19 A. 1982 102.22 232 N 1100 FT OF S 1846 FT OF E 396 FT OF E 1/2 E 1/2 SE 1/4

SEC5 10.00 A. 1982 1132.30 233. S 1/2 N 1/2 SWFRL 1/4 EX COM AT SW COR THEREOF SD PT BEING 1319.19 FT N 00D 31M 55S W ALONG N SEC LINE FROM SW COR OF SEC H N 00D 31M 55S W ALONG W SEC LINE 659.59 FT TO N LINE OF S 1/2 N 1/2 SWFRL 1/4 TH S 89D 31M 56S F ALONG SD N LINE 1235.09 FT TH S 02D 11M 38S W 310.19 FT TH S 01D 21M 07S E 349.09 FT TO S 1/8 LINE TH N 89D 33M 23S W 1225.31 FT TO BEG

SEC 6 T5N R9W 20.23 A. 234 N 235 FT OF S 605 FT OF W 212 T OF SW 1/4 SW 1/4 SEC9 1.14A. 1982 913.89 235 NW 1/4 SE 1/4

SEC 10 40.00 A. 1982 1612.86 THAT PART OF S 300 FT OF SW 1/4 LYING ELY OF ELY SHORE OF AMPBELL LAKE & SWLY OF CL OF **84TH S1**

SEC 18 T5N R9W 2.09A 1982 237 E 210 FT OF W 1630 FT OF S 1/2 838.27 SW 1/4 EX COM AT SE COR THEREOF TH N 650 FT PAR W SEC LINE TH W 200 FT PAR S SEC LINE TH S 400 FT PAR W SEC LINE TH E 180 FT PAR SEC LINE TH S 250 FT PAR W SEC LINE O S SEC LINE TH E 20 FT TO BEG EC23 4.41 A. 1982 1149.19 PART OF SW 1/4 COM 210.0 FT ALONG W SEC LINE FROM W 1/4 COR TH S ALONG W SEC LINE 264.0

TH E PERP TO W SEC LINE 330.0 TH N PAR WITH W SEC LINE 264.0 FT TH W 330.0 FT TO BEG SEC 29 2.00 A. 1982 1955.93 239 SW 1/4 EX S 264 FT OF W 165 FT & EX N 300 FT OF W 200 FT

SEC 32 157.62 A. 1982 2629.53 240 S 171.6 FT OF W 414.0 FT OF SW 1/4 SE 1/4

SEC 33 1.63 A. 1982 710.52 THAT PART OF W 264 FT OF E 825 FT OF W 1/2 SE 1/4 S OF CREEK

SEC 33 3.00 A. 1982 504.85 242 PART SE 1/4 COM 196 FT NWLY ALONG CL OF WOLF ST FROM WLY LINE OF FORMER PM RR R/W TH SELY ALONG SD CL 196 FT TH NELY ALONG VLY LINE OF SD RR R/W 285 FT TH NWLY 196 FT TO A PT 227 FT NELY FROM BEG TH SWLY 227 FT TO BEG SEC 36 1.00 A. 1982 993.27

TOWNSHIP OF BYRON TOWN 5 NORTH RANGE 12 WEST

243 LOTS 17 & 18 BLK 1 CUTLER GARDENS 1982 196.14 244 LOTS 9 & 10 BLK 1

CUTLER GARDENS 1982 508.57 245 LOTS 29 & 30 BLK 2 CUTLER GARDENS 1982 1076.05 46 LOTS 17 & 18 ALSO W 18 FT OF OT 16 BLK 4

CUTLER GARDENS 1982 930.38 247 LOT 3 & N 1/2 OF LOT 2 BLK 4 CUTLER GARDENS 1982 1128.91 248 S 132 FT OF N 726 FT OF THAT PART OF NE 1/4 SE 1/4 LYING E OF

FORMER MICH RR R/W EX E 563 FT SEC1 0.92A. 1962 865.31 249 S 495 FT OF E 120 FT OF W 284.6 FT OF SW 1/4 NE 1/4 EX S 250 FT OF E 90 FT SEC2 0.84 A. 250 S 495 FT OF SW 1/4 NE 1/4 EX E

016 FT & EX W 284.6 FT SEC2 1.37 A. 1982 78.22 PART NW 1/4 SW 1/4 COM 583 FT S ALONG W SEC LINE FROM W 1/4 COR TH S ALONG W SEC LINE 120 FT TH E PERP TO W SEC LINE 260 FT TH

PAR TO W SEC LINE 120 FT TH W SEC2 0.72A. NW 1/4 SW 1/4 EX N 260 FT OF 480 FT & EX COM 583 FT S ALONG SEC LINE FROM W 1/4 COR TH I LONG W SEC LINE 120 FT TH E PERF O W SEC LINE 260 FT TH N PAR WITH

W SEC LINE 120 FT TH W 260 FT TO BEG & EX N 188 FT OF REMAINDER ALSO N 188 FT OF W 682.3 FT OF NW 1/4 SW 1/4 SEC2 35.72 A. 1982 2936.56 3 E 1/2 NE 1/4 SE 1/4 EX COM 258

FT S ALONG E SEC LINE FROM E 1/4 COR TH S ALONG E SEC LINE 415 FT TH W PERP TO E SEC LINE 420 FT TH N PAR WITH E SEC LINE 150 FT TH E PERP TO E SEC LINE 255 FT TH N PAR WITH E SEC LINE 265 FT TH E 165 FT TO BEG & EX S 264 FT SEC3 13.55 A. 1982 568.04

254 S 15 A. OF N 30 A. OF W 1/2 NWFRL 1/4 EX COM AT NW COR OF SD S 15 A. AT A PT WHICH IS 492.65 FT S OD 28M 20S W FROM NW COR OF SEC TH S OD 28M 20S W ALONG W SEC LINE 372.01 FT TH N 66D 19M 10S 889 FT TO N LINE OF SD S 15 A. TH 88D 56M 40S W 811.21 FT TO BEG SEC4 11.54 A. 1982 506.03 255 W 217 FT OF S 518.4 FT OF SW

1/4 SW 1/4 SEC 4 2.58 A. 1982 1882.51 256 N 165 FT OF W 117 FT OF E 303 FT OF NW 1/4 SE 1/4 SEC 4 T5N R12W 0.44 A.

N 165 FT OF E 186 FT OF NW 1/4 SE 1/4 SEC 4 T5N R12W 0.70 A.

1982 809.82 258 S 1/2 N 1/2 NW 1/4 EX N 100.0 FT

OF W 286.0 FT & EX S 286.0 FT OF W

SEC 5 30.97 A. 1982 940.05 259 W 323 FT OF S 150 FT OF N 990

260 N 990 FT OF NW 1/4 EX W 1760 FT

261 S 194 FT OF N 774 FT OF W 235

SEC6 1.05 A. 1982 1138.01 262 THAT PART OF W 60 A. OF

SWFRL 1/4 LYING S OF A LINE EXT S

87D 02M 25S W FROM A PT ON N&S

1/4 LINE WHICH IS 645.95 FT S 0D 11M

55S W FROM CEN OF SEC EX COM 957

COR TH E PERP TO W SEC LINE 520

TO BEG & EX S 700 FT

SEC6 27.39 A.

SEC6 0.96 A.

E TO BEG

FT TO BEG

SEC7 11.46A.

267 S 1/2 N 1/2 NE 1/4

SEC10 1.00 A

FT OF NW 1/4 NW 1/4

SEC11 4.39 A.

M/L TO BEG EX N 145 FT

273 LOT 23

OUMA PLAT

DOUMA PLAT

BROWNE'S PLAT

BROWNE'S PLAT

274 LOT 24

275 LOT 20

FT OF E 330 FT

FT TO BEG

FT S ALONG W SEC LINE FROM W 1/4

T TH S PAR WITH W SEC LINE 210 FT

H W 520 FT TO W SEC LINE TH N 210

263 N 367.5 FT OF E 114.55 FT OF W

264 PART SWFRL 1/4 & SE 1/4 COM

350.33 FT W ALONG S SEC LINE FROM

E COR OF W 1/2 W 1/2 SE 1/4 TH N

AR WITH E LINE OF W 1/2 W 1/2 SE

/4 1183.53 FT TH W 673.67 FT TO A

T ON W LINE OF E 360 FT OF SWFRL

1/4 WHICH IS 1223.31 FT N ALONG SD

W LINE FROM S SEC LINE TH S ALONG

N LINE OF S 279 FT OF SWFRL 1/4 TH

TO CL OF RUSH CREEK BRANCH TH

LY ALONG SD CL TO S SEC LINE TH

265 PART NW 1/4 COM AT NW COR

OF SEC TH N 88D 03M 38S E ALONG

SEC LINE 948.61 FT TO W LINE OF

330 FT OF NW 1/4 NW 1/4 TH S 00D

OM 19S W ALONG SD W LINE 533.95

FT TH S 89D 14M 52S W 956.89 FT TO

W SEC LINE TH N 1D 19M 17S E 514.54

266 PART NW 1/4 COM 514.54 FT S

FROM NW COR OF SEC TH S 1D 19M

17S W ALONG W SEC LINE 363.0 FT

TH N 89D 14M 52S E 963.09 FT TO W

TH N 00D 20M 19S E ALONG SD W LINE

362.83 FT TO A PT 503.92 FT S 00D

20M 19S W ALONG W LINE OF E 330

FT OF NW 1/4 NW 1/4 FROM N SEC

LINE TH S 89D 14M 52S W 956.86 FT

SEC7 7.99A. 1982 1372.12

NE 1/4 SE 1/4 EX S 311.14 FT OF

SEC 10 40.00 A. 1982 1064.0

12 · EX MESA VERDE PLAT ALSO

100 - 1 OF S 311.14 FT OF E 1/2 NE

1/4 SE 1/4 ALSO E 1/2 NW 1/4 SE 1/4

EX N 495 FT OF W 330 FT & EX N 330

269 PART OF SE 1/4 COM 463.86 FT

N OF SE COR OF SEC TH N 329.5 FT

TO A PT 463.86 FT W OF E SEC LINE THW 132.6 FT TH S 329.5 FT TH E 132.6

270 W 1/2 SE 1/4 NW 1/4 ALSO NW

271 N 1/2 OF FOL DESC - N 1/2 NW

1/4 NW 1/4 EX N 66.0 FT OF E 230.0 FT

MAINDER ALSO N 110.0 FT OF W 210.0

272 PART NE 1/4 NW 1/4 COM 769.6

T W ALONG N SEC LINE FROM N 1/4

COR TH S PAR WITH N&S 1/4 LINE TO

N 1/8 LINE TH W ALONG N 1/8 LINE TO

E LINE OF HWY US-131 TH NLY ALONG

276 LOT 23 ALSO W 15 FT OF LOT 24

PART OF SW 1/4 SW 1/4 COM ON

W LINE OF PENN RR R/W 33 FT N

FROM S SEC LINE TH W 43.35 FT TH

E LINE TO N SEC LINE THE 200 FT

SEC12 4.02A. 1982 4339.98

& EX S 10 A. & EX W 210.0 FT OF RE-

1/4 SW 1/4 ALSO SW 1/4 NW 1/4

SEC11 100.00 A. 1982

SEC 10 41.07 A. 1982 5956.14

1982 1305.89

1982 1008.28

1982 162.07

1982 795.61

1982 821.43

1982 726.82

13055.49

INE OF E 330 FT OF NW 1/4 NW 1/4

D 19M 17S W ALONG W SEC LINE

SEC6 16.91 A. 1982 4945.46

W LINE OF E 360 FT OF SWFRL 1/4 TC

462.2 FT OF NE 1/4 NE 1/4 SE 1/4

SEC 6 T5N R12W 20.00 A.

SEC6 1.11A. 1982 883.13

1982 4616.85

1982 760.2

1982 1043 10

1982 289.05

1055.5 FT

FT OF NW 1/4

FT OF NWFRL 1/4

TOWNSHIP OF BYRON TOWN 5 NORTH RANGE 12 WEST THAT PART LYING S OF N LINE OF

76TH ST /100 FT WIDE/

PRESSWAY

FT OF SW 1/4

284 LOT 37

FT TH W 410.0 FT TO BEG

FT OF W 7/8 NW 1/4 NW 1/4

FT OF W 150 FT

NE 1/4 EX N 50 FT

295 OUTLOT A

S 3/4 OF LOT 4

FT OF NW 1/4

SEC22 0.17 A.

309.91 FT OF NE 1/4 NW 1/4

208.71 FT TO BEG

SEC25 1.00 A

H NELY 529.7 FT TO BEG

300.0 FT OF NE 1/4 NE 1/4

SEC26 0.98 A.

SEC27 8.00 A

SEC 28 2.00 A.

308 SW 1/4 SW 1/4

NW 1/4 NW 1/4

OF E 910.5 FT

SEC 25 3.28 A.

01.62 FT TH SWLY 614.6 FT TO A PT

ON CL OF DIVISION AVE WHICH IS 200

SELY ALONG SAME FROM E&W 1/4

INE TH SELY ALONG SD CL 298.86 FT

303 COM 1227 FT N OF SE COR OF

EC TH N 135 FT TH S 67D 45M W TO

304 S 143.0 FT OF N 639.0 FT OF E

305 S 264 FT OF N 1056 FT OF E 1/2

306 E 142.58 FT OF N 610.5 FT OF

307 SW 1/4 SE 1/4 SE 1/4 EX NYC RR

SEC 29 40.00 A. 1982 4021.65

SEC 30 44.00 A. 1982 1281.09

SEC32 20.00 A. 1982 543.24

E 1/2 NW 1/4 EX N 20 A. & EX N

SEC 32 59.50 A. 1982 5509.70

SEC 33 14.70 A. 1982 437.83

SEC 34 20.00 A. 1982 1702.69

315 W1/2E1/2W1/2NE1/4NW1/4

SEC 34 T5N R12W 5.00 A.

316 N 200.0 FT OF S 936.91 FT OF E

TOWNSHIP OF CALEDONIA

EX S 527.34 FT OF E 743.82 FT

TOWN 5 NORTH RANGE 10 WEST

318 E 82.5 FT OF N 80 FT OF S 204

& EX S 429 FT ALSO S 429 FT OF E 1/2

NW 1/4 SW 1/4 EX E 200 FT & EX E 200

FT OF S 264 FT OF REMAINDER

W 1/2 NWFRL 1/4 EX N 1860 FT

SEC1 15.60 A. 1982 631.17

E 1/2 NW 1/4 SW 1/4 EX N 330 FT

309 N 3/4 N 1/2 SE 1/4 EX S 765 FT

311 N 165 FT OF E 264 FT OF NW 1/4

SEC 32 T5N R12W 1.00 A.

147.57 FT OF E 147.57 FT OF REMAIN-

313 E 1/2 E 1/2 W 1/2 SE 1/4 EX S 1320

314 N 1/2 NW 1/4 NW 1/4

750 FT OF NE 1/4

SEC 36 3.44 A.

OF NW 1/4 SW 1/4

SEC1 0.15A.

T OF W 165 FT & EX NYC RR R/W /100

310 S 20 A. OF W 1/2 NW 1/4

SEC 28 T5N R12W 9.50 A.

D CL 132 FT TH NELY TO BEG

L OF DIVISION AVE TH SELY ALONG

SEC 25 0.50 A. 1982 1398.87

1982 1361.69

1982 989.66

1982 983 47

1982 878.88

1982 1212.87

1982 1194 20

1982 1888.70

1982 603.62

WOODHAVEN HOMESITES

VILLAGE OF BYRON CENTER

294

FT OF NW 1/4

SEC12 2.04A. 1982 1566. 278 PART SW 1/4 COM 1040.97 FT S 88D 07M 15S W ALONG S SEC LINE FROM S 1/4 COR SD PT BEING 291.7 FT E FROM W 1/8 LINE TH S 88D 07M 155 W 100.0 FT TH N 3D 12M 155 V PAR WITH W 1/8 LINE 261.0 FT TH S 88D 07M 15S W 147.0 FT TO SELY LINE OF PENN RR R/W /100 FT WIDE/ TH N D 44M 45S E ALONG SD RR R/W LINE 20.0 FT TH S 64D 15M 15S E 390.0 FT TH S 25D 44M 45S W 739.60 FT TH 5 88D 07M 15S W 181.70 FT TH S 3D 12M 15S E 240.0 FT TO BEG EX THAT PART YING S OF N LINE OF 76TH ST / 100

SEC 12 8.01 A. 1982 10043.89 279 PART SW 1/4 COM 915.53 FT N OD 28M 20S W ALONG W SEC LINE FROM SW COR OF SEC TH S 88D 35M 455 E 380.0 FT TH S OD 28M 205 182.48 FT TH N 88D 35M 45S W TO W SEC LINE TH N OD 28M 20S W TO BEG SEC 13 1.60 A. 1982 121.63 280 N 660 FT OF E 1/2 SW 1/4 SEC 13 20.00 A. 1962 320.01 THAT PART OF W 1/2 SE 1/4

LYING E OF E LINE OF US131 EX-SEC 13 T5N R12W 2.50 A. 282 N 150 FT OF S 333 FT OF W 133 SEC 15 0.45 A. 1982 1762.17

283 NW 1/4 SW 1/4 EX S 10 A. SEC 16 30.00 A. 1982 698.26 LAURA L BELDEN'S ADDITION 285 LOT 9 & W 1/2 OF LOT 10

LAURA L. BELDEN'S ADDITION 286 S 1/2 NE 1/4 EX S 220 FT OF N 723.25 FT OF W 198 FT SEC 17 79.00 A. 1982 3761.22 287 N 1/2 SE 1/4 EX COM 400.0 FT S ALONG N&S 1/4 LINE FROM CEN OF SEC TH S ALONG N&S 1/4 LINE 200.0

FT TH E PERP TO N&S 1/4 LINE 410.0 FT TH N PAR WITH N&S 1/4 LINE 200.0 SEC 17 78.12 A. 1982 3507.00 288 W 200 FT OF E 224 FT OF N 264 SEC 19 1.21 A. 1982 1938.32 289 S 738.21 FT OF E 453 FT OF W 1338 FT OF S 1/2 NW 1/4 EX S 290.4 SEC 19 6.68 A. 1982 320.01 W 355 FT OF E 1121 FT OF N 200 SEC20 1.63A. 1982 171.20

291 E 3/4 S 1/2 NW 1/4 EX S 400 FT OF E 250 FT SEC 20 57.70 A. 1982 3711.61 292 \$400 FT OF E 250 FT OF NW 1/4 SEC 20 T5N R12W 2.30 A. 293 N 1/2 SW 1/4 NE 1/4 ALSO NW 1/4 SEC 20 58.48 A. 1982 1808.10 4 LOT 87 WOODHAVEN HOMESITES NO. 3

1982 2364.69 296 \$ 3/4 OF LOT 6 ALSO E 14 FT OF

1982 835,68 297 N 50 FT OF S 157.25 FT OF W 150 1982 1068.87 198 N 50.0 FT OF S 157.25 FT OF E 210.0 FT OF W 360.0 FT OF NW 1/4 SEC 22 0.24 A. 1982 23.06 299 THAT PART OF NE 1/4 NW 1/4 LYING NELY OF CL OF ALLES DR & SELY OF CL OF BUCK CREEK DRAIN EX N 50 FT ALSO THAT PART OF NW 1/4 NE 1/4 LYING W OF W LINE OF

PENN RR R/W /100 FT WIDE/ EX N 50 SEC23 35.50 A. 1982 1268.68 300 N 457 FT OF W 107.91 FT OF E SEC 24 1.13 A. 1982 1485.68 301 PART OF SE 1/4 NE 1/4 COM 454.89 FT SELY ON CL OF DIVISION AVE FROM N 1/8 LINE TH SELY ON SD L 208.71 FT TH NELY AT RT ANGLES 208.71 FT TH NWLY PAR WITH SD CI 208.71 FT TH SWLY AT RT ANGLES 1982 1397.43 302 PART OF SE 1/4 COM ON E SEC INE 301.62 FT S OF E 1/4 COR TH N

08.71 FT TH E 208.71 FT TO BEG SEC6 74.78 A. 1982 2350.49 MELODYACRES

336 W 132 FT OF E 757 FT OF S 10 A. OF SE 1/4 SE 1/4 SEC8 1.00 A.

SEC9 10.00 A. 1982 525.79 338 S 16 FT OF N 750 FT OF W 900 FT OF N 1/2 SW 1/4 ALSO E 565 FT OF 1465 FT OF N 750 FT OF N 1/2 SW 1/4 SEC9 10.06A. 1982 381.61 PART LOT 3 BLK 5 COM AT SW COR LOT 3 TH N 330 FT E 264 FT S 165 FTW 198 FTS 165 FTW 66 FTTO BEG

1982 409.34 VILLAGE OF NORTH BROWNVILLE

1982 1668.3 COM ON CL OF HWY 1933.8 FT W OF NE COR OF SEC TH S 50D W 162.4 FT TH S 13 1/2D W 396 FT TO CL OF EAW HWY & BEG OF THIS DESC H S 8D W 133 FT TH S 41 1/2D W 553 TH N 57D W 130.8 FT TO THORNAP LE RIVER TH NELY ALONG RIVER TO

CL OF SD EAW HWY TH ELY TO BEG SEC 10 2.40 A. 1982 148.67 PART OF LOT 73 COM 379 FT W LONG N LINE OF SD LOT & 350 FT S 38M W FROM NE COR OF SD LOT A S 1D 38M W 61.18 FT TH E PAP ITH N LOT LINE 302.61 FT TO E LINE OF SD LOT TH N 12D 30M E ALONG I T LINE 53.80 FT TO A PT 358.4 FT 30M W FROM NE COR OF SD LO W PAR WITH N LOT LINE 311.12 FT

EISER'S PARK LSO THAT PART OF NEFRL 1/4 ADJ ABOVE PART OF LOT 73 ON THE E & TO WATERS EDGE OF CAMPAL

LOTS 55 56 & 57 ALSO THAT PART OF LOT 72 COM AT NW COR OF LOT 55 TH N 50 FT TH ELY 150 FT PAR WITH N LINE OF LOTS OF 55 56 & 5 H S 50 FT TO NE COR OF LOT 57 TH ER'SPARK

WLY 150 FT TO BEG 1982 708.83 LOTS 35 36 & 37 KEISER'S PARK 1982 98.75 THAT PART OF N 1/2 NEFRL 1/4

LYING E OF KEISER'S PARK & S'OF S LINE OF LOT 38 OF KEISER'S PARK EXT E TO WATERS EDGE OF CAMPAU LAKE EX S 100 FT SEC 11 - 0.48 A 1982 105.60 346 N 1/2 SW 1/4 EX N 300 FT OF E

N 166 FT TH W 50 FT TH N 4 FT TH W 50 FT TH N 197.5 FT TH E TO W LINE EX E 460 FT K E 460 FT SEC 1 1.97 A. 1982 137.57 347 LOT 3

on said to the second s

TOWNSHIP OF CALEDONIA TOWN 5 NORTH RANGE 10 WEST 321 N 165 FT OF W 528 FT OF NE 1/4 SW 1/4 SEC 1 2.00 A. 1982 1368.83 322 S 330 FT OF N 660 FT OF W 660 FT OF SE 1/4 SW 1/4 SEC1 5.00 A. 1982 1058.24

323 E 120 FT OF W 433 FT OF S 158 FT OF SE 1/4 SW 1/4 SEC1 0.43 A. 1982 1446 45 324 W 433 FT OF SW 1/4 SE 1/4 SW 1/4 EX E 120 FT OF S 158 FT & EX COM 44.78 FT N 46D 35M E FROM SW COR

OF SE 1/4 SW 1/4 TH NOD 17M W 119.83 FT TH N 89D 06M E 4.86 FT TH S 45D 11M E 166.96 FT TH S 86D 56M V 122.55 FT TO BEG SEC1 5.83 A. 1982 1019.4 E 60 FT OF W 76 FT OF N 100 FT

325 E 60 FT OF W 76 FT OF OF S 1077 FT OF SW 1/4 SEC1 0.14A. 1982 459.23 326 LOT 19 LAKEWOOD PARK 1982 403.75 327 PART SE 1/4 COM 664.0 FT N 0D

56M 30S W ALONG NAS 1/4 LINE FROM 5 1/4 COR TH N 0D 56M 30S W 655.36 TO S 1/8 LINE TH S 89D 59M 45S E 665.45 FT ALONG SD S 1/8 LINE TH S OD 56M 30S E 665.31 FT TH 90D 00M W 665.45 FT TO BEG

SEC1 10.01 A. 1982 248.49 328 W 657.77 FT OF E 1234.72 FT OF S 1/2 SW 1/4 EX N 450.76 FT SEC2 13.15A. 1982 525.79 329 PART NW 1/4 COM AT N 1/4 COR TH S 00D 48M 20S W ALONG N&S 1/4

LINE 1024.80 FT TO N LINE OF S 1617 FT OF NW 1/4 TH N 89D 54M 225 W ALONG N LINE OF S 1617 FT OF NW 1/4 892.0 FT TO BEG OF THIS DESC -TH N 89D 54M 22S W 427.98 FT TO W LINE OF E 1320 FT OF NW 1/4 TH N DOD 48M 20S E ALONG SD W LINE 1022.88 FT TO N SEC LINE TH S 89D 59M 22S E ALONG N SEC LINE 425.0 FT TH S 00D 48M 20S W 487.50 FT TH

5 89D 54M 22S E 3.0 FT TH S 00D 48M 20S W 536.0 FT TO BEG SEC3 10.01 A. 1982 17.93 PART SW 1/4 COM 14.54 FT N 89D 40M E ALONG E&W 1/4 LINE & 812.85 FT S 39D 07M E FROM W 1/4 COR TH N 39D 07M W 22 FT TH S 77D 45M W 525.45 FT TO W SEC LINE AT A PT 725 FT S FROM W 1/4 COR TH 1 ALONG W SEC LINE TO A PT 858 FT N

FROM SW COR OF SEC THE PAR WITH SEC LINE 1247.4 FT TH N PAR WITH N SEC LINE TO CONT 666 FT ON LT BANK OF THORNAPPLE RIVER TH NWLY ALONG SD CONT LINE TO A INE BEARING N 50D 53M E FROM BEG TH S 50D 53M W 240 FT M/L TO BEC X COM 465.0 FT NWLY ALONG CL OF HORNAPPLE RIVER DR FROM E LINE OF W 1247.4 FT OF SW 1/4 TH SWLY PERP TO SD CL 200 FT TH NWLY PAR WITH SD CL 120 FT TH NELY PERP TO SD CL 237 FT M/L TO CONT 666 FT ON

LT BANK OF THORNAPPLE RIVER TH SELY ALONG SD CONT LINE 120 FT M/L TO A LINE EXT PERP TO SD CL FROM BEG TH SWLY TO BEG & EX COM 14.54 FT N 89D 40M E ALONG E&W 1/4 LINE & 812.85 FT S 39D 07M FROM W 1/4 COR TH S 39D 07M E

260 FT TH N 50D 53M E 167.0 FT TO SWLY LINE OF SD DR TH NWLY ALONG WLY LINE OF SD DR 260 FT TO A LINE EARING N 50D 53M E FROM BEG TH S 50D 53M W 167.0 FT TO BEG SEC3 28.10 A. 1982 1396.55 LOTS 9 12 & 13 BLK 4

VILLAGE OF NORTH BROWNVILLE S 610 FT OF W 923 FT OF E 990 OFSE 1/4 EX S218 FT OF W 584 FT

SEC4 10.01 A. 1982 2394.85 333 PART SE 1/4 COM 812.0 FT N 88D 42M W ALONG E&W 1/4 LINE & 503.12 T S 00D 00M FROM E 1/4 COR TH S 00D 00M 467.35 FT TO N LINE OF S 650.0 FT OF SE 1/4 TH N 89D 02M W 78.0 FT PAR WITH S SEC LINE TH S OOD OOM PAR WITH E SEC LINE 30.0 T TO N LINE OF S 1620.0 FT OF S 1/4 TH N 89D 02M W PAR WITH S SEC LINE 287.43 FT TH N 00D 00M 452.07 FT TH S 72D 39M E 10.41 FT TH ELY 177.15 FT ON A 350.0 FT RAD CURVE TO LT /LONG CHORD BEARS S 87D 09M E 175.27 FT/ TH N 78D 21M E 208.29 FT TH ELY 77.0 FT ON A 350.0 T RAD CURVE TO RT /LONG CHORD JEARS N 84D 39M E 76.84 FT/ TO BEG

SEC4 4.80 A. 1982 3248.95 E 1/2 NEFRL 1/4 EX COM 270.0 T S ALONG E SEC LINE FROM NE OR OF SEC TH S ALONG E SEC LINE 208.71 FT TH W PERP TO E SEC LINE 208.71 FT TH N PAR WITH E SEC LINE

75.26 W 1/2 W 1/2 SE 1/4 SW 1/4

VILLAGE OF NORTH BROWNVILLE PART LOT 3 BLK 5 COM 66 FT W OF SW COR LOT 2 TH W 198 FT TH N

S 89D 33M W 225 FT TO BEG SEC 26 10.10 A. 1982 331.69 370 PART E 1/2 W 1/2 NE 1/4 COM 807 FT E ALONG N SEC LINE FROM N 1/4 COR TH E 203 FT TH S PERP TO N SEC LINE 330 FT TH W PAR N&S 1/4 INE 203 FT TH N TO BEG SEC 32 T5N R10W 1.54 A.

165 FT THE 198 FT THS 165 FT TO BEG

371 PART NW 1/4 OF SEC 35 & PART OF NEFRL 1/4 OF SEC 34 COM 136.85

T N 89D 47M E ALONG E&W 1/4 LINE OF SEC 35 FROM W 1/4 COR TH S 89D 47M W ALONG E&W 1/4 LINE 136.85 F TO W 1/4 COR OF SEC 35 TH S 89D 43M 30S W ALONG E&W 1/4 LINE OF SEC 34 684.79 FT TH N 50D 30M 1225.10 FT TH S 62D 25M E 127.80 FT TH ELY 198.97 FT ON A 600.0 FT RAD CURVE LT /LONG CHORD BEARS S 1D 55M E 198.06 FT/ TO A LINE BEAR-ING N 33D 00M E FROM BEG TH S 33D 00M W 780.75 FT TO BEG SEC'S 34 & 35 T5N R10W 10.09 A.

372 E 590.0 FT OF W 1440.0 FT OF N /2 NW 1/4 EX THAT PART LYING S OF FOLLOWING DESC LINE - COM 590.0 FT W ALONG N 1/8 LINE FROM N&S 1/4 LINE TH N 57D 00M W 1100.0 FT TH S 54D 00M W 1010.0 FT TO A PT ON N 1/8 LINE 310.5 FT E FROM SW COR OF N 1/2 NW 1/4

SEC36 11.06A. 1982 453.69 373 PART SE 1/4 COM 1705.0 FT N OD OOM ALONG N&S 1/4 LINE FROM S 1/4 COR TH N 0D 00M 387,72 FT ALONG N&S 1/4 LINE TH S 89D 52M 15S E 116 FT M/L TO CL OF COLDWATER RIVER TH SLY ALONG SD CL TO A LINE BEAR-ING S 89D 44M E FROM BEG TH N 89D

44M W 1030 FT M/L TO BEG SEC 36 10.30 A. 1982 3938.26

TOWNSHIP OF CANNON

TOWN & NORTH RANGE 10 WEST 374 PART OF LOT 17 COM AT SE COF HEREOF TH W ALONG S LINE OF SU OT TO ELY LINE OF RAMSDELL **B6 FT WIDE/ TH NELY ALONG SD DR** O NE COR OF SD LOT TH SELY TO BOSTWICK ACRES 1982 1108.40

75 PART NE 1/4 SE 1/4 COM AT NE COR THEREOF TH S 87D 57M 17S W 606.23 FT ALONG E&W 1/4 LINE TH S D 59M 19S E 392.49 FT TH N 87D 57M 17S E PAR WITH E&W 1/4 LINE TO E SEC LINE TH N ALONG E SEC LINE TO ALSO THAT PART OF LOTS 10 & 11 ALSO THAT PART OF LOTS 10 & 11 BEG EX N 200 FT OF E 173.05 FT COM ON N LINE OF LOT 10 AT A PT 10 363 FT TH E 577.5 FT TH N 445.5 FT 00S E 515.0 FT TH S 30D 18M 00S E W 230.21 FT TH S 71D 00M 45S W 670.0

TOWNSHIP OF CANNON TOWN 8 NORTH RANGE 10 WEST

Totals of Taxes,

Interest and

Charges Due in Said Years

Totals of Taxes,

Interest and Charges Due in Said Years

Dollars Cents

1982

98.75

98.75

1982 1158.06

TOWNSHIP OF CALEDONIA

TOWN 5 NORTH RANGE 10 WEST

HAPPY ALLEN PARK 1982 98.75

HAPPY ALLEN PARK 1982 597.91 351 S 570 FT OF NE 1/4 NW 1/4 ALSO

353 E 1/2 SWFRL 1/4 EX COM AT S

1/4 COR TH N 89D 57M 405 W ALONG

SEC LINE 1324.23 FT TO W 1/8 LINE

TH N OD 26M 00S W ALONG W 1/8 LINE

960.89 FT TH S 89D 57M 40S E PAR S SEC LINE 1328.10 FT TO N&S 1/4 LINE TH S 0D 12M 10S E ALONG N&S 1/4 LINE 960.87 FT TO BEG & EX N 208.71

SEC12 48.51 A. 1982 2152.39

SEC 13 2.92 A. 1982 1535.21 S 127.5 FT OF N 255 FT OF W 300

SEC 13 0.88 A. 1982 1640.55

SW 1/4 EX E 991.46 FT SEC 14 0.76 A. 1982 48.84 357 S 100 FT OF N 133 FT OF E 991.46

358 W 412.5 FT OF SW 1/4 SE 1/4 EX

359 PART OF SW 1/4 COM ON W SEC

LINE 1728 FT N FROM SW COR OF SEC

TH N ALONG W SEC LINE 100 FT TH ELY PERP TO W SEC LINE 140 FT M/L

O LT BANK OF THORNAPPLE RIVER

TH SLY ALONG SD RIVER BANK TO A

LINE EXT ELY PERP TO W SEC LINE

ROM BEG TH WLY 160 FT M/L TO BEG

360 PART SE 1/4 COM 709.78 FT N

FROM S 1/4 COR TH N 151 FT TH E

362 PART OF NW 1/4 NE 1/4 COM

1105 FT E ALONG N SEC LINE FROM

NW COR OF E 1/2 NE 1/4 NW 1/4 TH S

PAR WITH W LINE OF E 1/2 NE 1/4 NW

1/4 990 FT M/L TO N LINE OF S 10 A.

OF NW 1/4 NE 1/4 TH W ALONG N LINE

OF SD 10 A. TO N&S 1/4 LINE TH N

LONG N&S 1/4 LINE 990 FT M/L TO N

SEC LINE TH E TO BEG EX COM 745 FT E ALONG N SEC LINE FROM NW COR OF E 1/2 NE 1/4 NW 1/4 TH E

ALONG N SEC LINE 360 FT TH S PAR WITH W LINE OF E 1/2 NE 1/4 NW 1/4 242 FT TH W PAR WITH N SEC LINE

60 FT TH S PAR WITH SD W LINE 61

FT TH W PAR WITH N SEC LINE 85 FT

W/L TO N&S 1/4 LINE TH N ALONG NAS

1982 315.05 PART OF SW 1/4 COM 165 FT E

1/4 LINE 303 FT TO N SEC LINE TH E 85 FT M/L TO BEG

OF SW COR OF SEC TH E 274 FT TH

H W 132 FT TH S 198 FT TO BEG

R/W / 100 FT WIDE/

SEC 19 24.24 A.

400 FT OF REMAINDER

1334.5 FT OF NW 1/4

NW 1/4 NE 1/4

SEC 22 1.20 A.

478.5 FT TH W 142 FT TH S 280.5 FT

364 E 400.0 FT OF NW 1/4 EX NYC RR

365 NW 1/4 EX NYC RR R/W & EX N

130 FT OF S 1070 FT OF W 130 FT /

EX S 120 FT OF N 768 FT OF W 363 FT

EX S 100 FT OF W 1675 FT & EX E

SEC 19 112.32 A. 1982 1884.6

367 E 208.71 FT OF N 384.42 FT OF

SEC 23 20.00 A. 1982 1906.77 369 PART N 1/2 OF SEC COM 1980

FT W ALONG N SEC LINE FROM NE COR OF SEC TH S PERP TO N SEC

LINE 300.0 FT TH E PAR WITH N SEC

LINE 150.0 FT TH N PERP TO N SEC

LINE 300.0 FT TO N SEC LINE TH

ALONG N SEC LINE 50.0 FT TO W LINE

OF E 1780 FT OF NE 1/4 TH S ALONG

SD W LINE 623.59 FT TH E PAR WITH

N SEC LINE 112.34 FT TH S 47.70 FT TH SWLY 700.31 FT TO A PT ON CL OF

WHITNEYVILLE AVE WHICH IS 635.9

FT NWLY ALONG SD CL FROM N 1/8

INE THE ALONG N SEC LINE TO BEG

EX COM AT N 1/4 COR TH S 55D 34M

58.75 FT TH N 89D 33M E 76.15 FT

21D 07M E 82 FT TH NELY 287 FT TO

A PT 33 FT S FROM N LINE OF SEC TH

1982 875.20

TO BEG TH S 38D 05M W 82.8 FT TH :

LINE TH NWLY ALONG SD CL TO N SEC

368 S 1/2 S 1/2 S 1/2 NW 1/4

N 198 FT OF W 264 FT OF E

SEC 22 1.84 A. 1982 1823.60

SEC 17 2.16 A. 1982 1146.97

1982 514.72

1982 1146.97

SEC 16 T5N R10W 7.52 A.

314.40 FT TH S 151 FT TH W 314.40 FT

S 200 FT OF W 220 FT OF N 1/2

SEC 15 0.34 A. 1982 87.67

S 100 FT OF N 133 FT OF NE 1/4

SEC 14 2.27 A. 1982 120.92

1982 880.76

1982 936.22

1982 1069.33

354 N 197 FT OF E 670 FT OF W 1/2

SEC12 34.54 A. 1982 1080.41

348 LOT 4

349 LOT 5

350 LOT 6

352 LOT 3

CHANNEL PARK

FT OF W 208.71 FT

FT OF S 1/2 SE 1/4 SW 1/4

FT OF NE 1/4 SW 1/4

SEC 14 3.90 A.

SEC 15 1.10 A.

SEC 16 1.01 A.

NW 1/4 NW 1/4

N 907.5 FT

HAPPY ALLEN PARK

HAPPY ALLEN PARK 1982

8 570 FT OF NW 1/4 NE 1/4

SEC1 4.67A. 1982 204.16 376 W 1/2 W 1/2 E 1/2 SW 1/4 SE 1/4 SEC 3 T8N R10W 5.00 A. 1982 392.78

377 LOT 25 AALSBURG PLAT NO.2 1982 1235.98 378 LOT 8 AALSBURG PLAT NO.2 1982 1258.17 379 W 1/2 SE 1/4 EX W 660 FT & EX S 660 FT OF REMAINDER

SEC 4 29.88 A. 1982 670.14 380 PART W 1/2 NWFRL 1/4 COM 177.0 FT 90D 00M E FROM SW COR OF NWFRL 1/4 TH N OD 14M W PAR WITH W SEC LINE 663.0 FT TH NELY 390.0 FT ALONG A 733.0 FT RAD CURVE TO RT /LONG CHORD BEARS N 15D 00M 30S E 385.42 FT / TH N 59D 45M W 322.97 FT TO A PT ON W SEC LINE 197.98 FT N OD 14M E ALONG W SEC INE FROM SW COR OF NWFRL 1/4 TH N OD 14M E ALONG W SEC LINE TO NW COR OF SEC TH ELY ALONG N SEC INE TO A PT 1000 FT W ALONG N SEC LINE FROM NE COR OF W 1/2 NWFR 1/4 TH SELY TO A PT ON E LINE OF !!! 2 NWFRL 1/4 443 FT S ALONG SD E INE FROM NE COR OF W 1/2 NWFRI /4 TH S ALONG SD E LINE TO N LINE OF \$ 500.0 FT OF W 1/2 NWFRL 1/4 TH WALONG SD N LINE TO E LINE OF W 420.0 FT OF W 1/2 NWFRL 1/4 TH S LONG SD E LINE TO S LINE OF NWFRL 1/4 TH W TO BEG SEC 5 79.76 A. 1982 1607.65 381 E 100 FT OF N 200 FT OF NW 1/4

SW 1/4 SEC 5 0.46 A. 1982 991.88 382 LOT 172 BELLA VISTA SHORES NO.4

1982 3170.95 383 LOT 100

383 LOT 100 BELLA VISTA SHORES NO.3 1982 536.22

384 LOT 93 BELLA VISTA SHORES NO.3 1982 314.32 385 W 220 FT OF E 850 FT OF S 1/4 W 1/2 SE 1/4

W 1/2 SE 1/4 SEC 8 3.33 A. 1982 3294.27 386 LOT 24 BELLA VISTA SHORES NO.2

1982 480.26 387 PART OF GOVT LOT 1 COM AT SW COR OF OLIVER WILKINSON'S SILVER LAKE PLAT TH N 18D 34M E ALONG WLY LINE OF SD PLAT 100 FT TH N 68D 53M W 40 FT TH S 18D 34M W TO WATERS EDGE OF SILVER LAKE TH ELY ALONG SD WATERS EDGE TO A LINE BEARING S 18D 34M W FROM

BEG TH N 18D 34M E TO BEG SEC9 0.15A. 1982 1621.37 388 LOT 73 BELLA VISTA SHORES NO.2 1982 3015.42

389 PART OF GOVT LOT 3 COM 863.6 FT E & 1324.1 FT N FROM S 1/4 COR TH N 1D 51M W 150 FT TH N 88D 09M E 100 FT TO BEG OF THIS DESC -S 88D 09M W 100 FT TH N 1D 51M W 50 FT TH N 88D 09M E 100 FT TH N 76D 30M E TO WATERS EDGE OF SILVER LAKE TH SLY ALONG SD WATERS EDGE TO A LINE BEARING N 75D E FROM BEG TH S 75D W TO BEG

SEC9 0.18 A. 1982 1235.98 390 PART OF GOVT LOT 4 COM AT INT OF S SEC LINE & E 1/8 LINE TH E 148 FT TH N 451.1 FT TH N 48D 44M W 774 FT TH N 41D 16M E 50 FT TH N 23D 1M W 52 FT TH N 72D 56M E 59 6 FT TH N 46D 03M E 29.5 FT TO BEG OF THIS DESC - TH S 64D 06M 45S W 86.94 FT TO E LINE OF WELLER DR /60 FT WIDE / TH NLY ALONG SD E LINE TO A PT 863.6 FT E & 1324.1 FT N & 160 FT S 1D 51M E FROM S 1/4 COR TH N 88D 09M E 138 FT TH N 65D 21M E TO WATERS EDGE OF SILVER LAKE TH SLY ALONG SD WATERS EDGE TO A INE BEARING H 64D 30M E FROM BEG TH S 64D 30M E TO BEG

1982 2633.90 SEC9 0.31 A. PART OF GOVT LOT 4 COM AT MOST SLY COR OF LOT 29 OF WEL-ERWOOD TH NWLY ALONG WLY LINE F SD LOT TO SW COR OF LOT 30 O D PLAT TH N ALONG W LINE OF SD PLAT TO NW COR OF LOT 33 OF SD PLAT TH W ALONG N LINE OF SD LOT 33 EXT W 50 FT TH S PAR WITH W LINE OF SD PLAT 314.76 FT TH SELY PAR WITH W LINE OF SD PLAT 95.62 FT TO S LINE OF SD LOT 29 EXT SWLY TH NELY ALONG SD EXT LOT LINE TO

SEC 9 T8N R10W 0.45 A. ALSO LOT 31

WELLERWOOD 1982 426.06 392 LOT 9 & E 1/2 OF LOT 8 SILVER LAKE PARK 1982 2173.49 393 S5FT OF LOT 3 ALSO LOT S 4 & 5 NORTH BOSTWICK PARK

1982 1191.41 394 PART NE 1/4 NW 1/4 & PART OF GOVT LOT NO.4 COM AT N 1/4 COR TH S 89D 51M W ALONG N SEC LINE 901.0 FT TH S OD 11M W 1022.0 FT TC BEG OF THIS DESC - TH S OD 11M W 463 FT TH N 89D 51M E 228.0 FT TH S 64D 19M E 249.6 FT TH N 25D 41M E 65.03 FT TH N 89D 15M E 56.10 FT TH 64D 19M E 165 FT M/L TO WATERS EDGE OF BOSTWICK LAKE TH NELY LONG SD WATERS EDGE 175 FT M/L O EXT NELY LINE OF LOT 10 OF NORTH BOSTWICK PARK TH N 30D 50M W ALONG SD EXT LINE 65 FT M/L O SLY LINE OF SD PLAT TH S 59D 12M W ALONG SLY LINE OF SD PLAT 62.92 FT TH S 89D 15M W 266.68 FT O SW COR OF SD PLAT TH N 0D 45M WALONG W LINE OF SD PLAT 100 FT TH S 89D 15M W 30 FT TH N 0D 45M W 65 FT TH N 89D 15M E 65 FT TH S 0D 45M E 20 FT TH ELY 249.0 FT TO NT OF S LINE OF LOT 7 OF NORTH OSTWICK PARK EXT W & W LINE OF PLAT TH N OD 30M E ALONG W LINE OF SD PLAT 148.55 FT TH N 89D 30M N 140.2 FT TH N 78D 08M W 617.45 FT

SEC11 6.49 A. 1982 1002.98 395 LOT 34 LDRED PARK 1982

396 LOT 4 ALSO THAT PART OF VAC PARK ADJ THERETO ON ELY SIDE & EXT TO WATERS EDGE REDPARK 397 LOT 3 ALSO THAT PART OF VAC

PARK ADJ THERETO ON ELY SIDE & EXT TO WATERS EDGE ELDRED PARK 1982 276.29 398 PART OF GOVT LOT 6 COM ON

N LINE OF PUBLIC HWY 231.2 FT WLY ALONG SD HWY FROM N&S 1/4 LINE TH N 1D W 74.7 FT TO SHORE OF SOSTWICK LAKE TH WLY ALONG SD LAKE SHORE 55.2 FT TH S 0D 30M W 76.1 FT TO N LINE OF SD HWY TH NELY LONG SD HWY 57.8 FT TO BEG SEC11 0.40 A. 1982 1322.59

SLEEPING DEW CAMP 1982 1468.78 400 LOT 10 EX COM 8.50 FT SWLY ALONG E LOT LINE FROM NE COR OF SD LOT TH NELY 8.50 FT TO NE COR OF SD LOT TH NWLY 96.6 FT M/L TO NW COR OF SD LOT TH SWLY ALONG W LOT LINE 30 FT TH ELY TO BEG

SLEEPING DEW CAMP

TOWNSHIP OF CANNON TOWN 8 NORTH RANGE 10 WEST

Totals of Taxes,

Interest and

Charges Due In Said Years

FT WLY FROM NE COR THEREOF ELY TO SD NE COR TH SWLY TO SE COR THEREOF TH W ALONG S LINE OF LOTS 10 & 11 TO A PT 28.8 FT W OF SE COR OF LOT 11 /SD PT BEING THE EXTREME W END OF S LINE OF THE PLAT/ TH NWLY ALONG SWL INE OF LOT 11 15 FT TO A PT 31 I SELY FROM MOST WLY COR OF OT TH NELY 65.25 FT TO A PT 74.6 SWLY ALONG WLY LINE OF LOT FROM NW COR THEREOF TH NEL 50.55 FT TO A PT 35 FT SWLY FROM BEG TH NELY 35 FT PAR WITH ELY LINE OF LOT 10 TO BEG

MARSHALL PARK ALSO PART OF GOVT LOT 1 OF 1 14 TBN RIOW COM ON P THEREOF AT A PT 49 FT W OF COP OF LOT 10 OF MARSHALL PARK TH S 60D 35M W TO SHORE OF BOSTWICK LAKE TH NLY ALONG SHORE LINE TO N LINE OF SD GOVT LOT 1 TH E TO

402 PART E 1/2 SW 1/4 TH N 0D 17M 21S W ALONG W 1/8 LINE 199.67 F TH N 89D 42M 39S E 218.64 FT TH D 17M 21S 192.90 FT TO S SEC LINE H WLY TO BEG SEC 12 T8N R10W 1.00 A. ALSO PAR

1/2 NW 1/4 SEC 13 COM AT NW COR HEREOF TH S OD 14M 48S E ALONG W 1/8 LINE 224.96 FT TO NLY LINE (STL M44 RELOCATED TH N 76D 13N 49S E ALONG NLY LINE OF SD HWY 25.0 FT TH N 0D 17M 21S W 179.28 T TO N SEC LINE TH WLY TO BEG SEC 13 1.00 A. 1982

403 PART OF NW 1/4 COM 220.16 F S PAR WITH W 1/8 LINE FROM A PT ON S LINE OF OLD BELDING RD /66 FT WIDE/ WHICH IS 729 FT WLY ALONG S LINE OF SD RD FROM W 1/8 LINE 1 S PAR WITH W 1/8 LINE 200.02 FT TO A PT 314.98 FT N FROM N 1/8 LINE T W PAR WITH N 1/8 LINE 577.88 FT TO A PT ON W SEC LINE WHICH IS 1635.0 FT N ALONG W SEC LINE FROM W 1/4 COR TH N ALONG W SEC LINE 50.0 FT TH E PAR WITH N 1/8 LINE 265 FT TH N PAR WITH W SEC LINE 150 FT TH PAR WITH N 1/8 LINE 309.08 FT TO BEG

SEC13 1.69 A. 1982 181.98 404 THAT PART OF E 100 FT OF W 200 FT OF N 754.92 FT OF NW 1/4 NE 1/4 LYING SLY OF SLY LINE OF 1966 OLD BELDING RD /66 FT WIDE / EX COM AT NE COR THEREOF TH WLY ALONG SD SLY LINE 25.18 FT TH S 0D 15M 26S E 40.0 FT TH N 89D 44M 34S

25.0 FT TO E LINE THEREOF TH NLY SEC 13 1.31 A. 1980 1151.35 1981 1244.79 1982 1163.86 TOTAL

405 N 311.15 FT OF W 172.4 FT OF E 650.0 FT OF NW 1/4 NE 1/4 EX THAT PART LYING NLY OF SLY LINE OF HWY M-44 RELOCATED

SEC13 0.93 A. 1982 87.67 406 LOTS 49 TO 52 INCL **PLAINVIEW PARK** 1982 501.05 LOTS 45 46 47 & 48

BOSTWICK LAKE PARK 1982 1197.39 408 LOTS 13 TO 16 INCL

THE PINES RAMSDELL SUB. 409 THAT PART OF LOTS 6 7 & 8 YING NLY OF NLY LINE OF HWY M-44 100 FT WIDE/ EX THAT PART OF LOT LYING ELY OF A LINE EXT N 13D 46M 11S W FROM A PT 476.75 FT S 76D 13M 49S W ALONG CL OF SD HWY FROM SEC LINE

HE PINES 410 PART OF GOVT LOT 1 COM AT NE COR OF LOT 18 OF THE PINES E 20 FT TH S 30 FT TH E TO E SEC LINE TH S TO N 1/8 LINE TH W TO NW COR OF LOT 81 OF THE PINES AMSDELL SUB. TH N 53.6 FT TH E TO SE COR OF LOT 19 OF THE PINES TH N TO BEG

SEC14 2.23 A. 1982 198.61 411 LOTS 81 TO 85 INCL THE PINES RAMSDELL SUB. 1982 93.21 412 LOTS 86 87 88 & 89

THE PINES RAMSDELL SUB. 1982 115.41 413 LOTS 211 & 212 THE PINES RAMSDELL SUB.

1982 93.21 414 LOTS 205 213 & 214 THE PINES RAMSDELL SUB. 1982

376.13 415 LOTS 215 & 216 THE PINES RAMSDELL SUB. 1982

416 LOTS 48 & 49 ALSO W 1/2 OF LOT SUNFISH LAKE PARK 1982 98.76

417 LOT 51 ALSO E 1/2 OF LOT 50 SUNFISH LAKE PARK

1982 65.49 418 LOT 55 SUNFISH LAKE PARK

1982 1424.59 419 LOT 8 & E 1/2 OF LOT 9 SUNFISH LAKE PARK

420 PART NW 1/4 COM 1491.66 FT S OD 22M W ALONG W SEC LINE FROM NW COR OF SEC TH S OD 22M ALONG W SEC LINE 350.0 FT TO A P 800 FT N ALONG W SEC LINE FROM N 1/4 COR OF SEC TH S 89D 38 PERP TO W SEC LINE 250.0 FT TH 0D 22M W 621.95 FT TO A PT 175 FT ROM E&W 1/4 LINE TH N 89D 40M ALONG A LINE 175 FT N FROM & PAI WITH E&W 1/4 LINE 360.0 FT TH N 0D 22M 770.0 FT TH N 22D 47M W 282.1 TH S 74D 57M W 187.70 FT TH SWL 78.54 FT ON A 300.0 FT RAD CURVI TO RT /LONG CHORD BEARS S 82D 27M W 78.32 FT/ TH S 89D 57M W 240.28 FT TO BEG

SEC 16 10.02 A. 1982 2517. PART OF SW 1/4 NE 1/4 COM A NE COR OF N 165 FT OF W 525 FT O SW 1/4 NE 1/4 TH N 89D 17M E ALONG LINE OF SW 1/4 NE 1/4 812 38 FT 1/8 LINE TH S 0D 02M 57S E ALON 1/8 LINE 163 25 FT TH S 89D 09M 3 W 812.54 FT TO SE COR OF N 165 F OF W 525 FT OF SW 1/4 NE 1/4 TH I D 00M ALONG E LINE OF N 165 FT O / 525 FT OF SW 1/4 NE 1/4 165.0 FT O BEG

422 SW 1/4 NE 1/4 ALSO N 1/2 SE 1/

EX N 130 FT OF S 755 FT OF E 300 FT

423 S 220 FT OF FOLLOWING DESC

PART OF SWFRL 1/4 COM AT SW CO

047.6 FT TH NLY 855 FT TO A P

424 N 100 FT OF S 420 FT OF W 290

039.8 FT E OF W SEC LINE TH W TO

OF SEC TH E ALONG S SEC LIN

116.22 A. 1982 2739.30

1982

1980

1981

1982

TOTAL

342.85

1185.52

1108.40

SEC16 3.06 A.

EX \$ 502 FT OF E 250 FT

W SEC LINE TH S TO BEG

SEC 18 5.29 A.

SEC18 0.66A.

FT OF SWFRL 1/4

Totals of Taxes, Interest and Charges Due In Said Years Dollars Cents Dollars Cents
--

TOWNSHIP OF CANNON TOWN BNORTH RANGE 10 WEST TH E 280.5 FT TH S 808.5 FT TO BEG

SEC 18 82.00 A. 1982 2767.05 426 NE 1/4 NW 1/4 EX N 530 FT OF E

SEC 19 30.00 A. 1982 577.35 427 W 260 FT OF N 1/2 NE 1/4 NW 1/4 NE 1/4 EX S 99 FT

SEC 19 1.38 A. 1982 514.83 428 W 272.25 FT OF N 160 FT OF S

600 FT OF SW 1/4

SEC20 0.53A

FT OF E 1/2 NW 1/4

FT TO BEG

657.35 FT

NE 1/4 SE 1/4

FT OF LOT 51

NE 1/4 SE 1/4

SEC 19 1.00 A. 1982 570.29 429 N 1175 FT OF S 1724.6 FT OF E 363 FT OF W 953 FT OF W 1/2 SW 1/4

SEC 20 9.79 A. 1982 553.66 430 PART SE 1/4 COM ON FORMER CL OF CANNONSBURG RD AT A PT 414 FT W FROM E LINE OF W 3/4 SE 1/4 TH N 200 FT TH W 150 FT TH S TO SD FORMER CL TH ELY ALONG SD FORMER CL TO BEG EX THAT PART YING SLY OF NLY LINE OF RELO-

CATED CANNONSBURG RD /100 FT 1982 N 346.5 FT OF S 1204.5 FT OF E 627.46 FT OF E 1/2 SW 1/4

SEC 21 4.99 A. 1982 86.14 432 W 114 FT OF E 774 FT OF N 808 FT OF S 858 FT OF E 1/2 SW 1/4

SEC 21 T8N R10W 2.11 A. 1982 947.51 433 S 160 FT OF N 340 FT OF E 264 FT OF NE 1/4 SW 1/4

SEC 22 0.97 A. 1982 1075.09 434 N 1/2 N 1/2 SE 1/4 SW 1/4 SEC 22 10.00 A. 1982 376.13 435 N 663 FT OF S 1326 FT OF W 663

SEC 23 10.09 A. 1982 1419.03 436 PART OF E 1/2 NW 1/4 COM AT N 1/4 COR TH S 1D 34M W ALONG N&S 1/4 LINE 407.15 FT TH NWLY 275.20 FT ALONG A 500.0 FT RAD CURVE TO RT LONG CHORD BEARS N 15D 46M W 271.74 FT/ TO BEG OF THIS DESC - TH SELY 175.20 FT ALONG A 500.0 FT RAD CURVE TO LT /LONG CHORD BEARS 5 33D 19M E 174.31 FT/ TH S 59D 43M W 491.89 FT TH S 89D 52M W 865.0 FT TO CL OF RAMSDELL DR /66 FT WIDE/ TH NLY ALONG CL OF SD DR 405.62

FT TO A LINE BEARING S 89D 56M W FROM BEG TH N 89D 56M E 1114.91 SEC 23 10.10 A. 1982 1280.35 437 PART OF SE 1/4 NW 1/4 COM AT CEN OF SEC TH S 89D 59M 41S W ALONG E&W 1/4 LINE 24.90 FT TH N D 22M 20S E 1324.32 FT TO A PT ON N 1/8 LINE N 89D 58M 50S W 32.07 F FROM NE COR OF SE 1/4 NW 1/4 TH 5 89D 58M 50S E 32.07 FT TO N&S 1/4 INE TH S 1D 34M W ALONG N&S 1/4 LINE TO BEG ALSO SW 1/4 NE 1/4 EX COM AT SE COR THEREOF TH N 89D

57M 55S W ALONG E&W 1/4 LINE 997.62 FT TH N 1D 22M 20S E 1323.97 FT TO N 1/8 LINE TH S 89D 54M 04S E ALONG N 1/8 LINE 997.59 FT TO NE COR OF SW 1/4 NE 1/4 TH S 1D 22M OS W ALONG E 1/8 LINE 1322.86 FT SEC 23 10.10 A. 1982

438 W 1/2 SW 1/4 EX N 330 FT OF E 660 FT & EX S 1980 FT

SEC 23 15.00 A. 439 S 792 FT OF W 1/2 SW 1/4 EX E

SEC 23 12.00 A. 1982 2467.49 440 E 120 FT OF W 240 FT OF E 1/2

SEC 24 3.64 A. 1982 176.42 441 PART OF SW 1/4 SW 1/4 COM AT SE COR THEREOF TH N 1D 33M 49S E LONG W 1/8 LINE 1320.98 FT TO 1/8 LINE TH S 89D 42M 55S W ALONG S 1/8 LINE 500.07 FT TH S 1D 33M 495 1318.50 FT TO S SEC LINE TH 90D 00M E ALONG S SEC LNE 500.0 FT TO

SEC 24 15,14 A. 1982 442 SE 1/4 SE 1/4 EX W 411.0 FT SEC24 27.55A. 1982 1502.25 443 LOT 4 EX E 33 FT ALSO E 33 FT OF LOT 4 EX NLY 17 FT ALSO LOT 6

VILLAGE OF CANNONSBURG 1982 444 PART OF LOT 47 COM 486,75 FT NELY ON A LINE EXT FROM A PT ON LY LOT LINE WHICH IS 302.36 FT SELY OF SW COR OF SD LOT TO A PT ON N LINE OF SD LOT WHICH IS 721 FT E OF NW COR OF SD LOT TH SWLY ALONG SD EXT LINE 198 FT TH SELY 356.20 FT TO A PT ON W LINE OF LOT 5 WHICH IS 33 FT NELY OF SW COR OF LOT 45 TH NELY TO NW COR OF OT 46 TH SELY TO NE COR OF LOT 6 TH NELY 33 FT ALONG E LINE OF LOT 47 TH NWLY PAR WITH NLY LINE

OF LOT 46 TO BEG VILLAGE OF CANNONSBURG 1982 445 LOT 43 ALSO SWLY 33 FT OF LOT

VILLAGE OF CANNONSBURG 1982 986.34 LOT 35 ALSO THAT PART OF LOTS 36 & 51 & OF W 1/2 OF LOT 53 YING E OF A LINE EXT FROM NW COR OF LOT 36 TO A PT 159 FT E OF SW COR OF LOT 53 EX N 244 FT OF E 242.5

VILLAGE OF CANNONSBURG 1982 1879.47

447 S 228 FT OF N 528 FT OF E 1/2 SEC 27 3.46 A.

448 E 742 FT OF W 792 FT OF S 110 FT OF N 523 FT OF NW 1/4 SEC 29 1.87 A. 1982 969.70

449 W 330 FT OF E 990 FT OF S 726 FT OF N 1056 FT OF NE 1/4 SEC 29 5.50 A. 1982 688.81 450 PART NW 1/4 COM 979.50 FT N 38D 47M 53S E ALONG E&W 1/4 LINE

FROM W 1/4 COR OF SEC TH N 132 FT TH S 88D 47M 53S W 154.50 FT TH N 132 FT TH S 89D 42M 00S W 331.44 FT TH N 1D 03M 00S W 162.0 FT TH S 89D 42M 00S W 99.0 FT TH N 1D 03M 00S W 78.62 FT TH S 89D

42M 00S W 78.98 FT TH N 565.81 FT TH N 89D 42M 00S E 29.98 FT TH N 259.21 FT TH N 88D 40M 30S E 337.62 265.15 FT TH S 1D 03M 00S E 771.47

T TH N 62D 57M 00S E 295.0 FT TH S 50D 33M 00S E 134.43 FT TH S 329.25 T TO E&W 1/4 LINE TH W 80.0 FT TO SEC 30 T8N R10W 10.15 A.

1982 2495.24 451 PART OF NW 1/4 COM 1059.50 FT N 88D 47M 53S E ALONG E&W 1/4 LINE FROM W 1/4 COR TH N 88D 47N 53S E ALONG EAW 1/4 LINE 1140.0 FT TO A PT 579.63 FT S 88D 47M 53S W LONG E&W 1/4 LINE FROM CEN O SEC TH N 58D 15M 17S W 559.88 F TH N 73D 57M 00S E-187.95 FT TH N 13D 42M 00S W 33.0 FT TH N 10D 22M 20S W 381 FT M/L TO CL OF BEAR CREEK TH SWLY ALONG CL OF SD CREEK TO A LINE WHICH IS 1059.5 FT FROM & PAR WITH W SEC LINE TH OD 00M 00S ALONG SD LINE 374 FT A/L TO BEG EX THAT PART OF FOL ESC LYING SLY OF CL OF BEAR REEK - PART OF NW 1/4 COM 1323.62 N OD 00M 00S ALONG W SEC LINE 1085.0 FT N 88D 40M 30S E ALONG N 1/8 LINE FROM W 1/4 COR TH S 88D 40M 30S W ALONG N 1/8 LINE 406.38 TH S OD 00M 00S 265.15 FT TH S

81.0 FT TH N 73D 57M 00S E 206 T TH N 30D 18M 00S W TO CL OF BEAR CREEK TH NELY ALONG CL OF SD CREEK TO A LINE BEARING \$ 60D 37M 30S E FROM BEG TH N 60D 37M

TOWNSHIP OF CANNON

TOWN 8 NORTH RANGE 10 WEST

30S W TO BEG SEC 30 10.10 A. 452 GOVT LOTS 1 & 2 & NE 1/4 SW 1/4 EX COM IN CL OF HWY ON S SEC INE ABOUT 660 FT E OF GRAN IVER TH NWLY ALONG SD CL 165 F

TH SWLY AT RT ANGLES 495 FT TO SEC LINE TH E TO BEG & EX THAT PART OF SD GOVT LOT 2 LYING S OF

SEC 30 140.85 A. 1982 4503.37 453 LOT 10 BELLE LAKE PARK 1982 679.52

TOWNSHIP OF CASCADE

TOWN 6 NORTH RANGE 10 WEST PART OF S 1/2 NE 1/4 COM AT NT OF CL OF BUTTRICK AVE & N 1/8 INE TH E 430.92 FT TH S PERP TO N 1/8 LINE 200 FT TH W PAR WITH N 1/8 NE 369.08 FT TO SD CL TH NWLY LONG SD CL 209.34 FT TO BEG SEC3 1.84 A. 1982 1348.15

LIVER WOODS PLAT 1982 3608.07 E 1/2 SE 1/4 NE 1/4 SW 1/4 EX E

SEC4 3.50 A. 1982 1181.59 57 LOT 101

AMMARRON NO.2 458 PART OF SE 1/4 COM AT A PT ON E 1/8 LINE WHICH IS 1321.56 FT 39D 57M 17S E ALONG S SEC LINE & 495.26 FT N 0D 03M 50S E FROM S 1 COR TH N 0D 03M 50S E 320.0 FT TH 00D 00M W 334.18 FT TH S 21D 00M E 42.77 FT TO A LINE BEARING 90D 00M FROM BEG TH 90D 00M E 211.0 FT

SEC 4 2.00 A. 459 PART OF W 1/4 OF SEC COM AT W 1/4 COR TH S ALONG W SEC LINE 15.5 FT TH E PERP TO W SEC LINE 131.5 FT TO BEG OF THIS DESC - TH WULY PAR WITH CL OF CASCADE RD 133.0 FT TO A PT 30.0 FT E FROM MEAS PERP TO/ W SEC LINE TH N PAR WITH W SEC LINE 465.51 FT TO SD CL H SELY ALONG SD CL 133.0 FT TH S 465.51 FT TO BEG

SEC 5 T6N R10W 1.07 A. 1982 1204.57 60 PART SW 1/4 COM AT NE COR OF NW 1/4 NW 1/4 SW 1/4 TH N 17.75 TO CL OF CASCADE RD TH NWLY ALONG SD CL 214 FT TH S PAR WITH LINE OF W 1/2 W 1/2 SW 1/4 239.5 T TH SELY PAR WITH SD CL 214 FT TH N 221.75 FT TO BEG SEC 5 0.89 A. 1982 458.36 461 PART NWFRL 1/4 COM AT NW

COR OF SEC TH E ALONG N SEC LINE TO A PT 1402.5 FT 90D 00M W ALONG N SEC LINE FROM N 1/4 COR TH S 1D 12M W 577.87 FT ALONG A LINE WHICH EXT SLY WOULD INT S LINE OF NWFRL 1/4 AT A PT 1365 FT V ROM CEN OF SEC TH S 88D 57M W 842.28 FT TH S 4D 27M E 118.75 FT TH 65D 07M E 155.0 FT TH S 1D 08M E 82 43 FT TH N 87D 22M E 451 78 F TH S 3D 07M W 599.12 FT TH S 38D 30M W 266.65 FT TH N 78D 12M W 247.0 FT TH S 66D 02M W 213.31 FT TH S 2D 36M W 489.18 FT TO A PT ON S LINE OF NWFRL 1/4 2222.28 FT W FROM CEN OF SEC TH WLY TO SW COR OF NWFRL 1/4 TH N TO BEG

SEC6 49.33 A. 1982 1796.10 462 PART NE 1/4 COM 200 FT NWLY LONG CL OF STL US16/100 FT WIDE/ FROM INT OF WLY LINE OF LOT 18 CASCADE GARDENS EXT TH S 14D 24M W 400 FT TH SELY PAR WITH SD 100 FT TH S 14D 24M W 84.3 FT TH SELY PAR WITH SD CL 100 FT TO WLY E OF SD PLAT TH S 14D 24M V ALONG W LINE OF SD PLAT 539.69 FT TO A PT WHICH IS 396.86 FT NELY ALONG W LINE OF SD PLAT FROM SW COR OF LOT 32 OF SD PLAT TH N 89D 45M W 268.41 FT TO A LINE EXT NELY FROM A PT 184.38 FT W ALONG E&W 1/4 LINE FROM SW COR OF SD LOT 32 TO A PT ON SLY LINE OF SD /100 F WIDE/ HWY WHICH IS 600 FT NWLY ALONG SLY LINE OF SD HWY FROM NW COR OF LOT 18 OF SD PLAT TH NELY ALONG SD EXT LINE TO CL OF SD HWY TH SELY ALONG SD CL TO

SEC6 9.66 A. 1982 710.67 463 LOT 2

PATTERSON INDUSTRIAL PARK 1982 2348.32 464 E 88 FT OF W 287.2 FT OF S 170

FT OF SW 1/4 NE 1/4 1982 SEC8 0.34 A. 465 PART NW 1/4 SE 1/4 COM 735 FT E ALONG E&W 1/4 LINE FROM NW COR OF E 3/4 NW 1/4 SE 1/4 TH E TO NW COR OF CARAVELLE VILLAGE /PLAT/ H SLY ALONG W LINE OF SD PLAT TO S LINE OF N 250 FT OF NW 1/4 SE 1/4 TH W PAR WITH E&W 1/4 LINE TO A PT 725 FT E FROM W LINE OF E 3/4 NW 1/4 SE 1/4 TH NELY TO BEG SEC8 0.55 A. 1982 609.01

466 LOT 1 CARAVELLE VILLAGE	1	
467 LOT 2	1982	22.24
CARAVELLE VILLAGE	1982	22.24
468 LOT 3 CARAVELLE VILLAGE	1000	22.24
469 LOT 4 CARAVELLE VILLAGE	1982	22.24
470 LOT 10	1982	218.08
CARAVELLE VILLAGE	1982	507.33

471 LOT 87 CARAVELLE VILLAGE NO. 3 1982 1937.01

472 N 1/3 W 1/4 SE 1/4 SE 1/4 SEC8 3.33 A. 1982 859.99 473 NE 1/4 SE 1/4 SE 1/4 SEC8 10.00 A. 1982 1526.01

474 W 66 FT OF S 330 FT OF SW 1/4 SEC9 0.50 A. 1982 475 PART SW 1/4 COM 758.0 FT S 87D 31M 30S W ALONG E&W 1/4 LINE ROM CEN OF SEC TH S 2D 28M 30S 162.75 FT TH S 73D 43M 40S W 345.50 T TO A PT ON CL OF CASCADE RD WHICH IS 279.0 FT SELY ALONG SD CL FROM E&W 1/4 LINE TH N 30D 59M 40S W ALONG SD CL 279.0 FT TO E&W /4 LINE TH N 87D 31M 30S E 468.71

SEC9 2.08 A. 476 PART SW 1/4 COM AT A PT ON SWLY LINE OF CASCADE RD /100 FT WIDE / WHICH IS 1245.4 FT SELV LONG SD HWY LINE FROM S LINE OF CASCADE SCHOOLBROOK PLAT TH WLY PERP TO SD HWY LINE 238.9 FT H SELY TO A PT WHICH IS 275.2 FT N OF & PERP TO S SEC LINE AT A PT 201 FT W OF S 1/4 POST TH N 74D 34M 196.0 FT TO SWLY HWY LINE TH WLY ALONG SD HWY LINE 322 FT M/L

477 PART SE 1/4 COM AT INT OF E 1/8 LINE & S LINE OF LOT 8 OF OAK BROOK VALLEY TH S 3D 15M E ALONG 1D 03M 00S E 66.0 FT TH N 89D 52M E 1/8 LINE 512.39 FT TH S 29D 25M 35

TOWNSHIP OF CASCADE

TOWN 6 NORTH RANGE 10 WEST TH N 18D 59M 15S W 500.0 FT T N 58D 04M 45S E 179.8 FT TH N 37D 21M 15S E 376.7 FT TO SW COR OF LOT 11 OF OAK BROOK VALLEY TH ELY ALONG SLY LINE OF SD PLAT TO

SEC 9 13.04 A. 1982 458.36 478 LOTS 1 2 & 3 BLK 1 G S RICHARDSON'S PLAT 1982 112.68

79 COM ON W LINE E 1/2 SE 1/4 1171.5 FT S OF E&W 1/4 LINE TH S 136 FT TH S 31D W 862 FT TH S 30D 30M 281 FT TO N LINE OF ORCHARD S H N 57D E ON N LINE OF ORCHARD ST 350 FT M/L TO NLY COR OF G S RICHARDSON'S PLAT TH SELY ON ELY LINE OF SD PLAT TO A PT 191.58 NWLY FROM SE COR OF LOT 6 BLK OF SD PLAT TH N 36D 13M E 645.8 T TH N 38D W TO A PT N 82D 15M FROM BEG TH S 82D 15M W TO BEC EX COM S 36D 13M W 129.59 FT FROM MOST ELY COR THEREOF TH N 360 13M E 129.59 FT TH N 38D W 340 F TH S 36D 13M W 200 FT TH SELY T BEG & EX COM AT S 1/4 COR TH I ONG S SEC LINE 280.4 FT TO CL O ASCADE RD TH S 36D 55M 00S LONG SD CL 93.59 FT TH N 57D 51 **0S E ALONG EXT NWLY LINE OF G S** CHARDSON'S PLAT 812.84 FT BEG OF THIS DESC - TH N 57D 51M 00S E 132.0 FT TH N 32D 58M 00S W 65.0 FT TH S 57D 51M 00S W 132.0 FT TH S 32D 58M 00S E 165.0 FT

SEC 9 11.47 A. 1982 461.79 480 ISLAND NO.2 ALSO THAT PT OF FOL DESC LYING BET HWY & CONT T ON L BANK OF THORNAPPLI RIVER - COM 60 FT S 36D 13M W FROM SW COR OF LOT 1 SHAG BARK PLAT H SELY TO THORNAPPLE RIVER ON A LINE WHICH IS AT RT ANGLES TO SD HWY TH SWLY ALONG RIVER BANK TO A PT S 38D E FROM BEG TH N 38D W TO BEG SEC9 0.45 A. 1982 346.47

481 LOT 21 BLK 1 CASCADE TERRACE 1982 364.82 482 PART NWFRL 1/4 COM 961.46 FT N ALONG W SEC LINE FROM W 1/4 COR TH N ALONG W SEC LINE 30 FT TH E PAR WITH E&W 1/4 LINE 168 FT H S PERP TO EAW 1/4 LINE 30 FT TH N 168 FT TO BEG SEC10 0.12 A.

483 S 342 FT OF W 1242 FT OF S 1/2 3 1/2 NW 1/4 EX N 159 FT OF W 656.5 SEC 11 T6N R10W 7.35 A.

1982 1307.93 484 N 579 FT OF E 361 FT OF W 1/2 SEC11 4.79 A. 1982 297.15

487 PART OF SW 1/4 COM ON SLY LINE OF STL US16 /100 FT WIDE 1520.49 FT SELY ALONG SD HWY LINE FROM W SEC LINE TH SELY 73.63 F ALONG SD HWY LINE TH S 42D 37M W CONT 666 F THORNAPPLE RIVER TH NWLY ALONG SD CONT LINE TO A PT S 42D 04M W FROM BEG TH N 42D 04M E TO

1982 2928.89

490 PART OF NW 1/4 COM 150.0 FT ALONG EXT E LOT LINE OF LOT OF ARDEN HILLS PLAT FROM SE COR OF SD LOT TH S ALONG SD EXT E LO INE TO A PT 895 FT S FROM N SEC INE TH W TO A PT 215.34 FT E FROM LINE OF THORNHILLS AVE /100 F WIDE/ TH N 220 FT TH W 200 FT TO INE OF SD AVE TH N ALONG E LINE OF SD AVE TO A PT 605.01 FT S ALONG LINE OF SD AVE FROM N SEC LINE H E 225.0 FT TH N PAR WITH E LINE OF SD AVE 246.03 FT TO A PT 150 FT FROM S LINE OF SD PLAT TH E TO

SEC 16 8.80 A. 491 PART OF NW 1/4 COM 400.0 FT S OD 45M E ALONG EXT E LINE OF LOT ARDEN HILLS PLAT & 311.04 FT M 89D 48M 24S W FROM SE COR OI ARDEN HILLS PLAT TH S 89D 48M 245 E 311.04 FT TH S 0D 45M E PAR WITH N&S 1/4 LINE 15.5 FT TO A PT 627.0 FT S FROM N SEC LINE & 631.0 FT W FROM N&S 1/4 LINE TH 90D 00M W PAR WITH N SEC LINE 29.0 FT TH S 0D 45M E PAR WITH N&S 1/4 LINE 268.0 FT TO A PT 895.0 FT S FROM N SEC LINE TH 90D 00M W PAR WITH N SEC LINE 524.38 FT TO A PT ON EXT E LINE OF OT 7 OF ARDEN HILLS PLAT WHICH S 895.0 FT S FROM N SEC LINE TH N D 08M W ALONG SD EXT LOT LINE O SE COR OF LOT 7 OF ARDEN HILLS PLAT TH E ALONG S LINE OF SD PLAT 243.85 FT TO SW COR OF LOT 4 OF SD PLAT TH S 0D 24M 05S W ALONG W LINE OF SD LOT 4 EXT 400.0 FT TO

SEC16 5.39 A. 1982 848.49 492 W 268.0 FT OF E 631.0 FT OF S 227.0 FT OF N 627.0 FT OF NE 1/4 NW

SEC16 1.40 A. 1982 661.37 493 PART OF GOVT LOT 8 COM ON N&S 1/4 LINE 172 FT S FROM N 1/4 COR TH S 89D 14M E PAR WITH N SEC LINE 104.5 FT TH S 36D 15M E PAF WITH WLY LINE OF CASCADE RD /100 FT WIDE/ 238.43 FT TH N 53D 42M 190.0 FT TO WLY LINE OF SD RD TH S 36D 15M E ALONG WLY LINE OF SI AD 75.6 FT TH S 53D 42M W 197.5 FT TH S 43D 18M E 33 FT TH S 41D 29M W 158.4 FT TH N 71D 05M W 213.2 FT TO N&S 1/4 LINE TH NLY 332.70 FT TO

PART OF LOT 51 COM 443.1 FT 494 S 42D 55M W FROM MOST ELY COR SD LOT TH N 47D 05M W TO WLY INE OF SD LOT & BEING BEG OF THIS - TH S 47D 05M E TO ELY LINE OF SD LOT TH NELY ALONG ELY LO TO A PT 323.1 FT S 42D 55M W FROM MOST ELY COR OF SD LOT TH N 47D 05M W TO WLY LINE OF SD LOT TH SWLY ALONG WLY LOT LINE TO

CAS	CADE RIVERVIEW	PARK		
		1982	1326.60	
495	LOTS 42 & 43			
CAS	SCADE RIVERVIEW	PARK		
		1982	385.35	
496	LOT 57 & N 1/2 C	F LOT	58	
CAS	SCADE RIVERVIEW	PARK		
÷		1982	125.49	
	LOTS 67 TO 70 II			
CAS	SCADE RIVERVIEW			
		1982	368.02	
	LOTS 88 & 89	-		
CAS	SCADE RIVERVIEW			
	1.000	1982	1893.74	
	LOT 47	Contract of Contract		
WH	ISPERING BROOK			
			2674.81	
	LOTS 11 & 12 BL			
CAS	SCADE TERRACE	1982	2198.12	

NE 1/4 485 LOT 67

CASCADE TERRACE NO.5 1982 3025.17 486 E 225 FT OF W 1145.68 FT OF N

SEC15 0.85 A. 1982 1139.80

CASCADE HIGHLANDS NO. 1 1982 3872.0

488 LOT 49 ALSO NLY 5 FT OF LOT 50 HIDDEN HILLS

Sale No. Description or Parcel Sec. or £4k. Acres Years for Which Delinquent Delinquent Sale No. Sale No. Description or Parcel Sec. or Bik. Acres Vears for Which Delinquent Or Parcel Sale No. Description or Parcel Sale No. Delinquent Cranto Control Delinquent Cranto Control Delinquent Cranto Control Delinquent Cranto Control Delinquent Cranto Control Delinquent Cranto Control Delinquent Cranto Control Delinquent Control Delinquent Control Delinquent Cranto Control Delinquent Cranto Control Delinquent Cranto Control Delinquent Cranto Control Delinquent Cranto Control Delinquent	otals of Taxes, sterest and peaceription of Parcel Sec. or Bit. Acres Years for Which Delinquest	Totals of Taxes, Interest and Charges Due in Said Years Dollars Cents Neury Verse	Totals of Taxes, Interest and Charges Due in Sald Years Dollars Cents	Sale No. Description or Parcel Sec. or Bik. Acres Veers for Which Delinquent	Totals of Interest of Charges in Seld Y Dollars (
---	--	---	---	---	---

TOWNSHIP OF CASCADE TOWN 6 NORTH RANGE 10 WEST

501 LOT 52 CIMARRON MEADOW NO.2	
502 LOT 53 CIMARRON MEADOW NO.2	354.6
1982 503 LOT 54 CIMARRON MEADOW NO.2	354.6
504 LOT 55	354.6
CIMARRON MEADOW NO.2 1982 505 LOT 56	354.6
CIMARRON MEADOW NO.2 506 LOT 60	354.6
CIMARRON MEADOW NO.2 1982	354.6
507 LOT 61 CIMARRON MEADOW NO.2 1982	354.6
508 LOT 42 CIMARRON MEADOW NO.2 1982	354.6
509 LOT 41 CIMARRON MEADOW NO.2 1982	
510 LOT 40 CIMARRON MEADOW NO.2	354.6
511 LOT 39 CIMARRON MEADOW NO.2	354.6
512 LOT 37 CIMARRON MEADOW NO.2	354.6
513 LOT 36 CIMARRON MEADOW NO.2	354.60
514 LOT 19 1982	354.60
CIMARRON MEADOW 1982 515 LOT 18 CIMARRON MEADOW 1982	304.85
516 LOT 17 CIMARRON MEADOW 1982 517 LOT 14	501.41
CIMARRON MEADOW 1982 518 LOT 11	304.85
CIMARRON MEADOW 1982 519 LOT 51 CIMARRON MEADOW NO.2	304.85
520 LOT 50 CIMARRON MEADOW NO.2	354.60
521 LOT 49 CIMARRON MEADOW NO.2	354.60
522 LOT 48 1982	354.60
CIMARRON MEADOW NO.2 523 LOT 47	354.60
CIMARRON MEADOW NO.2 524 LOT 46	354.60
CIMARRON MEADOW NO.2 1982	354.60
525 LOT 45 CIMARRON MEADOW NO.2 1982	354.60
526 LOT 44 CIMARRON MEADOW NO.2 1982	354 60

1982 354.60 527 PART NE 1/4 COM AT NE COR OF E 1/2 W 1/2 NE 1/4 TH W ALONG N SEC LINE TO A PT 777.0 FT E ALONG N SEC LINE FROM N 1/4 COR TH S OD 00M 50.0 FT RAD CURVE TO LT /LONG CHORD BEARS S 18D 21M E 31.49 FT TH SLY 42.28 FT ALONG A 66.0 FT RAD CURVE RT /LONG CHORD BEARS S 18D 21M E 41.56 FT/ TH SWLY 78.03 T ALONG A 66.0 FT RAD CURVE AT ONG CHORD BEARS S 33D 52M V 73.57 FT/ TH S 0D 00M 191.91 FT TH S 88D 23M E 32.60 FT TH S 1D 37M 553.44 FT TO NLY LINE OF CAO RE R/W /100 FT WIDE/ TH ELY ALONG LINE OF SD RR R/W TO E LINE OF 1/2 W 1/4 NE 1/4 TH N TO BEG EX I 560.0 FT OF E 205.0 FT & EX N 580.0 FT OF REMAINDER ALSO W 174.0 FT OF S 500 FT OF THAT PART OF E 1/2 E 1/4 LYING N OF N LINE OF CAO RR R/W /100 FT WIDE/

SEC 19 11.92 A. 1982 1460.00 528 SE 1/4 SE 1/4 SEC21 40.00 A. 1982 678.55 529 THAT PART OF SW 1/4 SW 1/4 YING WLY OF CONTOUR 666 FT ON BANK OF THORNAPPLE RIVER & X THAT PART LYING NELY OF A LINE 150 FT SWLY OF /MEAS PERP TO/ & PAR WITH SURVEY CL OF RELO-CATED STL US16

SEC 22 28.23 A. 1982 873.56 530 PART SE 1/4 COM AT CEN OF SEC TH N 88D 03M 05S E ALONG EAW /4 LINE 556.79 FT TO A PT WHICH IS 5 FT SWLY FROM /MEAS PERP TO/ L OF CASCADE RD TH S 33D 01M 10S 676.97 FT TH S 30D 06M 05S E 427 T TO A PT ON WLY LINE OF WHIT-NEYVILLE RD TH S 66D 45M 55S W 389.72 FT TO BEG OF THIS DESC TH 80 54M 05S E 195.0 FT TH S 48D 00M V TO NLY LINE OF HWY 196 TH WLY LONG NLY LINE OF SD HWY TO NAS 1/4 LINE TH N 1D 25M W TO A PT 749.26 T S 1D 25M E ALONG N&S 1/4 LINE ROM CEN OF SEC TH N 88D 03M 05S 683.23 FT TH N 66D 45M 55S E 284.43 FT TO SWLY LINE OF CASCADE RD /100 FT WIDE / TH SELY ALONG SWLY LINE OF CASCADE RD & WLY LINE OF WHITNEYVILLE RD TO A LINE BEAR-NG N 66D 45M 55S E FROM BEG TH S 66D 45M 55S W 389.72 FT TO BEG

SEC 22 16.94 A. 1982 745.12 531 PART SE 1/4 SE 1/4 COM 400.0 T N ALONG E SEC LINE FROM SE COR OF SEC TH N ALONG E SEC LINE 270.0 FT TH W PERP TO E SEC LINE 806.67 FT TH S PAR WITH E SEC LINE 270.0 FT TH E 806.67 FT TO BEG SEC 23 5.00 A. 1982 954.11

532 N 200.0 FT OF S 941.0 FT OF W 200.0 FT OF SW 1/4 SE 1/4 SEC23 0.92 A. 1982 630.26 533 W 266 FT OF E 1112 FT OF N 1510

T OF NW 1/4 SEC25 9.22A. 1982 270.45 534 W 136 FT OF E 556 FT OF N 1510 FT OF NW 1/4

SEC25 4.71 A. 1982 118.53 535 PART NW 1/4 COM AT INT OF N&S 1 4 LINE & N LINE OF HWY I-96 / 300 FT WIDE TH N ALONG N&S 1/4 LINE TO S LINE OF N 1510 FT OF NW 4 TH W ALONG SD S LINE TO E LINE OF W 5 8 OF W 1/2 NW 1/4 TH S ALONG SD E LINE TO N LINE OF SD HWY R/W THE ALONG N LINE OF HWY TO BEG SEC 25 35.37 A. 1982 378.93 536 W 100 FT OF E 676.5 FT OF N 330 FT OF NE 1/4

SEC25 0.76A. 1982 344.12 37 PART NW 1/4 COM AT W 1/4 COR TH S 89D 49M E ALONG E&W 1/4 LINE 1643.63 FT TO CL OF WHITNEY VILLE AVE TH N 40D 00M W ALONG SD CL 1059.79 FT TO BEG OF THIS DESC TH S 680 50M W 541 74 FT TO NU INE OF HWY 1-96 TH NWLY ALONG SD NLY LINE TO S LINE OF N 374 FT OF SW 1/4 NW 1/4 TH ELY PAR WITH N 1 8 LINE TO SD CL TH S 40D 00M E LONG SD CL TO BEG

SEC 26 4.27 A. 1982 251.2 538 PART NW 1/4 COM AT W 1/4 COR H S 89D 49M E ALONG E&W 1/4 LINE 643.63 FT TO CL OF WHITNEY VILLI AVE TH N 40D 00M W ALONG SD C 859.79 FT TO BEG OF THIS DESC - TH N 40D 00M W ALONG SD CL 200.0 FT TH S 68D 50M W 541.74 FT TO NI Y

TOWNSHIP OF CASCADE TOWN 6 NORTH RANGE 10 WEST

NLY LINE 248.44 FT TO A LINE BEAR-NG S 68D 50M W FROM BEG TH N 68D 50M E 445.34 FT TO BEG SEC 26 2.22 A. 1982 249.28 539 S 110.0 FT OF N 660.0 FT OF THAT PART OF NW 1/4 SW 1/4 LYING W OF CL OF BUTTRICK AVE EX W 58.0 SEC 26 0.75 A. 1982 107.64 540 E 1/2 W 1/2 NW 1/4 EX C&O RR R/W /100 FT WIDE/ & EX S 400 FT OF

THAT PART OF W 1/2 W 1/2 NW 1/4 LYING NLY OF NLY LINE OF C&O RR R/W /100 FT WIDE/ SEC 27 14.39 A. 1982 366.57

542 LOT 31
 542
 LOT 31
 SEC 18
 9.64 A.
 1982
 288.12

 PYNE POINT
 1982
 121.43
 580
 SE 1/4 NW 1/4 EX N 660 FT OF W

 543
 LOT 4 EX S 10 FT ALSO S 1/2 OF
 580 SE 1/4 NW 1/4 EX N 660 FT OF W

 LOT 3 ALSO S 10 FT OF N 1/2 OF LOT 3
 580 SE 1/4 NW 1/4 EX N 660 FT OF W

 PYNE POINT
 1982
 232.86

 544
 THAT PART OF N 1/2 SE 1/4
 SEC 18 T9N R10W 60.00 A.

 LYING NELY OF PM RR R/W EX N 660
 FT OF S 180 FT OF SWFRL 1/4 SWFRL

 FT
 FT OF S 180 FT OF SWFRL 1/4 SWFRL

SEC 27 0.15 A. 1982 18.58 545 PART OF SE 1/4 COM 152.3 FT W ON E&W 1/4 LINE FROM SWLY LINE ON EAW 1/4 LINE FROM SWLY LINE OF PM RR R/W & 478 FT SELY ON A LINE 66 FT DIST AT RT ANGLES FROM SD R/W TH SELY PAR WITH SD R/W 150 FT TH SWLY AT RT ANGLES AP-PROX 330 FT TO CONTOUR 666 FT ON RT BANK OF THORNAPPLE RIVER TH NWLY ALONG SD CONTOUR LINE TO A PT 318 FT SWLY AT RT ANGLES FROM BEG TH NELY TO BEG SEC 27 T6N R10W 1.10 A. 1982 997 83

 SEC 27
 TEN HTOW 1.10 A.

 1982
 997.83

 546
 PART SE 1/4 COM 850 FT S 64D

 20M E FROM A PT ON E&W 1/4 LINE

 WHICH IS 152.3 FT W FROM W LINE

 OF C&O RR R/W /100 FT WIDE/ TH S

 64D 20M E 53 FT TH S 25D 40M W 400 FT

 M/L TO CONT 666 FT ON RT BANK OF

 THORNAPPLE

 RIVER TH NWLY

 ALONG SD CONT LINE 53 FT M/L TO A

 LINE BEARING S 25D 40M W FROM

 BEG TH N 25D 40M E 400 FT M/L TO

BEG TH N 25D 40M E 400 FT M/L TO SEC 27 0.50 A. 1982 699.63 547 PART OF SE 1/4 COM 918.0 FT N 89D 47M W ALONG S 1/8 LINE FROM E SEC LINE TH N 89D 47M W 100.0 FT

TH N 9D 09M E 229 FT M/L TO CONT 666 FT TH SELY ALONG SD CONT LINE 100 FT M/L TO A LINE BEARING N 9D 09M E FROM BEG TH S 9D 09M W 200 FT M/L TO BEG SEC 27 0.49 A. 1982 216.76 548 THAT PART OF E 1/2 E 1/2 NE 1/4 LYING NLY OF NLY LINE OF C&O RR

R/W /100 FT WIDE/ SEC 28 10.53 A. 1982 249.57 549 W 285.5 FT OF N 213 FT OF S 413 FT OF N 1/2 NW 1/4 SW 1/4 SEC 29 1.40 A. 1982 177.15 550 E 330 FT OF W 615.5 FT OF N 1/2 NW 1/4 SW 1/4 SEC 29 5.00 A. 1982 438.99 N 1/2 N 1/2 SW 1/4 EX W 615.5 FT

& EX E 1254 FT SEC 29 11.68 A. 1982 1280.25 THAT PART OF W 330 FT OF N 1/2 NE 1/4 SW 1/4 LYING E OF A LINE PAR WITH & 1254 FT W OF N&S 1/4 SEC 29 4.00 A. 1982 260.73 553 S 817 FT OF E 160 FT OF W 320 FT OF E 1/2 SW 1/4 SEC 29 3.00 A 544.84

554 N 125 FT OF S 270 FT OF E 323 FT OF NE 1/4 SEC31 0.93 A. 1982 656.27 555 W 231 FT OF NW 1/4 NE 1/4 SEC31 7.00 A. 1982 4803.10 556 W 783 FT OF N 1/2 NE 1/4 ALSO E 300 FT OF W 1083 FT OF N 1/2 NE 1/4 EX S 300 FT SEC33 29.73A. 1982 1491.96 557 N 990 FT OF W 1394 FT OF NW 1/4 EX N 660 FT OF W 733 FT

SEC35 20.58 A. 1982 5254.22 **TOWNSHIP OF COURTLAND** TOWN 9 NORTH RANGE 10 WEST 558 N 170 FT OF S 588 FT OF E 235 FT OF E 1/2 SE 1/4 SEC1 0.92 A. 559 E 165 FT OF N 165 FT OF S 503.5 FT OF NW 1/4 SE 1/4 SEC2 0.62A. 1982 461.2 COM 150 FT N & 229.5 FT E OF SW COR OF NE 1/4 SE 1/4 TH N 132 T TH E 67.5 FT TH S 132 FT TH W 67.5 SEC2 0.20 A. 1982 366.84

561 S 328.5 FT OF N 1315.5 FT OF NEFRL 1/4 NEFRL 1/4 SEC3 9.95A. 1982 1153.95 62 NEFRL 1/4 NEFRL 1/4 EX N 1315.5 FT SEC3 10.33 A. 1982 282.88 583 E 165 FT OF N 264 FT OF SE 1/4 SEC4 1.00 A. 1982 907.33 564 NW 1/4 SE 1/4 EX W 250 FT OF N

178 FT OF S 668 FT ALSO SW 1/4 SE 1/4 EX S 540 FT OF W 420 FT SEC 4 T9N R10W 73.77 A. 1982 1243.16

A. OF NEFRL 1/4 NWFRL 1/4 SEC 5 2.00 A. 1982 917.80 566 N 330 FT OF E 660 FT OF SE 1/4 VOLKEMA PLAT /CORRECTED/

SEC 5 5.00 A. 1982 709.04 604 W 350 FT OF S 454 FT OF W 1/2 567 S 660 FT OF SWFRL 1/4 NWFRL E 1/2 SW 1/4 EX S 250 FT OF W 200 FT SEC 5 5.00 A.

1/4 EX W 1083 FT SEC6 5.30 A. 1982 718.41 68 WFRL 1/2 NWFRL 1/4 SWFRL 1/4

EX N 899.85 FT & EX S 153.85 FT SEC6 5.05 A. 1982 681.67 569 LOT 3 JNNYFIELD NORTH 1982

570 E 213.0 FT OF W 524.0 FT OF N 203.0 FT OF NW 1/4 NE 1/4 SEC7 1.00 A. 1982 866.10

571 PART SE 1/4 COM AT INT OF N INE OF STL M57 & E LINE OF W 1/2 SE 1/4 SE 1/4 TH N ALONG SD E LINE O A PT 520 FT S FROM S 1/8 LINE TH PAR WITH S 1/8 LINE TO A PT 40 FT FROM W LINE OF E 8 A. OF W 1/2 SE

4 SE 1/4 TH S PAR WITH SD W LINE TO N LINE OF SD HWY TH SELY TO SEC7 1.87A. 1982 844.34 572 SW 1/4 NW 1/4

SEC8 40.00 A 1982 1201 17 573 NE 1/4 NW 1/4 EX S 660 FT OF W SEC8 30.00 A. 1982 1237.90 574 S 34 A. OF E 1/2 NW 1/4 ALSO

COM AT SE COR OF W 1/2 NW 1/4 TH N 660 FT TH W 330 FT TH SWLY TO A PT 363 FT W OF BEG TH E TO BEG SEC9 39.25A. 1980 3144.34 1981 3898.21

> 1982 3693.71 TOTAL 10738.26

575 E 6 A. OF S 10 A. OF NW 1/4 NW 1/4 ALSO SW 1/4 NW 1/4 EX COM 363 FT W ALONG E&W 1/4 LINE FROM S COR OF SW 1/4 NW 1/4 TH E 363 FT SE COR OF SW 1/4 NW 1/4 TH N ALONG W 1/8 LINE 660 FT TH W 330 FT TH SWLY TO BEG SEC9 40.75A. 1982 1214.53 576 E 132 FT OF W 1056 FT OF N 300 FT OF NW 1/4 NE 1/4

SEC10 1.00 A. 1982 828.61 577 W 396 FT OF N 1/2 NE 1/4 NE 1/4 LINE (EX E 96 FT OF N 320 FT & EX THAT BEG

TOWNSHIP OF COURTLAND TOWN 9 NORTH RANGE 10 WEST

PART OF REMAINDER LYING N OF S LINE OF HWY STL M-57/120 FT WIDE/ SEC 16 4.83 A. 1982 1258.90 578 PART SW 1/4 COM AT SW COR OF SEC TH 90D 00M E 995.0 FT TH N 0D 12M 528 E 529.88 FT TH NWLY 75.04 FT ALONG A 218.62 FT RAD CURVE TO LT /LONG CHORD BEARS N 9D 37M 09S W 74.67 FT/ TO BEG THIS DESC -TH NWLY 90.0 FT ALONG A 218.62 FT RAD CURVE TO LT /LONG CHORD BEARS N 31D 14M 46S W 89.37 FT/ TH N 46D 57M 36S E 154.0 FT TH S 37D 41M 15S E 157.0 FT TH S 70D 32M 51S W 172.0 FT TO BEG SEC 16 0.46A. 1981 641.37 PART OF REMAINDER LYING N OF S SEC 16 0.46A. 1981 641.37 579 NE 1/4 NW 1/4 EX N 1015 FT & EX S 150 FT OF W 320 FT

SEC 18 9.64 A. 1982 288.12 580 SE 1/4 NW 1/4 EX N 660 FT OF W 660 FT ALSO W 3/4 SW 1/4 NE 1/4 SEC 18 T9N R10W 60.00 A.

SEC 18 0.37 A. 1982 36.06 582 S 165 FT OF NWFRL 1/4 SWFRL 1/4 ALSO NE 1/4 SW 1/4 SEC 18 45.00 A. 1982 597.07

583 E 200 FT OF W 755 FT OF N 435 FT OF NE 1/4 SEC 20 2.00 A. 1982 749.28 584 S 1/2 NE 1/4 EX E 460 FT OF W 985 FT OF S 250 FT

SEC 22 77.36 A. 1982 2423.82 585 PART GOVT LOT 1 COM 911.46 FT W ALONG E&W 1/4 LINE FROM E 1/4 COR OF SEC TH S 89D 23M W 291.45 FT ALONG E&W 1/4 LINE TH S OD 25M W 273 FT M/L TO WATERS EDGE OF STONER'S LAKE TH SELY 324 FT M/L ALONG WATERS EDGE TO A LINE BEARING S OD 00M FROM BEG

TH N 0D 00M 413 FT M/L TO BEG SEC 22 2.21 A. 1982 204.17 586 S 82.5 FT OF E 396 FT OF N 1/2 SEC 24 0.75 A. 1982 21.57 587 LOTS 93 TO 97 INCL MYER'SLAKE PARK 1982 37.39

MYER'SLAKEPARK 1982 1412.66 589 LOTS 6 & 9

MYER'SLAKE PARK MYEH'SLAKE PARK 1982 195.14 590 PART GOVT LOTS 1 & 2 COM 277.35 FT W ALONG S LINE OF MYERS LAKE PARK FROM MOST ELY COR SD PLAT TH WLY & SLY ALONG SLY LINE OF SD PLAT TO MOST WLY COR OF BOAT LOT 79 SD PLAT TH SLY ALONG EXT SWLY LINE OF SD LOT TO WAT-ERS EDGE OF MYERS LAKE TH ELY ALONG WATERS EDGE TO A PT W FROM BEG

SEC27 0.40 A. 1982 16.29 591 PART OF LOT 48 & PART OF LAKE DR ADJ TO SD LOT COM AT MOST NLY COR OF SD LOT TH SELY ALONG ELY LINE OF SD LOT 40 FT TH S 57D 53M W PAR WITH NWLY LINE OF SD LOT 176.5 FT TO W LINE OF SD DR TH NWLY ON W LINE OF SD DR 41.5 FT TO THE PRODUCED NWLY LINE OF SD LOT TH N 57D 53M E ON SD LINE 182.2 FT TO BEG MYER'SLAKE PARK 1982 2151.93 592 PART OF GOVT LOT 5 COM 461.8 FT W & 380 FT S 20D 31M E FROM CEN OF SEC TH S 20D 31M E 50 FT TH S 73D 30M W 190 FT M/L TO WATERS EDGE OF MYERS LAKE TH NWLY ALONG SD WATERS EDGE 50 FT M/L TO A LINE BEARING S 73D 30M W FROM BEG TH N 73D 30M E 190 FT M/L SEC 27 0.22 A. 1982 925.93

593 LOT 14 PENINSULAPARK 1982 798.31 594 E 75 FT OF THAT PART OF GOVT LOT 2 LYING S OF PENINSULA PARK SEC 28 T9N R10W 0.26 A.

1982 2086.72 595 S 261.06 FT OF N 411.07 FT OF THAT PART OF SW 1/4 SE 1/4 LYING WLY OF WLY LINE OF MYERS LAKE /100 FT WIDE/ SEC33 3.12 A. 1982 189.40

LOVELESS PLAT 1982 211.26 597 LOT 37 /INKEMULDER PLAT 1982 1630.11 POINT JE-NE-BE 1982 1313.17

596 LOT 14

599 LOT 53 ALSO WLY 5 FT OF LOT 52 ALSO THAT PART OF W 1/2 SE 1/4 LYING BETWEEN ELY & WLY LINES THEREOF EXT NLY TO WATERS EDGE BROWER LAKE PARK 1982 1382.89 600 PART OF SE 1/4 COM ON S SEC LINE 390.4 FT N 89D 41M W ALONG S SEC LINE FROM SE COR OF SEC TH N 0D 55M E 820.32 FT PAR WITH E SEC LINE TH N 89D 34M W 266.0 FT TH S

0D 55M W 820.86 FT TO S SEC LINE TH S 89D 41M E 266.0 FT TO BEG SEC 34 5.00 A. 1982 1610.88 TOWNSHIP OF GAINES

TOWN 5 NORTH RANGE 11 WEST 601 N 1/2 SE 1/4 SE 1/4 EX S 96 FT OFE264 FT OFN 405 FT& EXN 309 FT
 565
 N 348.5
 FT OF E 250
 FT OF W 500
 SEC 1
 10.06 A.
 1982
 26

 FT OF FOL DESC - N 545
 FT OF W 40
 602
 E 1/2 NE
 1/4 EX N 1670 FT
 SEC1 10.06 A. 1982 265.44 SEC2 17.93 A. 1982 1936.88 603 LOT 7

1982 1010.44

SEC3 2.50 A. 1982 1603 70 605 W 80 FT OF E 212 FT OF S 240 FT OF SW 1/4 SW 1/4 SEC3 0.44 A. 1982 294 34

606 E 634.1 FT OF NWFRL 1/4 EX N 536 FT & EX S 1551 FT SEC 5 4.30 A. 1982 60.44 607 N 27.75 FT OF W 300.0 FT OF SWFRL 1/4 ALSO S 199.75 FT OF W 300.0 FT OF NWFRL 1/4

SEC 6 1.57 A. 1982 4484.78 608 N 233 FT OF W 150 FT OF E 300 FT OF W 1/2 W 1/2 OF N 110.2 A. OF NEFRL 1/4

SEC6 0.80 A. 1982 625.0 609 S 150 FT OF N 177.75 FT OF W 300 FT OF SWFRL 1/4

SEC 6 1 610 S 1/2 0 F D CUTLER	and the second second	BLK 4	1221.18	
611 LOT 48			540.11	
SOUTH MOO	RLAND	1982	827.40	
LAFAYETTE	a line white and the	1982	51.77	

613 LOT 85		
LAFAYETTEACRES	1982	743.87
614 LOT 84 LAFAYETTE ACRES	1982	51.77
615 LOT 75		
LAFAYETTE ACRES 616 LOT 113 EX CON		
SD LOT TH S 89D 39M	E ALON	GSLOT
LINE 215.0 FT TH N 90 TH N 41D 49M F 41 07		

LINE TH NWLY ALONG NELY LOT LINE TO NW COR OF SD LOT TH SWLY ALONG NWLY LOT LINE TO BEG ALSO THAT PART OF LOT 114 LYING N OF S LINE OF LOT 113 EXT E

AFAYETTEACRES 1982 2032.62 617 PART OF LOT 8 COM 93 FT W FROM SECOR OF LOT 8 TH NWLY PAR WITH NELY LINE OF LOT 8 TO CL OF CREEK TH ELY ALONG SD CL TO E LINE OF W 93 FT OF LOT 8 TH S TO

TOWN 5 NORTH RANGE	E 11 WEST	
LAFAYETTEACRES 1 618 LOTS 659 & 660 FONTENELLE GARDENS	982 16.80 NO.1	
619 LOTS 641 & 642 FONTENELLE GARDENS		
620 LOTS 619 & 620 FONTENELLE GARDENS	962 1300.51 NO.1	
621 LOTS 603 & 604 FONTENELLE GARDENS	982 1181.18 NO.1	
622 LOTS 553 & 554 FONTENELLE GARDENS	982 1139.44 NO.1	
623 PART OF NE 1/4 CO W OF NE COR OF SEC TH W 60 FT TH N 163 FT TH BEG	\$ 163 FT TH	
624 W 150 FT OF N 104 FT OF N 1/2 E 1/4 NE 1/4 I SEC 7 T5N R11W 0.3	NE 1/4 36 A.	- L Land
625 LOT 70 BERKSHIRE PARK NO 3	982 27.89	1 Martin
626 LOTS 446 & 447 FONTENELLE GARDENS	182 2045.45	and the second second
627 LOTS 398 & 399 FONTENELLE GARDENS	182 795.75	and the second s
628 LOTS 424 425 & 426 FONTENELLE GARDENS	182 2033.71	
629 LOT 347 FONTENELLE GARDENS	182 892.01	
630 LOT 384 FONTENELLE GARDENS	182 379.99	
631 LOTS 348 349 & 350 FONTENELLE GARDENS	82 22.29	
632 LOTS 288 & 289 FONTENELLE GARDENS	82 1193.85	
633 LOTS 326 & 327 FONTENELLE GARDENS	182 1574.58	
634 LOTS 294 & 295 FONTENELLE GARDENS	82 797.71	
635 LOT 259 FONTENELLE GARDENS	082 795.75	100
636 LOTS 260 & 261 FONTENELLE GARDENS	182 22.29	
637 W 8 FT OF LOT 220 227 ALSO LOT 228 EX W 3 FONTENELLE GARDENS	182 1644.68 5 ALSO LOT 36 FT	and and and and
638 LOTS 240 241 242 25 FONTENELLE GARDENS	182 787.55 57 & 258	A Contraction
	82 5105.60	-
	62 1118.31	
	82 2769.90	-
	82 379.67	
	82 1846.87	

FONTENELLE GARDENS

FONTENELLE GARDENS

FONTENELLE GARDENS

646 LOTS 32 33 & 34 FONTENELLE GARDENS

1982 1937.39

1982 824.76

1981 1078.89 1982 1834.13 TOTAL

1982 1959.22

2913.02

644 LOTS 38 & 39

645 LOTS 30 & 31

SUNSET MEADOWS

SHADY CREEK PLAT

HILLSBORO PLAT

FT M/L TO BEG

ADJ SD PARCEL

10 TO 14 INCL

PARKVIEW FARMS

SEC 9 T5N R11W 0.40 A.

VILLAGE OF HAMMOND STATION

1982 899.85 653 PART OF LOT 19 COM AT MOST SLY COR OF SD LOT TH NWLY ON SWLY LOT LINE 106 FT TH NELY PAR WITH SELY LOT LINE 82.5 FT TH SELY PAR WITH SWLY LOT LINE 106 FT TO SELV LOT LINE THE THE SELY

SELY LOT LINE TH SWLY 82.5 FT TO

1982 1026.61 654 PART NW 1/4 COM ON SLY LINE OF HAMMOND ST 330 FT SELY FROM SE COR OF LOT 23 OF VILL OF HAM-MOND STA TH S 40D 50M E 99 FT TH S 54D W 165 FT TH N 40D 50M W 99

FT TH N 54D E 165 FT TO BEG & THAT

PART OF VAC PORTION OF PEARL ST

1982 44.32 656 \$ 612.0 FT OF SW 1/4 EX E 1933.0 FT & EX THAT PART LYING W OF E

LSO S 60.77 FT OF LOT 9 ALSO LOTS

ARKVIEWESTATES 1982 2125.67

PARKVIEW FARMS 1982 1603.70 658 LOT 4 EX W 250 FT

659 E 1/2 NE 1/4 EX N 1795.71 FT

SEC 15 25.58 A. 1982 737.44

SEC 15 15.38 A. 1982 370.95

SEC 17 1.02 A. 1982 1317.29

SEC17 40.00 A. 1982 1714.75

663 S 216.0 FT OF N 900.0 FT OF W

451.50 FT OF WFRL 1/2 NWFRL 1/4

664 E 265.0 FT OF W 866.5 FT OF S

525 FT OF N 900 FT OF WFRL 1/2

665 E 270 FT OF W 468 FT OF N 1/2

SEC 18 3.21 A. 1982 338.02

SE 1/4 NE 1/4 EX W 165 FT OF S 231 FT

1982 1302.43

SEC 18 T5N R11W 2.24 A.

660 SW 1/4 SE 1/4 EX W 400 FT & EX

661 PART OF NW 1/4 COM 727 FT W

OF NE COR OF W 50 A. OF E 1/2 NW 1/4 TH W 92.5 FT TH S 480 FT TH E

VILLAGE OF HAMMOND STATION

LINE OF PARKVIEW ESTATES

657 W 250 FT OF LOT 4

S 573 FT OF REMAINDER

92.5 FT TH N 480 FT TO BEG

662 SW 1/4 SE 1/4

SEC 18 3.19 A.

SEC 11 T5N R11W 6.97 A.

SEC11 0.40 A. 1982 1049.47

VILLAGE OF HAMMOND STATION

649 LOT 119 CUTLERVILLE HILLS NO.4

647 LOT 35

648 LOT 3

OF LOT 8

TOWNSHIP OF GAINES

TOWN 5 NORTH RANGE 11 WEST

EAW 1/4 LINE TH SLY ALONG SD CL OF SD AVE 472.48 FT TH SWLY PERP TO SD CL 225.0 FT TH NWLY PAR WITH SD CL 472.48 FT TH NELY 225.0 FT TO SEC 33 29.58 A. 1982 631.94 679 N 300 FT OF W 150 FT OF E 1/2 SEC 34 1.03 A. 1982 1359.37 680 PART OF NW 1/4 COM 184.25 FT S 89D 57M W ON N SEC LINE FROM N 1/4 COR TH S 1D 13M E 365 FT TH S 89D 57M W 100 FT TH N 1D 13M W 365 FT TH N 89D 57M E 100 FT TO BEG SEC 35 0.83 A. 1982 820.73 681 N 1584 FT OF E 220 OF NW 1/4 SEC 38 8.00 A. 1982 1120.59 TOWNSHIP OF GRAND RAPIDS TOWN 7 NORTH RANGE 11 WEST 682 PART SE 1/4 COM 262 FT N & 160 1982 795.75 FT E FROM SW COR OF NW 1/4 SE 1/4 TH W 160 FT TO N&S 1/4 LINE TH 045.56 FT TO CEN OF SEC 1982 2810.02 LONG E&W 1/4 LINE 431.88 FT TO

PT 875.62 FT W FROM E 1/8 LINE PAR WITH N&S 1/4 LINE 587.07 TO A PT 700.0 FT N FROM CL OF **WILE RD TH W PERP TO NAS 1/4 LIN** 200.0 FT TH S PAR WITH NAS 1/4 LIN 50.0 FT TH E PERP TO N&S 1/4 LINE 100.0 FT TH S PAR WITH N&S 1/4 LINE 96.65 FT TO CL OF 3 MILE RD TH SWLY ALONG SD CL 81.92 FT TH NWLY 334.52 FT TO BEG SEC1 8.92 A. 1982 309.17 683 LOT 266

WHISPERING PINES NO.11 1982 39.47 684 E 528 FT OF S 165 FT OF N 990 FT OF W 1/2 SE 1/4

1982 1803.34 SEC3 2.00 A. 1982 2730.68 685 W 124 FT OF E 248 FT OF S 658 650 LOT 7 EX W 20 FT ALSO W 32 FT FT OF W 1/2 E 1/2 SE 1/4 SEC3 1.87A. 1982 651.7

> RANDAU FARM SUB 1982 602.4 187 S 293 FT OF N 587.75 FT OF LOT

FT & EX E 15.0 FT OF W 77.0 FT OF N

690 PART OF NWFRL 1/4 COM 300 FT W OF SE COR OF H O WEICHSLER SUB. TH W 290.4 FT TH S 270 FT TH E SEC4 1.80A.

B COM AT INT OF S LINE OF LOT 1 OF SD PLAT EXT E & E LINE OF DYSIDE DR /30 FT WIDE/ TH LONG EXT S LINE OF SD LOT 14 TO WATERS EDGE OF EMERALD LAKE TH PT 100 FT N /MEAS PERP TO/ FROM SD EXT S LINE OF LOT 14 TH W PAR WITH EXT S LINE OF LOT 14 TO E LIN OF SD SHADYSIDE DR TH SLY TO BEG EMERALD LAKE TERRACES

692 PART OF OUTLOT B COM AT INT OF ELY LINE OF SHADYSIDE DR /30 FT WIDE/ & N LINE OF LOT 6 EXT 90D 00M E TH NWLY ALONG ELY LINE OF SD DR TO EXT S LINE OF LOT 7 T 90D 00M E ALONG EXT N LINE OF LOT 7 TO WATERS EDGE OF EMERALD LAKE TH SELY ALONG SD WATER DGE TO A LINE BEARING N 83D E FROM BEG TH S 83D W TO BEG

EMERALD LAKE TERRACES 693 N 85 FT OF S 430 FT OF E 190 FT OF NW 1/4 NE 1/4

SEC4 0.37A. 1982 1121.52 694 PART OF NE 1/4 COM ON N LINE OF 4 MILE RD AT SE COR OF LOT 1 CHIMPERLE PARK TH N 2D 39M 79.25 FT TO NE COR OF LOT 10 O D PLAT TH S 89D 18M E 80 FT TH S D 39M W 181.4 FT TO SD HWY LIN TH WLY ON SD HWY LINE 80 FT TO

SEC 4 0.33 A. 1982 330.85 695 S 200 FT OF E 237.12 FT OF LOT

BELLAMY-TRAP PLAT

1982 784.03 696 LOT 103 EMERALD LAKE GARDENS

1982 1311.15 LOTS 16 17 & 18 1982 127.32 BRANDAU PLAT 698 PART OF LOT 21 COM AT NE COR OF SD LOT TH W 130.2 FT TH SWLY

S 100 FT OF N 337.75 FT OF E 1982 918.01 107 FT OF LOT 16 651 PART OF SE 1/4 SE 1/4 COM AT NW COR OF LOT 8 OF WARREN PLAT TH N 0D 07M 30S W 21.2 FT TH N 38D 49M W 48.11 FT TH N OD 07M 30S W 52 FT TH E 158 FT M/L TO CL OF CREEK TH SELY ALONG SD CL 113.8 FT M/L TO N LINE OF SD LOT 8 TH W 154.05 1982 491.82

BRANDAU FARM SUB. 1982 678.73 688 N 293.75 FT OF LOT 6 EX W 62.0

BRANDAU FARM SUB. 1982 654.23 1980 736.27 1981 870.69 1982 817.48 TOTAL

2424.44

of Taxes, A and as Due d Years a Cents

TOWNSHIP OF GAINES TOWN 5 NORTH RANGE 11 WEST

1/4 LINE 528 FT E OF W 1/4 COR TH S 82.5 FT TH W TO CL OF STL US 131 TH SLY ON SD CL TO A PT 380 FT S OF E&W 1/4 LINE TH E TO A PT 528 FT E OF W SEC LINE TH S 82.5 FT TH W TO SD CL TH SLY ALONG SD CL 298.5 FT TH E TO E LINE NW 1/4 SW 1/4 TH N TO E&W 1/4 LINE TH W TO BEG SEC 18 16.32 A. 1982 1117.80 667 W 528 FT OF S 82.5 FT OF N 442.5 FT OF NW 1/4 SW 1/4 EX THAT PART W OF STL US131 SEC 18 0.75 A. 1982 592.7

WOF STL US131

40 FT OF REMAINDER

668 W 340.85 FT OF S 148.5 FT OF N 889.5 FT OF THAT PART OF WFRL 1/2 SWFRL 1/4 LYING E OF CL OF STL SEC 18 1.18 A. 1982 1527.47 689 W 200 FT OF S 540 FT OF E 1/2 W 2/3 WFRL 1/2 SWFRL 1/4 SEC 19 2.48 A. 1982 1135.13

670 S 3/8 W 1/2 NW 1/4 EX N 365.61 FT & EX S 260 FT & EX S 220 FT OF W SEC29 9.16 A. 1962 2629.50 671 E 7 A. OF S 10 A. OF FOL DESC - N 60.75 A. OF W 61 A. OF SW 1/4 EX

672 S 705 FT OF E 1/2 E 1/2 SW 1/4 EX W 175 FT & EX S 285 FT OF E 200 FT & EX N 420 FT OF E 201 FT & EX S 285 FT OF E 152.84 FT OF REMAINDER

SEC 26 3.60 A. 1982 1764.73 673 W 252 FT OF S 1820 FT OF E 1/2 SW 1/4 EX W 132 FT OF S 165 FT SEC 27 T5N R11W 10.03 A. 1982 1259.42 674 W 240 FT OF E 762.5 FT OF S 1820 FT OF E 1/2 SW 1/4

SEC27 10.03 A. 1982 21.11 375 N 680 FT OF NW 1/4 NW 1/4 EX SEC 29 7.57 A. 1982 892.79

676 NW 1/4 NE 1/4 SEC 29 40.00 A. 1982 1875.80 677 PART NWFRL 1/4 COM AT NW COR OF SEC TH 90D 00M E ALONG N SEC LINE 205.1 FT TH S 0D 00M 330.0 FT TH 90D 00M E 330.0 FT TH N 0D 00M 330.0 FT TO N SEC LINE TH NOD 00M E 208.0 FT TH S 0D 00M 330.0 FT TH 90D 00M 440 FT M/L TO W 1/8 LINE TH S ALONG W 1/8 LINE TO E&W 1/4 LINE TH W TO W 1/4 COR TH N TO BEG EX

SEC 30 45.80 A. 1982 532.74 578 THAT PART N 3/4 E 1/2 SW 1/4 LYING W OF CL OF KALAMAZOO AVE EX N 352 FT & EX S 200 FT & EX COM 190.54 FT SLY ALONG SD CL FROM A PT 200.0 FT S FROM /MEAS PERP TO/

270 FT TH N 485 FT TO BEG SEC 14 3.00 A. 1982 531.39 709 W 1/2 E 1/2 NE 1/4 EX W 300 FT SEC 14 T7N R11W 21.82 A.

1982 1367.89 710 N 660 FT OF E 1/2 W 1/2 E 1/2 E

NW 1/4 EX E 200 FT OF N 213 FT SEC 24 T7N R11W 3.41 A.

CL OF FULTON ST EX W 495 FT & EX SEC25 16.55A. 1982 1322.05

713 PART OF LOT 217 COM AT NW COR OF SD LOT TH S 0D 18M W ALONG W LOT LINE 64.25 FT TH S 88D 38M 42.82 FT TH S 42D 44M E 10 FT M/ TO SHORE LINE OF ECHO LAKE THELY ALONG SD SHORE LINE TO A LINE 518.9 FT S 88D 38M E FROM W LOT LINE TH N OD 18M E TO N LOT LINE THE N 88D 38W 518.9 FT TO BEG

FOREST HILLS NO.10

715 N 165 FT OF S 1485 FT OF E 1/2 SE 1/4 EX W 1097.5 FT

O NW COR OF S 1365 FT OF E 1/2 SE 14 TH S 33 FT TH E 283 FT TH SELY

SEC 25 0.33 A. 1982 13.78 718 THAT PART OF LOTS 22 & 23 LYING NELY OF NELY LINE OF HWY

719 THAT PART OF LOTS 34 & 35 LYING WLY OF WLY LINE OF HWY 1-96 HOBINHOOD 1982 16.57 720 LOT 76 & S 1/2 OF LOT 75 ROBINHOOD 1982 1326.69 721 THAT PART OF LOTS 166 & 167 LYING WLY OF WLY LINE OF HWY I-96

YING WLY OF WLY LINE OF STL US16 ELOCATED ROBINHOOD 23 LOT 77 & 20 FT OF EVEN WIDTH OFF W SIDE OF LOT 76

724 PART OF LOTS 10 11 12 15 16 17 & 18 OF CASTLE HILLS & PART OF SW /4 OF SEC 36 T7N R11W DESC AS COM AT NW COR OF LOT 10 OF SE PLAT TH S 85D 59M E ALONG S LINE OF CASCADE RD/100 FT WIDE /234.10 T TH S 2D 28M W 358.71 FT TO A PT ON S LINE OF SD LOT 16 WHICH I 4.87 FT W ALONG S LINE OF SD LOT FROM SE COR THEREOF TH WLY ALONG S LINE OF LOTS 16 17 & 18 OF SD PLAT 222.13 FT TO SW COR OF LOT 18 OF SD PLAT TH N ALONG W LINE OF SD LOTS 18 & 10 TO BEG

N 2D 28M E TO CL OF SD RD TO BEG OF THIS DESC - TH S 2D 28M W TO A PT ON S LINE OF SD LOT 16 WHICH IS 13 TH N ALONG E LINE OF SD LOT 13 RD TH W ALONG SD CL TO BEG EX THAT PART LYING E OF W LINE OF E 135.6 FT OF THAT PART OF E 1/2 SW 1/4 LYING S OF CL OF CASCADE RD

LOT 51 ALSO NELY 28 FT OF LO 50 ALSO PART OF LOT 52 COM AT SW COR OF LOT 52 TH SELY ALONG SWLY 52 TH NELY ALONG SELY LOT LINE 35.4 FT TH NWLY TO BEG CASTLEHILLS 1982 1832.52
 SEC 18
 3.21 A.
 1982
 338.02
 125 FT ON A LINE WHICH WOULD INT
 727
 LOT 147 ALSO LOT 146 EX NWLY

 666
 PART OF SW 1/4 COM ON E&W
 125 FT ON A LINE WHICH WOULD INT
 727
 LOT 147 ALSO LOT 146 EX NWLY

 90 FT ALSO PART OF LOT 148 COM 15
 90 FT ALSO PART OF LOT 148 COM 15

TOWNSHIP OF GRAND RAPIDS TOWN 7 NORTH RANGE 11 WEST

SD LOT LINE FROM SW COR OF SD LOT TH SELY 196 FT TO A PT 100 FT W & 48.6 FT N OF SE COR OF SD LOT TH S 48.6 FT TH E 100 FT TO SE COR OF SD LOT TH N TO BEG BRANDAU FARM SUB

Sale No. Sale No. Sale No. Delindra for Acres for Charges Due Charges Due Delination Delination Delination Delination Delination

699 PART OF NE 1/4 COM AT SE COR OF NE 1/4 NE 1/4 TH N 70.5 FT TH N 72D 24M W 782.9 FT TH S 6D 01M W 101.25 FT TO BEG OF THIS DESC - TH S 6D 01M W 85 FT TH S 72D 46M E 123.2 FT TH N 11D 45M E 85 FT TH NWLY TO BEG EX WLY 10.19 FT M/L

FOR HWY SEC5 0.22A. 1982 2151.07 700 N 250 FT OF NW 1/4 NE 1/4 EX E 1232 FT

SEC9 0.53 A. 1982 726.19 701 THAT PART OF S 250 FT OF N 1000 FT OF E 1/2 SW 1/4 LYING E OF E LINE OF 1-96 SEC 10 5.88 A. 1982 422.53

702 PART NW 1/4 COM AT NW COR OF SEC TH S ON W SEC LINE 384 FT TH N 83D 04M E 301.87 FT TH N 0D 02M E 354 FT TO N SEC LINE TH W

0D 02M E 354 FT TO N SEC LINE TH W 300 FT TO BEG SEC11 2.54A. 1982 1155.89 703 LOTS 5 6 & 7 BRANDAU ACRES 1982 1671.55 704 LOTS 1 2 & 3 EX W 300 FT BRANDAU ACRES 1982 55.83 705 PART W 1/2 NW 1/4 COM 291.26 FT S 89D 11M W FROM SE COR BRAN-DAU ACRES TH S 89D 11M W 254.14 FT TH N 321 FT TH S 89D 11M W 254.14 FT TH N 321 FT TH S 89D 11M W 360 FT TH S 339.35 FT TH S 89D 11M W 360 FT TH S 339.35 FT TH S 89D 11M W 360 FT TH S 566 FT E FROM & 1363 FT N FROM W 1/4 COR TH ELY TO A PT ON W 1/8 LINE 1350 FT N FROM SE COR OF W 1/2 NW 1/4 TH N TO A PT 929.96 FT S

1/2 NW 1/4 TH N TO A PT 929.96 FT 5 FROM NE COR OF W 1/2 NW 1/4 TH W TO A PT 384.70 FT W FROM E LINE OF LOT 17 OF BRANDAU ACRES EXT S TH N 150 FT TH W TO A PT 544.93 FT W FROM W 1/8 LINE TH N 113 FT TO A PT 545.11 FT W FROM W 1/8 LINE TH

E TO A PT 264.13 FT W FROM E LINE OF SD LOT 17 EXT S TH N 312.96 FT TO BEG SEC 11 13.50 A. 1982 462.63 706 W 335 FT OF N 660 FT OF NE 1/4

NE 1/4 SEC 11 5.05 A. 1980 631.39 1981 1077.15 TOTAL

1708.54 707 PART NE 1/4 SW 1/4 COM 810.07 FT S OF NW COR THEREOF TH S 175 FT TH E 697 FT TH N 175 FT TH W 697

SEC 11 2.80 A. 1982 634.51 708 COM 180 FT W OF NE COR W 1/8 NE 1/4 TH W 270 FT TH S 485 FT TH E

1/2 NE 1/4 SEC 14 2.50 A. 1982 1367.89 711 W 580 FT OF N 10 A. OF NW 1/4

1982 451.17 712 THAT PART OF E 1/2 W 1/2 OF SEC LYING S OF GT RR R/W & N OF

FOREST HILLS NO. 6 1982 95.09 714 LOT 314 1982 3014.98

SEC25 0.84 A. 1982 101.68 716 N 165 FT OF S 1320 FT OF E 1/2 SE 1/4 EX W 632.50 FT

SEC 25 2.60 A. 1982 3241.42 717 PART E 1/2 SE 1/4 COM AT SE COR OF N 45 FT OF S 1365 FT OF W 400 FT OF E 1/2 SE 1/4 TH N 45 FT TO NE COR OF N 45 FT OF S 1365 FT OF 400 FT OF E 1/2 SE 1/4 TH W 400 FT

117.78 FT TO BEG

ROBINHOOD

ROBINHOOD 1982 16.57 722 THAT PART OF LOTS 164 & 165

CASCADIA NO.2 1982 1690.76

725 PART SW 1/4 OF SEC 36 T7N R11W & PART OF LOTS 12 TO 16 INCL OF CASTLE HILLS DESC AS - COM AT NW COR OF LOT 10 OF SD PLAT TH S CADE RD /100 FT WIDE/ 234.10 FT TH 4.87 FT W ALONG S LINE OF SD LOT FROM SE COR THEREOF TH ELY ALONG S LINES OF LOTS 13 TO 16 NCL 212.77 FT TO SE COR OF SD LOT SD LINE EXT N TO CL OF CASCADE

Sale No. Description Sec. or Bill Acres Vests for Uniterest and Charges Due Interest and Charges Due Interest and Charges Due Sec. or Bill Acres Description Descri TOWNSHIP OF GRAND RAPIDS **TOWN 7 NORTH RANGE 11 WEST** FT S FROM NW COR THEREOF TH N 15 FT TO NW COR OF SD LOT TH NELY ALONG NWLY LOT LINE 138.9 FT TO

MOST NLY COR OF SD LOT TH SELY ALONG NELY LOT LINE 47.25 FT TH SWLY TO BEG CASTLE HILLS 1981 1908.70 1982 1775.23 TOTAL

TOTAL 3683.93 728 SLY 100 FT OF LOTS 136 & 137 CASTLE HILLS 1982 588.01 729 S 30 FT OF LOT 133 ALSO N 40 FT OF LOT 134 CASTLE HILLS 1982 1587.39 730 LOT 7 ALSO W 1/2 OF THAT PART OF VAC PORTION OF N&S ALLEY ADJ SD LOT ORCHARD HOMES PLAT

ORCHARD HOMES PLAT 1982 78.75

731 LOTS 35 & 36 ORCHARD HOMES PLAT 1982 812.13

TOWNSHIP OF GRATTAN TOWN & NORTH RANGE & WEST 732 LOT 27

MC ARTHUR'S PARK	1980 752 1981 821 1982 693 TOTAL	
733 LOT 26 MC ARTHUR'S PARK	2268 1980 394 1981 469 1982 454	.74
A STATE OF DESIGN	TOTAL	

1317.94 734 LOT 25 MC ARTHUR'S PARK 1982 89.30 735 LOTS 43 & 44 MCARTHURS PARK ADDITION NO.1

1982 30.69 736 PART GOVT LOT 2 COM AT CEN OF SEC TH N ALONG N&S 1/4 LINE 862.5 FT TO CL OF M.A.C. DR /60 FT WIDE/ TH S 83D W ALONG SD CL 125 WIDE/ TH S 83D W ALONG SD CL 125 FT TH WLY 111.2 FT ALONG SD CL 0N A 171 FT RAD CURVE TO LT /LONG CHORD BEARS S 85D 50M W 103 FT/ TH S 48D 41M W ALONG SD CL 260.7 FT TH WLY 60 FT ALONG SD CL 0N A 75.4 FT RAD CURVE TO RT /LONG CHORD BEARS S 71D 29M W 58.43 FT/ TH S 84D 26M W 61.5 FT TO SLY LINE OF SD DR AT A PT 417 FT ELY ALONG SLY LINE OF SD DR FROM NE COR OF LOT 45 OF MC ARTHUR'S ADDITION LOT 45 OF MC ARTHUR'S ADDITION NO.1 TH S 84D 26M W 85 FT M/L TO WATERS EDGE OF BIG PINE ISLAND LAKE TH SLY ALONG SD WATERS EDGE TO E&W 1/4 LINE TH N 89D E 660 FT M/L TO BEG EX COM 417 FT ELY ALONG SLY LINE OF SD DR FROM NE COR OF SD LOT 45 TH S 84D 26M W 49.5 FT TH SELY 55.35 FT ON A 145.4 FT RAD CURVE TO LT PAR WITH SLY LINE OF SD DR /LONG CHORD BEARS

S 47D E 55 FT/ TH N 32D E 40 FT TO SLY LINE OF SD DR TH WLY 14.71 FT ALONG SLY LINE OF SD DR TO BEG SEC3 10.37 A. 1982 10744.86 737 S 1/2 NE 1/4 LYING WLY OF CL OF WABASIS AVE

SEC5 34.50 A. 1982 1040.92 COWAN LAKE PLAT 1982 1454.92

739 LOTS 6 & 7 EDWARD R KACOS PLAT1982 1976.39 40 PART NW 1/4 SW 1/4 COM AT INT OF W SEC LINE & S LINE OF N 200 FT OF NW 1/4 SW 1/4 TH N 87D 57M 178 E TO CL OF TIFFANY AVE TH S 270 56M 59S E 213.81 FT ALONG SD CL T S 87D 57M 17S W TO W SEC LINE TH

ALONG W SEC LINE TO BEG SEC6 0.67 A. 1982 140.37 741 S 660 FT OF W 330 FT OF E 660 FT OF SE 1/4 NE 1/4 SEC7 5.00 A. 1982

742 THAT PART OF N 300 FT OF NW /4 SW 1/4 LYING E OF CL OF NUGENT SEC8 6.30 A. 1982 596.66

743 GOVT LOT 2 ALSO GOVT LOT 3 ALSO N 11.5 A. OF E 1/2 SW 1/4 ALSO SW 1/4 NE 1/4 ALSO N 16.5 FT OF NW 1/4 SE 1/4 SEC9 122.50 A. 1982 3208.48

	DEC 9 IZZ.JUA.	1905	3200,40	
	744 LOT 37 & W 1/2 0	FLOT	36	
	WOODLAND PARK	1982	480.54	
	745 LOT 34	4401		
		1982	576.55	
	746 LOT 29	N. T.L.	- 20.01-	
	WOODLAND PARK	1982	39.50	
	747 LOT 47	31.2	Contractory I	
	WOODLAND PARK	1982	716.17	
	748 LOT 48	S. Louis		
	WOODLAND PARK	1982	914.63	
	749 LOT 49	C. L.L.	- Reality	
	WOODLAND PARK		47.01	
6	750 LOTS 53 54 & 55		-	
	WOODLAND PARK	1982	1236.10	
	751 LOTS 56 & 57	1.2.3	Option.	
	WOODLAND PARK	1982	1514.98	
	752 LOTS 59 & 60		and the second	
	WOODLAND PARK			
	753 LOTS 117 & 118	EX E 1	0 FT OF	
	LOT 117	MEL	Same Sail	
	WOODLAND PARK	1982	361.87	
	754 LOT 112		F	
	WOODLAND PARK	1982	47.01	
	755 LOTS 98 & 99	1212.03	18,131	
	WOODLAND PARK	1982	52.30	
	756 LOT 101		and the second second	
	WOODLAND PARK		104.07	
	757 LOTS 29 30 & 31		a state	
	PINEGROVE		1368.14	
	758 LOTS 13 14 15 &	16	1.32.45	
	PINEGROVE		385.36	
b.	759 THAT PART OF L	OT 57	COM ON	
	WLY LINE OF SD LC	T 108	FT NLY	
	FROM SW COR OF S	D LOT	TH NLY	
	ALONG SDLOT LINE 20) FT TH	ELYPAR	
	WITH SLY LINE OF S	DLOT	TO A PT	

ON ELY LINE OF SD LOT 10 A PT ON ELY LINE OF SD LOT 128 FT NLY FROM SE COR OF SD LOT TH SLY ALONG SD ELY LINE 13 FT TH WLY TO BYRNE PARK 1982 21.28

760 LOT 1	1000		
WOODLAND PARK	1982	788.29	
761 LOT 26 BYRNE PARK	1982	979.03	
762 LOT 27	Salap-		
BYRNEPARK	1981	228.04 200.34	
	TOTAL		
		428.38	
763 LOT 66		122	
BYRNEPARK	1982	73.45	
764 LOT 67 BYRNE PARK	1082	73.45	
765 LOTS 36 & 43			
BYRNE PARK		645.03	
766 LOTS 37 & 42		1070 00	
BYRNE PARK 767 LOT 49 ALSO P	1982	50 COM	ľ
AT SW COR THER	EOF TH	N 1 FT	
ALONG W LINE OF	SD LOT T	'H NELY	
TO NW COR OF LOT COR OF SD LOT 50	28 TH SL	Y TO SE	
LINE OF SD LOT TO		LONGO	
BYANEPARK	1982	875.10	
769 1717 69			
BYRNE PARK 769 LOT 73 ALSO N	1982	73.45	
ALSON 10 FT OF W 10	FTOFL	DT 80	
PLOUIS DADU	1000	-070 04	

BYRNE PARK 1982 976.84 BYRNE PARK 1982 73.45 771 LOTS 101 & 102 1982 1186.7 BYRNE PARK

LOT 107 BYRNE PARK 1982 1063.62 COR OF SEC TH N PAR WITH E SEC SO GOVT LOT 1 TH S 89D 56M 59S W S57 S 127.50 FT OF E 464.64 FT 905 PART W 1/2 NW 1/4 COM AT INT

TOWNSHIP OF GRATTAN TOWN 8 NORTH RANGE 9 WEST

TOWN & NORTH RANGE 9 WEST LINE 233.35 FT TO SWLY LINE OF LOT 45 OF ABRAHAMS ISLAND BEACH RE-SORT EXT SELY TH NWLY ALONG SD EXT LINE 161 FT TO A PT 20 FT SELY FROM E LINE OF SD PLAT TH SWLY 25 FT PAR WITH E LINE OF SD PLAT TH SELY 5 FT PERP TO SD E LINE TH SWLY 130 FT PAR SD E LINE TH NWLY TO MOST ELY COR OF LOT 47 SD PLAT TH SWLY 10 MOST SLY COR 9D LOT 47 TH SELY 20 FT ALONG EXT S LINE OF SD LOT 47 TH SWLY & SLY PAR WITH ELY LINE OF SD PLAT TO EXT S LINE OF LOT 56 OF SD PLAT TO EXT S LINE OF LOT 56 OF SD PLAT TO EXT S LINE OF LOT 56 OF SD PLAT TO EXT S LINE OF LOT 26 OF SD PLAT TO EXT S LINE OF SD PLAT 90.05 FT TO NE COR OF LOT 2 OF SD PLAT TH ELY ALONG NLY LINE OF SD LOT EXT TO A LINE WHICH IS 282.25 FT FROM & PAR WITH E SEC LINE TH N TO BEG SEC29 3.79A. 1982 687.24 NO TO FN TO FT OF N 972 FT OF W 200 FT OF NE 1/4 SW 1/4 SEC 29 0.75A. 1982 687.24 NO REW 1/4 LINE 170 FT E OF CEN OF SET TH SPERP TO EAW 1/4 LINE 50 FT TH E PAR WITH EAW 1/4 LINE 498.2 FT TH S OD S6M E 377 FT TH E PAR WITH EAW 1/4 LINE 572.7 FT TH N OD SEC TH S PERP TO EAW 1/4 LINE 1309 FT W OF E 1/4 COR TH W ON E&W 1/4 LINE TO A PT ON E&W 1/4 LINE 1309 FT W OF E 1/4 COR TH W ON E&W 1/4 LINE TO BEG SEC 29 70.33 A. 1982 1694.93 773 LOT 111 BYRNE PARK 1982 1023.79 774 LOT 113 1982 496.39 BYRNE PARK

TOWNSHIP OF GRATTAN TOWN 8 NORTH RANGE 9 WEST

FT W OF E 1/4 COR TH W ON E&W 1/4 LINE TO BEG SEC 29 70.33 A. 1982 1694.93 809 S 198 FT OF W 66 FT OF E 99 FT OF SE 1/4 SEC 30 0.30 A. 1982 773.93 810 S 198 FT OF E 33 FT OF SE 1/4 SEC 30 0.15 A. 1982 26.78 811 PART OF W 1/2 NW 1/4 COM 330 FT W & 163 FT N 0D 24M E OF SE COR THEREOF TH N 67D 54M E 116.7 FT TH N 30D 36M W 52.86 FT TH S 66D 42M

N 30D 36M W 52.88 FT TH S 66D 42M

W 181.16 FT M/L TO SHORE OF RATI-GAN LAKE TH SELY ALONG SD SHORE LINE 50 FT M/L TO A LINE BEARING S

67D 54M W FROM BEG TH N 67D 54M

E 56 FT M/L TO BEG SEC 31 0.21 A. 1982 298.02 812 E 1/2 NE 1/4 EX N 711.5 FT OF E

412.5 FT & EX N 50.0 FT OF REMAIN-

SE 1/4 ALSO W 33 FT OF NE 1/4 SE 1/4

813 LOT 13 KEHOE'S PARK 1982 929.09

KEHOE'S PARK 1982 929.09 814 N 1/2 OF LOT 10 BROOKFIELD PLAT 1982 1916.01 815 LOT 6 ISLAND PARK MURRAY LAKE 1982 1758.00

816 LOT 15 ALSO THAT PART OF LOT 188 LYING BETWEEN NLY & SLY LINES OF SD LOT 15 EXT WLY TO WATERS EDGE OF MURRAY LAKE ISLAND PARK MURRAY LAKE

1982 1178.32 1982 1178.32 817 THAT PART OF LOT 188 LYING BETWEEN NLY LINE OF LOT 14 OF SD PLAT & SLY LINE OF LOT 15 OF SD PLAT EXT WLY TO WATERS EDGE OF

818 PART OF FRACTION IN CEN OF

SEC COM AT NE COR OF LOT 187 OF

30M W ALONG NLY LINE OF SD'LO

5 15D 00M W 75.0 FT TO NE COR O

LOT 134 OF ISLAND PARK MURRAY

LAKE TH N 75D DOM W ALONG NLY

LINE OF SD LOT 100.0 FT TO ELY LIN

OF RAINBOW DR /20 FT WIDE/ TH

T TH N 8D 00M E ALONG SD ELY LIN

SLAND PARK MURRAY LAKE TH S 77

00M E ALONG SLY LINES OF LOTS 11

111 OF SD PLAT 220.0 FT TO SE CO

F SD LOT 111 TH N 8D 00M E 75.0 FT

ALONG WLY LINE OF SD LOT 111 TO SW COR OF LOT 107 OF SD PLAT TH

OTS 107 106 105 & 104 OF SD PLAT

186.8 FT TO SW COR OF LOT 103 OF SD PLAT TH S 65D 00M E ALONG SLY

INES OF LOTS 103 & 102 OF SD PLAT

95.0 FT TO SW COR OF LOT 101 OF

SD PLAT TH S 70D 00M E ALONG SLY LINE OF SD LOT 101 50.0 FT TO SW

COR OF LOT 100 OF SD PLAT TH S 8D 00M W ALONG W LINE OF SD LOT 100

EXT SWLY 100.0 FT TH S 70D 00M W

PAR WITH SLY LINES OF LOTS 100 &

99 OF SD PLAT 100.0 FT TH S 63D 30M

PAR WITH SLY LINES OF LOTS 98 &

7 OF SD PLAT 100.0 FT TO E LINE OF

SD LOT 97 EXT SLY TH S 11D 48M E

819 LOTS 83 TO 87 INCL

ISLAND PARK MURRAY LAKE

ISLAND PARK MURRAY LAKE

ISLAND PARK MURRAY LAKE

ISLAND PARK MURRAY LAKE

ISLAND PARK MURRAY LAKE

MURRAYLAKE

MURRAY LAKE

FT TO BEG

153.53 FT TH N 82D 15M 15S W 590.48

820 LOT 81 ALSO THAT PART OF

LOTS 79 & 80 LYING N OF A LINE EXT

WLY FROM A PT ON ELY LINE OF LOT

80 WHICH IS 15.0 FT NWLY FROM SE

COR OF LOT 80 TO A PT ON W LINE

OF LOT 79 WHICH IS 15.0 FT SLY FROM NW COR OF LOT 79

821 LOT 59 ALSO THAT PART OF LOT

188 LYING BETWEEN NWLY & SELY LINES OF SD LOT 59 EXT NELY TO

822 THAT PART OF LOT 188 LYING BETWEEN NELY LINE OF LOT 68 OF SD PLAT & ELY LINE OF LOT 70 OF SD

PLAT EXT SELY TO WATERS EDGE OF

823 THAT PART OF LOT 188 LYING BETWEEN ELY LINE OF LOT 71 OF SD PLAT & SWLY LINE OF LOT 72 OF SD PLAT EXT SELY TO WATERS EDGE OF

824 PART OF GOVT LOT 2 COM 22 FT S 32D 37M W ALONG WLY LINE OF

ALDEN NASH AVE /50 FT WIDE/ FROM

SE COR OF LOT 24 OF HILLSIDE PARK

NO.1 TH S 32D 37M W ALONG SD WLY

TH N 33D 50M E 31.9 FT TH N 50D 16M

W 80 FT M/L TO WATERS EDGE OF

MURRAY LAKE TH NLY ALONG SD

BEARING N 61D W FROM BEG TH S

ALSO PART OF GOVT LOT 2 COM AT

SE COR OF SD LOT 8 TH W 100 FT TO

SW COR OF SD LOT TH S 5D 58M W

ALONG ELY LINE OF HILLSIDE PARK

NO.1 216 FT TH E 33 FT TH NELY TO

TOWNSHIP OF LOWFLI

TOWN 6 NORTH RANGE 9 WEST

826 PART GOVT LOT 1 COM AT E 1/4 COR TH N 0D 31M 18S E 798.09 ALONG

SEC34 0.32 A. 1982 238.87

SEC 34 0.57 A. 1982 432.59

WATERS EDGE 50 FT M/L TO A LINE

61D E 180 FT M/L TO BEG

825 LOTS 7 & 8

HILLSIDE PARK

LINE 118 FT TH N 50D 20M W 113 FT

WATERS EDGE OF MURRAY LAKE

SEC 33 5.20 A. 1982 199.64

1982 232.14

1982 1582.9

1982 299.63

26.78

991 FT

FT OF SE 1/4

CL OF 36TH ST

S 59D 00M E ALONG SLY LINES O

75.0 FT TO SW COR OF LOT 112 0

5D 00M E ALONG SD ELY LINE 305.0

101.0 FT TH N 75D 00M W 20.0 FT

ISLAND PARK MURRAY LAKE THN 60D

1982

26.78

ISLAND PARK MURRAY LAKE

MURRAY LAKE

DER ALSO SW 1/4 NE 1/4 ALSO NW 1/4

SEC 31 153.22 A. 1982 3618.26

775 LOTS 115 & 116 BYRNE PARK

775 LOTS 115 & 116 BYRNE PARK 1982 1239.84 776 PART OF GOVT LOT 2 COM 375.0 FT N 0D 43M E PAR WITH W SEC LINE FROM A PT ON S SEC LINE WHICH IS 674.6 FT S 89D 17M E FROM SW COR OF SEC TH N 89D 17M W 115 FT TH S 0D 43M W 375.0 FT TO S SEC LINE TH S 89D 17M E 50 FT M/L TO SHORE LINE OF SLAYTON LAKE TH NELY ALONG SD SHORE LINE TO A LINE BEARING

OF SLAYTON LAKE TH NELY ALONG SD SHORE LINE TO A LINE BEARING S 0D 43M W FROM BEG TH N OD 43M E 290 FT M/L TO BEG SEC 14 0.94 A. 1982 337.51 777 LOT 18 VILLAGE OF GRATTAN CENTER 1982 68.17 778 W 1/2 OF LOT 16

778 W 1/2 OF LOT 16 VILLAGE OF GRATTAN CENTER

1982 1056.77 779 E 1/2 OF LOT 16 VILLAGE OF GRATTAN CENTER

1982 36.67 780 LOT 17 EX E 27 FT OF S 70 FT VILLAGE OF GRATTAN CENTER

VILLAGE OF GRATTAN CENTER 1982 189.76 781 LOT 23 EX WLY 66 FT VILLAGE OF GRATTAN CENTER 1982 47.01 782 W 200 FT OF E 350 FT OF N 250 FT OF SW 1/4 NWFRL 1/4 SEC 19 1.15 A. 1982 130.46 783 LOT 3 CROOKED LAKE PARK 1982 1265.42

CROOKED LAKE PARK 1982 1255.42

784 LOT 7 CROOKED LAKE PARK 1982 1059.14 785 PART GOVT LOT 2 COM AT S 1/4 COR OF SEC TH S 89D 56M 35S W 774.75 FT ALONG S SEC LINE TO CL OF DUNN AVE EXT SLY TH N 1D 07M 30S W 1561.85 FT ALONG SD CL TH N 89D 03M 35S E 32.9 FT TH SELY 53.59 FT ON A 74.89 FT RAD CURVE TO RT /LONG CHORD BEARS S 70D 26M 25S E 52.45 FT/ TH S 49D 56M 25S E 69.96 FT TH SELY 111.57 FT ON A 122.34 FT RAD CURVE TO LT /LONG CHORD BEARS S 76D 03M 55S E 107.54 FT / TH N 77D 48M 35S E 291.51 FT TO BEG THIS DESC - TH N 0D 07M 45S W 344.03 FT TH N 89D 52M 15S E 257.4 FT TH S 59D 25M E 230.0 FT M/L TO WATERS CROOKEDLAKE PARK 1982 1059.14 59D 25M E 230.0 FT M/L TO WATERS EDGE OF ROUND LAKE TH SLY ALONG SD WATERS EDGE 254 FT M/L TO A LINE BEARING \$ 87D 50M 30S E FROM-BEG TH N 87D 50M 30S W 442.8 FT M/L

SEC 21 3.29 A. 1982 787.15 786 N 125 FT OF E 340 FT OF NW 1/4 SEC 22 T8N R9W 0.98 A. 1982 903.46

787 S90 FT OF W 120 FT OF NW 1/4 SEC 27 0.24 A. 1982 96.69 788 E 100 FT OF W 220 FT OF THAT PART OF NW 1/4 LYING SLY OF BYRNE

SEC 27 0.41 A. 1982 394.67 789 S 674 FT OF N 1518 FT OF W 391 FT OF NW 1/4

FT OF NW 1/4 SEC 27 6.05 A. 1982 150.87 790 COM AT NW COR OF SEC TH S 1518 FT TH E 891 FT TO W BANK OF CREEK TH NLY ALONG SD BANK 33 FT TH E ABOUT 6 FT TO E BANK OF SD CREEK TH NLY & ELY ALONG E BANK OF SD CREEK TO E LINE OF W 1/2 NW 1/4 TH N 1122 FT TO N LINE OF SEC TH W TO BEG EX W 391 FT & EX E 189 FT OF W 580 FT OF N 844 FT & EX N 764 FT OF REMAINDER

SEC 27 12.82 A. 1982 2133.78 791 N 2000 FT OF E 66 FT OF NE 1/4 SEC 28 3.03 A. 1982 102.11 792 N 156.25 FT OF S 206.25 FT OF

W 214.5 FT OF SE 1/4 SE 1/4 SEC 28 0.76 A. 1982 756.97 793 PART SE 1/4 NW 1/4 COM 571.3 FT S 89D 54M W ALONG E&W 1/4 LINE FROM CEN OF SEC TH S 89D 54M W 302.3 FT TH N 3D 42M E 636.23 FT TH S 77D 06M E 270 FT M/L TO A LINE BEARING N OD 24M E FROM BEG TH S OD 24M W PAR WITH N&S 1/4 LINE 580 FT M/L TO BEG EX S 60 FT & EX E 160 FT OF REMAINDER

SEC 29 1.70 A. 1982 161.71 794 PART OF GOVT LOT 1 COM 225.07 FT S 0D 55M E & 100 FT S 24D 57M W FROM A PT ON N SEC LINE 696,14 FT E OF N 1/4 COR TH S 240 57M W 100 FT TH S 65D 03M E TO SHORE OF CROOKED LAKE TH NLY ON SD SHORE LINE TO A PT S 65D 03M E FROM BEG TH N 65D 03M W TO

SEC 29 0.34 A. 1982 1778.20 795 NELY 55 FT OF SWLY 105 FT OF ABRAHAM'S ISLAND BEACH RESORT

1982 37.30 796 SWLY 50 FT OF LOT 4 ABRAHAM'S ISLAND BEACH RESORT

1982 37.30 797 NELY 50 FT OF LOT 3 ABRAHAM'S ISLAND BEACH RESORT

1982 798 NELY 50 FT OF SWLY 155 FT OF LOT 4 ABRAHAM'S ISLAND BEACH RESORT 1982 26.78

799 SLY 20 FT OF LOT 1 ABRAHAM'S ISLAND BEACH RESORT ALSO N 40 FT OF LOT 16

ABRAHAM'S DRIVE PLAT 32.04 1982

800 LOTS 11 25 & 26 ABRAHAM'S ISLAND BEACH RESORT LSO THAT PART OF GOVT LOT 3 OF EC 29 & OF NW 1/4 NW 1/4 OF SEC 8 DESC AS - COM AT SE COR OF SI OT 26 TH E 95.5 FT M/L TO A PT 100 T E OF W LINE OF SEC 28 TH N PAR WITH SD W LINE 99.75 FT TH W 106.2 T M/L TO NE COR OF SD LOT 25 TH SELY ALONG ELY LINES OF SD LOTS 25 & 26 TO BEG

SEC'S 28 & 29 T8N R9W 1982 1224.54 ABRAHAM'S ISLAND BEACH RESORT

1982 1374.51 802 LOT 47 ABRAHAM'S ISLAND BEACH RESORT 1982 1064.79

803 LOT 48 ABRAHAM'S ISLAND BEACH RESORT ALSO PART OF GOVT LOT 3 COM AT MOST ELY COR OF SD LOT 48 TH S 42D W ALONG SELY LINE OF SD LO 50 FT TH S 57D E 20 FT TH N 42D E 50 FT TH N 57D W 20 FT TO BEG

804 LOT 49

805 LOT 46

SEC 29

SEC 29 T8N R9W 1982 1344.56

ABRAHAM'S ISLAND BEACH RESORT

ALSO PART OF GOVT LOT 3 COM AT MOST ELY COR OF SD LOT 49 TH S

33D W ALONG ELY LINE OF SD PLAT

50 FT TH S 57D E 20 FT TH N 33D E 50 FT TH N 57D W 20 FT TO BEG

ABRAHAM'S ISLAND BEACH RESORT

ALSO PART OF GOVT LOT 3 DESC AS - COM AT MOST ELY COR OF LOT 46

TH S 42D W ALONG ELY LINE OF SD

PLAT 55 FT TH S 57D E 25 FT TH N 42D

1982 96.69

E 55 FT TH N 57D W 25 FT TO BEG

806 PART GOVT LOT 3 COM 980 FT

N ALONG E SEC LINE & 282.25 FT W

SEC 29 T8N R9W 1982 140.03

Totals of Taxes, Interest and Charges Due In Seld Years Dollars Cents	Sale No. Description or Parcel Sec. or Bik. Acres Years for Which Delinquent	Totals of Taxes, interest and Charges Due in Said Years Dollars Cents	Sale No. Description or Parcel Sec. or Blk. Acres Years for Which Delinquent	Totals of Taxes, Interest and Charges Due in Said Years Dollers Cents
---	---	---	---	---

TOWNSHIP OF LOWELL TOWN 6 NORTH RANGE 9 WEST

472.0 FT ALONG SD S LINE TO BEG THIS DESC - TH S 89D 56M 59S W 368.85 FT TO W LINE OF E 840.8 FT OF GOVT LOT 1 TH S 0D 31M 18S W 528.60 FT TO CL OF STL M-21 TH N 82D 40M 47S E 380.67 FT ALONG SD CL TH ELY ALONG SD CL 160.48 FT ON A 5251.59 FT RAD CURVE TO RT /LONG CHORD DEARDS N 830 33M 19S E 160.47 FT/TH BEARS N 83D 33M 19S E 160.47 FT/ TH N 20D 04M 28S W 491.57 FT TO BEG

N 20D 04M 265 W 491.57 FT TO BEG SEC 1 5.93 Å. 1982 335.17 827 N 440 FT OF N 1/2 S 1/2 NW 1/4 EX E 764.28 FT SEC 4 18.95 Å. 1982 546.52 828 PART OF SE 1/4 COM 1971.2 FT N FROM SE COR OF SEC TH S 89D 51M W 625.75 FT TH N 273.2 FT TH N 89D 51M E 625.75 FT TO E SEC LINE

TH \$273.2 FT TO BEG EX E 233.0 FT SEC 4 2.46 A 1982 118.40 829 PART SE 1/4 COM 417.8 FT S FROM E 1/4 COR TH N 417.8 FT TH W ALONG E&W 1/4 LINE 660 FT TH S 423 FT TH ELY TO BEG EX E 50.0 FT SEC4 5.88 A. 1982 1153.48 830 W 449.0 FT OF THAT PART OF

SW 1/4 SW 1/4 LYING S OF SLY LINE OF SETTLEWOOD DR /66 FT WIDE/ EX THAT PART LYING WLY OF ELY LINE 1982 145.49

OF PARNELL AVE

SEC5 2.79A.

831 E 27 A. OF S 1/2 SW 1/4 EX THAT PART LYING NLY OF SLY LINE OF EASTGATE WOODS NO.6 ALSO THAT PART OF W 1/2 SE 1/4

LYING S OF SLY LINE OF EASTGATE WOODS NO.6 SEC 5 44.22 A. 1982 1012.57 832 SW 1/4 EX COM AT S 1/4 COR TH

832 SW 1/4 EA COM AT S 1/4 COH TH N 00D 39M 01S W ALONG NAS 1/4 LINE 2632.08 FT TO E&W 1/4 LINE TH S 89D 24M 43S W ALONG E&W 1/4 LINE 390.0 FT TH S 00D 39M 01S E 2006.92 FT TO A PT 627 FT N FROM S SEC LINE TH A PT 627 FT N FROM S SEC LINE TH S 89D 08M 27S W TO W 1/8 LINE TH SLY ALONG W 1/8 LINE TO A PT 198 FT N FROM S SEC LINE TH W 21 FT TH S 25D W TO S SEC LINE TH E ALONG S SEC LINE TO BEG SEC 6 134.46A. 1982 2378.24 833 PART OF GOVT LOT 4 COM 1419 FT W OF N 1/4 COR TH S TO CL OF STL M21 TH NWL Y ON SD CL 133.5 FT

STL M21 TH NWLY ON SD CL 133.5 FT TH S 21D 45M W 236.4 FT TH S 68D 45M E 235 FT TO A PT 1419 FT W OF E LINE OF GOVT LOT 3 TH S TO N BANK OF GRAND RIVER TH WLY ON SD RIVER BANK TO W SEC LINE TH N TO NW COR OF SEC TH E TO BEG EX COM ON N LINE OF STL M21 1419 FT W OF N&S 1/4 LINE TH NWLY ON N LINE OF SD HWY 247.5 FT TH N 25D E ABOUT 430 FT TO N SEC LINE TH E TO A PT 1419 FT W OF N 1/4 COR TH S TO BEG 1419 FT W OF N 1/4 COR TH S TO BEG SEC 7 48.56 Å. 1982 1630.37 834 THAT PART OF SW 1/4 LYING S OF CL OF GRAND RIVER DR & E OF CL OF KISSING ROCK AVE EX E 882.75 FT & EX S 285.0 FT OF REMAINDER SEC 8 T6N R9W 2.61 Å. 1982 134.65 835 E 493 FT OF THAT PART OF SE 1/4 LYING N OF N LINE OF GT BE BUW

1/4 LYING N OF N LINE OF GT RR R/W /100 FT WIDE/

SEC 8 1.67 A. 1982 850.01 836 W 330 FT OF E 660 FT OF N 600 FT OF W 1/2 SE 1/4 ALSO THAT PART

OF W 330 FT OF E 660 FT OF W 1/2 NE 1/4 LYING S OF CL OF GRAND RIVER SEC9 5.61 A. 1982 546.52

837 S 1/2 SW 1/4 SW 1/4 SEC 10 20.00 A. 1982 411.04 838 S 10 FT OF LOT 15 ALSO LOT 16 ALSO S 60 FT OF LOTS 17 & 18 BLK 1 VILLAGE OF SEGWUN 1982 546.52 839 LOTS 7 8 12 15 & 16 BLK 13

VILLAGE OF SEGWUN 1982 107.57 840 LOT 13 BLK 13 VILLAGE OF SEGWUN 1982 443.55 841 LOT 14 EX S 35 FT BLK 13 VILLAGE OF SEGWUN 1982 215.93 842 COM ON CL OF FRONT ST ON E

1/8 LINE TH N 216 FT TO SLY LINE OF P M RR R/W TH SELY ON SD R/W TO **CL OF FRONT ST TH SWLY ABOUT 245** SEC11 0.73 A. 1982 448.97

O BEG

843 LOTS 9 TO 15 INCL BLK 10 VILLAGE OF SEGWUN 1982 69.63 844 THAT PART OF W 1/2 SE 1/4 YING N OF CL OF EMERY DR EX N 485 FT & EX W 704 FT OF REMAINDER SEC 11 6.21 A. 1982 583.68

845 THAT PART OF SE 1/4 NW 1/4 & SW 1/4 NE 1/4 DESC AS - COM 990.3 FT N 50D 03M 20S W ALONG CL OF OBERLEY DR FROM E & W 1/4 LINE TH 50D 03M 20S E ALONG SD CL 561.5 TH N 32D 36M 40S E 195 FT M/L TO CL OF A CREEK TH NWLY 571 FT M/L ALONG SD CL TO A LINE BEARING N 30D 44M 40S E FROM BEG TH S 30D

44M 40S W 216 FT M/L TO BEG SEC 12 2.66 A. 1982 1050.51 846 PART NW 1/4 NE 1/4 COM 148.5 FT W ALONG N SEC LINE FROM NE COR THEREOF TH W ALONG N SEC INE 324 FT TH S PERP TO N SEC LINE 430 FT TH E PAR WITH N SEC LINE 470.60 FT TO E 1/8 LINE TH N ALONG E 1/8 LINE 258.93 FT TO N LINE OF GT RR R/W /100 FT WIDE/ TH SLY ALONG SD N LINE 150.19 FT TH N TO BEG EX ST RR R/W /100 FT WIDE/

SEC 12 3.00 A. 1982 1194.93 847 W 1000 FT OF S 5/8 SW 1/4 EX S SEC13 15.13A. 1982 245.79

848 S 100 FT OF N 474 FT OF E 300 FT OF NE 1/4 NW 1/4 SEC 14 0.69 A. 1982 844.58 N 1/2 NE 1/4 NW 1/4 EX S 66 FT

OF E 300 FT & EX S 295 FT OF N 569 FT OF E 300 FT & EX N 135 FT SEC 14 13.43 A. 1982 812.06 850 N 365 FT OF S 1520 FT OF E 450

SEC 14 3.77 A. 1982 644.07 THAT PART OF NW 1/4 COM 284 FT W ALONG N SEC LINE FROM NE COR OF W 1/2 NW 1/4 TH S PAR WITH W 1/8 LINE TO CL OF GULLIFORD DR H SWLY ALONG SD CL TO A PT 535.9 FT S 48D 31M W ALONG SD CL FROM INT OF W 1/8 LINE TH N 22D 02M V 255.88 FT TH S 67D 58M W 485 FT TH S 22D 02M E 270 FT TO SD CL TH SWLY

ALONG SD CL TO W SEC LINE TH N TO NW COR OF SEC TH E TO BEG SEC 15 19.70 A. 1982 584.46 852 THAT PART OF NW 1/4 COM 535.9 FT S 48D 31M W ALONG CL OF **GULLIFORD DR FROM A PT 458.3 F** S OF NE COR OF W 1/2 NW 1/4 TH S 48D 31M W 46.5 FT ALONG SD CL TH S 67D 58M W 445 FT ALONG SD CL TH

N 22D 02M W 270 FT TH N 67D 58M E 485 FT TH S 22D 02M E 255.88 FT TC SEC 15 2.90 A. 1982 492.32 853 E 264 FT OF THAT PART OF NW

1/4 NW 1/4 NLY OF HWY SEC 15 3.40 A. 1982 210.52 854 THAT PART OF S 600 FT OF E 165 FT OF E 1/2 SW 1/4 LYING NLY OF

SEC 15 1.99 A. 1982 817.48 855 NE 1/4 NE 1/4 SEC 16 40.00 A. 1982 784.97 856 N 1/2 SE 1/4 NE 1/4 EX S 127.50 OF E 484.64 FT ALSO N 247.50 FT OF S 1/2 SE 1/4 NE 1/4 EX E 464.64 FT

SEC 17 23.50 A. 1982 687.42

TOWNSHIP OF LOWELL TOWN 6 NORTH RANGE 9 WEST

OF N 247.50 FT OF S 1/2 SE 1/4 NE 1/4 SEC 17 4.00 A. 1982 389.36 858 S 627 FT OF N 1287 FT OF NWFRL 1/4 EX W 660 FT & EX E 1320 FT SEC 18 T6N R9W 11.11 A.

1962 1337.74 859 N 5/8 W 1/2 NW 1/4 EX E 224 FT OF W 584 FT OF N 280 FT & EX W 280 FT OF N 285 FT & EX N 300 FT OF E

250 FT SEC 20 45.15 Å. 1982 1099.28 860 N 415.8 FT OF E 1047.62 FT OF S 1/2 NE 1/4 SW 1/4 SEC 20 10.00 Å. 1982 1288.95 861 PART S 1/2 NW 1/4 COM 655.65 FT N 89D 58M 34S W ALONG N 1/8 LINE FROM N&S 1/4 LINE TH N 89D 58M 34S W 329.95 FT TH S 0D 05M 04S W 1321.57 FT PAR WITH W LINE OF E 1/2 SW 1/4 NW 1/4 TH S 80D 574 085 E SW 1/4 NW 1/4 TH S 89D 57M 08S 8 SW 1/4 NW 1/4 TH S 89D 57M 08S E 329.95 FT ALONG E&W 1/4 LINE TH N 0D 05M 04S E 1321.71 FT TO BEG SEC 21 10.01 A. 1982 26.77 862 E 132 FT OF W 924 FT OF N 330 FT OF I.W 1/4

SEC 22 1.00 A. 1982 863 E 1/2 SW 1/4 ALSO W 1/2 W 1/2 SE 1/4 ALSO N 33 FT OF E 1155 FT OF W 1815 FT OF SE 1/4 ALSO S 21 A. OF E 100 A. OF NE 1/4 EX C&O RR R/W /100 FT WIDE/

SEC 24 140.38 A. 1982 21508.25 864 S 484 FT OF E 630 FT OF W 1815 FT OF SE 1/4 EX C&O RR R/W /100 FT

ÿ	VIDE/	TEA GEO I		
1	the second se	7.00 A.	1982	1077.61
8	65 W 1/2	W 1/2 SE 1	/4 EX S	471 FT
¢	OF W 185 F	The second se		
		38.00 A.		
		PART OF	E 1/2	SE 1/4
L	YING S OF			
		4.70 A.		
8	67 S 574	0 FT OF SE	E 1/4 SE	1/4 EX
E	530.0 FT			

SEC 33 10.41 A. 1982 692.84 **TOWNSHIP OF NELSON**

TOWN 10 NORTH RANGE 10 WEST 868 S 528 FT OF E 165 FT OF SE 1/4 SE 1/4 SEC 1 2.00 A. 1982 1321.12 869 S 837.69 FT OF E 104 FT OF NEFRL 1/4 NWFRL 1/4 SEC 3 2.00 A. 1982 519.20 870 S 660 FT OF NE 1/4 NEFRL 1/4 SEC 3 20.00 A. 1982 954.87 871 S 214.5 FT OF E 214.5 FT OF NE 1/4 SE 1/4

SEC4 1.06A. 1982 634.68 872 E 1/2 NW 1/4 SE 1/4 EX S 247.5

FT ALSO S 247.5 FT OF W 132 FT OF 1/2 NW 1/4 SE 1/4

SEC4 17.00 Å. 1982 290.56 873 NE 1/4 SE 1/4 SE 1/4 SEC4 10.00 Å. 1982 771.17 874 PART OF SE 1/4 COM N 811.20 FT ALONG E SEC LINE FROM SE COR OF SEC TH N ALONG E SEC LINE 165 FT TH W PERP TO E SEC LINE 165 TT H S PAR E SEC LINE 165 FT TH E TO

 BEG

 SEC 5
 1.00 A.
 1982
 939.14

 875
 THAT
 PART OF NW
 1/4 SE
 1/4

 LYING ELY OF ELY LINE OF US131 RE LOCATED EX N 808 FT ALSO W 345 FT
 OF E 690 FT OF SW
 1/4 SE
 1/4 EX COM
 838.46 FT N 87D 46M 43S E ALONG S SEC LINE FROM S 1/4 COR TH N 6D 39M 54S W 677.34 FT TH N 21D 19M 05S W 296.71 FT TH N 87D 56M 57S E 300.88 FT TO W LINE OF E 345 FT OF SW 1/4 SE 1/4 TH S 1D 10M 33S E ALONG SD W LINE 955.83 FT TO S SEC LINE TH S 87D 46M 43S W ALONG S SEC LINE 133.89 FT TO BEG SEC6 18.52 A. 1982 944.37

876 S 148.5 FT OF W 82.5 FT OF NE SEC8 0.27 A. 1982 566.43 877 PART W 1/2 NE 1/4 COM 437 FT ALONG E&W 1/4 LINE FROM CEN OF

EC TH E ALONG E&W 1/4 LINE 540 T TH N PERP TO E&W 1/4 LINE 1210 T TH W PAR WITH E&W 1/4 LINE 540 TH S TO BEG SEC8 15.00 A. 1982 1763.26 878 SW 1/4 NE 1/4

SEC11 40.00 A. 1982 1048.42 879 S330 FT OF W 1/2 SW 1/4 SW/14 SEC 11 T10N R10W 5.00 A. 1982 707.53

880 N 240 FT OF W 545 FT OF NE 1/4 SEC 11 3.00 A. 1982 167.33 881 N 300 FT OF E 436 FT OF W 981

FT OF NE 1/4 SW 1/4 SEC11 3.00 A. 1982 324.69 882 NE 1/4 SE 1/4 SEC 11 40.00 A. 1982 1898.03 883 N 660 FT OF W 264 FT OF W 1/2

SEC 13 4.00 A. 1982 560.68 884 S170 FT OF W 215 FT OF SW 1/4 SEC 14 T10N R10W 0.84 A.

1982 859.62 885 S 1/2 SW 1/4 NW 1/4 SEC 16 20.00 A. 1982 886 N 356.84 FT OF S 660.84 FT OF E 1/2 E 1/2 NE 1/4 NE 1/4 SEC 16 2.70 A. 1982 1357.86 887 N 1/2 NW 1/4 SW 1/4 SEC 16 20.03 A. 1982 429.56 888 S 330 FT OF E 792 FT OF NE 1/4

SEC 17 6.00 A. 1982 350.90 889 THAT PART OF SW 1/4 NE 1/4 YING ELY OF ELY LINE OF NORTH-LAND DR /80 FT WIDE/ EX S 505.95 FT ALSO N 149.6 FT OF S 505.95 FT OF I 152.33 FT OF SW 1/4 NE 1/4 ALSO 5 356.35 FT OF THAT PART OF SW 1/4 NE 1/4 LYING ELY OF ELY LINE OF NORTHLAND DR /80 FT WIDE/ SEC 18 5.56 A. 1982 1347.36 890 S 330 FT OF W 198 FT OF E 660 FT OF SE 1/4 NE 1/4

SEC18 1.50 A. 891 S 330 FT OF W 132 FT OF E 462 FT OF SE 1/4 NE 1/4 SEC 18 1.00 A. 1982 356.13 892 E 90 FT OF W 915 FT OF N 200 FT OF N 1/2 SE 1/4 SEC 18 0.41 A. 1982

893 N 466.7 FT OF W 466.7 FT OF SW 1/4 NW 1/4 SEC21 5.00 A. 1982 450.54 894 W 1/2 W 1/2 NW 1/4 NE 1/4

SEC 21 10.00 A. 1982 691.79 895 \$ 1/2 NE 1/4 NE 1/4 EX W 330.0 FT SEC 21 15.00 A. 1982 1412.89 896 NE 1/4 SE 1/4 EX S 720 FT OF E

SEC 21 30.00 A. 1982 801.94 897 S 660 FT OF N 990 FT OF E 1320 FT OF SE 1/4 EX N 330 FT OF E 660 FT SEC 22 15.00 A. 1982 849.13 898 N 1/2 SW 1/4 NW 1/4 NW 1/4 SEC 23 5.00 A. 1982 455.78 899 S 1/2 SW 1/4 NW 1/4 NW 1/4 SEC 23 5.00 A. 1982 602.65 900 W 1/2 SW 1/4 EX N 20 A. EX S

1982 1321.12 SEC 23 21.94 A. 901 N 238 FT OF S 751 FT OF W 462 FT OF SW 1/4 SW 1/4 SEC 25 2.52 A. 1982 162.10

902 SE 1/4 SE 1/4 SEC 25 40.00 A. 1982 1499.44 903 THAT PART OF E 110 FT OF W 1071 FT OF GOVT LOT 2 LYING N OF CL OF 17 MILE RD EX N 1815 FT SEC 26 0.70 A. 1982 455.78 904 S 1/2 N 1/2 SE 1/4 NW 1/4

TOWNSHIP OF NELSON TOWN 10 NORTH RANGE 10 WEST

OF N SEC LINE & E LINE OF NORTH LAND DR WHICH IS 241.19 FT N 89D 38M 15S E ALONG N SEC LINE FROM NW COR OF SEC TH N 89D 38M 15S E 926.71 FT TH S 0D 37M 45S W 229.08 FT PAR W SEC LINE TH S 89D 38M 15S W 978.14 FT TO E LINE OF SD DR TH N 13D 14M E 235.65 FT ALONG SD E LINE TO BEG SEC 30 5.00 A. 1982 140.6

906 W 198 FT OF E 283 FT OF S 173 FT OF SW 1/4 SE 1/4 ALSO W 202 FT OF E 302 FT OF N 75 FT OF S 248 FT OF SW 1/4 SE 1/4

SEC 30 1.13 A. 1982 880.60 907 S 335 FT OF W 120 FT OF E 258 FT OF SE 1/4 SEC30 0.92 A. 1982 613.12 908 N 1/2 NW 1/4 SE 1/4 ALSO N 1/2

N 1/2 SW 1/4 EX W 1732.5 FT ALSO W 1732.5 FT OF N 1/2 SW 1/4 EX S 660 FT & EX W 606 FT OF N 150 FT ALSO N 82.5 FT OF S 660 FT OF W 330 FT OF NW 1/4 SW 1/4 SEC 31 58.54 A. 1982 2941.68

909 E 1/2 SW 1/4 SE 1/4 EX E 495 FT SEC 32 T10N R10W 5.00 A. 1982 508.24 910 E 425 FT OF W 1075 FT OF SE

1/4 SW 1/4 EX N 250 FT SEC 34 10.44 A. 1982 1059.40 911 N 290 FT OF E 1/2 NE 1/4 SE 1/4 SEC 34 T10N R10W 4.39 A.

1981 1276.87 1982 619.77 TOTAL

1896.64

912 LOTS 42 TO 45 INCL OAKLAND BEACH PARK 1982 964.50 913 LOTS 48 49 & 50

OAKLAND BEACH PARK 1982 948.78 914 PART GOVT LOT 1 COM 530.34 FT SLY ALONG ELY LINE OF SUNSET SHORES DR FROM NE COR OF SUN-T SHORES NO.1 TH SWLY ALONG SD ELY LINE 233.61 FT TH SELY TO A PT ON N LINE OF S 660 FT OF NW 1/4 WHICH IS 1000 FT W FROM N&S 1/4

LINE TH E 500 FT ALC	ong SD	N LINE
TH NWLY TO BEG		
SEC 35 3.40 A.	1982	691.79
915 SW 1/4 NE 1/4		
SEC 35 40.00 A.	1982	413.83
916 E 132 FT OF NE	1/4 SW	1/4
SEC 35 4.00 A.	1982	136.50
917 E 330 FT OF NW	1/4 SE	1/4
SEC 35 10.00 A.	1982	1074.63
918 S 1/4 E 1/2 SW 1	/4 SE 1/	4
SEC 35 5.00 A.	1982	1058.91

SEC 36 160.00 A. 1982 2312.33 920 N 1/2 SE 1/4

SEC 36 80:00 A. 1982 1268.60 921 PART SE 1/4 COM 66.0 FT 8 ALONG S SEC LINE FROM E 1/8 LINE TH E ALONG S SEC LINE TO SE COP OF SEC TH N ALONG E SEC LINE TO S LINE OF N 250 FT OF SE 1/4 SE 1 TH W PAR WITH S 1/8 LINE TO A PT 66.25 FT E ALONG S LINE OF SD N 250 FT FROM E 1/8 LINE TH S 1072.04 FT TO BEG SEC 36 30.79 A. 1982 492.50

TOWNSHIP OF OAKFIELD

TOWN 9 NORTH RANGE 9 WEST 922 PART GOVT LOT 3 COM 961.10 FT E ALONG E&W 1/4 LINE FROM W 1/4 COR TH E 208.42 FT TO A PT 1489.55 FT W FROM CEN OF SEC TH S PAR WITH W SEC LINE 418.0 FT TH W 208.42 FT TH N 418.0 FT TO BEG SEC 1 T9N R9W 2.00 A.

		289.09	
923 S 332 FT OF N 82	8.2 FT C	DF W 1/2	
NWFRL 1/4			
SEC2 10.02 A.	1982	948.75	
924 LOT 38			
LAKE FOREST PARK	1982	136.87	
925 LOT 37			
LAKE FOREST PARK	1982	527.58	
926 LOT 34			
LAKE FOREST PARK	1982	197.77	
		and the second sec	

WOODBECK LAKE PLAT 1982 887.84 PART OF N 1/2 OF SEC COM 66 FT E & 424 FT N OF CEN OF SEC TH N 424 FT TH W TO W 1/8 LINE TH S 424 FT TH E TO BEG SEC3 13.50 A. 1982 700.10

929 S 1600 FT OF E 185.0 FT OF W 1/2 NWFRL 1/4 1982 426.09 SEC3 6.80 A. W 132 FT OF S 330 FT OF SE 1/4

SEC3 1.00 A. 1982 958.9 SE 1/4 NE 1/4 EX S 825 FT & EX S 300 FT OF N 465 FT OF E 581 FT &

X N 165 FT OF REMAINDER SEC 3 6.00 A. 1982 126.73 932 S 330 FT OF SE 1/4 NE 1/4 EX W 32 FT & N 130 FT OF 330 FT OF E 628 FT & EX S 200 FT OF E 614 FT

SEC3 4.30 A. 1982 197.77 933 SW 1/4 NE 1/4 EX W 990 FT & EX S 306 FT OF W 285 FT OF REMAINDER SEC3 8.00 A. 1982 233.27 E 132.0 FT OF W 726.0 FT OF N 7.50 FT OF SE 1/4

1982 1172.01 SEC3 0.75A. 935 W 1090 FT OF E 1361 FT OF NFRL /2 NEFRL 1/4 SEC 4 40.00 A. 1982 390.59

936 E271 FT OF NFRL 1/2 NEFRL 1/4 SEC 4 T9N R9W 10.00 A. 1982 136.87

937 E 1/2 E 1/2 SW 1/4 NE 1/4 SEC 4 10.00 A. 1982 552.96 938 S 155 FT OF N 465 FT OF THAT PART OF SW 1/4 NW 1/4 LYING ELY OF CL OF HARVARD AVE SEC 5 3.66 A. 1982 523.02 939 W 215 FT OF E 815 FT OF NEFRL 1/4 NWFRL 1/4 EX S 567.5 FT

SEC 5 5.08 A. 1982 165.49 E 200 FT OF NEFRL 1/4 NWFRL SEC 5 T9N R9W 7.28 A.

1982 193.22 941 NEFRL 1/4 NWFRL 1/4 EX W 290 FT & EX E 815 FT ALSO S 567.5 FT OF W 215 FT OF E 815 FT OF NEFRL 1/4 NWFE 1 1/4 NWFRL 1/4

SEC 5 10.39 A. 1982 134.42 942 S 270 FT OF E 1/2 NEFRL 1/4 SEC 5 8.18 A. 1982 465.45 943 E 82.5 FT OF SE 1/4 SW 1/4 SEC 5 2.50 A. 1982 109.46 N 396 FT OF S 446 FT OF N 1/2

SEC 5 24.00 A. 1982 586.45 E 1/3 NEFRL 1/4 NWFRL 1/4 EX W 33 FT SEC 6 14.73 A. 1982 606.78 946 E 135 FT OF N 400 FT OF NW 1/4

NE 1/4 SEC6 1.24 A. 1982 182.75 947 W 290 FT OF NWFRL 1/4 NEFRL

SEC 6 T9N R9W 9.75 A. 1982 763.82 948 THAT PART SE 1/4 NEFRL 1 4 LYING SELY OF CL OF HARVARD AVE SEC 6 T9N R9W 1.38 A.

1982 262.18 949 THAT PART OF N 1/2 SWFRL 1 4 LYING N OF FORMER GT RR R W SEC 6 77.42 A. 1982 706.24 950 S 100 FT OF N 270 FT OF W 200 T OF NW 1/4 SW 1/4

SEC7 0.46 A. 1982 951 S 175 FT OF N 1742 FT OF THAT PART OF SE 1/4 LYING BETWEEN W LINE OF HARVARD AVE 66 FT WIDE

Sale No. Description or Parcel Sec. or Bik. Acres Which Delingues Delingues Dollars Cents	Sale No. Description or Parcel Sec. or Bik. Acres Years for Which Delinquent	Totals of Taxes, Interest and Charges Due In Said Years Dollars Cents	Sate No. Description or Parcel Sec. or Bik. Acres Vears for Which Delinquent	Totals of Taxes. Interest and Charges Due in Said Years Dollars Cents	Sale No. Description or Parcel Sec. or Bik. Acres Years for Which Delinquent	Totals of Taxes, Interest and Charges Due In Said Years Dollars Cents	Sale No. Description or Parcel Sec. or Bit. Acres Vasrs for Which Delinquent	Totals of 1 Interest ar Charges D In Sald Ye Dollars Ce
---	---	---	---	---	---	---	---	---

OWNSHIP OF OAKFIELD OWN 9 NORTH RANGE 9 WEST

& W LINE OF E 1254 FT OF W 1/2 SE 1/4 SEC7 5.08A. 1982 606.78 952 COM 224.3 FT S OF NW COR OF GOVT LOT 4 TH S 1110.7 FT TH N 89D 46M E 493.95 FT TH N 1D 16M W 830.5

FT TH N 59D 39M W 551.07 FT TO BEG SEC 8 9.35 A. 1982 533.49 953 PART OF GOVT LOT 4 COM 100 FT W OF NE COR THEREOF TH W 60 FT TH S OD 37M W 33 FT TH S 15D W 143 FT M/L TO SHORE LINE OF HAR-VARD LAKE TH ELY ALONG SD SHORE LINE TO A LINE BEARING S OD 37M E FROM BEG TH N 0D 37M W 190 FT M/L TO BEG

SEC8 0.21 A. 1982 109.46 954 PART OF GOVT LOT 4 COM 682.70 FT E ALONG N 1/8 LINE FROM W SEC LINE TH S 217 FT TH E 92 FT TH N 380 FT M/L TO SHORE OF HAR-VARD LAKE TH NWLY ALONG SD SHORE LINE & SHORE LINE OF A CHANNEL EXT SWLY FROM SD LAKE TO A PT N FROM BEG TH S TO BEG

SEC 8 0.69 A. 1982 926.11 955 PART OF GOVT LOT 4 COM 904.70 FT E ALONG N 1/8 LINE FROM W SEC LINE TH S 217 FT TH E 75.0 FT TH N 224 FT M/L TO SHORE LINE OF HARVARD LAKE TH WLY ALONG SD SHORE LINE TO A LINE BEARING N FROM BEG TH S 12 FT M/L TO BEG

SEC 8 0.41 A. 1982 140.88 956 PART GOVT LOT 4 COM 979.70 FT E ALONG N 1/8 LINE FROM W SEC INE TH S 217 FT TH E 75.0 FT TH N 252 FT M/L TO SHORE LINE OF HAR-ARD LAKE SWLY ALONG SD SHORE LINE TO A LINE BEARING N FROM BEG TH S 7 FT M/L TO BEG

SEC8 0.43 A. 1982 140.88 957 PART GOVT LOTS 4 & 5 COM 224.3 FT S & 551.07 FT S 59D 39M E FROM NW COR OF SEC TH S 1D 16M 830.5 FT TO N 1/8 LINE TH WLY LONG N 1/8 LINE 493.95 FT TO W SEC INE TH S ALONG W SEC LINE 283 FT TH E 550 FT TH S 217 FT TO A PT 820 T N FROM E&W 1/4 LINE TH E 1070 T TH N 500 FT TO N 1/8 LINE TH W ALONG N 1/8 LINE TO W 1/8 LINE TH N 490 FT M/L TO SHORE LINE OF HAR-VARD LAKE TH SWLY ALONG SD SHORE LINE TO A LINE BEARING N FROM A PT ON N 1/8 LINE WHICH IS 1054.70 FT E ALONG N 1/8 LINE FROM W SEC LINE TH S 252 FT M/L TO A PT 17 FT S FROM N 1/8 LINE TH W 522.0 T TH N 256 FT M/L TO WATERS EDGE OF A CHANNEL EXT SWLY FROM HAR-ARD LAKE TH NELY ALONG SD CHANNEL & NLY ALONG SHORE LINE OF SD LAKE TO A PT E FROM BEG TH SEC8 19.45A. 1982 334.57

358 W 230 FT OF E 600 FT OF N 330 T OF GOVT LOT 3 1982 491.61 SEC8 1.74A.

59 GOVTLOT3 EX COM AT NW COR EREOF TH E 266 FT TH SLY TO A PT ON S LINE OF GOVT LOT 3 WHICH IS 300 FT E FROM SW COR OF SD LOT TH W 300 FT TH N TO BEG & EX N 950 FT OF E 655 FT

SEC8 16.35 A. 1982 465.45 OF S 417.4 FT OF 208.7 FT OF SW 1/4 SW 1/4 LYING V OF A LINE WHICH IS 1303.5 FT E OF W SEC LINE EX THAT PART LYING S OF N LINE OF STL M-57 / 120 FT WIDE/ SEC8 1.56 A. 1982 894.68 PART SW 1/4 SE 1/4 COM 505.5 FT N 89D 55M E ALONG S SEC LINE FROM S 1/4 COR TH N OD 05M V 1334.41 FT TO S 1/8 LINE TH N 890 47M 36S E ALONG S 1/8 LINE 330.0 F TH S 0D 05M E 1335.12 FT TO S SEC INE TH S 89D 55M W 330.0 FT TO BEG SEC8 10.11 A. 1982 1036.03 962 PART OF NW 1/4 COM 541 FT W LONG E&W 1/4 LINE FROM CEN OF SEC TH W ON E&W 1/4 LINE 389 FT TH 560 FT TH E PAR WITH E&W 1/4 LINE 389 FT TH S 560 FT TO BEG SEC 10 5.00 A. 1982 547.88 963 W 1/2 NE 1/4 EX S 405 FT OF N 438 FT OF W 400 FT & EX S 50 A.

SEC 10 T9N R9W 26.28 A. 964 W 1/2 SW 1/4 EX E 45 A. & EX THAT PART OF REMAINDER LYING SLY OF NLY LINE OF STL M-57 SEC 10 33.90 A. 1982 1258.27 965 N 1245.75 FT OF E 45 A. OF W

1/2 SW 1/4 EX W 471.25 FT SEC 10 7.97 A. 1982 527.58 966 E 220 FT OF NW 1/4 NE 1/4 SW SEC10 3.33 A. 1982 91.19

967 LOT 6 NIELSEN SUBDIVISION

1982 480.70 968 S 262 FT OF N 1572 FT OF THAT PART OF SE 1/4 LYING W OF W LINE OF E 51 A. OF SE 1/4

SEC10 10.82 A. 1982 1253.20 969 S 262 FT OF N 1834 FT OF THAT PART SE 1/4 LYING W OF W LINE OF E 51 A. OF SE 1/4

SEC10 10.82 A. 1982 970 PART SE 1/4 COM 274 FT N 1D 35M 00S E ALONG N&S 1/4 LINE FROM S 1/4 COR TH N 1D 35M 00S E ALONG N&S 1/4 LINE 569.9 FT TO S LINE OF N 1834 FT OF SE 1/4 TH S 89D 55M 52S ALONG SD S LINE TO W LINE OF E 1 A. OF SE 1/4 TH S 3D 22M 00S V ALONG SD W LINE TO A PT 361.50 FT NLY ALONG SD W LINE FROM S SEC INE TH N 89D 38M 00S W 361.50 FT TH S 3D 22M 00S W 87.36 FT TO N LINE OF NIELSEN SUBDIVISION TH N 89D 38M 00S W ALONG SD N LINE 1433.85 FT TO BEG EX W 400.0 FT SEC 10 T9N R9W 16.03 A.

1982 197.77 971 S 297 FT OF N 2057 FT OF W 29 A. OF SW 1/4 SEC 11 3.40 A. 1982

972 W 165 FT OF S 264 FT OF E 1/2 NW 1/4 NW 1/4 SEC 12 1.00 A. 1982 918.30

973 W 264 FT OF S 165 FT OF NE 1/4 NW 1/4 SEC 12 1.00 A. 1982 679.81

974 PART NW 1/4 COM 362 FT N LONG W SEC LINE FROM CL OF STL M57 TH N ALONG W SEC LINE 189 FT O CL OF OLD 14 MILE RD TH NELY 205 FT ALONG SD CL TH S PAR W SEC INE 189 FT TH SWLY 205 FT PAR SD

1982 212.99 SEC 13 0.89 A. 975 PART NW 1/4 COM 205 FT ALONG **NELY CL OF OLD 14 MILE RD FROM W** SEC LINE TH S 203 FT TH E 24 FT TH S 22 FT TH E 28 FT TH N 22 FT TH E 2 FT TH N 262 FT M/L TO CL OF SD TH SWLY ALONG SD CL 103 FT M/L SEC 13 T9N R9W 0.47 A

1982 385 49 976 PART NW 1/4 COM AT NW COR THEREOF TH N 89D 29M 26S E 1323.85 FT ALONG N SEC LINE TH S OD 02M 28S W 1030.53 FT ALONG CL OF MOR-GAN MILLS AVE TH N 79D 11M 25S W 33.59 FT TO W LINE OF SD AVE & BEG HIS DESC - TH S OD 02M 28S W 31.75 FT ALONG SD W LINE TH S BOD 37M 11S W 249 72 FT TH S 56D 24M 03S W 246 43 FT TH S 6D 32M 34S W 436.66 FT TH S 69D 08M 12S W 513.82 FT TH N OD OOM 339.22 FT TO SLY LINE OF STL M57 TH ELY ALONG SD SLY LINE

TOWNSHIP OF OAKFIELD **TOWN 9 NORTH RANGE 9 WEST**

977 PART NW 1/4 COM AT SE COR OF LOT 20 OF HART'S OAK PARK PLAT O.1 TH N 88D 43M E ALONG S LIN OF SD PLAT 887.8 FT TH S 79D 37M 30S E ALONG SLINE OF SD PLAT 50.24 FT TH S OD 14M E PAR WITH W SEC LINE 181.19 FT TH S 88D 43M W PAR WITH S LINE OF SD PLAT 355.90 FT TH S OD 14M E PAR WITH W SEC LINE 545 FT TO NLY LINE OF HWY M57 /150 WIDE/ TH NWLY ALONG NLY LINE OF SD HWY TO A LINE BEARING S OD 4M E FROM BEG TH N OD 14M W 440

FT M/L TO BEG 1982 263.7 SEC 14 10.05 A. 978 LOT 36 HART'S OAK PARK NO.1

1982 440.72 979 LOT 42 HART'S OAK PARK NO.1

1982 233.27 980 LOT 44

HART'S OAK PARK NO.1 1982 918.30 HARTS OAK PARK NO.1

ALSO PART GOVT LOT 2 COM AT SE COR OF LOT 45 OF HARTS OAK PARK NO.1 TH NWLY ALONG SLY LINE S PLAT TO N&S 1/4 LINE TH S 195.48 FT THE 228.79 FT THN 103.28 FT TO BEG SEC 14 0.78 A. 1982 771.15 982 N 110 FT OF S 310 FT OF W 400

FT OF SW 1/4 SW 1/4 SEC14 1.01 A. 1982 983 W 1/2 SW 1/4 EX W 660 FT & EX N 734 FT OF E 600 FT & EX S 1554.35 FT OF REMAINDER ALSO E 418 FT OF W 660 FT OF W 1/2 SW 1/4 EX S 1753 FT SEC 15 15.45 A. 1982 394.82 984 N 165 FT OF S 379.5 FT OF E 264

FT OF SW 1/4 SEC 15 1.00 A. 1982 578.33 985 N 5 A. OF S 30 A. OF NW 1/4 SE

SEC 15 5.00 A. 1982 563.13 986 E 132 FT OF W 198 FT OF N 660 FT OF E 20 A. OF GOVT LOT 1 EX THAT PART LYING N OF S LINE OF STL M-57 /120 FT WIDE/

SEC 17 1.80 A. 1982 831.86 987 E 40 FT OF W 238 FT OF N 174.24 FT OF E 20 A. OF GOVT LOT 1 EX THAT PART L VING N OF SOVT LOT 1 EX THAT PART LYING N OF S LINE OF STL M57 /120 FT WIDE/

SEC 17 0.10 A. 1982 21.18 988 S 1/2 SE 1/4 NE 1/4 SEC 17 20.00 A. 1982 344.91 989 LOT 15 & N 1/2 OF LOT 16 TYRELL PLAT 1982 857.42 990 LOTS 23 & 24 YRELL PLAT 1982 1010.14 991 N 400 FT OF W 400 FT OF W 1/2 WW 1/4 NE 1/4 EX THAT PART LYING N OF S LINE OF HWY M57 SEC 18 3.12 A. 1982 502.08 LOT 69 POPLAR POINT 1982 125.18 993 LOTS 65 & 66

POPLAR POINT 1982 140.88 994 LOT 9 WILLIAMS SUPERVISOR PLAT 1982 748.12

WILLIAMS SUPERVISOR PLAT 996 LOTS 45 & 46 ALSO THAT PART

OF VAC PORTION OF PARK ADJ THERETO ON THE E POPLAR POINT 997 LOT 4 ALSO THAT PART OF VAC PORTION OF PARK ADJ THERETO ON

HE W POPLAR POINT 998 LOT 36 ALSO THAT PART OF VAC

PORTION OF PARK ADJ THERETO ON POPLAR POINT 999 LOT 33 ALSO THAT PART OF VAC PORTION OF PARK ADJ THERETO ON

POPLAR POINT 1982 858.05

1000 LOTS 84 & 85 POPLAR POINT 1982 409.95 S 208.71 FT OF W 180 FT OF E 597 42 FT OF SE 1/4

SEC 19 0.86 A. 1982 979.19 1002 PART SE 1/4 COM 1820 FT S ALONG N&S 1/4 LINE FROM CEN OF C TH E 700 FT TH S TO S LINE OF C TH W ALONG S SEC LINE TO N&S LINE TH N TO BEG EX COM 457.8 FT N ALONG N&S 1/4 LINE FROM C OF 12 MILE RD TH S TO CL OF SD RD SELY ALONG SD CL 337.7 FT TH NELY PERP TO SD CL 470.0 FT TH NWLY 418 FT M/L TO BEG & EX COM 1648 FT S 89D 50M W ALONG S SEC LINE & 594 FT WLY ALONG CL OF 12 MILE RD FROM SE COR OF SEC TH ELY ALONG SD CL 300 FT TH N 0D 19M W 221.98 FT TH N 75D 11M W 196.77 TO A LINE BEARING N 23D 44M E FROM BEG TH S 23D 44M W 243.28 FT

SEC20 8.49A, 1982 914.51 1003 THAT PART OF NE 1/4 NW 1/4 YING E OF CREEK EX S 200 FT & EX

N 528 FT OF E 132 FT SEC 22 12 32 A 1982 314 46 1004 PART SW 1/4 NE 1/4 COM 683.2

FT E ALONG E&W 1/4 LINE FROM CEN SEC TH W 683.2 FT TO CEN OF SE TH N ALONG N&S 1/4 LINE 1011.07 F TH E PAR WITH N 1/8 LINE 673 79 FT TH S 1014.19 FT TO BEG EX W 200 FT SEC 22 11.13 A. 1982 1410.50 1005 SE 1/4 SE 1/4 SW 1/4 SEC 22 10.00 A. 1982 233.27 1006 PART NE 1/4 NE 1/4 COM 519.43 FT S 60D 35M W FROM NE COR O SEC TH N 61D 33M W 250.0 FT TO A 687.89 FT S 78D 34M W FROM SD NE COR TH N 8D 30M E 130.0 FT TH N 77D 55M E 77.20 FT TH S 69D 48M E

140 FT M/L TO SHORE LINE OF MOR-GAN LAKE TH ELY ALONG SD SHORE LINE 80 FT M/L TO A LINE BEARING N 24D 13M E FROM BEG TH S 24D 13M W 178 FT M/L TO BEG 1982 SEC23 1.10 A 1007 PART OF SE 1/4 NE 1/4 COM AT

SE COR OF SEC TH N ALONG E SEC NE 514.3 FT TH N 13D 55M W 2484.8 FT TH N 45D 09M W 287.09 FT TH N 45D 09M E 50 FT TH N 24D 13M W 68 TO BEG OF THIS DESC - TH S 24D 13M E 68 FT TH S 45D 09M E 169 08 T TH N 68D 51M E 61 27 FT TH S 45D 09M E 82.04 FT TH S 74D 03M W 121.39 T TH N 45D 09M W 271.0 FT TH N 24D 3M W 24.8 FT TH N 69D 47M E 50 FT TH N 24D 13M W 80 FT TH N 69D 47M TO A LINE BEARING N 24D 13M W FROM BEG TH S 24D 13M E TO BEG SEC23 0.50 A. 1982 33.67 1008 LOT 4 ZAYLER PLAT 1982 299.26

1009 GOVT LOT 2 1982 360.14 SEC 27 39.60 A. 1010 S 690 FT OF GOVT LOT 3

SEC 27 22.46 A. 1982 339.86 S 1/2 NE 1/4 1982 1344.55 SEC27 80.00 A.

012 W 335 FT OF N 1/2 NE 1/4 SEC 27 10.15 A. 1982 233.27 1013 PART GOVT LOT 4 COM 3510.18 T S 89D 41M W ALONG E&W 1/4 LINE ROM E 1/4 COR OF SEC TH S 8D 09M 80.75 FT TH S 89D 41M W TO WAT-**RS EDGE OF WABASIS LAKE TH NLY** LONG SD WATERS EDGE TO E&W 1/4 LINE TH N 89D 41M E TO BEG

1982 197.77 SEC 27 0.25 A. 1014 PART OF GOVT LOT 4 COM

TOWNSHIP OF OAKFIELD TOWN 9 NORTH RANGE 9 WEST E 11.62 FT TH SWLY 232.45 FT ON A 380.0 FT RAD CURVE TO LT /LONG CHORD BEARS S 66D 52M W 228.84 FT/ TH N 40D 39M W 131.60 FT TO E&W 1/4 LINE TH N 89D 41M E 296.11 FT TO

SEC 27 0.34 A. 1982 821.87 1015 PART OF GOVT LOT 5 DESC AS - COM AT S 1/4 COR TH W ALONG S SEC LINE 590.0 FT TH N 0D 11M E 861,51 FT TH N 50D 29M E 259.93 FT TH N 0D 11M E 285.0 FT TH S 89D 54M W 230.0 FT TH N 46D 26M W TO S 1/8

W 230.0 FT TH N 46D 20M W TO S 1/8 LINE TH ELY ALONG S 1/8 LINE TO N&S 1/4 LINE TH S TO BEG SEC 27 16.36A. 1982 233.27 1016 PART OF GOVT LOT 4 COM AT E 1/4 COR TH S 0D 00M ALONG E SEC LINE 229.0 FT TH S 89D 41M W PAR WITH E&W 1/4 LINE 529.50 FT TH 80D 01M W 325.26 FT TH S 70D 21M W 251.86 FT TH S 86D 24M W 292.92 FT TO BEG OF THIS DESC - TH WLY 70.0 FT ALONG A 530.0 FT RAD CURVE TO RT /LONG CHORD BEARS N 73D 46M N 69.95 FT/ TH S 20D 01M W 155.0 FT

TH S 76D 53M E 90.15 FT TH N 12D 27M

E 150.0 FT TO BEG SEC27 0.28 A. 1962 390.59

1017 SW 1/4 SE 1/4 SEC27 40.00 A. 1982 390.59 1018 NE 1/4 SE 1/4 EX E 360 FT OF S 243 FT OF N 776 FT & EX COM AT E 1/4 COR TH S OD OOM ALONG E SEC INE 165 FT TH S 89D 41M W 396 F TH S OD OOM 4 FT TH S 89D 41M W 133.84 FT TH SWLY 160.0 FT ON A 1030 FT RAD CURVE TO LT /LONG CHORD BEARS S 85D 14M W 159.84 FT/ TH N 9D 13M W 183.66 FT TO E&W 1/4 LINE TH N 89D 41M E 718.53 FT TO BEG SEC27 35.21 A. 1982 486.99 1019 GOVT LOT 4 EX THAT PART LYING WLY OF FOL DESC LINE - COM ON S SEC LINE 590.0 FT W FROM S 1/4 COR TH N 0D 11M E 861.51 FT TH N 50D 29M E 259.93 FT TH N 0D 11M E 285.0 FT TH S 89D 54M W 230.0 FT TH N 46D 26M W 217 FT M/L TO WAT ERS EDGE OF WABASIS LAKE & EX COM 2862.80 FT S 89D 41M W ALONG E&W 1/4 LINE FROM E 1/4 COR TH S 0D 19M E 11.62 FT TH SWLY 232.45 FT ON A 380.0 FT RAD CURVE TO LT / LONG CHORD BEARS S 66D 52M W 228.84 FT/ TH S 49D 21M W 85.0 FT TH 40D 39M W 203.78 FT TO N LINE OF S 1/2 OF SEC AT A PT 3257.95 FT W FROM E 1/4 COR TH S 0D 19M E 80. FT TH S 89D 41M W 240 FT M/L TO A 80.75 FT S 8D 09M E FROM A PT ON E&W 1/4 LINE WHICH IS 3510.18 FROM E 1/4 COR TH S 8D 09M 150.0 FT TH SELY 172.79 FT ON A 330.0 RAD CURVE TO LT /LONG CHORD BEARS S 23D 09M E 170.82 FT/ TH S 38D 09M E 118.46 FT TH S 51D 51M W 118 FT M/L TO WATERS EDGE OF WABASIS LAKE TH NLY ALONG WATERS EDGE TO E&W 1/4 LINE T 189D 41M E ALONG E&W 1/4 LINE T BEG & EX COM AT E 1/4 COR TH S 0 00M ALONG E SEC LINE 229.0 FT TI 89D 41M W PAR E&W 1/4 LINE 529.50 FT TH S 80D 01M W 325.26 FT TH S 70D 21M W 251.86 FT TH S 87D 24M W 292.92 FT TO BEG THIS DESC - TH WL 70.0 FT ON A 530.0 FT RAD CURVE TO LONG CHORD BEARS N 73D 46M 69.95 FT/ TH S 20D 01M W 155.0 F

TH S 76D 53M E 90.15 FT TH N 12D 27M 150.0 FT TO BEG EC27 58.50 A. 1982 598.62 E 32.00 A. OF SE 1/4 NW 1/4 EX S 247.5 FT OF E 90.75 FT

SEC 29 31.50 A. 1982 NW 1/4 NE 1/4 EX N 50 FT OF E

EC29 38.85 A. 1982 451.48 1022 E 50.00 A. OF SW 1/4 SEC 29 50.00 A. 1982 1116.20 1023 THAT PART OF SW 1/4 SE 1/4 W OF CL OF WABASIS AVE EX S 264 FT & EX COM AT INT OF SD CL & S 1/8 LINE TH W 99 FT TH S 684 FT TH 12.5 FT TO SD CL TH NLY ON CL TO

SEC 29 26.50 A. 1982 344.91 1024 S 264 FT OF W 247.5 FT OF SE

SEC 29 1.50 A. 1982 816.82 1025 LOT 29 COWAN LAKE PLAT NO.1

1982 226.94 1026 NW 1/4 SW 1/4 SEC32 40.00 A. 1982 1111.12

1027 PART OF SW 1/4 SE 1/4 COM AT S 1/4 COR TH E ALONG S SEC LINE 582.0 FT TH N PERP TO S SEC LIN 433.0 FT TO BEG OF THIS DESC - TH PERP TO S SEC LINE 208.71 FT TH PAR WITH S SEC LINE 208.71 FT TH PERP TO S SEC LINE 208.71 FT TH W 208.71 FT TO BEG SEC 32 1 00 A

SEC32 1.00 A. 1982 378.34
1028 S 75 FT OF N 528 FT OF E 345
FT OF GOVT LOT 1
SEC34 0.59 A. 1982 517.44
1029 S 125 FT OF THAT PART OF
GOVT LOT 1 LYING E OF TEK-E-NINK
LAKE EX S 10 FT

LAKE EX S 10 FT SEC 34 0.46 A	1982	1060.38
1030 LOT 20	1005	1000.00
SHADY PARK	1982	506.12
1031 LOTS 29 30 31	36 37 &	38
SHADYPARK	1982	822.82

TOWNSHIP OF PLAINFIELD **TOWN 8 NORTH RANGE 11 WEST**

1032 PART SW 1/4 COM AT INT OF LINE & WLY LINE OF PENN RI R/W /200 FT WIDE/ TH W ALONG S SEC LINE 375 FT TH N PAR WITH W SF LINE 430 FT TH E PAR WITH S SEC LINE 675 FT M/L TO WLY LINE OF SD **RR R/W TH SWLY TO BEG**

SEC2 5.18A. 1982 261.59 1033 LOT 9 FRESKA LAKE GARDENS 1982 1716.38

1034 LOT 10 FRESKA LAKE GARDENS 1982 174.08

1035 LOT 25 FRESKA LAKE GARDENS

1982 256.13

1036 PART OF NWFRL 1/4 NEFRL 1/4 COM 1419.75 FT S OD 00M ALONG I 1/8 LINE FROM N SEC LINE TH S O 00M ALONG E 1/8 LINE 260.0 FT TO SI COR OF NWFRL 1/4 NEFRL 1/4 TH W ALONG N 1/8 LINE TO WATERS EDG OF FRESKA LAKE TH NLY ALONG S WATERS EDGE TO A LINE BEARING S 78D 15M W FROM BEG TH N 78D 15N TO BEG SEC 5 T8N R11W 2.44 A.

1982 1540.3 1037 THAT PART OF NE 1/4 LYING E OF CL OF PINE ISLAND DR EX N 233 OF E 300 FT & EX COM AT NE CO OF SEC TH S OD 38M W ALONG E SEC INE 733 11 FT TH N 88D 07M W 145 20 FT TO BEG OF THIS DESC - TH N OD 8M E 400.04 FT TH N 88D 07M W 280.0 TO CLOF PINE ISLAND DR TH SELY ALONG SD CL 427.03 FT TO A LINE BEARING N 88D 07M W FROM BEG TH S 88D 07M E 144.23 FT TO BEG

1982 1946.11 SEC6 5.06A 1038 THAT PART OF W 3/4 S 1/2 SE 1/4 LYING S OF CL OF 9 MILE RD SEC 6 15.50 A 1982 227.82 1039 PART GOVT LOT 2 COM ON N SEC LINE 366.73 FT E OF N 1/4 COR

TOWNSHIP OF PLAINFIELD TOWN & NORTH RANGE 11 WEST

FT TH W PAR WITH N SEC LINE 744 FT TH NWLY 1171.12 FT TO BEG

SEC 7 22.38 A. 1982 706.35 1040 PART OF GOVT LOT 1 COM AT E 1/4 COR TH N ALONG E SEC LINE 64.76 FT TH N 82D 37M W 541.97 FT TH N 67.09 FT TH N 26D 09M W 159.44 FT TH N 45D 51M W 194.52 FT TH N 27D 42M W 77.80 FT TO BEG OF THIS DESC - TH N 22D 46M E 75.0 FT TH N 57D 03M W 100.0 FT TH S 22D 46M W 75.0 FT TH S 57D 03M E 100.0 FT TO

SEC7 0.17A. 1982 1105.02 1041 PART OF GOVT LOT 1 COM AT E 1/4 COR TH N ALONG E SEC LINE 664.76 FT TH N 82D 37M W 602.83 FT TH N OD 18M E 41.16 FT TH NWLY 242 T ON A 270.44 FT RAD CURVE TO L LONG CHORD OF WHICH BEARS N 29D 42M W 234.13 FT/ TH N 44D 03M W 143 FT TO BEG OF THIS DESC - T N 57D 03M W 49 FT TH S 40D 22M V 17.61 FT M/L TO SHORE LINE OF LIT-TLE PINE ISLAND LAKE TH SELY ALONG SD SHORE LINE 40 FT M/L TO A LINE BEARING S 44D 53M W FROM EG TH N 44D 53M E 117.75 FT M/L TO

SEC7 0.12 A. 1982 595.22 1042 PART OF GOVT LOT 1 COM AT E 1/4 COR TH N ALONG E SEC LINE 664.76 FT TH N 82D 37M W 390.72 FT TO BEG OF THIS - TH N 82D 37M W 51.25 FT TH N 52.91 FT TH E 150.0 FT TH S 72.34 FT TO BEG

SEC7 0.21 A. 1982 747.31 1043 N 350 FT OF E 250 FT OF NW 1982 228.7 SEC9 2.00 A. 1044 S 207.0 FT OF N 557.0 FT OF E

250.0 FT OF NW 1/4 NE 1/4 SEC9 1.19 A. 1982 174.08 1045 E 250.0 FT OF NW 1/4 NE 1/4 EX N 557.0 FT & EX S 557.0 FT SEC9 1.19A. 1982 61.25

1046 N 207 FT OF S 557 FT OF E 250 FT OF NW 1/4 NE 1/4 1982 SEC9 1.19A.

1047 SE 1/4 SW 1/4 EX N 721.33 FT & EX S 598.2 FT 1982 SEC9 0.14A. 1048 E 330 FT OF S 330 FT OF N 528

FT OF SW 1/4 NW 1/4 SEC10 2.50 A. 1982 1103.83 1049 LOT 33

WHITNEY CREEK PARK 1982 163.14 1050 S 73 FT OF LOT 37

WHITNEY CREEK PARK 1982 97.52

1051 LOT 38 WHITNEY CREEK PARK 1982 710.05

1052 PART SE 1/4 COM 452.14 FT W ALONG S LINE OF N 1/2 NW 1/4 SE 1/4 FROM SE COR OF N 1/2 NW 1/4 SE 1/4 TH W ALONG SD S LINE TO ELY LINE OF M.N. RR R/W /100 FT WIDE/ TH NELY ALONG SD RR R/W TO S LINE OF N 333 FT OF SE 1/4 TH E ALONG S LINE OF N 333 FT OF SE 1/4 TO A PT 613.08 FT W ALONG SD S LINE FROM CL OF PACKER DR TH SLY 329.79 FT SEC10 2.85 A. 1982

1053 E 1/2 W 1/2 E 1/2 NE 1/4 SEC 11 20.00 A. 1982 950.56 1054 SW 1/4 SW 1/4 EX N 331 FT OF E 237.29 FT ALSO SE 1/4 SW 1/4 EX N 31 FT & EX E 1120 FT OF REMAINDER ALSO W 100 FT OF E 1120 FT OF S 300 FT OF SE 1/4 SW 1/4 SEC11 43.64 A. 1982 1021.81 1055 W 228 FT OF E 294 FT OF SW

1/4 SE 1/4 EX N 212.25 FT & EX S 998.5 SEC 12 0.63 A. 1982 1360.92

1056 LOT 13 1982 1492.15 NORTHLAND PLAT 1057 N 766 FT OF NE 1/4 NW 1/4 EX 820 FT & EX N 220 FT OF E 200 FT *FREMAINDER*

SEC 14 7.78 A. 1982 327.22 1058 LOT 40 NORTHEDGE ESTATES NO.3 1982 1359.54

NORTHEDGE ESTATES NO.3

PART NE 1/4 COM AT N 1/4 COR TH E 326 FT TH S 168 FT TH W PAR N SEC LINE TO CL OF HWY TH NWLY LONG SD CL TO BEG SEC 14 1.00 A. 1982 1032.77

1061 LOT 29 **BLYTHEFIELD ACRES PLAT**

1982 412.70 1062 PART OF NE 1/4 COM AT E 1/4 COR TH N 87D 41M 195 W ALONG E&W 1/4 LINE 348.89 FT TH N 78D 31M 30S W 1086.97 FT ALONG NLY LINE OF ROGUE RIVER HIGHLANDS NO.2 TO CL OF RAPIDFALL DR /66 FT WIDE/ TH N 11D 28M 30S E 318.0 FT ALONG EXT CL OF SD DR TH N 78D 31M 30S W 138.39 FT TH N 60D 00M 00S W 145.58 TH N 67D 30M 00S W 60.0 FT TO BEG OF THIS DESC - TH NELY 56.5 FT ALONG A 60.0 FT RAD CURVE TO RT /LONG CHORD BEARS N 49D 30M 00S E 54.48 FT/ TH N 13D 30M 00S W 499 FT M/L TO LT BANK OF ROGUE RIVER TH ELY ALONG SD LT BANK TO W LINE OF E 217 FT OF NE 1/4 TH S ALONG SD W LINE 1221 FT TO A PT 150 FT N FROM E&W 1/4 LINE TH W 113 FT TH NWLY TO LT BANK OF ROGUE RIVER ON A LINE WHICH EXT WOULD INT A PT 660 FT E & 630 FT N FROM SW COR OF E 1/2 NW 1/4 TH NELY ALONG SD LT BANK TO A LINE ARING N 67D 30M 00S W FROM BEG THS 67D 30M 00S E 462 FT M/L TO BEG SEC 15 39.10 A. 1982 1612.48 1063 LOT 56 **ROGUE RIVER HIGHLANDS NO.2** 1982 256.13

ROGUE RIVER HIGHLANDS NO.2 1982 256.13 1065 LOT 49 **ROGUE RIVER HIGHLANDS NO.2** 1982 272.53 1066 LOT 48 **ROGUE RIVER HIGHLANDS NO.2** 1982 256.13 LOT 45 **ROGUE RIVER HIGHLANDS NO.2** 1982 256.13 **ROGUE RIVER HIGHLANDS NO.2** 1982 272.53 1069 LOT 42 **ROGUE RIVER HIGHLANDS NO.2** 1982 272.53 **ROGUE RIVER HIGHLANDS** 1982 288.89 **ROGUE RIVER HIGHLANDS** 1982 288.89 1072 LOT 26 **ROGUE RIVER HIGHLANDS** 343.49 1982 1073 LOT 69 **ROGUE RIVER HIGHLANDS NO.2** 1982 256.13 1074 LOT 68 **ROGUE RIVER HIGHLANDS NO.2** 1982 256.13 1075 LOT 67

ROGUE RIVER HIGHLANDS NO.2



TOWNSHIP OF PLAINFIELD TOWN 8 NORTH RANGE 11 WEST

1077 LOT 74

1078 LOT 82

1080 LOT

1082 LOT 2

1083 LOT 1

ROGUE RIVER HIGHLANDS

ROGUE RIVER HIGHLANDS

ROGUE RIVER HIGHLANDS

ROGUE RIVER HIGHLANDS

LINE OF SD PLAT TO BEG

ROGUE RIVER HIGHLANDS

ROGUE RIVER HIGHLANDS

340 FT OF SE 1/4 SW 1/4

A. OF W 1/2 SE 1/4

A. OF W 1/2 SE 1/4

SEC 18 0.70 A.

ISLAND DR RELOCATED

1086 LOT 38

1088

E 70.5 FT

1096 LOT 41

1097 LOT 42

1098 LOT 45

EX W 607 FT

EX S 261 FT

LINE TO BEG

SEC21 1.55 A.

FT OF N 1/2 N 1/2 NE 1/4

1107 LOTS 9 14 15 & 16

108 LOT 3 EX W 41.8 FT

RIVER VIEW HOMESITES

RIVERVIEW HOMESITES

W 573 FT M/L TO BEG

1110 LOTS 46 & 47

1111 LOT 47

1112 LOT 46

116 LOT 25

NW 1/4 NW 1/4

120 NLY 1/2 OF LOT 185

1123 LOT 12 EX N 52 FT

RIVER VIEW HOMESITES

113 LOTS 48 49 & 50

1/4 NE 1/4 EX W 2 A.

SEC 19 3.25 A.

ROGUE RIVER HIGHLANDS NO.2 1982 256.13 ROGUE RIVER HIGHLANDS NO.2 1982 256.13

ROGUE RIVER HIGHLANDS NO.2 1982 256.13 1079 ROGUE RIVER HIGHLANDS PARK NO.1 ROGUE RIVER HIGHLANDS 53.38

> 1982 288.89 1982 534.99 1982 288.89

1084 PART SE 1/4 COM AT A PT ON S LINE OF ROGUE RIVER HIGHLANDS WHICH IS 1022.78 FT S ALONG E SEC

INE & 1318.0 FT W FROM E 174 COF TH S 30D 26M W 900 FT M/L TO CL O ROGUE RIVER RD TH SWLY ALONG SD CL TO A PT 1729.96 FT S & 1631. T W & 346.9 FT S FROM E 1/4 COP H N 346.9 FT TO ELY BANK OF ROGUE RIVER TH NLY ALONG SD RIVER BANK TO S LINE OF ROGUE RIVER HIGHLANDS TH E ALONG S

SEC15 14.14 A. 1982 524.1 1085 ROGUE RIVER HIGHLANDS

ROGUE RIVER HIGHLANDS NO.2 1982 53.38

> 1982 288.89 S 128 FT OF N 259.7 FT OF E

SEC 16 1.00 A. 1982 775.70 1089 E 88 FT OF W 276 FT OF S 15 SEC 18 1.00 A. 1982 E 164 FT OF W 528 FT OF S 15

SEC 18 1.83 A. 1982 581.19 1091 E 88 FT OF W 364 FT OF S 15 . OF W 1/2 SE 1/4 EX S 186.1 FT OF

092 N 286.1 FT OF S 336.1 FT OF W 1/2 OF SE 1/4 EX W 1156 FT & EX THAT

PART LYING E OF W LINE OF PINE SEC 18 0.89 A. 1982 449.22

ROLLING ACRES ESTATES NO.3 1982 183.08 **ROLLING ACRES ESTATES NO.3**

1982 183.08 ROLLING ACRES ESTATES NO.3

ROLLING ACRES ESTATES NO.3

1982 183.08 ROLLING ACRES ESTATES NO.3 1982 183.08

ROLLING ACRES ESTATES NO.3 1982 183.08 **ROLLING ACRES ESTATES NO.3** 183.08

1100 S 200 FT OF W 1/2 NWFRL 1/4 SEC 19 4.67 A. 1982 2133.16 1101 W 1/2 OF N 693 FT OF E 1/2 NW

1102 E 1/2 E 1/2 E 1/2 SE 1/4 NE 1/4 SEC 19 4.01 A. 1982 373.50 1103 E 100 FT OF W 660 FT OF S 40 A. OF SWFRL 1/4 SWFRL 1/4 EX N 600 SEC 19 0.93 A. 1982 1338.59 1104 S 363 FT SW 1/4 SW 1/4 SEC20 11.00 A. 1982 7200.24

1105 PART GOVT LOT 4 COM AT INT OF N LINE OF WEST RIVER DR /100 FT WIDE/ & W SEC LINE TH N ALONG V SEC LINE 260 FT TH E 294.55 FT PAR WITH N LINE SD GOVT LOT 4 TH S 197.34 FT PAR WITH W SEC LINE TO N LINE SD HWY TH WLY ALONG SD N

1106 N 200 FT OF W 165 FT OF E 330 SEC 21 0.76 A. 1981 490.10 1982 1251,52 TOTAL 1741.62

1982 127.15

109 PART SW 1/4 COM AT SW COF OF SEC TH 90D 00M E ALONG S SEC INE 1680.34 FT TH N OD 00M 787.65 TO BEG OF THIS DESC - TH N 86 40M W 125.0 FT TH N 3D 20M E 530 FT

M/L TO WATERS EDGE OF GRAND RIVER TH ELY ALONG SD WATERS EDGE 132 FT M/L TO A LINE BEARING N 3D 20M E FROM BEG TH S 3D 20M SEC 21 1.58 A. 1982

1982 496.76 FOREST RIDGE PARK 1982

ORESTRIDGEPARK 1982 71.61 FOREST RIDGE PARK 1982 581.41 1114 PART OF GOVT LOT 1 COM 409.18 FT S 00D 00M ALONG E SEC LINE & 294.0 FT N 77D 38M 20S W

FROM E 1/4 COB TH S 77D 38M 20S 294.0 FT TO E SEC LINE TH S 00D 00M ALONG E SEC LINE 143.25 FT TH 900 00M W 140.61 FT TH S 30D 12M 00S W TO RT BANK OF GRAND RIVER WWLY ALONG SD RIVER BANK TO A INE BEARING S 21D 01M 20S W FROM BEG TH N 21D 01M 20S E TO BEG SEC 21 2.01 A. 1982

115 LOT 26 ALSO E 1/2 OF LOT 27 FOREST RIDGE PARK 1982 389.58 ORESTRIDGEPARK 1982 635.56 117 LOT 24 & W 1/2 LOT 23 OREST RIDGE PARK 1982 156.92 118 S 144 FT OF W 150 FT OF LOT 73 ALSO W 150 FT OF LOTS 174 & 175

FOREST RIDGE PARK 1982 711.01 FOREST RIDGE PARK 1982 33.95 FOREST RIDGE PARK 1982 692.65 1121 E 330 FT OF W 528 FT OF N 1/2

SEC 22 5.00 A. 1982 1229.63 PEBBLEPLANEPLAT 1982 985.71

TOWNSHIP OF PLAINFIELD TOWN & NORTH RANGE 11 WEST

ROGUE RIVER ROAD PLAT 1962 86.59

ROGUE RIVER ROAD PLAT 1982 945.25 1126 S 100 FT OF N 265 FT OF W 264 FT OF SW 1/4 NW 1/4 SEC22 0.61 A. 1982 1175.70 1127 LOT 16 ROUGE RIVER ACRES 1982 1306.21

1128 LOT 32 OUGERIVERACRES 1982 917.91 1129 LOT 11 EX COM 213 FT W ALONG S LOT LINE FROM SE COR OF D LOT TH E 213 FT TO SE COR O D LOT TH NWLY 115.5 FT TO NE COM

OF SD LOT TH W ALONG N LOT LINE 96 FT TH SELY TO BEG ROUGE RIVER ACRES 1982 467.43 130 LOT 12 BLK 1 1982 16.31 KONKLE'S ADD 1131 LOT 1 BLK 1 1982 409.26 KONKLE'S ADD

132 W 100 FT OF E 743 FT OF N 484 FT OF GOVT LOT 4 SEC22 1.11 A. 1982 1125.67 1133 LOT 23 1982 26.9

INDIAN TRAIL 1134 NE 1/4 NW 1/4 EX W 460 FT OF E 860 FT OF N 350 FT & EX E 400 FT SEC 24 24.19 A. 1982 988.99 1135 THAT PART OF N 1/2 SE 1/4 NE

1/4 LYING ELY OF CL OF CHAUNCEY SEC 24 16.25 A. 1982 1240.59 1136 PT NW 1/4 NW 1/4 COM ON S LINE OF STL US131 297 FT W OF W 1/

LINE TH S TO N LINE OF HOME AVE TH E 132 FT TH N 132 FT TH W 8 F TH N TO SD HWY LINE TH W 124 F SEC 26 0.97 A. 1982 1809.29 1137 E 33 FT OF THAT PART NW 1/4

NW 1/4 LYING S OF STL US131 & N OF HOME AVE EX S 132 FT SEC 26 0.13 A. 1982 28.21 1138 PART NW 1/4 COM AT INT OF E 1/8 LINE & N LINE OF GRAND RIVER DR TH N 100 FT TH E 95 FT TH N 100 FT TH E 37.5 FT TH S 200 FT TH W

132.5 FT TO BEG SEC 26 0.39 A. 1982 934.89 1139 W 1/2 W 1/2 OF LOT 21 EX N 253 FT ALSO E 1/2 W 1/2 OF LOT 21 EX N 150 FT OF W 70 FT ALSO W 1/2 E 1/2 OF LOT 21 EX N 132.5 FT OF E 65 F

LSO E 1/2 E 1/2 OF LOT 21 EX N 132.5 PLAINFIELD ACRES 1982 819.54 1140 W 1/2 SW 1/4 SELY OF EAST

BELT LINE HWY SEC 26 24.40 A. 1982 3017.53 1141 S 160.22 FT OF N 659.24 FT OF W 1/2 SE 1/4

SEC 26 4.85 A. 1982 754.50 1142 LOT 9 ISLEVIEW ACRES 1982 1454.30 1143 PART NW 1/4 COM 229.40 FT 1 OD 06M 30S E ALONG W SEC LINE FROM NW COR OF SEC TH S 84D 48M ALONG CL OF COIT AVE 315.34 FT

TH S 5D 12M W 215.47 FT TO NLY LINE OF ROCKHILL ACRES NO.1 TH N 84D 43M 30S W 295.47 FT TO W SEC LINE. TH N 0D 06M 30S W 215.95 FT TO BEG 1144 W 80 FT OF E 160 FT OF THAT PART OF NW 1/4 LYING BETWEEN

COIT RD & GRAND RIVER 0.26 A. 1145 PART NW 1/4 COM AT NE COR OF LOT 36 OF ROCKHILL ACRES TI W 250 FT TO NW COR OF SD LOT TI N OD 47M E 317.45 FT TH S 75D 26M 564.26 FT TO N&S 1/4 LINE TH S 47M W ALONG N&S 1/4 LINE TO A P E FROM BEG TH W 300 FT TO BEG SEC 27 3.84 A. 1982 169.55

1146 LOT 3 ROCKHILL ACRES 1982 3963.45 1147 PART E 1/2 NE 1/4 COM AT INT ۲ OF E 1/8 LINE & NLY LINE OF PLAIN-FIELD AVE TH NELY ALONG NLY LINE OF SD AVE 266 FT TH N PAR WITH 1/8 LINE 542.50 FT TH S 81D 58M 20 90.0 FT TO BEG OF THIS DESC 81D 58M 20S E 80.0 FT TH S PAR VITH E 1/8 LINE 542.50 FT TO NLY LIN OF SD AVE TH SWLY ALONG NLY LIN F SD AVE 266 FT TO E 1/8 LINE TH N LONG E 1/8 LINE 452.40 FT TH NEL 50.76 FT ALONG A LINE WHICH EX NELY WOULD INT A POINT WHICH I

T NELY ALONG NLY LINE OF SU AVE & 349.13 FT N PAR WITH E 1/8 INE FROM INT OF E 1/8 LINE & NLY INE OF SD AVE TH NLY 187.66 FT TO 148 PART NE 1/4 COM AT CEN OF

EC TH N ALONG N&S 1/4 LINE 1049.7 T TH S 76D 06M E 569.1 FT TH S 18D 3M E 20.23 FT TO BEG OF THIS DESC TH S 18D 03M E 27.87 FT TH S 43D 24M E 100 FT TO NLY LINE OF ST JS131 TH N 46D 36M E ALONG SD HW LINE 261 FT TO SLY LINE OF WABASH DR /66 FT WIDE/ TH NWLY ALONG SLY LINE OF SD DR TO A LINE BEARING N 3D 54M E FROM BEG TH S 13D 54M

V 137.16 FT TO BEG SEC27 0.83 A. 1982 810.39 1149 THAT PART E 1/2 NEFRL 1/4 YING S OF STL US131 EX COM AT INT OF CL OF SD HWY & E 1/8 LINE TH S 567.83 FT TH E AT RT ANGLES 207.5 T TH N 689.52 FT TO CL OF SD HWY 'H SWLY ALONG SD CL TO BEG & EX E 575 FT

SEC 27 29.24 A. 1982 3602.68 1150 PART OF SW 1/4 COM 244.08 FT 90D 00M E ALONG N LINE OF 5 MILE TD /66 FT WIDE/ FROM CL OF N BOUND LANE OF PLAINFIELD AVE & 143.76 FT N 14D 25M E PAR WITH SD CL TH 90D 00M E 80.0 FT TH N 14D 25M E 50.0 FT TH N 54D 21M 56S W 3.12 FT TH S 14D 25M W 100.0 FT TO

SEC27 0.13A. 1982 20.28 151 PT SW 1/4 SEC 21 & PT NW 1/4 SEC 28 COM 145 FT SWLY ALONG CL OF COIT AVE FROM N&S 1/4 LINE IN SEC 28 TH N 704.6 FT TH SWLY PAR SD CL 70 FT TH S 704.6 FT TO SD CL TH NELY ON SD CL 70 FT TO BEG SEC'S 21 & 28 T8N R11W 1.19 A

1982 706.36 1152 PART OF E 1/2 NW 1/4 COM 225 FT N ALONG W 1/8 LINE FROM CL OF COIT AVE TH S ALONG W 1/8 LINE 225 FT TO SD CL TH NELY ALONG SD CL 305 FT TH N 20D 14M W 225 FT TH SWLY TO BEG

SEC28 1.16A. 1982 784.03 1153 PART NW 1/4 COM 334.5 FT N OF SE COR N 3/4 E 1/2 NW 1/4 TH N LONG N&S 1/4 LINE 65 FT TH WLY AT RT ANGLES 225 FT TH S PAR WITH N&S 1/4 LINE 65 FT TH ELY 225 FT TO

SEC28 0.33 A. 1982 618.59 1154 PART NW 1/4 COM 575 FT S ON N&S 1/4 LINE FROM INT OF CLOF CON AVE & N&S 1/4 LINE TH W 300 FT 3 100 FT TH E 300 FT TO N&S 1/4 LINE TH N 100 FT TO BEG

SEC 28 0.69 A. 1982 145.90 1155 W 101.65 FT OF E 301.65 FT OF THAT PART OF LOT 176 LYING N OF COIT AVE ORESTRIDGE PARK 1982 1156 E 100 FT OF W 400 FT OF THAT

PART OF E 3/4 NW 1/4 NE 1/4 LYING S
 D BEG SEC 13
 2862.80 FT S 89D 41M W ALONG E&W 1/4 LINE FROM E 1/4 COR TH S 0D 19M
 TH E 962.54 FT ALONG N SEC LINE TO E 1/8 LINE TH S ALONG E



TOWNSHIP OF PLAINFIELD TOWN 8 NORTH RANGE 11 WEST

AIRE ESTATES NO.4 SEC 28 0.48 A. 1982 1157 LOT 98 NORTHERN AIRE ESTATES NO.4 1982 310.17 1158 LOT 99 NORTHERN AIRE ESTATES NO.4 1962 310.17 1159 LOT 100 **NORTHERN AIRE ESTATES NO.4** 1160 LOT 105 NORTHERN AIRE ESTATES NO.4 1982 370.33 1161 LOT 106 NORTHERN AIRE ESTATES NO.4

1982 340.25 1162 LOT 107 NORTHERN AIRE ESTATES NO.4 1982 340.25 163 LOT 110 NORTHERN AIRE ESTATES NO.4

1982 340.25 164 LOT 120 NORTHERN AIRE ESTATES NO.4 1982 340.25

165 LOT 119 NORTHERN AIRE ESTATES NO.4 1982 340.25 166 LOT 118

NORTHERN AIRE ESTATES NO.4 1982 340.25 167 LOT 117 NORTHERN AIRE ESTATES NO.4

1982 340.25 168 LOT 116 NORTHERN AIRE ESTATES NO.4 1982 340.25

169 LOT 115 NORTHERN AIRE ESTATES NO.4 1982 340.25

1170 LOT 114 NORTHERN AIRE ESTATES NO.4 1982 310.17

171 LOT 113 NORTHERN AIRE ESTATES NO.4 1982 340.25

1172 LOT 112 NORTHERN AIRE ESTATES NO.4 1982 370.33 1173 N 150 FT OF S 600 FT OF W 300

FT OF E 1460 FT OF N 1/2 NE 1/4 EX THAT PART LYING W OF E LINE OF NORTHERN AIRE ESTATES NO.4

SEC28 0.68 A. 1982 45.46 1174 SLY 1/2 OF LOT 185 FOREST RIDGE PARK 1982 1259.89 1175 W 198 FT OF E 623 FT OF THAT PT NE 1/4 NE 1/4 LYING S OF CL OF

COIT AVE EX S 665 FT SEC 28 2.10 A. 1982 659.98 1176 THAT PART OF S 150 FT OF NE 1/4 NE 1/4 LYING E OF E LINE OF BOYD

AVE EX E 425 FT SEC 28 1.46 A. 1982 831.31 1177 N 400.0 FT OF W 1/4 SW 1/4 NE

SEC 28 3.11 A. 1982 45.46

178 LOT 90 NORTHERN AIRE ESTATES NO.4 1982 340.25 1179 LOT 88

NORTHERN AIRE ESTATES NO.4 1982 310.17

180 LOT 86 NORTHERN AIRE ESTATES NO.4 1982

181 LOT 84 **NORTHERN AIRE ESTATES NO.4**

1982 310.17 NORTHERN AIRE ESTATES NO.4

1982 310.17 1183 ELY 31.78 FT OF LOT 62 ALSO PART OF LOT 61 COM AT SELY COR OF LOT 62 OF SD PLAT TH NWLY ALONG ELY LINE OF SD LOT TO NELY COR THEREOF TH NELY ALONG NLY INE OF LOT 61 TO NWLY COR OF LO 60 OF SD PLAT TH S 23D 55M E ALONG WLY LINE OF SD LOT 60 TO A PT 15.0 FT NWLY ALONG WLY LINE OF SD LOT FROM SWLY COR THEREOF TH S 15D 22M W 96,89 FT TH S 66D 05M W 252,13 FT TO W LINE OF SD LOT 61 TH ALONG SD W LINE 69.57 FT TO S LINE OF LOT 63 OF SD PLAT TH E ALONG S LINE OF SD LOT 7.41 FT TH NELY ALONG SLY LINES OF LOTS 63 & 62 TO BEG NORTHERN AIRE ESTATES NO.3

1982 2530.96 1184 LOT 60 EX COM AT SWLY COR OF SD LOT TH N 23D 55M W ALONG WLY LINE OF SD LOT 15.0 FT TH S 77D 23M E 25.0 FT TO SLY LINE OF SD LOT TH SWLY ALONG SLY LOT LINE TO

NORTHERN AIRE ESTATES NO.3 1982 331.38 1185 LOT 42

NORTHERN AIRE ESTATES NO.2 1982 278.01 1186 LOT 121

NORTHERN AIRE ESTATES NO.4 1982 310.17 1187 LOT 122

NORTHERN AIRE ESTATES NO.4 1982 400.43

188 LOT 123 NORTHERN AIRE ESTATES NO.4 1982 400.43

189 LOT 124 NORTHERN AIRE ESTATES NO.4 1982 400.43

190 LOT 125 NORTHERN AIRE ESTATES NO.4 1982 400.43 1191 THAT PART OF SW 1/4 NE 1/4

YING NLY OF NLY LINE OF NORTH ELY LINE OF NORTHERN AIRE EN ERN AIRE ESTATES NO.2 & ELY OF TATES NO.3 & SLY OF SLY LINE OF NORTHERN AIRE ESTATES NO.4 ALSO THAT PART OF W 5 A. OF SE 1/4 NE 1/4 EX S 50 FT & EX THAT PART LYING N OF S LINE OF NORTHERN

AIRE ESTATI	ES NO.4			
SEC 28	4.52 A.	1982	210.90	
1192 S 30 F GRAND RIVE				
		1982	39.02	
1193 LOTS	75 TO 79	INCL		
GRAND RIVE		1982	125.40	
1194 LOTS GRAND RIVE		1082	540.79	
1195 LOT 1		1005	010.10	
GRAND RIVE	RPARK		275.41	
	0E I OT 12			

1196 N 1/2 OF LOT 13 GRAND RIVER PARK 1982 27.81 1197 LOT 32 GRAND RIVER PARK 1982 309.7 1198 S 49 FT OF N 528 FT OF E 120 FT OF W 360 FT OF E 1/2 SW 1/4 NE 1/4 SEC30 0.14A. 1982 345.1

1199 PART SE 1/4 NE 1/4 COM 453.6 FT N & 33 FT E FROM SW COR SE 1/4 NE 1/4 TH N 60 FT TH E 159.67 FT 16D 53M W 62.7 FT TH W 141.5 FT TO BEG

SEC30 0.21 A. 1982 239.27 1200 PART SE 1/4 NE 1/4 COM 453.6 FT N & 174.5 FT E FROM SW COR S 1/4 NE 1/4 TH N 16D 53M E 62.7 FT 1 3 56D 14M E 159.67 FT TO WLY LINE OF W RIVER RD TH S 33D 46M LONG SD RD 60 FT TH N 56D 14M W 141.5 FT TO BEG

SEC 30 0.21 A. 1982 314.08 1201 PART E 1/2 NE 1/4 COM 202.8 NELY ALONG CL WEST RIVER D. FROM E&W 1/4 LINE TH E 484.95 O PENN RR R/W TH NELY ALONG SL R/W 53.45 FT TH W 488.6 FT TO SD C

TOWNSHIP OF PLAINFIELD TOWN & NORTH RANGE 11 WEST

TOWNSHIP OF PLAINFIELD

PERP TO/ FROM ELY LINE OF SD RF R/W TH SWLY PAR WITH ELY LINE OF

SD RR R/W 381.43 FT TO A LINE BEAR

1232 LOTS 6 7 & S 1/2 LOT 5

1233 LOTS 8 & 9

1236 LOTS 14 & 15

237 LOT 37

1234 LOT 17

FILKINS PLAT

W H RUDY'S RIVER FRONT PLAT

W H RUDY'S RIVER FRONT PLAT

1235 PART NE 1/4 SE 1/4 COM AT NE COR LOT 16 BONESTEEL'S COIT

ROAD PLAT THW 158.5 FT TO NW COP

OT 14 SD ADD TH S 30 FT TH W 114.35

TO COIT AVE TH NELY ALONG S

AVE 202 FT TO S LINE LOT 30 W H RUDY'S COIT ROAD PLAT TH E 189.4

T TO SE COR SD LOT TH S 153.6 FT

BONESTEEL'S COIT ROAD PLAT

CANRIGHT'S RIVERVIEW PLAT

SEC 31 0.88 A 1982 568.71

238 COM ON ELY BANK OF GRAND

RIVER 273 FT SLY FROM SW COR LOT NO.28 CANRIGHT'S RIVERVIEW PLAT

TH SLY ALONG RIVER BANK 39 FT TH

87D 51M E 605.34 FT TH N 23D 59M

42 FT TH N 87D 51M W 618.91 FT TO

SEC 31 0.55 A. 1982 474.66 1239 COM ON ELY BANK OF GRAND

RIVER 390 FT SLY FROM SW COR LOT

28 CANRIGHT'S RIVERVIEW PLAT TI

SLY ALONG RIVER BANK 39 FT TH S

7D 51M E 564.63 FT TH N 23D 59M

2 FT TH N 87D 51M W 578.20 FT TO

SEC 31 0.51 A. 1982 118.34 1240 COM ON W LINE BRIGGS BLVD

861.85 FT NELY ALONG SD HWY FROM

LINE OF SEC TH N 87D 51M W 677.6

T TH N 23D 59M E 59.1 FT TH S 87D

51M E 697.36 FT TH SWLY ALONG HWY

1241 PART SE 1/4 COM ON ELY BANK

OF GRAND RIVER 546 FT SLY FROM

SW COR OF LOT 28 OF CANRIGHTS

RIVERVIEW PLAT TH SLY ALONG SE

RIVER BANK 78 FT TH S 87D 51M I

SEC 31 T8N R11W 0.92 A.

87D 51M W 523.9 FT TO BEG

150 FT TO BEG

1244 LOT 6

1245 LOT 2

1248 LOT 1

LEVEL ACRES

1247 LOT 16

FIELD PARK

COLONIAL PARK

COLONIAL PARK

PLAINFIELD PARK

1222.6 FT TO BEG

SEC 32 0.60 A.

TO BEG EX E 66 FT

SEC 32 2.49 A.

252 LOT 30

PURCHASEPLAT

PURCHASE PLAT

FIELD PARK EX S 700 FT

SEC 32 2.13 A.

SEC 31 0.31 A.

LOT NLY 58.3 FT TO BEG

CANRIGHT'S RIVERVIEW PLAT

496.76 FT TH N 23D 59M E 84 FT TH N

1242 PART SE 1/4 COM 361 FT W ALONG N LINE OF CANRIGHT ST /40

T WIDE/ TH W ALONG N LINE OF SD

ST 90 FT TH N 150 FT TH E 90 FT TH

1243 PART LOT 4 COM AT NW COR SD LOT E 120 FT S 54.6 FT TO S LINE

SD LOT W 143.8 FT TO SW COR SD

1248 W 135 FT OF E 405 FT OF THAT

PART E 1/2 SW 1/4 LYING N OF PLAIN-

1249 S 175 FT OF W 250 FT OF E

545.57 FT OF THAT PART E 1/2 SW 1/4

1250 N 175 FT OF S 350 FT OF W

277.57 FT OF E 545.57 FT OF THAT

PART E 1/2 SW 1/4 LYING N OF PLAIN-

1253 LOT 60 ALSO S 1/2 OF LOT 59

254 E 600 FT OF FOL DESC - PART

OF SE 1/4 COM 1250 FT N FROM NW

COR OF ARCADIA TH N 180 FT TH E

221.46 FT TH S 180 FT TH W 1222.6

1255 W 144 FT OF E 810 FT OF FOL

DESC - PART SE 1/4 COM 1250 FT N

FROM NW COR OF ARCADIA TH N 180

1256 PART SE 1/4 COM 143 FT NELY

LONG W LINE OF STL US131 /100

VIDE/ FROM A PT WHICH IS 16.4 FT

PLAT TH SWLY ALONG SD HWY LIN

120 FT TH NWLY 100 FT TO A I

LINE OF SD PLAT TH NELY 86 FT

H ELY 116.2 FT TO BEG

1259 LOTS 172 & 173

1257 LOT 44

1258 LOT 224

HILLS & DALES

HILLS & DALES

RCADIA

WHICH IS 29 FT DIST NLY FROM

PT BEING 116.2 FT WLY FROM BEG

SEC 32 0.23 A 1982 1246.91

1260 PART NE 1/4 COM 121.99 FT W

FROM NW COR OF LOT 71 OF NORTH

GATE TH E 121.99 FT TH S ALONG W

INE OF SD LOT 126.26 FT TH W PER

TO W LINE OF SD LOT 100 FT TH

PAR WITH W LINE OF SD LOT 206.2

FT TO NWLY LINE OF PLAINFIELD AV

100 FT WIDE/ TH SWLY ALONG NWI

INE OF SDAVE 25,78 FT TO A PT 128.

E FROM /MEAS PERP TO/ EXT

LINE OF SD PLAT TH N 345.94 FT PAR

SEC 33 0.47 A. 1982 690.7

WITH W LINE OF SD LOT 71 TO BEG

1261 PART OF LOT 70 COM ON SEL

SE COR OF SD LOT TH N 5D 45M 30

V 146.35 FT TH N 89D 57M W TO

SW COR OF SD LOT TH N 58D 28M I

I SO PART OF NE 1/4 COM AT SW

COB OF SD LOT 70 TH N 2D 54M W

LONG W LINE OF SD LOT 165.3 I

TH N 89D 57M W TO E LINE

MIRAMAR AVE /60 FT WIDE / TH SL

47.12 FT ALONG SD E LINE ON

92.93 FT RAD CURVE TO LT /LONG

CHORD WHICH BEARS S OD 47M 305

V 243.05 FT/ TO NLY LINE OF PLAI

28M E ALONG SD NLY LINE 127.0 F

1262 PART SE 1/4 OF SEC 32 & PART

SW 1/4 OF SEC 33 COM AT INT O

INE OF SEC 32 TH NELY ALONG

ORMER CL OF PLAINFIELD AVE & S

743.8 FT TH SELY PERP TO SD C

O ELY LINE OF PLAINFIELD AVE /100

WIDE/ TH SWLY ALONG SD EI

TH N 2D 54M W 11.50 FT TO BEG

IELD AVE /100 FT WIDE/ TH N 58D

LOT LINE TH S 2D 54M E 165.3 F

7.02 FT TO BEG

ORTHGATE

OT LINE 100.0 FT S 58D 28M W FROM

1D 02M E FROM NE COR OF ARCADI/

TH E 1221.46 FT TH S 180 FT TH W

SEC 32 1.11 A. 1982 924.90

LYING N OF PLAINFIELD PARK

SEC 32 T8N R11W 1.01 A.

1982 1479.34

1982 945.06

1982 869.28

1982 1518.06

1982 1444.56

1982 1288.10

1981 1962.75

TOTAL

1982 1845.46

1982 304.8

1982 402.04

1982 129.4

1982 1379.62

1982 798.34

1982 1496.12

1982

3808.21

SEC 31 0.85 A. 1982 999.23

68.4 FT TO BEG

NG S 64D E FROM BEG TH N 64D W

SEC31 1.47A. 1982 577.42

1982 388.66

1982 1038.24

1982 1058.07

TOWN 8 NORTH RANGE 11 WEST

1202 PART OF GOVT LOT NO.1 PART W 1/2 SE 1/4 COM 159.45 FT ALONG E&W 1/4 LINE & 622 FT S 29 56M W ALONG ELY LINE OF WEST RIVER DR FROM NW COR OF GOVT LOT NO.1 TH S 63D 56M E 302.43 FT TO WLY LINE OF M.N. RR R/W /100 FT WIDE/ TH S 34D 04M W ALONG SD RR R/W 126.3 FT TH N 63D 56M W 292.19 FT TO ELY LINE OF SD DR TH NELY

125 FT TO BEG SEC 30 0.90 A. 1982 811. 1203 PART OF GOVT LOT NO.1 PART W 1/2 SE 1/4 COM 159.45 FT ALONG E&W 1/4 LINE & 747 FT S 29 56M W ALONG ELY LINE OF WEST RIVER DR FROM NW COR OF GOVT LOT NO.1 TH S 63D 56M E 292.19 FT TO ELY LINE OF M.N. RR R/W /100 FT WIDE/ TH S 34D 04M W ALONG SD RR R/W 413.4 FT TH N 64D 51M W 240 FT W/L TO ELY LINE OF SD DR TH NELY

SEC 30 2.45 A. 1982 955.98

1204 PART SE 1/4 COM AT NE COR

OF WEST RIVER DR /100 FT WIDE/ 8

BRIGADOR TRAIL /66 FT WIDE/ TH S

61D 19M E ALONG NLY LINE OF AB-

RIGADOR TRAIL 181.10 FT TO WLY

LINE OF PENN RR R/W /100 FT WIDE

TH N 29D 03M E ALONG SD R/W LINE

191.10 FT TH N 64D 51M W 187.31 FT

M/L TO ELY LINE OF SD DR TH SWLY

ALONG ELY LINE OF SD DR 179.55 FT

1205 LOT 5 ALSO N 1/2 OF LOT 6

1982 338.89

56.15

33.42

44.65

1982

1982

1982

1982

1982

1982 321.56

1982 310.03

1982 518.16

1982 384.61

1982 284.59

1982 955.30

1982 1081.68

1982 33.95

1982 536.23

1982 183.08

350.96

INE 123 FT

SEC 30 0.74 A.

1206 LOTS 135 136 & 137

GRAND RIVER PARK NO.2

GRAND RIVER PARK NO.1

1211 LOTS 18 TO 22 INCL

BAILEY PARK 1982 491.75 1215 SWLY 11 FT OF LOT 39 ALSO

1218 LOTS 58 59 60 & 61 EX SLY 14

1220 48 FT OF EVEN WIDTH OFF

SELY SIDE OF FOL DESC - COM 92 FT

FROM MOST SLY COR SD LOT TH

MOST WLY COR SD LOT TH E ON N

LOT LINE 147.5 FT TH SWLY 122 FT TO

BEG ALSO S 1/2 OF THAT PART OF

RODGERS & MC DONALD'S ADD

RODGERS & MCDONALD'S ADD

RODGERS & MCDONALD'S ADD

THERETO ON ON THE N

1222 LOTS 41 & N 1/2 42

SEC31 0.05 A.

20 FT M/L TO BEG

SEC 31 0.28 A.

AC ALLEY ADJ THERETO ON THE N

1221 LOT 40 ALSO S 1/2 OF THAT

PART OF VACATED ALLEY ADJ

1223 PART SW 1/4 COM 512.3 FT N

21D 15M E ALONG WLY LINE OF PENN

RR R/W FROM NLY LINE OF C C COM

STOCK'S DIAMOND PLAT TH N 54D W

RIVER DR /50 FT WIDE/ TH NELY 144

FT M/L ALONG ELY LINE OF SD DR TO

LY LINE OF LAMOREAUX BLVD /66

T WIDE/ EXT SELY TH SELY 8 FT M/L

LONG EXT SELY LINE OF SD BLVD

O WLY LINE OF SD RR R/W TH S 21D

15M W ALONG SD RR R/W 148 FT M/L

1224 PART SW 1/4 COM 156.9 FT N

1D 15M E ALONG WLY LINE OF PENN

AR R/W FROM NLY LINE OF C C COM-

STOCK'S DIAMOND PLAT TH S 21D

5M W ALONG SD RR R/W 82.9 FT TH

WEST RIVER DR /50 FT WIDE/ AT A PT

86 FT NELY ALONG SD ELY LINE FROM

ILY LINE OF SD PLAT TH NELY ALONG

ELY LINE OF SD DR 97.9 FT TH SELY

225 LOTS 11 TO 18 INCL ALSO PART

OF LOT 9 & PART OF VACATED POR-

TION OF PRIVATE CT DESC AS - COM

35.06 FT SELY ALONG SWLY LINE OF

ELY ALONG SWLY LINE OF LOT 9 &

7.72 FT PAR WITH ELY LINE OF LOT

TO EXT SLY LINE OF LOT 18 TH SELY

IELY 59.2 FT ALONG WLY LINE OF

OTS 18 17 & 16 TH SWLY TO BEG

LSO LOTS 19 & 20 ALSO THAT PART

OF PRIVATE CT COM AT NW COR OF

OT 20 TH WLY ALONG EXT NLY LINE

OF SD LOT 24 FT TH SLY PARL WITH

WLY LINE OF SD LOT TO HWY TH SLY

LONG HWY LINE TO SWLY COR OF

SD LOT TH NLY ALONG WLY LOT LINE

1226 LOTS 4 TO 10 INCL ALSO LOTS

1229 PART SW 1/4 COM AT INT OF SLY LINE OF LAMOREAUX DR /30 FT

WIDE/ & ELY LINE OF PENN RR R/W

TH SELY ALONG SLY LINE OF SD DR

150 FT TH SWLY PAR WITH SD RR R/W

TO CLOF MILL CREEK TH WLY ALONG

1230 PART OF GOVT LOT 4 COM

525.63 FT NELY ALONG ELY LINE OF

PENN BR R/W FROM NLY LINE OF

NELY ALONG SD R/W LINE 125 FT TH

S 64D E 183 FT TH SWLY PAR WITH

SD R/W LINE 125 FT TH N 64D W 183

1231 PART GOVT LOT 4 & PART NW

1/4 COM 525.63 FT NELY ALONG ELY

INE OF PENN RR R/W & 183 FT S 64D

50 FT WIDE/ TH NELY PAR WITH SD

RR R/W 125 FT TH N 64D W 183 FT TO

ELY LINE OF SD RR R/W TH NELY

ALONG SD RR R/W TO CL OF MILL

CREEK TH ELY ALONG CL OF SD

FROM NLY LINE OF MILLCREEK AVE

SEC31 0.52 A. 1982 2185.94

MILLCREEK AVE /50 FT WIDE/

TO SD RR R/W TH NELY ALONG

C C COMSTOCK'S DIAMOND PLAT

STOWELL'S EAST TERRACE

1227 LOTS 53 54 55 & 56

1228 LOTS 39 TO 52 INC

SD RR R/W TO BEG

O BEG

SEC 31 - 1.24 A.

STOWELL'S EAST TERRACE

STOWELL'S EAST TERRACE

29 TO 35 INCL

4.0 FT TO SW COR OF LOT 18 TH

D SWLY LINE EXT 30 FT TH NELY

9 FROM SW COR OF LOT 9 TH

NWLY 150 FT M/L TO ELY LINE O

1982

1982 2471.34

1982 2426.36

1982 2850.91

1982 1456,16

1982 2514.33

1982 3811.

FT M/L TO ELY LINE OF WEST

NWLY ALONG SWLY LINE OF LOT 3

1219 LOT 48 EX SWLY 272 FT PURCHASE PLAT NO.2

1208 LOTS 50 & 51

GRAND RIVER PARK

ROYAL ELM PARK

1207 LOT 102

1209 LOT 14

1210 LOT 15

BAILEY PARK

1213 LOT 20

BAILEY PARK

1214 LOT 37

BAILEY PARK

BAILEYPARK

BAILEY PARK

BAILEY PARK

O WASH TA NONG

O WASH TA NONG

ROYAL ELM PARK

1212 LOTS 18 & 19

1216 LOTS 12 & 13

FT OF SD LOT 61

1217 LOTS 67 68 & 69

-					
Acres Years for Which Delinquent	Totals of Taxes, Interest and Charges Due in Said Years Dollars Cents	Sale No. Description or Parcel Sec. or Bik. Acres Years for Which Delinquent	Totals of Taxes, interest and Charges Due in Said Years Dollars Cents	Sale No. Description or Parcel Sec. or Bik. Acres Years for Which Delinquent	Totals of Taxes, Interest and Charges Due in Said Years Dollars Cents

TOWNSHIP OF SOLON

TOWNSHIP OF PLAINFIELD TOWN 8 NORTH RANGE 11 WEST

SWLY ALONG SD ELY LINE 90.0 FT TH

S 56D 13M 10S E 250.0 FT TH N 38D 16M 40S E 90.23 FT TH N 56D 14M 20S

ALSO PART SW 1/4 COM 74.15 FT N

OD 30M E ALONG E LINE OF ORCHARD

PLAT FROM SE COR OF SD PLAT TH

S 0D 30M W 74.15 FT TH S 59D 16M W

PLAT TH S OD 30M W 62.77 FT TH S

88D 55M E 421.1 FT TH N OD 05M E TO

LINE BEARING N 59D 16M E FROM

BEG TH S 59D 16M W PAR WITH PLAIN-

SEC 33 2.41 A. 1982 629.84

UBURBAN SHORES 1982 1226.46

SUBURBAN SHORES 1982 1432.40

1267 PART SW 1/4 COM 1837.0 FT M

89D 37M 40S W ALONG S SEC LINE

FROM S 1/4 COR OF SEC SD PT BEING ALSO 518 FT W FROM SE COR OF W

1/2 SW 1/4 TH N 89D 37M 40S W ALONG

SEC LINE 205.0 FT TH N 1D 30M 10

W 265.0 FT TH N 23D 23M 10S W 135.0 FT TH N 39D 59M 20S E TO SHORE

LINE OF DEAN LAKE TH ELY ALONG SHORE LINE OF SD LAKE TO A LINE

BEARING N 2D 05M 20S E FROM BEG

H S 2D 05M 20S W 326 FT M/L TO BEG

SEC 34 2.12 A. 1982 629.03 1268 S 33 FT OF W 3/4 E 1/2 SW 1/4

ALSO PART SW 1/4 COM 1837.0 FT I

9D 37M 40S W ALONG S SEC LINE

FROM S 1/4 COR OF SEC TH N 2D 05M 20S W 326 FT M/L TO SHORE LINE OF

DEAN LAKE TH NLY & ELY ALONG SU

HORE LINE TO W 1/8 LINE TH

LONG W 1/8 LINE TO S SEC LINE TI

1269 PART SE 1/4 COM AT NW COR OF LOT 14 OF SUMMIT VIEW PLAT

NO.2 TH S 89D 54M E 130.0 FT TO NE

COR OF SD LOT 14 TH N 0D 06M

58.21 FT TH S 89D 54M E 366.0 FT T

NE COR OF LOT 16 OF SD PLAT TH M

83D 34M E 329.23 FT TO E LINE OF W

0 A. OF E 1/2 SE 1/4 AT A PT 1331.7

FT N OD 03M W FROM SE COR OF SE

10 A. TH N TO NE COR OF SD 10 A. TH

270 LOT 5 EX S 100 FT & EX W 100

T N 89D 54M 45S W & 1575.0 FT N 00D

OM & 130.0 FT N 44D 00M W FROM 5

/4 COR TH N 59D 20M E TO A P

899.04 FT N 00D 08M 30S E ALONG

FROM S 1/4 COR TH N 7D 50M W

9.40 FT TH NWLY 169.09 FT ALONG

175 FT RAD CURVE TO LT /LONG

62.59 FT / TH S 53D 38M 30S W 760.46

TO A LINE BEARING N 44D 00M W

1982 376.34

CHORD BEARS N 35D 30M 45S V

FROM BEG TH S 44D 00M E TO BEG

1272 PART E 1/2 SW 1/4 COM 417.0

FT N 89D 54M 45S W ALONG S SEC

LINE & 520.09 FT N 0D 00M FROM \$

1/4 COR TH 90D 00M W 121.61 FT TH

CURVE TO RT /LONG CHORD BEARS

WLY 178.02 FT ON A 170.0 FT RAD

N 60D 00M W 170.0 FT/ TH N 30D 00M

W 135.24 FT TH N 19D 00M W 226.53

T TH N 3D 00M W 615.60 FT TH N 660

00M E 451.09 FT TH S 44D 00M E 43.67

SEC 35 10.09 A. 1982 2491.65

T TH S OD 00M 1183.13 FT TO BEG

1273 PART SW 1/4 COM AT S 1/4 COR

TH N 89D 54M 45S W ALONG S SEC

LINE 1318.83 FT TO SW COR OF E 1/2

SW 1/4 TH N 00D 01M 21S W ALONG

W 1/8 LINE 765.0 FT TO BEG OF THIS

DESC - TH N 00D 01M 21S W ALONG

W 1/8 LINE 1871.78 FT TO NW COR OF

1/2 SW 1/4 TH S 44D 00M E 934.11

T TH 90D 00M W 324.68 FT TH S 710

50M W 338.85 FT TO A PT 2 FT E FROM

N 1/8 LINE TH S 00D 01M 21S E PAF

WITH W 1/8 LINE 646,49 FT TH 90D 00M

475.55 FT TH S 3D 00M E 278.0 FT

1274 PART OF S 1/2 OF SEC COM AT

654.90 FT TH NELY 241.29 FT ALONG

A 350.0 FT RAD CURVE TO RT /LONG

CHORD BEARS N 19D 45M E 236.54

FT/ TH N 39D 30M E 152.94 FT TH 90D

00M E 777.54 FT TO E LINE OF W 1/2

V 1/2 SE 1/4 TH S OD 04M 57S V

LONG SD E LINE 996.0 FT TO S SEC

LINE TH 90D 00M W ALONG S SEC LINE

1275 THAT PART OF S 1/2 SE 1/4 SE

1/4 LYING E OF A LINE EXT SELY FROM

1/4 COR TH N 89D 54M 45S W ALONG

SEC LINE 293.0 FT TH N OD OOM

N 550.47 FT TO BEG

560.32 FT TO BEG

RIVER DF

SEC 35 21.33 A.

SEC 35 10.90 A.

'H S 19D 00M E 179.83 FT TH 90D 00M

1982

SEC 35 T8N R11W 2.85 A.

N&S 1/4 LINE & 250.68 FT N 59D 20M

JMMIT VIEW PLAT 1982

SEC 34 25.52 A. 1982 1701.03

PART S 1/2 OF SEC COM 293.0

V TO NW COR OF E 1/2 W 1/2 SE 1/4

H S TO BEG

T OF REMAINDER

SEC 34 11.85 A. 1982 1989.30

WALONG S SEC LINE 518 FT TO BEG

1266 LOT 36 & S 1/2 OF LOT 37

50 FT TO SW COR OF LOT 12 OF SD

1982 4855.78

1982 1047.39

W 252.45 FT TO BEG

263 LOTS 11 & 12

IELD AVE TO BEG

LOT 284

1265 LOTS 28 29 30 & 31

ORLANDO PARK

ORCHARD PLAT

SEC 32 & 33 0.51 A.

1288 THAT PART OF S 495 FT OF SW 1/4 SE 1/4 LYING WLY OF CL OF 20 MILE RD SEC 11 7.38 A. 1982 865.61 1289 N 217 FT OF W 302 FT OF NW 1/4 SW 1/4 SEC 13 1.50 A. 1982 617.61 1290 E 200 FT OF S 660 FT OF SE 1/4 NW 1/4 ALSO W 130 FT OF S 660 FT OF SW 1/4 NE 1/4 SEC 14 5.00 A. 1982 1607.59 1291 S 264 FT OF E 165 FT OF W 495

SEC 14 T10N R11W 1.00 A.

1292 N 247.5 FT OF W 264 FT OF S 1/2 NW 1/4 SEC 15 1.50 A. 1982 1293 SE 1/4 NE 1/4 EX N 660 FT OF E 330 F F & EX S 462 FT SEC 15 21.00 A. 1982 329.52 1294 S 331 FT OF N 662 FT OF NW 1/4 SW 1/4 SEC 15 10.03 A. 1982 1295 E 1/2 SW 1/4 SEC 16 80.00 A. 1982 1020.93 296 E 165 FT OF N 99 FT OF S 297 OF SE 1/4 SEC 16 0.37 A. 1982 1297 W 1/2 SE 1/4 EX S 350 FT OF W SEC16 72.83 A. 1982 1104.74 1298 E 1/2 SW 1/4 EX S 1055 FT OF SEC 17 64.02 A. 1982 1102.92 1299 SW 1/4 SE 1/4 SEC 17 40.00 A. 1982 611.98 300 E 1/2 SE 1/4 EX N 210 FT OF S 545 FT OF E 150 FT 1301 S10A. OFN 3/4 NE 1/4 NE 1/4 SEC 18 T10N R11W 10.00 A. 1982 1079.53 1302 S 1/2 S 1/2 NE 1/4 NE 1/4

1982 904.18 TOTAL

1304 W 1/2 E 1/2 NW 1/4 EX E 122 FT **OF N 290 FT** SEC 20 39.19 A. 1305 N 123.75 FT OF S 495 FT OF E 264 FT OF SE 1/4 NW 1/4 SEC20 0.75 A. 1982 306 NW 1/4 NE 1/4 SEC 20 40.00 A. 1982 4656.26 1307 E 1/2 NE 1/4 EX N 309 FT OF E SEC 20 77.63 A. 1982 1497.58 1308 SW 1/4 SW 1/4 EX W 30 A. ALSO N 1/2 W 1/2 SE 1/4 SW 1/4 SEC 20 20.00 A. 1982 491.90 1309 N 260 FT OF W 265 FT OF NW 1/4 OF SE 1/4 SEC20 1.58 A. 1982 1288.07 1310 W 331 FT OF E 1018 FT OF S 1/2 SE 1/4 SEC 21 10.03 A. 1982 1311 NW 1/4 NE 1/4 NE 1/4 SEC 22 10.00 A. 1982 1796.16 1312 N 740 FT OF W 300 FT OF NW 1/4 NE 1/4 SEC 22 5 10 A 1982 1130.94 1313 N 278 FT OF E 125 FT OF W 526 OF W 1/2 NW 1/4 SW 1/4 SEC 22 0.80 A. 1982 303 34 1314 W 1/2 NW 1/4 SW 1/4 EX N 378 T OF W 236 FT & EX N 278 FT OF REMAINDER SEC 22 15.24 A. 1982 811.40 1315 S 165 FT OF N 330 FT OF W 1320 OF N 1/2 NW 1/4 1982 1366.63 SEC 23 5.00 A. 1316 N 1/2 NE 1/4 EX S 787 FT & EX 1320 FT OF REMAINDER ALSO N 87 T OF S 787 FT OF N 1/2 NE 1/4 EX E SEC 23 19 89 A 1982 324 29 1317 PART NW 1/4 COM 656.68 FT ALONG W SEC LINE FROM NW COP OF SEC TH S ALONG W SEC LINE 165.0 T TH E PERP TO W SEC LINE 264.0 T TH N PAR WITH W SEC LINE 165.0 T TH W 264.0 FT TO BEG SEC 24 1.00 A. 1982 988 58 1318 NE 1/4 NE 1/4 EX S 160 FT OF E 50 FT & EX N 416 FT OF W 710 FT SEC 26 33.09 A 1982 1083.79 1319 S5A. OFW 3/4 NW 1/4 NW 1/4 SEC 27 5.00 A. 1982 320 SE 1/4 NE 1/4 EX S 330 FT OF 660 FT SEC 27 35.00 A 1321 S 330 FT OF W 396 FT OF E 660 OF SE 1/4 NE 1/4 SEC 27 3.00 A. 1982 458.39 1322 S 440 FT OF W 990 FT OF NW 1/4 SW 1/4 EX S 220 FT OF W 220 FT SEC 27 8.89 A. 1982 879.51 1323 S 220 FT OF W 220 FT OF NW /4 SW 1/4 SEC27 1.11 A. 1324 W 462.5 FT OF E 627.5 FT OF NE 1/4 SE 1/4 EX N 264 FT OF E 412.5 SEC 27 11.52 A. 1325 S 208.71 FT OF W 208.71 FT OF W 1/2 SE 1/4 NW 1/4 SEC 28 1.00 A. 1982 1326 E 293.5 FT OF N 148.5 FT OF S 478.5 FT NE 1/4 NE 1/4 1982 SEC 28 0.98 A. 1327 E 264 FT OF S 825 FT OF SW 1/4 NE 1/4 SEC 28 5.00 A. 1982 328 SW 1/4 NE 1/4 EX W 528 FT & EX S 825 FT OF E 264 FT SEC 28 19.00 A. 1982 988.42 1329 SW 1/4 SW 1/4 SEC 28 40.00 Å. 1982 1330 E 132 FT OF N 330 FT OF NW 1/4 SE 1/4 SEC 28 1.00 A. 1982 1366.63 1331 E 264 FT OF SE 1/4 SE 1/4 EX S 155 FT SEC 28 1.00 A. 1332 SW 1/4 SE 1/4 EX E 862.15 FT & EX S 200 FT OF W 100 FT SEC 28 13.41 A. 1982 811.40 1333 S 264 FT OF E 165 FT OF W 214.5 FT OF NW 1/4 SEC 29 1.00 A 1334 N 274 FT OF W 795 FT OF E 1/2 NE 1/4 SEC 29 5.00 A. 1982 839.89 1335 E 5 A. OF SW 1/4 SE 1/4 1/4 SE 1/4 SEC 29 0.52 A. 1982 T OF N 1/2 SW 1/4 NW 1/4 SEC30 1.13A. 1982 1/4 SW 1/4 SEC 30 4.00 A. SEC 30 3.02 A. 264 FT OF NW 1/4 SEC 31 0 54 A 1342 W 5 A. OF E 15 A. OF N 20 A. OF

OWN 10 NORTH RANGE 11 WEST 1343 S 100 FT OF N 300 FT OF SW 1/4 NE 1/4 EX W 585 FT & EX E 594 FT SEC 31 0.32 A. 1982 1079.5 1344 SW 1/4 NE 1/4 EX S 660 FT & EX N 600 FT & EX W 585 FT & EX E 594 FT SEC 31 0.20 A. 1982 381.90 5 E 594 FT OF SW 1/4 NE 1/4 EX S 445.5 FT OF E 198 FT SEC 31 15.98 A. 1982 413.28 346 LOT 27

OLIN LAKES PARK 1982 319.76 1347 LOT 28 **DLINLAKESPARK** 1982 319.76 348 LOT 29 EX E 90 FT 1982 **OLIN LAKES PARK**

1349 LOTS 62 & 63 ALSO E 10 FT OF W 45 FT OF LOTS 60 & 61 OLIN LAKES PARK 198 1982 1350 PART SW 1/4 COM AT SE COR OF LOT 28 OF OLIN LAKES PARK TH

ALONG S LINE OF SD LOT EXT E TO LONG SD CL TO W SEC LINE TH S SEC 32 0.01 A. 1982 16.6 THAT PART OF S 330 FT OF SE

1/4 SE 1/4 LYING ELY OF WATERS EDGE OF LIME LAKE 1982 1240.9 SEC 32 9.89 A.

1352 PART SE 1/4 COM 200 FT W OI IE COR OF W 1/2 SW 1/4 SE 1/4 TH W 0 FT TH S 200 FT TH E TO WATERS DGE OF LIME LAKE TH ELY ALONG D WATERS EDGE TO A PT S OF BEG N TO BEG SEC 32 0.28 A. 1982 1366.63

353 S 60 A. OF W 1/2 NE 1/4 ALSO S 50 A. OF E 1/2 NE 1/4 SEC 33 110.00 A. 1982 1392.82 1354 E 1/2 W 1/2 W 1/2 SW 1/4

SEC 33 20.00 A. 1982 287.62 1355 W 1/2 E 1/2 SW 1/4 SEC 33 40.00 A. 1982 476.19 1356 N 3/4 E 1/2 W 1/2 SW 1/4

SEC 33 30.00 A. 1982 355.71 1357 PART SE 1/4 COM ON W LINE OF ALGOMA AVE /66 FT WIDE/ 441 F S FROM S LINE OF FORMER GT RR R/W 100 FT WIDE/ TH S 126 FT TH W 200 FT TH N 126 FT TH E 200 FT TO

SEC 33 0.58 A. 1982 329.52 1358 THAT PART OF S 1/2 N 1/2 SE 1/4 LYING WLY OF WLY LINE OF EDGERTON RD /120 FT WIDE/

SEC 35 0.81 A. 1982 26.25 1359 S 220 FT OF E 450 FT OF S 1/2 N 1/2 SE 1/4 SEC 35 2.27 A. 1982 1460.92 1360 S 495 FT OF W 264 FT OF SE

1/4 SW 1/4 SEC 36 3.00 A. 1982 1256.64 1 PART OF SW 1/4 SE 1/4 COM AT

INT OF E LINE OF PENN RR R/W /100 T WIDE/ & S SEC LINE TH E 150 F TH NLY TO A PT 412.5 FT N FROM S SEC LINE & 107 FT E FROM SD R/W LINE TH W 107 FT TO SD R/W LINE TH SWLY ALONG SD R/W LINE TO BEG SEC 36 1.18 A. 1982 439.53

TOWN 9 NORTH RANGE 12 WEST

1362 PART NEFRL 1/4 COM AT INT OF E 1/8 LINE & N SEC LINE TH S ALONG E 1/8 LINE 795.76 FT TH W PAP WITH N 1/8 LINE 795.77 FT TO CL OF LONG LAKE DR TH NELY ALONG SD TO N SEC LINE TH E TO BEG EX OM 300.0 FT W ALONG N SEC LINE FROM E 1/8 LINE TH S PAR WITH E 1/8 LINE 438.50 FT TH W PAR WITH N 1/8 INE 128.79 FT TO A PT 266.0 FT E PAF WITH N 1/8 LINE FROM CL OF LONG LAKE DR TH SWLY PAR WITH CL OF SD DR 150.0 FT TH W PAR WITH N 1/8 INE 266.0 FT TO CL OF SD DR TH NELY ALONG SD CL TO N SEC LINE TH E TO BEG

SEC1 8.17A. 1982 740.84 1363 E 198 FT NE 1/4 SW 1/4 N OF HW SEC 1 9N R12W 0.67 A.

1982 226.56 1364 W 330 FT OF E 2/5 OF W 5/8 S 1/2 NW 1/4

10.00 A. 1982 2037.67 SEC 2 1365 S 300 FT OF W 290.4 FT OF NW 1/4 SE 1/4 SEC2 2.00 A. 1982 325.6

1366 E 160 FT OF N 160 FT OF NW 1/4 SE 1/4 SEC3 0.58 A. 1982 941.15 THAT PART OF NE 1/4 SE 1/4 1367

YING W OF WLY LINE OF BALL CREEK RD RELOCATED /100 FT WIDE EX S 200 FT & EX N 325 FT SEC3 14.28 A. 1982 291.52 368 N 330 FT OF W 198 FT OF S 1/2

SW 1/4 NW 1/4 1982 1744.00 SEC4 1.50 A. 1369 S 1/2 SW 1/4 NW 1/4 EX N 330 OF W 198 FT

SEC4 18.50 A. 1982 338.06 1370 N 33.5 A. OF WFRL 1/2 SWFRL SEC 6 33.50 A.

1371 PT SW 1/4 COM 1009 FT S OF NW COR E 1/2 SW 1/4 TH S TO S LINE OF SEC TH E 698.3 FT TO CL CHASE DRAIN TH N 1D 52M E 199.8 FT TH N 45D 19M E 252.32 FT TH N 12D 39M 123.52 FT TH N 0D 54M W 1147.4 F O A PT E OF BEG TH W TO BEG 1982 2825.0 SEC 6 33.00 A. 372 N 200 FT OF S 950 FT OF W 265

OF SWFRL 1/4 1982 182.34 SEC6 1.22 A. 1373 S1/2NW1/4NW1/4EXN275FT SEC 7 11.67 A.

1982 459.35 1374 S 1/2 NW 1/4 EX W 200 FT OF E 563 FT OF S 200 FT SEC7 78.40 A. 1982 2608.53 375 W 200 FT OF E 563 FT OF S 200

OF NW 1/4 1982 713.76 SEC7 0.92 A. 1376 NW 1/4 NW 1/4 EX N 50 FT SEC 9 38.49 A. 1982 2558.52 1377 PART NW 1/4 COM 709.0 FT W LONG N SEC LINE FROM N 1/4 COR

H W ALONG N SEC LINE 240.0 FT TH PERP TO N SEC LINE 190.0 FT TH E AR WITH N SEC LINE 240.0 FT TH N 190.0 FT EX N 50.0 FT SEC9 0.77 A. 1982 824.28 1378 \$504.2 FT SW 1/4 E OF PM RR

SEC 11 T9N R12W 10.00 A. 1982 248.2 1379 S 208.71 FT OF W 1043.55 FT F N 30 A. OF S 71 A. OF SE 1/4 EX W 00 FT OF S 100 FT

SEC 11 4.54 A. 1982 161.58 N 208.71 FT OF E 208.71 FT OF W 834.84 FT OF NW 1/4 NE 1/4 ALSO 208 FT OF W 2/3 NW 1/4 NE 1/4 EX W 834.84 F SEC 12 1.22 A. 1982 1211.83

PT NE 1/4 COM 495 FT E OF NW COR NE 1/4 NE 1/4 TH E 165 FT TH S 264 FT TH W 165 FT TH N 264 FT TH V 165 FT TH N 264 FT TO BEG SEC 12 1.00 A. 1982 789.56 2 S 155.0 FT OF N 364.30 FT OF

W 169.85 FT OF W 30 A. OF NW 1/4 NE 1982 908.66 SEC 13 0.60 A 1383 N 200 FT OF E 550 FT OF NE 1/4 SEC 13 2,53 A. 1982 1054 83

NE 1/4 NW 1/4 E OF PM RR EX 1384 S 115 FT OF E 172 FT SEC 14 26.55 A. 1982 1173.92 1385 N 505 FT OF THAT PT OF S 1 2 NW 1/4 LYING E OF E LINE OF CAO RR

A PT 158.2 FT E FROM NW COR OF SE 1/4 SE 1/4 TO A PT 723.1 FT W ALONG SEC LINE FROM SE COR OF SEC EX 208.71 FT OF S 548.71 FT OF 208.71 FT OF E 368.71 FT SEC 36 11.00 A. 1982 TOWNSHIP OF PLAINFIELD **TOWN 8 NORTH RANGE 10 WEST** 1276 S 215 FT OF THAT PART OF

1982 3265

SWFRL 1/4 LYING W OF CL OF GRAND SEC31 1.77A. 1982 671.78

		meren		
TO1	NN 10	NORTH I	E 946.21	WEST
1/2 S	1/2 NE	1/4	1982	
UPPI		E PLAT	NO.1	271.90
UPPI	ERLAK	E PLAT		402.86
UPPI		E PLAT		968.56
UPPI 1282	S 1/2	EPLAT SW 1/4 I	1982 NE 1/4 ALS	SO W 200
			4 EX S 80 11W 22.39 1982	
147.5	58 FT C	FW 147		664.75
1284	S 80	D FT OF	W 1116 F	T OF NW
1 4 3 66 7	100.007	100 000 000	the second second second	the second second

SEC4 10.50 A. 1982 266.67 1285 S 925 FT OF W 568 FT OF SW 1/4 SW 1/4 EX S 208.6 FT OF W 417.42

SEC 5 10.06 A. 1982 161.91 286 W 1/4 S 1/2 SE 1/4 ALSO NW 1/4 E 1/4 ALSO SE 1/4 SW 1/4 EX S 672 FT SEC8 79.64 A 1982 1853 7 287 PART NE 1/4 SE 1/4 COM 506 S ALONG E SEC LINE FROM E 1/4 COR TH S ALONG E SEC LINE 586 FT TH W PERP TO E SEC LINE 744 FT TH N PAR WITH E SEC LINE 586 FT TH E

TOWNSHIP OF SOLON

TOWN 10 NORTH RANGE 11 WEST SEC 10 10.00 A. 1982 1288.07

T OF NW 1/4 NW 1/4

1980 477.39 1981 527.15 1982 497.15 TOTAL 1501.69

SEC 17 79.28 A. 1982 1313.30

SEC18 10.00 A. 1981 724.45

1303 W 1/2 NW 1/4 EX W 49.5 FT ALSO EX N 132 FT OF E 165 FT OF W 214.5 FT SEC 20 76.50 A. 1982 2105.18

SEC 29 5.00 A. 1982 1284.10 1336 W 136 FT OF S 168 FT OF SE 337 N 186 FT OF S 444 FT OF W 264 338 W 264 FT OF S 165 FT OF N 597 FT OF S 40 A. OF N 80 A. W 1/2 SWFRL SEC 30 1.00 A. 1982 810.68 1339 E 132 FT OF W 792 FT OF NE 1982 366.51 1340 E 208.71 FT OF NW 1/4 NW 1/4 1982 547.69 1341 E 89 FT OF W 535.06 FT OF N 1982 600.30

E 3/4 NW 1/4 NE 1/4

Sale No. Description or Parcel Sec. or Bik. Acres Years for Which Delinquent Delinquent Sale No. Sale No. Description or Parcel	Will up to the state of the sta	Sale No. Sale No. Description or Parcel Sec. or Bik. Acres Years for Which Which	Totals of Taxes, Interest and Charges Due In Said Years Dollars Cents	Sale No. Description or Parcel Sec. or Bik. Acres Years for Which Delinquent	Totals of Taxes, Interest and Charges Due in Said Years Dollars Cents	Sale No. Description or Parcel Sec. or Bik. Acrea Years for Which Delinquent	Totals of Taxes, Interest and Charges Due in Seld Years Dollars Cents
---	--	--	---	---	---	---	---

TOWNSHIP OF SPARTA TOWN 9 NORTH RANGE 12 WEST

SEC14 10.00 A. 1982 1352.58 1386 S 100 FT OF N 234 FT OF W 871.20 FT OF W 1/2 SE 1/4 SEC 14 2.00 A. 1982 1422.96 1387 S 208.71 FT OF E 417.42 FT OF W 1773.26 FT OF SE 1/4 EX S 40 FT

SEC 14 T9N R12W 1.62 A. 1982 513.46 1388 E 330 FT OF N 396 FT OF SW 1/4 NW 1/4 EX S 30 FT OF N 75 FT OF E 155 FT & EX N 45 FT OF E 310 FT SEC 15 2.57 A. 1982 1119.80 1389 THAT PT OF SE 1/4 NW 1/4 LYING WLY OF WLY LINE OF STL M37 RELOCATED EX N 75 FT SEC 15 14.11 A. 1982 199.47 1390 PART S 1/2 NW 1/4 COM AT SW COR THEREOF TH N ALONG W SEC LINE 710.0 FT TH N 89D 25M E 345.0 TH S PAR W SEC LINE 720.49 FT TO E&W 1/4 LINE TH W 345.0 FT TO

SEC 16 5.66 A. 1982 1246.19 1391 N 165 FT OF S 293 FT OF W 224 FT OF E 264 FT OF E 1/2 NE 1/4 SEC 19 T9N R12W 0.85 A.

1982 1493.33 1392 LAND COM 72 FT N OF SW COR LOT 1 TH E 116 FT N 25 FT W 116 FT S 25 FT TO BEG BLK 8 VILLAGE OF LISBON 1982 14.96 1393 THAT PART OF NW 1/4 NE 1/4 YING N OF N LINE OF 13 MILE RD /90

FT WIDE/ EX COM 653 FT E ALONG N SEC LINE FROM N 1/4 COR TH S PAR WITH N&S 1/4 LINE TO CL OF CREEK TH SLY ALONG SD CL TO N LINE OF SD HWY TH NWLY ALONG SD HWY LINE TO N SEC LINE TH E TO BEG

SEC 21 2.85 A. 1981 79.42 1394 THAT PT OF W3/4 SW 1/4 LYING NELY OF ELY LINE OF STL M37 RELO-SEC 22 12.32 A. 1982 253.63

1395 N 340 FT OF E 1/2 E 1/2 SW 1/4 EX W 190 FT OF E 435 FT OF N 110 FT & EX E 245 FT OF N 170 FT & EX E 267.9 FT OF S 170 FT SEC 22 T9N R12W 2.67 A.

1396 THAT PART OF N 1/2 NW 1/4 SE 1/4 LYING ELY OF C&O RR R/W /100 FT WIDE/ EX S 16.5 FT & EX N 379.5 FT OF W 688 FT & EX THAT PART OF S 85 FT OF N 464.5 FT OF W 208 FT LYING NLY OF SD RR R/W SEC 23 12.81 A. 1982 1255.13 1397 E 210 FT OF NW 1/4 NW 1/4 EX S 926 FT & EX N 290 FT SEC 24 0.60 A. 1982 1398 N 165 FT OF S 492.7 FT OF E 264 FT OF N 1/2 NW 1/4 SW 1/4

SEC 24 1.00 A. 1982 140.70 1399 N 230.8 FT OF THAT PT NW 1/4 SW 1/4 LYING WLY OF RR R/W SEC25 0.67 A. 1982 784.64 1400 PT SW 1/4 SW 1/4 COM ON S 1/8 LINE 731.24 FT W OF W 1/8 LINE TH

SLY PERP TO S 1/8 LINE 208 FT TH W PAR WITH S 1/8 LINE 86.8 FT TO ELY LINE OF PM RR TH NWLY ON SD R/W LINE 209.08 FT TO S 1/8 LINE TH E 108 SEC 25 0.47 A 1982 1103.56

1401 E 396 FT OF SW 1/4 SW 1/4 EX W 115 FT OF E 241 FT OF N 250 FT & EX N 260 FT OF E 126 FT ALSO W 132 FT OF E 528 FT OF S 660 FT OF SW

1/4 SW 1/4 SEC 25 12.59 A. 1982 4463.42 1402 S 165 FT OF E 1/2 NE 1/4 SE 1/4 SW 1/4

SEC25 1.25 A. 1982 930.31 1403 W 198 FT OF S 90.75 FT OF NW 1/4 SW 1/4 SEC26 0.41 A. 1980 855.62

1981 917.30 TOTAL 1772.92

1404 LOT 8 1982 566.95 HANSEN PLAT 1405 N 1/4 SE 1/4 NE 1/4 EX COM 64 FT S OF NE COR THEREOF TH W 280.50 FT TH S 150.5 FT TH E 99 FT TH S TO S LINE THEREOF TH E 181.5 FT TO E LINE TH N TO BEG

SEC 27 T9N R12W 8.54 A. 1982 253.63 1406 THAT PT OF SW 1/4 NE 1/4 LYING WLY OF WLY LINE OF STL M37 RELOCATED SEC27 2.32A. 1982 91.20

1407 N1/4NE1/4SE1/4EXE50FT SEC 27 T9N R12W 9.62 A. 41 08 1408 N 225 FT OF S 497 FT OF E 290.4

FT OF SE 1/4 NE 1/4 SEC 28 1.50 A. 1982 654.23 1409 W 160 FT OF S 300 FT OF NW 1/4 SW 1/4 SEC28 1.10 A 1982 3961.92 1410 LOTS 2 & 3 BLK 4

VILLAGE OF LISBON 1982 1125.21 1411 LOT 3 STOUT PLAT 1982 145.36

TOWNSHIP OF SPENCER TOWN 10 NORTH RANGE 9 WEST 1412 NW 1/4 SW 1/4 SEC3 40.00 A. 1982 21.48

1413 LOT 58
GREGWARE PARK 1982 360.28
1414 NW 1/4 NEFRL 1/4 EX COM 280
FT E ALONG N SEC LINE FROM N 1/4
COR TH W 280 FT TH S ALONG N&S
1/4 LINE 293 FT TH E PAR WITH N SEC
LINE 266 FT TH NELY 293 FT M/L TO
BEG
SEC4 46.53 A. 1982 1035.80
1415 PT SW 1/4 COM AT SW COR OF
SE 1/4 SE 1/4 SW 1/4 TH E 90.75 FT TH
N 264 FT TH W 165 FT TH S 264 FT TH

N 204 FI IN W 100 FI IN 5 20	4 P I I PI
E 74.25 FT TO BEG	
SEC 4 1.00 A. 1982	440.22
1416 S 25 A. NEFRL 1/4 NWF	RL 1/4
SEC 5 25.00 A. 1982	360.28
1417 SE 1/4 NW 1/4	
SEC 5 40.00 A. 1982	810.61
1418 E 1/2 E 1/4 SW 1/4	
SEC 6 20.00 A. 1982	
1419 N 1/2 N 1/2 S 1/2 NE 1/4	
SEC8 20.00 A. 1982	
1420 W 206.25 FT OF N 420.7	5 FT OF
NE 1/4 SW 1/4	
SEC8 2.00 A. 1982	
1421 PART NW 1/4 COM A1	
POST TH S 284 FT TH W 323 F	T TH N

284 FT TH E 323 FT TO BEG SEC9 2.10A. 1982 550.39 1422 E 1/8 OF NE 1/4 SW 1/4 SEC9 5.00 A. 1982 665.83 1423 W1/2E1/2E1/2NE1/4SW1/4 SEC 9 10N R9W 5.00 A.

1982 1424 LOT FRANDSEN'S ACRES 1982 1001.59 1425 LOT MASTON LAKE PLAT 1982 613.34 1426 LOT 2 MASTON LAKE PLAT 1982 1427 LOT 3 MASTON LAKE PLAT 1982 1428 LOT 26 MASTON LAKE PLAT 1982 419.24 1429 LOT 29 EX S 35 FT OF W 10 FT MASTON LAKE PLAT 1982 240.84 1430 LOT 51 MASTON LAKE PLAT 1982 46.74 1431 LOT 50 1982 MASTON LAKE PLAT 48.74 1432 LOT 48 MASTON LAKE PLAT 1982 46.74 1433 LOT 18 HANSEN'S GROVE 1982 167.40

1982

88.71

1434 LOT 34

1435 LOT 35

19

HANSEN'S GROVE

HANSEN'S GROVE 1982 377.2 1436 S 208.71 FT OF E 208.71 FT OF SW 1/4 SW 1/4 SEC 10 1.00 A. 1982 139.68 1437 N 511.5 FT OF E 660 FT OF E 1/2 NE 1/4 SW 1/4 SEC 10 7.75 A. 1438 LOT 151 1982 959.67

TOWNSHIP OF SPENCER

TOWN 10 NORTH RANGE 9 WEST

N MCCARTY'S SUBDIVISION 1982 62.47 1439 LOT 134 N MCCARTY'S SUBDIVISION N MCCARTY'S SUBDIVISION 1982 51.97 LOT 81 MASTON LAKE PLAT 1982 450.70 1442 LOT 82 MASTON LAKE PLAT 1982 57.23 1443 LOT 62 N MCCARTY'S SUBDIVISION 1444 LOT 24 EX S 45 FT 93.95 JACOBSON'S PLAT 1982 492.67 1445 S 45 FT OF LOT 24 JACOBSON'S PLAT 1982 120.18 1446 LOTS 19 & 22 MC ELWEE RESORT 1982 167.40 1447 LOTS 14 & 27 MC ELWEE RESORT 1982 880.92 1448 LOT 48 ALSO S 1/2 OF THAT PART OF VACATED JEAN AVE LYING N OF & ADJ TO SD LOT MC ELWEE RESORT 1982 660.57 1449 LOT 7 LAKE VIEW PARK 1982 LOT 21 LAKE VIEW PARK 1982 419.24 LOT 24 1982 120.51 LAKE VIEW PARK LOT 25

LAKE VIEW PARK 1982 534.65 1453 PART OF GOVT LOT 5 COM AKE VIEW PARK 132.3 FT S 87D 50M E ALONG S 1/8 LINE FROM NE COR OF LAKE VIEW PARK AT A PT ON ELY LINE OF MAS-TON LAKE RD /66 FT WIDE/ SD PT EING 1364.5 FT N & 777.9 FT E OF S 1/4 COR & BEING ALSO 10.95 FT SWLY ALONG ELY LINE OF SD RD FROM SW COR OF LOT 99 OF MASTON LAKE PLAT TH S 17D 44M W 43 FT TH S 0D 24M E 72 FT TO A PT 1251.6 FT N & 765.4 FT E OF S 1/4 COR TH S 89D 02M E 390 FT M/L TO SHORE LINE OF BLUE LAKE TH NLY ALONG SD SHORE LINE 105 FT M/L TO S 1/8 LINE TH N 87D OM W ALONG S 1/8 LINE 354 FT M/L

SEC10 0.96 A 1982 623 B 1454 LOT 30 LAKE VIEW PARK ALSO PART GOVT LOT 5 OF SEC 10 TION R9W DESC - COM 75 FT SWLY ALONG SLY LINE OF MASTON LAKE DR /66 FT WIDE/ FROM SLY LINE OF LAKE VIEW PARK TH NELY ALONG SLY LINE OF SD DR 75 FT TH S 75D 30M E ALONG LY LINE OF SD PLAT TO SE COR OF D PLAT TH S 2D E ALONG EXT E LINE F SD PLAT 54 FT TH N 74D W 90 FT H N 76D 18M W TO A LINE BEARING S 2D E FROM BEG TH N 2D W TO BEG

USED AS ONE PARCEL/ 1982 571.37 1455 LOT 1 JACOBSON'S PLAT 1982 434.96

1456 LOT 1 ASSESSOR'S PLAT OF FINDLEY PARK 1982 403 50 1457 N 150 FT OF S 890 FT OF W 250

FT OF SW 1/4 NE 1/4 SEC12 0.86 A. 1982 381.28 1458 N 438 FT OF S 890 FT OF W 965 FT OF NE 1/4 EX N 150 FT OF W 250 FT SEC 12 8.84 A. 1982 198.19

1459 PART OF NE 1/4 COM 660.00 FT S OD OOM ALONG N&S 1/4 LINE FROM 1/4 LINE TH S 89D 43M 30S E 851.70 T TO A PT ON WLY LINE OF FORMER LAO RR R/W /100 FT WIDE/ WHICH IS .84 FT N 89D 43M 30S W FROM A ON ELY LINE OF SD RR R/W WHICH S 835.00 FT S 38D 15M 30S E ALONG D ELY LINE FROM N SEC LINE TH S 8D 15M 30S E ALONG WLY LINE OF SD RR R/W 918.00 FT TH N 88D 18S W 48.75 FT TH N 0D 21M 30S E 343.00 TH N 89D 32M 30S W 475.00 FT TO V&S 1/4 LINE TH N OD OOM ALONG N&S

1/4 LINE 350.00 FT TO BEG SEC 12 14.30 A. 1982 39.41 1460 PT GOVT LOT NO.2 /INCL RE-LICTED LAND IN E 1/2 SW 1/4/ COM 1188 FT S OF CEN OF SEC TH W 247.5 TH S 132 FT TO SHORE OF BASS AKE TH SELY ALONG SD SHORE LINE TO A PT 392 FT S OF BEG TH N TO BEG SEC 12 1.48 A. 1982 878.77 1461 PART OF GOVT LOT 2 COM AT N 1/4 COR TH S 0D 33M E ALONG N&S 1/4 LINE 3743.34 FT TO A PT WHICH IS 1089.60 FT S 0D 33M E ALONG N&S 1/4 LINE FROM CEN OF SEC TH N 83D 1M 30S W 189.77 FT TH N 69D 08M 20S W 93.96 FT TH N 66D 41M 20S W 305.99 FT TH N 70D 23M W 292.60 FT TH N 76D 40M 10S W 86.70 FT TH S 88D 57M W 77.42 FT TO BEG OF THIS DESC - TH S 80D 47M W 60.23 FT TH S 9D 13M E 164 FT M/L TO WATERS EDGE OF BASS LAKE TH NELY ALONG SD WATERS EDGE TO A LINE BEAR ING S 1D 20M E FROM BEG TH N 1D

20M W 165 FT M/L TO BEG SEC 12 0.22 A. 1982 544.03 462 PART OF GOVT LOT 2 COM 3465.77 FT S 0D 33M E ALONG N&S 1/4 INE FROM N 1/4 COR SD PT BEING 812.03 FT S 0D 33M E ALONG N&S 1/4 INE FROM CEN OF SEC TH S 0D 33M E ALONG N&S 1/4 LINE 244.29 FT TH N 83D 11M 30S W 181.45 FT TH N 69D 08M 20S W 56.24 FT TH N 0D 33M W 201.35 FT TH 90D 00M E 233.0 FT TO

SEC 12 T10N R9W 1.19 A. 1982 111.73 1463 PT GOVT LOT 1 COM AT NW COR OF LOT 1 OF EDGEWOOD PARK TH N 75D 55M E 100.0 FT TO NE COR OF SD LOT 1 TH N 14D 05M W 150 FT TH S 75D 55M W 220 FT M/L TO WAT-ERS EDGE OF BASS LAKE TH SELY ALONG SD WATERS EDGE 150 FT M/L O A LINE BEARING S 75D 55M W FROM BEG TH N 75D 55M E 100 FT M/L

SEC 12 0.72 A 1982 538.94 1464 PART OF GOVT LOT 3 COM 375.0 FT S 89D 55M 57S E ALONG E&W 1/4 LINE FROM W 1/4 COR TH S 89D 55M 57S E 176.0 FT TH N PAR WITH W SEC LINE 755.0 FT TH N 46D 10M W 120.0 FT TH N 72D 14M W 25 90 FT TH N 37D 10M W 124.0 FT M/L TO WATERS EDGE OF BASS LAKE TH WLY ALONG WATERS EDGE TO A LINE BEAR ING N 8D 35M 57S W FROM BEG TH S

8D 35M 57S E TO BEG SEC 13 4.00 A. 1982 528.77 1465 PT GOVT LOT 1 COM ON ELY LINE OF BRISTOL PARK AT A PT S 82D 41M E FROM NE COR OF LOT 12 OF SD PLAT TH S 83D 45M E TO WLY LINE BASS LAKE AVE TH SLY ALONG SD WLY LINE TO EXT NLY LINE OF SDLO TH NWLY ALONG EXT NLY LINE OF SD LOT 12 TO ELY LINE OF SD PLAT TH NLY ALONG SD ELY LINE TO BEG SEC13 0.05 A. 1982 466 N 660 FT OF W 1320 FT OF

GOVT LOT 1 SEC14 20.00 A. 1982 528.77 1467 LOT 108 LINCOLN LAKE BIG ISLAND PARK

1982 55.79

TOWNSHIP OF SPENCER **TOWN 10 NORTH RANGE 9 WEST**

1468 LOT 109 LINCOLN LAKE BIG ISLAND PARK 1982 55.79 1469 LOT 95 LINCOLN LAKE BIG ISLAND PARK 1982 330.42 1470 E 331 FT OF NE 1/4 SE 1/4 SEC 14 10.03 A. 1982 762.73 1471 LOT 1 BLUE LAKE PARK PLAT 1982 93.95

1472 LOT 2 1982 57.23 BLUE LAKE PARK PLAT 1982 93.95 1473 LOT 190 LINCOLN LAKE BIG ISLAND PARK

1982 411.80 1474 LOT 181 LINCOLN LAKE BIG ISLAND PARK 1982 71.04

1475 LOT 183 LINCOLN LAKE BIG ISLAND PARK 1982 71.04 1476 LOT 171 ALSOLOT 172 EX THAT

PART LYING NLY OF A LINE WHICH EXT FROM SW COR OF LOT 159 TO SE COR OF LOT 175 ALSO LOTS 173 LINCOLN LAKE BIG ISLAND PARK 1982 467.75

1477 LOTS 17 & 18 LINCOLN LAKE BIG ISLAND PARK 1982 472.84

1478 SW 1/4 NW 1/4 EX E 150.0 FT OF W 840.0 FT OF S 290.4 FT SEC 16 39.00 A. 1982 1080.25 1479 W 1/2 E 1/2 NW 1/4 NW 1/4 SEC16 10.00 A. 1982 459.55 1480 E 1/2 E 1/2 NW 1/4 NW 1/4 SEC 16 10.00 A. 1982 450.70 1481 S 207 FT OF SE 1/4 NE 1/4

SEC 16 6.27 A. 1981 248.75 1982 513.67 TOTAL 762.42 1482 SE 1/4 SE 1/4 EX S 660 FT SEC 16 20.00 A. 1982 560.88 1483 W 1/2 NW 1/4 SW 1/4 SEC 17 20.00 A. 1982 130.67 1484 E 1/2 NW 1/4 SW 1/4 SEC 17 20.00 A. 1982 130.67 1485 W 1/2 NE 1/4 SE 1/4

SEC 18 20.00 A. 1982 613.34 1486 E 1/2 NE 1/4 SE 1/4 SEC 18 20.00 A. 1982 141.17 1487 LOT 72 HENREKSEN'S PARK 1982 356.28 1488 LOT 71 ENREKSEN'S PARK 1982 72.97 489 LOTS 43 & 44 HENREKSEN'S PARK 1982 450.70 1490 THAT PART OF LOT 207 LYING S OF A LINE WHICH IS 20 FT N FROM & PAR WITH N LINE OF LOT 208 EXT W ALSO LOTS 208 209 & 210 LINCOLN LAKE SILVER BEACH RE-

1982 1067.89

1491 LOT 193 LINCOLN LAKE SILVER BEACH RE-SORT 1982 274.47 1492 LOT 191 LINCOLN LAKE SILVER BEACH RE-SORT 1982 55.79 1493 LOT 192 LINCOLN LAKE SILVER BEACH RE-1982 432.15 1494 LOTS 114 & 115 LINCOLN LAKE SILVER BEACH RE-SORT 1982 233.78 1495 LOTS 106 & 107 LINCOLN LAKE SILVER BEACH RE-SORT

1982 533.87 1496 LOT 18 WM E LE BARON PLAT 1982 912.41

WM E LE BARON PLAT 1982 99.20 1498 LOT 20

WM E LE BARON PLAT 1982 1499 PT NW 1/4 SW 1/4 COM AT SE COR OF NW 1/4 SW 1/4 TH N 89D 10M W ALONG S 1/8 LINE 544.02 FT TO A

PT 50.0 FT S 89D 00M E FROM CL OF MEDDLER AVE TH N 1D 00M E ALONG E LINE OF SD AVE 260.0 FT TO BEG OF THIS DESC - TH N 1D 00M E ALONG E LINE OF SD AVE 80 FT TH S 89D 09M 218,26 FT TH S 2D 07M W 80 FT TH 89D 09M W 216.7 FT TO BEG

SEC 22 0.40 A. 1982 576.62 1500 PT NW 1/4 SW 1/4 COM AT SE COR OF NW 1/4 SW 1/4 TH N 89D 10M W ALONG S 1/8 LINE 544.02 FT TO A T 50 FT S 89D 00M E FROM CL OF MEDDLER AVE TH N 1D 00M E ALONG LINE OF SD AVE 260 FT TH S 89D 216.70 FT TO BEG OF THIS DESC - TH N 89D 09M W 216.70 FT TO LINE OF SD AVE TH S 1D 00M W 110 FT TH S 89D 10M E 214.56 FT M/L TO LINE BEARING S 2D 07M W FROM

BEG TH N 2D 07M E TO BEG SEC 22 0.55 A. 1982 162.16 1501 PT GOVT LOT NO.5 COM 105 FT 50D 54M E & 45 FT S 41D 03M E FROM LY COR LOT 36 HENREKSEN'S PARK H N 57D 20M E 207 FT TO SHORE OF LINCOLN LAKE TH SLY ALONG SD SHORE LINE 255.8 FT TH 79D 13M W 85 FT M/L TO A PT 102 FT S 14D 32M W FROM BEG THN 14D 32M E TO BEG SEC22 0.88 A. 1982 988.00 PT GOVT LOT NO.5 COM 105 FT S 50D 54M E & 45 FT S 41D 03M E & 42 FT S 14D 32M W FROM SLY COR OT 36 OF HENREKSEN PARK TH S 79D 30M E 159 FT TO SHORE OF LIN-COLN LAKE TH SLY ALONG SD SHORE LINE 50 FT TH N 79D 30M W 159 FT TH

14D 32M E 50 FT TO BEG SEC 22 0.18 A. 1982 623.86 LOTS 14 & 36 1982 728.78 HEMLOCK PARK 1504 LOTS 65 TO 68 INCL ALSO LOTS 73 TO 75 INCL INCOLN LAKE SILVER BEACH RE-

1982 1042.46 1505 S 200 FT OF E 200 FT OF W 450 FT OF SE 1/4 NW 1/4 1982 243.98 SEC24 0.92 A

1506 E 100 FT OF W475 FT OF N 150 FT OF NE 1/4 NE 1/4 SEC24 0.34 A. 1982 371.11 1507 W 1/2 SE 1/4 SEC24 80.00 A. 1982 798.33

1508 S 1070 FT OF W 412.5 FT OF E 3/4 NW 1/4 SEC25 10.13 A. 1982 304.99 1509 W 412.5 FT OF S 1/2 OF E 70 A.

OF E 1/2 NW 1/4 EX N 250 FT SEC 25 10.12 A. 1982 851.85 1510 N 200 FT OF W 1/2 NW 1/4 NW 1/4 SEC 25 T10N R9W 3.03 A

1982 467.75 1511 E 164.98 FT OF W 329.96 FT OF NW 1/4 SE 1/4 SEC 25 5.00 A

1982 213.45 1512 W 215 FT OF E 320 FT OF S 418 FT OF E 5/8 OF SW 1/4 SEC 26 2.06 A. 1982 12.44

1513 W 1/2 NW 1/4 EX COM 975.39 FT N 89D 50M 00S E ALONG E&W 1/4 LINE FROM W 1/4 COR TH N 89D 50M 00S E 353.61 FT TO W 1/8 LINE TH N 0D 15M 00S W ALONG W 1/8 LINE 250 FT TH S 89D 50M 00S W 103.35 FT TH S 44D 50M 20S W 353.59 FT TO BEG

TOWNSHIP OF SPENCER TOWN 10 NORTH RANGE 9 WEST

1514 PART OF GOVT LOT 2 COM ON N LINE OF 18 MILE RD /66 FT WIDE 1098.8 FT N & 323.4 FT E OF SW CO OF GOVT LOT 2 TH WLY ALONG N LIN OF SD HWY 200.0 FT TO A PT 1149. FT N & 130 FT E OF SW COR OF GOVT LOT 2 TH N 7D E 121 FT TO SHORE OF LINCOLN LAKE TH ELY ALONG SD SHORE LINE 200 FT TO A LINE BEAR-ING N 7D E FROM BEG TH S 7D W 192.5 FT TO BEG

SEC 27 0.71 A. 1982 1398.47 1515 SW 1/4 SE 1/4 EX S 330 FT OF E 264 FT & EX W 264 FT & EX E 264 FT OF W 594 FT OF S 165 FT SEC 27 29.00 A. 1982 1191.49 1516 SE 1/4 SE 1/4 EX COM AT NE COB THEREOF TH S 800 FT TH W 400

COR THEREOF TH S 800 FT TH W 400 FT TH S 185 FT TH W TO A PT 530 FT E FROM E 1/8 LINE TH S TO S SEC LINE TH W 530 FT TO E 1/8 LINE TH N TO NW COR OF SE 1/4 SE 1/4 TH E TO BEG

SEC 27 6.79 A. 1982 584.72 1517 SW 1/4 NE 1/4 EX S 600 FT SEC 34 21.60 A. 1982 467.75 1518 N 265 FT OF W 530 FT OF NE 1/4 NE 1/4 EX N 165 FT OF W 264 FT ALSO S 100 FT OF N 265 FT OF E 363 FT OF NE 1/4 NE 1/4 ALSO NE 1/4 NE

1/4 EX S 15 A. & EX N 265 FT SEC 34 20.00 A. 1982 1245.90 1519 N 1/2 NW 1/4 NW 1/4

SEC 35 20.00 A. 1982 630.49 1520 \$ 1/2 NW 1/4 NW 1/4 EX \$ 10 A.

SEC 35 10.00 A. 1982 493.18 1521 E 1/2 SE 1/4 NW 1/4 EX W 66 FT & EX N 417.42 FT OF E 417.42 FT

SEC 35 T10N R9W 14.00 A. 1982 518.60 1522 N 1/2 SW 1/4 NW 1/4 EX N 265 FT OF E 495 FT

SEC 35 16.98 A. 1982 381.1 1523 S 122.42 FT OF N 417.42 FT OF E 295 FT OF SE 1/4 NW 1/4 ALSO W 122.42 FT OF E 417.52 FT OF N 417.42 FT OF SE 1/4 NW 1/4 SEC 35 2.00 A. 1982 264.30 1524 N 295 FT OF E 295 FT OF SE 1/4

NW 1/4 SEC 35 2.00 A. 1982 254.13 1525 N 295 FT OF W 295 FT OF SW 1/4 NE 1/4 SEC 35 2.00 A. 1982 162.58 1526 LOT 52 GOLDEN OAK PARK 1982 472.84

1527 LOT 53 GOLDEN OAK PARK 1982 238.89 1528 LOT 58 GOLDEN OAK PARK 1982 421.97 1529 PART OF GOVT LOT 1 COM AT NE COR OF LOT 58 OF GOLDEN OAK PARK TH ELY ALONG N LINE OF SE LOT EXT E 66 FT TH SLY PAR WITH ELY LINE OF SD PLAT TO S LINE OF

SD LOT EXT E TH WLY ALONG SD EX1 S LOT LINE 66 FT TO SE COR OF SD LOT TH NLY 68 FT TO BEG SEC 36 0.10 A. 1982 60.87

TOWNSHIP OF TYRONE

OWN 10 NORTH RANGE 12 WEST NEFRL 1/4 NWFRL 1/4 EX N 315 FT & EX N 109.01 FT OF E 20 FT OF REMAINDER ALSO S 202 FT OF THAT PART OF N 1/2 NEFRL 1/4 LYING W OF CL OF RED PINE DF SEC 1 1982 138.90 1531 S 657.5 FT OF N 1315.0 FT OF NEFRL 1/4 NEFRL 1/4 EX E 996 FT SEC 1 T10N R12W 5.01 A.

1532 N 364.5 FT OF E 190 FT OF S 3/4 W 1/2 SW 1/4 EX THAT PART LYING SELY OF CL OF RED PINE DR SEC1 1.50 A. 1982 771.55 1533 SW 1/4 SE 1/4 SE 1/4 10.00 A. 1982 806.71 1534 E 1/2 NEFRL 1/4 EX E 33 FT OF NEFRL 1/4 NEFRL 1/4 & EX N 33 FT OF E 33 FT OF SE 1/4 NEFRL 1/4 SEC 2 86.00 A. 1982 1234.35 1535 S 363 FT OF E 300 FT OF SE 1/4 SEC4 2.05A: 1982 882. 1536 SW 1/4 NE 1/4 ALSO S 1/2 SE

1/4 NE 1/4 EX S 363 FT OF E 300 FT SEC 4 T10N R12W 57.50 A. 1982 947 1537 S 1/2 NWFRL 1/4 NEFRL 1/4 EX S 218.58 FT OF W 626.08 FT ALSO NFRL 1/2 NWFRL 1/4 EX W 40 A. & EX W 561 FT OF N 775.5 FT OF REMAIN-SEC5 62.07 A 1982 1357 1538 N 1/2 N 1/2 NE 1/4 SE 1/4 EX E SEC 5 9.62 A. 1982 543.10 1539 N 38.18 A. OF WFRL 1/2 NWFRL 1/4 EX S 528 FT & EX N 417.5 FT OF E

SEC 6 21.80 A. 1982 771.55 1540 N 225 FT OF S 275 FT OF E 225 FT OF W 275 FT OF SWFRL 1/4 SWFRL

SEC6 1.16A 1982 1082.0 1541 E 215 FT OF W 930 FT OF N 350

FT OF NW 1/4 NE 1/4 SEC8 1.73 A. 1542 N 223.31 FT OF S 657.31 FT OF W 380 FT OF N 1/2 SW 1/4 ALSO N 209 FT OF S 434 FT OF W 495 FT OF N 1/2 SW 1/4 EX S 125 FT OF W 195 FT SEC8 3.76A. 1980 1060.27 1982 203.49 TOTAL

1263.76 1543 N 300 FT OF S 884 FT OF E 290 FT OF SE 1/4 SE 1/4 EX N 200 FT O E 50 FT THEREOF & EX S 100 FT OF E **40 FT THEREOF** 1982 1831.87 SEC8 1.68 A. 1544 _S 198 FT OF E 430 FT OF SE 1/4 NE 1/4 SEC9 1.95A. 1982 519.67 1545 E 156.75 FT OF N 140.25 FT OF NE 1/4 NE 1/4 SEC 10 0.50 A. 1982 900.44 1546 E 264 FT OF S 165 FT OF S 1/2 NE 1/4 SEC 10 1.00 A. 1982 736.42 1547 N 297 FT OF W 581 FT OF S 1/2 NW 1/4 NW 1/4 EX N 165 FT OF W 264 SEC 12 2.96 A. 1982 414.22 1548 S 198 FT OF N 462 FT OF W 231 FT OF NW 1/4 SEC 13 1.05 A. 1982 900.4

1549 S 181.5 FT OF N 643.5 FT OF W 363 FT OF NW 1/4 SEC 13 1.51 A. 1982 336.33 1550 N 330 FT OF E 132 FT OF W 379.5 FT OF NW 1/4 SEC 13 1.00 A. 1982 273 65 1551 N 264 FT OF NW 1/4 NW 1/4 EX

W 1221 FT SEC 13 0.60 A. 1982 420.08 1552 N 1/2 S 1/2 SW 1/4 SEC 14 40.00 A. 1982 472.80

1553 S 1/2 SW 1/4 EX S 183 FT OF W 477 FT & EX S 183 FT OF W 318 FT OF 1018 FT & EX S 183 FT OF E 477 FT OF W 979 FT

SEC 15 74.67 A. 1982 1773.29 1554 S 250 FT OF W 720 FT OF NW 1/4 SE 1/4 SEC 15 4.13 A. 1982 648.55

1555 N 187.50 FT OF S 898.9 FT OF W 366.60 FT OF NW 1/4 SE 1/4 SEC 15 1.58 A. 1982 888.72

1556 N 150 FT OF E 143 FT OF W 183 FT OF S 1/2 NW 1/4 1982 808.34 SEC 16 0.46A. E 165 FT OF N 1/2 NE 1/4 NW 1/4 1557

SEC 16 T10N R12W 2.50 A. 1982 1328.09

TOWN 10 NORTH RANGE 12 WEST 1558 NE 1/4 SW 1/4 ALSO N 1/2 NW 1/4 SW 1/4 EX W 50 FT SEC 16 59.24 A. 1982 1 1559 SE 1/4

TOWNSHIP OF TYRONE

SEC 16 160.00 A. 1982 2136.40 1560 N 264 FT OF W 247.5 FT OF E 660 FT OF NE 1/4 SEC 17 1.50 A. 1982 1292.92 1561 N 330 FT OF SE 1/4 NE 1/4 EX E 50 FT

SEC 17 9.62 A. 1982 1292.94 1562 SE 1/4 NE 1/4 EX N 330 FT & EX S 627 FT & EX E 50 FT OF REMAINDER SEC 17 10.58 A. 1982 273.63 1563 S 20 A. OP NE 1/4 SE 1/4 EX E

SEC 17 19.24 A. 1982 367.34 1564 PART OF NW 1/4 SWFRL 1/4 COM AT W 1/4 COR TH N 89D 25M 17S E ALONG E&W 1/4 LINE 331.0 FT TH S OD 00M PAR WITH W SEC LINE 430.0 FT TH S 89D 25M 17S W 331.0 FT TO W SEC LINE TH N OD OOM ALONG V SEC LINE TO BEG EX W 50 FT ALSO F 17 FT OF W 50 FT OF N 100 FT OF S 2445 FT OF SWFRL 1/4 SEC 18 2.79 A. 1982 1017.61 1565 W 180 FT OF SW 1/4 SE 1/4 SE

SEC 20 2.52 A. 1982 828.17 1566 SW 1/4 SE 1/4 SE 1/4 EX W 180

SEC 20 6.72 A. 1982 209.18 1567 S 250 FT OF W 250 FT OF SW 1/4 SEC 21 1.44 A. 1982 1181.62 1568 W 462 FT OF E 660 FT OF S 1/4

SEC 22 7.00 A. 1982 1240.21 1569 W 188 FT OF E 660 FT OF S 390

1570 W 218.0 FT OF E 603.0 FT OF FOL DESC - PART SW 1/4 NW 1/4 COM

AT W 1/4 COR TH 90D 00M E ALONG

E&W 1/4 LINE 1315.82 FT TO SE COR

OF SW 1/4 NW 1/4 TH N 00D 17M 23S

E ALONG W 1/8 LINE 889, 18 FT TO BED

OF THIS DESC- TH N 85D 42M 20S W TO W SEC LINE TH NLY ALONG W SEC LINE TO NW COR OF SW 1/4 NW 1/4 TH E ALONG N 1/8 LINE TO NE COR

OF SW 1/4 NW 1/4 TH S TO BEG SEC 23 1.95 A. 1982 162.30

1571 E 385.0 FT OF FOL DESC - PART

SW 1/4 NW 1/4 COM AT W 1/4 COR TH

90D 00M E ALONG E&W 1/4 LINE

1315.82 FT TO SE COR OF SW 1/4 NW

1/4 TH N 00D 17M 23S E ALONG W 1/8

LINE 889.18 FT TO BEG OF THIS DESC

TH N 85D 42M 20S W TO W SEC LINE

TH NLY ALONG W SEC LINE TO NW

COR OF SW 1/4 NW 1/4 TH E ALONG

N 1/8 LINE TO NE COR OF SW 1/4 NW

1572 PART SW 1/4 NW 1/4 COM AT

SE COR OF W 330 FT OF SW 1/4 NW

1/4 TH 90D 00M E ALONG E&W 1/4 LINE

985.82 FT TO SE COR OF SW 1/4 NW

1/4 TH N 00D 17M 23S E ALONG W 1/8 LINE 270.0 FT TH 90D 00M W PAR WITH

E&W 1/4 LINE 325.0 FT TH N 00D 17M

23S E 540.0 FT TH ELY 325.70 FT TO A PT ON W 1/8 LINE WHICH IS 788.94

FT N 0D 17M 23S E ALONG W 1/8 LINE

FROM E&W 1/4 LINE TH N 00D 17M 235

E 100.24 FT TH N 85D 42M 20S W TO

1/4 TH NLY ALONG SD W LINE TO N

1/8 LINE TH W ALONG N 1/8 LINE TO

NE COR OF W 330 FT OF SW 1/4 NW

1573 S 145 FT OF N 805 FT OF E 792

1574 S 20 FT OF N 825 FT OF E 792

FT OF W 475 FT OF E 792 FT OF SE 1/4

1575 PART SE 1/4 COM AT SE COR

OF N 1/2 SE 1/4 TH N TO A PT 1270.5

T S FROM E 1/4 COR TH W 577.5 F1

TH N 214.5 FT TH W 214.5 FT TH N 396

LINE TH W 775.5 FT TH SWLY 297 F

FT TO A PT 660 FT S FROM EAW 1/4

TO ROGUE RIVER AT A PT 82.5 FT S

FROM S LINE OF N 1/2 NW 1/4 SE 1/4

TH SLY ALONG SD RIVER TO S 1/8

LINE TH E TO BEG ALSO E 1/2 W 1/2

SEC 23 19.95 A. 1982 671.97

1576 S 412.5 FT OF W 1/2 SW 1/4 EX

1577 LOT 3 ALSO N 10 FT OF LOTS

1578 LOT 4 EX N 167 FT ALSO N 56

FT OF LOT 5 ALSO LOT 6 EX N 167 FT

1580 E 165 FT OF W 1208 FT OF N

1581 E 1/2 OF FOL DESC - NW 1/4 OF

NW 1/4 EX W 1043 FT & W 1/2 OF NE

1/4 NW 1/4-EX W 277 FT OF E 937 FT

SEC 26 12.09 A. 1982 396.64 1582 N 154 FT OF S 607.95 FT OF

THAT PART OF S 1/2 NE 1/4 LYING WLY

OF ROGUE RIVER EX W 1261 FT ALSO

266 FT OF \$ 453.95 FT OF THAT

583 N 99 FT OF W 10 A. OF SW 1/4

SEC 26 0.74 A. 1982 451.25

1584 N 132 FT OF S 440 FT OF W 10

1585 N 132 FT OF E 330 FT OF E 1/2

SEC 27 1.00 A. 1982 740.03

SEC 28 20.00 A. 1982 1035.17

1588 W 99 FT OF THAT PT NE 1/4

SEC30 1.00 A. 1982 1169.9

1589 PART NWFRL 1/4 COM 375 FT

S OF NW COR OF SEC TH E 165 FT TH

S 264 FT TH W 165 FT TH N 264 FT TO

165 FT TH S 264 FT TH W 165 FT TH N

COR OF SEC TH E PERP TO W SE

INE 207 0 FT TH S PAR WITH W SE

INE 129 5 FT TH W PERP TO W SI

LINE 24.0 FT TH S PAR WITH W SE

N 158.0 FT TO BEG

LINE 28.5 FT TH W TO W SEC LINE TH

SEC 32 75.56 A. 1982 2464.55

1591 S 2/3 N 3/4 SWFRL 1/4

SEC 31 1.00 A. 1982 311.57

1982

PART OF S 1/2 NE 1/4 LYING WLY OF

SEC 26 T10N R12W 8.99 A.

OF N 330 FT OF NE 1/4 NW 1/4

ROGUE RIVER EX W 1195 FT

A. OF SW 1/4 SW 1/4

1587 NE 1/4 NE 1/4

264 FT TO BEG

SEC 28 40.00 A.

YING N OF PM RR R/W

SEC 26 1.00 A.

1586 E 1/2 NW 1/4 NE 1/4

SEC 26 2.00 A. 1982 466.93

SEC 25 8.82 A. 1982 2411.8

1982 976.58

1982 1199.19

1982 1175.78

1982 490.37

1982

SE 1/4 SE 1/4 EX S 1056 FT

FT OF SE 1/4 ALSO S 165 FT OF N 990

SEC23 2.16A. 1982 2042.7

SEC23 18.50 A. 1982 1087 89

INE OF E 803.0 FT OF SW 1/4 NV

SEC23 3.78 A. 1982 1585.83

1/4 TH S TO BEG

1/4 TH S TO BEG

SEC23 2.64 A.

FT OF SE 1/4

E 437.25 FT

ELM DELLS

& EX S 148 FT

1579 LOTS 1 & 2

528 FT OF NW 1/4

ELM DELLS

ELMDELLS

SW 1/4

NW 1/4

486

SEC 22 1.68 A. 1982 777.42

FT & EX S 50 FT OF REMAINDER

1/4 EX S 50 FT

W 1/2 SW 1/4

FT OF SW 1/4

Totals of Taxes, Interest and Charges Due electories Dollars Cents

TOWNSHIP OF TYRONE TOWN 10 NORTH RANGE 12 WEST

1593 NE 1/4 NW 1/4 EX W 690 FT SEC 34 19.10 A. 1982 642.68 1594 W 290 FT OF E 740 FT OF N 220 FT OF NE 1/4 SEC 34 1.46 A. 1982 568.72 1595 PART SW 1/4 COM 104 FT W OF NE COR OF SW 1/4 TH W 104 FT TH S 208 FT TH E 104 FT TH N 208 PT TO BEG SEC 34 0.50 A. 1982 859.44 1596 N 330 FT OF E 132 FT OF W 462 FT OF NW 1/4 NE 1/4 SEC 35 1.00 A. 1982 1257.79 1597 N 264 FT OF E 330 FT OF NE 1/4 NE 1/4 SEC 35 2.00 A. 1982 1134.76 1598 W 99 FT OF E 330 FT OF S 2200

FT OF SW 1/4 SEC 35 5.00 A. 1982 759.85 **TOWNSHIP OF VERGENNES TOWN 7 NORTH RANGE 9 WEST**

1599 COM 33 FT S OF N LINE OF SEC & 335 FT W OF PM RR R/W TH W 50 FT TH S 100 FT TH E 50 FT TH N 100 FT SEC2 0.15A. 1982 16.26 1600 THAT PART OF NE 1/4 SE 1/4

YING NLY OF NLY LINE OF C&O RR R/W /100 FT WIDE/ EX E 50.0 FT SEC 3 T7N R9W 24.26 A. 1982 323.74

1601 PART S 1/2 SE 1/4 COM 1525 FT W ALONG S SEC LINE & 315 FT N PAR WITH E SEC LINE FROM SE COR OF SEC TH S PAR WITH E SEC LINE 315 FT TO S SEC LINE TH E 300 FT TH N PAR WITH E SEC LINE 624 FT TH W 402.78 FT TH SELY TO BEG

€

SEC3 5.01 A. 1982 1254.17 1602 N 1/2 NEFRL 1/4 EX E 1830 FT OF W 2420 FT OF N 340 FT & EX W 590 SEC 5 20.61 A.

1603 E 1/2 SE 1/4 EX COM 798.0 FT N ALONG E SEC LINE FROM SE COR OF SEC TH S ALONG E SEC LINE 198.0 FT TH W PERP TO E SEC LINE 660.0 FT TH N PAR WITH E SEC LINE 198.0 FT TH E TO BEG & EX N 198 FT OF E 660 FT ALSO NW 1/4 SE 1/4 EX W 28.50

SEC8 85.50 A. 1982 1492.18 1604 N 310 FT OF S 837 FT OF E 600 FT OF N 90 A. OF SE 1/4 EX E 50 FT SEC 10 3.91 A. 1982 1129.42 1605 S 1650 FT OF W 1/2 OF SE 1/4 EX N 660 FT & EX S 20 A.

SEC 11 9.39 A. 1982 431.93 606 THAT PART GOVT LOT 3 & NW 1/4 SE 1/4 & S 1/2 SE 1/4 LYING S OF A LINE EXTENDING FROM & PT 1947 FT N OF S 1/4 COR TO A PT 1237.5 FT N OF SE COR OF SEC EX \$453.75 FT SEC 12 69.00 A. 1982 4494.42 1607 THAT PART OF S 1325 FT OF

SE 1/4 LYING WLY OF W LINE OF C&O RR R/W /100 FT WIDE/ SEC 15 10.00 A. 1982 1608 S 400 FT OF N 950 FT OF THAT PART OF W 875 FT OF E 1/2 SW 1/4 YING WLY OF A LINE EXT N 16D 10M

15S E FROM A PT ON S SEC LINE WHICH IS 179.10 FT S 89D 35M 13S E FROM SW COR OF E 1/2 SW 1/4 SEC 19 6.43 A. 1982 280.48 1609 THAT PART OF W 875 FT OF E 1/2 SW 1/4 LYING WLY OF A LINE EXT

N 16D 10M 15S E FROM A PT ON S SEC LINE WHICH IS 179.10 FT S 89D 35M 13S E FROM SW COR OF E 1/2 SW 1/4 EX N 950 FT & EX S 1405 FT

SEC 19 4.13 A. 1982 253.43 1610 N 220 FT OF S 660 FT OF W 3/4 SEC 20 10.09 A 1982 334.40 1611 E 50 FT OF LOT 24 ALSO W 100

FT OF LOT 25 LITTLE FARMS PLAT 1982 437.35 1612 LOTS 1 & 2 LITTLEFARMSPLAT 1982 1254 17

1613 W 500 FT OF FOL DESC - PART NE 1/4 COM AT NE COR OF SEC TH S ALONG E SEC LINE 576.18 FT TH M 88D 42M W 331 62 FT TH N 23D 37M W 157 FT TH N 64D 38M W 245 FT TH N 46D 35M W 231.82 FT TH N 74D 18M V 274 FT TH N OD 43M W 72.5 FT TO N SEC LINE TH S 89D 17M E ALONG N SEC LINE 1048.56 FT TO BEG

SEC 22 T7N R9W 2.00 A. 1614 PART NE 1/4 COM AT NE COR OF SEC TH S ALONG E SEC LINE 576.18 FT TH N 88D 42M W 331.62 F TH N 23D 37M W 157 FT TH N 64D 38N W 245 FT TH N 46D 35M W 231.82 FT TH N 74D 18M W 274 FT TH N 0D 43M W 72.5 FT TO N SEC LINE TH S 89D 17M E ALONG N SEC LINE 1048.56 FT TO BEG EX W 500 FT & EX E 40 FT OF N 130 FT & EX E 50 FT OF S 446.18 FT OF N 576.18 FT

SEC 22 5.74 A. 1982 1178.44 1615 PART OF NE 1/4 COM 240 FT S ON N&S 1/4 LINE FROM ANG IN N&S HWY 660 FT M/L S OF N 1/4 COR TH I PAR WITH N SEC LINE 210 FT TH S PAR WITH N&S 1/4 LINE 200 FT TH W 210 FT TH N 200 FT TO BEG

SEC 23 1.00 A. 1616 PART OF N 1/2 OF SEC & PART OF GOVT LOT 1 COM AT ANGLE IN N&S HWY ABOUT 660 FT S OF N 1/4 COR TH S 81D 47M E ABOUT 1370 FT TO A PT 500 FT DISTANT N 82D 15M W FROM W LINE OF FALLASBURG PARK DR TH S 10D 12M W 281.61 FT TO NLY LINE OF SD DR TH SWLY ALONG SI HWY LINE TO CL OF PAGE CREEK TH NWLY ALONG CL OF SD CREEK TO N&S 1/4 LINE TH N TO BEG EX COM 400 FT S ON N&S 1/4 LINE FROM ANGLE IN N&S HWY 660 FT M/L S OF N 1/4 COR THE PAR WITH N SEC LINE 210 FT TH S PAR WITH N&S 1/4 LINE

200 FT TH W 210 FT TH N 200 FT TO SEC 23 17.68 A. 1982 929.62 1617 W 330 FT OF E 660 FT OF SE 1/4 SE 1/4 SEC23 10.00 A. 1982 1492.18

1618 S 654 FT OF E 330 FT OF W 1/2 SE 1/4 SE 1/4 SEC 23 4.95 A. 1982 2027.72

1619 PART GOVT LOT 2 COM 346.5 FT N 31D 07M W FROM A PT 537 FT ALONG CL OF COVERED BRIDGE RD FROM N&S 1/4 LINE TH N 1D 07M W 349 FT TH S 58D W 107.5 TH S 32D 24M E 349 FT TH N 58D E 99.72 FT TO BEG

1590 NWFRL 1/4 NWFRL 1/4 EX COM 375 FT S OF NW COR OF SEC TH E 1982 204.49 SEC 24 0.83 A. 1620 N 100 FT OF W 275 FT OF GOVT OT 9 ALSO W 275 FT OF THAT PART OF GOVT LOT 10 LYING SLY OF CL OF SEC31 36.51 A. 1982 689.53 OVERED BRIDGE RD SEC24 4.42A. 1982 626.69

SEC 31 79.68 A. 1982 3003.48 1592 W 1/2 NW 1/4 EX COM AT NW 1621 PART GOVT LOT 3 COM 1050.63 FT S 52D 15M W FROM CEN OF SEC COR OF SEC TH S ALONG W SEC LINE TH S 14D 19M E 132 FT TH S 78D 33M 295.0 FT TH E PERP TO W SEC LIN W 198 FT M/L TO CONT 627 FT ON LT 295.0 FT THIN PAR WITH W SEC LINE BANK OF FLAT RIVER TH NWLY O N SEC LINE TH W ALONG N SE ALONG SD CONT LINE 132 FT M/L TO LINE TO BEG & EX COM 579.70 FT FROM NW COR OF SEC TH S 85 FT TH E TO SWLY LINE OF STL M37 RELO A LINE BEARING S 77D 18M W FROM BEG TH N 77D 18M E 198 FT M/L TC CATED TH SELY ALONG SD SWL LINE TO W 1/8 LINE TH N TO N SEC SEC24 0.60 A. LINE TH W TO BEG & EX COM 1420.0 T S ALONG W SEC LINE FROM NW

1622 PART OF GOVT LOT 5 COM ON L OF MONTCALM AVE AT A PT 495 FT S & 970 FT W FROM E 1/4 COR TH W TO CONT 672 FT ON LT BANK OF FLAT RIVER TH SLY ALONG SD CONT LINE TO A LINE PAR WITH & 546.7 FT N FROM S 1/8 LINE TH E TO SD CL TH NWLY ALONG SD CL TO BEG SEC 24 1.98 A. 1982 610.45

1982 691.6(

Totals of Taxes, Interest and Charges Due In Said Years Sec. Pace Acrel Vest **Dollars** Cents

> **TOWNSHIP OF VERGENNES TOWN 7 NORTH RANGE 9 WEST**

1623 SW FRAC OF SW 1/4 SEC 25 6.80 A. 1982 188.53 1624 THAT PART OF GOVT LOT 10

LYING ELY OF CL OF FLAT RIVER DR SEC 26 6.00 A. 1982 226.39 1625 W 137.0 FT OF E 850.0 FT OF N 150.0 FT OF S 363.0 FT OF SE 1/4 ALSO 163.0 FT OF S 213.0 FT OF THAT PART OF SE 1/4 LYING ELY OF ELY LINE OF LINCOLN LAKE AVE AS RELO-CATED IN 1973 /100 FT WIDE/ EX E 713.0 FT & EX THAT PART OF N 138.0 FT OF S 188.0 FT OF SE 1/4 LYING WLY OF A LINE WHICH IS 170.63 FT E FROM PAR WITH CL OF SD AVE & EX THAT PART OF N 128.0 FT OF S 178.0 FT OF SE 1/4 LYING ELY OF A LINE WHICH S 170.63 FT E FROM & PAR WITH CL OF SD AVE & WLY OF A LINE WHICH S 201.63 FT E FROM & PAR WITH CL OF SD AVE

SEC27 1.70A. 1982 1239.14 1626 PART NE 1/4 COM 379.48 FT S ALONG E SEC LINE FROM NE COR OF SEC TH S ALONG E SEC LINE 140.52 FT TH W PERP TO E SEC LINE 310.0 FT TH N PAR WITH E SEC LINE 140.52 FT TH E 310.0 FT TO BEG SEC 30 1.00 A. 1982 623.42

1627 W 430.00 FT OF E 826.00 FT OF NE 1/4 EX N 1320.00 FT SEC 32 12.85 A. 1982 280.39 1628 W 371.64 FT OF E 1348 FT OF

N 1320 FT OF NE 1/4 EX N 734 FT SEC 32 5.00 A. 1982 491.42 1629 S 165 FT OF E 264 FT OF SE 1/4 SEC 32 T7N R9W 1.00 A.

1630 E 497.0 FT OF W 993.99 FT OF S 879.48 FT OF SE 1/4 SEC 33 10.03 A. 1982 388.67

1631 PART SE 1/4 COM 220.70 FT W ALONG S SEC LINE FROM SE COR OF SEC TH N PERP TO S SEC LINE 29 FT TH W PAR WITH S SEC LINE 294 F TH N PERP TO S SEC LINE TO N LINE OF S 616.0 FT OF SE 1/4 TH E PAR WITH S SEC LINE TO W LINE OF RELO CATED ALDEN NASH AVE /100 F WIDE/ TH SLY ALONG WLY LINE O SDAVE TO S SEC LINE TH W TO BEG SEC 33 4.10 A. 1982 264.26 1632 PART OF NE 1/4 COM ON E SEC LINE 354.22 FT N OF E 1/4 COR T NWLY PAR WITH CL OF LINCOLN LAKE

AVE 350.34 FT TH NELY PERP TO SD CL 208.71 FT TO SD CL TH SELY 67.08 FT ALONG SD CL TO E SEC LINE TH S 351.85 FT TO BEG SEC 34 T7N R9W 1.00 A. 1982 929.62

1633 W 1/2 OF THAT PART OF S 330 FT OF N 380 FT OF NE 1/4 LYING W OF CL OF LINCOLN LAKE & E OF E LINE OF C&O RR R/W /100 FT WIDE/

SEC 34 2.42 A. 1982 280.48 1634 PART OF SEC'S 35 & 36 COM AT NE COR OF SEC 35 TH W ALONG N SEC LINE 549.3 FT TH S 19D 27M W 463.9 FT TH N 68D W TO CL OF FLAT RIVER DR & BEG OF THIS DESC - TH S 22D W ALONG SD CL 1277 FT TH S 68D E 500 FT M/L TO CONTOUR 642 FT TH NELY ALONG SD CONTOUR O A PT 1224 FT S OF N SECUN TH W TO A PT 760 FT E OF SD CL TH N 64D 30M E 294.3 FT TH N 47D 30M E 302 FT TH N 31D 30M E 176 FT TH N 23D 40M E 279 FT TH N 11D 30M E 516 TO N LINE OF SEC 36 AT A PT 286 FT E OF NW COR OF SEC 36 TH V ALONG N SEC LINES TO CL OF FLAT RIVER DR TH SWLY ALONG SD CL TO

SEC'S 35 & 36 T7N R9W 44.68 A. 1982 1930.3 1635 S 55.75 FT OF W 92 FT OF LO 70 ALSO N 59.25 FT OF W 92 FT OF

ELSWORTH'S ADD 1982 240.59 1636 COM AT NE COR OF SEC 35 TH W 764.3 FT TH S 22D W 1660 FT TH S SBD E 500 FT M/L TO CONTOUR 642 FT & BEG OF THIS DESC TH NELY LONG SD CONTOUR LINE TO A PT 1224 FT S FROM N SEC LINE TH E TO T BANK OF FLAT RIVER TH SWLY LONG SD RIVER BANK TO A PT S 68D FROM BEG TH N 68D W TO BEG EING PART OF GOVT LOT 1 OF SEC 35 & NWFRL 1/4 OF SEC 36

SEC'S 35 & 36 T7N R9W 19.8 A 1982 334.58

CITY OF CEDAR SPRINGS TOWN 10 NORTH RANGE 11 WEST 637 W 125 FT OF E 363 FT OF S 60 FT OF N 423 FT OF NW 1/4 SE 1/4 SEC 25 0.17 A. 1982 177.11 1638 PART SE 1/4 COM 423 FT S OF COR NW 1/4 SE 1/4 TH W 363 F H S 121.5 FT TH E 181 FT TH N 104.5 TH E 182 FT TH N 17 FT TO BEG SEC 25 0.57 A. 1982 830.02 1639 S 104.5 FT OF N 544.5 FT OF E

82 FT OF NW 1/4 SE 1/4 SEC 25 0.43 A. 1982 896.4 640 S 115.5 FT OF N 660 FT OF E 82 FT NW 1/4 SE 1/4

SEC 25 0.48 A. 1982 250.23 PART SE 1/4 COM 340 FT S & 560 FT E FROM NW COR OF SE 1/4 TH 100 FT TH E 167 FT TH N 100 FT TH W 167 FT TO BEG SEC 25 0.38 A. 1982 1216.67

642 LOT 6 BLK 8 VILLAGE OF CEDAR SPRINGS 1982 807.13 1643 W 100 FT OF LOT 7 BLK 8

VILLAGE OF CEDAR SPRINGS 114.44 1644 LOTS 2 3 6 & 7 BLK 6

VILLAGE OF CEDAR SPRINGS 1982 163.18 1645 S 58 FT OF LOT 4 BLK 21 VILLAGE OF CEDAR SPRINGS

1646 S27FTOFN38FTLOT4BLK28 VILLAGE OF CEDAR SPRINGS 1982 845.47

1647 S 28 FT OF LOT 4 BLK 28 VILLAGE OF CEDAR SPRINGS 845,47 1648 N 30 FT OF LOT 5 BLK 28

VILLAGE OF CEDAR SPRINGS 1649 S 23 FT OF N 46 FT OF E 56 FT OF LOT 5 BLK 37

VILLAGE OF CEDAR SPRINGS 1982 566.99 1650 LOTS 5 & 8 BLK 51

VILLAGE OF CEDAR SPRINGS 1982 949.91 1651 LOT 3 BLK 52

VILLAGE OF CEDAR SPRINGS 1982 1054.24 1652 LOT 2 BLK 52 **VILLAGE OF CEDAR SPRINGS**

1982 252.14 1653 LOT 1 BLK 52 VILLAGE OF CEDAR SPRINGS 1982 918.03

1654 LOT1&N8FTOFLOT4BLK62 VILLAGE OF CEDAR SPRINGS 1982 984.73 1855' LOT 13 BLK 64 VILLAGE OF CEDAR SPRINGS 1982 678.05

1656: LOTS 3 & 4 BLK 75 VILLAGE OF CEDAR SPRINGS 1982 961.12

1657 LOTS 5 & 6 BLK 75 VILLAGE OF CEDAR SPRINGS 323.31 1982 1658 S33FTOFLOTS567&8BLK87 VILLAGE OF CEDAR SPRINGS

CITY OF CEDAR SPRINGS TOWN 10 NORTH RANGE 11 WEST

Totals of Taxes,

Interest and

Charges Due in Said Years

Dollars Cents

1659 N 112 FT OF W 112 FT OF LOT 1 BLK 72

VILLAGE OF CEDAR SPRINGS 1982 624.01 1860 PART OF LOT 2 BLK 72 COM 41.25 FT S FROM NW COR OF SD LOT TH S 90.75 FT TH E TO WLY LINE OF PENN CENTRAL RR R/W /100 FT WIDE TH NELY ALONG SD RR R/W TO A PT E FROM BEG TH W TO BEG VILLAGE OF CEDAR SPRINGS

1661 E 1/2 OF LOT 1 & PART OF LO 7 COM AT SE COR OF LOT 1 S 8 RDS W 4 RDS N 8 RDS E TO BEG BLK 71 VILLAGE OF CEDAR SPRINGS 1982 217.23 1662 W 1/2 OF LOT 1 BLK 70

VILLAGE OF CEDAR SPRINGS 1982 1663 E 1/2 OF LOT 1 BLK 70 VILLAGE OF CEDAR SPRINGS 430.50

1982 637.26 1684 NW 1/4 NW 1/4 SW 1/4 NE 1/4 SEC 36 2.50 A. 1982 497.36 1665 S 142.75 FT OF N 208.75 FT OF W 264 FT OF S 3/4 W 1/2 SW 1/4 NE 1/4 SEC36 0.86A. 1982 1402.46

CITY OF CEDAR SPRINGS TOWN 10 NORTH RANGE 10 WEST 1866 W 1/2 OF LOTS 7 & 10 ALSO E 1/2 OF VAC PORTION OF FIRST ST ADJ THERETO ON THE W VILLAGE OF CEDAR SPRINGS

1982 845.47 1667 LOTS 2 & 3 ALSO W 1/2 LOTS 6 7 & 10 BLK 2 ALSO THAT PART OF VAC PORTION OF GRANT ST COM AT NE COR LOT 8 BLK 3 TH E 33 FT TH S 132 FT TH E 33 FT TH N TO NW COR BLK 2 TH W 66 FT TH S 198 FT TO BEG VILLAGE OF CEDAR SPRINGS

1982 984.73 1668 LOTS 1 4 & 5 & E 1/2 OF LOTS 8 & 9 BLK 3 ALSO THAT PART OF VAC PORTION OF GRANT ST COM AT SE COR OF BLK 3 TH E 33 FT TH N 132 FT TH W 33 FT TH S 132 FT TO BEG

VILLAGE OF CEDAR SPRINGS 1982 1263.22 1669 LOT 3 BLK 16 VILLAGE OF CEDAR SPRINGS

1982 915.10 1670 LOT 5 BLK 18 VILLAGE OF CEDAR SPRINGS

1982 837.50 1671 LOT 9 ALSO W 1/2 LOT 10 BLK VILLAGE OF CEDAR SPRINGS

1982 1243.44 1672 _S 16 FT OF LOT 5 EX W 33 FT ALSO LOT 8 EX W 33 FT BLK 29 VILLAGE OF CEDAR SPRINGS

1673 W 1/2 LOTS 1 & 4 EX S 12 FT OF E 8 FT BLK 55 VILLAGE OF CEDAR SPRINGS

1982 933.33 1674 W 1/2 OF LOTS 1 & 4 BLK 59 VILLAGE OF CEDAR SPRINGS

1980 247.77 1981 888.35 1982 462.59 TOTAL 1598.71

1875 W 1/2 OF LOTS 1 & 4 BLK 58 VILLAGE OF CEDAR SPRINGS 1676 E 1/2 OF LOTS 1 & 4 BLK 58

VILLAGE OF CEDAR SPRINGS 1982 1165.49 1677 W 206 FT OF S 100 FT OF N 936 FT OF NW 1/4 EX THAT PART LYING W OF ELY LINE OF STL US131 SEC 31 0.37 A. 1982 2362.13

1678 E 112 FT OF W 742.5 OF N 346.5 **FT OF NW 1/4** SEC31 0.89 A. 1982 1123.97 1679 N 132 FT OF E 74 FT OF NW 1/4 NW 1/4

SEC 31 0.23 A. 1982 237.01 **CITY OF EAST GRAND RAPIDS**

TOWN 7 NORTH RANGE 11 WEST 1680 LOT 58 HODENPYLPARKADD 1982 2639.45 1681 LOT 57 HODENPYLPARKADD 1982 527.28 1682 LOT 28 LAKEWOOD HILLS SUB 1982 1304.60 1683 LOT 5 & S 10 FT OF LOT 4 THE SANFORD LYON PLAT

1684 N 175 FT OF S 208 FT OF THAT PART OF W 1/2 SW 1/4 LYING BE TWEEN E LINE OF BRIARWOOD AVE /48.5 FT WIDE/ & W LINE OF

PLYMOUTH AVE /66 FT WIDE/ EX W 300.5 FT & EX E 39 FT SEC 28 0.80 A. 1982 915.22 685 THAT PART OF SEFRL 1/4 YING SLY OF CHANNEL CONNEC ING FISK & REEDS LAKES & WLY OF REEDS LAKE BLVD /66 FT WIDE/ & ELY OF LAKESIDE DR /86 FT WIDE/ EX COM T A PT ON E LINE OF LAKESIDE D 416.9 FT N OF S SEC LINE TH N 19D 12M W 186 FT TO S BANK OF SD CHAN NEL TH S 76D 06M E ALONG SD S BANK 157.54 FT TH S 65D 16M E ALONG SD BANK 168 FT TH S 26D 24M W 97.81 T TH N 84D 00M W 200 FT TO BEG

SEC 28 5.18 A. 1982 4581.96 1686 THAT PART OF SEFRL 1/4 LYING SLY OF CHANNEL CONNECT-NG FISK & REEDS LAKES & ELY OF REEDS LAKE BLVD /66 FT WIDE/ SEC 28 1.04 A. 1982 3587.76 1687 N 2/3 OF E 110 FT OF LOT 12 WURZBURG'S ADD. 1982 1211.88 1688 E 110 FT OF S 1/3 OF LOT 12.8

E 110 FT OF N 1/3 OF LOT 13 WURZBURG'S ADD. 1982 1122.12 1689 LOT 33 WURZBURG'SADD. 1982 1932.5 1690 LOTS 57 TO 60 INCL EX S 40 FT

OF LOT 60 E REEDADD. 1982 2510.13 691 LOTS 48 & 49 EICHELSDOERFER SUB 1982 225.5

1692 LOT 11 EX W 5 FT & EX S 75 FT OF REMAINDER ALSO THAT PART OF LOT 16 LYING W OF A LINE COM AT A PT ON N LINE OF SD LOT 11.87 FT ELY FROM NW COR OF LOT 16 TH SELY O A PT ON S LINE OF SD LOT 22.14 T E OF SW COR OF LOT 16 EICHELSDOERFER SUB1982 1036.27

1693 LOT 23 EICHELSDOERFER SUB 1982 1676.53 1694 LOTS 3 & 4 PLAT OF SHERMAN PARK

1982 2125.54 1695 W 34 FT OF LOTS 20 & 21 & W 34 FT OF S 26 FT OF LOT 28 & E 10 FT OF S 130 FT OF LOT 37 JUDD'S SUB 1696 E 6 RDS OF LOT 30 EX S 70.0 FT & THAT PART OF LOT 31 LYING WLY OF REEDS LAKE BLVD /66 FT WIDE/

EX S 70.0 FT BOYNTON & JUDD'S LAKE ADD 1697 S 70.0 FT OF E 6 RDS OF LOT 30 & S 70.0 FT OF THAT PART OF LOT LYING WLY OF REEDS LAKE BLVD

66 FT WIDE/ BOYNTON & JUDD'S LAKE ADD 1982 96.24 PART OF LOT 31 COM ON S LINE OF SD LOT 5.9 FT W OF SE COR OF SD LOT TH W 94.1 FT TH N 200 FT

BANNER LAND CO S HARRISON PARK TH E TO E LINE OF SD LOT TH SWLY ALONG SD E LINE TO A PT 34.59 FT N OF SE COR OF SD LOT TH SWLY 35.11 OF SE COR OF SD LOT TH SWLY 35.11 T733 PART OF SEC 13 T7N R12W COM AT NE COR ALPINE AVE & OF PART OF THE SE 1/4 OF NE 1/4 OF SECTION 14 T 7 N R 12 WEST 1982 887.03 OF WHICH IS 11.62 FT E OF NW COR SECTION 14 T 7 N R 12 WEST 1982 887.03 OF WHICH IS 11.62 FT E OF NW COR SECTION 14 T 7 N R 12 WEST 1982 887.03

CITY OF EAST GRAND RAPIDS TOWN 7 NORTH RANGE 11

Sale No Description or Parc Sec. or Acres Years Years Delingu

Totals of Taxes,

Interest and

Charges Due in Said Years

Dollars Cents

BOYNTON & JUDD'S LAKE ADD 1982 1070.38

1699 THAT PART OF LOT 31 LYING ELY OF REEDS LAKE BLVD /66 FT WIDE/ EX COM AT SE COR OF SD LOT TH WLY ALONG SLY LINE OF SD LOT 102.7 FT TO ELY LINE OF REEDS LAKE BLVD TH NLY ALONG ELY LINE OF SD BLVD TO A PT 200 FT N OF SLY LINE OF SD LOT TH E TO ELY LINE OF SD LOT TH SWLY ALONG SD ELY LOT LINE TO BEG

BOYNTON & JUDD'S LAKE ADD 1982 5148.23 1700 PART OF LOT 31 COM AT NE COR OF REEDS LAKE BLVD AKESIDE DR TH N ALONG E LINE O SD BLVD TO A PT 200 FT N OF S LINE OF SD LOT TH S 200 FT TO S LINE OF SD LOT TH WLY ALONG S LINE OF SD LOT 2.7 FT TO BEG

HEREOF BOYNTON & JUDD'S LAKE ADD COMSTOCK HEIP 19.28 1982 1701 LOT 19 OF BLKS 6, 7, 8 1982 8175.18 STOCK PLAT EX PAUL'S SUB 6 LOT 13 BLK 9 1702 E 40 FT OF N 108 FT OF LOT 2 GRAND RAPIDS

PARLEY H. BROWN'S SUB 1982 2624.67 1703 N 40 FT OF LOTS 4 5 & 6

1982 890.74 PAUL'S SUB 1704 LOT 318 OTTAWA HILLS NO.2 1982 1086.40 1705 LOT 490 ALSO THAT PART OF LOT 491 COM AT MOST WLY COR THEREOF TH NLY ALONG WLY LINE THEREOF 30 FT TH SELY TO MOST SLY COR THEREOF TH WLY ALONG SLY LINE THEREOF TO BEG OTTAWA HILLS NO.2 1982 3182.59 1706 S 33 FT OF LOT 5 & N 17 FT OF LOT 6 & S 48 FT OF N 217 FT OF E 50

FT OF LOT 1 ROSS ADD 1982 1553.20 1707 LOT 14 ROSSADD 1982 424.57 1708 N 55 FT OF S 95 FT OF LOTS 3

& 4 ALSO N 55 FT OF S 95 FT OF THAT PART OF LOT 2 LYING W OF SAN JOSE DR BLK 3 RAYMOND PARK ADD 1982 2260.14

1709 LOT 51 ALSON 16 FT OF LOT 52 PARIS HALL PARK ADD 1982 2794.63 1710 LOT 45 PARISHALL PARKADD 1982 2182.54

1711 LOT 22 PARISHALL PARKADD 1982 1958.39 1712 PART LOT 9 COM AT NW COR THEREOF TH SLY ALONG W LINE SD LOT TO SW COR SD LOT TH SELY 216 FT ALONG SLY LINE OF SD LOT TH NELY TO A PT ON N LINE OF SD LOT WHICH IS 240 FT SELY FROM BEG TH NWLY TO BEG EX COM 96 FT SELY ALONG SLY LINE OF SD LOT 9 FROM SW COR THEREOF TH SELY ALONG SD SLY LINE 120 FT TH NELY 136.1 F ALONG A LINE WHICH EXT WOULD INT N LINE OF SD LOT AT A PT 240 FT SELY FROM NW COR SD LOT TH NWLY 120 FT M/L TO A PT ON A LINE 127.0 F NELY FROM BEG & WHEN EXT WOULD INT N LOT LINE AT A PT 120.0 FT SELY FROM NW COR SDLOT TH SWLY 127.0 FT TO BEG ALSO E 1/2 OF THAT PART OF VAC PORTION OF OAKWOOD RD ADJ SD LOT ON THE W **GRIFFITHS LAKE PARK ADD**

LONDON'S LAKE ADD 1982 2508.03

1715 SLY 22 FT OF LOT 15 & W 1/2

OF VAC ALLEY ADJ THERETO ON THE

E ALSO NLY 48 FT OF LOT 16 WISE & CARRIER'S ALGER PARK ADD

ALSO THAT PART OF SW 1/4 COM ON

MOST SELY COR OF LOT 15 TH NELY

ON N LINE OF SD R/W 8.8 FT TO CL

OF SD ALLEY TH SWLY ON THE PRO-

DUCED CL OF SD ALLEY 61.25 FT TH

NWLY ALONG A LINE WHICH WOULD

NT W LINE OF LOT 16 AT A PT 10.3 FT

NLY FROM SW COR OF SD LOT TO N

LINE OF SD R/W TO BEG

RAVENSWOOD PLAT

LOT 601

1718 LOT 293

1719 LOT 25

1721 LOT 51

PARIS PARK

PARIS PARK

PARIS PARK

1724 LOT 50

1725 LOT 12

ALBERT-BUILDERS

DOWNS ADDITION

122.45 FT TO BEG

PARIS PARK NO.1

PARIS PARK NO.1

PARIS PARK NO.1

PARIS PARK NO.1

1730 LOT 903

1731

PLAT

1732 LOT 69

NW 1/4 OF

LOT 375

LOT 382

SEC 34

INE OF SD R/W TH NELY ALONG N

CITY OF EAST GRAND RAPIDS

TOWN 6 NORTH RANGE 11 WEST

1716 S 1/2 OF FOLLOWING DESC

THAT PART OF LOTS 648 649 650 8 651 LYING BET THE PRODUCED S

LINE OF N 53.5 FT OF LOT 58 OF RAVENSWOOD PLAT & THE PRO-DUCED S LINE OF LOT 60 OF

PARIS PARK NO.3 1982 415.22

PARIS PARK NO.3 1982 635.22

RAVENSWOOD PLAT 1982 2363.59

RAVENSWOOD PLAT 1982 2148.05

RAVENSWOOD PLAT 1982 1257.31

1722 LOT 124 & SELY 2.5 FT OF LOT

1726 THAT PART OF LOTS 316 & 31

COM ON W LINE OF LOT 316 41 FT SLY

FROM NW COR OF LOT 316 TH NLY

ON W LINE OF LOTS 316 & 317 50 FT TH ELY 133.48 FT TO A PT ON E LINE

OF LOT 317 22.3 FT NLY FROM SE COR

OF LOT 317 TH SLY 54,48 FT ON E LIN

OF SD LOTS TO A PT 32.18 FT SLY

FROM NE COR OF LOT 316 TH WLY

1727 LOT 343 EX COM AT NE COR

THEREOF TH WLY ALONG N LOT LINE

2 FT TH SLY TO SE COR OF SD LO

TH NLY ALONG E LOT LINE TO BEG

CITY OF GRAND RAPIDS

TOWN 7 NORTH RANGE 12 WEST

PANFIL S ASSESSOR S PLAT NO 49

1/4 OF SECTION 13 T7N R12W

OF PART OF THE NW 1/4 OF THE NW

OF THE N 1/2 OF THE SW 1/4 OF THE

SEC 13 T7N R12W LYING W OF

PENNSYLVANIA RR CO RT OF WAY &

LYING S OF A LINE DRAWN PAR TO

HE E & W 1/8 LINE IN THE NW 1/4 OF

SAID SEC & 383 FT S OF THE SAID 1/8

LINE ALSO LOTS 59, 60 & 61 OF BAN-

NER LAND COS HARRISON PARK

1982

25118.15

1982 879.94 ALL THAT PART OF THE S 1/2

1720 LOT 241 & E 1/2 OF LOT 242

PARIS ROAD UPLANDS 1982 1391

1723 LOT 33 & E 1/2 OF LOT 34

N LINE OF ABANDONED RR R/W AT

1713 LOT 7

1714 LOT 2

LAKE DRIVE HOME SITES

1982 784.58

1982 2526.10

1982 1837.71

1982 2800.17

1982 1909.75

1982 3188.18

1982 2596.36

1982 1570.4

1982 500.10

1982 940.33

1982 2303.84

HEATHER

	Frand Valley Ledger - Wednesday, I	
Sele No. Description or Parcel or Pa	Sale No. Description or Parcel Sac. or Bik Acrea Parcel Delinch Delinch Dollars Cents	Sale No.
CITY OF GRAND RAPIDS TOWN 7 NORTH RANGE 12 WEST	CITY OF GRAND RAPIDS TOWN 7 NORTH RANGE 12 WEST	CITY OF GRAND RAPIDS TOWN 7 NORTH RANGE 12
RICHMOND ST TH E ON N LINE RICHMOND ST 50 FT N 125 FT W 50		& W 1/4 LINE FROM W LINE OF E 1/2 E 1/2 NE 1/4 SEC 15 T7N R12W 1.03 A.
FT TH S 125 FT TO BEG 1982 1424.55 1734 LOT 48 BANNER LAND CO S HARRISON PARK PLAT	1783 LOT 8 RODENHOUSE VALLEY AVENUE AD- DITION	1982 231.95 1818 LOTS 1 & 2 EX W 68 FT OF SD LOTS ALSO EX E 120 FT OF LOT 1 VLUG PLAT 1982 865.82
1982 540.45 1735 PART OF SEC 13 T7N R12W COM ON N LINE RICHMOND ST 267.83	1784 LOT 14 JUDSON SUB	1819 E 120 FT OF LOT 1 VLUG PLAT 1982 50.40 1820 LOT 189
FT E OF W LINE OF SE 1/4 OF SW 1/4 OF NW 1/4 SD SEC TH N TO A PT ON N LINE SD SE 1/4 OF SW 1/4 OF NW	1785 LOT 22 & S 37.1 FT OF LOT 23	HILL CREST 1982 698.12 1821 LOTS 173 & 174 EX S 33 FT HILL CREST 1982 1216.71
1/4 270 FT E OF SD W LINE E TO E LINE SD SE 1/4 OF SW 1/4 OF NW 1/4 STON LINE RICHMOND ST W TO BEG	BLK 2 & W 1/2 OF VACATED ALLEY ADJ SD PARCEL ON THE EAST GROVE & BREWER S ADDITION 1982 2181.32	1822 LOT 144 HILL CREST 1982 133.77 1823 LOT 52
1982 28513.05 1736 LOTS 7 & 8 WOLVEN ADDITION 1982 603.72	1786 LOT 12 BLK 2 & E 1/2 OF VAC- ATED ALLEY ADJ ON THE WEST	HIGHLAND HILLS NO. 1 1982 182.30 1824 S 126.56 FT OF N 1595.06 FT OF E 330 FT OF SE 1/4 EX E 33 FT
1737 LOT 100 EXCEPT E 42 FT THEREOF COMSTOCK HEIRS SUBDIVISION		SEC 15 0.86 A. 1982 392.96 1825 LOT 23 WESTGATE PLAT 1982 1297.23 1826 LOT 2
OF BLKS 6, 7, 8, 9, 10 & 11 OF COM STOCK PLAT EXCEPT LOTS 9 & 10 BLK 6 LOT 13 BLK 9 & RIGHT OF WAY OF	GROVE & BREWER S ADDITION 1982 1114.21	WEST MOORLAND PLAT 1982 2216.70 1827 LOTS 219 & 220
GRAND RAPIDS STREET RY CO 1982 1014.31 1738 LOT 167	20 FT OF LOT 8 BLK 4	LEONARD PLACE 1982 151.46 1828 LOTS 215 216 257 & 258 LEONARD PLACE 1982 1317.80
COMSTOCK HEIRS SUBDIVISION OF BLKS 6, 7, 8, 9, 10 & 11 OF COM STOCK PLAT EXCEPT LOTS 9 & 10 BLK	1982 759.71	1829 LOTS 255 & 256 LEONARD PLACE 1982 1410.40 1830 LOT 252
6 LOT 13 BLK 9 & RIGHT OF WAY OF GRAND RAPIDS STREET RY CO 1982 1240.67	PANFIL S ASSESSOR S PLAT NO. 5 OF PART OF THE NE 1/4 OF THE SE	LEONARD PLACE 1982 116.09 1831 LOT 253 LEONARD PLACE 1982 1035.55
1739 LOT 168 COMSTOCK HEIRS SUBDIVISION OF BLKS 6, 7, 8, 9, 10 & 11 OF COM		1832 LOT 254 LEONARD PLACE 1982 116.09 1833 LOT 297 & E LY 20 FT OF LOT
STOCK PLAT EXCEPT LOTS 9 & 10 BLI 6 LOT 13 BLK 9 & RIGHT OF WAY OF GRAND RAPIDS STREET RY CO 1982 171.35	OF LOTS 7 TO 20 INCLUSIVE OF INNES & MC REYNOLDS ADDITION	298 LEONARD PLACE 1982 203.24 1834 LOT 266 LEONARD PLACE 1982 1113.33
1740 PART OF LOT 13 BLK 12 COM AT NE COR SD LOT TH W 77 FT S 62 FT E 57 FT N 20 FT E 20 FT TO E LINE	1792 LOT 954 PANFIL S ASSESSOR S PLAT NO 51	LEONARD PLACE 1982 1113.33 1835 LOT 352 & N 1/2 OF LOT 353 LEONARD PLACE 1982 1274.10 1836 LOTS 364, 365 & 366
SD LOT TH N 42 FT TO BEG COMSTOCK S PLAT 1982 121.30 1741 LOT 9 BLK 12	& MC REYNOLDS ADDITION	LEONARD PLACE 1982 59.82 1837 LOT 128 EX S 20 FT OF E 65 FT LEONARD PLACE 1982 66.59
COMSTOCK S PLAT 1982 738.45 1742 S 100 FT OF W 1/2 OF LOT 8 BL 13	& E 92 FT OF LOT 64 HUNTER S SUB OF LOTS 3, 4, 5, 6 & N 1/2 OF LOTS 1 & 2	1838 LOT 120 LEONARD PLACE 1982 116.09 1839 LOT 119
13 COMSTOCK SPLAT 1982 745.50 1743 LOT 9, N 2 FT OF LOT 8 & S 0 FT OF LOT 10	INNES & MC REYNOLDS ADDITION 1982 1742.81 1794 LOT 1009	LEONARD PLACE 1982 1813.55 1840 LOT 33 ALSO S1/2 OF LOT 32 LEONARD PLACE 1982 509.67
DAVID E UHL S SUBDIVISION OF LOTS 10, 11, 12 & 13 BLK 14 COMSTOCK S PLAT 1982 604.10	PANFIL S ASSESSOR S PLAT NO 51 OF LOTS 7 TO 20 INCLUSIVE OF INNES & MC REYNOLDS ADDITION	1841 LOTS 44 & 45 EXC S 4 FT OF SD LOT 45 LEONARD PLACE 1982 1502.34
1744 W 1/2 OF LOT 7 BLK 14 COMSTOCK S PLAT 1982 648.0 1745 E 125.65 FT OF LOT 51	1795 LOT 1020	1842 THAT PART OF FOLLOWING DESCRIP LYING SLY OF S LINE OF TRAIL ST E 1/2 OF W 1/2 OF E 1/2 OF
HARRISON PARK PLAT 1982 688.9 1746 LOT 341 LEONARD & CO S ADDITION	8 MC REYNOLDS ADDITION 1982 759.71 1798 LOT 1027 EX S 40 ET THEREOF	SW 1/4 EX COM ON W LINE THEREOF AT A PT 900 FT S OF NW COR THEREOF TH S 459.62 FT TH N 45D E
1982 802.1 1747 S 33 1/3 FT OF LOT 330 LEONARD & CO S ADDITION	PANFILS ASSESSORS PLAT NO 51 OF LOTS 7 TO 20 INCLUSIVE OF INNES & MC REYNOLDS ADDITION	325 FT TH N 45D W 325 FT TO BEG ALSO EX S 768.45 FT THEREOF SEC 16 T7N R12W 5.85 A.
1982 950.6 1748 S 44 FT OF LOT 189 LEONARD & CO S ADDITION	8 1982 103.29 1797 LOT 1039 PANEL S ASSESSOR S PLAT NO 51	1982 193.89 1843 S 387.5 FT OF W 289.8 FT OF E 666.8 FT OF SE 1/4 SEC 16 T7N R12W 2.56 A.
1982 894.1 1749 E 1/2 OF LOTS 455 & 457 LEONARD & CO S ADDITION 1982 618.2	& MC REYNOLDS ADDITION 1982 710.19	1982 3008.84 1844 COM AT SW COR OF E 1/2 SE 1/4 TH E 495 FT TH N 297 FT TH E 132
1982 618.2 1750 W 1/2 OF LOT 205 LEONARD & CO S ADDITION 1982 688.9	WHITE & BROOKS BROS SUBDIVISION	FT TH S 297 FT TH E 33 FT TH N 1400 FT TH W 165 FT TH N 305.4 FT TH W 495 FT TH S 1705.4 FT TO BEG
1751 LOT 1159 PANFIL S ASSESSOR S PLAT NO 54 OF LOTS 1, 2, 4, 5, 20, 21, 22, 23 & 2	1799 LOT 1048	SEC 20 T7N R12W 23.54 A. 1982 1587.22 1845 PT SE 1/4 COM 400 FT W & 840
OF PATRICK TREGENT S ADD 1982 738.4 1752 LOT 1212 PANFIL S ASSESSOR S PLAT NO 54	9 & MC REYNOLDS ADDITION 1982 688.98 1800 LOT 1049	FT N OF SE COR OF SEC TH N 865.4 FT TH W 425 FT TH S 305.4 FT TH E 330 FT TH S 560 FT TH E 85 FT TO BEG SEC 20 T7N R12W 4.06 A.
OF LOTS 1, 2, 4, 5, 20, 21, 22, 23 & 2 OF PATRICK TREGENT S ADD 1982 540.4 1753 LOT 1225	4 OF LOTS 7 TO 20 INCLUSIVE OF INNES & MC REYNOLDS ADDITION 5 1982 766.79	1982 370.71 1846 COM 660 FT W AND 1312 FT N OF SE COR OF SEC TH N 88 FT TH E 165 FT TH S 88 FT TH W 165 FT TO BEG
PANFIL S ASSESSOR S PLAT NO 54 OF LOTS 1, 2, 4, 5, 20, 21, 22, 23 & 2 OF PATRICK TREGENT S ADD 1982 519.2	& MC REVNOLDS ADDITION	SEC 20 T7N R12W 0.31 A. 1982 38.45 1847 S 1312 FT OF W 165 FT OF E 660 FT OF SE 1/4 EX S 840 FT OF E
1754 LOT 47 HARRISON S SECOND ADDITION 1982 1049.7	1802 LOT 1051 PANEIL S ASSESSOR S PLAT NO 51	155 FT SEC 20 T7N R12W 1.98 A. 1982 200.97
1755 S 1/2 OF LOTS 26 & 27 DIEKEMA ADDITION 1962 936.5 1756 LOT 22	1803 LOT 1054	1848 S 297 FT OF E 132 FT OF W 627 FT OF E 1/2 SE 1/4 SEC 20 T7N R12W .90 A. 1982 172.67
HARRISON S SECOND ADDITION 1982 636.1 1757 N 32 FT OF LOT 23 HARRISON S SECOND ADDITION	& MC REYNOLDS ADDITION	1849 LOT 1 EX S 100 FT & EX E 100 FT OF REMAINDER POSECREST 1982 2485 47
1982 738.4 1758 LOT 10 & N 2 FT OF LOT 11 VAN LEEUWEN S SECOND WEST SID	HUNTER'S SUBDIVISION	SHAWMUTPARK 1982 2612.75 1851 LOT 38
ADDITION 1982 795.0 1759 W 31 FT OF LOT 1	7 JALDRICH SMITH S SUB	1852 LOT 11 ALSO LOT 12 EX S 75 FT RLEDISON PLAT 1982 1501.72
VAN LEEUWEN S SECOND WEST SID ADDITION 1982 316.2	SUB OF LOTS 6, 7, 8, 9, 10, 11, 12 & 18 OF P TREGENT S SUBDIVISION	1854 W 50 FT OF E 303 FT OF N 1/2
1760 LOT 408 LEONARD & CO S ADDITION 1982 1099.	1806 W 63 FT OF N 18 FT OF LOT 32 & W 63 FT OF LOT 33	SE 1/4 SE 1/4 NW 1/4 EX N 27 FT THEREOF SEC 22 T7N R12W 0.34 A. 1982 1191.15
1761 LOT 291 LEONARD & CO S ADDITION 1982 1431.	1001 100.01	1855 LOT 2 EX S 170 FT BIDGEWOOD ADDITION 1982 1403 32
1762 LOT 230 LEONARD & CO S ADDITION 1982 915.	1807 LOT 1079 PANFIL S ASSESSOR S PLAT NO 52 OF LOT 30 & PART OF LOTS 1 & 2 OF INNES & MC REYNOLDS ADDITION	HIGHLAND HILLS ADDITION
LEONARD & CO S ADDITION 1982 1014. 1764 W 85 FT OF LOT 239	1982 799.59	OF N 12 FT OF LOT 2 FAIRVIEW ADDITION ALSO PART NE 1/4 NE 1/4 COM 483.1 FT W ALONG SEC
LEONARD & CO S ADDITION 1982 1792. 1765 LOT 23	COR SD LOT ELY TO BEG	ALONG N SEC LINE 53.1 FT TO EXT E
WIELAND ADDITION /1889/ 1982 730. 1766 LOT 14	SUB OF LOTS 6, 7, 8, 9, 10, 11, 12 & 18	53.3 FT TO A PT 226.8 FT S FROM BEG TH N TO BEG EX THAT PART LYING N
WIELAND ADDITION /1889/ 1982 490. 1767 LOT 146	94 1982 943.61 TOTAL 1906.08	CL OF LEONARD ST SEC 22 1982 696.36
PANFIL S ASSESSOR S PLAT NO. 8 OF PART OF THE SE 1/4 OF THE S 1/4 OF SECTION 13 T 7 N R 12 W AL LOT 280 LEONARD & CO S ADDITION	W HUNTER S SUB OF LOTS 3, 4, 5, 6 & N 30 1/2 OF LOTS 1 & 2	1858 PART NE 1/4 NE 1/4 COM 433.1 FT W ALONG N SEC LINE FROM NE COR OF SEC TH W ALONG N SEC LINE 50.0 FT TH S 226.8 FT TH ELY 50.1 FT
1982 879 1768 W 54 FT OF LOT 281 LEONARD & CO S ADDITION	94 1982 922.38 1810 LOT 38	TO A DT 224 2 ET & EDOM BEG TH M
1982 434 1769 N 1/2 OF LOT 250 LEONARD & CO S ADDITION	INNES & MC REYNOLDS ADDITION 1982 674.85	OF LEONARD ST SEC 22 T7N R12W 0.20 A. 1982 1212.60
1982 490 1770 S 1/2 OF LOT 250 LEONARD & CO S ADDITION 1982 462	94 1811 LOT 6 J ALDRICH SMITH S SUB OF LOTS 39 TO 58 INC TREGENT S 64 SUB OF LOTS 6, 7, 8, 9, 10, 11, 12 & 18	1859 THAT PART OF NE 1/4 OF SEC 22 T7N R12W COM 660 FT S OF NE COR OF SD SEC TH W 270 FT TH S 8 FT TH E 270 FT TH N 85 FT TO BEC
1771 LOT 241 EXCEPT E 41 THEREOF LEONARD & CO S ADDITION	FT OF P TREGENT S SUBDIVISION 1982 1113.33 1812 LOT 36	0.53 A 1982 993.1 1860 PART NE 1/4 COM 495.85 FT 9
1982 756 1772 LOT 162 LEONARD & CO S ADDITION 1982 1431	 WHITE & BROOKS BROS SUBDIVISION 1982 922.38 	SEC TH S ALONG E SEC LINE 73 F
1982 1431 1773 E 70 FT OF LOT 160 LEONARD & CO S ADDITION 1982 1000	PANFIL S ASSESSOR S PLAT NO 53 OF LOTS 13, 14, 15, 16, 17 & 19 OF	73 FT TH E TO BEG
1774 E 73 FT OF LOT 130 LEONARD & CO S ADDITION 1982 589	1962 1346.76	STONE HILLS 1982 1038.0 1862 LOT 46
1775 S 31 FT OF LOT 124 LEONARD & CO S ADDITION 1982 632	OF LOTS 13, 14, 15, 16, 17 & 19 OF	1982 1459.9 1863 W 44 FT OF LOT 40 CHERRY HILLS HOMESITES
1776 LOTS 146 & 148 WIGHT S ADDITION 1982 1328 1777 S 22 FT OF LOT 176 & N 24	04 1815 W 20 5/6 FT OF LOT 2 FT A B MASON S SUBDIVISION 1982 724.34	1982 791.8 1864 E 67 FT OF LOT 39 CHERRY HILLS HOMESITES
OF LOT 178 WIGHT'S ADDITION 1982 344 1778 LOTS 142 & 144 WIGHT'S ADDITION 1982 521	.85 1816 LOT 1103 PANFIL S ASSESSOR S PLAT NO 52 OF LOT 30 & PART OF LOTS 1 & 2 OF	1865 LOT 87
WIGHT S ADDITION 1982 521 1779 LOTS 65 & 66 WIGHT'S ADDN 1982 1516 1780 LOT 21	1982 1247.73 1817 SE 1/4 SE 1/4 NE 1/4 EX N 264	ALONG S SEC LINE FROM SW COR O SEC TH W ALONG S SEC LINE 175.0 FT TH N OD 11M W 234.12 FT TH N PA
PANFIL S ASSESSOR S PLAT NO. OF PART OF THE SE 1/4 OF NE 1/4	2 FT & EX S 331.38 FT & EX THAT PAR 2 LYING W OF A LINE THE N TERMINUS OF OF WHICH IS 11.62 FT E OF NW COP	WITH W SEC LINE TO A PT 389.01 F

N OF S SEC LINE TH E PAR WITH S SECLINE TO A PT 389.01 FT N PAR WITH W SEC LINE FROM BEG TH S TO

Sale No. Sale No. Sale No. Charges Due Interest and Charges Due in Sald Years Dollars Cents Dollars Cents	No. ription or Bik.	Totals of Taxes. Interest and	No. ription rcel or Bik.	Totals of Taxes, Interest and	No. ription or Bik.	Totals of Taxes, Interest and	No. ription or Bik. b for h	Totals of Ta Interest and
e e d u d d d d d d d d d d d d d d d d	Sale Ocr P Sec Acr Vear Vear	in Said Years Dollars Cents	Sale Oer P Sec. Sec. Yean Whit	in Sald Years Dollars Cents	Sale Dea or P Sec Acri Acri Acri Dell	in Said Years Dollars Cents	Sale Or Post Sec Acri Vas White	In Said Year Dollars Cen

CITY OF GRAND RAPIDS TOWN 7 NORTH RANGE 12 WEST

SEC 22 T7N R12W 1.56 A.

1982 544.00 1867 PART SW 1/4 COM 684.75 FT E ALONG S SEC LINE & 389.01 FT N PAR WITH W SEC LINE FROM SW COR OF EC TH N PAR WITH W SEC LIN 883.31 FT TH W PAR WITH S SEC LINE 431.65 FT M/L TO A LINE 253 FT FROM & PAR WITH W SEC LINE TH 895.25 FT PAR WITH W SEC LINE TH W 63.48 FT PAR S SEC LINE TH S PAR W SEC LINE 150 FT TH E PERP TO W SEC LINE 320 FT TH N PAR WITH W EC LINE TO A PT W FROM BEG THE SEC 22 T7N R12W 9.98 A.

1982 6962.48

	196	5 0905	.40
1868 LOT 91			
BIRCH HILL	108	2 215	10
	100	6 614	
1869 LOT 254			-
SHAWMUT HILLS		2 1940	80
1870 LOT 42 & I			
SHAWMUT HILLS	198	2 683	47
1871 LOTS 43 8	44		
BIRCHHILL		2 894	68
1872 LOT 291 8	100	TOFIL	OT
	WLT 111	UPL	01
290	and the last		
SHAWMUT HILLS			
1873 S 170 FT (DF W 80 FT	OFES	129
FT OF SW 1/4 OF	SE 1/4 OF		-
0EC 22 T7N	DI THE OF		
SEC 22 T7N	PETZW		
EXCEPT S 40	FT THEN	EOF P	OH
STREET			
	198	2 1863	.04
1874 LOT 9			
EL KINSEY ADDIT	100	9 1070	00
1875 LOT 16 &	NUME ET	E LOT	45
	W 15 FI (JF LUT	10
BLK 2			
WHITE S SECON	D ADDITIO	N	
		2 1474	04
1876 LOT 27 BL			100.0
WHITE S THIRD			
WHITE S THIND			-
		2 627	
1877 E 33 FT O	F N 44 FT	OF LOT	16
BLK 2 & E 33 FT	OF LOT 17	BLK 2	
WHITE S THIRD	ADDITION		
THILE O THIND		2 950	68
		e 900	00
1878 LOTS 115			
HARRISON S FO			
		2 1219	
1879 N 132 FT (DE E 135 E	TOFS	1/2
1010 14 132 11	1 1 1 1 1 1 1 1	11 414 0	£ **

OF NE 1/4 OF SW 1/4 OF NW 1/4 OF SEC 23 T7N R12W EXCEPT E 17 FT. THEREOF FOR

880 LOT2 EXCEPTE 5 FT THEREOF BRISTOL CITY VIEW ADDITION 1982 1177.01 1881 LOTS 192 & 193 EXCEPT S 18.72 FT OF SD LOT 192 HARRISON S FOURTH ADDITION 1982 1990.35

1882 LOT 14 BLK 1 NELSON W NORTHROP S THIRD ADDI-1982 518.20

1883 LOT 16 BLK 1 A O CROZIER S ADDITION 1982 406.24

1884 N 9.66 FT OF LOT 16 BLK 2 & S 30 FT OF LOT 17 BLK 2 NELSON W NORTHROP S THIRD ADDI-

LOT 2 BLK 2 & S 8 FT OF LOT 1 ALK 2 & N 12 1 2 FT OF LOT 3 BLK 2 NELSON W NORTHROP S THIRD ADDI-

1886 LOT 4 BLK 2 & S 19 1/2 FT OF LOT 3 BLK 2 ALSO N 3 FT OF LOT 5

NELSON W NORTHROP S THIRD ADDI-1982 429.83 1887 LOT 15 BLK 3

GELOCK & VAN BREE S ADDITION 1982 37.12 1888 THAT PART OF LOTS 2 & 3 BLK 1 LYING S LY OF A LINE COM 1 FT S OF NW COR OF SD LOT 3 TH E LY TO APT1FTNOFSECOROFSDLOT2 GELOCK & VAN BREE S SECOND AD-

1982 1084.24 1889 W 37 FT OF S 80 FT OF LOT 16 STOCKING S SECOND ADDITION 1982 964.82

ELMGROVE ADDITION 1982 1021.40 892 LOT 15 BLK 2 ELMGROVE ADDITION 1982 46.37 893 LOT 22 BLK 3 ELMGROVE ADDITION 1982 1100.20 894 W LY 20 FT OF LOT 3 BLK 3 & E LY 20 FT OF LOT 4 BLK 3 LMGROVE ADDITION 1982 895 LOT 7 BLK 5 & N 20 FT OF LOT LMGROVE ADDITION 1982 842.53 1896 LOT 20 BLK 5 ELMGROVE ADDITION 1982 1226.83

1897 LOT 3 BLK 6 ALSO LOT 219 PANFILS ASSESSORS PLAT NO 12 OF PART OF THE SW 1/4 OF THE NE 1/4 OF SEC 23 1934 LOT 4 & E 1/2 OF LOT 5 BARKER & VEDDER S ADDITION

1982 879.94 898 PART OF LOT 5 BLK 8 COM AT NW COR OF SD LOT THE 42 FT ALONG N LINE OF SD LOT TH SLY TO A PT ON LINE OF SD LOT WHICH IS 40 FT E F SW COR OF SD LOT TH W TO SW OR OF SD LOT TH N TO BEG ELM GROVE ADDITION 1982 1120.41 1899 PART OF LOT 11 COM 10 FT N OF SW COR LOT 11 TH E AT RT ANG-ES TO LINCOLN AV 62 FT TH S TO A H A VEDDER S SUBDIVISION T 5 FT N OF S LINE SD LOT TH E PAR WITH S LINE OF SD LOT, 13 FT TH N PAR WITH LINCOLN AVE TO THE NE LY LINE OF SD LOT TH NW LY ALONG D LOT LINE TO THE INTERSECTION SD LOT LINE WITH A LINE AT RT INGLES TO LINCOLN AVE FROM A PT LONG SD LINE AT RT ANGLES TO LINCOLN AVE TH S 26 FT TO BEG **JUNNEMAN & REED ADDITION**

1900 THAT PART OF LOT 5 & OF S 34 FT OF LOT 6 BLK 4 LYING E OF A LINE COM 40.95 FT E OF SW COR OF SD OT 5 TH NLY 100 FT TO A PT WHICH S 43.3 FT E OF W LINE OF SD LOT 6 EX E 40 FT THEREOF STOCKING & SMITHS SUB

OF STOCKING & ALLENS ADDITION 1982 39.67 1901 S1/20FE90FT0FL0T2BLK4 STOCKING & SMITH S SUB OF STOCKING & ALLEN S ADDITION

1982 858.73 1902 LOT 11 BLK 3 STOCKING & SMITH S SUB OF STOCKING & ALLEN S ADDITION

1982 186.1 1903 LOT 6 BLK 3 STOCKING & SMITH S SUB OF STOCKING & ALLEN S ADDITION

1982 872.88 1904 PART OF LOTS 3 & 4 BLK 3 COM AT SE COR SD LOT 4 TH W 87.95 FT N 98.4 FT E 14.85 FT S LY 39.03 FT TO PT 75.03 FT W & 58 85 FT N OF BEG TH E 75.03 FT TH S 58.85 FT TO BEG TOCKING & SMITH S SUB OF STOCKING & ALLEN S ADDITION 1982 1813.55

1905 LOT 1 BLK 2 STOCKING & SMITH S SUB OF STOCKING & ALLEN S ADDITION

CITY OF GRAND RAPIDS TOWN 7 NORTH RANGE 12 WEST

1906 E LY 110 FT OF W LY 155 FT OF PANFIL S ASSESSOR S PLAT NO. 17 OF PART OF THE SW 1/4 OF SECTION 23 T 7 N R 12 WEST

1907 LOT 271 EX COM AT SW COR OF SD LOT TH N ALONG W LOT LINE 170 FT TH E PERP TO W LOT LINE 131.21 FT TO E LOT LINE TH S 211.64 FT TO SE COR OF SD LOT TH NWLY 137.48 FT TO BEG PANFILS ASSESSORS PLAT NO. 17

1982 1070.92 1908 N 50 FT OF LOTS 33, 34 & 35 FASTONE ADDITION 1982 915.31 1909 LOT 38 FASTONE ADDITION 1982 582.89

1910 LOT 53 FASTONE ADDITION 1982 787.98 1911 PART OF LOTS 12 & 13 BLK 3 COM AT NW COR OF LOT 12 TH S LY ALONG W LINE SD LOT, 33 FT E LY TO E LINE LOT 13 TO A PT 40 FT N OF SE COR LOT 13 N LY TO NE COR LOT 12 W LY 125 FT TO BEG W LY 125 FT TO BEG HG STONE SADDITION 1982 674.85

1912 PART OF LOT 13 BLK 3 COM AT SW COR SD LOT TH N LY 32 FT E TO A PT ON E LY LINE OF SD LOT, 20 FT N OF SE COR OF SD LOT S 20 FT TO SE COR OF SD LOT W 120 FT TO BEG HGSTONESADDITION 1982 203.65 1913 LOT 9 BLK 3 HGSTONESADDITION 1982 500.62 1914 LOT 8 BLK 3

HGSTONES ADDITION 1982 1106.28 1915 N 1/2 OF S 2/3 OF LOT 6 BLK 1 H G STONE S SECOND ADDITION 1982 357 7 1916 LOT 12 BLK 5 & W 1/2 OF LOT 11 BLK 5

HGSTONES ADDITION 1982 703.12 1917 LOTS 1, 2 & 3 EXC E 120 FT OF SD LOTS HARRISON S ADDITION 1982 70.13

1918 LOT 46 HARRISON S ADDITION 1982 1367.95 1919 LOT 50 HARRISON S ADDITION 1982 1417.46 1920 LOT 63 EX COM 25 FT N ALONG LOT LINE FROM SE COR OF SD LO TH S 25 FT TO SE COR OF SD LOT TH W ALONG S LOT LINE 113.74 FT TO SW COR OF SD LOT TH NLY ALONG WLY LOT LINE 35 FT TH ELY TO BEG ALSO THAT PART OF OUT LOT A LYING SLY OF SLY LINE OF LOT 52 OF SD PLAT EXT WLY TO E LINE OF POW-

FRS AVE MOLLOY'S PINE AVENUE ADDITION

1982 172.67 1921 LOT 237 PANFIL S ASSESSOR S PLAT NO. 14 OF PART OF THE NE 1/4 OF THE SE 1/4 OF SECTION 23 T 7 N R 12 W

1982 367.14 1922 LOT 11 BLK 5

VAN BUREN & TURNER S ADDITION 1982 428.27 1923 LOT 7 BLK 6

VAN BUREN & TURNER S ADDITION 1982 1125.35 1924 PART OF LOTS 14 & 15 COM AT NE COR SD LOT 14 TH W 110 FT ALONG N LINE OF SD LOTS TH S 24.10 FT ALONG W LINE OF E 10 FT OF SD LOT 15 TH E 18.86 FT PAR WITH N LINE OF SD LOT 14 TH SELY 22 FT TO A PT 31 FT S FROM SD N LINE TH E 70 FT PAR WITH SD N LINE TO E LINE OF SD LOT 14 TH N 31 FT TO BEG

C L COVELLS ADDITION 1982 752.64 1925 N 1/2 OF LOT 43 SILAS HALL S SUBDIVISION 1982 84.96

1926 LOT 12 SILAS HALL'S SUBDIVISION 1982 1049.70

1927 N 45 FT OF LOT 12 G M BARKER S SUBDIVISION 1982 746.85 1928 NW 1/4 OF LOT 14

G M BARKER S SUBDIVISION 1982 526.31 1929 N 39 FT OF S 80 FT OF LOT 23 G M BARKER S SUBDIVISION

1982 957.74
 1890
 LOT 6
 1982
 957.74

 1890
 LOT 6
 1930
 LOT 418 & W 7.3 FT OF LOT 419

 STOCKING S ADDITION 1982
 419.58
 PANFIL S ASSESSOR S PLAT NO. 22

 1891
 N 56 FT OF LOT 1 BLK 2 & S LY
 OF PART OF THE W 1/2 OF THE SE 1/4

 12 OF VACATED ALLEY ADJON THEN
 OF SECTION 23 T 7 N R 12 WEST

 ELM GROVE ADDITION 1982
 1021.40
 1982 243.14

1931 LOT 431 PANFIL S ASSESSOR S PLAT NO. 22 OF PART OF THE W 1/2 OF THE SE 1/4 OF SECTION 23 T 7 N R 12 WEST 1982 823.34 PANFIL S ASSESSOR S PLAT NO. 20 OF PART OF THE SW 1/4 OF THE SE 1/4 OF SECTION 23 T 7 N R 12 W 1982 1007 25

1933 N 45 FT OF S 1/2 OF LOTS 19 & BARKER & VEDDER S ADDITION

1935 PART OF LOT 1 COM 39.91 FT E OF SW COR SD LOT TH N 95 FT E 42.35 FT S LY 95 FT TO A PT 38.67 FT E OF BEG W TO BEG BARKER & VEDDER S ADDITION 1982 1205.29

1936 LOT 32 BARKER & VEDDER S ADDITION 1982 858.73 1937 LOT 1

1982 1311.38 1938 N 46 FT OF LOT 10 CHAS C PETTIBONE & CO S SUBDIVI-1982 582.89 1939 W 42 FT OF LOT 39 & E 6 FT OF LOT 41 36 FT N OF SW COR OF SD LOT TH W CHAS C PETTIBONE & CO S SUBDIVI-SION

1982 778.98 1940 N°60 FT OF W 1/2 OF LOT 33 & N 60 FT OF LOT 36 CHAS C PETTIBONE & CO S SUBDIVI-1982 622.08 1941 E 1/2 OF LOT 33 CHAS C PETTIBONE & CO S SUBDIVI-

1982 540.45 1942 LOT 30 K S PETTIBONE S ADDITION 1982 54.98 1943 W 30 FT OF LOT 4 K S PETTIBONE S ADDITION

1982 1024.05 1944 N 39.71 FT OF E 100 FT OF LOT K S PETTIBONE S ADDITION 1982 455.59 1945 LOT 13 K S PETTIBONE S ADDITION 1982 1466.98 1946 E 55 FT OF LOT 16 BLK D SUB OF BLOCKS B, C & D OF L G FT OF N 27 FT OF SD LOT 6 MASON & CO S SUB 1982 78.54 1947 LOT 23 BLK C SUB OF BLOCKS B, C & D OF L G MASON & CO S SUB 1982 145.17 1948 W 17.6 FT OF LOT 4 BLK B & E

17.6 FT OF LOT 5 BLK B

MASON & CO S SUB

TOWN 7 NORTH RANGE 12

CITY OF GRAND RAPIDS

1949 LOT 158 PANFIL S ASSESSOR S PLAT NO. 9 OF PART OF THE W 1/2 OF THE NW 1/4 OF SECTION 24 T 7 N R 12 WEST 1982 995.14 PANFIL S ASSESSOR S PLAT NO. 9 OF PART OF THE W 1/2 OF THE NW 1/4 OF SECTION 24 T 7 N R 12 WEST 1982 1035.55

PANFIL S ASSESSOR S PLAT NO. 9 OF PART OF THE W 1/2 OF THE NW 1/4 OF SECTION 24 T 7 N R 12 WEST 1982 1268.94 1952 LOT 13

THE CASE SUB OF RICHMOND S ADDI-1982 222.23

1953 LOT 190 PANFIL S ASSESSOR S PLAT NO. 10 OF PART OF THE NE 1/4 OF NW 1/4 OF SECTION 24 T 7 N R 12 WEST 1954 E 69 FT OF LOT 16 EXCEPT N 13 FT THEREOF PROBERTS ADDITION 1982 374.40

1955 LOT 192 PANFIL S ASSESSOR S PLAT NO. 10 OF PART OF THE NE 1/4 OF THE NW 1/4 OF SECTION 24 T 7 N R 12 WEST 1982 342.42

1956 LOT 1305 PANFIL S ASSESSOR S PLAT NO 56 OF LOTS 2 TO 15 INC & PART OF LOT CUMING & FERRY S ADDITION 16 OF RICHMOND S ADD 1982 597.03

PANFIL S ASSESSOR S PLAT NO. 10 OF PART OF THE NE 1/4 OF THE NW 1/4 OF SECTION 24 T 7 N R 12 WEST

1982 872.88 1958 PART OF LOT 198 COM AT NW COR OF SD LOT TH E ALONG N LINE SD LOT 25.35 FT TH S PAR WITH E INE OF HAMILTON AVE 101.04 FT TH E PAR WITH N LINE OF SD LOT 1.62 FT TH S PAR WITH E LINE OF HAMIL-TON AVE 15.81 FT TH W PAR WITH S LINE OF LEONARD ST 56.97 FT TO E LINE OF HAMILTON AVE TH N ALONG E LINE OF HAMILTON AVE 16.85 F MORE OR LESS TO SW COR OF LOT 197 SD PLAT TH E TO SE COR OF SD LOT 197 TH N TO BEG PANFIL S ASSESSOR S PLAT NO. 10 OF PART OF THE NE 1/4 OF THE NW

1/4 OF SECTION 24 T 7 N R 12 W 1982 787.90 1959 PART OF LOT 198 COM ON M LINE OF SD LOT AT A PT 25.35 FT OF NW COR OF SD LOT THS PAR WITH LINE OF HAMILTON AVE 101.04 FT HE PAR WITH N LINE OF SD LOT 1.62 FT TH S PAR WITH E LINE OF HAMIL TON AVE 15.81 FT TH W PAR WITH LINE OF LEONARD ST 56.97 FT TO E LINE OF HAMILTON AVE TH S ALONG E LINE OF HAMILTON AVE TO A PT 27 FT N OF SW COR OF SD LOT THE I 51 FT TO A PT WHICH IS 127.4 FT OF S LINE OF LEONARD ST TH S 24 FT MORE OR LESS TO A PT ON SLINE OF SD LOT WHICH IS 60 FT E OF SW COR OF SD LOT TH E TO SE COR OF SD LOT TH N TO NE COR OF SD LOT

PANFIL S ASSESSOR S PLAT NO. 10 OF PART OF THE NE 1/4 OF THE NW 1/4 OF SECTION 24 T 7 N R 12 W

1960 LOT 200 PANFIL S ASSESSOR S PLAT NO. 10 OF PART OF THE NE 1/4 OF NW 1/4 OF SECTION 24 T 7 N R 12 WEST 1982 1169.92

PART OF LOT 198 COM AT SW COR SD LOT TH N ALONG E LINE HAMILTON AVE 27 FT TH E LY 61 FT TO A PT WHICH IS 127.4 FT S OF LINE LEONARD ST TH S 24 FT MORE OR LESS TO A PT ON S LINE SD LOT WHICH IS 60 FT E OF BEG TH W 60 FT TO BEG PANFIL S ASSESSOR S PLAT NO. 10 OF PART OF THE NE 1/4 OF THE NW

1/4 OF SECTION 24 T 7 N R 12 W 1982 66.59 1962 LOT 12 & THAT PART OF VAC-ATED HAMILTON AVE ADJ SD LOT ON

PROBERT SADDITION 1982 591.48 1963 LOT 1311 PANFIL S ASSESSOR S PLAT NO 56 OF LOTS 2 TO 15 INC & PART OF LOT 16 OF RICHMOND S ADD 1982 561.70

1964 LOT 1314 PANFIL S ASSESSOR S PLAT NO 56 OF LOTS 2 TO 15 INC & PART OF LOT 16 OF RICHMOND S ADD 1982 399.00

1965 LOT 31 J F CHUBB S SECOND ADDITION 1982 540.45 PANFIL S ASSESSOR S PLAT NO 56 OF LOTS 2 TO 15 INC & PART OF LOT 16 OF RICHMOND S ADD 1982 639.47

1967 LOT 1244 PANFIL S ASSESSOR S PLAT NO 55 OF LOTS 1 TO 8 INC & PART OF LOTS 9 & 10 OF TRYON S ADD 1982 596.54 1968 LOT 1335 PANFIL S ASSESSOR S PLAT NO 56

OF LOTS 2 TO 15 INC & PART OF LOT 16 OF RICHMOND S ADD 1982 490.94 1969 LOT 17 J F CHUBB S SECOND ADDITION

1982 1017.66 1970 LOT 1259 FANFIL S ASSESSOR S PLAT NO 55 OF LOTS 1 TO 8 INC & PART OF LOTS 9 & 10 OF TRYON S ADD 1982 575.82

1971 S 46 FT OF LOT 4 BLK 5 L G MASON & CO S SUB OF W 1/2 OF NW 1/4 OF SECTION 24 T7NR12W 1982 207.05 1972 S 1/2 OF LOT 2 BLK 7

L G MASON & CO S SUB OF W 1/2 OF NW 1/4 OF SECTION 24 T7NR12W 1982 130.71 1973 S 44 FT OF LOT 9 BLK 7 L G MASON & CO S SUB

OF W 1/2 OF NW 1/4 OF SECTION 24 T7NR12W 1982 1162.85 1974 LOT 177 PANFIL S ASSESSOR S PLAT NO. 9 OF PART OF THE W 1/2 OF THE NW 1/4 OF SECTION 24 T 7 N R 12 W

1992 1276.01 1975 N 44 FT OF LOT 1 BLK 10 L G MASON & CO S SUB OF W 1/2 OF NW 1/4 OF SECTION 24 T7NR12W 1982 1021.40

1976 N 27 FT OF LOT 6 & S 22 FT OF LOT 7 BLK 14 EXCEPT S 5 FT OF E 41 SMITH & VAN ALLEN S ADDITION 1982 1070 92

1977 PART OF LOT 6 BLK 1 COM AT SW COR SD LOT THE TO SE COR SD LOT TH N TO A PT 120.5 FT S OF S LINE LEONARD ST TH W LY TO E LINE IONIA AVE AT A PT 30.2 FT N OF BEG TH S TO BEG

SUB OF BLOCKS B, C & D OF L G TANNER TAYLOR S ADDITION 1982 533.37

CITY OF GRAND RAPIDS TOWN 7 NORTH RANGE 12 WEST 1978 S 63 FT OF LOT 27 BLK 2

CITY OF GRAND RAPIDS

TOWN 7 NORTH RANGE 12 WEST

2013 E 30 FT OF LOT 63 & N 20 FT

OF E 30 FT OF LOT 61 /GOLD STREET

SCRIBNER'S ADDITION 1982 929.43

2014 LOT 54 /WEST BROADWAY

SCRIBNER'S ADDITION 1982 1283.08 2015 E 1/2 OF LOT 55 /WEST BROAD-

SCRIBNER'S ADDITION 1982 844.59

2016 W 52 FT OF LOT 55 & W 52 FT OF N 22 FT OF LOT 53 /GOLD STREET

SCRIBNER'S ADDITION 1982 830.43 2017 N 41 FT OF LOT 51 /GOLD

SCRIBNER'S ADDITION 1982 1169.92 2018 LOT 54 /WEST DIVISION

SCRIBNER'S ADDITION 1982 1530.64

2019 S 1/2 OF LOT 45 & N 2 FT OF W 1/2 OF LOT 43 /WEST BROADWAY

SCRIBNER'S ADDITION 1982 575.82 2020 S 50 FT OF N 52 FT OF W 1/2 OF LOT 43 /WEST BROADWAY

SCRIBNER'S ADDITION 1982 285.84

2021 W 32 FT OF LOTS 46 & 48 /JEF-FERSON STREET BLK/

SCRIBNER'S ADDITION 1982 681.91 2022 N 44 FT OF LOT 35 /STRAIGHT

SCRIBNER'S ADDITION 1982 1191.15

2023 W 82 FT OF LOT 39 /WEST BROADWAY STREET BLK/

SCRIBNER'S ADDITION 1982 957.74

2024 E 50 FT OF LOT 39 /WEST BROADWAY STREET BLK/

SCRIBNER'S ADDITION 1982 1021.40

2025 LOT 37 /WEST BROADWAY

SCRIBNER'S ADDITION 1982 309.37 2026 W 76 FT OF LOT 33 /WEST BROADWAY STREET BLK/

SCRIBNER'S ADDITION 1982 568.73

2027 N 1/2 OF LOT 37 /GOLD STREET

SCRIBNER'S ADDITION 1982 978.95 2028 S 33 FT OF W 76 FT OF LOT 33

SCRIBNER'S ADDITION 1982 579.11

W CONVERSE REPLATTED ADDI-

2030 E 48 FT OF LOT 11 & S 2 FT OF

E 48 FT OF LOT 10 BLK 7 ALSO W 1/2

OF VAC ALLEY ADJ THERETO ON THE

W CONVERSE REPLATTED ADDI-

1982 445.91 2031 E 60 FT OF LOT 1 BLK 14

PANFIL S ASSESSOR S PLAT NO 37

1/4 OF SECTION 25 T 7 N R 12 W

BEG /STRAIGHT STREET BLK/

FT S 44 FT W TO BEG

STREET BLK/

STREET BLK/

STREET BLK/

STREET BLK/

STREET BLK/

STREET BLK

OF PART OF THE NE 1/4 OF THE NW

2033 PART OF LOT 25 COM AT SW

COR THEREOF TH N 51 FT E 45 FT N

2 FT E 15 FT S 53 FT TH W 60 FT TO

SCRIBNER'S ADDITION 1982 936.53

2034 PART OF LOTS 26 & 28 /WEST

BROADWAY STREET BLK/ & PART OF

LOTS 25 & 27 /STRAIGHT STREET BLK/

COM 116 FT E OF NE COR STRAIGHT

AVE & LAKE MICHIGAN DR TH N 82 FT

SCRIBNER, SADDITION 1982 158.54

SCRIBNER'S ADDITION 1982 363.64

2037 N 51 FT OF LOT 32 /GOLD

SCRIBNER'S ADDITION 1982 94.88

OF LOT 32 /GOLD STREET BLK/

2038 N 36 FT OF LOT 30 & S 15 FT

SCRIBNER'S ADDITION 1982 1014.31

2039 PART OF LOTS 26 & 28 COM 29

FT W OF SE COR SD LOT 26 TH N 88

FT W 49 FT TH S'LY TO A PT 51 FT W OF BEG TH E 51 FT TO BEG /GOLD

SCRIBNER'S ADDITION 1982 1456.00

2040 S 1/2 OF LOT 29 /GOLD STREET

SCRIBNER'S ADDITION 1982 816.28 2041 N 33 FT OF LOT 27 /GOLD

EFFERSON STREET BLK/

W 1/2 OF LOT 23 /GOLD STREET BLK/

CRIBNER'S ADDITION 1982 1672.10

2048 E 1/2 OF W 1/2 OF LOT 24 /WEST

2049 'E 1/2 OF LOT 24 /WEST DIVI-

RIBNER'S ADDITION 1982 554.61

052 E 44 FT OF LOT 15 / JEFFERSON

CRIBNER'S ADDITION 1982 653.61

CRIBNER'S ADDITION 1982 377.77

054 N 1/2 OF LOT 11 /JEFFERSON

SCRIBNER'S ADDITION 1982 653.61 2055 W 44 FT OF LOT 10 & W 44 FT

OF S 22 FT OF LOT 12 /WEST DIVISION

SCRIBNER'S ADDITION 1982 766.79 2056 W 31 1/2 FT OF LOT 1 /WEST

JEFFERSON STREET SCRIBNERS AD-

SUBDIVISION OF LOTS 1 & 2 SECTION

1982 823.34

ROADWAY STREET BLK/

2059 LOT 11 BLK 16

2060 LOT & BLK 18

CONVERSE PLAT

CONVERSE PLAT

25 T7N R12W

25 T7N R12W

2053 E 70 FT OF LOT 16 /WEST DIVI-

STRAIGHT STREET BLK/

DIVISION STREET BLK/

SION STREET BLK/

WAY STREET BLK/

TREET BLK/

STREET BLK/

STREET BLK/

STREET BLK/

SION STREET BLK/

EFFERSON STREET BLK/

WEST BROADWAY STREET BLK/

W CONVERSE REPLATTED ADDI-

1982 1205.29

1982 487.44

1982 1219.43

KENT PLAT

STREET BLK/

STREET BLK/

STREET BLK/

STREET BLK/

STREET BLK/

TREET BLK/

STREET BLK/

GOLD STREET BLK/

2029 LOT 3 BLK 5

TION

2032 LOT 720

WAY STREET BLK/

TANNER TAYLOR S ADDITION 1982 165.61 1979 PART OF LOT 572

KENT PLAT & PART OF NE 1/4 OF SEC 24 T 7 N R 2 W COM AT SE COR COLDBROOK ST & IONIA AVE TH S 87.8 FT E 40.70 FT N 17.57 FT E 45/100 FT N 26.1 FT W 17.05 FT N 44.13 FT TO S LINE COL-DBROOK ST TH W 24.18 FT TO BEG

1982 604.10 1980 LOT 2 BLK 4 VAN BUREN & TURNER S ADDITION 1982 978.95 1981 PART OF LOT 1 BLK 3 COM AT NW COR SD LOT THE 15 FT TH SE LY TO A PT ON S LINE SD LOT WHICH IS 44 FT E OF SW COR SD LOT TH W TO SW COR SD LOT TH N TO BEG

VAN BUREN & TURNER S ADDITION 1982 229.24 1982 LOT 15 BLK 3 VAN BUREN & TURNER S ADDITION

1982 950.68 1983 LOT 1 BLK 2 VAN BUREN & TURNER S ADDITION

1982 696.06 1984 LOT 41 CUMING & FERRY S ADDITION

1985 N 120 1/2 FT OF LOT 6 **CUMING & FERRY S ADDITION** 1982 45.50

1986 LOT 35 1982 745.58

1987 W 45 FT OF LOT 46 & W 45 FT OF N 10 5/6 FT OF LOT 47 **CUMING & FERRY S ADDITION** 1982 533.37

1988 S 38 FT OF LOT 64 CUMING & FERRY S ADDITION 1981 278.08 1982 704.04 TOTAL

1989 PART OF LOT 6 BLK 3 COM ON E LINE BROADWAY AVE AT A PT WHICH IS 25 FT N OF N LINE OF SIXTH ST TH E 70 FT N 35 2/3 FT W 70 FT TO BROADWAY AVE \$ 35 2/3 FT TO BEG SCRIBNER & TURNER \$ ADDITION 1982 512.17

1990 W 48 FT OF E 50 FT OF LOT 10 BLK 4 SCRIBNER & TURNER S ADDITION 1982 370.71 1991 W 36 FT OF LOT 9 BLK 4 & E 4 FT OF LOT 10 BLK 4

SCRIBNER & TURNER S ADDITION 1982 604.10 1992 LOT 509

PANFIL S ASSESSOR S PLAT NO. 26 OF PART OF THE NE 1/4 OF THE SW 1/4 OF SECTION 24 T 7 N R 12 WEST

1982 738.49 1993 E 25 FT OF LOT 2 BLK 9 & E 25 FT OF N 1/2 OF LOT 3 BLK 9 SCRIBNER & TURNER S ADDITION 1982 356.58 1994 S 16 FT OF W 100 FT OF LOT 2

BLK 9 & N 1/2 OF W 100 FT OF LOT 3 BLK 9

SCRIBNER & TURNER S ADDITION 1982 348.59 1995 S 3/4 OF LOT 6 BLK 9

SCRIBNER & TURNER S ADDITION 1982 639.47 1996 N 32 FT OF W 60 FT OF LOT 7

BLK 9 1982 1219.43 SCRIBNER & TURNER S ADDITION 1982 314.12 1997 S 30 FT OF E 85 FT OF LOT 1

BLK 9 & N 10 FT OF E 85 FT OF LOT 4

1982 766.79 1998 N 1/2 OF LOT 5 BLK 9

1999 PART OF LOTS 5 & 6 BLK 7 COM

8.88 FT W OF NE COR SD LOT 6 TH W TO NW COR SD LOT 5 TH S LY ALONG

W LY LINE SD LOT 5, 38.4 FT TH E LY

TO A PT WHICH IS 8.95 FT W OF E LINE SD LOT 6 & 38 FT S OF N LINE SD LOT

SCRIBNER & TURNER S SECOND AD-

2000 LOTS 4, 5, 6 & 7 BLK 7 EXCEPT

PART OF SD LOTS 5 & 6 COM 8.88 FT W OF NE COR SD LOT 6 TH W TO NW

COR SD LOT 5 TH S LY ALONG W LY

LINE SD LOT 5 38.4 FT TH E LY TO A

PT WHICH IS 8.95 FT W OF E LINE SD

LOT 6 & 38 FT S OF N LINE SD LOT 6

SCRIBNER & TURNER S SECOND AD-

PANFIL S ASSESSOR S PLAT NO. 25

OF PART OF THE NE 1/4 OF THE SW

2002 PART OF LOT 12 BLK 8 COM AT

NW COR SD LOT TH E ALONG N LINE

SD LOT 30.35 FT TH S LY TO A PT ON

S LINE SD LOT WHICH IS 28.47 FT

SD LOT TH N LY TO BEG

OT TH N LY TO BEG

OF SW COR SD LOT TH W TO SW COR

SCRIBNER & TURNER S SECOND AD-

2003 PART OF LOT 12 BLK 8 COM AT

NE COR SD LOT TH W ALONG N LINE

SD LOT TO A PT 30.35 FT E OF NW

COR SD LOT TH S LY TO A PT ON S

LINE SD LOT WHICH IS 28.47 FT E OF

SW COR SD LOT THE TO SE COR SD

SCRIBNER & TURNER S SECOND AD-

PANFIL S ASSESSOR S PLAT NO. 26

OF PART OF THE NE 1/4 OF THE SW

2005 LOT 517 PANFIL S ASSESSOR S PLAT NO. 26

OF PART OF THE NE 1/4 OF THE SW

SCRIBNER & TURNER S SECOND AD-

1/4 OF SECTION 24 T 7 N R 12 WEST

2006 S 50 FT OF LOT 9 BLK 8

2007 LOT 20 EXCEPT W 7 FT

SWIONTEK & WHALEN ADDITION

2008 LOT 531 PANFIL S ASSESSOR S PLAT NO. 27

OF PART OF THE SE 1/4 OF THE SW

SCRIBNER & TURNER S SECOND AD-

PANFIL S ASSESSOR S PLAT NO. 27

OF PART OF THE SE 1/4 OF THE SW

2011 COM ON W LINE MONROE AVE

518.75 FT N OF N LINE MILL LOT A PRODUCED E TH N ALONG W LINE

MONROE AVE 100.91 FT W AT RT ANG-

LES TO MONROE AVE 259.92 FT TO E

Y LINE RR RT OF WAY TH SLY ALONG

SD RR RT OF WAY 101.41 FT TH E

1/4 OF SECTION 24 T 7 N R 12 W

1/4 OF SECTION 24 T 7 N R 12 W

2009 S 92 FT OF LOT 5 BLK 1

1/4 OF SECTION 24 T 7 N R 12 WEST

1/4 OF SECTION 24 T 7 N R 12 W

6 TH N LY 38 FT TO BEG

TH N LY 38 FT TO BEG

DITION

DITION

DITION

DITION

DITION

2010 LOT 547

269.98 FT TO BEG

KENTPLAT 1982

2004 LOT 515

2001 LOT 482

1982 82.35

1982 667.77

1982 48.09

1982 292.91

1982 844.59

1982 632.40

1982 448.03

1982 929.43

1982 406.0

1982 568.73

1982 299.98

11043.44

SCRIBNER & TURNER S ADDITION

SCRIBNER & TURNER S ADDITION

Totals of Taxes, Interest and Charges Due Charges Due

CITY OF GRAND RAPIDS TOWN 7 NORTH RANGE 12

1982 837.52

۲

PART OF GOVERNMENT LOT 2 SEC 25 T7N A12W OM ON W LINE SD LOT 2 250 FT OF S LINE LAKE MICHIGAN DR TH S 155 FT E 33 FT N 155 FT W TO BEG

LOT 23 BLK 19 ALSO LOTS 25 2062 LOT 23 BLK 19 ALSO LOTS 25 TO 32 BLK 19 INCL ALSO E 72 FT OF S 15 FT OF LOT 22 BLK 19 ALSO S 20 FT OF LOT 24 ALSO ALL OF THAT PART OF VAC PORTION OF ALLEY IN BLK 19 YING N OF N LINE OF LAKE MICHI-GAN DR & S OF N LINE OF S 20 FT OF D LOT 24 ALSO N 1/2 OF THAT PART F VAC PORTION OF LAKE MICHIGAN OR ADJ SD BLK 19 ON THE S ALSO LL OF THAT PART OF VAC PORTION OF SCRIBNER AVE LYING N OF EXT CL OF SD LAKE MICHIGAN DR & S OF LINE OF \$ 15 FT OF SD LOT 22 ON THE W W CONVERSE REPLATTED ADDI-

2063 PART OF LOT 3 SEC 5 COM AT NE COR OF FULTON ST & MARKET AVE TH E LY ALONG N LINE OF FUL-ON ST 110.63 FT TH NE LY PAR WITH E LY LINE OF MARKET AVE 24.5 FT TH NW LY PAR WITH N LY LINE OF SAID LOT 3 TO E LY LINE OF MARKET AVE TH SW LY ALONG E LY LINE OF MAR-KET AVE TO BEG PLAT OF THE VIL-AGE OF GRAND RAPIDS

CAMPAU PLAT SO CALLED/ 1982 2580.73 2064 PART OF LOT 15 BLK 12 COM ON E LINE STRAIGHT AVE 17 FT N OF SW COR SD LOT TH N 35 FT E 122 FT S 35 FT W TO BEG

CONVERSE & TOLFORD S ADDITION 1982 625.31 2065 PART OF LOTS 8 & 9 BLK 12 COM ON E LINE SD LOT 8, 65 FT S FROM N LINE THEREOF TH W 96.3 FT 11.4 FT W 25.7 FT S 22.6 FT E 122 FT N 34 FT TO BEG

CONVERSE & TOLFORD S ADDITION 1982 625.31 2066 N 1/2 OF LOT 7 BLK 11 CONVERSE & TOLFORD S ADDITION

1982 157.39 LOT 8 BLK 11 CONVERSE & TOLFORD S ADDITION 1982 272.08

2068 W 45 FT OF S 6 FT OF LOT 16 BLK 11 & W 45 FT OF LOT 17 BLK 11 CONVERSE & TOLFORD S ADDITION 1982 554.61 2069 W 28 FT OF LOT 1 BLK 8

CONVERSE & TOLFORD S ADDITION 1982 158.54 2070 LOT 4 BLK 8 CONVERSE & TOLFORD S ADDITION 1982 987.49

2071 N 45 FT OF LOT 20 BLK 8 CONVERSE & TOLFORD S ADDITION 1982 413.14

PANFIL S ASSESSOR S PLAT NO 42 OF PART OF BLOCK 7 OF CONVERSE & TOLFORD S ADDITION

1982 915.31 2073 S 1/3 OF LOT 14 BLK 13 & N 1/3 OF LOT 15 BLK 13 **CONVERSE & TOLFORD S ADDITION** 1982 554.61

2074 N 1/2 OF LOT 12 BLK 13 CONVERSE & TOLFORD S ADDITION 1982 766.79 2075 S 11 FT OF LOT 13 BLK 13 & N

1/2 OF LOT 16 BLK 13 CONVERSE & TOLFORD S ADDITION

1982 710.19 2076 S 43 FT OF LOT 17 BLK 13 W 5 FT N 50 FT E 58 FT S 88 FT W 5 CONVERSE & TOLFORD S ADDITION 2035 E 75 FT OF S 33 FT OF LOT 32 1982 114.71

2077 S 26 FT OF LOT 11 BLK 10 CONVERSE & TOLFORD & ADDITION 2036 S 44 FT OF E 100 FT OF LOT 26 1982 361.8 2078 S 26.4 FT OF N 39.6 FT OF LOT

WEST BROADWAY STREET BLK/ SCRIBNER'S ADDITION 1982 325.60 18 BLK 10 CONVERSE & TOLFORD S ADDITION 1982 346.63

2079 PART OF SEC 25 T7N R12W PART OF LOT 19 BLK 10 CONVERSE & TOLFORD S ADD COM 32.58 FT S OF

NW COR SD LOT TH S TO N LY LINE OF BUTTERWORTH ST NE LY ALONG N LY LINE OF BUTTERWORTH ST TO A PT 40 FT W OF W LINE OF ALLEY NW LY 47.2 FT AT RT ANGLES WITH N LY LINE BUTTERWORTH ST TH W LY PAR WITH N LY LINE BUTTERWORTH

ST 11 1/2 FT TH NW LY 9.9 FT TO IN-FERSECT A LINE DRAWN FROM A PT 22.5 FT S OF N LINE SD LOT 51.65 FT DISTANT FROM PLACE OF BEG TH SW LY 51.65 FT TO BEG

SCRIBNER'S ADDITION 1982 816.28 2042 N 50 FT OF LOT 28/JEFFERSON 1982 752.64 2080 S 35 FT OF LOT 5 BLK 10 SCRIBNER'S ADDITION 1982 568.73 CONVERSE & TOLFORD S ADDITION 1982 582.89 2081 LOT 17 BLK 10 EXCEPT N 45 FT 2043 S 52 FT OF W 100 FT OF LOT 29

CRIBNER'S ADDITION 1982 710.19 & EXCEPT W 35 FT THEREOF 2044 S 50 FT OF W 50 FT OF LOT 21 CONVERSE & TOLFORD S ADDITION 1982 575.82 SCRIBNER'S ADDITION 1982 125.34

2082 LOT 10 BLK 9 2045 N 46 FT OF W 1/2 OF LOT 21 & CONVERSE & TOLFORD S ADDITION

1982 181.35 SCRIBNER'S ADDITION 1982 964.82 2083 N 1/2 OF LOT 11 BLK 9 2046 S 39 FT OF LOT 22 / JEFFERSON **CONVERSE & TOLFORD S ADDITION**

1982 518.08 SCRIBNER'S ADDITION 1982 547.54 2084 S 1/2 OF LOT 11 BLK 9 2047 N 50 FT OF LOT 20 / JEFFERSON

CONVERSE & TOLFORD S ADDITION

2085 THAT PART OF E 1/2 OF LOT 20

BLK 9 LYING S OF A LINE DESCRIBED AS FOLLOWS COM AT A PT ON ELINE

SCRIBNER'S ADDITION 1982 87.79 OF SD LOT 6.75 FT S OF NE COR OF SD LOT TH W LY 21.2 FT TO A PT WHICH IS 7.9 FT S OF N LINE OF SD LOT TH N PAR WITH E LINE OF SD LOT

CRIBNER'S ADDITION 1982 328.27 2050 E 1/2 OF LOT 10 /WEST BROAD-2.9 FT TH W PAR WITH N LINE OF SD LOT TO A PT IN W LINE OF E 1/2 OF SCRIBNER'S ADDITION 1982 498.01 2051 E 44 FT OF W 88 FT OF LOT 15

CONVERSE & TOLFORD S ADDITION 1982 589.98 2086 LOT 876 PANFIL S ASSESSOR S PLAT NO 46

OF PART OF THE SW 1/4 OF THE SW 1/4 OF SECTION 25 T7N R12W 1982 505.09

2087 W 40 FT OF LOT 5 BLK 14 CONVERSE & TOLFORD S ADDITION 1982 455.59 2088 S 50 FT OF LOT 7

GELOCKSADDITION 1982 314.49 2089 LOT 9 WALLINS ADDITION 1982 179.50 2090 LOT 6

WALLIN S SUBDIVISION OF LOT 1 WALLIN S ADDITION 1982 359.28

SCRIBNER'S ADDITION 1982 641.43 2057 E 48 FT OF LOT 1 /GOLD 2091 LOT 2 WALLIN S SUBDIVISION OF LOT 1 WALLIN S ADDITION SCRIBNER'S ADDITION 1982 434.36 1982 19.48 2092 LOTS 1386, 1387 & 1388

2058 N 60 FT OF LOT 6 EX N 2.5 FT OF W 44 FT STEINMANNS ASSESSORS PLAT NO OF PART OF LOT 23 OF THE VILLAGE 1982 957.74 OF KENT /SUMMIT ST/ 1982 1995.73 2093 LOT 22 COMMONLY CALLED/ BEING THE KENT PLAT PRAIRIE STREET SUBDIVISION OF LOTS 1 & 2 SECTION 1982 1991.69 2094 LOT 24

KENT PLAT PRAIRIE STREET 1982 390.78 2095 LOTS 26 & 28 COMMONLY CALLED/ BEING THE KENT PLAT PRAIRIE STREET 1982 1685.43

2096 LOTS 14 & 16 & N 18/100 FT OF

Totals of Taxes. on the second charges Due of the second char

CITY OF GRAND RAPIDS TOWN 7 NORTH RANGE 12 WEST

KENT PLAT SPRING STREET 1982 2662.26 2097 LOT 18 EXCEPT N 18/100 FT

KENT PLAT SPRING STREET 1982 1636.74 2098 LOT 58& NBINCHES OF LOT 57 KENT PLAT DIVISION STREET 1982 2139.68

2099 LOT 52 KENT PLAT DIVISION STREET 1982 36.19

2100 LOT 51 & N 1/2 OF LOT 50 KENT PLAT DIVISION STREET 1982 2379.35 2101 S 32 FT OF E 113 FT OF LOT 48 EXCEPT S 2 INCHES OF W 53 FT

KENT PLAT DIVISION STREET 1982 1000.19 102 S 50 FT OF LOT 9 BLK 15 ELLSWORTH ADDITION 1982 73.67 2103 LOT 13 BLK 15 & E 10 FT OF LOT

2 BLK 15 ELLSWORTH ADDITION 1982 144 37 2104 N40 FT OF LOTS 10& 11 BLK 14 LLSWORTH ADDITION 1982 137.30 2105 E 14 2/3 FT OF S 90 FT OF LOT 10 BLK 14 & W 16 2/3 FT OF S 90 FT

OF LOT 11 BLK 14 ELLSWORTH ADDITION 1982 31.33 2106 S 41 1/3 FT OF N 2/3 OF LOT 9 & S 41 1/3 FT OF N 2/3 OF W 16 FT OF

LOT 8 BLK 13 ELLSWORTH ADDITION 1982 16.54 2107 THAT PART OF LOT 4 LYING WLY OF GRANDVILLE AVE EX N 54 FT

BLK 13 ALSO LOT 5 EX E 3 FT OF N 54 FT BLK 13 ALSO LOT 6 & E 1/2 OF LOT 7 BLK 13

ELLSWORTH ADDITION 1982 3617.0 2108 LOT 2 BLK 1 EXCEPT E 41 FT ELLSWORTH ADDITION 1982 3397.82 2109 LOT 2 & N 1/2 OF LOT 3 EX N 41 FT OF W 90 FT OF SD LOT 2 BLK 4 ELLSWORTH ADDITION 1982 894.1 2110 PART OF LOT 1 BLK 8 COM AT SW COR LOT 2 BLK 8 SD ADD TH W 130 FT TH S LY PAR W LINE LOTS 3 4 & 5 SD BLK 8, 130 FT TH E 130 FT TC W LINE LOT 5 BLK 8 SD ADD TH N LY

PAR 2ND COURSE TO BEG **HGSTONESADDITION 1982 2478.37**

2111 PART OF LOT 1 BLK 8 COM 52 FT W OF SW COR LOT 6 BLK 8 SD ADD TH N 90 FT W 20 FT TH SE LY 60 FT TO A PT ON AN EXTENSION OF THE W LY LINE OF LOT 7 BLK 8 WHICH IS 30 FT FROM NW COR SD LOT 7 TH SW Y 30 FT TO NW COR SO LOT 7 TH E 22 FT TO BEG

HGSTONESADDITION 1932 24.71 2112 LOT 13 BLK 5 EX THAT PART LYING NWLY OF A LINE COM AT NE COR OF SD LOT TH SWLY 63 FT TO A PT LYING 25 FT S OF N LINE OF SD LOT EXT WLY ALSO ALL THAT PART OF LOTS 14 & 15 BLK 5 LYING SELY OF A LINE 40 FT SELY OF & PAR WITH A LINE DESC AS - COM AT INT OF C OF VALLEY AVE & CL OF SECOND S TH S 13D 22M 04S E 141.84 FT TH S 76D 52M 28S E 283.81 FT TH S 13D 19M 17S E 333.99 FT TO THE PT OF CURVA-TURE OF A 229 18 FT BAD CURVE TO RT TH SLY ALONG ARC OF SD CURVE 235.99 FT TO PT OF TANGENCY OF SD URVE TH S 45D 40M 34S W 42.05 FT TO PT OF CURVATURE OF A 229.18 FT RAD CURVE TO LT TH SLY ALONG ARC OF SD CURVE 180.0 FT TO PT OF

ANGENCY OF SD CURVE & PT OF EN-HG STONES ADDITION 1982 168.43 2113 LOT 578

PANFIL S ASSESSOR S PLAT NO. 30 OF PART OF NW 1/4 OF NW 1/4 OF SEC 26 T 7 N R 12 WEST

1982 2549.11 2114 LOT 3 & S 30 FT OF LOT 2 J W ARNDT S SUBDIVISION 1982 1139.75

2115 LOT 8 & N 5 FT OF LOT 9 WARNDT S SUBDIVISION 1982 844.59

2116 N 37 FT OF LOT 9 & S 5 FT OF QUIGLEY PARK ADDITION

1982 618.24 2117 LOT 604 PANFIL S ASSESSOR S PLAT NO. 31

OF PART OF NE 1/4 OF NW 1/4 OF SEC 26 T 7 N R 12 WEST 1982 1066.80 2118 LOT 10

1982 1028.49 LINCOLN PLAT 2119 LOT 16 **LINCOLN PLAT** & PART OF NW 1/4 OF SEC 26 T 7 N R

12 W COM 80 FT N OF N LINE OF JACKSON ST ON W LINE OF GARFIELD AVE TH N 33 1/2 FT W 85.32 FT S 29 1/2 FT E TO BEG

1982 54.76 2120 LOT 697 PANFIL S ASSESSOR S PLAT NO 36 OF PART OF TH E 1/2 OF THE NW 1/4 OF SECTION 26 T 7 N R 12 W

1982 1297.23 JOHN BALL PARK PLAT

ALSO LOT 20 NEIGHBORHOOD SUB 1982 1064.33 2122 LOT 6 BLK 10

RICHARD S SECOND ADDITION 1982 975.00 2123 LOT 620

PANFIL S ASSESSOR S PLAT NO. 32 OF PART OF NW 1/4 OF NE 1/4 OF SEC 26 T 7 N R 12 WEST

1982 210.97 2124 LOT 49 EXCEPT COM AT NE COR SD LOT TH S 61.08 FT W PAR N LINE SD LOT 15.9 FT N 9.6 FT TH NW LY 12.9 FT TO A PT 23 FT W OF E LINE SD LOT TH W LY 18.2 FT TO A PT 12 FT E & 40.1 FT S OF NW COR SD LOT

TH N 40.1 FT TH E TO BEG JOSIAH BURTON & COS SUBDIVISION

2125 PART OF LOT 1 COM AT NE COR LOT 1 TH S 94 FT W 40 1/2 FT N 94 FT E TO BEG

JOSIAH BURTON & COS SUBDIVISION 1982 544.79 2126 LOT 23

RICHARDS PARK ADDITION 1982 717.28 2127 LOT 24 RICHARDS PARK ADDITION

1982 915.31 2128 S 1/2 OF LOT 30

JOSIAH BURTON & COS SUBDIVISION 1982 420.38

2129 LOT 29 JOSIAH BURTON & COS SUBDIVISION

1982 1311.38 2130 LOT 4 S HOLCOMB & J BUTLER S SUBDIVI-

1982 1028 49 2131 LOT 8 BLK 2 EXCEPT N LY 12

FT THEREOF ROBERT SADDITION 1982 119.48 2132 PART OF LOTS 9 & 10 BLK 2 COM 56 FT N OF SE COR SD LOT 10 TH WLY TO A PT 51 FT N OF SW COP D LOT 9 TH N 60 FT TH E LY TO A PT 60 FT N OF BEG TH S TO BEG

 60 FT N OF BEG TH S TO BEG
 10 BEG
 11 M COLIT PARK ADDITION
 1982
 413.14

 2133 PART OF LOTS 9 & 10 BLK 2
 2186 PART OF LOTS 24 & 25 COM ON
 2186 PART OF LOTS 24 & 25 COM ON

 COM AT SE COR SD LOT 10 TH W 100
 N LINE LOT 25 AT A PT 22 FT W OF NE

CITY OF GRAND RAPIDS TOWN 7 NORTH RANGE 12 WEST

Totais of Taxes,

Interest and

Charges Due in Said Years Totals of Taxes,

Interest and

Charges Due in Sald Years

1982 200.97

1982 91.35

1982 328.27

1982 533.37

1982 632.40

1982 582.89

1981 465.55

1982 475.19

1982 688.98

1982 305.93

1982 936.53

TOTAL

1982 476.82

CITY OF GRAND RAPIDS

TOWN 7 NORTH RANGE 12

PT 7 FT W OF SE COR THEREOF E 2

FT N TO N LINE LOT 24 TO A PT 4 FT E OF NE COR LOT 25 SW LY ON S LINE

AMB & TOREN WEST SIDE ADDITION

AMB & TOREN WEST SIDE ADDITION

BOUWMEESTER S SUBDIVISION

OF PART OF SHEPARD S ADDITION

OF PART OF SHEPARD S ADDITION

BLK 1 & W 45 FT OF LOT 7 BLK 1

1962 231.67 2192 W 45 FT OF S 10 FT OF LOT 6

PANFIL S ASSESSOR S PLAT NO 45

OF PART OF THE SE 1/4 OF THE SE

PANFIL S ASSESSOR S PLAT NO 45 OF PART OF THE SE 1/4 OF THE SE

2195 LOT 27 EXCEPT S 8 FT

2197 LOT 27 & THAT PART OF W 2 FT OF LOT A ADJ ON THE E

1982 582.89 2198 LOT 20 & THAT PART OF W 2 FT OF LOT B ADJ ON THE E

2199 LOT 18 & THAT PART OF W 2

2200 LOT 9 & THAT PART OF E 2 FT

STEVENS & PIERCE S ADDITION

HOLLISTER & BOY S ADDITION

HOLLISTER & BOYD S ADDITION

HOLLISTER & BOYD S ADDITON

2204 PART OF LOT 14 COM AT NW

A PT ON E LINE SD LOT 36 FT N OF

SE COR SD LOT TH N TO NE COR SD

LOT TH SW LY TO BEG & THAT PART OF E 2 FT OF LOT D ADJ ON THE W

1982 80.73 2205 W 40 FT OF LOT 19 & S 30 FT

1982 285.84 2206 LOT 16 & N 30 FT OF LOT 17

STEVENS & PIERCE S ADDITION

HOLLISTER & BOYD S ADDITION

1982 703.12 2208 S 30 FT OF E 90 FT OF LOT 18

1982 1367.95 2209 PART OF E 1/2 OF NW 1/4 OF

NW 1/4 OF SEC 27 T7N R12W COM 170

FT E OF NW COR OF E 1/2 OF NW 1/4

OF NW 1/4 TH S 48.52 FT TO S LINE

LAKE MICHIGAN DR & PT OF BEG TH

SW'LY 229.66 FT TO A PT WHICH IS

276.7 FT S & 130 FT E OF SD NW COR

OF E 1/2 OF NW 1/4 OF NW 1/4 TH S

71 FT TH W 130 FT TO W LINE OF SD E 1/2 OF NW 1/4 OF NW 1/4 TH N

ALONG SD W LINE TO S LINE LAKE

MICHIGAN DR TH E 170 FT TO BEG .93

JANES WESTMONT ADDITION

PARKVIEW HEIGHTS NO. 2

FT OF NW 1/4 SE 1/4

LAKE MICHIGAN DRIVE ESTATES

2213 N 168 FT OF W 73 FT OF E 145

2214 N 168 FT OF E 72 FT OF NW 1/4

SE 1/4 ALSO N 168 FT OF W 35 FT OF

2217 N 82 FT OF S 203 FT OF E 140.03 FT OF W 173.03 FT OF SW 1/4 NE 1/4

2218 LOT 275 & N 5 FT OF LOT 276

COIT PARK ADDITION 1982 582.89

COIT PARK ADDITION 1982 206.78

COIT PARKADDITION 1982 667.77

COIT PARK ADDITION 1982 816.28

COIT PARKADDITION 1982 773.85

COIT PARK ADDITION 1982 660.70

COIT PARK ADDITION 1982 84.27

2226 LOT 5 & W 7 1/2 FT OF LOT 6

2227 E 33 1/2 FT OF LOT 6 & W 9 1/2

2228 E 31 1/2 FT OF S 90 FT OF LOT

COM AT A PT IN CL OF CHESTNUT ST

& 300 FT W OF W LINE GODFREY AVE

TH S 270.1 FT TO NWLY LINE OF PENN

CENTRAL BR BT OF WAY TH SWLY

ALONG SD NWLY LINE 347 FT TH ON

A CURVE TO THE LT WITH A 460 FT

RADIUS A DISTANCE OF 277.3 FT TH

N 22D 18M W 290 FT TH N 75D 58M E

245.9 FT TO BEG EX A STRIP 15 FT

WIDE ADJ PENN CENTRAL RR RT OF

WHICH IS 874.9 FT N OF E & W 1/4 LINE

7 & W 3 FT OF S 90 FT OF LOT 8 J K WORMNEST ADDITION

J K WORMNEST ADDITION

J K WORMNEST ADDITION

COIT PARK ADDITION NO 2

SEC 28 0.26 A. 1982 29.48

SEC 27 0.28 A. 1982 80.73

SEC 27 0.41 A. 1982 816.28

1982 1669.30

1982 2061.09

1982 2342.02

1982 1636.74

1982 2252.07

1982 95.21

1982 200.97

1982 199 74

1982 38.45

TO BEG

S PLAT NO 6

1982 218.10

OF W 40 FT OF LOT 18

& E 90 FT OF LOT 19

2210 LOT 21

2211 LOT 10

2212 LOT 49

NE 1/4 SE 1/4

2215 LOT 37

PIONEER PLAT

MAYNARD PLAT

2220 LOT 109

2221 LOT 136

2222 LOT 137

2223 LOT 88

2224 LOT 86

2225 LOT 83

FT OF LOT 7

2229 PART OF

SEC 36 T7N R12W

2216 LOTS 15 & 16

COR SD LOT TH S 49.7 FT TH E LY TO

1/4 OF SECTION 26 T7N R12W

BUTTERWORTH AVE ADDITION

BUTTERWORTH AVE ADDITION

STEVENS & PIERCE S ADDITION

STEVENS & PIERCE S ADDITION

STEVENS & PIERCE S ADDITION

FT OF LOT B ADJ ON THE E

OF LOT B ADJ ON THE W

2202 LOT 10

1/4 OF SECTION 26 T 7 N R 12 W

UTTERWORTH ST TO BEG

2187 LOT 23

2188 LOT 8

OKEEFE ADDITION

GUNNISON S SUBDIVISION

1982 2191 E 59 FT OF LOT 4 BLK 1

GUNNISON S SUBDIVISION

GUNNISON S SUBDIVISION

2193 LOT 856

2194 LOT 863

2196 LOT 25

OF PART OF SHEPARD S ADD

2190 LOT 4 BLK 2

FT N 51 FT TH E LY TO A PT 56 FT N OF BEG TH S 56 FT TO BEG ROBERT S ADDITION 1982 76.64 2134 E 39 FT OF N 100 FT OF LOT 5 S HOLCOMB & J BUTLER S SUBDIVI-

1982 152.07 2135 W 40 FT OF E 80 FT OF N 122 FT OF BLK 2 F W TUSCH S SUBDIVISION 1982 580.64 2136 N 90 FT OF LOT 6 BLK 4 ROBERT SADDITION 1982 291.06 2137 S 50 FT OF LOTS 7 & 8 BLK 4

ROBERT S ADDITION 1982 384.85 2138 W 37 FT OF LOT 20 & E 3 FT OF DAVIS TURNER & CARROLL SIBLEY ST ADDITION 1982 993.10

2139 LOTS 13 & 14 DAVIS TURNER & CARROLL SIBLEY ST ADDITION 1982 1198.21

2140 LOTS 4, 5 & 6 & PART OF LOT 3 COM ON NW COR OF SD LOT TH E 12 FT S LY TO S LINE SD LOT, 7 FT E OF SW COR TH W TO SW COR TH N TO BEG DAVIS TURNER & CARROLL SIBLEY

ST ADDITION 2141 LOT 40 & S 1/2 OF VACATED ALLEY ADJ ON THE NORTH 1982 1346.95 LENOX 2142 LOTS 71 & 72 1982 1101.76 LENOX

2143 S 1/2 OF S 1/2 OF LOTS 1 & 2 BLK2&N32FTOFLOTS 11&12BLK2 SHEPARDS ADDITION 1982 1049.70 2144 E 18.5 FT OF LOT 14 & W 27 FT MARTIN S CALIFORNIA STREET PLAT

1982 677.76 2145 W 48.5 FT OF LOT 9 BLK 3 & E 1.5 FT OF N 82 FT OF LOT 9 BLK 3 SHEPARD SADDITION 1982 554.61 2146 PART OF LOTS 9 & 10 BLK 3 COM 12 10/12 FT E C SW COM 17 10/12 FT E OF SW COR LOT 10 TH NE LY 25 FT TO A PT 19 FT 4 INCHES E OF W LINE SD LOT 10 E 6.5 FT N 25 FT W 3 FT N TO N LINE SD LOT 10 W TO NW COR SD LOT S 82 FT W 1.5 FT S TO S LINE LOT 9 E TO BEG SHEPARD SADDITION 1982 349.50 2147 PART OF LOT 10 BLK 3 COM AT SE COR SD LOT TH W 32 1/6 FT TH NE Y 25 FT TO A PT 19 FT 4 INCHES I OF W LINE SD LOT E 6.5 FT N 25 FT V 3 FT N TO N LINE SD LOT E TO E LINE SD LOT S TO BEG

SHEPARD SADDITION 1982 285.84 2148 W 1/2 OF LOT 7 BLK 31 SHEPARD S ADDITION 1982 971.90 2149 E 1/2 OF LOT 7 BLK 31 SHEPARD S ADDITION 1982 660.70 2150 W 1/2 OF LOT 2 BLK 15

SHEPARD SADDITION 1982 512.17 2151 LOT 10 BLK 4 HEPARD SADDITION 1982 349.50 2152 S 1/2 OF LOTS 11 & 12 BLK 4 SHEPARD S ADDITION 1982 816.28

2153 LOT 20 MC KAY & MOLLOY SJOHN BALL PARK 1982 903.64

2154 LOT 19 MC KAY & MOLLOY SJOHN BALL PARK PLAT 1982 71.41

2155 S 2 FT OF LOT 5 & N 36 FT OF LOT 6 M FITZPATRICK ADDITION

1982 259.09 2156 S 26 FT OF LOT 7 & N 12 FT OF LOT 8 M FITZPATRICK ADDITION

1982 1855.98 2207 S 20 FT OF LOT 17 & N 20 FT OF LOT 18 1982 519.35 2157 LOTS 825 & 826 PANFILS ASSESSORS PLAT NO 43 OF PART OF THE SE 1/4 OF THE SW 1/4 OF SECTION 26 T7N R12W 1982 787.98

2158 LOT 4 BLK 8 DAVIS TURNER & CARROLL S EIGHTH WARD ADDITION

1982 837.52 2159 E 50 FT OF LOT 2 BLK 30 SHEPARD SADDITION 1982 1169.92 2160 E 1/2 OF LOT 6 BLK 30 SHEPARD SADDITION 1982 646.56 2161 W 1/2 OF LOT 2 BLK 23 SHEPARD S ADDITION 1982 943.61 2162 N 84.5 FT OF LOT 1 BLK 23 ALSO E 1/2 OF LOT 2 BLK 23 HEPARDS ADDITION 1982 1622.59 2163 PART OF LOT 6 BLK 14 COM AT SE COR SD LOT TH N 99 FT W 13.8 FT 29 FT W 15 FT S 70 FT E TO BEG HEPARD SADDITION 1982 646.56 2164 PART OF LOT 7 BLK 5 COM 69.5

T N OF SW COR SD LOT TH N 62.5

EPARD SADDITION 1982 104.24

FTE 50 FTS 59.7 FT THW LY TO BEG

2165 N 92 FT OF LOT 4 BLK 29

SHEPARD S ADDITION 1982 1105.62 2166 N 40 FT OF E 36 1/2 FT OF LOT

7 BLK 29 ALSO N 40 FT OF LOT 8 BLK

HEPARDS ADDITION 1982 356.58

2167 W 33 FT OF N 92 FT OF LOT 1

SHEPARD SADDITION 1982 503.80

2168 N 1/2 OF LOTS 11 & 12 BLK 6

169 S 1/2 OF LOTS 11 & 12 BLK 6

SHEPARD SADDITION 1982 809.22

2170 PART OF LOT 4 BLK 28 COM 42.83 FT N OF SW COR SD LOT TH N

89.17 FT E 52 FT TH S 88.42 FT TH W

SHEPARD S ADDITION 1982 1225.86

2171 'S 66 FT OF E 63 FT OF LOT 8

SHEPARD SADDITION 1982 524.14

2172 W 49.5 FT OF LOT 4 BLK 25 EX

HEPARD'S ADDITION 1982 780.94

2173 N 92 FT OF E 54.50 FT OF LOT

SHEPARD S ADDITION 1982 1297.23

N 32 FT OF LOTS 7 & 8 BLK 7

2177 W 1/2 OF LOT 6 BLK 26

179 N 40 FT OF LOT 5 BLK 11

175 LOT 10 BLK 7

178 LOT 2 BLK 11

2180 LOT 4 BLK 8

2181 LOT 9 BLK 8

T TO BEG

2183 LOT 40

LEYDEN PLAT

2184 LOT 9 BLK 1

FT OF LOT 3 BLK 2

LINCOLN PARK ADDITION

LINCOLN PARK ADDITION

2174 S 4 FT OF LOTS 5 & 6 BLK 7 &

HEPARD SADDITION 1982 236.33

HEPARD SADDITION 1982 731.40

2176 E 44 FT OF N 100 FT OF LOT 1

HEPARD SADDITION 1982 519.22

HEPARD SADDITION 1982 526.31

HEPARD SADDITION 1982 77.59

HEPARD SADDITION 1982 483.88

SHEPARD SADDITION 1982 894.10

HEPARD SADDITION 1982 14.90

2182 PART OF LOTS 11 & 12 BLK 8

COM 76.5 FT S OF NE COR SD LOT 12

H N 76.5 FT TH W 100 FT TH S 69 FT

TH E 34 FT TH S 11.25 FT TH ELY 66

SHEPARD'S ADDITION 1982 1219.43

2185 W 15 FT OF LOT 2 BLK 2 & E 23

1982 1077.98

1982 632.40

413.14 WAY & EX ST

SHEPARD S ADDITION 1982

LY TO BEG

tianhuman	Totals of Taxes, Interest and Charges Due In Seid Years Dollars Cents	Sale No.	Description or Parcel	Sec. or Blk.	Acres	Years for Which Delinquent	Totals of Taxes, Interest and Charges Due In Said Years Dollars Cents	Sale No.	Description or Parcel	. Sec. or Bik.	Acres	Years for Which Delinquent	Totals of Taxes, Interest and Charges Due in Said Years Dollars Cents	
-----------	---	----------	--------------------------	--------------	-------	----------------------------------	---	----------	--------------------------	----------------	-------	----------------------------------	---	--

CITY OF GRAND RAPIDS TOWN 7 NORTH RANGE 12 WEST

2334.47 2230 E 85 FT OF N 43 FT OF LOT 8 & E 85 FT OF S 18 FT OF LOT 9 BLK 5 **GODFREY & WHITE S ADDITION** 2231 S7FTOFE85FTOFLOT8BLK 5&N21FTOFE85FTOFLOT7BLK5 **GODFREY & WHITE S ADDITION** 2232 LOT 1 BLK 5 EXCEPT N 16 FT OF E 100 FT THEREOF SODEREY & THEREOF **GODFREY & WHITE S ADDITION** 1982 335.33 2233 LOTS 4, 5, 6, 7, 8, 9, 10 & 11 BLK REEMAN GODFREY S ADDITION

1982 872.88 2234 LOT 28 BLK 2 FREEMAN GODFREY S ADDITION 1982 257.55 2235 LOT 5 BLK 3 FREEMAN GODFREY S ADDITION

1982 38.45 236 LOT 6 BLK 3 FREEMAN GODFREY S ADDITION 1982 144.37

AC CONNELL S SUBDIVISION OFLOTS3&4BLK21 OF GRANT SADD 1982 165.61

2237 LOT 8

2238 LOT 5

OF LOT 9 BLK 3

AC CONNELL S SUBDIVISION OF LOTS 3 & 4 BLK 21 OF GRANT S ADD 1982 94.88 2239 E 1 FT OF LOT 8 BLK 3 & ALL

FREEMAN GODFREY S ADDITION 1982 292.91 2240 LOT 10 BLK 3

FREEMAN GODFREY S ADDITION 1982 420.92 2241 LOT 12 BLK 3 FREEMAN GODFREY S ADDITION

1982 29.48 2242 LOT 13 BLK 1 FREEMAN GODFREY S ADDITION

1982 291.54 2243 PART OF LOTS 2 & 18 BLK 1 REEMAN GODFREY S ADDITION & PART OF LOT 6 BLK 21 GRANT ADDITION COM ON S LINE OF GRAN T 162.7 FT W OF W LINE OF GRAND /ILLE AVE TH S ALONG W LINE OF SD LOT 18, 94.58 FT TH SW LY PAR WITH W LY LINE OF SD LOT 2, 13.33 FT TH SE LY 13 FT TO A PT ON W LY LINE OF SD LOT 2 TH NE LY ALONG W LY LINE OF SD LOT 2, 16 FT TH SE LY 64.85 FT TO A PT WHICH IS 39 FT W

OF W LINE OF GRANDVILLE AVE & 95 FT S OF N LINE OF SD LOT 6 TH NW LY 47.25 FT TO A PT WHICH IS 75 FT W OF W LINE OF GRANDVILLE AVE & 52 FT S OF N LINE OF SD LOT 6 TH W 32.7 FT TO E LINE OF SD LOT 18 TH N TO SLINE OF GRANT ST AT A PT 137.3 FT W OF W LINE OF GRANDVILLE AVE TH W 25.4 FT TO BEG

1982 292.91 2244 LOT 8 BLK 1 FREEMAN GODFREY S ADDITION

2245 LOT 7 BLK 1 FREEMAN GODFREY S ADDITION 1982 271.70

FREEMAN GODFREY S ADDITION 1982 193.89 2247 W 65 FT OF LOT 17 BLK 3 & W

65 FT OF S 6 FT OF LOT 18 BLK 3 **GODFREY & WHITE S ADDITION** 1982 120.17

2248 LOT 13 BLK 3 GODFREY & WHITE S ADDITION 1982 314.12 2249 LOT 1 BLK 3

GODFREY & WHITE S ADDITION 1982 165.61 2250 LOT 3 BLK 3 ALSO S 1/2 OF LOT

GODFREY & WHITE'S ADDITION

4 BLK 3

DITION

1982 257.55 2251 LOT 8 BLK 2 **GODFREY & WHITE S ADDITION**

2252 LOT 7 BLK 2 GODFREY & WHITE S ADDITION 1982 130.24 2253 W 40 FT OF LOT 11 BLK 2

GODFREY & WHITE S ADDITION 1982 216.80 2254 LOT 4 BLK 2

GODFREY & WHITE S ADDITION 1982 236.33 2255 W LY 33 FT OF LOT 5 BLK 1 & WLY33FTOFN8FTOFLOT4BLK1 GODFREY & WHITES ADDITION 1982 172.67

2256 LOT 2 BLK 1 **GODFREY & WHITE S ADDITION** 1982 144.37 2257 S LY 1/2 OF LOT 14 GODFREY SADDITION 1982 80.73

2258 S 11 FT OF LOT 6 & N 1/2 OF LOT 7 CARPENTER S SUBDIVISION 1982 149.93 2259 LOTS 6, 7, 8, 9, 10, 11 & 12 BLK 1

ANNER S ADDITION ALSO LOTS 10 & 11 OF TAYLOR S AD-

1982 1848.90 2260 PART OF LOT 5 BLK 21 COM ON S LINE BREEN S COURT 86.68 FT W OF WLYLINE GRANDVILLE AVE TH W 56 FT S 40.9 FT E 56 FT TH N TO BEG GRANTS ADDITION 1982 163.38 2261 PART OF LOT 5 BLK 21 COM ON W LY LINE GRANDVILLE AVE 38.2 F S LY FROM S LINE BREEN S COURT TH W 72.5 FT S 5.4 FT MORE OR LESS W 56 FT S 38.45 FT E 110.75 FT TO W

Y LINE GRANDVILLE AVE TH NE LY GRANTSADDITION 1982 123.16 2262 LOTS 6, 7, 8 & 9 BLK 17 RANTS ADDITION 1982 3510.99

2263 PART OF LOT 6 BLK 21 COM AT E COR OF S 48 FT OF N 100 FT OF D LOT 6 BLK 21 TH W 75 FT TH S LY O A PT 5 FT N OF S LINE OF S 48 FT OF N 100 FT OF LOT 6 BLK 21 SD ADD & 39 FT W OF W LY LINE GRANDVILLE AVE TH E 39 FT TO W LY LINE GRAND-VILLE AVE TH N LY TO BEG

GRANTS ADDITION 1982 63.05 2264 W LY 32 1/2 FT OF LOT 2 BLK 18 EXCEPT S LY 8 FT GRANTSADDITION 1982 101.96

2265 E LY 32 FT OF W LY 64 1/2 F1 OF LOT 2 BLK 18 EXCEPT S LY 8 FT GRANTS ADDITION 1982 2266 PART OF LOTS 9 & 10 BLK 18 COM ON S LY LINE SD LOT 10 AT A PT 35.2 FT W LY FROM SE COR SD LOT 10 TH N LY PAR E LY LINES SD LOTS. 82.5 FT TH W LY PAR S LY LINE SC LOT 10, 29.8 FT TH S LY PAR E LY LINES SD LOTS, 35 FT TH W LY PAR S LY LINE SD LOT 10, 3 FT TH S LY TO A PT ON S LY LINE SD LOT 10 WHICH IS 32.8 FT W LY FROM BEG TH E LY

GRANTS ADDITION 1982 208.03 2267 WLY33.3 FTOFLOT11 BLK 18 GRANT S ADDITION 1982 209.87 2268 S 40 FT OF LOT 2 BLK 5 & S 40

FT OF E 23 FT OF LOT 3 BLK 5 GRANT S ADDITION ALSO LOT 184 DORAN S ASSESSOR 1982 1452.83

COIT PARK ADDITION 1982 703.12 1 OT 41 COIT PARK ADDITION 1982 560.24 LOT 40 COIT PARK ADDITION 1982 973.85 2273 LOTS 43 & 44 COIT PARK ADDITION 1982 752.64

CITY OF GRAND RAPIDS

TOWN 7 NORTH RANGE 12 WEST

2274 LOT 6 COIT PARK ADDITION 1982 582.89 2275 LOT 9 COIT PARK ADDITION 1982 611.19 2276 W 95 FT OF LOT 10 **COIT PARK ADDITION** 1982 384.85 2277 W 75 FT OF LOT 26 COIT PARK ADDITION 1982 265.18 2278 LOTS 2 & 3 . COIT PARK ADDITION

1982 667.77 2279 N 36 FT OF LOT 43 RUMSEY FARM ADDITION 2280 S LY 30 FT OF N LY 35 FT OF LOT 41

RUMSEY FARM ADDITION 1982 130.24 2281 N LY 15 FT OF LOT 40 & S LY 15 FT OF LOT 41

RUMSEY FARM ADDITION 1982 123.16 2282 PART OF LOT 8 COM AT NW COR SD LOT TH SW LY ON W LY LINE SD LOT 20.85 FT TH SE LY 61.35 FT TO A PT WHICH IS 21.22 FT SW LY FROM N LY LINE SD LOT WHEN MEA-SURED PAR WITH W LY LINE SD LOT TH SW LY 5.45 FT TO A PT WHICH IS 53.3 FT NW LY FROM E LY LINE SD LOT WHEN MEASURED PAR WITH S LY LINE SD LOT TH SE LY 53.3 FT TO E LY LINE SD LOT AT A PT WHICH IS 26.6 FT SW LY FROM NE COR SD LOT TH NE LY TO NE COR SD LOT TH NW LY TO BEG RUMSEY FARM ADDITION

1982 144.37 2283 PART OF LOT 10 COM AT SE COR SD LOT TH NE LY ON E LY LINE SD LOT TO A PT 12 FT SW LY FROM NE COR SD LOT TH NW LY PAR N LY LINE SD LOT, 54 FT TH SW LY 24.5 FT TO A PT 17 FT NE LY FROM S LY LINE SD LOT & 48 FT SE LY FROM W LY LINE SD LOT TH NW LY 48 FT TO W LY LINE SD LOT AT A PT 17 FT NE LY FROM SW COR SD LOT TH SW LY 11 FT TO SW COR SD LOT TH SE LY TO RUMSEY FARM ADDITION

1982 356.58 2284 PART OF LOT 13 COM AT NE COR SD LOT TH NW LY TO NW COR SD LOT TH SW LY ON W LY LINE SD TO A PT & FT NE LY FROM SW COR SD LOT TH SE LY PAR S LY LINE SD LOT 41.3 FT TH SW LY PAR W LY LINE SD LOT, 5 FT TH SE LY PAR S LY LINE SD LOT TO E LY LINE SD LOT TH NE LY TO BEG

RUMSEY FARM ADDITION 2285 LOT 28 1982 384.85 RUMSEY THIRD FARM ADDITION

1982 478.82 2286 N LY 33 FT OF LOT 20 RUMSEY FARM ADDITION

2287 LOT 16 EX ELY 37 FT ALSO NLY 24 FT OF LOT 19 RUMSEY FARM ADDITION

1982 134.37 2288 N 35 FT OF LOT 9 & S 3 FT OF RUMSEY'S SECOND FARM ADDITION

1982 124.35 2289 LOT 21 RUMSEY THIRD FARM ADDITION

1982 299.98 2290 LOT 20

RUMSEY THIRD FARM ADDITION 1982 74.73 2291 LOT 16& SLY 26 FT OF LOT 17 RUMSEY THIRD FARM ADDITION 74.73

1982 526.31 2292 LOT 12 RUMSEY S SECOND FARM ADDITION 1982 291.40

2293 W 120 FT OF LOT 7 & VACATED COIT ST ADJOINING SAME ON THE W BEKIUS ADDITION ALSO THAT PART OF LOT 119 COIT &

RUMSEY S ADD LYING BETWEEN N LINE OF TEN HAAF CT & THE N LY LINE OF SD LOT 7 BEKIUS ADD PRODUCED W LY TO E LY LINE OF UNDERHILL AVE

1982 316.54 2294 LOT 35 RUMSEY FARM ADDITION 1982 349.50

2295 N LY 28 FT OF LOT 1 & ALL OF LOTS 2, 3, 4 & 5 RUMSEY S SECOND FARM ADD 1982 676.37

2296 PART OF LOT 1 RUMSEY S SECOND FARM ADDITION & PART OF LOT 1 BLK 6 CAULFIELD S UB OF CAULFIELD S SECOND ADD COM ON E LY LINE GRANDVILLE AVE 28 FT S LY FROM N LY LINE SD LOT 1 RUMSEY S SECOND FARM ADD TH E LY 125 FT S LY 42 FT W LY 125 FT N LY 42 FT TO BEG

1982 119.63 2297 LOTS 17, 18 & 19 RUMSEY S SECOND FARM ADDITION & N 36.87 FT OF LOT 4 BLK 6 CAUL-FIELD S SUB OF CAULFIELD S SEC-OND ADD EXCEPT S 13.06 FT OF SD 1982 43.34

2298 LOT 5 BLK 6 CAULFIELD S SUBDIVISION OF CAULFIELD S SECOND ADDITION 1982 229.24

2299 LOT 23 RUMSEY S SECOND FARM ADDITION 1982 314.12 2300 PART OF LOTS 14 & 15 BLK 1

CAULFIELD S SUBDIVISION OF CAULFIELD S SECOND ADDITION PART OF LOT 20 RUMSEY S 2ND FARM ADD COM ON E LY LINE CAUL-FIELD AVE 18 FT S LY FROM NW COR SD LOT 14 TH E LY 115 FT TO W LY INE OF ALLEY TH N LY ALONG W LY LINE SD ALLEY 65.85 FT TH W LY AT RT ANGLES 46 FT TH S LY AT RT ANG-LES 4.5 FT TH W LY 69.1 FT TO A PT ON E LY LINE CAULFIELD AVE 53.5 FT N OF BEG TH S LY 53.5 FT TO BEG 2301 N LY 40 FT OF S LY 80 FT OF

LOTS 9, 10 & 11 BLK 1 CAULFIELD S SUBDIVISION OF CAULFIELD S SECOND ADDITION

1982 229.24 RUMSEY'S SECOND FARM ADDITION 1982 335.33

2303 LOT 31 RUMSEY S SECOND FARM ADDITION 1982 31.25

2304 PART OF LOT 32
 Image: Trailing and the second part of the seco

CITY OF GRAND RAPIDS TOWN 7 NORTH RANGE 12

SD LOT 32 TH E LY TO PT 10 FT S LY FROM SE COR SD LOT 32 N LY TO NE COR SD LOT 32 W LY TO NW COR SD LOT 32 S LY TO BEG

1982 23.65 PART OF LOT 1 BLK 1 COM AT E COR SD LOT TH W LY TO SW COR HEREOF TH N LY 24 FT E LY TO PT ON E LINE SD LOT 35 FT N OF PT OF BEG S LY TO BEG

CAULFIELD S SUBDIVISION OF CAULFIELD S SECOND ADDITION 1982 38.31 2306 LOT 3 BLK 1

CAULFIELD S SUBDIVISION OF CAULFIELD S SECOND ADDITION 1982 52.84 2307 LOT 5 BLK 1

CAULFIELD S SUBDIVISION OF CAULFIELD S SECOND ADDITION 1982 271.70 2308 LOT 13 BLK 1 ALSO SLY 22 FT

OF LOT 14 BLK 1 CAULFIELDS SUBDIVISION OF CAUL-FIELDS SECOND ADDITION 1982 172.67

EC 35 & 36 T7N R12W

COM AT INTERSECTION OF ELY LINE MICH RY CO S RT OF WAY WITH S LY INE SD SEC 35 TH NE LY ALONG E Y LINE SD MICH RY CO RT OF WAY TO A PT 225 7 FT SLY FROM SLY LINE CURVE ST MEASURED ALONG E LY INE SD RT OF WAY TH E LY 65.1 I O W LY LINE G R & I RY CO RT OF WAY THSW LY ALONG W LY LINE LAST MENTIONED RT OF WAY TO ITS IN-ERSECTION WITH S LINE SD SEC 35 TH W TO BEG

1982 1226. 2310 E LY 38 FT OF W LY 74 FT OF OTS 61 & 62 COIT & RUMSEY S ADDITION

1982 163.03 S LY 10 FT OF LOT 120 & N LY 0 FT OF LOT 121 COIT & RUMSEY S ADDITION

1982 208.03 2312 S LY 30 FT OF LOT 122 & N LY 0 FT OF LOT 123 COIT & RUMSEY S ADDITION

1982 314.12 2313 THAT PART OF LOT 132 LYING N OF A LINE DRAWN FROM NW LY TO SE LY COR OF SD LOT 132 COIT & RUMSEY S ADDITION

1982 2314 E LY 37 1/2 FT OF W LY 75 FT OF THAT PART OF LOTS 132 & 133 YING S OF A LINE DRAWN FROM NW TO SELY COR SD LOT 132 OIT & RUMSEY S ADDITION

1982 2315 E LY 45 FT OF W LY 120 FT OF THAT PART OF LOTS 132 & 133 LYING S OF LINE DRAWN FROM NW LY TO SE LY COR SD LOT 132 COIT & RUMSEY S ADDITION

1982 165.61 2316 S 20 FT OF LOT 125 EX W 80 FT ALSON 20 FT OF LOT 126 EX W 80 FT COIT & RUMSEYS ADDITION

2317 W LY 45 FT OF E LY 129 FT OF 1982 172.67

2318 PART OF LOTS 135 & 136 COM AT NE COR LOT 136 TH W LY AT RT ANGLES TO W LY LINE GRANDVILLE AVE 106 FT TH S LY PAR W LY LINE GRANDVILLE AVE 40 FT TH E LY PAR 1ST COURSE 106 FT TH N LY 40 FT TO

COIT & RUMSEY S ADDITION 1982 165.61 2319 LOT 141 EXCEPT N LY 10 FT COIT & RUMSEY S ADDITION

1982 271.70 2320 S 40 FT OF LOT 119 COIT & RUMSEY S ADDITION 1982 314.12

2321 LOT 17 BLK 5 CAULFIELD S SUBDIVISION OF CAULFIELD S SECOND ADDITION

2322 S LY 39 FT OF LOT 6 BLK 2 CAULFIELD S SUBDIVISION OF CAULFIELD S SECOND ADDITION

2323 LOTS 24 & 25 BLK 4 CAULFIELD S SUBDIVISION OF CAULFIELD S SECOND ADDITION 1982 646.58

2324 LOT 19 BLK 4 CAULFIELD S SUBDIVISION OF CAULFIELD S SECOND ADDITION 2325 LOT 9 BLK 4

CAULFIELD S SUBDIVISION OF CAULFIELD S SECOND ADDITION 2326 LOT 20 BLK 3 CAULFIELD S SUBDIVISION

OF CAULFIELD S SECOND ADDITION 1982 144.36 2327 LOT 16 BLK 3 CAULFIELD S SUBDIVISION

OF CAULFIELD S SECOND ADDITION 1982 377.77 2328 LOT 15 BLK 3 CAULFIELD S SUBDIVISION OF CAULFIELD S SECOND ADDITION

1982 212.68 2329 LOT 7 BLK 3 CAULFIELD S SUBDIVISION OF CAULFIELD S SECOND ADDITION 1982 384.85

CAULFIELD S SUBDIVISION **OF PARTS OF BLKS 7 & 8 CAULFIELD** S SUBD N OF CAULFIELD S SECOND

1982 236.33

CAULFIELD S SUBDIVISION OF PARTS OF BLKS 7 & 8 CAULFIELD SUBD N OF CAULFIELD S SECOND

1982 271.70 CAULFIELD S SUBDIVISION OF PARTS OF BLKS 7 & 8 CAULFIELD S SUBD N OF CAULFIELD S SECOND

1982 346.63 2333 LOT 601 DORAN S ASSESSOR S PLAT NO 18 OF PART OF BLK 8 OF CAULFIELD S SUBDIVISION OF CAULFIELD S SEC-OND ADDITION

2334 S 40 FT OF LOTS 34, 35 & 36 ALSO W 1/2 OF VACATED ALLEY ADJ S 40 FT OF LOT 36 ON THE E RUMSEY THIRD FARM ADD TION

	et runne traini	1981	469.73
2335	LOT 37 & W 1/		
	ADJ SD LOT O		
RUMS	EY THIRD FARM	ADDITI	ON
		1982	318.00
2336	LOT 20		
NAGE	LE S SECOND A	DDITION	4
		1982	222.18
2337	W 50 FT OF LO		
	LE S ADDITION		
	Sen of President Off	1982	199.74
2338	E 38 FT OF LOT		100.14
	LE S ADDITION	-	
TH/TURE	EL O ADDITION	1082	285.84
0000	LOT I EV W 40		203.04

2339 LOT 1 EX W 49 FT NAGELES ADDITION

Sale No. Description or Parcel Sec. or Blk. Acres Years for Which Delinquent	Totals of Taxes, Interest and Charges Due in Said Years Dollars Cents	Sale No. Description or Parcel Sec. or Bik. Acres Years for Which Delinquent	Totals of Taxes, Interest and Charges Due in Said Years Dollars Cents	Sale No. Description or Parcel Sec. or Bik. Acres Vears for Which Delinquent	Totals of Taxes, Interest and Charges Due in Said Years Dollars Cents	Sale No. Description or Parcel Sec. or Blk. Acres Years for Which Delinquent	Totals of Taxes, Interest and Charges Due in Said Years Dollars Cents	Sale No. Description or Parcel Sec. or Bik. Acres Years for Which Delinquent	Totals of Taxe Interest and Charges Due in Said Years Dollars Cents
---	---	---	---	---	---	---	---	---	---

CITY OF GRAND RAPIDS TOWN 7 NORTH RANGE 12 WEST

NAEGLE S FOURTH ADDITION 1982 285.84 NAEGLE S FOURTH ADDITION 1982 321.21 2343 LOT 28 NAEGLE S FOURTH ADDITION 1982 356.58 NAEGLE S FOURTH ADDITION 1982 2345 W 38 FT OF S 124 FT OF LOT 25 CANTON SMITH S ADDITION 1982 186.83 2346 N 40 FT OF E 124 FT OF LOT 186.83 CANTON SMITH S ADDITION 1982 252.09 2347 E 60 FT OF LOT 14 BLK 1 CANTON SMITH S ADDITION 1982 14.43 2348 LOT 9 BLK 1 CANTON SMITH S ADDITION 1982 150.69 2349 LOT 5 BLK 1 CANTON SMITH S ADDITION 1982 14,43 2350 LOT 20 BLK 3 CANTON SMITH S ADDITION 32.04 1982 2351 LOT 21 BLK 3 CANTON SMITH S ADDITION 1982 46.80 2352 LOT 4 BLK 4 CANTON SMITH S ADDITION 1982 109.00 2353 LOT 19 BLK 4 & E 9 FT OF LOT CANTON SMITH S ADDITION 1982 101.96 2354 LOT 21 BLK 4 CANTON SMITH S ADDITION 1982 87.79 2355 E 75 FT OF LOTS 1 & 2 BLK 4 CANTON SMITH S ADDITION 2356 LOT 22 BLK 4 EXC S 2 FT FOR HWY PURPOSES CANTON SMITHS ADDITION 84.2 2357 LOT 24 BLK 4 EXC S 2 FT FOR HWY PURPOSES CANTON SMITHS ADDITION 84.27 2358 LOT 25 BLK 4 EXC S 2 FT FOR HWY PURPOSES CANTON SMITHS ADDITION 1982 278.77 2359 LOT 7 BLK 4 CANTON SMITHS ADDITION 165.61 1982 2360 LOT 6 BLK 4

1982 24.71 **CITY OF GRAND RAPIDS**

CANTON SMITHS ADDITION

TOWNSHIP 7 NORTH RANGE 11 WEST 2361 PT NE 1/4 COM 320.8 FT N 41D 9M E ON W LINE OF SALERNO DR ROM N 1 8 LINE TH N 55D 27M W 202.5 FT TH N 34D 33M E 65 FT TH S 55D 27M E 198.25 FT TH SWLY ON HWY INE 65.13 FT TO BEG SEC 5 7N R11W 0.29 A

851.66 1982 PART OF SE 1/4 OF NE 1/4 COM T SW COR OF SD SE 1 4 OF NE 1/4 TH E ALONG E & W 1/4 LINE 174.1 FT TO FORMER E LINE OF PLAINFIELD AVE HWY US-131, 100 FT WIDE TH NE LY ALONG SD E LINE OF PLAIN-FIELD AVE 630.65 FT TH SE LY 14.88 O PRESENT E LY LINE OF PLAIN-FIELD AVE HWY US-131, 120 FT WIDE AND PLACE OF BEG OF THIS DE CRIPTION, SD PLACE OF BEG IS ON LINE THAT WHEN EXTENDED WILL INTERSECT A PT WHICH IS 147 FT N Y FROM A PT WHICH IS 130.65 FT E PAR WITH SD E & W 1/4 LINE FROM A PT ON THE FORMER E LY LINE OF SD AVE WHICH IS 369.65 FT NE LY ALONG FORMER E LY LINE OF SD AVE FROM A PT ON E & W 1/4 LINE, WHICH IS 174.1 FT E ALONG SD E & W 1/4 LINE FROM SW COR OF SD SE 1/4 OF NE 1 4 OF SD SEC TH S 70D 09M E 200 TH NE LY 150 FT TO A PT WHICH IS 200 FT SE LY FROM A PT ON E L' LINE OF PLAINFIELD AVE /120 F WIDE WHICH IS 150 FT NE LY ALONG E LY LINE OF SD AVE FROM PLACE OF BEG TH NW LY 200 FT TO E LY LINE OF SD AVE TO A PT 150 FT NE LY FROM BEG TH SW LY ALONG E LY LINE OF SD AVE 150 FT TO BEG EXC SW LY 25 FT THEREOF

SEC5 57 A 1982 2485.47 2363 LOT 123 ALSO THAT PT OF LOT 122 LYING NELY OF A LINE COM 9 FT SWLY ALONG SELY LINE OF LOT 122 FROM MOST ELY COR THEREOF EXT NWLY TO A PT ON W LINE OF L 122 WHICH IS 11.94 FT S OF NW CO OF LOT 122 ALSO THAT PART OF LOT 124 LYING S OF FOL DESC LINE - COM 20.5 FT NELY ALONG SELY LINE OF OT 124 FROM MOST SLY COR HEREOF & EXT NWLY TO A PT ON W LINE OF SD LOT BEING 17 FT N OF SW COR OF LOT 124 (ENSBOP

KENS	1		1904		301	.92
2364 KENS			1982		227	.57
10000000	10 C	ALSO	THAT	PA	AT	OF

OT 245 LYING SLY OF A LINE EXT FROM NW COR OF LOT 244 TO A PT ON NELY LINE OF LOT 245 WHICH IS N 66 FT E 132 FT S 66 FT TH W 132 FT 22 FT SLY ALONG ELY LOT LINE FROM TO BEG NELY COR OF LOT 245 1982 337.95 KENSBORO 2366 LOT 24

BREEZE-WAY HEIGHTS 1982 1268.94

2367 LOT 1 EX STL US 131 SOFT WATER LAKE PLAT 1982 879.94 2368 E 180.75 FT OF LOT 4 EX N 110

FT ALSO EX E 25 FT EDNA L BRIGGS SECOND ADDITION 1982 1403.32

2369 PART NE1/4 COM ON N SEC LINE 338.6 FT W OF CL OF COIT AVE TH W ALONG N SEC LINE 127.4 FT TH S PERP TO N SEC LINE 242.17 FT TH PAR WITH N SEC LINE 127.4 FT TH N PERP TO N SEC LINE 242.17 FT TO

SEC 6 T7N R11W 0.71 A. 1982 1268.94 2370 S1/2 OF LOT 19 EDNA L BRIGGS SECOND ADD

1982 660.70 2371 COM 272.7 FT NLY FROM CL GRAND RIVER ST ON WLY LINE OF HOME AVE TH NLY ALONG HOME AVE 50 FT TH W TO A PT 801 FT W OF CL COIT RD TH SLY PARL TO SD CL 50 FT THE TO BEG

SEC 6 7N R11W .19 A. 1982 1268.94 2372 COM AT A PT 169.4 FT NLY OF L GRAND RIVER ST ON W LINE OF HOME AVE TH NLY 53.3 FT ON W LINE HOME AVE TH W TO A PT 801 FT W OF CL COIT ROAD TH SLY PARL TO FAI SD CL 53.3 FT TH E TO BEG SEC 6 7N R11W .17 A.

2373 COM 109.4 FT N OF CL OF GRAND RIVER ST ON W LINE OF HOME AVE TH W PAR TO SD CL 49 FT TH NLY 2413 N 141.34 FT OF LOT 93 PAR TO HOME AVE 51 2 FT TH E 49 FT TO W LINE OF HOME AVE TH SLY 60 2414 LOT 246& SLY 5FT OF LOT 247 BECKWITH PLACE CONDOMINIUMS FT TO BEG

CITY OF GRAND RAPIDS TOWN 7 NORTH RANGE 11 WEST

SEC 6 T7N R11W 0.06 A 1982 950 68 2374 COM 150 FT S OF NW COR OF THAT PT LOT 13 LYING E OF COLLEGE AVE TH S 40 FT TH E TO E LINE SD LOT TH N 40 FT TH W TO BEG RIVERVIEW PLAT 1982 99.98 2375 S 1/2 LOT 16 EX WLY 7 FT BRIGGS NORTH PARK PLAT 1982 1764.04 2376 LOT 37

1982 1155.80 2377 LOTS 25 & 26 NORTH PARK PLACE ADD 1982 1042.62 2378 LOT 9 NORTH PARK PLACE ADD 1982 1113.33 2379 LOTS 102 & 103

NORTH PARK PLACE ADD

NORTH PARK PLACE ADD NO. 2 1982 245.38 2380 PART LOT 7 COM ON N LINE OF HUBBARD ST 850 FT E OF WLY LINE OF LOT 7 TH E 60 FT TH N TO N LOT LINE TH W 60 FT TH S TO BEG BRIGGS NORTH PARK PLAT

1982 1544.80 PT LOT 3 COM 378.9 FT E OF SW COR SD LOT TH E 60 FT N TO S LINE OF N PARK ST W 60 FT STO BEG BRIGGS NORTH PARK PLAT 1982 1268.94

2382 S 50 FT OF E 150 FT OF NW1/4 SEC 6 T7N R11W .17 A 1982 568.73 COM ON W LY LINE OF LOT 12

AT A PT 40 FT S LY FROM NW COR OF SD LOT TH S LY ON W LINE THEREOF TO SW COR OF SD LOT TH E 130 FT TO E LINE OF SD LOT TH N TO NE COR SD LOT TH NW LY ON N LY LOT LINE TO A PT 79.8 FT E OF BEG TH W TO SOMERDYKE PLAT 1982 420.21 2384 S 1/2 LOT 10 SOMERDYKEPLAT 1982 1028.49

2385 THE W 55 FT. OF LOTS 45 & 46 BENJAMIN F. BARENDSEN ADD. 1982 55.98 2386 E1/2 OF N1/2 OF LOT 39

BENJAMIN F BARENDSEN ADD 2387 LOT 34 EX E 10 FT 21.31

BENJAMIN F. BARENDSEN ADD. 1982 752.64 2388 LOT 23 BENJAMIN F. BARENDSEN ADD.

1982 238.44 2389 COM 99 FT E OF SW COR LOT NO 51 B F BARENDSEN S ADD TH S 107 FT TH E 39.33 FT TH N 107 FT TH W 39.33 FT TO BEG SEC 6 T7N R11W 0.09 A.

1982 921.27 2390 PART SE 1/4 COM 224.9 FT E ALONG S SEC LINE FROM S 1/4 COR TH N PAR WITH N&S 1/4 LINE 717.3 FT TO A PT 107.92 FT S FROM S LINE OF **3 F BARENDSENS ADD TH E PAR WITH** S LINE SD ADD 344.73 FT TO A PT WHICH IS 201.54 FT /MEAS PERP TO FROM W LINE OF COIT AVE TH SWLY PAR WITH SD W LINE 114.7 FT TH ELY PERP TO SD W LINE 43.54 FT TH SWLY PAR WITH SD W LINE 160 FT TH ELY PERP TO SD W LINE 15 FT TH SWLY PAR WITH SD W LINE 462.8 FT TO S SEC LINE TH W TO BEG EX S 50 FT

FOR ST R/W SEC6 4.77 A. 1982 1247.73 2391 LOTS 93 & 94 NORTHWOOD HOMESITES 1982 1325.97

BYERS & MCPHERSON S ADD 1982 822.11 2393 W 1/2 W 1/4 E 1/2 SE 1/4 SE 1/4 EX S 215 FT & EX N 180 FT ALSO E 1/2 W 1/4 E 1/2 SE 1/4 SE 1/4 EX S 1 A. & EX N 180 FT

SEC6 2.91 A. 1982 162.08 2394 LOT 64 **RIVERSIDE TERRACE NO 1**

1982 2796.67 2395 LOT 25 RIVERSIDE TERRACE

1982 567.22 RIVERSIDE PARK PLAT

1982 181.35 2397 LOT 47

RIVERSIDE PARK PLAT 1982 611.18 2398 LOT 24 BLK 11

ROBINSON LACEY & BOWNE S RIVER-SIDE ADDITION 1982 1134.56 2399 LOT 6 BLK 12 ROBINSON LACEY & BOWNE S RIVER-SIDE ADDITION

1982 957.74 2400 LOT 337 RIVERSIDE GARDENS ADDITION NO 9 1982 1735.75 2401 PART OF NE 1/4 OF SW 1/4 OF

SEC 7 T 7 N R 11 W COM 99 FT N & 33 FT E OF SW COR OF NE 1/4 OF SW 1/4 OF SD SEC TH 1982 301 82 N 66 FT E 132 FT S 66 FT TH W 132 FT

> 2402 PART OF NE 1/4 OF SW 1/4 OF SEC 7 T 7 N R 11 W COM 33 FT N & 33 FT E OF SW COR

2403 LOT 19 BLK 13 **ROBINSON LACEY & BOWNE S RIVER-**

SIDE ADDITION & PART OF SW 1/4 OF SEC 7 T7N R11W COM AT NW COR LOT 19 BLK 13 ROBINSON LACEY & BOWNE S RIVER- SIDE ADD TH W TO E LY LINE RIVER- SIDE PARK PLAT TH SW LY ALONG E LY LINE LAST MENTIONED PLAT TO N LINE GRACELAND ST THE TO SW COR AFORESAID LOT 19 TH NE LY TO BEG 1982 1200.41	
2404 LOT 13 GRAND RAPIDS HOME BUILDERS SUBDIVISION	
1982 358.19	
2405 LOT 121 FAIRMOUNT PARK	
& E 1/2 OF VACATED ALLEY ADJ SD LOT ON THE WEST	ŀ.
1982 158.54	-

2406 LOT 124 FAIRMOUNT PARK & E 1/2 OF VACATED ALLEY ADJ SD LOT ON THE W 1982 1155.80 2407 LOT 158 & W 1/2 OF VACATED BY LIBER 2380 PAGE 1158 ALLEY ADJ SD LOT ON THE E FAIRMOUNTPARK 1982 1523.56

08 LOT 88		
	1982	851.66
09 LOTS 91 & 92 EX	E 42 FT	OFS
IRMOUNT PARK	1982	779.97
IRMOUNT PARK	1982	823.34
11 LOT 186	1982	964 8
12 LOT 187		
IRMOUNT PARK	1982	1375.3

THE HEIGHTS FAIRMOUNT PARK EDGEWOOD ADDI-

CITY OF GRAND TOWN 7 NORTH RAN	GE 11 V	VEST
TION		1710.10
2415 LOT 311 FAIRMOUNT PARK EDG	1.11	1742.19 D ADDI-
TION		1085.04
2416 LOT 313		
FAIRMOUNT PARK EDO		
2417 LOT 324	1982	
FAIRMOUNT PARK EDO	BEWOO	D ADDI-
2418 LOT 57 KELSEY ESTATES	1982	1290.16
2419 LOT 112 KELSEY ESTATES	1982	882.76
2420 LOT 16	1982	757.22
BRUNSINK ADDITION	1982	296.18
2421 LOT 245 PASADENA PARK		
2422 LOT 318 PASADENA PARK	1982	915.31
ADADENA LANA	1980	1013.97
	1981 1982 TOTA	Statement and the owner where the
2423 LOT 423		3492.45
PASADENA PARK	1982	597.03
2424 LOTS 5 & 6		1065.50
2425 LOT 42		and the second second
VISPLAT	1980 1981 1982 TOTA	1271.95 1184.06
	IUIA	3683.61
2426 LOT 37 VIS PLAT 2427 LOT 58	1982	456.34
STEINMANN S ASSES	SORSI	PLAT NO
OF LOTS 1 TO 9 & 14 OF JOLDERSMA & VAN TION	TO 18 /	EN ADDI-
2428 LOT 73	1982	454.23
STEINMANN S ASSESS	SORSI	PLAT NO
3 OF LOTS 1 TO 9 & 14 OF JOLDERSMA & VAN		
TION	1979	
	1980	
	1982	1389.17
	TOTA	4693.59
2429 LOT 81 STEINMANN S ASSES 3	SOR S	PLAT NO
OF LOTS 1 TO 9 & 14 OF JOLDERSMA & VAI TION	TO 18 NZOER	ALL INCL EN ADDI-
2430 LOT 76	1982	and a second
STEINMANN S ASSES 3 OF LOTS 1 TO 9 & 14		
OF JOLDERSMA & VAI	NZOER	IEN ADDI-
2431 LOT 112	1982	
STEINMANN S ASSES		
OF LOTS 1 TO 9 & 14 OF JOLDERSMA & VA		

OF JOLDERSMA & VAN ZOEREN ADDI-TION 1982 1226.52 2432 N 200 FT OF E 94 FT OF W 919

FT OF SE 1/4 1982 1305.29 SEC 8 2433 LOT 25 1982 795.07 ECKLUND PLAT 2434 W 107.2 FT OF E 214.5 FT OF W1/2 SE1/4 NW1/4

SEC 9 T7N R11W 3.25 A. 1982 2003.48 2435 E 57 FT OF LOT 10 & W 3 FT OF LOT 11 BRIARHILLS 1982 1962.07

2436 E 85 FT OF W 495 FT OF S 264 FT OF SE 1/4 SEC9 0.52A. 1982 1996.02 2437 E 1/2 NW 1/4 SW 1/4 & N 300.0

FT OF E 1/2 SW 1/4 SW 1/4 EX COM 63.01 FT N 18D 20M 35S E ALONG ELY LINE OF BECKWITH GARDENS NO.2 FROM NE COR OF LOT 43 OF SD PLAT TH N 0D 19M 08S E 546.12 FT ALONG E LINE OF SD PLAT TH S 89D 40M 52S E 165.0 FT TH S 0D 19M 08S W 485.81 FT TH S 37D 57M 49S W 42.19 FT TH SWLY 64.25 FT ALONG A 70.0 FT RAD CURVE TO RT /LONG CHORD BEARS S 64D 15M 30S W 62.02 FT/ TH N 89D 26M 41S W 83.52 FT TO BEG & EX BECKWITH GARDENS NO.2 & EX BECKWITH PLACE CONDOMINIUMS REPLAT NO.1 KENT COUNTY CON-DOMINIUM SUBDIVISION PLAN NO.77 LIBER 2362 PAGE 379 AS AMENDED V LIBER 2380 PAGE 1158 & EX COM AT NE COR OF LOT 49 OF BECKWITH GARDENS NO.2 TH N 0D 19M 08S E ALONG W LINE OF SD CON-DOMINIUMS 320.17 FT TO NW COR OF D CONDOMINIUMS TH S 80D 47M W 121.68 FT TO W LINE OF E 1/2 NW 1/4 SW 1/4 TH S 0D 19M 08S W ALONG SD W LINE 300.0 FT TO NW COR OF LOT 49 OF BECKWITH GARDENS NO.2 TH

S 89D 40M 52S E ALONG N LINE OF SD LOT 120.0 FT TO BEG SEC 15 17.90 A. 1982 3546.37 2438 UNIT NO.1 BECKWITH PLACE CONDOMINIUMS REPLAT NO.1 KENT COUNTY CON-

DOMINIUM SUBDIVISION PLAN NO.77 LIBER 2362 PAGE 379 AS AMENDED BY LIBER 2380 PAGE 1158 1982 1544.80 2439 UNIT NO.2

BECKWITH PLACE CONDOMINIUMS REPLAT NO.1 KENT COUNTY CON-DOMINIUM SUBDIVISION PLAN NO.77 LIBER 2362 PAGE 379 AS AMENDED BY LIBER 2380 PAGE 1158 1982 1488.20

2440 UNIT NO.3 BECKWITH PLACE CONDOMINIUMS REPLAT NO.1 KENT COUNTY CON-DOMINIUM SUBDIVISION PLAN NO.77 LIBER 2362 PAGE 379 AS AMENDED BY LIBER 2380 PAGE 1158

1982 1488.20 2441 UNIT NO 4 BECKWITH PLACE CONDOMINIUMS REPLAT NO.1 KENT COUNTY CON-DOMINIUM SUBDIVISION PLAN NO.77 LIBER 2362 PAGE 379 AS AMENDED

1982 1488.20 2442 UNIT NO.5 BECKWITH PLACE CONDOMINIUMS REPLAT NO.1 KENT COUNTY CON-DOMINIUM SUBDIVISION PLAN NO.77 IBER 2362 PAGE 379 AS AMENDED BY LIBER 2380 PAGE 1158

1982 1488.20 BECKWITH PLACE CONDOMINIUMS REPLAT NO.1 KENT COUNTY CON-DOMINIUM SUBDIVISION PLAN NO.77 LIBER 2362 PAGE 379 AS AMENDED 35 BY LIBER 2380 PAGE 1158 1982 1488.20

1982 1120.41 2444 UNIT NO.7

CITY OF GRAND RAPIDS TOWN 7 NORTH RANGE 11 WEST

REPLAT NO.1 KENT COUNTY CON-DOMINIUM SUBDIVISION PLAN NO.77 IBER 2362 PAGE 379 AS AMENDED BY LIBER 2380 PAGE 1158

1982 1488.20 2445 UNIT NO.8 BECKWITH PLACE CONDOMINIUMS REPLAT NO.1 KENT COUNTY CON-DOMINIUM SUBDIVISION PLAN NO.77 IBER 2362 PAGE 379 AS AMENDED BY LIBER 2380 PAGE 1158

1982 1488.20 2446 UNIT NO.9 BECKWITH PLACE CONDOMINIUMS REPLAT NO.1 KENT COUNTY CON-DOMINIUM SUBDIVISION PLAN NO.77 LIBER 2362 PAGE 379 AS AMENDED BY LIBER 2380 PAGE 1158

1982 1488.20 2447 UNIT NO.10 BECKWITH PLACE CONDOMINIUMS REPLAT NO.1 KENT COUNTY CON-DOMINIUM SUBDIVISION PLAN NO.77 IBER 2362 PAGE 379 AS AMENDED BY LIBER 2380 PAGE 1158

1982 1488.20 2448 UNIT NO.11 BECKWITH PLACE CONDOMINIUMS REPLAT NO.1 KENT COUNTY CON DOMINIUM SUBDIVISION PLAN NO.77 IBER 2362 PAGE 379 AS AMENDED BY LIBER 2380 PAGE 1158

1982 1488.20 2449 PART OF E 1/2 NW 1/4 SW 1/4 COM AT NE COR OF LOT 49 OF BECKWITH GARDENS NO.2 TH N OD 19M 08S E ALONG W LINE OF BECKWITH PLACE CONDOMINIUMS REPLAT NO.1 KENT COUNTY CON-DOMINIUM SUBDIVISION PLAN NO.77 LIBER 2362 PAGE 379 AS AMENDED BY LIBER 2380 PAGE 1158 320.17 F TO NW COR OF SD CONDOMINIUMS H S 80D 47M W 121.68 FT TO W LINE OF E 1/2 NW 1/4 SW 1/4 TH S 0D 19M 08S W ALONG SD W LINE 300.0 FT TO NW COR OF LOT 49 OF BECKWITH GARDENS NO.2 TH S 89D 40M 52S I LONG N LINE OF SD LOT 120.0 FT TO SEC 15 0.85 A. 1982 3404.9

2450 S 100.38 FT OF N 872.94 FT OF NW 1/4 OF NW 1/4 EX E 356.8 FT THEREOF

SEC 16 T7N R11W 2.20 A. 1982 236.33 2451 N 862 FT OF E 50 FT OF W 215 FT OF NE 1/4 NW 1/4 ALSO S 372 FT OF N 862 FT OF E 115 FT OF W 165 FT OF NE 1/4 NW 1/4 ALSO THAT PART OF N 862 FT OF W 50 FT OF NE 1/4 NW 1/4 LYING SLY OF CL OF A CREEK SEC 16 2.12 A. 1982 1183.65 2452 N 400 FT OF E 100 FT OF W 626

FT OF N1/2 NE1/4 SEC 16 T7N R11W 0.91 A. 1982 2846 17 2453 PART OF W 1/2 OF E 1/2 OF NW 1/4 OF NW 1/4 OF SEC 17 T7N R11W

COM 33 FT S & 150 FT W OF NE COR OF W 1/2 OF E 1/2 OF NW 1/4 OF NW 1/4 SD SEC TH W 50 FT S 150 FT E 50 FT TH N 150 FT TO BEG 1982 639.6 2454 LOT 143 **KENT HILLS NO. 1**

1982 825.82 2455 LOT 151 KENT HILLS NO. 1 1982 2690.56 4

2456 PART OF NW 1/4 OF SEC 17 T7N R11W COM AT SE COR KNAPP ST & DIA-MOND AVE TH E ALONG S LINE OF KNAPP ST TO A PT 8 RDS E OF N & S 1/8 LINE RUNNING THRU SD NW 1/4 E L BRIGGS ADDITION TH S PAR WITH SD N & S 1/8 LINE 130 FT TH W TO E LINE OF DIAMOND AVE TH N ALONG E LINE OF DIAMOND AVE

130 FT TO BEG 1982 1360.89 2500 W 27.5 FT OF LOT 10 & E 13 FT 2457 N 80 FT OF S 195 FT OF LOT 119 OF LOT 11 KNAPP HILLS NO. 2 & N 80 FT OF S 195 FT OF E 4 RODS OF W 20 RODS OF N 20 RODS OF NE 1/4 OF NW 1/4 OF SEC 17 T 7 N R 11 W 1982 2881.54 5 2458 LOT 36 GREAT LAKES WESTERN DEVELOP-ERS PLAT NO.3 1982 1091.21 2459 LOT 35 GREAT LAKES WESTERN DEVELOP-ERS PLAT NO.3 1982 1080.61 2460 LOT 32 GREAT LAKES WESTERN DEVELOP-ERS PLAT NO.3 1982 1077.06 2461 LOT 31 GREAT LAKES WESTERN DEVELOP-ERS PLAT NO.3 1982 1080.61 2462 LOT 26 GREAT LAKES WESTERN DEVELOP-ERS PLAT NO.3 1982 1119.50 2463 LOT 25 GREAT LAKES WESTERN DEVELOP-ERS PLAT NO.3 1982 1059.38 2464 LOT 24 GREAT LAKES WESTERN DEVELOP-ERS PLAT NO.3 1982 1066.44 2465 LOT 23 GREAT LAKES WESTERN DEVELOP-ERS PLAT NO.3 1982 1080.59 2466 LOT 22 GREAT LAKES WESTERN DEVELOP-ERS PLAT NO.3 1982 1059.37 2467 LOT 21 GREAT LAKES WESTERN DEVELOP-ERS PLAT NO.3 1982 1052.30 2468 LOT 20 GREAT LAKES WESTERN DEVELOP-ERS PLAT NO.3 1982 1105.35 2469 LOT 19 GREAT LAKES WESTERN DEVELOP-ERS PLAT NO.3 1982 1094.73 2470 LOT 16 GREAT LAKES WESTERN DEVELOP-ERS PLAT NO.3 1982 1080.59 2471 LOT 15 GREAT LAKES WESTERN DEVELOP-ERS PLAT NO.3 1982 1126.56 2472 LOT 57 KROMBEEN PLAT 1982 73.34 2473 W 1/2 NW 1/4 NE 1/4 EX N 734 FT OF W 297 FT SEC 17 15.00 A. 1982 4253.64 2474 N 54 FT OF LOT 18 & S 19 FT OF LOT 19 AUBURN HILLS NO 1 1982 96.06 2475 LOT 18 ALBERT-REALTORS SWEET ST. PLAT

1982 2068.15 2476 S 1/2 OF LOT 4 CRESCENT HEIGHTS 1982 1148.71 2477 W 128 FT OF N 1/2 OF LOT 56 CRESCENT HEIGHTS 1982 795.07

2478 N 50 FT OF S 55 FT OF E 150 FT OF LOT 57 CRESCENT HEIGHTS

CITY OF GRAND RAPIDS TOWN 7 NORTH RANGE 11 WEST

		1982	1530.64
	W 100 FT OF		
EAST	WOOD GARDEI	NS	10.00 C 100
		1982	802.15
2480	N 55 FT OF SI	SO FT OF	LOTS 59
	WOOD GARDEI	NS	
		1982	1339.67
2481	LOT 16		
KARN	IC PLAT	1982	158.50
	LOT 497		100.00
	MANN S ASSE	1 2 9022	DIATNO
18	IMMININ D NODE	asonai	- LAI HO
10		1982	986.03
9489	LOT OR	1905	900.03
	LOT 28		
CHES	CENT HEIGHTS		Same an
Sec.	and the second second	1982	837.52
2484	LOT 513		
STEIN 19	MANN S ASSE	SSOR S	PLATNO
14		1.0000	

1982 1142.35 2485 LOTS 17 & 18 EASTWOOD GARDENS

1982 1573.07 2486 LOT 13 ALSO LOT 14 EX S 32 FT BLK 15 LANE & WALSH S EAST LEONARD HEIGHTS SUB 1982 1926.72 2487 LOT 14 BLK 7

LANE & WALSH S EAST LEONARD HEIGHTS SUB 1982 209.91 2488 LOT 17 & S1/2 LOT 16 BLK 7

LANE & WALSH S EAST LEONARD HEIGHTS SUB 1982 1665.01 2489 LOT 18 BLK 1 LANE & WALSH S EAST LEONARD

HEIGHTS SUB

1981 106.24 1982 1155.80 TOTAL

1262.04 2490 LOT 108-COMSTOCK HEIRS SUBDIVISION OF BLKS 6, 7, 8, 9, 10 & 11 OF COM-STOCK PLAT EXCEPT LOTS 9 & 10 BLK 6 LOT 13 BLK 9 & RIGHT OF WAY OF GRAND RAPIDS STREET RY CO 1982 1403.32

2491 LOT 188 COMSTOCK HEIRS SUBDIVISION OF BLKS 6, 7, 8, 9, 10 & 11 OF COM-STOCK PLAT EXCEPT LOTS 9 & 10 BLK 6 LOT 13 BLK 9 & RIGHT OF WAY OF GRAND RAPIDS STREET RY CO 1982 1198.2 2492 N 70 FT OF LOT 10 BLK 5 EX-

CEPT N 8 FT FOR ALLEY COMSTOCK S PLAT 2493 LOT2BLK5EXCEPTN8FTFOR ALLEY

COMSTOCK S PLAT 1982 731.40 2494 PART OF NE 1/4 OF NW 1/4 OF

SEC 18 T7N R11W COM 33 FT E & 363 FT S OF NW COR OF NE 1/4 OF NW 1/4 SD SEC TH S 88 FT E 132 FT N 88 FT W TO BEG 1982 1198.21

2495 E 44 FT OF LOT 33 E L BRIGGS ADDITION 1982 360.15 2496 LOT 138

STEINMANN S ASSESSOR S PLAT NO 1982 897.53

2497 LOT 142 STEINMANN S ASSESSOR S PLAT NO 1982 1141.64

2498 LOT 25 E L BRIGGS ADDITION 1982 1092.13 2499 W 38 FT OF LOT 13

> 1981 95.22 1982 717.28 TOTAL 812.50

E L BRIGGS ADDITION 1982 795.07 2501 LOT 146 STEINMANN S ASSESSOR S PLAT NO

2502 N 1/2	OFION		1002	06.00	
COMSTOCK	SPLAT	line	1982	956.68	
2503 E 46	FTOF	LOT	17 BLK	4 & W	
16.5 FT OF	LOT 18	BLK		See.	
COMSTOCK	SPLAT		1982	957.74	
2504 E 33	FT OF L	OT (6 BLK 4	P. 1.	
COMSTOCK	SPLAT		1982	717.28	
2505 LOT	12 BLK :	2			
COMSTOCK	SPLAT	e	1982	986.03	
2506 W 44					
COMSTOCK	SPLAT		1982		
2507 W 1/2					
COMSTOCK				603.72	
2508 E 33	ETOEL	OT			
2508 E 33	FIUFI	101	JORD	200.00	
COMSTOCK	SPLAI		1905	208.99	
2509 LOT	2 BLK 1	8			
COMSTOCH	SPLAT		1982	625.31	
2510 N 10	FT OF	LOT	10 BL	KIAS	
1/2 OF LOT	11 BLK	1			
COMSTOCI	(SPLAT		1982	986.03	
2511 LOT	14 BLK	1			
COMSTOCH	KSPLAT	1.1	1982	950.68	
2512 LOT	5 BLK 1				
COMSTOCI	SPLAT	÷	1982	1120.41	
2513 N 54	ET OF	OT			
E L BRIGG					
ELDNIGG	5 AUUII	1014	1002	964.82	
2514 S 39	ET OF	Int		804.02	
E L BRIGG	C ADDIT	101	P	1.0	
E L BHIGG	5 AUUII	ION		1000 10	
	AFIA	-	1905	1092.13	
2515 W 1/					
E L BRIGG	S ADDI	ION			
and the second second			1982	750.62	
2516 LOT		14			
ALLEN MC	DOWEL	LS			
			1982	543.48	ł
2517 LOT					
ALLEN MC	DOWEL	LS	ADDITI	ON	
			1982		ł
2518 LOT	38				
ALLEN MC		1.8	ADDIT	ION	
The belief of the former			1982	1212.36	ć
2519 LOT	20 EXC	EPT	WIET	OF \$ 75	i
FT OF SD		and a		01 010	1
ALLEN MC	DOWE	1.0	ADDIT	ION .	
ALLENING	DOME	ur a		1261.89	
0500 1.03	01		1905	1201.09	ľ
2520 LOT		1.0	ADDIT	ICAL	
ALLEN MC	DOWE	LL S			Į
			1982	109.00	I
2521 LOT	186				J
STEINMAN	IN S AS	SES	SORS	PLAT NO	1
6			Transferration of	1	1
			1982	1099.19	ł

1982 1099.19 2522 LOT 8 BLK 4 EXCEPT E 20 FT THE WARTROUS ADDITION 1982 1226.5 2523 E 12.5 FT OF LOT 35 & W 25 FT OF LOT 36 SUBDIVISION OF LOT 102 COIT & CUR-TIS PARTITION PLAT

2524 E 35 FT OF N 81 FT OF LOT 5 OUIMBY ADDITION BEING A SUBDIVISION OF LOT 101 COIT & CURTIS PARTITION PLAT 1982 632.40 2525 W 25 FT OF S 80 FT OF LOT 10 OUIMBY ADDITION

BEING A SUBDIVISION OF LOT 101 COIT & CURTIS PARTITION PLAT 1982 363.64 2526 N 96 FT OF LOT 12 QUIMBY ADDITION

BEING A SUBDIVISION OF LOT 101 **COIT & CURTIS PARTITION PLAT** 1982 1099.19

Ness due to the second due to

Totals of Taxes, Interest and

6

CITY OF GRAND RAPIDS TOWN 7 NORTH RANGE 11 WEST

2527 PART OF LOTS 12 & 13 COM 9 T S OF NW COR SD LOT 12 TH S 42.44 T E 100 FT N 42.53 FT TO A PT 96 FT S OF NE COR SD LOT 13 TH W 100 FT O BE(QUIMBY ADDITION

BEING A SUBDIVISION OF LOT 101 COIT & CURTIS PARTITION PLAT 1982 993.10 2528 \$ 1/2 OF LOT 33 UIMBY ADDITION

BEING A SUBDIVISION OF LOT 101 COIT & CURTIS PARTITION PLAT 1982 766.79 2529 E 25 FT OF N 80 FT OF LOT 31 QUIMBY ADDITION BEING A SUBDIVISION OF LOT 101 COIT & CURTIS PARTITION PLAT 1982 370.71 2530 S 44 FT OF N 88 FT OF LOT 26 DUIMBY ADDITION

EING A SUBDIVISION OF LOT 101 COIT & CURTIS PARTITION PLAT 1982 773.85 2531 S 38 FT OF N 77 FT OF LOTS 24 QUIMBY ADDITION BEING A SUBDIVISION OF LOT 101

COIT & CURTIS PARTITION PLAT 1982 865.82 2532 LOT 17 BLK 1 IAMES W BROWN S SUBDIVISION OF A PT OF W 1/2 OF SW 1/4 OF SEC 18 T 7 N R 11 W

1982 476.82 2533 LOT 16 BLK 1 JAMES W BROWN S SUBDIVISION OF A PT OF W 1/2 OF SW 1/4 OF SEC 18T7NR11W

2534 W 1/2 OF LOT 36 BLK 1 ALSO PART OF E 1/2 OF LOT 36 BLK 1 COM AT NW COR OF SD E 1/2 OF LOT 36 TH S ALONG W LINE OF E 1/2 OF S LOT 18.03 FT TH E 1.10 FT M/L TO W INE OF A CONCRETE BLOCK GAR AGE WALL TH N 18.03 FT ALONG SE GARAGE WALL TO N LINE OF SD LOT 'H W ALONG N LINE OF SD LOT 1.10 T M/L TO BEG JAMES W BROWN S SUBDIVISION

OF A PART OF W 1/2 OF SW 1/4 OF SEC 18 1982 795.07 2535 W 1/2 OF LOT 12 DR H G SAUNDERS ADDITION

1982 611.19 STEINMANN S ASSESSOR S PLAT NO

OF PART OF BLOCKS 4 & 7 OF A L SKINNER S ADDITION 2537 W 13.35 FT OF LOT 2 BLK 3 & E 26.65 FT OF LOT 3 BLK 3

A L SKINNER S ADDITION 1982 879.94 2538 LOTS 8 & 9 BARNARD & WESSELIUS SUBDIVI-SION

1982 77.21 2539 LOTS 7, 10, 11 & 12 **BARNARD & WESSELIUS SUB** ALSO ALL THAT PART OF LOT 1 BLK 8 A L SKINNER ADD LYING N LY OF N Y LINE OF LAFAYETTE AVE ALSO ALL THAT PART OF LOTS 2 & 3 BLK 10 A L SKINNER S ADD LYING N LY OF N LY LINE OF LAFAYETTE AVE & W LY OF W LY LINE OF FERN AVE EXTENDED SLYTONLYLINEOFLAFAYETTEAVE

2540 LOT 14 BARNARD & WESSELIUS SUBDIVI-SION

2541 E 72.1 FT OF LOT 1 BLK 15 A L SKINNERS ADDITION 1982 3284.67 2542 LOT 20 BRIGGS SUBDIVISION OF PART OF BLOCK 13

A L SKINNER S ADDITION 1982 738.49 2543 LOT 21 BRIGGS SUBDIVISION OF PART OF BLOCK 13

A L SKINNER S ADDITION 1982 632.40 2544 PART OF LOT 18 BLK 13 COM AT SE COR SD LOT TH N 115 FT W 16.5 FT S 40 FT W 13.5 FT TH S LY TO S 1982 32.53 LINE SD LOT TO A PT WHICH IS 30.5 T W OF BEG TH E 30.5 FT TO BEG A L SKINNER S ADDITION

1982 455.59 2545 LOT 26 BLK 13 A L SKINNER S ADDITION

1982 483.88 2546 LOT 51 BLK 2 AMES W BROWN S SUBDIVISION OF A PT OF W 1/2 OF SW 1/4 OF SEC 18 T 7 N R 11 W

1982 780.94 2547 W 40 FT OF LOT 29 BROVE STREET SUBDIVISION OF COIT & CURTIS PARTITION PLAT 1982 611.19

2548 PART OF LOTS 9 & 10 BEING 35 TNLY&SLYBY 100 FTELY&WLY RONTING ON W LY LINE PLAINFIELD AVE AT RT ANGLES THEREWITH THE NE COR BEING 212 FT SW LY FROM SW COR PLAINFIELD AVE & GROVE ST GROVE ST SUBDIVISION **OF COIT & CURTIS PARTITION PLAT**

1982 681.62 2549 LOT 8 BLK 5 EXCEPT E 40 FT HOGEBOOM S SECOND ADDITION 1982 1120.41 2550 W 38 FT OF LOT 4 BLK 4 HOGEBOOM S SECOND ADDITION

1982 922.38 2551 LOT 2 BLK 4 HOGEBOOM S SECOND ADDITION 1982 993.10

2552 LOT 9 BLK 4 HOGEBOOM S SECOND ADDITION 1982 370.71 2553 LOT 12 BLK 4 HOGEBOOM S SECOND ADDITION

1982 292.9 2554 S 16 2/3 FT OF LOT 13 BLK 4 & N 16 2/3 FT OF LOT 16 BLK 4 HOGEBOOM S SECOND ADDITION 1982 625.3 2555 N 47 FT OF LOT 13 BLK 3 & S

10 FT OF LOT 10 BLK 3 HOGEBOOM S ADDITION 2556 LOT 14 BLK 3 & S 3 FT OF LOT 13 BLK 3 HOGEBOOM S ADDITION

1982 1127.50 2557 S 20 FT OF LOT 18 BLK 3 & N 40 FT OF LOTS 23 & 24 BLK 3 HOGEBOOM S ADDITION 1982 887.03 2558 S 20 FT OF W 122 FT OF LOT 10 BLK 2 & N 15 FT OF W 122 FT OF LOT 13 BLK 2 HOGEBOOM S ADDITION 1982 738.49 2559 N 47 FT OF LOT 1 BLK 2 HOOGEBOOM S ADDITION 2560 LOT 12 BLK 2 1982 653.61 HOGEBOOM S ADDITION 2561 N 30 FT OF E 124 FT OF LOT 15

HOGEBOOM S ADDITION 2562 N 30 FT OF S 40 FT OF E 124 FT OF LOT 16 BLK 2 HOGEBOOM S ADDITION

Sale No. Deacription Charges Due Sec. or Bill Acres tor Charges Due in Said Years Dollars Cents Dollars Cents Totals of Taxes,

> **CITY OF GRAND RAPIDS TOWN 7 NORTH RANGE 11**

2563 E 57 FT OF N 60 FT OF LOT 20 HOGEBOOM S ADDITION

1982 858,73 2564 LOT 2 BLK 1 EX E 4 FT OF N 71 T THEREOF ALSO EX COM AT NW COR SD LOT THE ALONG N LINE OF D LOT 4.34 FT TH SLY 60 FT TO A PT 3.15 FT E OF W LINE SD LOT TH W 3.15 FT TO WLY LINE SD LOT TH N TO BEG HOGEBOOMS ADDITION

2565 S 40 FT OF N 80 FT OF LOTS 23 & 24 BLK 1 HOGEBOOM S ADDITION 1982 929,43

2566 S 1/2 OF LOT 12 BLK 1 & N 22 FT OF LOT 15 BLK 1 HOGEBOOM S ADDITION 1982 462.64 2567 LOT 383 TEINMANN S ASSESSOR S PLAT NO OF PART OF LOTS 97 & 98 OF COIT & CURTIS PARTITION PLAT 1982 604.10 2568 LOT 384 STEINMANN S ASSESSOR S PLAT NO OF PART OF LOTS 97 & 98 OF COIT & CURTIS PARTITION PLAT 1982 307.05

569 LOT 403 STEINMANN S ASSESSOR S PLAT NO OF PART OF LOTS 97 & 98 OF COIT & CURTIS PARTITION PLAT 1982 1474.04 2570 E 44 FT OF LOT 20 GEORGE LAMPARTER S SUBDIVISION 1982 1014.31 2571 S 132 FT OF LOT 23 GEORGE LAMPARTER S SUBDIVISION LSO LOT 440 STEINMANN S ASSES-SORS PLAT NO 15 1982 681.91 GEORGE LAMPARTERS SUBDIVISION 1982 943.61

2573 LOT 7 GEORGE LAMPARTER S SUBDIVISION 1982 824.08 2574 W 1/2 OF-LOT 6 GEORGE LAMPARTER S SUBDIVISION 1982 498.01

2575 E 1/2 OF LOT 6 GEORGE LAMPARTER'S SUBDIVISION 1982 59.51 2576 LOT 407 STEINMANN S ASSESSOR S PLAT NO

OF PART OF LOTS 97 & 98 OF COIT & CURTIS PARTITION PLAT 1982 731.40 2577 LOT 408 & THAT PART OF LOT

409 DESCRIBED AS COM ON N LINE OF SD LOT 409, 77 FTE OF E LINE OF PLAINFIELD AVE TH S 2 FT 8 INCHES TH E TO A PT ON E LINE OF LOT 409 100 FT E OF E LINE OF PLAINFIELD AVE TH NE LY TO NE COR OF SD LC 409 TH W ALONG SD N LINE 23 FT TO STEINMANN S ASSESSOR S PLAT NO 14 OF PART OF LOTS 97 & 98 OF COIT & CURTIS PARTITION PLAT

1982 200.97 2578 LOT 411 STEINMANN S ASSESSOR S PLAT NO OF LOTS 4, 5 & 6 BLOCK 32 STEWART OF PART OF LOTS 97 & 98 OF COIT & CURTIS PARTITION PLAT 1982 787.98 2579 LOT 421 STEINMANN S ASSESSOR S PLAT NO

OF PART OF LOTS 97 & 98 OF COIT & CURTIS PARTITION PLAT 1982 516.94 2580 E 74 FT OF LOT 52

SKINNER & PROVIN S SUBDIVISION OF BLOCK 1 STEWART & IVES ADDI-1982 653.61

STEINMANN S ASSESSOR S PLAT NO OF BLOCK 15 & PART OF BLOCKS 2.

16& 18 OF STEWART & IVES ADDITION 1982 1325.55 2582 E 14.5 FT OF LOT 7 & W 15.5 FT OF LOT 8 BLK 1

PAGE S SUBDIVISION OF BLKS 16& 17 STEWART & IVES ADD 1982 696.06 2583 LOT 10 BLK 1

PAGE S SUBDIVISION OF BLKS 16 & 17 STEWART & IVES ADD 1982 604.10 2584 N 1/2 OF LOTS 11 & 12 BLK 1 PAGE S SUBDIVISION

OF BLKS 16 & 17 STEWART & IVES AD-DITION 1982 724.34

2585 LOT 20 BLK 1 PAGE S SUBDIVISION OF BLKS 16& 17 STEWART & IVES ADD 1982 660.70

2586 LOT 18 BLK 1 PAGE S SUBDIVISION OF BLKS 16 & 17 STEWART & IVES ADD 1982 660.70 2587 LOT 17 BLK 1

PAGE S SUBDIVISION OF BLKS 16& 17 STEWART & IVES ADD 2588 LOT 267 & S 13.5 FT OF E 40 FT

OF LOT 249 ALSO S 14.5 FT OF W 19 FT OF LOT 250 STEINMANN S ASSESSOR S PLAT NO

DF BLOCK 15 & PART OF BLOCKS 2. 16& 18 OF STEWART & IVES ADDITION 1982 936.53 2589 LOT 256 STEINMANN S ASSES-SOR S PLAT NO 10 OF BLOCK 15 & PART OF BLOCKS 2.

16& 18 OF STEWART & IVES ADDITION 1049.70 2590 LOT 25 BLK 1 & W 4 FT OF N 70 FT OF LOT 26 BLK 1 EXCEPT S 24.84 FT OF SD LOT 25 PAGE S SUBDIVISION

OF BLOCKS 16 & 17 STEWART & IVES ADDITION 1982 887.03 2591 LOT 278 STEINMANN S ASSESSOR S PLAT NO BLOCK 15 & PART OF BLOCKS 2. 6& 18 OF STEWART & IVES ADDITION 1982 604.10 2592 LOT 277

STEINMANN S ASSESSOR S PLAT NO OF BLOCK 15 & PART OF BLOCKS 2. 16& 18 OF STEWART & IVES ADDITION 1982 929.43 2593 LOT 300 STEINMANN S ASSESSOR S PLAT NO OF BLOCK 15 & PART OF BLOCKS 2. 16& 18 OF STEWART & IVES ADDITION 1982 688.98 2594 LOT 17

C R VANDERPOOL ADDITION 1982 147.09 2595 LOT 11 C R VANDERPOOL ADDITION 1982 554.61

596 LOT 5 C R VANDERPOOL ADDITION 1982 837.52 W C BRADFORD S ADDITION

2597 LOT 1 & E 2 FT OF LOT 2 C R VANDERPOOL ADDITION 2638 S 40 FT OF LOT 21 BLK 6 FT FOR STREET C R VANDERPOOL ADDITION CONTRACT CONTRACTOR CONTRACTOR OF CO

CITY OF GRAND RAPIDS TOWN 7 NORTH RANGE 11 WEST

Totals of Taxes,

Interest and

Charges Due in Said Years

2598 LOT 349 STEINMANN S ASSESSOR S PLAT NO

2599 W 12 FT OF LOT 9 BLK 2 & E 25 FT OF LOT 8 BLK 2 PAGE S SUBDIVISION OF BLOCKS 16 & 17 STEWART & IVES ADDITION 1982 773.85

2600 LOT 42 BLK 2 PAGE S SUBDIVISION OF BLKS 16& 17 STEWART & IVES ADD 1982 703.12 2601 N 47.37 FT OF LOTS 37 & 38 BLK

2 EXCEPT W 6 FT OF SD LOT 38 PAGE S SUBDIVISION OF BLOCKS 16 & 17 STEWART & IVES ADDITION 1982 894.10

2602 LOT 319 STEINMANN S ASSESSOR S PLAT NO OF BLOCK 15 & PART OF BLOCKS 2 16& 18 OF STEWART & IVES ADDITION 1982 922.38 2603 LOT 309

STEINMANN S ASSESSOR S PLAT NO OF BLOCK 15 & PART OF BLOCKS 2 16& 18 OF STEWART& IVES ADDITION 1982 929.43 2604 W 1/2 OF LOTS 19 & 20

MUELLER& OESTERLE SUBDIVISION OF PART OF BLOCK 18 STEWART & IVES ADDITION

FORD S SUBDIVISION OF LOTS 4, 5 & 6 BLOCK 32 STEWART & IVES ADDITION 2606 LOT 26

FORD S SUBDIVISION OF LOTS 4, 5 & 6 BLOCK 32 STEWART & IVES ADDITION UND 1/2 INT IN S 1/2 OF W 150* FT OF LOT 449

STEINMANN'S ASSESSOR'S PLAT NO.16 2608 W 76 FT OF N 85 FT OF LOT 1 **BLK 32** STEWART & IVES ADDITION

1982 986.03 FITCH S SUBDIVISION OF LOTS 4, 5 & 6 BLOCK 32 STEWART

& IVES ADDITION 1982 646.56 PART OF LOTS 20 & 21 BLK 31 COM ON E LINE COLLEGE AVE 90 FT S OF S LINE CURTIS ST TH E 108 FT

45 FT W 108 FT TH N 45 FT TO BEG STEWART & IVES ADDITION 1982 391.81 CHRIST S SUBD N

OF E 2/3 BLK 31 STEWART & IVES AD-DITION 2612 W 1/2 OF S 100 FT OF LOT 13 FORD S SUBDIVISION OF LOTS 4, 5 &

6 BLOCK 32 STEWART & IVES ADDI-1982 646.56 2613 E 1/2 OF S 100 FT OF LOT 13 FORD S SUBDIVISION

& IVES ADDITION 1982 597.03 2614 S 88.5 FT OF LOT 1 CHRIST S SUBD N OF E 2/3 BLK 31 STEWART & IVES AD-

DITION

1982 12.27 2615 W 19 FT OF LOT 6 BLK 33 & E 26 FT OF LOT 7 BLK 33 STEWART & IVES ADDITION

1982 502.38 2616 W 32 FT OF LOT 2 BLK 33 & E 18 FT OF LOT 3 BLK 33 STEWART & **IVES ADDITION** 1982 269.68 2617 W 49 FT OF LOT 13 BLK 33

STEWART & IVES ADDITION 1982 1184.06 BUTHADDITION 1982 1021.40 2619 LOT 456 EX S 117.75 FT OF W 3 FT & EX E 3 FT

TEINMANN'S ASSESSORS PLAT NO.17 1982 321.21

2620 LOT 16 **BUTHADDITION** 1982 1169.92 2621 LOT 64 O W PETTIT ADDITION

1982 18.46 2622 LOTS 7 & 8 BLK 4 & S 1/2 OF VACATED ALLEY ADJ SD LOT 7 OI THE N EXCEPT PART OF SD S 1/2 O VACATED ALLEY COM ON W LINE O PLAINFIELD AVE AT NE COR OF S 1/2 OF SD VACATED ALLEY TH SW I ALONG SD AVE LINE 7.17 FT TH NV LY AT RT ANGLES TO SD AVE LINE 1.2 FT TH NE LY PAR WITH SD AVE LINE 0.15 FT TO A PT 6.15 FT S OF N LINE OF S 1/2 OF SD VACATED ALLEY T W LY TO A PT 7.83 FT S OF NW COP OF S 1/2 OF SD VACATED ALLEY 1 NALONG E LINE OF TAYLOR AVE 7.83 T TO NW COR OF S 1/2 OF SD VAC ATED ALLEY THE LY 115.32 FT TO BEG LONG S ADDITION 1982 2322.7 2623 W 21 FT OF LOT 15 BLK 17 ALSO E 1/2 OF VACATED HOLCOMB ST ADJ

D LOT 15 ON THE W TANNER TAYLOR S ADDITION 1982 844.59 2624 LOT 47 PERKINS ADDITION 1982 865.82 2625 LOT 45 PERKINS ADDITION 1982 363.64 2626 LOT 25 PERKINS ADDITION 1982 858.73 627 LOT 3 PERKINS ALUITION 1982 802.15 2628 LOT 30 PERKINS ADDITION 1982 802.15

2629 LOT 12 BLK 2 W C BRADFORD S ADDITION 1982 632.40 2630 W 48.6 FT OF LOT 22 BLK 2 W C BRADFORD S ADDITION 2631 LOT 9 BLK 1 EXCEPT COM AT NE COR OF SD LOT TH S 1.37 FT TH W LY 20.45 FT TO A PT WHICH IS 1.67

FT S OF N LINE OF SD LOT TH N 1.67 FT TH E TO BEG W C BRADFORD S ADDITION 1982 724.34 2632 LOT 13 BLK 1 W C BRADFORD S ADDITION 1982 660.70 2633 LOT 17 BLK 1 W C BRADFORD S ADDITION

1982 887.03 2634 LOT 10 BLK 1 W C BRADFORD S ADDITION 1982 554.61 2635 S 38 FT OF LOT 15 & N 23 FT OF LOT 18 BLK 6

W C BRADFORD S ADDITION 1982 688.98 2636 S 45 FT OF E 46 FT OF LOT 22 & N35 FTOF E 46 FTOF LOT 23 BLK 6 W C BRADFORD S ADDITION 1982 337.22 2637 LOT 4 BLK 6

CITY OF GRAND RAPIDS TOWN 7 NORTH RANGE 11 WEST W C BRADFORD S ADDITION 1982 816.28 2639 LOT 1 BLK 7 W C BRADFORD S ADDITION 1982 469.73 2640 LOT 2 BLK 7 W C BRADFORD S ADDITION 1982 413.46 2641 LOT 7 BLK 7 W C BRADFORD S ADDITION 1982 356.58 2642 LOT 25 BLK 9 W C BRADFORD S ADDITION 2643 E 14 FT OF LOT 7 BLK 1 & W 26 FT OF LOT 9 BLK 1 DREW & BROWN S ADDITION 1982 674.85 2644 LOT 16 EARLE S SUBDIVISION OF EAST 1/2 & EAST 33 FT OF WEST 1/2 OF BLK 2 DREW & BROWN S ADDI-1982 2645 LOT 8 BLK 5 DREW & BROWN S ADDITION 2646 W 50 FT OF LOT 9 BLK 7 455.59 DREW & BROWN S ADDITION 1982 80.73 E 33 FT OF LOT 11 BLK 7 ALSO ALL OF LOT 13 BLK 7 DREW & BROWNS ADDITION 1982 129.00 2648 LOT 555 TEINMANN S ASSESSOR S PLAT NO OF PART OF BLK 4 OF DREW & BROWN S ADDITION 667.77 2649 LOT 549 & E 20 FT OF LOT 550 STEINMANN S ASSESSOR S PLAT NO 21 OF PART OF BLK 4 OF DREW & ROWN S ADDITION 1982 742.38 2650 LOT 559 STEINMANN S ASSESSOR S PLAT NO OF PART OF THE NE 1/4 OF THE NE 1/4 SEC 19 T7N R11W 1982 780.94 2651 LOT 2 IDENS ADDITION 2652 LOT 18 1982 1981 IDENS ADDITION 1982 TOTAL 101.96 192.75 2653 LOT 19 1981 303.95 1982 582.89 TOTAL IDEN S ADDITION 886.84 2654 LOT 6 BOUCHARD ADDITION 1982 17.88 2655 N 1/2 OF LOTS 1 & 3 BLK 10 DREW & BROWN S ADDITION 1982 2656 E 6 FT OF LOT 7 EX S 15 FT ALSO LOT 9 EX S 15 FT ALSO W 17 FT OF LOT 11 BLK 10. **DREW & BROWNS ADDITION** 1982 264.63 2657 LOT 43 GILBERT, HOPSON & GRIFFITH SUB-DIVISION OF BLK 8 DREW & BROWN S ADD 1982 427.30 2658 PART OF BLK 6 COM ON S LINE SHIRLEY ST 150 FT W OF NE COR SD BLK TH W 50 FT S TO N LINE OF ALLEY E 50 FT N TO BEG DREW & BROWNS ADDITION 1982 1007.25 2659 LOT 22 W C HOPSON ADDITION 1982 837.52 2660 LOT 14 **GLASS & KOSTER ADDITION** 1982 144.37 2661 LOT 13 **GLASS & KOSTER ADDITION** 1982 140.84 2662 LOT 7 BLK 16 DEXTERFRACTION 1982 444.06

Totals of Taxes,

2681 LOT 3

2684 LOT 41

2685 LOT 43

2686 LOT 726

2687 LOT 7 BLK 4

COIT & CO S ADD

TION PLAT

TON PLAT

TION PLAT

2694 LOT 45

TION PLAT

TION PLAT

2696 LOT 63

TION PLAT

TION PLAT

TION PLAT

2700 LOT 21

2701 LOT 127

2702 LOT 125

2703 LOT 132

T OF LOT 9 BLK 2

FT OF LOT 8 BLK 2

LINE TO BEG

FT OF LOT 7 BLK 1

2719 LOT 1 BLK 2

DIVISION

DIVISION

DIVISION

2697 LOT 72

2695 LOT 67

2693 LOT 53

Interest and

Charges Due In Said Years

2663 E 45 FT OF LOT 10 BLK 1 & E 45 T OF S 6 FT OF LOT 7 BLK 1 DEXTERFRACTION 1982 618.24 2664 LOT 699 TEINMANN S ASSESSOR S PLAT NO F BLKS 18, 19, 20 & PART OF BLK 21 OF DEXTER FRACTION 2665 LOT 3 BLK 15 EXC N 8 FT OF W **50 FT THEREOF** DEXTER FRACTION 1982 830.43 2666 LOT 708 TEINMANN S ASSESSOR S PLAT NO OF BLKS 18, 19, 20 & PART OF BLK 21 OF DEXTER FRACTION

1982 964.82 2667 LOT 709 STEINMANN S ASSESSOR S PLAT NO OF BLKS 18, 19, 20 & PART OF BLK 21 OF DEXTER FRACTION

1982 1014.31 2668 LOT 710 STEINMANN S ASSESSOR S PLAT NO OF BLKS 18, 19, 20 & PART OF BLK 21

OF DEXTER FRACTION 1982 1332.59 2669 LOT 711 STEINMANN S ASSESSOR S PLAT NO

OF BLKS 18, 19, 20 & PART OF BLK 21 OF DEXTER FRACTION 1982 395.48 2670 LOT 12 BLK 14 & N 1/2 OF LOT 13 BLK 14

DEXTERFRACTION 1982 1290.16 2671 LOT 16 BLK 14 & S 1/2 OF LOT 13 BLK 14 DEXTERFRACTION 1982 256.20 2672 W 36 FT OF LOT 19 BLK 14 DEXTERFRACTION 1982 589.98 2673 E 150 FT OF LOT 7 BLK 3 DEXTER FRACTION 1982 1077.98 2674 PART OF LOT 13 COM 84 FT W OF NE COR OF SD LOT TH S 30 FT W 3.5 FT S 31.1 FT W 38.5 FT TO ALLEY N 60.84 FT E 42 FT TO BEG MOH-RHARD S SUBDIVISION OF PART OF OTS 59 & 60 COIT & CURTIS PARTI-

TION PLAT 1982 462.64 2675 LOT 20 MOHRHARD S SUBDIVISION OF PART OF LOTS 59 & 60 COIT & CUR-

TIS PARTITION PLAT 1982 724.34 2676 N 29 FT OF LOT 31 MOHRHARD S SECOND SUBDIVISION OF PART OF LOTS 59 & 60 COIT & CUR-

TIS PARTITION PLAT 2677 N 25 FT OF S 70 FT OF LOT 1 & N 10 FT OF S 70 FT OF W 10 FT OF LOT 2 CORBITT S FRACTION OF PART OF BLK 11 COIT & CO S AD-

DITION 1982 370.71 2678 W 56.5 FT OF LOT 37 & N 10 FT OF W 56.5 FT OF LOT 38 MOHRHARD S SECOND SUBDIVISION OF PART OF LOTS 59 & 60 COIT & CUR-TIS PARTITION PLAT

2679 THAT PART OF LOT 59 LYING E

OF GRAND TRUNK R R CO S LAND EX-

CEPT S 213.4 FT ALSO EXCEPT E 33

1982

or parcel of the Sale No. Descriptio or Parcel Sec. or Bil Acres Years for Which Delingue Totals of Taxes, Totals of Taxes, Interest and Interest and Charges Due in Said Years Charges Due in Said Years **Dollars** Cents CITY OF GRAND RAPIDS CITY OF GRAND RAPIDS **CITY OF GRAND RAPIDS** TOWN 7 NORTH RANGE 11 WEST TOWN 7 NORTH RANGE 11 **TOWN 7 NORTH RANGE 11 WEST** OF THAT PART OF LOT 43 COIT & CUR DESC AS - COM ON N LINE OF SD SE 2680 LOT 28 & N 10 FT OF LOT 27 TIS PARTITION PLAT WHICH LAYS 225 FT W OF NE COR OF SD SEC 1 SWEETS SUBDIVISION 1982 738.49 SOUTH OF THE DETROIT & MIL-PT OF BEG TH N 90D W 356 FT TH WAUKEE RAILROAD 0D 49M E 389.80 FT TH S 84D 15M WILMARTH & BEVIER SUBDIVISION 1981 124.73 357.3 FT TH N 0D 49M W 416.2 FT TC 1982 TOTAL OF BLK 12 COIT & CO S ADDITION 116.09 PLACE OF BEG EXC THAT PART USED 1982 923.11 FOR ST RT-OF-WAY 2682 N 25 FT OF LOT 15 WILMARTH & BEVIER SUBDIVISION 1982 624.80 2.97 A 2723 PART OF LOT 1 BLK 1 COM AT 2764 PART OF LOTS 23 & 24 COM ON OF BLK 12 COIT & CO S ADDITION SW COR OF SD LOT TH N ALONG W N LINE OF SD LOT 24, 30.5 FT W O 1982 448.52 LINE OF SD LOT 36.16 FT TH E LY TO NE COR OF SD LOT 24 TH S PAR T 2683 S 40 FT OF LOT 14 A PT ON E LINE OF SD LOT WHICH I & 30.5 FT W OF E LINE OF SD LOT 24 CORBIT S & CO ADDITION 37.25 FT N OF SE COR OF SD LOT TH TO A PT OF INTERSECTION WITH A S 37.25 FT TO SE COR OF SD LOT TH 1982 18.61 LINE DESC AS FOLLOWS COM AT A W 60 FT TO BEG PT 131.98 FT N OF S LINE OF SD LO SWEETS SUBDIVISION 1982 837.52 WESTON DUDLEY & SOULE S SUB-24 & 177.65 FT W OF W LINE O DIVISION HOLMDENE AVE TH SW LY TO A P SWEETS SUBDIVISION 1982 1254.80 OF THAT PART OF LOT 43 COIT & CUR-ON W LINE OF SD LOT 23, 34.4 FT M IS PARTITION PLAT WHICH LAYS FROM SW COR OF SD LOT 23 AS ORIG STEINMANN S ASSESSOR S PLAT NO SOUTH OF THE DETROIT & MIL-INALLY PLATTED TH SW LY ALONG SD WAUKEE RAILROAD DESC LINE 108.62 FT TO A PT WHICH OF BLKS 18, 19, 20 & PART OF BLK 21 1981 IS 2.58 FT N ALONG W LINE OF SD LOT 1982 858.73 TOTAL OF DEXTER FRACTION 3 AS ORIGINALLY PLATTED FROM 1982 1356.57 HE E LY LINE OF WALLINWOOD AVE 1399.60 AS NOW LOCATED TH N TO NW COP DEXTERFRACTION 1982 1240.67 2724 W 100 FT OF LOT 22 OF SD LOT 23 AS ORIGINALLY PLAT 2688 N 1/2 OF LOT 5 BLK 6 COIT & CO S ADDITION **BISSELL & HARLAN S ADDITON** ED THE ALONG N LINES OF SD LOTS 1982 340.66 23 & 24 TO BEG ALSO ALL OF VAC 1982 476.82 2725 E 42 FT OF LOT 22 PORTION OF WALLINWOOD AVE ADJ 2689 E 85 FT OF LOT 1 **BISSELL & HARLAN S ADDITION** SD LOT 23 ON THE W EXC N 7 FT OF WM H DE CAMP S SUBDIVISION 1982 47.13 NTIRE PARCEL FOR HWY OF BLK 7 COIT & CO S ADD 2726 S 1/2 OF LOT 41 LYNNWOOD PLAT 1982 231.88 1982 872.88 **BISSELL & HARLAN S ADDITION** 2765 LOT 13 2690 S 42 FT OF LOT 14 1982 420.21 YNNWOOD PLAT 1982 2032.8 KNAPP & COSSUBDIVISION OF BLK 1 2727 LOT 40 766 S 125 FT OF LOTS 15 & 16 & S BISSELL & HARLAN S ADDITION 25 FT OF W 1/2 OF LOT 17 ALSO N 32 1982 901.15 1982 114.05 FT OF LOTS 27 & 28 & N 32 FT OF W 2691 S 33 FT OF LOT 8 2728 E 17 FT OF LOT 3 & W 16 FT OF 1/2 OF LOT 26 **BISSELL & SON S SUBDIVISION** LONSDALE ACRES 1982 2683.50 OF PART OF COIT & CURTIS PARTI-**BISSELL & HARLAN S ADDITION** 767 S 66 FT OF W 170 FT OF THAT 1982 526.31 PART OF N 4 ACRES OF SW 1/4 OF NE 16.23 1982 2729 N 1/2 OF LOT 50 1/4 OF NW 1/4 OF 2692 LOT 10 & S 13 FT OF LOT 9 **BISSELL & HARLAN S ADDITION** SEC 28 T7N R11W BISSELL & SON & SUBDIVISION 1982 476.82 LYING E OF E LINE OF PLYMOUTH 2730 S 1/2 OF LOT 50 OF PART OF COIT & CURTIS PARTI-ROAD BISSELL & HARLAN S ADDITION 1982 1074.81 1982 1352.02 1982 462.64 2768 LOT 8 & E 20 FT OF LOT 7 2731 LOT 74 HAROLD A. ROZEMA PLAT BISSELL & SON S SUBDIVISION OF PART OF COIT & CURTIS PARTI-**BISSELL & HARLAN S ADDITION** 1982 304.01 1982 731.40 2769 LOT 96 2732 W 45 FT OF LOT 12 FULTON PARK ADDITION **BISSELL & HARLAN S ADDITION** 1982 611.19 1982 1056.77 2770 PART OF NW 1/4 OF **BISSELL & SON S SUB- DIVISION** 2733 E 9 FT OF LOT 12 ALSO W 14 SEC 28 T7N R11W OF PART OF COIT & CURTIS PARTI-FT OF LOT 13 COM ON E LINE ALTEN AVE 197 FT N BISSELL & HARLANS ADD OF N LINE FULTON ST TH N 50 FT I 1982 759.71 1982 604.10 27.87 FT S 50 FT TH W 127.87 FT TO 2734 LOT 584 BISSELL & SON S SUBDIVISION STEINMANN S ASSESSOR S PLAT NO OF PART OF COIT & CURTIS PARTI-2771 LOTS 44 & 45 ALSO S 28 FT OF OF PART OF BLK 6 OF STEWART S 1982 936.53 ADDITION FULTON PARK ADDITION 1982 1424.55 1982 1495.25 **BISSELL & SON S SUBDIVISION** 2735 LOT 15 2772 LOT 60 OF PART OF COIT & CURTIS PARTI-**GOLDBROOK SUBDIVISION** FULTON PARK ADDITION OF NORTH HALF OF BLK 8 STEWART 1982 1169.92 1982 830.43 S ADDITION 1982 70.13 FULTON PARK ADDITION **BISSELL & SON S SUBDIVISION** 2736 LOT 14 1982 179.75 OF PART OF COIT & CURTIS PARTI-COLDBROOK SUBDIVISION 2774 LOT 24 OF NORTH HALF OF BLK & STEWART FULTON PARK ADDITION 1982 538.40 S ADDITION 1982 179.75 2698 LOT 76 BISSELL & SON S SUBDIVISION 1982 70.13 2775 LOT 39 2737 LOT 13 MAYFAIR PLAT 1982 802.15 OF PART OF COIT & CURTIS PARTI- COLDBROOK SUBDIVISION 2776 LOT 124 OF NORTH HALF OF BLK 8 STEWART LONSDALE ACRES 1982 24.71 1982 101.96 S ADDITION 2777 LOT 125 1982 70.13 LONSDALE ACRES 1982 24.71 **BISSELL & SON S SUBDIVISION** 2738 LOT 4 & S 2 FT OF LOT 3 2778 LOT 2 OF PART OF COIT & CURTIS PARTI-SALVISBERG SUBDIVISION 1982 415 52 FULTONWOOD OF PART OF BLK 3 STEWART S ADDI-2779 S 108 FT OF N 250 FT OF LOTS 1982 724.34 TION 22, 23 & E 1/2 LOT 24 1982 1099.19 MERCER S LAKE VIEW PARK ADD BISSELLSHIGHLAND PARK ADDITION 2739 LOT 670 & W 20 FT OF LOT 671 1982 3136.14 STEINMANN S ASSESSOR S PLAT NO 1982 1042.62 2780 W 40 FT OF LOT 4 BLK 4 LARGE S CABLE ROAD ADDITION OF PART OF BLKS 2, 3 & 10 OF BISSELL & HARLAN S ADDITION STEWART S ADDITION 1982 894.10 2781 E 10 FT OF LOT 4 BLK 4 & W 30 1982 147.09 FT OF LOT 5 BLK 4 2740 LOTS 22 & 23 **BISSELL & HARLAN S ADDITION** LARGE S CABLE ROAD ADDITION EKHART S SUBDIVISION 1982 1191.15 1982 420.21 2782 E 38.66 FT OF LOT 7 BLK 4 OF EAST 1/2 OF BLK 1 STEWART S **BISSELL & HARLAN S ADDITION** ADDITION LARGE S CABLE ROAD ADDITION 1982 915.31 1982 964.83 2704 N 37.25 FT OF LOT 14 BLK 2 2741 LOT 35 & E 33.5 FT OF LOT 36 2783 N 31 1/4 FT OF LOTS 19 & 20 CLANCY SADDITION 1982 490.94 ALSO W 14.25 FT OF LOTS 33 & 34 BLK 4 2705 N 45 FT OF S 1/2 OF LOT 14 BLK BERGHAGE S SUBDIVISION LARGE S CABLE ROAD ADDITION **OF BLK 9 STEWART S ADDITION** 1982 731.40 CLANCY SADDITION 1982 1056.77 2784 \$40 FT OF LOTS 11 & 12 BLK2 1982 3525.15 2742 LOT 102 2706 S 30 FT OF LOT 1 BLK 2 LARGE S CABLE ROAD ADD N CLANCY SADDITION 1982 582.89 1982 469.73 BELMONT 1982 667.77 2707 N 50 FT OF LOT 3 BLK 2 2743 LOT 52 2785 LOT 20 BLK 2 CLANCY SADDITION 1982 724.34 1982 1375.04 BELMONT LARGE S CABLE ROAD ADDITION 2708 S 22 FT OF LOT 11 BLK 2 & N 2744 LOT 57 1982 145.17 17 FT OF LOT 10 BLK 2 1982 738.49 BELMONT 2786 LOT 16 BLK 2 CLANCY SADDITION 1982 787.98 2745 LOT 86 LARGE S CABLE ROAD ADDITION 2709 S 38 FT OF LOT 10 BLK 2 1982 659.43 BELMONT 1982 125.20 CLANCY SADDITION 1982 370.71 2748 LOT 71 2787 W 40 FT OF LOT 20 BLK 5 1982 568.73 2710 N 35 FT OF LOT 9 BLK 2 BELMONT LARGE S CABLE ROAD ADDITION 2747 LOT 70 LANCY SADDITION 1982 773.85 1982 121.94 1982 109.00 BELMONT 2711 N 20 FT OF LOT 8 BLK 2 & S 20 2788 LOT 20 BLK 3 2748 LOT 125 LARGE S CABLE ROAD ADDITION 1982 773.85 BELMONT CLANCY S ADDITION 1982 1982 809.22 2712 N 5 FT OF LOT 7 BLK 2 & S 35 2749 LOT 200 2789 LOT 19 BLK 3 1982 717.28 BELMONT LARGE S CABLE ROAD ADDITION 2750 LOT 269 CLANCY S ADDITION 1982 731.40 1982 1113.33 1982 512.17 2713 E 70 FT OF S 50 FT OF LOT 7 BELMONT 2790 S 1/2 OF N 1/2 OF LOTS 1 & 2 2751 N 99 FT OF LOT 18 CLANCY SADDITION 1979 45.83 PICKETT S ADDITION LARGE S CABLE ROAD ADDITION 1982 667.77 1980 475.74 1982 363.64 2752. LOT 16 & N 4 FT OF LOT 15 1981 2791 LOT 48 590.24 PICKETTSADDITION 1982 437.40 1982 618.24 JOHN D CASE ADDITION 1982 639.47 TOTAL 2753 LOT 56 WRIGHT S SUBDIVISION 1730.05 2792 LOT 45 OF PART OF STEWART S ADDITION 2714 N 83 FT OF LOT 7 BLK 3 CLANCY SADDITION 1982 52.42 JOHN D CASE ADDITION 1982 1247.73 1982 625.31 2715 PART OF LOT 17 COM AT NW COR LOT 17 TH S TO A PT 50 FT N OF 2754 LOT 48 2793 PART OF NE 1/4 OF NW 1/4 OF HARLEY PIERCE S SUBDIVISION SEC 29 T7N R11W S LINE SD LOT E 90 FT N TO N LY LINE OF BLK 13 STEWART S ADDITION COM ON N LINE OF LYON ST 250 FT OF SD LOT TH NW LY ALONG SD N LY 1982 126.71 W OF W LINE OF FULLER AVE TH W ALONG N LINE OF LYON ST 110.4 FT 2755 ALL THAT PART OF N 48 FT OF BRUNER S SUBDIVISION MORE OR LESS TO A PT WHICH IS LOT 3 BLK 1 LYING S OF A LINE DESC OF COIT & CURTIS PARTITION PLAT 261.9 FT E OF E LINE OF J F HANRA AS - COM 14.8 FT N ALONG W LINE OF 1982 38.72 HAN ADD TH N PAR WITH W LINE OF SD LOT FROM SW COR THEREOF TH 2716 N 42 FT OF LOT 20 BLK 1 FULLER AVE 243 FT TH E PAR WITH N ELY TO A PT ON E LINE OF SD LOT CLANCY SADDITION 1982 851.66 LINE OF LYON ST TO A PT WHICH IS WHICH IS 17.8 FT N FROM SE COR SD 2717 N 19 FT OF LOT 6 BLK 1 & S 17 250 FT W OF W LINE OF FULLER AVE OT & PT OF ENDING TH S 243 FT TO BEG ATWATER & CAPENS ADDITION CLANCY SADDITION 1982 443.49 1982 22.87 2756 LOT 1 BLK 2 ALSO THAT PART 1982 6297.65 2718 S 36 FT OF LOT 6 BLK 1 2794 LOT 11 BLK 1 LANCY SADDITION 1982 469.73 MC KEE S ADDITION F LOT 4 BLK 2 LYING S OF A LINE 1982 338.61 DESC AS-BEG AT A PT ON W LINE OF WESTON DUDLEY & SOULE S SUB-2795 LOT 1174 D LOT AT A PT 17.6 FT N FROM SW STEINMANN S ASSESSOR S PLAT NO OF THAT PART OF LOT 43 COIT & CUR-TIS PARTITION PLAT WHICH LAYS SOUTH OF THE DETROIT & MIL-COR OF SD LOT TH ELY TO A PT OF ENDING ON E LINE OF SD LOT WHICH 1982 455.59 S 17.8 FT N FROM SE COR OF SD LOT 2796 LOT 1204 TWATER & CAPEN'S ADDITION WAUKEE RAILROAD STEINMANN S ASSESSOR S PLAT NO 1982 1247.73 1981 122.23 1982 370.71 2757 LOT 817 1982 696.06 STEINMANN S ASSESSOR S PLAT NO 2797 LOT 1201 TOTAL STEINMANN S ASSESSOR S PLAT NO 492.94 OF BLKS 27 & 34 & PART OF BLK 35 42 2720 W 55 FT OF LOT 9 BLK 1 1982 487.42 OF STEWART S ADDITION WESTON DUDLEY & SOULE S SUB-1982 1077.98 2798 LOT 1211 STEINMANN S ASSESSOR S PLAT NO OF THAT PART OF LOT 43 COIT & CUR-1982 1311.38 STILESPLAT TIS PARTITION PLAT WHICH LAYS SOUTH OF THE DETROIT & MIL-42 1982 604.10 2759 THAT PART OF FOL DESC 2799 LOT 1245 YING NLY OF NLY LINE OF HWY 196 WAUKEE RAILROAD STEINMANN S ASSESSOR S PLAT NO N 200 FT OF W 1/2 E 1/2 SW 1/4 1982 717.28 SEC 21 0.45 A. 1982 306.86 42 2721 LOT 7 BLK 1 1982 554.61 2760 THAT PART OF SE 1/4 OF NW WESTON DUDLEY & SOULE S SUB-2800 E 1.2 OF LOT 1208 ALSO LOT 1/4 LYING ELY OF ELY RT-OF-WAY INE OF HWY I-96 EX N 350 FT OF S 1246 OF THAT PART OF LOT 43 COIT & CUR-STEINMANN'S ASSESSOR'S PLAT 882 FT OF E 514 FT OF NW 1/4 ALSO TIS PARTITION PLAT WHICH LAYS EX S 372 FT THEREOF NO.42 SOUTH OF THE DETROIT & MIL-SEC22 15.2 A. 1982 444.52 1982 561.70 WAUKEE RAILROAD 2801. LOT 1218 2761 SW1/4 SW1/4 NE1/4 1982 717.28 STEINMANN S ASSESSOR S PLAT NO SEC 22 T7N R11W 10 A. 2722 PART OF LOT 1 BLK 1 COM ON 1982 2644.60 1982 476.82 2762 THAT PART OF LOTS 21 & 22

Supplement To The Grand Valley Ledger - Wednesday, February 6, 13, 20, 1985 - Page 23

W LINE OF SD LOT 36.16 FT N OF SW COR OF SD LOT TH E LY TO A PT ON E LINE OF SD LOT WHICH IS 37.25 FT N OF SE COR OF SD LOT TH N 82.75 FT TO NE COR OF SD LOT TH W 60 FT

OF RAMP C OF HWY 1-96 PLEASANT RIDGE FARMS 1982 80.73 TO BEG WESTON DUDLEY & SOULE S SUBDIVISION 2763 THAT PART OF NW 1/4 NE 1/4 2803 LOT 1220 SEC 27 T7N R11W STEINMANN S AS

LYING ELY OF ELY RT-OF-WAY LINE

STEINMANN S ASSESSOR S PLAT NO

2802 LOT 1219

STEINMANN S ASSESSOR S PLAT NO

1982 597.03

Sale No. Description or parcel or parcel nerest and Charges Due in Said Years Deliver Dollars Cents	sale No. Sale No. Description or Parcel Sec. or Blk. Acres Years for Which Delinquent	Totals of Taxes, Interest and Charges Due in Said Years Dollars Cents	Safe No. Description or Parcel Sec. or Bik. Acres Years for Which Delinquent	Totals of Taxes, Interest and Charges Due in Said Years Dollars Cents	Sale No. Cescription or Parcel Sec. or Bik. Acres Years for Which Delinquent	Totals of Taxes, Interest and Charges Due In Said Years Dollars Cents	Sale No. Description or Parcel Sec. or Bik. Acres Years for Which Delinquent	Totals of Te Interest and Charges Du In Said Yea Dollars Cen
---	---	---	---	---	---	---	---	--

CITY OF GRAND RAPIDS TOWN 7 NORTH RANGE 11

1982 575.82 2804 LOT 1237 STEINMANN S ASSESSOR S PLAT NO 1982 688.98 2805 LOT 1254 STEINMANN S ASSESSOR S PLAT NO 744.49 TOTAL 829.63 2806 LOT 1265 STEINMANN S ASSESSOR S PLAT NO 2807 LOT 52 J F HANRAHAN ADDITION & W 6 FT OF LOTS 53 & 54 HOYT & MERRILL & NIM S ADDITION ADAMS ADDITION 1982 1381.05 2808 S 40 FT OF LOTS 15 & 16 HOYT & ADAMS ADDITION 1982 1184.06 2809 N 60 FT OF LOTS 25 & 26 HOYT & ADAMS ADDITION 1982 1650.88 2810 S 61 FT OF LOT 25 HOYT & ADAMS ADDITION 1982 101.96 2811 LOT 5 BLK 3 MC KEE & MORMAN S ADDITION 1982 773.85 2812 LOTS 33 & 34 DAVIDSONPLAT 1982 861.22 2813 LOT 20 BLK 2 MC KEE & MORMAN S ADDITION 1981 527.97 1982 653.61 TOTAL 1181.58 2814 N 1 2 OF LOTS 14 & 15 BLK 1 MC KEE & MORMAN S ADDITION 1982 922.38 2815 S 1 2 OF LOTS 14 & 15 BLK 1 MC KEE & MORMAN S ADDITION 1982 469.05 DAVIDSON PLAT 1982 1247.73 2817 LOT 1286 STEINMANN S ASSESSOR S PLAT NO OF PART OF BLKS 3 & 4 OF MC KEE & MORMAN S ADDITION 1982 547.54 2818 LOT 1293 STEINMANN S ASSESSOR S PLAT NO 1982 476.82 2819 LOT 1329 STEINMANN S ASSESSOR S PLAT NO 1982 285.84 2820 LOT 1318 STEINMANN S ASSESSOR S PLAT NO 1982 442.59 2821 LOT 1315 STEINMANN S ASSESSOR S PLAT NO 1982 43.42 2822 LOT 1322 STEINMANN S ASSESSOR S PLAT NO 2823 LOT 1313 STEINMANN S ASSESSOR S PLAT NO 2824 LOT 1333 STEINMANN S ASSESSOR S PLAT NO ALSO S 30 FT OF THAT PART OF LOT 40 HOYT & ADAMS ADD LYING W OF W LINE STORMZAND PLACE ALSO S 22 FT OF E 10 FT OF LOT 41 HOYT & ADAMS ADD 1982 630.33 325 LOT 1338 STEINMANN S ASSESSOR S PLAT NO 1982 372.76 2826 LOT 1339 STEINMANN S ASSESSOR S PLAT NO 2827 LOT 1357 1982 41.90 STEINMANN S ASSESSOR S PLAT NO 1982 316.40 2828 LOT 1355 STEINMANN S ASSESSOR S PLAT NO 1982 542.50 2829 LOT 1352 STEINMANN S ASSESSOR S PLAT NO 1982 505.09 2830 LOT 1367 STEINMANN S ASSESSOR S PLAT NO 1982 978.95 2831 LOT 85 N W NORTHROP S FULTON & FULLER ST ADDITION 1982 117.57 REYNOLDS & FRANKLIN THIRD ADDI-TION 1982 1007.25 833 LOT 41 ORCHARD HILL ADDITION 2834 LOT 44 & S 4 FT OF LOT 43 ORCHARD HILL ADDITION 1982 699.98 ORCHARD HILL ADDITION 2836 LOT 13 A B KNOWLSON S ADDITION 837 LOT 20 A B KNOWLSON S ADDITION 2838 S 37.7 FT OF LOT 9 BROWN & CLARK S ADDITION 1982 717.28 2839 N 31 FT OF LOT 18 & S 26 FT BROWN & CLARK S ADDITION 1982 492.54 2840 LOT 14 BROWN & CLARK S ADDITION 1982 738.49 2841 S 85 FT OF LOT 18 BROWN & CLARK S ADDITION 2842 LOT 1624 EXCEPT S 116.5 FT THEREOF STEINMANN S ASSESSOR S PLAT NO 2843 LOT 1639 STEINMANN S ASSESSOR S PLAT NO 2881 LOT 12 C W TUFT S SECOND ADDITION 1982 802.15 2844 N 42 FT OF LOT 1634 STEINMANN S ASSESSOR S PLAT NO C W TUFT S SECOND ADDITION 1982 335.33 2845 LOT 1 HENRY C RYSKAMP S ADDITION 2846 LOT 5 BLK 1 MERRILL & NIM S ADDITION 1982 1523.56 2885 N 40 FT OF LOT 18 2847 LOT 9 BLK 2 & S 10 FT OF E 62 BARCLAY & CO S ADDITION FT OF LOT 6 BLK 2 & E 14 FT OF LOT MERRILL & NIM S ADDITION

CITY OF GRAND RAPIDS TOWN 7 NORTH RANGE 11 WEST

2849 PART OF LOT 20 BLK 3 COM AT E COR SD LOT TH W TO NW COR SD S 15 FT E LY TO A PT 17 FT S OF N 17 FT TO BEG ALSO S 17 FT OF LOT 21 BLK 3 & VACATED E 2 FT OF AMOND COURT ADJ ON THE W MERRILL & NIM S ADDITION

1982 2850 PART OF LOT 20 BLK 3 COM AT SW COR SD LOT TH E 67 FT N 34 FT W LY TO A PT 35 FT N OF BEG S TO BEG & VACATED E 2 FT OF DIAMOND COURT ADJ ON W MERRILL & NIM S ADDITION 540.45

2851 W 60 FT OF N 46 FT OF LOT 19 BLK 3 & VACATED E 2 FT OF DIAMOND COURT ADJ ON THE W 1982

2852 W 60 FT OF LOT 15 EXCEPT S ARUNA BRADFORD S ADDITION

1982 1030.94 2853 S 50 FT OF W 60 FT OF LOT 15 ARUNA BRADFORD S ADDITION 1982 724 34 2854 UND 1/2 INT IN N 37.5 FT OF LOT

ARUNA BRADFORDS ADDITION 1982 2855 UND 1/2 INT IN N 37.5 FT OF LOT

ARUNA BRADFORD ADDITION 2856 LOT 1651 STEINMANN S ASSESSOR S PLAT NO

1982 1403.32 PART OF LOTS 19 & 20 BLK 11 COM ON W LINE DENNIS AVE 85 FT N OF N LINE BALDWIN ST TH W 62 FT N 40 FT TO ALLEY E 62 FT S TO BEG E P FULLER S SUBDIVISION

1982 273.84 858 LOT 1106 STEINMANN S ASSESSOR S PLAT NO OF ALL OF BLK 5 OF E P FULLER S SUBDIVISION 2859 S 44 FT OF N 88 FT OF E 58 FT OF LOT 1 BLK 4 H H DENNIS SUBDIVISION

OF PART OF E P FULLER S SUBDIVI-SION W 34 2/3 FT OF LOT 4 BLK 10 EXCEPT S 7 FT THEREOF E P FULLER S SUBDIVISION 2861 LOT 13 BLK 10 EXCEPT N 7 FT E P FULLER S SUBDIVISION 1982 203.24 N 33 FT OF S 66 FT OF LOT 28 BLK 6 & W 20 2/3 FT OF N 33 FT OF S 66 FT OF LOT 27 BLK 6

H H DENNIS SUBDIVISION OF PART OF E P FULLER S SUBDIVI-1982 667.77 LOT 26 BLK 6 & E 3 1/3 FT OF S

32 FT OF LOT 27 BLK 6 H H DENNIS SUBDIVISION 1982 56.65 OF PART OF E P FULLER S SUBDIVI- FISHER S SECOND ADDITION

2864 W 1/2 OF LOT 35 BLK 3 1982 356.58 H H DENNIS SUBDIVISION OF PART OF E P FULLER S SUBDIVI-SION

> 2865 S 10 FT OF LOT 7 & N 30 FT OF FISHER S SECOND ADDITION PADDOCK S SUBDIVISION OF BLK9EP FULLER SSUBDIVISION 1982 321,69

6 E 1/2 OF LOT 7		321.09
PART OF E P FUL	SION	UBDIVI-
7 LOT 17	1982	441.33
TON ADDITION	1982	597.03
TONADDITION		
TON ADDITION TON ADDITION 70 N 36 FT OF LO RT OF LOT 46 BL IE FULLER AVE 60 R SD LOT TH W LV T E 132 FT N 6 FT 1 DENNIS SUBDIVI PART OF E P FUI DN	T 49 BLK K 1 COM FT S LY TO SW TO BEG ISION	1 ALSO A ON W OF NE COR SD
71 E LY 1/2 OF LO 1 DENNIS SUBDIV PART OF E P FUI ON	SION	K 1
72 PART OF LOTS COR SD LOT 23 T LY LINE OF WELLII TH NE LY TO A P T 22, 13 FT W OF E TO NE COR SD G	S 22 & 23 H NW LY NGTON P T ON N NE COR	ALONG L 35 1/2 LINE OF
W TUFT S SECON	ADDITI	ON

C W TUFT S SECOND ADDITION 1982 618.24 2873 LOT 27 & PART OF LOT 26 COM 1982 1077.98 OF LOT 43 ON W LY LINE SD LOT 26, 19 FT N LY FROM SW COR THEREOF TH NE LY

TO A PT 18 1/2 FT N OF SE COR SI LOT TH S 18 1/2 FT TH SW LY 82 FT TO SW COR SD LOT TH N LY 19 FT TO 1982 840.12 C W TUFT S SECOND ADDITION 1982 696.06 1982 677.38 2874 LOT 28 C W TUFT S SECOND ADDITION

1982 526.31 1982 1778.16 2875 LOT 29 C W TUFT S SECOND ADDITION 1982 486.59 59 2876 LOT 30 C W TUFT S SECOND ADDITION 1982 554.61 2877 LOT 31

C W TUFT S SECOND ADDITION 1982 420.21 2878 LOT 7 & S 3 FT OF LOT 6 STEVENS & PIERCE S SUBDIVISION OF LOTS 6, 7, 8, 9, 10 & 11 OF BARCLAY S ADDITION 1982 922.38 2879 LOT 5

C W TUFT S SECOND ADDITION 1982 802.15 2914 LOT 1726 2880 LOT 11 1982 434:36 C W TUFT S SECOND ADDITION 1982 575.82

1982 568.73 59 2882 LOT 13

2883 LOTS 16 & 17 TUFTS SECOND ADDITION

1982 688.98 2884 S 43 FT OF LOT 19 BARCLAY & CO S ADDITION 1982 483.88

1982 328.27 2886 E 29.07 FT OF LOT 15 ALSO W 10.93 FT OF LOT 16 ALSO W 40 FT OF 1982 1113 33 E 80 FT OF S 30.98 FT OF LOT 28 ALSO 2848 W 57 FT OF N 33 FT OF LOT 21 N 14 FT OF LOT 19 ALSO LOTS 20 TO

TOWN 7 NORTH RANGE 11 WEST 30 ALSO COM AT NE COR OF LOT 30 TH E 28 FT TH S 53.83 FT TH W TO SI COR OF SD LOT TH N TO BEG ALSO OTS 31 32 & 33

CITY OF GRAND RAPIDS

BARCLAY & COS ADDITION 1982 3793.90 2887 THAT PART OF LOT 1 LYING W OF A LINE COM 22.6 FT W OF NE COR SD LOT TH SLY 29.9 FT ALONG A LINE 33 FT E OF BUILDING TH SWLY 4.6 FT ON A PARTY LINE TO BOTH EXISTING BUILDINGS TH SLY 8.7 FT ALONG SD PARTY LINE TH W 1.0 FT TH SWLY 4.1 FT TH SLY TO A PT ON S LINE SD LOT 30.9 FT W OF SE COR THEREOF WEATHERLYS SUBDN OF LOTS 1,2, 3,4,5,6,8,9,10,11,12,13,14,15, 16,17,18 8 N 1/2 OF LOTS 21 & 22 WEATHERLYS

2888 N 36 FT OF W 45.74 FT OF LOT 19 EX S 3 FT OF E 3 FT WEATHERLY'S ADDITION

ADDITION

2889 N 49 FT OF E 21 FT OF LOT 3 WEATHERLY SUBD N OF LOTS 1, 2, 3, 4, 5, 6, 8, 9, 10, 11, 12 13, 14, 15, 16, 17, 18 & N 1/2 OF LOTS

21 & 22 WEATHERLY S ADDITION 1982 208.03 2890 N 15 FT OF LOT 6 & S 15 FT OF WEATHERLY SUBD N

OF LOTS 1, 2, 3, 4, 5, 6, 8, 9, 10, 11 13, 14, 15, 16, 17, 18 & N 1/2 OF LOTS 1982 602.03 21 & 22 WEATHERLY S ADDITION 1982 556.83 2891 S 35 FT OF LOT 6 & N 5 FT OF

WEATHERLY SUBD N OF LOTS 1, 2, 3, 4, 5, 6, 8, 9, 10, 11, 12, 13, 14, 15, 16, 17, 18 & N 1/2 OF LOTS 21 & 22 WEATHERLY S ADDITION 1982 639.82 2892 N 41.44 FT OF LOT 3 PEOPLE S SAVINGS BANK ADDITION

1982 632,40 2893 LOT 27 FISHER S SUBDIVISION OF A PART OF LOT 12 BLK 3 FISHER L S BOYNTON ADDITION S SECOND ADDITION 1982 1028,49

2894 LOT 1663 STEINMANN S ASSESSOR S PLAT NO OF PART OF LOT 32 OF FISHER S SUB-DIVISION OF A PART OF LOT 12 BLK 3 OF FISHER S SECOND ADDITION 1982 129.78

2895 LOT 1664 STEINMANN S ASSESSOR S PLAT NO OF PART OF LOT 32 OF FISHER S SUB-DIVISION OF A PART OF LOT 12 BLK 3 OF FISHER S SECOND ADDITION 1982 646.56

FISHER S SUBDIVISION OF A PART OF LOT 12 BLK 3 FISHER S SECOND ADDITION 2897 LOT 8 BLK 3 & PART OF LOT 12 BLK 3 BEING A STRIP OF LAND 11 FT N & S BY 50 FT E & W ADJ SAME ON

2896 LOT 17

1982 1373.28 1982 88.83 2898 ALL THAT PART OF LOT 13 BLK 1 LYING W OF W LINE DIAMOND AVE FISHER S SECOND ADDITION 1982 922.38 2899 ALL THAT PART OF LOT 16 BLK 1 LYING W OF W LINE DIAMOND AVE

> 1982 116.62 2900 LOT 1 BLK 2 FISHER S SECOND ADDITION 1982 750.62

2901 PART OF LOTS 12 & 13 BLK 2 COM AT SW COR DIAMOND AVE & VIR-GINIA ST TH W 43.1 FT TO A PT WHICH S 43 FT E OF W LINE SD LOT 12 TH S 65.6 FT E TO W LINE DIAMOND AVE H N 65.6 FT TO BEG FISHER S SECOND ADDITION

2902 N 34.5 FT OF S 100 FT OF LOT FISHER S SECOND ADDITION 1982 540.45

2903 S 40 FT OF LOTS 28 & 29 & S 40 FT OF W 8 FT OF LOT 27 DAVIS TURNER & CARROLL CHERRY 2949 LOTS 15, 16 & 17 ST ADDITION JA GIDDINGS ADDITION 1982 327.73 DAVIS TURNER & CARROLL CHERRY JA GIDDINGS ADDITION ST ADDITION 1982 823.34

2905 LOT 33 DAVIS TURNER & CARROLL CHERRY ST ADDITION 1982 42.47

2906 LOT 1676 STEINMANN S ASSESSOR S PLAT NO 2907 LOT 32 & THAT PART OF LOT 31 COM AT NE COR OF SD LOT 31 TH 8 80 FT ALONG E LINE OF SD LOT 31

TH W 2.18 FT TH NLY TO A PT ON N

LINE OF SD LOT 31 WHICH IS .50 FT W OF BEG TH E TO BEG DAVIS TURNER & CARROLL CHERRY ST ADDITION 1982 197.27 2908 LOT 38 DAVIS TURNER & CARROLL CHERRY ST ADDITION 1982 234.28 2909 LOT 1702 STEINMANN S ASSESSOR S PLAT NO 1982 303.80 2910 LOT 1709 STEINMANN S ASSESSOR S PLAT NO 1982 413.14 2911 LOT 1689 STEINMANN S ASSESSOR S PLAT NO 1982 299.98

2912 LOT 1707 STEINMANN S ASSESSOR S PLAT NO 1982 321.21 2913 LOT 1713 STEINMANN S ASSESSOR S PLAT NO 1982 43.34 STEINMANN S ASSESSOR S PLAT NO 59

1982 307.05 2915 LOT 1714 STEINMANN S ASSESSOR S PLAT NO 1982 1203.51 2916 LOT 1716 1982 540.45 STEINMANN S ASSESSOR S PLAT NO 1982 427.30 1982 1070.92 2917 LOTS 1742 & 1743 STEINMANNS ASSESSORS PLAT

> NO.59 1982 321.21 2918 LOT 17 KELLOGG & CALKIN S ADDITION 1982 1304.30 2919 LOT 7

JOHN B WHITE ADDITION 1982 399.00 2920 LOT 2

CITY OF GRAND RAPIDS TOWN 7 NORTH RANGE 11

HOEKSTRA & CO S ADDITION 1982 597.0 2922 LOT 2 & THAT PART OF LOT 1 LYING W LY OF A LINE EXTENDING FROM THE NW COR OF SD LOT 1 TO THE SE COR OF SD LOT 1 **KELLOGG & CALKIN S ADDITION**

1982 599.60 2923 N 1/2 OF LOT 8 **KELLOGG & CALKIN S ADDITION** 1982 170.95

2924 S 1/2 OF LOT 8 KELLOGG & CALKIN S ADDITION 1982 354.84 2925 LOTS 3 & 4

HOEKSTRA & CO S ADDITION 1982 333.7 2926 N 40 FT OF LOT 58 & N 40 FT OF W 13 FT OF LOT 57

PATTEN ADDITION

THAT PART OF LOT 5 & W 17 FT OF LOT 6 BLK 6 LYING NLY OF FOL DESC LINE - COM 32.62 FT SLY ALONG WLY LINE OF SD LOT 5 FROM NW COR HEREOF TH ELY TO A PT ON E LINE OF W 17 FT OF SD LOT 6 WHICH I 39.5 FT S FROM N LINE THEREOF ALSO S 1/2 OF THAT PART OF VAC-ATED PORTION OF ALLEY ADJ SD PARCEL ON THE N

L S BOYNTON ADDITION 1982 1205.29 2928 LOT 3 PATTEN ADDITION 1982 830.44 2929 LOT 12

VAN LEEUWEN FULTON ST ADDITION 1982 1162.85 ELMWOOD ADDITION 1982 1566.01 2931 W 37 FT OF E 91 1/2 FT OF LOT 4 & S 9 FT OF W 37 FT OF E 91 1/2 FT OF LOT 3 ELMWOOD ADDITION 1982 1070.92 2932 LOT 11 BLK 6 L S BOYNTON ADDITION

1982 1346.7 2933 LOT 8 BLK 3 & S 5 FT OF LOT 9 BLK 3

1982 1360.89 2934 W 69 FT OF LOT 1 BLK 2 H D CARPENTER S ADDITION 1982 1007.25

2935 LOT 14 BLK 2 H D CARPENTER S ADDITION 1982 1134.56 2936 E 1/2 OF W 76.62 FT OF LOTS

15 & 16 BLK 2 **H D CARPENTER S ADDITION** 1982 745.58 2937 LOT 4 BLK 4

H D CARPENTER S ADDITION ALSO A STRIP OF LAND 16 FT E & W BY 50 FT N & S ADJ SAME ON THE WEST 2938 N 32 FT OF LOT 12 & S 34 FT OF LOT 13 THOMAS BENJAMIN ADDITION 1982 456.80 2939 LOT 25 THOMAS BENJAMIN ADDITION 1982 1247.73 THOMAS BENJAMIN ADDITION 1982 1353.83 2941 LOT 39 THOMAS BENJAMIN ADDITION 1982 1290.16 2942 LOT 35 L K BISHOP ADDITION 1982 1099.19 2943 LOT 45 L K BISHOP ADDITION 1982 1049.70 2944 LOT 19 L K BISHOP ADDITION 1982 1346.76 2945 LOT 18 & W 32 FT OF S 80 FT OF LOT 17 L K BISHOP ADDITION 1982 192.07 2946 LOT 14 BLK 2 DUNTON S ADDITION 1982 1042.62 2947 LOT 10 BLK 1 DUNTON S ADDITION 1982 1466.98

2948 LOT 35 & S 5 FT OF LOT 34 1982 1806.49 1982 1459.92 2983 LOT 931 EXCEPT W 10 FT 2950 LOT 12 2951 LOT 10 J A GIDDINGS ADDITION 1982 964.82 2952 LOT 20 GILES ADDITION 1982 1488 20 2953 8 40 FT OF LOT 4 & N 5 FT OF LOT 5

J A GIDDINGS ADDITION 1982 285.84 2954 S 45 FT OF LOT 5 J A GIDDINGS ADDITION 1982 285.84

2955 LOTS 10 & 11 BELLAMY & FOGG ADDITION 1982 2368.14 2956 LOT 12

BELLAMY & FOGG ADDITION 1982 328.27 2957 N 27 1/2 FT OF LOT 5 & S 1/2 OF

LOT 6 DEANSACRE 1982 1424 5 2958 PART OF LOTS 5 & 6 COM AT SW COR SD LOT 6 TH E LY TO E LINE SD LOT AT A PT 5 FT N OF SE COR THEREOF TH N 45 FT W TO A PT ON W LINE SD LOT 5, 47 FT N OF BEG S BUNDY ADDITION 1982 1198.21 2959 FRACTIONAL PART OF LOTS 3,

6 & 7 BLK 23 EXTER FRACTION COM ON W LINE OF LOT 7, 313 1/2 FT N OF N LINE OF LYON ST TH E 65 FT MORE OR LESS TO SW LY LINE OF CRESCENT ST NW LY ALONG SD SW Y LINE 150 FT MORE OR LESS TO ITS INTERSECTION WITH E LINE ALLEY THROUGH SD BLK S ALONG E LINE OF SD ALLEY TO BEG

1982 1141.64 2960 W 77 FT OF LOT 11 BLK 16 KENDALL S SECOND ADDITION 2961 S 100 FT OF W 9 FT OF LOT 13 BLK 15 & S 100 FT OF LOT 14 BLK 15

KENDALL S SECOND ADDITION 1982 1725.40 2962 N 50 FT OF LOT 11 BLK 12 KENDALL S ADDITION 1982 1707.46

2963 PART OF LOTS 1 & 2 BLK 13 KENDALL S ADDITION COM 142.25 FT E OF SE COR OF CRES-CENT ST & PROSPECT AVE TH S 81 FT E 2.75 FT S 81 FT E 50.13 FT N 162 FT W TO BEG ALSO LOT 979 STEIN-MANN S ASSESSOR S PLAT NO 34

1982 2209.62 2964 S 55 FT OF LOT 5 BLK 13 KENDALLS ADDITION 1982 1870.13 2965 PART OF LOTS 1 2 & 3 BLK 15 COM ON NLY LINE OF MONROE AVE AT A PT 89.55 FT SELY FROM INT OF E LINE OF DIVISION AVE & NLY LINE OF MONROE AVE TH SELY ALONG NLY LINE OF MONROE AVE 40.28 FT

 2848
 W 57 FT OF N 33 FT OF LOT 21
 27 INCL ALSO LOT 28 EX E 40 FT OF
 JOHN B WHITE ADDITION
 NLY LINE OF MONHOE AVE 40.28 FT
 STEINMANN S ADDITION

 BLK 38 VACATED E 2 FT OF DIAMOND
 27 INCL ALSO LOT 28 EX E 40 FT OF
 JOHN B WHITE ADDITION
 JOHN B WHITE ADDITION
 TH NELY PERP TO NLY LINE OF SD
 40

 COURT ADJ ON THE W
 S 30.98 FT & EX W 54.5 FT OF S 30.98
 1982
 275.23
 TH NELY PERP TO NLY LINE OF SD
 40

 MERRILL & NIM S ADDITION
 FT ALSO LOT 29 EX N 81 FT ALSO LOT
 2921
 LOTS 10 & 11
 INE TO A LINE BEARING NELY PERP
 3001
 LOT 3

CITY OF GRAND RAPIDS TOWN 7 NORTH RANGE 11 WEST

TO NLY LINE OF SD AVE FROM BEG TH SWLY ALONG SD LINE 73 FT TO **BOSTWICK & COS ADDITION**

2966 LOT 15 BLK 8 & W 62 FT OF LOT 14 BLK 8 ALSO E 43 FT OF LOT 16 BLK 8 KENDALL S ADDITION 1982 6722.01 LOTS 14 & 15 BLK 4 EXCEPT S 50 FT OF SD LOT 14 KENDALLS ADDITION 1982 836.29 2968 S 50 FT OF LOT 14 BLK 4

KENDALL S ADDITION 1982 240.37 2969 LOT 3 BLK 4 & N 7 FT OF E 100 FT OF LOT 4 BLK 4 KENDALLS ADDITION 1982 2810.80 2970 S 3 FT OF E 140 FT OF LOT 5 BLK 4 & N 54 FT OF E 140 FT OF LOT

6 BLK 4 KENDALLSADDITION 1982 2117.68 2971 W 60 FT OF LOT 11 BLK.4 KENDALL SADDITION 1982 3107.84 2972 W 60 FT OF LOT 10 & E 13 FT OF LOT 11 EXCEPT E 50.75 FT OF W 60 FT OF N 46 FT OF LOT 10 BLK 4 KENDALLS ADDITION 1982 2301.57 2973 LOT 899

STEINMANN S ASSESSOR S PLAT NO OF LOTS 28 TO 32, 35 TO 42 ALL IN-CLUSIVE & PART OF LOTS 20, 21, 33 **1 34 OF COIT & CURTIS PARTITION**

2974 LOT 897 STEINMANN S ASSESSOR S PLAT NO OF LOTS 28 TO 32, 35 TO 42 ALL IN-CLUSIVE & PART OF LOTS 20, 21, 33 & 34 OF COIT & CURTIS PARTITION

2975 LOT 902 EXCEPT S 3 FT THEREOF STEINMANN S ASSESSOR S PLAT NO

OF LOTS 28 TO 32, 35 TO 42 ALL IN-CLUSIVE & PART OF LOTS 20, 21, 33 **34 OF COIT & CURTIS PARTITION** 1982 681.91 2976 LOT 910

STEINMANN S ASSESSOR S PLAT NO OF LOTS 28 TO 32, 35 TO 42 ALL IN-CLUSIVE & PART OF LOTS 20, 21, 33 & 34 OF COIT & CURTIS PARTITION

2977 LOT 893 STEINMANN S ASSESSOR S PLAT NO OF LOTS 28 TO 32, 35 TO 42 ALL IN-CLUSIVE & PART OF LOTS 20, 21, 33 & 34 OF COIT & CURTIS PARTITION

1982 1459.92 2978 LOT 894 STEINMANN S ASSESSOR S PLAT NO OF LOTS 28 TO 32, 35 TO 42 ALL IN-CLUSIVE & PART OF LOTS 20, 21, 3

34 OF COIT & CURTIS PARTITION PLAT 1982 1778.16 2979 LOT 970 STEINMANN S ASSESSOR S PLAT NO

OF LOTS 28 TO 32, 35 TO 42 ALL IN-CLUSIVE & PART OF LOTS 20, 21, 33 & 34 OF COIT & CURTIS PARTITION

2980 LOT 937 STEINMANN S ASSESSOR S PLAT NO OF LOTS 28 TO 32, 35 TO 42 ALL IN-CLUSIVE & PART OF LOTS 20, 21, 33 & 34 OF COIT & CURTIS PARTITION

2981 LOT 948 STEINMANN S ASSESSOR S PLAT NO OF LOTS 28 TO 32, 35 TO 42 ALL IN-CLUSIVE & PART OF LOTS 20, 21, 33

34 OF COIT & CURTIS PARTITION 1982 902.44 2982 LOT 6 ANTISDEL & LITTLEFIELD S SUB

OF PART OF COIT & CURTIS PARTI-TION PLAT

STEINMANN S ASSESSOR S PLAT NO 1982 1148.71 OF LOTS 28 TO 32, 35 TO 42 ALL IN-CLUSIVE & PART OF LOTS 20, 21, 33 **34 OF COIT & CURTIS PARTITION**

PLAT 1982 1594.29 2984 LOT 930 STEINMANN S ASSESSOR S PLAT NO

OF LOTS 28 TO 32, 35 TO 42 ALL IN-CLUSIVE & PART OF LOTS 20, 21, 33 & 34 OF COIT & CURTIS PARTITION

2985 W 35 FT OF N 90 FT OF LOT 7 COLTONS ADDITION 1982 248.69 2986 N 1/2 OF W 100 FT OF LOT 12 COLTON SADDITION 1982 188.12 2987 W 100 FT OF S 1/2 OF LOT 12 COLTON SADDITION 1982 780.94

2988 S 80 FT OF LOT 26 COLTONS ADDITION 1982 936.53 2989 LOT 14 BLK 1 CLARK & CO S ADDITION

2990 LOT 23 BLK 1 CLARK & CO S ADDITION

2991 LOT 24 BLK 1

WM P INNES ADDITION

WM P INNES ADDITION

2994 PART OF NE 1/4 OF

2993 LOT 8 BLK 2

SEC 30 T7N R11W

2995 LOT 6 BLK 3

2996 LOT 5 BLK 3

2997 LOT 1115

CLARK & CO S ADDITION

WM P INNES ADDITION

ALSO LOTS 56&7 BLK 4

2999 E 39.1 FT OF LOT 10

PROVIN S THIRD ADDITION

3000 LOT 1148

CLARK & COS ADDITION

faxes nd Due bars eisono service de la charges dus esta de la charges dus esta de la charges de la charg 1982 3873.89 1982 696.06 1982 1650.88 1982 874.47 1982 901.15 1982 865.82 2992 LOT 4 BLK 2 & E 2 FT OF LOT 3 1982 993.10 WMPINNES ADDITION 1982 611.19 COM 24.3 FT W OF SW COR LOT 18 BLK 2 WM P INNES ADD TH W 44 FT N 100 FT E 44 FT TH S 100 FT TO BEG 1982 122.32 1982 1134.56 1982 29.15 STEINMANN S ASSESSOR S PLAT NO ALSO PART OF LOTS 13 & 14 BLK 4 OF WM P INNES ADDITION COM AT THE NW COR LOT 1115 STEINMANN S AS-SESSOR S PLAT NO 39 TH W 44.3 FT

S35FTE44.3FTTHN35FTTOBEG 2998 S 30 FT OF LOTS 1 2 & 3 BLK 4

> 1982 1106.28 1982 795.07

3033 PART OF LOTS 3 & 4 COM ON W LINE PROSPECT AVE 78 FT S OF S LINE CHERRY ST TH S 42 FT W 73.5 T N 40.6 FT E 6.6 FT N 1.4 FT TH E CHAS B SMITH S ADDITION 1982 399.00 3034 LOT 1 WELTON SADDITION 1982 1466.98 3035 LOT 7 & W 1/2 OF VACATED ALLEY ADJ ON E WELTON SADDITION 1982 573.12 3036 S 42 FT OF LOT 17 & W 1/2 OF VACATED ALLEY ADJ ON E WELTON SADDITION 1982 575.82 3037 LOT 18 & W 1/2 OF VACATED ALLEY ADJ ON F WELTON SADDITION 1982 186.83 3038 LOT 34 & S 9 FT OF LOT 35 & E 1/2 OF VACATED ALLEY ADJ ON W STEINMANN S ASSESSOR S PLAT NO WELTON S ADDITION

Totals of Taxes, Interest and

Totals of Taxes,

1982 2131.83

1982 1580.13

1982 2188.39

1982 1481.13

1982 2485.47

1982 25.47

1982 1912.56

1982 1615.52

1982 971.90

1982 1283.08

1982 978.95

1982 1007.25

1982 957.74

1982 1077.98

1982 5767.18

1982 2860.30

1982 1990.35

1982 1891.34

1982 2626.91

Interest and

CITY OF GRAND RAPIDS

TOWN 7 NORTH RANGE 11 WEST

OF A PART OF COIT & CURTIS PARTI-

OF PART OF COIT & CURTIS PARTI-

OF A PART OF COIT & CURTIS PARTI-

3004 E 33 FT OF LOT 5 & W 14 FT OF

OF PART OF COIT & CURTIS PARTI-

STEINMANN S ASSESSOR S PLAT NO

OF LOTS & TO 18 & PART OF LOTS 25.

26 & 27 OF COIT & CURTIS PARTITION PLAT

STEINMANN S ASSESSOR S PLAT NO

OF LOTS 8 TO 18 & PART OF LOTS 25.

26 & 27 OF COIT & CURTIS PARTITION

STEINMANN S ASSESSOR S PLAT NO

26 & 27 OF COIT & CURTIS PARTITION

STEINMANN S ASSESSOR S PLAT NO

OF LOTS 8 TO 18 & PART OF LOTS 25,

26 & 27 OF COIT & CURTIS PARTITION

STEINMANN S ASSESSOR S PLAT NO

OF LOTS 8 TO 18 & PART OF LOTS 25.

3010 N 30 FT OF LOTS 7 & 8 BLK 2

OF LOTS 37 & 38 ALLYN S ADDITION

STEINMANN S ASSESSOR S PLAT NO

3012 N 64 FT OF E 4 FT OF LOT 21 &

SOMMERSADDITION 1982 1056.77

J A GIDDINGS SECOND ADDITION

J A GIDDINGS SECOND ADDITION

3016 S 54 FT OF LOT 14 & S 54 FT OF

W 1/2 OF LOT 13 EXCEPT E 10 FT

ALLYN S ADDITION 1982 1162.85

STEINMANN S ASSESSOR S PLAT NO

3019 W 38 FT OF LOT 1 & S 10 FT OF W 38 FT OF E 75.1 FT OF LOT 3

J A GIDDINGS FULTON ST ADDITION

1982 2034.86 3021 W 34 FT OF LOT 1 BLK 17 & W 34 FT OF N 1/2 OF LOT 2 BLK 17

3022 E 84 FT OF W 96 FT OF S 30 FT OF LOT 13 BLK 18 & N 10 FT OF E 109

1982 1172.95 3023 E 109 FT OF LOT 10 BLK 18

3024 LOT 1 BLK 4 & N 1/2 OF LOT 2

STEINMANN S ASSESSOR S PLAT NO

1982 3479.31 3026 S 2/3 OF LOT 12 BLK 3 EXCEPT

3027 N 78 2/3 FT OF LOT 1 BLK 4

3029 PART OF LOT 20 COM AT A PT

WEEN NW LY COR & NE LY COR SD

OT TH S PAR WITH E LINE SD LOT 93

T TH W PAR WITH S LINE SD LOT 54

FT TO ALLEY THN TO SLY LINE STATE

UBDIVISION OF BLK 1 SMITH S ADDI-

SUBDIVISION OF BLK 1 SMITH S ADDI-

3031 PART OF LOTS 3 & 4 COM ON

S LINE CHERRY ST 35 FT E OF NW

T W OF W LINE PROSPECT AVE

40.6 FT E 6.6 FT N 4 1/4 FT E 5.6 FT N 75.4 FT W 45 FT TO BEG

1032 PART OF LOTS 3 & 4 COM AT

AVE TH W 56 FT S 75.4 FT W 5.6 FT S

2.85 FT THE TO A PT ON WLINE PROS-

PECT AVE 78 FT S OF BEG TH N TO

SW COR CHERRY ST & PROSPEC

COR LOT 3 TH S 120 FT E TO A PT 73.5

ON S LY LINE STATE ST MIDWAY BE

CAMPAU S SECOND ADDITION

BOSTWICK & CO S ADDITION

BOSTWICK & CO S ADDITION

BOSTWICK & CO S ADDITION

BOSTWICK & CO S ADDITION

BOSTWICK & CO S ADDITION

SINCLAIR S SUBDIVISION

26 & 27 OF COIT & CURTIS PARTITION

OF LOTS 8 TO 18 & PART OF LOTS 25

WOOD S SUBDIVISION

WOOD S SUBDIVISION

TION PLAT

3002 LOT 2 LYON ST SUB

TION PLAT

3003 LOT 5

TION PLAT

LYON ST SUB

3005 LOT 1030

3006 LOT 1060

3007 LOT 1039

3008 LOT 1042

3009 LOT 1043

3011 LOT 1128

N 64 FT OF LOT 22

ALLYN S ADDITION

ALLYN S ADDITION

3017 LOT 9

3018 LOT 1156

3020 LOT 4 BLK 13

FT OF LOT 12 BLK 18

3025 LOT 1412

W 5 FT THEREOF

SMITH S ADDITION

3028 LOT 2 BLK 4

SMITH S ADDITION

ST TH SE LY TO BEG

3030 S 47 FT OF LOT 18

CHAS B SMITH S ADDITION

CHAS B SMITH S ADDITION

3013 LOT 7

3015 LOT 4

PLAT

PLAT

PLAT

TION PLAT

LOT 6

CITY OF GRAND RAPIDS TOWN 7 NORTH RANGE 11

LOT 46 EXCEPT COM AT NE LY COR OF SD LOT TH S LY ON E LY LINE OF SD LOT, 9 FT TH W LY TO NW LY COR SD LOT TH E LY TO BEG BALDWIN & SEYMOUR S ADDITION

1982 1092.13 BALDWIN & SEYMOUR S ADDITION 1982 658.26 3042 PART OF LOTS 34 & 35 COM 78 T S OF NE COR SD LOT 35 TH W 63 FT S 1 FT W 17 FT S 38 FT E 80 FT N 39 FT TO BEG

BALDWIN & SEYMOUR S ADDITION 1982 525.71 1043 LOT 38 BALDWIN & SEYMOUR S ADDITION

3044 LOT 37 EXCEPT THAT PART OF SD LOT LYING E OF A LINE DRAWN N S FROM PT 24 FT W OF W LINE EAST-

BALDWIN & SEYMOUR S ADDITION 1982 732.03 045 LOT 1521 STEINMANN S ASSESSOR S PLAT NO

1982 2177.59 3046 PART OF LOT 13 COM ON W LINE SD LOT, 33 FT N LY FROM SW COR THEREOF THE LY TO A PT ON E

LINE SD LOT, 26 FT N OF SE COR N 35 FT W LY TO PT ON W LINE SD LOT. 35 FT N LY OF BEG S LY TO BEG JAMES FITCH ADDITION 1982 943.61 BERKEY SADDITION 1982 1233.59

3048 LOT 14 BERKEY SADDITION 1982 964.82 3049 S 16 FT OF LOT 7 BLK 2 & N 26 T OF LOT 8 BLK 2 HOLBROOK SADDITION 1982 213.71 3050 E 50 FT OF S 8 FT OF LOT 6 BLK 1 & E 50 FT OF N 42 FT OF LOT 7 BLK 1 HOLBROOK S ADDITION 1982 657.59 3051 LOT 7 BERKEYSADDITION 1982 168.98 3052 LOT 9 BERKEY SADDITION 1982 957.74 3053 LOT 4 BLK 2 & PART OF LOTS 3, 5 & 6 BLK 2 COM AT NE COR SD LOT 3 TH S 119.6 FT TH W 25 FT S 30 FT TH W TO W LINE SD LOT 5 TH N 9 FT TH E TO SW COR SD LOT 3 N TO NW COR SD LOT 3 TH E TO BEG 1982 167.58 MORRIS ADDITION 3054 S 50 FT OF LOT 5 BLK 2 & N 9 FT OF LOT 7 BLK 2 1982 1386.16 MORRIS ADDITION 3055 S 50 FT OF LOT 7 BLK 2

MORRIS ADDITION 1982 665.49 3056 LOT 30 BLK 2 1982 62.81 MORRIS ADDITION 3057 LOT 32 BLK 2 & S 12 1/2 FT OF OT 29 BLK 2 1982 117.22 MORRIS ADDITION 3058 W 1/2 OF LOT 1 BLK 1 EXCEPT S 60 FT OF SAME MORRISADDITION 1982 4112.69 059 LOT 31 BLK 1 MORRISADDITION 1982 750.84 MORRIS ADDITION 1982 1410.40 3061 S 25 FT OF LOT 26 & N 37.5 FT OF LOT 29 BLK 1

MORRIS ADDITION 1982 1714.53 3062 S 26 FT OF LOT 18 & N 22 FT GILBERT SADDITION 1982 1424.55 3063 PART OF LOT 20 COM ON E LINE COLLEGE AVE 47.6 FT N OF N

LINE WEALTHY ST TH E 83.8 FT N 36.4 FT. E TO E LINE SD LOT N 13.3 FT W 131.5 FT S TO BEG GILBERT SADDITION 1982 1728.67 3064 S47.6 FT OF W 80 FT OF LOT 20 GILBERTS ADDITION 1982 846.64

065 LOT 10 HOYT SADDITION 1982 1110.87 3066 LOT 14 1982 844.59 HOYTSADDITION 3067 PART OF LOT 23 COM AT NE COR THEREOF TH W TO NW COR SD LOT S ON W LINE SD LOT TO PT 8.75 FT N OF SW COR THEREOF TH E LY TO PT ON E LINE SD LOT 1.75 FT N OF SE COR SD LOT TH N TO BEG HOYT SADDITION 1982 1735.75 3068 LOT 24 & PART OF LOT 23 COM AT SE COR SD LOT TH N ON E LINE SD LOT 1.75 FT TH W LY TO A PT ON W LINE SD LOT 8.75 FT N OF SW COR

HEREOF S TO SW COR SD LOT TH E 1982 1304.30 HOYT SADDITION 3069 W 53.5 FT OF LOT 25 HOYT SADDITION 1982 738.49

3070 S 29 FT OF LOT 17 & N 21 FT IORTHROP S ADDITION 1982 1400.86 S071 S 35 FT OF LOT 18 & N 15 FT

OF LOTS 19 & 20 & N 15 FT OF W 1/2 NORTHROP S ADDITION

1982 1450.35 3072 PART OF LOTS 19, 20 & 21 COM ON E LINE PARIS AVE 15 FT S OF N W COR LOT 19 TH E 124 FT S 51 FT W 39 FT S 18.3 FT W LY 13 FT S 13 1/2 FT W 72 FT N TO BEG

NORTHROP S ADDITION 1982 1823.81 3073 LOT 36

NORTHROP S ADDITION 1982 1155.80 3074 LOT 33

ORTHROP S ADDITION 1982 872.88 075 LOT 30

NORTHROP S ADDITION 1982 190.56 3076 LOT 27

NORTHROP S ADDITION 1982 1056.77 3077 S 45 2/3 FT OF N 51 2/3 FT OF

NORTHROP S ADDITION 1982 1182.57 3078 PART OF LOTS 21, 22, 23 & 24 COM 51.67 FT S OF NE COR SD LOT 24 TH S 31.43 FT TH W PAR N LINE WEALTHY ST 139.25 FT TH N TO A PT 1.67 FT S OF N W COR SD LOT 24 TH

NORTHROP S ADDITION 1982 688.98 079 S 52 FT OF LOT 19 & S 52 FT OF

16 FT OF LOT 20 **NORTHROP S ADDITION** 1982 1162.52 3080 S 132 FT OF LOT 23

NORTHROP S ADDITION 3081 N 50 FT OF S 54 ET OF LOT 6

HOLBROOK S ADDITION 1982 1068.41 3082 N 46 FT OF LOT 18 BLK 6 & S 4 FT OF LOT 19 BLK 6

HOLBROOK S ADDITION 1982 476.82 3083 N 86 FT OF LOT 4 BLK 5

HOLBROOK S ADDITION 3084 N 92 FT OF LOT 1 BLK 5 & E 6

ET OF N 92 FT OF LOT 2 BLK 5 OLBROOK S ADDITION 3085 LOT 5 BLK 5 & S 6 FT OF LOTS

3 & 4 BLK 5 HOLBROOK S ADDITION

Charges Due in Said Years **CITY OF GRAND RAPIDS TOWN 7 NORTH RANGE 11 WEST** 1086 S 27 FT OF LOT 6 BLK 5 HOLBROOK S ADDITION 1982 3087 S 33 FT OF LOT 11 BLK 5 & N 16 1/2 FT OF LOT 12 BLK 5 HOLBROOK S ADDITION 773.85 3088 S 44 FT OF LOT 17 BLK 5 HOLBROOK S ADDITION 1982 603.83 3089 N 52 FT OF LOT 16 BLK 5 HOLBROOK S ADDITION 3090 S 13 FT OF LOT 6 BLK 7 & N 42 FT OF LOT 7 BLK 7 HOLBROOK S ADDITION 1982 790.90 3091 N 42 FT OF LOT 15 BLK 7 HOLBROOK S ADDITION 1982 243.39 3092 S 48 FT OF LOT 14 BLK 7 HOLBROOK S ADDITION 1982 483.1 3093 N 12 FT OF LOTS 10 & 11 BLK 7 & S 28 FT OF LOT 12 BLK 7 HOLBROOK S ADDITION 3094 S 40 FT OF N 52 FT OF LOTS 10 & 11 BLK 7 HOLBROOK S ADDITION 1982 618.24 3095 E 50 FT OF LOT 23 & E 50 FT OF N 15 FT OF LOT 20 COLTON S SUBDIVISION OF BLK 8 HOLBROOK S ADD N 1982 565.31 3096 LOT 20 EXCEPT E 50 FT OF N 15 FT OF SD LOT COLTON S SUBDIVISION OF BLK 8 HOLBROOKSADDN 1982 102.35 COLTON S SUBDIVISION OF BLK 8 HOLBROOKSADDN 1982 611.19 3098 LOT 8 COLTON S SUBDIVISION OF BLK 8 HOLBROOKSADDN 1982 674.85 3099 LOT 7 COLTON S SUBDIVISION OF BLK 8 IOLBROOK S ADDITION 1982 122.32 COLTON S SUBDIVISION OF BLK 8 HOLBROOK SADD N 1982 519.22 3101 LOT 1 EXCEPT N 36 FT COLTON S SUBDIVISION OF BLK 8 HOLBROOK S ADD N 1982 816.28 3102 LOT 4 EXCEPT N 37.5 FT & EX-CEPT S 12.5 FT OF N 50 FT OF E 13 COLTON S SUBDIVISION OF BLK 8 HOLBROOK S ADDITION 1982 639.47 3103 N 70 FT OF LOT 2 BLK 2 SOUTHWICK S ADDITION 1982 1056.77 S 32 FT OF LOTS 3 & 4 BLK 2 & N 12 FT OF LOT 5 BLK 2 SOUTHWICK S ADDITION 1982 139.47 3105 S 54 FT OF LOT 5 BLK 2 SOUTHWICK S ADDITION 738.49 3106 S 44 FT OF LOT 7 BLK 2 SOUTHWICK S ADDITION & N 4 FT OF LOT 16 BLK 2 SOUTH- TION WICKS SUBDIVISION 1982 887.03 3107 LOT 14 BLK 2 SOUTHWICK S SUBDIVISION OF PART OF SOUTHWICK S ADDITION 1982 681.91 3108 LOT 13 BLK 2 **SOUTHWICK S SUBDIVISION** OF PART OF SOUTHWICK S ADDITION 982 1000.19 3109 S 32 FT OF LOT 10 BLK 2 SOUTHWICK S SUBDIVISION OF PART OF SOUTHWICK S ADDITION SO LOT 1582 STEINMANN S ASSES-SOR S PLAT NO 53 1982 150.90 3110 LOT 1581 STEINMANN S ASSESSOR S PLAT NO 1982 65.98 3111 LOT 1577 STEINMANN S ASSESSOR S PLAT NO 1982 563.74 3112 LOT 1575 STEINMANN S ASSESSOR S PLAT NO 1982 632.40 3113 LOT 1572 STEINMANN S ASSESSOR S PLAT NO 1982 426.22 3114 LOT 1571 STEINMANN S ASSESSOR S PLAT NO 1982 887.03 3115 LOT 20 BLK 2

SOUTHWICK S ADDITION 1982 887.03 3116 LOT 16 CALKIN S SUBDIVISION

OF PART OF BLKS 9 & 10 HOLBROOK S ADDITION 1982 455.59 3117 N 50 FT OF LOT 19. CALKIN S SUBDIVISION

OF PART OF BLKS 9 & 10 HOLBROOK S ADDITION 3118 PART OF LOT 19 COM ON W LINE CHARLES AVE 132 FT N OF N LINE WEALTHY ST THW 104 FT S 2 FT

W 28 FT N TO A PT 50 FT S OF NW COR SD LOT E 132 FT S TO BEG CALKIN S SUBDIVISION OF PART OF BLKS 9 & 10 HOLBROOK

S ADDITION 3119 PART OF LOT 19 COM 90 FT N OF SE COR SD LOT TH N 42 FT W 104 FT S 42 FT E 104 FT TO BEG

CALKIN S SUBDIVISION OF PART OF BLKS 9 & 10 HOLBROOK S ADDITION 1982 710.19

3120 LOT 17 BLK 1 SOUTHWICK S SUBDIVISION OF PART OF SOUTHWICK S ADDITION 1982 809.22

3121 LOT 16 BLK 1 SOUTHWICK S SUBDIVISION OF PART OF SOUTHWICK S ADDITION

1982 89.96 3122 LOT 10 BLK 1 SOUTHWICK S SUBDIVISION OF PART OF SOUTHWICK S ADDITION

ALSO LOT 1591 STEINMANN S ASSES-SOR S PLAT NO 53 1982 406.07 3123 LOT 1589

STEINMANN S ASSESSOR S PLAT NO 1982 823.34 3124 LOT 8

CALKIN S SUBDIVISION OF PART OF BLKS 9 & 10 HOLBROOK S ADDITION 1982 597.03

3125 PART OF LOT 7 COM AT SW COR SD LOT TH E TO SE COR SD LOT TH N ALONG E LINE SD LOT TO A PT 30.25 FT S OF NE COR SD LOT TH W PAR N LINE SD LOT 50.5 FT TH N PAR E LINE SD LOT 13.6 FT TH W TO W LINE SD LOT AT A PT 15.7 FT S OF NW COR SD LOT TH S TO BEG ALKIN S SUBD N

OF PART OF BLKS 9 & 10 HOLBROOK S ADDITION

CITY OF GRAND RAPIDS TOWN 7 NORTH RANGE 11 WEST

Totals of Taxes,

interest and

Totals of Taxes,

Interest and

Charges Due In Sald Years

S ADDITION 1982 1007.25 3127 S 40 FT OF LOT 3 BLK 1 SOUTHWICK S SUBDIVISION OF PART OF SOUTHWICK S ADDITION 1982 766.79 3128 LOT 1593 STEINMANN S ASSESSOR S PLAT NO

129 LOT 1597 TEINMANN S ASSESSOR S PLAT NO 1982 1406.55 130 LOT 1598

STEINMANN S ASSESSOR S PLAT NO

PART OF LOTS 1605 & 1606 COM ON S LINE OF SD LOT 1605 AT A PT 1.7 FT W FROM SE COR OF SD LOT 1605 TH W ALONG S LINE OF SD LOT 1605, 50 FT TH N LY TO A PT ON N LINE OF SD LOT 1605 WHICH IS 99.4 FT W FROM NE COR OF SD LOT 1606 TH E ALONG N LINES OF SD LOTS 1605 & 1606, 50 FT TH S LY TO BEG STEINMANN S ASSESSOR S PLAT NO

3132 LOT 20 BLK 1 EX E 32 FT SOUTHWICKS SUBDIVISION 3133 N 31 1/2 FT OF E 105 FT OF LOT 21 BLK 6 SUBDIVISION OF BLKS 3 & 6 WENHAM ADDITION 3134 S 40 FT OF E 105 FT OF LOT 21 SUBDIVISION OF BLKS 3 & 6 WENHAM

ADDITION 3135 E 105 FT OF LOTS 9, 18 & 19 EXC S 4 1/2 INCHES OF SD LOT 9 ALSO S15FTOFE105FTOFLOT20BLK6

BLK 6

SUBDIVISION OF BLKS 3 & 6 WENHAM S ADDITION 1982 540.45 3136 LOT 24 BLK 6

SUBDIVISION OF BLKS 3 & 6 WENHAM S ADDITION 1982 3137 LOT 25 BLK 6

SUBDIVISION OF BLKS 3 & 6 WENHAM S ADDITION 3138 E 1/2 OF LOTS 11 & 12 BLK 3

SUBDIVISION OF BLKS 3 & 6 WENHAM ADDITION 1982 154.99 3139 E 70 FT OF LOT 26 BLK 2 VENHAM SADDITION 1982 271.70 3140 LOT 18 BLK 5 WENHAM S ADDITION 3141 LOT 14 BLK 4 WENHAMS ADDITION 1982 236.33 3142 N 1/2 OF LOT 6 BLK 1 ALSO LOT BLK 1 WENHAM'S ADDITION 1982 377.77

3143 N 30 FT OF E 83 FT OF LOT 20 BARNHART SUBD N OF PART OF BLK 2 BLAKELEY ADDI-3144 LOT 15

BARNHART SUBD N OF PART OF BLK 2 BLAKELEY ADDI-TION 1982 299.98

3145 LOT 4 BARNHART SUBD N OF PART OF BLK 2 BLAKELEY ADDI-

TION 1982 26.71 3146 LOT 164

DORAN S ASSESSOR S PLAT NO 5 OF PART OF BLK 2 OF BLAKELEY S ADDITION 1982 356.58

3147 E 30 FT OF LOT 4 BLK 1 EXCEPT S 33 FT THEREOF BLAKELEY SADDITION 1982 343.44 3148 S 34 FT OF LOT 7 BLK 1 EXCEPT

BLAKELEYSADDITION 1982 264.63 3149 W 47 FT OF S 38 FT OF LOT 13 BLK 1 & W 47 FT OF LOT 12 BLK 1 BLAKELEY SADDITION 1962 1720.1 3150 E 24 FT OF W 71 FT OF LOT 12

K 1 & E 24 FT OF W 71 FT OF S 38 FT OF LOT 13 BLK 1 BLAKELEY SADDITION 1982 151.46 3151 E 110 FT OF S 19 FT OF LOT 14 LK 1 & E 110 FT OF N 6 FT OF LOT

13 BLK 1 BLAKELEYSADDITION 1982 215.10 3152 PART OF LOTS 12 & 13 BLK 1 COM ON W LINE JEFFERSON AVE 31 FT S OF NE COR LOT 13 TH W 100.42 FT S 57 FT E 100 FT N 57 FT TO BEG BLAKELEY SADDITION 1982

3153 E 73 FT OF S 50 FT OF LOT 12 BLAKELEY SADDITION 1982 179.75 3154 PART OF LOTS 23 & 24 BLK 2 COM 13 FT W OF NE COR SD LOT 24 TH S TO THE INTERSECTION OF A LINE DRAWN FROM A PT ON W LINE D LOT 23 WHICH IS 36.3 FT N OF SW COR SD LOT 23 TO A PT IN THE E LINE OF SD LOT 23 WHICH IS 41.88 FT N OF SE COR SD LOT 23 TH W LY TO E LINE LAFAYETTE AVE AT A PT 36.3 FT N & 5.5 FT W FROM SW COR SD LOT 23 TH N TO S LINE WEALTHY ST TH E TO

PENNEY S ADDITION

BEING PART OF E 1/2 OF NW 1/4 SEC31 1982 1318.46 3155 PART OF LOTS 23 & 24 BLK 2 COM AT SE COR SD LOT 23 TH N TO NE COR SD LOT 24 TH W 13 FT TH S TO THE INTERSECTION OF A LINE RAWN FROM A PT ON W LINE SD LO 3 WHICH IS 36.3 FT N OF SW COR SD LOT 23 TO A PT IN THE E LINE SD LO WHICH IS 41.88 FT N OF SE CON SD LOT 23 TH W LY TO E LINE AFAYETTE AVE AT A PT 36.3 FT N & 5 FT W FROM SW COR SD LOT 23 TH S 36.3 FT TH E TO BEG PENNEY S ADDITION

BEING PART OF E 1/2 OF NW 1/4 SEC 31-7-11 1982 628.20 3156 LOTS 21 & 22 BLK 2 EXCEPT N 40.5 FT OF SD LOT 22 PENNEY S ADDITION

BEING PART OF E 1/2 OF NW 1/4 SEC 31 T7N R11W 1982 2428.8 3157 N 37 FT OF W 105 FT OF LOT 14 BLK 2

PENNEY S ADDITION BEING PART OF E 1/2 OF NW 1/4 SEC 31 3158 LOT 5 BLK 2 & S 12 7/12 FT OF

LOT 4 BLK 2 PENNEY S ADDITION BEING PART OF E 1/2 OF NW 1/4 SEC 31 T7N R11W 1982 149.93

3159 LOT 10 BLK 2 PENNEY S ADDITION BEING PART OF E 1/2 OF NW 1/4

SEC 31 T7N R11W 1982 1077.98 3160 W 100 FT OF LOTS 23 & 24 BLK 1 PENNEY S ADDITION BEING PART OF E 1/2 OF NW 1/4 SEC31 T7NR11W 1982 1304.30

3161 LOTS 13 & 14 BLK 1 PENNEY S ADDITION BEING PART OF E 1/2 OF NW 1/4 SEC 31-7-11 1982 438.37 3162 LOT 12 BLK 5

 A S 6 FT OF LOTS
 1982
 915.31
 STOR
 L PORTERS ADDITION
 1982
 45.37
 J PENNEY S ADDITION

 1100
 3126
 LOT 5
 CALKIN S SUBDIVISION
 3163
 PART OF LOTS 10 & 11
 BLK 5
 SEC 31
 T7N R11W 1982
 816.28

 1982
 469.05
 OF PART OF BLKS 9 & 10 HOLBROOK
 COM AT SE COR LOT 10 TH N 47.41
 SEC 31
 T7N R11W 1982
 816.28

CITY OF GRAN TOWN 7 NORTH

3180 W 69 FT OF DORAN S ASSESS 1982 399.00 OF PART OF BLKS 1 3181 LOT 224

12 BLK 5

PENNEY S ADDITION

S 3 FT OF N 40 FT OF W 90 FT OF LOT

SEC 31 T7N R11W 1982 377.77

	and Valley Ledger - Wednesday, F	
Sale No. Description or Parcel Sec. or Bik. Acres Arces Delinduent Dollars Cents	Serie No. Description or Parcel Description or Parcel Description to Parcel Description Dollars Cents	Sale No. Or Parciption or Parcel Delinden Milich Milich Dollars Cents
CITY OF GRAND RAPIDS	CITY OF GRAND RAPIDS TOWN 7 NORTH RANGE 11 WEST	CITY OF GRAND RAPIDS TOWN 7 NORTH RANGE 11 WEST
FT W 79 FT N 22.49 FT W 31 FT S 69.91 FT E TO BEG	L PORTER S ADDITION 1982 237.97 3208 S 44 FT OF LOT 17 BLK 9	OF PART OF BLKS 1, 2 & 4 OF RE- MINGTON S ADD
L PORTER SADDITION 1982 2153.02 3164 PART OF LOT 5 BLK 6 COM AT	L PORTER S ADDITION 1982 158.54 3209 N 41.33 FT OF LOT 12 BLK 9 L PORTER S ADDITION 1982 257.55	1982 257.55 3268 LOT 108 DORAN S ASSESSOR S PLAT NO 4
SW COR SD LOT TH E TO SE COR THEREOF N 27.75 FT W LY 79 FT TO A PT 39 FT E OF W LINE & 24.75 FT N	3210 W 33 FT OF E 73 FT OF LOT 10 BLK 9 & S 25.33 FT OF W 33 FT OF E 73 FT OF LOT 11 BLK 9	OF PART OF BLKS 1, 2 & 4 OF RE- MINGTON S ADD 1982 193.89
OF S LINE SD LOT S 2 FT W LY 39 FT TO A PT ON W LINE SD LOT 20.75 FT N OF BEG S TO BEG	L PORTER S ADDITION 1982 134.57 3211 LOT 6 BLK 10 L PORTER S ADDITION 1982 406.07	3269 LOT 99 DORAN S ASSESSOR S PLAT NO 4 OF PART OF BLKS 1, 2 & 4 OF RE-
L PORTER S ADDITION 1982 165.61 3165 LOT 10 BLK 6 & S 11.66 FT OF LOT 11 BLK 6 EXCEPT W 34 FT	3212 LOT 7 BLK 10 L PORTER S ADDITION 1982 45.37 3213 LOT 8 BLK 10	MINGTON S ADD 1982 264.63 3270 LOT 91
THEREOF L PORTER SADDITION 1982 936.53 3166 LOT 23 BLK 4 J PENNEY S ADDITION BEING PART OF E 1/2 OF NW 1/4	LPORTER S ADDITION 1982 589.98 3214 LOT 16 BLK 10 LPORTER S ADDITION 1982 483.88 3215 N 21.33 FT OF LOT 12 BLK 10	DORAN S ASSESSOR S PLAT NO 4 OF PART OF BLKS 1, 2 & 4 OF RE- MINGTON S ADD 1982 58.10
SEC 31-7-11 1982 100.43 3167 E 40 FT OF LOTS 33 & 34 BLK 4 J PENNEY S ADDITION BEING PART OF E 1/2 OF NW 1/4	ALSO LOT 13 BLK 10 PORTERS ADDITION 1982 119.96 3216 LOT 17 BLK 8 & N 4 FT OF LOT 16 BLK 8	3271 LOT 92 DORAN S ASSESSOR S PLAT NO 4 OF PART OF BLKS 1, 2 & 4 OF RE- MINGTON S ADD 1982 33.34
SEC 31 T7N R11W 1982 547.54 3168 LOT 16 BLK 4 J PENNEY S ADDITION BEING PART OF E 1/2 OF NW 1/4	J PENNEY S ADDITION BEING PART OF E 1/2 OF NW 1/4 SEC 31 1982 333.53 3217 LOTS 1, 2 & 3 BLK 8 E 15 FT OF LOTS 20 & 21 BLK 8 E 15 FT OF N 30	3272 LOT 110 DORAN S ASSESSOR S PLAT NO 4 DF PART OF BLKS 1, 2 & 4 OF RE- MINGTON S ADD
SEC 31-7-11 1982 38.45 3169 LOT 17 BLK 4 J PENNEY S ADDITION BEING PART OF E 1/2 OF NW 1/4	FT OF LOT 19 BLK 8 & E 25 FT OF LOT 18 BLK 8 & E 25 FT OF S 20 FT OF LOT 19 BLK 8	1982 151.46 3273 LOT 111 DORAN S ASSESSOR S PLAT NO 4
SEC 31-7-11 1982 38.45 3170 E 50 FT OF LOT 34 BLK 3 & E 45 FT OF LOT 33 BLK 3	J PENNEY S ADDITION BEING PART OF E 1/2 OF NW 1/4 SEC 31 T7N R11W 1982 18.34 3218 LOT 30 & W 25 FT OF LOT 27	OF PART OF BLKS 1, 2 & 4 OF RE- MINGTON S ADD 1982 424.54 3274 PART OF LOT 118
J PENNEY S ADDITION BEING PART OF E 1/2 OF NW 1/4 SEC 31 T7N R11W 1982 1021.40 3171 LOT 30 BLK 3	MILLS SECOND ADDITION 1982 951.81 3219 N 39 FT OF LOT 21	GRAND RAPIDS HOMESTEAD AS- SOCIATION S SUBDIVISION OF A PART OF REMINGTON S ADDI- TION
J PENNEY S ADDITION BEING PART OF E 1/2 OF NW 1/4 SEC 31-7-11 1982 128.05 3172 LOT 29 BLK 3	MILLS SECOND ADDITION 1982 1622.33 3220 LOTS 1 & 2 & N 3 FT OF LOT 3 LUTHER SADDITION 1982 2587.70	COM ON S LINE WEALTHY ST 129.38 FT W OF W LINE EASTERN AVE TH S LY 132 FT TO A PT ON S LINE LOT 118
J PENNEY S ADDITION BEING PART OF E 1/2 OF NW 1/4 SEC 31 T7N R11W 1982 63.85	3221 LOT 2 BLK 1 & E 5 FT OF LOT 1 BLK 1 MILLS ADDITION 1982 1796.59	WHICH IS 133.38 FT W OF W LINE EASTERN AVE TH W 14.72 FT TO SW COR SD LOT TH N 132 FT TH E TO BEG ALSO LOT 112 DORAN S ASSESSOR
3173 W 100 FT OF LOT 18 BLK 3 J PENNEY S ADDITION BEING PART OF E 1/2 OF NW 1/4	3222 S 40 FT OF LOT 3 BLK 1 MILLS ADDITION 1982 609.82 3223 S 47 FT OF LOT 3 & N 4 FT OF LOT 4	S PLAT NO 4 1982 285.84 3275 LOT 117
SEC 31 T7N R11W 1982 775.36 3174 LOT 3 BLK 3 & N 45 FT OF LOT 4 BLK 3 J PENNEY S ADDITION	LUTHER SADDITION 1982 1806.49 3224 LOT 5 BLK 1 MILLS ADDITION 1982 809.22	GRAND RAPIDS HOMESTEAD AS- SOCIATION S SUBDIVISION OF A PART OF REMINGTON S ADDI-
BEING PART OF E 1/2 OF NW 1/4 SEC 31 1962 166.87 3175 N 43 FT OF LOT 12 BLK 3	3225 LOT 8 BLK 1 & N 4 FT OF LOT 9 BLK 1 MILLS ADDITION 1982 1177.01 3226 S 46 FT OF LOT 9 BLK 1	TION 1982 363.64 3276 LOT 113 DORAN S ASSESSOR S PLAT NO 4
J PENNEY S ADDITION BEING PART OF E 1/2 OF NW 1/4 SEC31 T7N R11W 1982 1070.92 3176 S 14 FT OF LOT 13 BLK 3 & N	MILLS ADDITION 1982 505.09 3227 LOT 1 BLK 2 MILLS ADDITION 1982 1353.83	OF PART OF BLKS 1, 2 & 4 OF RE- MINGTON S ADD 1982 186.83 3277 LOT 112
29 FT OF LOT 14 BLK 3 J PENNEY S ADDITION BEING PART OF E 1/2 OF NW 1/4	3228 N 85 FT OF LOT 5 BLK 2 MILLS ADDITION 1982 1014.31 3229 LOT 19 BLK 2 MILLS ADDITION 1982 950.68	GRAND RAPIDS HOMESTEAD AS- SOCIATION S SUBDIVISION OF A PART OF REMINGTON S ADDI-
SEC 31 T7N R11W 1982 1080.68 3177 W 100 FT OF LOT 33 BLK 3 ALSO W 95 FT OF LOT 34 BLK 3 JPENNEY'S ADDITION 1982 402.06	3230 LOTS 15, 16, 17 & 18 BLK 2 MILLS ADDITION 1982 2989.56 3231 W 50 FT OF LOTS 13 & 14 BLK 2	TION 1982 597.03 3278 N 37.5 FT OF LOT 111 & W 20
3178 LOTS 194 & 195 DORANS ASSESSORS PLAT NO.7 1982 391.94	MILLS ADDITION 1982 1627.80 3232 LOT 26 DORAN S ASSESSOR S PLAT NO 3 1982 2509.39	FT OF N 2.5 FT OF S 17.5 FT OF LOT 111 GRAND RAPIDS HOMESTEAD AS- SOCIATION S SUBDIVISION OF A PART OF REMINGTON S ADDI-
3179 LOTS 193 197 & 198 DORANS ASSESSORS PLAT NO.7 1982 137.30 3180 W 69 FT OF LOT 213	3233 LOT 34 DORAN S ASSESSOR S PLAT NO 3 1982 681.91	TION 1982 1573.99 3279 N 35 FT OF LOTS 108 & 109 GRAND RAPIDS HOMESTEAD AS-
DORAN S ASSESSOR S PLAT NO 7 OF PART OF BLKS 1 & 4 OF WITHEY S ADD 1982 159.36	3234 W 87 FT OF LOT 5 HEALD ADDITION 1982 256.70 3235 LOT 36 & S 3 FT OF LOT 32 DORAN S ASSESSOR S PLAT NO 3	SOCIATION S SUBDIVISION OF A PART OF REMINGTON S ADDI- TION 1982 257.55
3181 LOT 224 DORAN S ASSESSOR S PLAT NO 7 OF PART OF BLKS 1 & 4 OF WITHEY S ADD 1982 407.31	1982 1201.14 3236 E 44 FT OF LOTS 6 & 7 HEALD ADDITION 1982 511.60 3237 E 44 FT OF W 87 1/2 FT OF LOTS	3280 LOT 123 DORAN S ASSESSOR S PLAT NO 4 OF PART OF BLKS 1, 2 & 4 OF RE-
3182 LOTS 2, 3, 4 & 5 BLK 1 EXCEPT W 17 FT OF SD LOTS 2, 3, 4 & 5 BLK 1 WITHEY S ADDITION 1982 7966.82	14 & 15 HEALD ADDITION 1982 498.01 3238 LOT 25 BLK 4 & S 10 FT OF LOT	MINGTON S ADD 1982 222.18 3281 N 50 FT OF W 90.71 FT OF LOT 1 BROUGH S SUBD N
3183 W 90 FT OF LOT 8 BLK 1 WITHEY S ADDITION 1982 894.10 3184 W 46 FT OF N 29.20 FT OF LOT 7 BLK 1	26 BLK 4 & W 7 FT OF VACATED ALLEY ADJ SAME ON E MILLS ADDITION 1982 2188.39 3239 LOT 4 BLK 4 & E 7 FT OF VAC-	OF LOTS 9 & 10 BLK 3 REMINGTON S ADDITION 1982 151.46 3282 S 37 1/2 FT OF LOT 1 N 12 1/2
WITHEY SADDITION 1982 21.31 3185 PART OF LOT 7 BLK 1 COM ON W LINE SD LOT 25 FT N OF SW COR	ATED ALLEY ADJ SAME ON W MILLS ADDITION 1982 64.10 3240 S 45 FT OF LOT 9 BLK 4 & E 7 FT OF VACATED ALLEY ADJ SAME ON	FT OF LOT 9 & THAT PART OF LOT 2 COM 100 FT S OF NW COR SD LOT TH E 15 FT N 50 FT W 15 FT S TO BEG
SD LOT TH N 12 FT TH E 46 FT TH N 29.20 FT E 38.05 FT TH S 41.3 FT TH W TO BEG WITHEY SADDITION 1982 21.31	W MILLS ADDITION 1982 58.68 3241 LOT 11 BLK 4 & E 7 FT OF VAC-	BROUGH S SUBD N OF LOTS 9 & 10 BLK 3 REMINGTON S ADDITION 1982 639.47
3186 PART OF LOT 9 BLK 1 COM ON N LINE OF SD LOT AT A PT 79.75 FT W OF NE COR OF SD LOT TH S TO A	ATED ALLEY ADJ SAME ON W MILLS ADDITION 1982 1127.62 3242 LOT 13 BLK 4 & E 7 FT OF VAC- ATED ALLEY ADJ SAME ON W	3283 S 42 1/2 FT OF LOT 7 BROUGH S SUBD N OF LOTS 9 & 10 BLK 3 REMINGTON S
PT ON S LINE OF SD LOT WHICH IS 81.05 FT W OF SE COR OF SD LOT TH W 34 FT TH N TO A PT 34 FT W OF BEG	MILLS ADDITION 1982 1398.06 3243 LOT 14 BLK 4 & E 7 FT OF VAC- ATED ALLEY ADJ SAME ON W	ADDITION & PART OF LOT 8 BLK 3 RE- MINGTON S ADD N COM AT NW COR SD LOT TH S 5 2/3 FT E PAR N LINE
TH E 34 FT TO BEG WITHEY S ADDITION 1982 12.39 3187 N 40 FT OF E 110 FT OF LOT 7 BLK 1	MILLS ADDITION 1982 894.10 3244 W 76 FT OF LOT 17 BLK 4 MILLS ADDITION 1982 89.67	SD LOT 135.4 FT N 6 FT W TO BEG 1982 173.81 3284 PART OF LOT 7 BLK 3 COM ON E LINE UNION AVE 143 FT N OF N LINE
WITHEY S ADDITION 1982 13.31 3188 W 45.32 FT OF LOT 6 BLK 1 & W 45.32 FT OF S 25 FT OF LOT 7 BLK 1	3245 E 52 FT OF LOT 16 BLK 4 MILLS ADDITION 1962 66.25 3246 W 42 FT OF LOT 1 BLK 3	SHERMAN ST TH N 35 FT E 135.4 FT S 35 FT W TO BEG REMINGTON SADD 1982 618.24
WITHEY SADDITION 1982 13.31 3189 E 85 FT OF LOT 3 BLK 4 WITHEY SADDITION 1982 186.83	MILLS ADDITION 1982 536.37 3247 LOT 30 BLK 3 MILLS ADDITION 1982 412.02 3248 LOT 29 BLK 3	3285 PART OF LOT 7 BLK 3 COM ON W LINE JAMES AVE 151 1/2 FT N OF N LINE SHERMAN ST TH W 135.4 FT N
3190 LOT 1 BLK 2 & N 1/2 OF LOT 2 BLK 2 EXCEPT W 17 FT OF SD PARCEL FOR STREET	MILLS ADDITION 1982 64.10 3249 LOT 21 BLK 3 MILLS ADDITION 1982 717.97	51.57 FT E 135.4 FT S TO BEG REMINGTON S ADDITION 1982 67.11
WITHEY SADDITION 1982 211.59 3191 S 1/2 OF LOT 2 BLK 2 EXCEPT W 17 FT THEREOF FOR STREET WITHEY SADD 1982 77.21	3250 LOT 19 BLK 3 MILLS ADDITION 1982 639.46 3251 W 74 FT OF LOT 17 BLK 3 EX-	3286 N 1/2 OF LOT 88 ALSO PART OF LOT 89 COM AT SE COR OF SD LOT TH W 75 FT TH N 22 FT TH E 6 FT TH N 5 FT TH E 69 FT TH S 27 FT TO BEG
3192 W 87 FT OF S 1/2 OF LOT 12 BLK 2 WITHEY SADDITION 1982 12.84	CEPT N 10 FT MILLS ADDITION 1982 577.76 3252 LOT 6 BLK 3	GRAND RAPIDS HOMESTEAD AS- SOCIATION'S SUBDIVISION 1982 299.98
3193 E 100 FT OF N 1/2 OF LOT 13 BLK 2 WITHEY S ADDITION 1982 292.91	MILLS ADDITION 1982 77.59 3253 LOT 7 BLK 3 MILLS ADDITION 1982 204.29 3254 LOT 8 BLK 3	3287 LOT 129 DORAN S ASSESSOR S PLAT NO 4 OF PART OF BLKS 1, 2 & 4 OF RE-
3194 S 1/2 OF LOT 12 BLK 2 EXCEPT W 87 FT WITHEY SADDITION 1982 204.93 3195 E 112 FT OF N 33 FT OF LOT 11	MILLS ADDITION 1982 456.76 3255 LOT 11 BLK 3 MILLS ADDITION 1982 674.85	MINGTON S ADD 1982 106.55 3288 LOT 131
BLK 2 WITHEY SADDITION 1982 448.52 3196 S 35 FT OF LOT 8 BLK 2 EXCEPT	3256 LOT 13 BLK 3 MILLS ADDITION 1982 823.34 3257 LOT 14 BLK 3	DORAN S ASSESSOR S PLAT NO 4 OF PART OF BLKS 1, 2 & 4 OF RE- MINGTON S ADD 1982 45.22
W 110 FT THEREOF WITHEY SADDITION 1982 420.21 3197 LOT 18 BLK 7 LPORTER SADDITION 1982 189.58	MILLS ADDITION 1982 688.98 3258 LOT 15 BLK 3 MILLS ADDITION 1982 158.54 3259 W 1/3 OF LOT 16 BLK 3	3289 LOT 135 DORAN S ASSESSOR S PLAT NO 4 OF PART OF BLKS 1, 2 & 4 OF RE- MINGTON S ADD
3198 LOT 13 BLK 7 LPORTER S ADDITION 1982 727.70 3199 LOT 12 BLK 7	MILLS ADDITION 1982 399.00 3260 N 1/2 OF LOT 23 BLK 3 ALSO LOT 24 BLK 3 EX N 12 FT MILLS ADDITION 1982 116.09	1982 141.38 3290 LOT 7 DYKEMA S SUBDIVISION OF LOT 9
LPORTER SADDITION 1982 411.49 3200 LOT 4 BUNDY S SUBD N OF PART OF BLK 6 OF J PENNEY S	3261 LOT 120 GRAND RAPIDS HOMESTEAD AS- SOCIATION S SUBDIVISION OF A PART OF REMINGTON S ADDI-	1982 19.92
ADDITION 1982 639.47 3201 LOT 15 BUNDY S SUBD N	TION 1982 307.05 3262 N 78 FT OF LOT 119	APART OF LOT 0 & PART OF LOT 10 BLK 4 REMINGTON S ADD N 1982 34.76
OF PART OF BLK 6 OF J PENNEY S ADDITION 1982 1028.49	OF A DADT OF DEMINICTON & ADDI-	3292 S 32.33 FT OF N 34.73 FT OF LOTS 1 & 4 BAXTER S SUBDIVISION1982 328.27
3202 LOT 9 BUNDY S SUBD N OF PART OF BLK 6 OF J PENNEY S ADDITION 1982 597.59	1982 73.67 3263 S 1/2 OF S 59.15 FT OF W 66 FT OF LOT 6 BLK 2 REMINGTON S ADDITION	& PART OF LOT 10 BLK 4 REMINGTON S ADD N 1982 150 78
3203 LOT 11 BUNDY S SUBD N OF PART OF BLK 6 J PENNEY S ADDI- TION	3264 W 39 1/2 FT OF LOT 138 GRAND RAPIDS HOMESTEAD AS- SOCIATION S SUBDIVISION	3294 LOT 12 DYKEMA S SUBDIVISION OF LOT 9 & PART OF LOT 10 BLK 4 REMINGTON
1982 752.64 3204 S 37 1/2 FT OF E 105 FT OF LOT 7 BLK 6 & E 105 FT OF LOT 8 BLK 6	OF A PART OF REMINGTON S ADDI-	3295 LOT 13 DYKEMA S SUBDIVISION OF LOT 9
J PENNEY S ADDITION BEING PART OF E 1/2 OF NW 1/4 SEC 31 T7N R11W 1982 795.07	3265 LOT 77 EXCEPT S 20 FT OF W	& PART OF LOT 10 BLK 4 REMINGTON S ADD N 1982 216.98
3205 S 45 FT OF LOT 17 BLK 5 J PENNEY S ADDITION BEING PART OF E 1/2 OF NW 1/4 SEC 31 T7N R11W 1982 377.77	OF PART OF BLKS 1, 2 & 4 OF RE- MINGTON S ADD	BAXTEHS SUBDIVISION1982 151.46

OF PART OF BLKS 1. 2 & 4 OF RE-MINGTON S ADD 1982 319.04 3266 LOT 83 & W 12 FT OF S 1 FT OF 3206 W 110 FT OF LOT 11 BLK 5 W 110 FT OF S 10 FT OF LOT 12 BLK 5 &

DORAN S ASSESSOR S PLAT NO 4 OF PART OF BLKS 1, 2 & 4 OF RE-MINGTON S ADD

1982 575.82 3267 LOT 88

3297 W 33 FT OF LOT 15 BAXTER SSUBDIVISION1982 50.91 3298 PART OF LOT 5 BLK 4 COM ON N LINE SHERMAN ST 87 FT E OF SW COR SD LOT TH N TO A PT 10 FT S OF N LINE SD LOT E 43 FT S TO N LINE SHERMAN ST W TO BEG **REMINGTON S ADDITION**

DORAN S ASSESSOR S PLAT NO 4 3299 PART OF LOT 5 BLK 4 COM AT

LOT 105 & W 12 FT OF N 44 FT OF LOT

Consection of the section of the sec	Sale No. Description or Parcel Sec. or Blk. Acres Years for Which Delinquent	Totals of Taxes, Interest and Charges Due in Said Years Dollars Cents	Sale No. Description or Parcel Sec. or Bik. Acres Years for Which Delinquent	Totals of Taxes, Interest and Charges Due in Said Years Dollars Cents	Sale No. Description or Parcel Sec. or Bik. Acrea Years for Which Delinquent	Totals of Taxes, Interest and Charges Due In Said Years Dollars Cents	Sale No. Description or Parcel Sec. or Bik. Acres Years for Which Delinquent	Totals of Interest a Charges D in Said Ye Dollars Ce
--	---	---	---	---	---	---	---	--

CITY OF GRAND RAPIDS

CITY OF GRAND RAPIDS TOWN 7 NORTH RANGE 11	
SE COR OF SD LOT TH W ALONG S LINE OF SD LOT. 90 FT TH N 109.83 FT TH E 40 FT TH S 1.47 FT TH E 50 FT TO E LINE OF SD LOT TH S 108.36 FT TO BEG REMINGTON S ADDITION	
3300 LOT 242 DORAN S ASSESSOR S PLAT NO 8	
3301 LOT 239 DORAN S ASSESSOR S PLAT NO 8 1982 584.89	
3302 LOT 3 & N 5 FT OF LOT 4 BRUNSWICK ADDITION 1982 784.65 3303 LOT 268 DORAN S ASSESSOR S PLAT NO 9	
3304 LOT 265 DORAN S ASSESSOR S PLAT NO 9	
1982 632.40 3305 LOT 3 FARMER S ADDITION 1982 3306 N 58 FT OF LOT 250	
DORAN S ASSESSOR S PLAT NO 8 1982 235.62 3307 N 90 FT OF LOT 10 - - FARMER S ADDITION 1982 222.31	
3308 S 45 FT OF LOT 12 & N 6 FT OF LOT 13 FARMER SADDITION 1982 618 24	
3309 LOT 3 BLK 2 CWTUFT S ADDITION 1982 448.52 3310 LOT 5 BLK 2 CWTUFT S ADDITION 1982 353.38 3311 LOT 7 BLK 2 & S 1 1.4 FT OF LOT 6 BLK 2 CWTUFT S ADDITION 1982 421.42 3312 LOT 8 BLK 2 CWTUFT S ADDITION 1982 816.28 3313 E 90 FT OF LOT 4 THE LUCE SUBDIVISION OF LOTS 1, 2, 3, 4, 5 & 6 OF LUCE AD-	
DITION 1982 250.46 3314 LOT 257	
DORAN S ASSESSOR S PLAT NO 9 1982 248.65 3315 LOT 18	
FARMER S ADDITION 1982 696.54 3316 PART OF NE 1.4 OF SEC 31 T7N R11W COM ON W LINE PARIS AVE 243 FT S OF S LINE THOMAS ST TH S 50 FT W 132 FT N 50 FT E TO BEG	
1982 441.43 3317 LOT 5 BLK 3 C W TUFT S ADDITION 1982 323.74	
3318 LOT 7 BLK 3 C W TUFT S ADDITION 1982 441.43	
3319 LOT 12 LUCE ADDITION 1982 582.89 3320 LOT 11	
LUCE ADDITION 1982 448.52 3321 E 42 FT OF LOT 9 LUCE ADDITION 1982 420.21	
3322 W 40 FT OF LOT 10 LUCEADDITION 1982 512.17 3323 W 96.5 FT OF LOT 260	
DORAN S ASSESSOR S PLAT NO 9 1982 24.71 3324 LOT 7 BLK 4	
C W TUFT S ADDITION 1982 217.19 3325 LOT 275	
DORAN S ASSESSOR S PLAT NO 10 OF PART OF BLKS 5, 6 & 8 OF RE- MINGTON S ADDITION	
1982 31.59 3326 W 30 FT OF LOT 6 & E 10 FT OF LOT 7 VAN LEEUWEN & GEZON S SUB OF PT BLK 6 REMINGTON S ADDITION	
1982 505.09 3327 LOT 1 VAN LEEUWEN & GEZON S SUB	
OF PT BLK 6 REMINGTON S ADDITION 1982 340.32 3328 LOT 18 S F KENNEDY S SUBDIVISION OF S 1 2 BLK 6 REMINGTON S ADD N	
3329 E 40 FT OF W 80 FT OF S 1/2 OF LOT 3 & E 40 FT OF W 80 FT OF LOTS 4 & 5 S F KENNEDY S SUBDIVISION OF S 1 2 BLK 6 REMINGTON S ADD N	
1982 505.09 3330 LOT 310 DORAN S ASSESSOR S PLAT NO 10 OF PART OF BLKS 5, 6 & 8 OF RE-	
MINGTON S ADDITION 3331 LOT 288 1982 215.10	
DORAN S ASSESSOR S PLAT NO 10 OF PART OF BLKS 5, 6 & 8 OF RE- MINGTON S ADDITION	
1982 428.57 3332 LOT 290 EXCEPT S 30 FT THEREOF	
DORAN S ASSESSOR S PLAT NO 10 OF PART OF BLKS 5, 6 & 8 OF RE- MINGTON S ADDITION	
1982 215.10 3333 LOT 301 DORAN S ASSESSOR S PLAT NO 10 OF PART OF BLKS 5, 6 & 8 OF RE- MINGTON S ADDITION	
1982 257.55 3334 LOT 305 DORAN S ASSESSOR S PLAT NO 10 OF PART OF BLKS 5, 6 & 8 OF RE-	
MINGTON S ADDITION 1982 229.24 3335 LOT 318 DORAN S ASSESSOR S PLAT NO 10	
OF PART OF BLKS 5, 6 & 8 OF RE- MINGTON S ADDITION 1982 257.55 3336 LOT 324	
DORAN S ASSESSOR S PLAT NO 10 OF PART OF BLKS 5, 6 & 8 OF RE- MINGTON S ADDITION 1982 321.21	
3337 LOT 331 DORAN S ASSESSOR S PLAT NO 10 OF PART OF BLKS 5, 6 & 8 OF RE- MINGTON S ADDITION	
1982 257.55 3338 LOT 336 DORAN S ASSESSOR S PLAT NO 10 OF PART OF BLKS 5, 6 & 8 OF RE-	
MINGTON S ADDITION 1982 307.05 3339 W 1.2 OF S 92 FT OF LOT 69 GRAND RAPIDS HOMESTEAD AS- SOCIATION S SUBDIVISION OF A PART OF REMINGTON S ADDI-	
TION 1982 243.39 3340 LOT 352 & W 12 FT OF E 15 FT OF N 100 FT OF LOT 349 DORAN S ASSESSOR S PLAT NO 10 OF PART OF BLKS 5, 6 & 8 OF RE- MINGTON S ADDITION	
1982 363.64 3341 LOT 353 DORAN S ASSESSOR S PLAT NO 10 OF PART OF BLKS 5, 6 & 8 OF RE-	
MINCTON S ADDITION 1982 186.83 3342 LOT 354 EXCEPT S 9 FT THEREOF	
DORAN S ASSESSOR S PLAT NO 10 OF PART OF BLKS 5, 6 & 8 OF RE- MINGTON S ADDITION	
1982 130.24 3343 THAT PART OF LOT 355 LYING V LY OF A LINE DESCRIBED AS FOL-	

OWS COM ON W LINE OF SD LOT 355

T A PT 118.75 FT S OF NW COR OF

SD LOT 355 RUNNING TH E TO A PT ON E LINE OF SD LOT 355 WHICH IS

18.79 FT S OF NE COR OF SD LOT

CITY OF GRAND RAPIDS TOWN 7 NORTH RANGE 11 WEST

355 ALSO S 9 FT OF LOT 354 DORAN S ASSESSOR S PLAT NO 10 1982 73.47 DORAN S ASSESSOR S PLAT NO 10 OF PART OF BLKS 5, 6 & 8 OF RE- R C LUCES SUBDIVISION MINGTON S ADDITION 1982 16.09 DORAN S ASSESSOR S PLAT NO 10 OF PART OF BLKS 5, 6 & 8 OF RE-MINGTON S ADDITION 1982 116.09 OORAN S ASSESSOR S PLAT NO 10 OF PART OF BLKS 5, 6 & 8 OF RE-MINGTON S ADDITION 1982 90.44 GRAND RAPIDS HOMESTEAD AS-SOCIATION S SUBDIVISION OF A PART OF REMINGTON S ADDI-1982 413.14 3348 LOT 449

DORAN S ASSESSOR S PLAT NO 15 OF LOTS 2, 3, 4, 5 & 6 OF A CAMPAU SUBDIVISION OF THE W 1/2 OF THE SEC 31 T7N R11W 1982 30.98 3349 LOT 452 DORAN S ASSESSOR S PLAT NO 15 OF LOTS 2, 3, 4, 5 & 6 OF A CAMPAU SUBDIVISION OF THE W 1/2 OF THE SW 1/4 SEC 31 T7N R11W 1982 179.67 3350 LOT 490 DORAN S ASSESSOR S PLAT NO 15 OF LOTS 2, 3, 4, 5 & 6 OF A CAMPAU SUBDIVISION OF THE W 1/2 OF THE SW 1/4 SEC 31 T7N R11W 1982 93.42

3351 LOT 491 OORAN S ASSESSOR S PLAT NO 15 OF LOTS 2, 3, 4, 5 & 6 OF A CAMPAU SUBDIVISION OF THE W 1/2 OF THE SW 1/4 SEC 31 T7N R11W 1982 57.59 3352 LOT 493 DORAN S ASSESSOR S PLAT NO 15 OF LOTS 2, 3, 4, 5 & 6 OF A CAMPAU SUBDIVISION OF THE W 1/2 OF THE SW 1/4 SEC 31 T7N R11W

1982 176.23 3353 LOT 489 DORAN S ASSESSOR S PLAT NO 15 OF LOTS 2, 3, 4, 5 & 6 OF A CAMPAU SUBDIVISION OF THE W 1/2 OF THE SW 1/4 SEC 31 T7N R11W 1982 151.46 3354 LOT 486 DORAN S ASSESSOR S PLAT NO 15 OF LOTS 2, 3, 4, 5 & 6 OF A CAMPAU SUBDIVISION OF THE W 1/2 OF THE SW 1/4 SEC 31 T7N R11W 1982 165.61 3355 LOTS 453, 480 & 481 DORAN S ASSESSOR S PLAT NO 15 OF LOTS 2, 3, 4, 5 & 6 OF A CAMPAU SUBDIVISION OF THE W 1/2 OF THE SEC 31 T7N R11W 1982 223.43 S 21.5 FT OF E 103 FT OF LOT & N 28.5 FT OF E 103 FT OF LOT 3 LEBERT S SUBDIVISION OF LOTS 7 & 8 A CAMPAU S SUBDIVI-

1982 448.52 3357 N 62 FT OF LOT 5 GILBERT S SUBDIVISION OF LOTS 7 & 8 A CAMPAU S SUBDIVI-

1982 193.89 3358 LOTS 454 455 457 & 459 ALSO THAT PART OF LOTS 460 461 & 462 LYING NLY OF A LINE EXT ELY FROM A PT ON W LINE OF LOT 460 WHICH IS 63.5 FT N FROM SW COR OF LOT 162 TO A PT ON E LINE OF LOT 461 WHICH IS 71.54 FT N FROM SE COR **OF LOT 462** DORAN'S ASSESSORS PLAT NO.15

1982 1550.68 3359 W 103 1/2 FT OF LOT 6 PERKIN S SUBDIVISION OF LOT 1 A CAMPAU S SUBD N

1982 123.16 3360 LOT 496 DORAN S ASSESSOR S PLAT NO 15 OF LOTS 2, 3, 4, 5 & 6 OF A CAMPAU SUBDIVISION OF THE W 1/2 OF THE DORAN S ASSESSOR S PLAT NO 21 SW 1/4 SEC 31 T7N R11W 1982 172.67 DORAN S ASSESSOR S PLAT NO 15 OF LOTS 2, 3, 4, 5 & 6 OF A CAMPAU SUBDIVISION OF THE W 1/2 OF THE W 1/4 SEC 31 T7N R11W 1982 299.98 3362 N 29 FT OF LOT 27 & E 40 FT

ILBERT S SUBDIVISION F LOTS 7 & 8 A CAMPAU S SUBDIVI- BURCH ADD 1982 109.00 3363 LOT 27 EXCEPT N 29 FT

GILBERT S SUBDIVISION 3364 LOT 511 OF LOTS 2, 3, 4, 5 & 6 OF A CAMPAU S SUBDIVISION OF THE W 1/2 OF THE WHITE & CODY S ADDITION SW 1/4 SEC 31 T7N R11W 1982 498.01 MARY A ALGER SUBD N OF LOT 6 BLK 2 GEO CAMPAU PLAT 1982 73.67

MARY A ALGER SUBD N OF LOT 6 BLK 2 GEO CAMPAU PLAT 1982 3367 LOTS 20 & 21 MARY A ALGER SUBDIVISION 1982 370.71 3368 N 37 FT OF LOT 4 & N 37 FT OF E 21 FT OF LOT 5

POWELL S SUBD N OF LOT 5 BLK 2 GEO CAMPAU S ADDI-1982 123.16 3369 N 33 FT OF E 90 FT OF LOT 1 H H CHIPMAN & CO S ADDITION POWELL S SUBD N OF LOT 5 BLK 2 GEO CAMPAU S ADDI-

3370 S 32 FT OF N 34 FT OF E 90 FT OF LOT 2 POWELL S SUBD N OF LOT 5 BLK 2 GEO CAMPAU S ADDI-

3371 PART OF LOT 2 COM 32 FT N OF SE COR SD LOT TH W 90 FT S 32 FT F 90 FT N TO REG

3373 LOT 11 1982 26.71

CITY OF GRAND RAPIDS TOWN 7 NORTH RANGE 11 WEST

& PARCEL 13 FT N & S BY 30.75 FT E & W ADJ SD LOT ON THE S BEING PART OF LOT 4 GEO CAMPAU PLAT 1982 127.95 3375 S 1/2 OF LOT 1 1982 17.88 3376 LOT 2 **R C LUCES SUBDIVISION** 1982 321.21 3377 PART OF LOTS 17 & 18 **R C LUCE S SUBDIVISION** & PART OF LOT 4 GEO CAMPAU PLAT COM 7 FT N OF NW COR SD LOT 18 TH E 41 FT S 67 FT W 41 FT N 67 FT 1982 435.41 3378 LOT 13 HOUSEMAN S SUBDIVISION OF LOT 2 BLK 1 GEORGE CAMPAU PLAT 1982 364.99 3379 LOT 531 DORAN S ASSESSOR S PLAT NO 16 OF PART OF LOT 1 OF GEORGE CAM-PAU S PLAT 1982 54.74 3380 LOTS 620 & 621 OORANS ASSESSORS PLAT NO 19 OF LOTS 13, 14 & 15 OF A CAMPAUS SUBDIVISION OF THE W 1/2 OF THE SEC 31 T7N R11W 1982 349.50 LOT 622 DORAN S ASSESSOR S PLAT NO 19 OF LOTS 13, 14 & 15 OF A CAMPAU S SUBDIVISION OF THE W 1/2 OF THE SEC 31 T7N R11W 1982 18.39 3382. LOT 16 MORGAN & PIERCE S SUBDIVISION OF LOT 16 ANTOINE CAMPAUS 1982 328.27 3383 LOT 6 BLK 1 FRALICK S SUBDIVISION OF LOTS 17, 18& 20 A CAMPAU S ADD 1982 328.27 3384 E 93 FT OF LOT 1 BLK 1 FRALICK S SUBDIVISION OF LOTS 17, 18 & 20 A CAMPAU S AD-1982 469.73 3385 E 54.1 FT OF W 71.1 FT OF N 19.76 FT OF LOT 8 BARNETT'S SUBDIVISION 3386 LOT 8 EX W 17 FT & EX N 19.76 FT OF W 54.1 FT OF REMAINDER ALSO LOT 9 EX S 1 FT & EX W 17 FT OF BARNETT'S SUBDIVISION 1982 589.98 3387 LOTS 1 & 2 BLK 3 FRALICK S SUBDIVISION OF LOTS 17, 18 & 20 A CAMPAU S AD-1982 759.71 3388 LOT 6 & S 1/2 OF LOT 5 FAHRBACH S SUBDIVISION OFLOT 21 A CAMPAU S SUBDIVISION 1982 399.00 WATSON & WESTON ADDITION 1982 250.46 3390 LOT 45 WATSON & WESTON ADDITION LOT 5 3391 LOT 18 WATSON & WESTON ADDITION 3440 PART OF SE 1/4 OF 3392 W 40 FT OF LOTS 35 & 38 WATSON & WESTON ADDITION 3393 LOT 12 WATSON & WESTON ADDITION 3441 LOT 3 3394 LOT 25 WATSON & WESTON ADDITION 3442 LOT 6 WATSON & WESTON ADDITION 3396 LOT 37 WATSON & WESTON ADDITION 3397 LOT 18 GRAFF ADDITION 3396 LOT 677 1982 229.24 W W TANNER S ADDITION 1982 505.09 3399 W 42 FT OF LOT 10 BLK 1 MAC LAREN S ADDITION 1982 144.37 3400 LOT 50 EXCEPT E 6 FT FOR ALLEY WHITE & CODY S ADDITION 1982 377.77 3401 LOT 10 EXCEPT W 6 FT FOR FOX & BURCH S SUBD N OF FOX & 1982 91.12 3402 LOT 44 EXCEPT W 6 FT FOR WHITE & CODY S ADDITION OF LOTS 7 & 8 A CAMPAU S SUBDIVI-SION 3403 LOT 40 EXCEPT W 6 FT FOR 1982 200.97 WHITE & CODY S ADDITION 1982 200.97 DORAN S ASSESSOR S PLAT NO 15 3404 LOT 58 EXC THE E 6 FT FOR 1982 455.59 3405 LOT 16 EXCEPT E 6 FT FOR WHITE & CODY S ADDITION 1982 222.18 3406 LOT 18 EXCEPT E 6 FT FOR WHITE & CODY S ADDITION 1982 82.91 3407 LOT 2 EXCEPT W 6 FT FOR WHITE & CODY S ADDITION 1982 208.03 3408 N 22.5 FT OF W 105 FT OF LOT 1 BLK 2 & S 22.5 FT OF W 105 FT OF LOT 2 BLK 2 MAC LAREN S ADDITION 1982 170.40 1982 158.54 3410 LOT 13 H H CHIPMAN & CO S ADDITION 1982 100.50 3411 S 95 FT OF LOT 1 H H CHIPMAN & CO S ADDITION 1982 172.67 1982 77.35 H H CHIPMAN & CO'S ADDITION E POWELL S SUBD N OF LOT 5 BLK 2 GEO CAMPAU S ADDI-TION 3416 S 40 FT OF LOTS 5 & 6 H H CHIPMAN & CO S ADDITION

CITY	O	FG	IR.	AN	D	R/	API	D	8
TOWN	7	NC)R	TH	R	A	NG	Ë	11

3419 LOT 2 WINEGAR & STEVEN S ADDITION 3420 S 40 FT OF E 85 FT OF LOT 11 BLK 2 MAC LAREN S ADDITION 1982 243.39 3421 LOT 37 H H CHIPMAN & CO S ADDITION 1982 23.88 3422 W 40.8 FT OF LOT 13 WINEGAR & STEVEN S ADDITION 1982 381.32 3428, PART OF LOT 2 BLK 1 COM 30 FT S OF NW COR OF SD LOT 2 TH S 30 FT E 142.7 FT TO SE COR OF SD LOT 2 N 20 FT W 42 FT N 10 FT W TO FRALICK S ADDITION 1982 356.58 3424 LOT 10 BLK 1 FRALICK S ADDITION 1982 547.54 3425 LOT 22 BLK 1 FRALICK S ADDITION 1982 47.13 3426 LOT 16 BLK 1 FRALICK S ADDITION 3427 N 40 FT OF LOTS 13& 14 BLK3 FRALICK S ADDITION 3428 PART OF LOTS 3 & 4 BLK 2 COM 39 2/3 FT N OF SW COR OF SD LOT 4 TH N 39 2/3 FT E 102.7 FT S 39 2/3 FT FRALICK S ADDITION 1982 299.98 3429 LOT 6 BLK 2 FRALICK S ADDITION 1982 413.14 430 LOT 9 BLK 2 FRALICK S ADDITION 3431 LOT 22 BLK 2 & W 5 FT OF LOT 21 BLK 2 FRALICK S ADDITION 1982 547.54 3432 LOT 20 BLK 2 FRALICK S ADDITION 1982 441.43 3433 N 39 FT OF LOTS 14& 15 BLK 2 FRALICK S ADDITION 3434 LOT 1 BLK 2 EX N 40 FT OF W 52.7 FT ALSO LOT 2 BLK 2 EX S 40 FT FRALICK S ADDITION 3435 E 40 FT OF LOTS 1 & 2 BLK 2 ALSO LOT 5 BLK 2 FRALICK S ADDITION 3436 S 34 FT OF LOT 14 BLK 4 & S 34 FT OF THAT PART OF LOT 13 BLK 4 LYING W OF UNION AVE FRALICK S ADDITION 1982 314.12 3437 E 20 FT OF LOT 18 & W 20 FT OF LOT 17 CHARLES JONES ADDITION 1982 28.38 3438 E 40 FT OF LOT 16 CHARLES JONES ADDITION 1982 231.95 3439 W 10 FT OF LOT 4 & E 30 FT OF 1982 236.33 CHARLES JONES ADDITION 1982 29.48 1982 158.54 SEC 31 T7N R11W COM 50 FT S OF SE COR DELAWARE ST & MADISON AVE TH S 50 FT E 115 1982 144.37 FT N 50 FT W TO BEG 1982 35.95 1982 459.07 W W TANNER S ADDITION 1982 427.30 1982 246.38 W W TANNER S ADDITION 3443 LOT 7 1982 384.85 MC ELWEE S ADDITION 1982 342.47 W W TANNER S ADDITION 3444 LOT 24 1982 229.24 1982 87.79 W W TANNER S ADDITION 1982 399.00 3445 PART OF LOTS 31 & 32 & PART OF W 1/2 OF SE 1/4 OF SE 1 T7N R11W COM 4 FT W OF SE COF SD LOT 31 TH N LY TO A PT ON N LINE SD LOT 32 WHICH IS 4 FT E OF NW COR SD LOT 32 TH W TO NW COR SD LOT 31 TH S 124 FT TH E TO BEG 1982 370.71 3446 LOT 41 W W TANNER S ADDITION 3447 LOT 26 W W TANNER S ADDITION 1982 40.57 3448 PART OF LOTS 25, 26 & 27 COM 42 FT S OF SE COR UNION AVE & FRANKLIN ST TH E 80 FT S 18 FT E 40 FT S 23 FT W TO A PT 43 FT S OF BEG N TO BEG NORTHRUP S FOURTH ADDITION 1982 196.91 TION 3449 LOT 30 & S 6 FT OF LOT 29 NORTHRUP S FOURTH ADDITION 3498 L 3450 E 1/2 OF LOT 31 NORTHRUP S FOURTH ADDITION
 1982
 582.89
 3499
 N 30 FT OF LOT 1 & S 10 FT OF

 3451
 W 38 FT OF LOT 23
 LOT 2 EXCEPT N 4 INCHES OF E 76 FT

 NORTHRUP S FOURTH ADDITION
 OF S 10 FT OF SD LOT 2
 3452 LOT 35 NORTHRUP S FOURTH ADDITION 3453 LOT 39 1982 431.32 AIKIN SADDITION 1982 138.98 NORTHRUP S FOURTH ADDITION 1982 69.54 TION 3454 W 40 FT OF LOT 11 NORTHRUP S FOURTH ADDITION 3502 L
 1982
 618.24
 J A GIDDINGS HALL STREET ADDI-TION

 3455
 LOT 49 & W 4 FT OF LOT 50 NORTHRUP S FOURTH ADDITION
 TION
 1982
 12.56
 1982 469.73 3456 E 30 FT OF LOT 9 & PART OF LOT 10 COM AT NW COR OF SD LOT 10 TH E 20 FT TH S LY TO A PT ON S LINE OF SD LOT 10 WHICH IS 16 FT E OF SW COR OF SD LOT 10 TH W 18 FT TO SW COR OF SD LOT 10 TH N TO L S PROVIN S SECOND ADDITION 1982 703.12 3457 LOT 58 L S PROVIN S SECOND ADDITION 1982 172.67 3412 LOT 3 & S 8 FT OF VAC ALLEY ADJ SAME ON N 3458 W 62 FT OF LOTS 16 & 17 L S PROVIN S SECOND ADDITION 1982 466.67 1982 540.45 3459 E 54 FT OF LOTS 16 & 17 L S PROVIN S SECOND ADDITION
 OF LOT 5 BLK 2 GEO CAMPAU S ADDI-TION
 3414
 N 46 FT OF LOTS 5 & 6 & 5 & 8 FT OF VACATED ALLEY ADJ SAME ON N
 3460
 E 76.75 FT OF S 42 FT OF LOT 29 L S PROVIN S SECOND ADDITION

 1982
 377.77
 H H CHIPMAN & CO S ADDITION
 1982
 181.74

 ION
 1982
 377.77
 I H CHIPMAN & CO S ADDITION
 OF LOTS 43, 44 & 45

 3372
 PART OF LOTS 13, 14 & 15 COM
 3415
 N 55 FT OF S 95 FT OF LOTS 5
 OF LOTS 43, 44 & 45

 132
 FT S OF SW COR CASS AVE &
 3415
 N 55 FT OF S 95 FT OF LOTS 5
 OF LOTS 43, 44 & 45

 POWELL ST TH W 82.38
 ST N 41 FT E
 3415
 N 55 FT OF S 95 FT OF LOTS 5
 1982
 688.98

 POWELL ST TH W 82.38
 FT N 41 FT E
 A H CHIPMAN & CO S ADDITION
 3462
 LOT 37 & E 15 FT OF LOT 38

 R2 38 FT S 41 FT TO BEG
 1982
 314.12
 SPROVIN S SECOND ADDITION

 3417
 LOT
 7
 BLK
 2
 EXC
 S
 45
 FT

 THEREOF
 MAN
 CO
 S
 ADDITION
 3463
 E
 50
 FT
 OF
 LOTS
 31
 32
 & 33

 1982
 66.59
 L
 S
 PROVIN
 S
 S
 COND
 ADDITION
 3373LOT 11
R C LUCE S SUBDIVISIONTHEREOF
MAC LAREN S ADDITIONLOT 65 COM AT NE COR SD LOT 65 TH
WA3 FT S 89 FT E 3 FT S 43 FT E 30
FT TH N 132 FT TO BEG
L S PROVIN S SECOND ADDITION3513E 50 FT OF S 1/2 OF LOT
S 1/2 OF LOT 5 T/2 OF LOT
S 1/2 OF LOT
S 1/2

CITY OF GRAND RAPIDS TOWN 7 NORTH RANGE 11 WEST 3465 W 48 FT OF LOT 5 & E 2 FT OF THOMAS PECK ADDITION 3466 LOT 2 L S PROVIN S ADDITION 1982 87.34 3467 LOT 7 L S PROVIN S ADDITION 3468 LOT 23 L S PROVIN S ADDITION 3469 LOT 18 L S PROVIN S ADDITION 3470 LOT 20 L S PROVIN S ADDITION 3471 LOT 30 L S PROVIN S ADDITION 3472 LOT 32 L S PROVIN S ADDITION 3473 LOT 36 L S PROVIN S ADDITION 3474 LOT 688 DORAN S ASSESSOR S PLATNO 22 1982 1529.64 3475 LOT 719 DORAN S ASSESSOR S PLATNO 22 1982 186.83 3476 LOT 734 DORAN S ASSESSOR S PLATNO 22 1982 193.89 3477 LOT 735 DORAN S ASSESSOR S PLATNO 22 1982 321.21 3478 W 60 FT OF LOT 738 DORAN S ASSESSOR S PLAT NO 22 1982 126.29 3479 LOT 60 EXC COM AT NW COR OF SD LOT TH S ALONG W LINE OF SD LOT TO SW COR OF SD LOT TH E 2.5 FT ALONG S LINE OF SD LOT TH N LY TO A PT ON N LINE OF SD LOT WHICH IS 3 FT E OF BEG TH W TO BEG L S PROVIN S ADD 3480 E 42.7 FT OF LOT 1 & E 42.7 FT OF N 22 FT OF LOT 2 FRALICK & WORDEN S ADDITION 1982 130.24 3481 W 1/2 OF LOTS 6, 7 & 8 FRALICK & WORDEN SUBDIVISION OF LOTS 6 TO 23 INCLUSIVE OF FRALICK & WORDEN S ADDITION 3482 LOT 3 MC ELWEE S ADDITION 3483 E 16 2/3 FT OF LOT 4 & W 16 2/3 FT OF LOT 5 MC ELWEE S ADDITION 1982 24.86 3484 LOT 7 MC ELWEE S ADDITION 3485 W 1/2 OF LOT 9 & W 1/2 OF S 16 FT OF LOT 10 FRALICK & WORDEN SUBDIVISION OF & WORDEN S ADDITION ADJ SD PARCEL ON THE W 1982 31.59 3486 LOT 16 FRALICK & WORDEN SUBDIVISION OF LOTS 6 TO 23 INCLUSIVE OF FRALICK & WORDEN S ADDITION 3487 LOT 21 FRALICK & WORDEN SUBDIVISION OF LOTS 6 TO 23 INCLUSIVE OF FRALICK & WORDEN S ADDITION 3488 LOT 19 3489 LOT 2 WESTON & LOW S ADDITION 3490 W 85 FT OF LOT 6 WESTON & LOW S ADDITION 1982 220.93 3491 LOT 10 WESTON & LOW S ADDITION 1982 30.41 3492 LOT 51 WESTON & LOW S ADDITION 1982 172.67 3493 LOT 26 WESTON & LOW S ADDITION 1982 130.24 3494 LOT 43 1982 200.97 WESTON & LOW S ADDITION 3495 LOT 39 WESTON & LOW S ADDITION WESTON & LOW S ADDITION 3498 LOT 8 1982 582.89 J A GIDDINGS HALL STREET ADDI-TION 1982 582.89 AIKIN SADDITION 3500 E 11 FT OF N 1/2 OF LOT 15 & W 29 FT OF N 1/2 OF LOT 16 3501 LOT 14 J A GIDDINGS HALL STREET ADDI-3502 LOT 15 AIKINSADDITION 1982 264.63 3504 LOT 19 & E 10 FT OF W 17 FT OF S 1/2 OF LOT 17 OF AIKIN S ADDITION 1982 158.54 3506 LOT 728 DORAN S ASSESSOR S PLAT NO 22 1982 236.33 3507 LOT 740 DORAN S ASSESSOR S PLAT NO 22 1982 215.10 3508 S 1/2 OF W 100 FT OF LOT 14 BLK 2 & N 1/4 OF W 100 FT OF LOT 15 FISHER SADDITION 1982 193.89 3509 PART OF LOTS 10 & 11 BLK 2 COM AT NE COR LOT 10 TH W 55 FT S 55 2/3 FT W 5 FT S 35 FT E 60 FT N FISHER SADDITION 1982 667.77 3510 LOT 9 BLK 2 FISHER SADDITION 1982 660.70 3511 LOT 8 BLK 2 FISHERSADDITION 1982 745.58 3512 LOT 7 BLK 2 FISHERSADDITION 1982 469.05 3513 E 50 FT OF S 1/2 OF LOT 14 BLK

e superiore charges Due e superiore charges Due in Sald Years Dollars Cents

CITY OF GRAND RAPIDS TOWN 7 NORTH RANGE 11

Totals of Taxes,

Interest and

576 LOT 20 BLK 1 BARCLAY & STEVENS ADDITION 1982 625.31 3577 LOT 12 BLK 1 BARCLAY & STEVENS ADDITION 3578 LOT 9 BLK 1 1982 61.41 BARCLAY & STEVENS ADDITION 1982 427.30 3579 LOT 5 BLK 1 **BARCLAY & STEVENS ADDITION** 1982 14.29 3580 LOT 22 BLK 1 BARCLAY & STEVENS ADDITION 1982 483.29 3581_ LOT 19 BLK 1 BARCLAY & STEVENS ADDITION 3582 LOT 18 BLK 1 1982 710.19 BARCLAY & STEVENS ADDITION 1982 604.10 3583 LOT 7 BLK 1 BARCLAY & STEVENS ADDITION 3584 N 15 FT OF LOT 3 BLK 1 ALSO BARCLAY & STEVENS ADDITION 1982 476.82 3585 PART OF S 1/2 OF NW 1/4 OF SEC 32 T7N R11W COM AT SE COR EASTERN AVE HERMAN ST TH E 54 FT S 100 FT W 54 FT N TO BEG 1982 256.99 3586 N 135 FT OF LOT 1 MARY J FINCH ADDITION 1982 703.12 DORAN S ASSESSOR S PLAT NO 11 1982 67.11 3588 N 44 FT OF LOTS 11 & 12 DOLBEE S FIRST DUNHAM FARM AD-1982 94.72 3589 LOT 9 MARY J FINCH ADDITION 1982 724.34 LOT 13 MARY J FINCH ADDITION 1982 561.70 3591 E 34 FT OF LOT 8 & W 23 FT OF DOLBEE S FIRST DUNHAM FARM AD-DITION 1982 597.03 JENKS, DREW & NICHOLS ADDITION 1982 787.98 3593 LOT 44 JENKS, DREW & NICHOLS ADDITION 1982 89.24 JENKS, DREW & NICHOLS ADDITION 1982 391.94 3595 LOT 48 JENKS, DREW & NICHOLS ADDITION JENKS, DREW & NICHOLS ADDITION 1982 368.55 JENKS, DREW & NICHOLS ADDITION 1982 696.06 DIVISION 3598 W 77.5 FT OF LOT 5 JENKS, DREW & NICHOLS ADDITION 1982 632.40 3599 LOT 12 JENKS, DREW & NICHOLS ADDITION 3600 LOT 5 1982 561.70 1982 561.70 3600 LOT 5 DOLBEE S THIRD DUNHAM FARM AD-DITION 1982 724.34 3652 S 84 3/4 FT OF LOT 43 CLOSTERHOUSE & MURRAY S SUB-1982 152.31 3601 W 40 FT OF LOT 9 3601 W 40 FT OF LOT 9 DOLBEE S THIRD DUNHAM FARM AD-FT OF E 13 FT OF LOT 44 & N 40 1982 667.77 3602 E 30 FT OF LOT 11 & W 10 FT OF LOT 12 DOLBEE S THIRD DUNHAM FARM AD- 3654 LOT 53 CLOSTERHOUSE & MURRAY S SUB-1982 667.46 3603 E 15 FT OF LOT 13 & W 20 FT OF LOT 14 DOLBEE S THIRD DUNHAM FARM AD-DORAN S ASSESSOR S PLAT NO 17 3605 LOT 1 JAMES KENNEDY S ADDITION ALSO LOT 549 OF DORAN S ASSES- KELLOGG & BEMIS ADDITION SOR S PLAT NO 17 3606 E 36 FT OF LOT 4 JAMES KENNEDY S ADDITION JAMES KENNEDY S ADDITION JAMES KENNEDY S ADDITION 1982 710.19 3660 LOT 6 SMEDLEY & RUTHVEN S SUBDIVISION 3608 LOT 559 DORAN S ASSESSOR S PLAT NO 17 1982 398.99 3609 LOT 550 DORAN S ASSESSOR S PLAT NO 17 3610 LOT 553 DORAN S ASSESSOR S PLAT NO 17 1982 582.89 3611 LOT 555 DORAN S ASSESSOR S PLAT NO 17 1982 554.61 3612 E 20 FT OF LOT 16 & W 10 FT MARY J FINCH SECOND ADDITION ANDERSON & WANDEL 5 SUDDATE 1982 462.64 3613 E 10 FT OF LOT 18 & W 30 FT OF LOT 19 EXCEPT N 30 FT OF SD KELLOGG & BEMIS ADDITION 1982 462.64 SION OF LOTS 169 TO 186 INCLUSIVE OF KELLOGG & BEMIS ADDITION PARCEL MARY J FINCH SECOND ADDITION 1982 561.70 3614 W 1/2 OF LOT 402 3614 W 1/2 OF LOT 402 DORAN S ASSESSOR S PLAT NO 12 1982 24.71 3665 LOT 158 EXCEPT W 10 FT OF S 3615 LOT 404 DORAN S ASSESSOR S PLAT NO 12 1982 620.40 3616 LOT 27 DUNHAM FARM ADD 1982 406.07 3617 LOT 427 DORAN S ASSESSOR S PLAT NO 13 1982 512.17 3618 LOT 433 ORANS ASSESSORS PLAT NO 13 & E 1.25 FT OF LOT 32 DUNHAM FARM OF LOTS 169 TO 186 INCLUSIVE OF ADDITION 1982 384.85 3619 LOT 430 DORAN S ASSESSOR S PLAT NO 13 1982 413.14 3620 LOT 23 DUNHAM FARM ADD 1982 610.29 3621 LOT 408 DORAN S ASSESSOR S PLAT NO 12 1982 448.52 3622 LOT 410 DORAN S ASSESSOR S PLAT NO 12 3623 LOT 54 DUNHAM FARM ADD 3624 LOT 35 DUNHAM FARM ADD 3625 LOT 38 DUNHAM FARM ADD 3626 LOT 41 DUNHAM FARM ADD 1982 109.03 WURZBURG S ADDITION
 3627
 LOT 438
 1982
 24.71
 MINSOR ADDITION
 1982
 674.85
 PLAT NO 14
 1982
 561.70
 3809
 LOT 9
 3857
 LOT

 3627
 LOT 438
 1982
 24.71
 3727
 LOT 25 BLK 4
 1982
 561.70
 3809
 LOT 9
 3857
 LOT

 DORAN S ASSESSOR S PLAT NO 14
 3674
 107 33
 MINSOR ADDITION
 1982
 731.40
 3769
 S 31 FT OF LOT 11 BLK 12 ALSO
 FITZPATRICK S ADDITION
 JOHN E 1

 1982
 561.70
 1982
 561.70
 3728
 LOT 23 BLK 4
 1982
 731.40
 3769
 S 31 FT OF LOT 11 BLK 12 ALSO
 FITZPATRICK S ADDITION
 JOHN E 1

 1982
 561.70
 1982
 533.37
 SUBD N
 3728
 LOT 23 BLK 4
 N 10 FT OF LOT 12 BLK 12
 1982
 533.37
 SUBD N

CITY OF GRAND RAPIDS TOWN 7 NORTH RANGE 11 WEST DORAN S ASSESSOR S PLAT NO 14 1982 639.47 DUNHAM FARM ADD 1982 582.89 3630 LOT 66 & E 2 FT OF LOT 65 DUNHAM FARM ADD 1982 92.82 3631 LOT 32 MARY J FINCH THIRD ADDITION 1982 604.10 3632 LOT 30 MARY J FINCH THIRD ADDITION 1982 604.10 3633 LOT 21 DOLBEE S THIRD DUNHAM FARM AD-DITION 1982 561.70 3634 LOT 15 MARY J FINCH THIRD ADDITION 1982 229.24 3635 LOT 46 & W 5 FT OF LOT 47 DOLBEE S THIRD DUNHAM FARM AD-DITION 1982 707.03 3636 S 45 FT OF N 90 FT OF LOT 1 MARY J FINCH THIRD ADDITION 1982 589.98 DORAN S ASSESSOR S PLAT NO 17 1982 281.56 3638 LOT 580 DORAN S ASSESSOR S PLAT NO 17 1982 731.40 3639 \$ 1/2 OF LOT 8 & S 1/2 OF E 1.85 FT OF LOT 7 KNAPP & RICHENS ADD 1982 554.61 3640 LOT 590 DORAN S ASSESSOR S PLAT NO 17 3641 LOT 10 1982 39.67 HAWES SUBDIVISION 1982 516.34 3642 LOT 17 HAWESSUBDIVISION 1982 671.18 3643 LOT 18 HAWES SUBDIVISION 1982 14.07 3644 E 10 FT OF LOT 2 & W 30 FT OF KELLOGG & BEMIS ADDITION 1982 851.66 3645 S 85 FT OF LOT 48 **KELLOGG & BEMIS ADDITION** 1982 639.47 3646 LOT 45 **KELLOGG & BEMIS ADDITION** 1982 660.70 3647 LOT 10 CLOSTERHOUSE & MURRAY S SUB-DIVISION 1982 108.12 3648 LOT 18 CLOSTERHOUSE & MURRAY S SUB-DIVISION 3649 S 40 FT OF LOT 29 & S 40 FT OF 1982 434.36 W 25 1/2 FT OF LOT 30 CLOSTERHOUSE & MURRAY S SUB-DIVISION 1982 91.35 3650 LOT 40 CLOSTERHOUSE & MURRAY S SUB-1982 837.52 3651 N 40 FT OF LOT 43 & N 40 FT DIVISION DIVISION 1982 497.16 CLOSTERHOUSE & MURRAY S SUB-1982 703.12

 3654 LOT 53
 1982 703.12

 3654 LOT 53
 1982 703.12

 CLOSTERHOUSE & MURRAY S SUB-DIVISION
 1982 84.84

 3655 S 41 1/2 FT OF LOTS 97 & 98
 1982 84.84

 S655 S 41 1/2 FT OF LOTS 97 & 98
 1982 104.24

 1982 104.24
 1982 766.79

 2656 F 40 FT OF LOT 104
 104.24

 1982 640.93 3656 E 40 FT OF LOT 104 KELLOGG & BEMIS ADDITION 1982 73.12 3657 LOT 105
 KELLOGG & BEMIS ADDITION
 3700
 LOT 44
 1048.32
 1982
 68

 3658
 LOT 106
 1982
 582.89
 O C KELLOGG S ADDITION
 3755
 S 40 FT OF LOT 2
 3793
 107 6
 1982
 68

 3658
 LOT 106
 1982
 851.66
 PECK & VEENBOER S SECOND ADDI ESTELLE S SECOND ADDI 1982 717.28 KELLOGG & BEMIS ADDITION 1982 739.43 1982 625.31 3659 N 1/2 OF S 2/3 OF LOTS 143 & 1982 83.19 KELLOGG & BEMIS ADDITION 1982 667.77 1980 601.95 1981 864.60

SOR S PLAT NO 17 3661 LOT 9 2261.62 1982 566.81 SMEDLEY & RUTHVEN S SUBDIVISION 1982 745.58 3662 N 85 FT OF LOT 145 KELLOGG & BEMIS ADDITION 1982 639.47 3663 N 85 FT OF LOT 146 **KELLOGG & BEMIS ADDITION** 1982 575.82 3664 LOT 23 ANDERSON & WANDEL S SUBDIVI-1981 518.96 1982 575.82 TOTAL

1982 795.07 TOTAL

KELLOGG & BEMIS ADDITION 3666 LOT 14 1982 787.98 ANDERSON & WANDEL S SUBDIVI-OF LOTS 169 TO 186 INCLUSIVE OF KELLOGG & BEMIS ADDITION 1982 901.15 3667 LOT 13 ANDERSON & WANDEL S SUBDIVI-**KELLOGG & BEMIS ADDITION** 3668 LOTS 5 & 6 1982 102.85 TEACHOUT MARVIN & FOGG ADD 1982 816.28 3669 W 36 FT OF LOT 22 TEACHOUT, MARVIN AND FOGG SUB-DIVISION OF J A GIDDINGS LOGAN ST ADD N 1982 759.71 3670 N 39 FT OF LOT 13 CLOSTERHOUSE S SUBD N 1982 604.10 OF CROSS ADD N 3671 LOT 3 EXCEPT N 63.16 FT 1982 137.30 WURZBURG S ADDITION 3672 N 26 2/3 FT OF LOT 12 LYING W 1982 519.22 OF E CITY LIMITS WURZBURG S ADD 1982 145.28 3673 S 13 1/3 FT OF LOT 12 & N 13 1/3 FT OF LOT 13 LYING W OF E CITY LIMITS

CITY OF GRAND RAPIDS TOWN 7 NORTH RANGE 11 WEST

Totals of Taxes,

Interest and

Charges Due in Said Years

Totals of Taxes,

Interest and

Charges Due in Said Years

OF J A GIDDINGS LOGAN ST ADD N 1982 95.06 3675 W 38 FT OF LOT 50 EACHOUT, MARVIN AND FOGG SUB-OF J A GIDDINGS LOGAN ST ADD N 1982 773.85 LOSTERHOUSE S SUBD N OF CROSS ADD N

3677 N 20 FT OF LOT 48 & S 20 FT

OF LOT 49 **B F WASHBURN S SUBDIVISION** 1982 766.79 3678 S 40 FT OF LOT 38 **B F WASHBURN S SUBDIVISION** 1982 681.91 3679 S 50 FT OF LOT 22 **B F WASHBURN S SUBDIVISION** 1982 145.06 3680 N 1/2 OF LOT 21 **B F WASHBURN S SUBDIVISION** 1982 90.90 3681 S 20 FT OF W 92 FT OF LOT 12 & N 20 FT OF W 92 FT OF LOT 13 **B F WASHBURN S SUBDIVISION** 1982 100.38 3682 LOT 7 **KELLOGG & BEMIS SECOND ADDI-**TION 1982 604.10 3683 LOT 8 **KELLOGG & BEMIS SECOND ADDI-**TION 1982 660.70 3684 LOT 12 KELLOGG & BEMIS SECOND ADDI-TION 1982 738.49 3685 S 42 FT OF LOTS 57 & 58 KELLOGG & BEMIS SECOND ADDI-TION 1982 849.90 3686 LOT 51 KELLOGG & BEMIS SECOND ADDI-TION 1982 639.47 3687 S 40 FT OF LOTS 16 & 17 KELLOGG & BEMIS SECOND ADDI-TION 3688 LOT 26 KELLOGG & BEMIS SECOND ADDI-TION 1982 315.72 3689 LOT 41 KELLOGG & BEMIS SECOND ADDI-TION 1982 780.94 3690 LOT 65 KELLOGG & BEMIS SECOND ADDI-TION 1982 448.52 KELLOGG & BEMIS SECOND ADDI-TION 1982 561.70 3692 LOT 72 KELLOGG & BEMIS SECOND ADDI-TION 1982 119.48 3693 N 40 FT OF LOTS 102 & 103 KELLOGG & BEMIS SECOND ADDI-TION KELLOGG & BEMIS SECOND ADDI-TION OF EASTERNAVE T 1982 964.82 3695 LOT 82 KELLOGG & BEMIS SECOND ADDI-3751 LOT 5 BLK 1 EAST STREET ADDITION 1982 335.33 1982 561.70 3752 LOT 7 BLK 1 EAST STREET ADD 3696 LOT 99 KELLOGG & BEMIS SECOND ADDI-TION 3699 LOT 45 O C KELLOGG S ADDITION 1982 98.41 3700 LOT 44 3701 LOT 5 TION 1978 248.89 3794 LOT 168 J A GIDDINGS FIFTH AVENUE ADDI- 1979 416.52 ESTELLE S ADDITION 3701 LOT 5 1982 228.20 3702 W 44.7 FT OF LOT 15 J A GIDDINGS FIFTH AVENUE ADDI-& W 44.7 FT OF LOT 35 CLOS-TERHOUSE S SUBD N OF CROSS AD- 3756 PART OF SW DITION R11W COM AT NW COR LOT 17 BLK 2 1982 533.73 EAST ST ADD TH W 37.5 FT S 94 FT E 3703 E 84 FT OF LOT 35 CLOSTERHOUSE S SUBD N OF CROSS ADD N & E 84 FT OF LOT 15 J A GIDDINGS 5TH AVE ADDITION 1982 39.67 3704 LOT 22 J A GIDDINGS FIFTH AVENUE ADDI-

TION 1982 1049.70 3705 E 97 FT OF LOT 1 BLK 1 WINSOR ADDITION 1982 160.41 3706 N 6 FT OF LOT 7 BLK 1 & S 28 FT OF LOT 6 BLK 1 WINSOR ADDITION 1982 259.83 3707 LOT 10 BLK 1 WINSOR ADDITION 1982 738.49 3708 W 44 FT OF LOTS 23 & 24 BLK 1 WINSOR ADDITION 1982 717.28 3709 E44FT OF LOTS 23 & 24 BLK 1 WINSOR ADDITION 1982 456.50 3710 LOT 19 BLK 1 WINSOR ADDITION 1982 818.13 3711 LOT 5 BLK 2 WINSOR ADDITION 1982 589.98 3712 N 1/2 OF S 88 FT OF LOTS 13 & 14 BLK 2 WINSOR ADDITION 1982 639.47 3713 S44 FT OF LOTS 13& 14 BLK2 WINSOR ADDITION 1982 646.56 3714 LOT 12 BLK 2 WINSOR ADDITION 1982 634.31 3715 S 52 FT OF LOT 7 BLK 2 WINSOR ADDITION 1982 667.77 3716 S 44 FT OF LOT 8 BLK 2 & S 44 FT OF E 2 FT OF LOT 9 BLK 2 WINSOR ADD 3717 LOT 8 BLK 9 & E 14 FT OF LOT WINSOR ADDITION 1982 138.73 3718 S44FT OF LOTS 13& 14 BLK3 WINSOR ADDITION 1982 597.03 3719 LOT 10 BLK 3 WINSOR ADDITION 1982 587.74 3720 N 40 FT OF LOTS 8 & 9 BLK 3 1982 795.07 VINSOR ADDITION 3721 S44FT OF LOTS 21 & 22 BLK 8 1982 490.94 WINSOR ADDITION 3722 LOT 9 BLK 8 1982 536.37 WINSOR ADDITION 3723 N 90 FT OF LOT 10 BLK 8 EX-CEPT COM AT NE COR OF SD LOT TH S 90 FT W 2 FT NE LY TO BEG WINSOR ADDITION 1982 660.70

HARRIET P WINSOR S ADDITION 1982 593.51 3738 LOT 1 BLK 1 & E 1/2 OF LOT 2 MOODY SADDITION 1982 858.73 3739 S 46 FT OF LOTS 5 & 6 BLK 1 MOODY S ADDITION 1982 317.22 3740 E 40.6 FT OF LOT 9 BLK 1 MOODY S ADDITION 1982 961.17 3741 N 80 FT OF LOT 1 BLK 2 HARRIET P WINSOR S ADDITION 1982 573.67 3742 LOT 27 H P SNYDER S ADDITION

3743 PART OF LOTS 1 & 2 BLK 3 COM ON W LINE NELANI OF S LINE PRINCE TH W 88 FT TH N 43 HARRIET P WINSO

3747 LOT 47 1982 363.64 H P SNYDER S ADDITION 1982 603.64 3748 LOT 55 **H P SNYDER S ADDITION** 1982 759.71

3749 PART OF LOTS 3 & 4 BLK 1 EAST STREET ADDITION PART OF SW 1/4 OF SEC 32 T7N R11W COM 2.46 FT S OF SW COR SD LOT 3 TH E LY TO A PT 3.25 FT E OF SW COR SD LOT 4 TH N 40 FT W LY

TO A PT 40 FT N OF BEG TH S TO BEG 1982 346.57 3750 PART OF LOTS 1, 2, 3 & 4 BLK 1 COM ON S LINE OF ALEXANDER ST 73 FT E OF NW COR OF SD LOT 1 TH E ON SD STREET LINE 40.25 FT TO A PT 36 FT W OF NE COR OF SD LOT 4 TH S PAR WITH E LINE OF SD LOT 4 92 FT TH W LY 40.75 FT ON A LINE WHICH LINE WHEN EXTENDED INTER-SECTS E LINE OF EASTERN AVE AT A PT 37.54 FT N OF SW COR OF SD LOT 3 TH N PAR WITH EASTERN AVE 40.84

 3651
 N 40 FT OF LOT 43 & N 40 FT
 100
 1982
 498.01
 51 FT TH W PAR WITH EASTERN AVE 40.84

 OF W 27 FT OF LOT 44
 3694
 N 84 FT OF LOT 74 & N 84 FT
 2, 0.9 FT TO A PT 71.6 FT E OF E LINE

 OF W 20 FT OF LOT 75
 OF W 20 FT OF LOT 75
 OF EASTERN AVE TH N LY 52 FT MORE

 3751 LOT 5 BLK 1 1982 439.40 3787 LOT 13 EAST STREET ADDITION

3753 N 74.5 FT 1982 667.77 MEDLER S ADDIT

15 BLK 2

EAST STREET ADDITION 1982 519.22 3758 PART OF LOTS 11 & 12 BLK 2 COM 3 FT W OF SW COR SD LOT 11 TH N 56 FT TH NW LY 12 FT TO W LY LINE SD LOT 11 TO A PT WHICH IS 68 FT N OF S LINE SD LOT 11 TH N LY ALONG W LY LINE SD LOT 11 TO A PT WHICH IS 20 FT DUE S OF N LINE SD OT 11 TH W TO W LY LINE SD LOT 12 TH SE LY ALONG W LY LINE SD LOT 12 TO SW COR THEREOF TH E 41 FT

EAST STREET ADDITION 1982 420.21 3759 S 60 FT OF LOT 3 BLK 1 CAMPBELL & UNDERWOOD S WINDSOR PARK ADDITION 1982 589.98

3760 LOT 744 DORAN S ASSESSOR S PLAT NO 23 3761 LOT 14 1982 512.17 PECK & VEENBOER S SECOND ADDI- DORANS ASSESSORS PLAT NO.28

3762 PART OF LOT 18 COM AT SE COR THEREOF TH W 149 FT N 22 FT NE LY 122 FT TO W LY LINE KALAMAZOO AVE AT A PT 82 FT NW Y FROM BEG TH SE LY TO BEG PECK & VEENBOER S SECOND ADDI-

1982 69.02 3763 LOT 6 BLK 1 CAMPBELL & UNDERWOOD S RE-PLATTED ADDITION 1982 498.01 3764 S 37 11/12 FT OF LOT 3 BLK 1 JOHN T MILLER S ADDITION 3765 S 46.5 FT OF W 66 FT OF LOT 6 JOHN T MILLER S ADDITION 1982 568.73 3766 E 20 FT OF LOT 11 BLK 1 & W 15 FT OF LOT 14 BLK 1 JOHN T MILLER S ADDITION 1982 540.45
 WINSOR ADDITION
 1982
 597.03
 3768
 E 1/2 OF LOTS 19 & 20 BLK 3
 LOT 18 ELLEN REEN S ADD TH S 165

 S726
 LOT 26 BLK 4
 1982
 597.03
 3768
 E 1/2 OF LOTS 19 & 20 BLK 3
 FT TO SE COR SD LOT 18 TH E 50 FT

 S727
 LOT 25 BLK 4
 1982
 674.85
 PLATTED ADDITION
 1080
 50 FT TO BEG

BLK 1

Supplement To The Gr	and Valley Ledger - Wednesday, F	February 6, 13, 20, 1985 - Page 27
Sale Mo. Description or Parcel Sec. or Bit. Acres Sec. or Bit. Acres Parcel interest and Cyters Pollars Cyters Dollars Cutton Dollars Cutton Dollars Cutton Dollars Cutton Dollars Cutton Dollars Cutton Dollars Cutton Dollars Cutton Dollars Cutton Dollars Cutton Dollars Cutton	Sale No. Or Parcel or Parcel o	Sale No. Description or parcel Sec. or Bik. Acres Acre
CITY OF GRAND RAPIDS TOWN 7 NORTH RANGE 11	CITY OF GRAND RAPIDS TOWN 7 NORTH RANGE 11 WEST	CITY OF GRAND RAPIDS TOWN 6 NORTH RANGE 12 WEST
WINSOR ADDITION 1982 752.64 3729 LOT 22 BLK 4 1982 696.06 3730 W 40 FT OF LOT 10 BLK 4 1982 582.89 3731 E 38 FT OF LOT 3 BLK 7 1982 533.37 3732 LOT 9 BLK 7 1982 533.37 3732 LOT 9 BLK 7 1982 554.61 3733 W 92 FT OF LOT 2 BLK 5 1982 575.82 3734 LOT 19 BLK 5 1982 575.82 3735 N 43 FT OF LOTS 15 & 16 BLK 5 1982 901.15 3736 LOT 6 BLK 6 1982 901.15 3737 LOT 3 & S 20 FT OF LOTS 15 & 16 2 14.5	CAMPBELL & UNDERWOODS WINDSOR PARK ADDITION 1982 662.04 3770 LOT 18 & S 3.3 FT OF LOT 19 EXCEPT S 2 FT OF SD LOT 18 BLK 3 CAMPBELL & UNDERWOOD S WINDSOR PARK ADDITION 1982 894.10 3771 LOT 24 BLK 4 CAMPBELL & UNDERWOOD S WINDSOR PARK ADDITION 1982 609.82 3772 E 45 FT OF W 90 FT OF LOTS 1 & 2 BLK 5 CAMPBELL & UNDERWOOD S WINDSOR PARK ADDITION 1982 56.87 3773 PART OF LOTS 24, 25 & 26 BLK	3810 LOT 12 FITZPATRICK S ADDITION 1982 512.17 3811 LOT 13 FITZPATRICK S ADDITION 1982 512.17 3812 LOT 14 FITZPATRICK S ADDITION 1982 533.37 3813 LOT 24 EXCEPT S 5 FT THEREOF FOR HIGHWAY USE FITZPATRICK S ADDITION 1982 505.09 3814 LOT 824 DORAN S ASSESSOR S PLAT NO 28 1982 498.01 3815 LOT 10 A M MARIS SECOND ADDITION

ON W LINE NELAND OF S LINE PRINCE S TH W 88 FT TH N 43 1 BEG	AVE 87 1 T TH S 4	/3 FT S 4 2/3 FT
HARRIET P WINSOR	S ADDITI	ON
	1982	787.98
3744 LOT 3 BLK 3 MOODY S ADDITION		
	1982	830.43
3745 LOT 27	and the second	
MC PHERSON S 1ST		
	1982	120.45
3746 LOT 43		
H P SNYDER S ADDI		
3747 LOT 47	1982	652.68

61		
DDITIO	NC	
	1981	39.91
OFLO	9 TC	
TION		
	1982	377.77

1979	147.02
1980	378.07
1981	60.59
1982	462.64
TOTAL	
	1048.32

	1979	416.52
	1980	437.53
	1981	284.68
	1982	607.44
	TOTA	L
		1995.06
SW 1/4	OF SE	C 32 T7N
W CO	A LOT	17 BLK 2

3757 LOT 18 BLK 2 & W 1/2 OF LOT

COM AT NE COR SD LOT 26 TH S 108 FTW45FTN108FTE45FTTOBEG AMPBELL & UNDERWOOD S WINDSOR PARK ADDITION 1982 651.35 3774 LOT 16 BLK 5 EXCEPT S 30 FT DUKE & HANRAHAN S ADD HEREOF CAMPBELL & UNDERWOOD S WINDSOR PARK ADDITION 1982 639.47 3775 S 30 FT OF LOT 16 BLK 5 CAMPBELL & UNDERWOOD S DUKE & HANRAHAN S ADD WINDSOR PARK ADDITION 1982 561.70 3776 LOT 5 BLK 11 CAMPBELL & UNDERWOOD S WINDSOR PARK ADDITION 1982 816.28 3777 LOT 20 BLK 11 CAMPBELL & UNDERWOOD S WINDSOR PARK ADDITION 1982 179.13 3778 LOT 5 BLK 9 WINDSOR PARK ADDITION 1982 773.85 3779 LOT 9 BLK 9 CAMPBELL & UNDERWOOD S WINDSOR PARK ADDITION 1982 730.64 3780 LOT 13 BLK 8 CAMPBELL & UNDERWOOD S WINDSOR PARK ADDITION 1982 258.74 3781 LOT 2 BLK 7 & N 4 FT OF LOT 3 3826 LOT 7 BLK 7 CAMPBELL & UNDERWOOD S WINDSOR PARK ADDITION 1982 678.59 3782 LOT 10 BLK 7 CAMPBELL & UNDERWOOD S WINDSOR PARK ADDITION 1982 759.71 3783 W40 FT OF LOTS 11 & 12 BLK 7 CAMPBELL & UNDERWOOD S WINDSOR PARK ADDITION 1982 710.19 3784 W 35 FT OF E 73 FT OF LOTS 11 & 12 BLK 7 CAMPBELL & UNDERWOOD S WINDSOR PARK ADDITION 1982 391.94 3785 E38FT OF LOTS 11& 12 BLK 7 CAMPBELL & UNDERWOOD S HOEKSTRA S ADDITION WINDSOR PARK ADDITION GILDERSLEEVE & HERINGTONS SUBD N OF LOTS 29 TO 56 INC SOUTHWICK & WRIGHTS ADDITION 1982 943.61 GILDERSLEEVE & HERINGTONS SUBD N WRIGHTS ADDITION 1982 943.61 3788 LOT 3 SOUTHWICK & WRIGHT S ADDITION 1982 29.97 3789 LOTS 3 & 4 H HAFTENKAMP S ADDITION 1982 34.49 3790 LOT 117 OTTAWA HILLS 1982 2322.56 3791 LOT 82 ESTELLE S ADDITION 1982 766.79 3792 LOT 11 ESTELLE S SECOND ADDITION 1982 683.50 1982 1014.31 1982 1113.33 3795 S 58.5 FT OF LOT 184 & PART OF LOT 183 COM AT SW COR SD LOT 183 TH N 58.5 FT TH E 17.85 FT TH S 8.2 FT TH E 22.15 FT TH S 50.3 FT TH W 40 FT TO BEG ESTELLES ADDITION

3796 LOT 197 1982 151.84 37.5 FT N 94 FT TO BEG 3796 LOT 197 1982 604.10 ESTELLE S ADDITION 1982 908.75

CITY OF GRAND RAPIDS

TOWN 6 NORTH RANGE 12 WEST 3797 LOT 14 COIT S GRANDVILLE AVE ADDITION 1982 22.61 3798 LOT 816

DORAN S ASSESSOR S PLAT NO 28 3799 PART OF LOTS 821 & 822 COM AT A PT 25.5 FT NELY ALONG W LINE OF GRANDVILLE AVE FROM NW COR OF SD AVE & LIBERTY ST TH NELY ALONG W LINE OF SD AVE 58.51 FT TH W PAR WITH S LINE OF RITZEMA CT 61.52 FT TH N 46.6 FT TO A PT ON LINE OF SD CT WHICH IS 79.82 FT WLY ALONG S LINE OF SD CT FROM NE COR OF LOT 822 TH W ALONG S LINE OF SD CT 14.97 FT TO A PT 20 FT E ALONG S LINE OF SD CT FROM NE COR OF LOT 820 TH SLY 84.57 FT TO A PT BEING 59.55 FT NWLY FROM BEG TH SELY 59.55 FT TO BEG

DOUNN	Na Abaebauna Plat n	
	1982	335.33
3800	LOT 51	
	ER LEEST ADDITION	
1011L	1982	41.90
		41.90
	LOT 50	
VAND	ER LEEST ADDITION	
	1982	28.17
2086	LOT 49	
	ER LEEST ADDITION	
VANU		
		28.17
	LOT 48	
VAND	ER LEEST ADDITION	
	1982	28.17
1000	LOT 40	6.0.17
VAND	ER LEEST ADDITION	
	1982	540.45
3805	LOT 7	
	ER LEEST ADDITION	
Truto		495.65
		490.00
	LOT 8	
HOEK	STRA S ADDITION	
	1982	250.46
3807	LOT 2	
	EVI &	

VANDER LEEST ADDITION 3767 LOT 15 BLK 3 CAMPBELL & UNDERWOOD S RE-PLATTED ADDITION 3808 PART OF NE 1/4 OF NW 1/4 OF SEC 1 T6N R12W COM AT NE COR LOT 18 ELLEN REEN S ADD TH S 165

1982 526.31 3816 LOT 11 A M MARIS SECOND ADDITION 1982 455.59 3817 LOT 1 1981 142.93 1982 639.47 TOTAL 782.40 3818 LOT 2 1982 87.26 3819 W 40 FT OF LOT 6 DUKE & HANRAHAN S ADD 1982 335.33 3820 LOT 9 & E 13 FT OF LOT 8 DUKE & HANRAHAN S ADD 3821 LOT 14 A M MARIS SECOND ADDITION 1982 64.26 3822 LOT 847 CAMPBELL & UNDERWOOD S DORAN S ASSESSOR S PLAT NO 28 3823 LOT 850 DORAN S ASSESSOR S PLAT NO 28 1982 575.82 3824 LOT 825 DORAN S ASSESSOR S PLAT NO 28 1982 70.92 3825 LOT 828 DORAN S ASSESSOR S PLAT NO 28 1982 448.52 **OLTMAN & BRUMMELER ADDITION** 1982 455.59 3827 N 20 FT OF LOT 21 VANDER STOLPE S THIRD ADDITION 3828 LOT 43 **OLTMAN & BRUMMELER ADDITION** 1982 549.57 3829 LOT 19 VANDER STOLPE S THIRD ADDITION 1982 450.69 3830 LOT 15 VANDER STOLPE S THIRD ADDITION 1982 660.70 3831 LOT 15 HOEKSTRA S ADDITION 1982 370.71 3832 E 40 FT OF LOT 19 1982 837.52 3833 LOT 877 EX COM 8 FT E ALONG N LINE OF SD LOT FROM NW COR THEREOF TH W & FT TO NW COR OF SD LOT TH S ALONG W LINE OF SD LOT TO SW COR OF SD LOT TH E ALONG S LOT LINE 3.86 FT TH NELY 72.24 FT TO BEG ALSO LOT 878 DORAN'S ASSESSOR'S PLAT NO.29 OF LOTS 29 TO 56 INC SOUTHWICK & DORAN S ASSESSOR S PLAT NO 29 1982 434.36 3835 LOT 883 DORAN S ASSESSOR S PLAT NO 29 3836 LOT 901 & PART OF LOT 884 COM AT A PT ON E LY LINE SD LO 884 WHICH IS 204.08 FT SW LY MEA SURED ALONG W LY LINE OF GRAND-**VILLE AVE FROM SE COR OF LOT 23** HOEKSTRA ADDITION TH W LY TO A ON W LY LINE SD LOT 884 WHICH S 35.69 FT N OF SW COR SD LOT 884 TH S TO SW COR SD LOT 884 TH E ALONG S LINE SD LOT 884 TO SE COR D LOT 884 TH NE LY ALONG E LY INE SD LOT 884,25 FT MORE OR LESS O BEG ALSO S 10 FT OF LOT 885 & S 10 FT OF E 13 FT OF LOT 886 DORAN S ASSESSOR S PLAT NO 29 1982 370.71 3837 LOT 3 VANDER STOLPE S SECOND ADDI-TION 1982 84.84 3838 LOT 72 VANDER STOLPE S THIRD ADDITION 3839 LOT 80 VANDER STOLPE S THIRD ADDITION 1982 258.77 3840 LOT 7 VANDER STOLPE S SECOND ADDI-TION 1982 929.43 3841 LOT 10 VANDER STOLPE S SECOND ADDI-TION 1982 912.89 3842 LOT 111 VANDER STOLPE S THIRD ADDITION 1982 674.85 3843 LOT 15 VANDER STOLPE S SECOND ADDI-TION 1982 738.49 3844 LOT 16 VANDER STOLPE S SECOND ADDI-1982 685.70 3845 LOT 23 VANDER STOLPE S SECOND ADDI-1982 525.98 3846 LOT 8 BOGEMA S SUBDIVISION OF LOTS 49 & 50 KROODSMA ADDI-TION 1982 214.25 3847 LOT 20 MRS DARTT S ADDITION 1982 13.37 3848 LOT 19 DE VRIES ADDITION 1982 676.04 3848 LOT 19 3849 LOT 20 DE VRIES ADDITION 1982 823.34 3850 LOT 25 **DE VRIES ADDITION** 1982 660.70 3851 LOT 23 KROODSMA ADDITION 1982 575.82 3852 LOT 22 KROODSMA ADDITION 1982 95.72 3853 LOT 49 DE VRIES ADDITION 1982 109.00 3854 LOT 50 DE VRIES ADDITION 1982 434.36

3855 LOT 25 WM ALDEN SMITH S RE-SUBDIVISION OF BLK 2 S A BROWNS ADDITION 1982 321.21 3856 S 44 FT OF LOT 8 BLK 4 WILDER D STEVENS ADDITION 3857 LOTS 10, 11, 12, 13 & 14 JOHN E NELSON S LOYALTY PARK

Sale No. Description or Parcel or Pa	Sale No. Description or Parcel Sec. or Blk. Acres Vears for Which Delinquent	Totals of Taxes, Interest and Charges Due in Said Years Dollars Cents	Sale No. Description or Parcel Sec. or Bik. Acres Years for Which Delinguent	Totals of Taxes, Interest and Charges Due in Said Years Dollars Cents	Sale No. Description or Parcel Sec. or Bik. Acres Years for Which Delinquent	Totals of Taxes, Interest and Charges Due In Said Years Dollars Cents	Sale No. Description or Parcel Sec. or Bik. Acres Years for Which Delinquent	Totals o Interest Charges in Said Dollars
--	---	---	---	---	---	---	---	---

CITY OF GRAND RAPIDS

TOWN 6 NORTH RANGE 12 WEST

CITY OF GRAND RAPIDS TOWN 6 NORTH RANGE 12 WEST

TOWN 6 NORTH RANGE 12 WEST	
OF LOT 1 SAMUEL A BROWNE S ADD 1982 696.06 3858 LOT 5	389 CH
JOHN E NELSON S LOYALTY PARK SUBD N OF LOT 1 SAMUEL A BROWNE S ADD 1982 384.85	390 DO
3859 LOT 47 JOHN E NELSON S LOYALTY PARK SUBD N	390 DO
OF LOT 1 SAMUEL A BROWNE S ADD 1982 363.64 3860 W 40 FT OF LOT 54	390 AL\
JOHN E NELSON S LOYALTY PARK SUBD N OF LOT 1 SAMUEL A BROWNE S ADD	390 AL\
1982 427.30 3861 LOT 61 JOHN E NELSON S LOYALTY PARK SUBD N	390 AL\ 390
OF LOT 1 SAMUEL A BROWNE S ADD 1982 448.52 3862 PART OF LOT 10 BLK 2 COM ON	B F
N LINE SD LOT, 22 FT W FROM NE COR THEREOF TH W TO NW COR THEREOF S TO SW COR THEREOF E ON S LINE SD LOT 84 FT N LY TO BEG	ALS DO
WILDER D STEVENS ADDITION 1982 625.31 3863 E 40 FT OF LOT 7 BLK 2	B F 390
WILDER D STEVENS ADDITION 1982 356.58 3864 LOT 6 BLK 2 WILDER D STEVENS ADDITION	DIT 390
1982 667.77 3865 LOT 5 BLK 2 WILDER D STEVENS ADDITION	NA
1982 218.10 3866 LOT 11 BLK 2 WILDER D STEVENS ADDITION	391 NAN DIT
1982 106.38 3867 W 54 FT OF LOTS 10 & 11 BLK 3 WILDER D STEVENS ADDITION	391 NAM
1982 568.73 3868 LOT 7 BLK 3 EXCEPT E 20 5/6 FT WILDER D STEVENS ADDITION	DIT 391
1982 292.91 3869 LOT 924 DORAN S ASSESSOR S PLAT NO 30 1982 646.56	NAM DIT
3870 LOT 943 DORAN S ASSESSOR S PLAT NO 30	NAM
1982 724.34 3871 LOT 975 DORAN S ASSESSOR S PLAT NO 30 1982 490.94	391 BEA
3872 LOT 17 TIMOTHY LYNCH S ADDITION ALSO LOT 1005 DORAN S ASSESSOR	391 1/2 BEA
S PLAT NO 30 3873 LOT 17 1982 851.66	3910 BEA
LONDON S ADDITION 1982 667.77 3874 LOT 15	3917 BEA
LONDON S ADDITION 1982 110.33 3875 LOT 1	3918 OF 5
LONDON S ADDITION & PART OF SW 1 4 OF SECTION 1 T6N R12W COM AT SE COR LOT 1 LONDON	BEA 3919
S ADD TH N TO NE COR SD LOT 1 TH E ON N LINE OF LONDON S ADD PRO- DUCED E TO THE RELOCATED W LY	8EA 3920 8EA
LINE OF CENTURY AVE TH S LY ALONG THE RELOCATED W LY LINE OF CENTURY AVE TO A PT 12 FT N LY	3921
ALONG SD AVE FROM N LINE OF LON- DON ST EXTENDED E TH SW LY TO A PT ON N LINE OF LONDON ST WHICH	5RA
IS 18 FT W OF THE RELOCATED W LY LINE OF CENTURY AVE TH W ALONG N LINE OF LONDON ST TO BEG 1982 894.10	3923 SOL
3876 LOT 40 LONDON S FIRST ADDITION 1982 632.40	392 SOI
3877 LOT 22 WOODS ADDITION 1982 773.85	392 SOI
3878 LOT 29 EX THE E 0.5 FT OF THE N 30 FT THEREOF WOODS ADDN	392 SOI
1981 307.87 1982 589.98 TOTAL	392 FR/
3879 LOT 42 WOODS ADDITION 1982 582.89	& P 1 T 2 T N L
3880 LOT 39 WOODS ADDITION 1982 703.12	OF
3881 LOT 10 PLETT S ADDITION & ALL OF VACATED ALLEY ADJ ON	392 BA
THE S 1982 618.24 3882 LOT 13	392 BA
PLETT S ADDITION & ALL OF VACATED ALLEY ADJ ON THE S 1982 561.70	393 13,
3883 LOT 12 DE VRIES THIRD ADDITION 1982 604.10	393
3884 LOT 10 TOWNER & SUTTER ADDITION 1982 667.48	393
3885 PART OF LOTS 197, 198 & 199 COM 2 FT E OF NW COR SD LOT 198 TH E 40 FT TH S LY TO A PT 2 FT W OF SE COR SD LOT 198 TH W 40 FT TH N LY TO BEG	0.
CHARLES FOX FOURTH ADDITION 1982 530.27 3886 LOT 250	393 KIF
CHARLES FOX FOURTH ADDITION 1982 525.04 3887 LOT 251	393 KIP
CHARLES FOX FOURTH ADDITION 1980 76.48 1981 74.97	393 KIP
1982 73.67 TOTAL 225.12	393
3888 LOT 293 CHARLES FOX FOURTH ADDITION 1982 688.98	393 O .
3889 LOTS 288 & 289 EXCEPT S 71.5 FT THEREOF CHARLES FOX FOURTH ADDITION	393 LE
1982 228.68 3890 S 71.5 FT OF LOTS 288 & 289 CHARLES FOX FOURTH ADDITION	393 LE
1982 773.85 3891 LOT 287 CHARLES FOX FOURTH ADDITION	394 LE
1982 568.73 3892 LOT 50 STAFFORD, TRANKLE AND GARDNER	394 LE
ADDITION 1982 505.09 3893 LOT 46 STAFFORD TRANKLE AND GARDNER	394 LE
STAFFORD, TRANKLE AND GARDNER ADDITION 1982 540.03	39 T 1
3894 LOTS 39 & 40 STAFFORD, TRANKLE AND GARDNER ADDITION 1982 752.64	39 T
3895 LOT 21 STAFFORD, TRANKLE AND GARDNER	39 LE
ADDITION 1982 535.45 3896 LOT 25 CHARLES FOX ADDITION	39 T
1982 710.19 3897 LOT 22 CHARLES FOX ADDITION	39 T
1981 640.44 1982 894.10 TOTAL	39 T
1534.54	

CITY OF GRAND RAPIDS TOWN 6 NORTH RANGE 12

9 LOT 68 **ARLES FOX SECOND ADDITION** 1982 745.58 ORAN S ASSESSOR S PLAT NO 33 1982 879.94 1 LOT 1056 ORAN S ASSESSOR S PLAT NO 33 1982 535.59 2 LOT 6 VA P SRIVER ADDITION 03 S 45 FT OF LOT 2 VA P SRIVER ADDITION 1982 1035.55 VA P SRIVER ADDITION 05 N 95 FT OF LOT 27 BARENDSEN SECOND ADDITION 1982 575.82 6 LOTS 1085,1091,1092 & 1093 SO N 15 FT OF LOT 1087 RANS ASSESSORS PLAT NO 33 1982 787.98 07 LOT 51 BARENDSEN SECOND ADDITION 1982 292.91 08 LOT 62 NNINGA, OOSTING & MEINEMA AD-1982 519.22 09 LOT 57 NNINGA, OOSTING & MEINEMA AD-1982 526.31 NNINGA, OOSTING & MEINEMA AD-1982 696.06 NNINGA, OOSTING & MEINEMA AD- WARD HOMESTEAD ADDITION 1982 611.19 ININGA, OOSTING & MEINEMA AD-1982 667.77 NINGA, OOSTING & MEINEMA AD-1982 66.79 W 32.73 FT OF LOT 1 BLK 2 AR & KIRTLAND ADDITION 1982 94.88 E 10.72 FT OF LOT 1 BLK 2 & W OF LOT 2 BLK 2 AR & KIRTLAND ADDITION LOT 8 BLK 2 AR & KIRTLAND ADDITION 1982 667.77 7 LOT 5 BLK 2 AR & KIRTLAND ADDITION 73.00 1982 S 70 FT OF LOT 3 BLK 2 & E 1/2 S 70 FT OF LOT 2 BLK 2 AR & KIRTLAND ADDITION 1982 338.89 LOT 11 BLK 1 R & KIRTLAND ADDITION 1982 929.43 LOT 8 BLK 1 **R & KIRTLAND ADDITION** 1982 84.26 1 LOT 21 ANKLIN S ADDITION 1982 1063.83 22 LOT 65 & W 1/2 OF LOT 66 DUTH END ADDITION 1982 358.88 124 LOT 12 DUTH END ADDITION 1982 358.88 1982 358.88 1982 358.88 1982 1063.83 1982 1063.83 1982 1063.83 1982 1063.83 1982 1063.83 1982 1063.83 1982 1063.83 1982 1063.83 1982 1063.83 1982 1063.83 1982 1063.83 1982 1063.83 1982 1063.83 1982 1063.83 1982 1063.83 1982 1063.83 1982 107 20 1982 1063.83 1982 1063.83 1982 107 20 1982 1063.83 1982 107 20 107 20 107 20 107 20 107 20 UTH END ADDITION 1982 358.88 1982496.65198296.65982957.74982957.74982957.741982356.58LINE OF SD LOT 4 TH E ALON3925LOT 8 & E 11 FT OF LOT 93972W 35 FT OF LOTS 6 & 7 & W 351982957.741982356.58LINE OF SD LOT 4 TO SE COR OFSOUTH END ADDITION1982667.771982667.77BLK 2 EXCEPT THE E 44.75FT4 & 3 TO A PT 10 FT N OF SE COR1926LOT 371982660.701982660.70POWERS PARIS ADDITION30 FT OF THAT PART OF LOT 10 FT1926LOT 371982660.701982660.70973LOT 49 & W 1/2 OF LOT 48POWERS PARIS ADDITION30 FT OF THAT PART OF LOT 10 FT UTH END ADDITION 7 PART OF LOT 2 IANKLIN S ADDITION3974LOT 14198221.00PART OF SW 1/4 OF SE 1/4 OF SECANDRE & ESTES SUBDIVISION198221.00THEREOF TH E ALONG S LINE OF NT6N R12W COM AT NW COR SD LOTOF H M CLEMENTS SUBDIVISION OF
TH S TO SW COR SD LOT 2 E ALONGOF H M CLEMENTS SUBDIVISION OF
A PART OF NE 1/4 OF SEC 12 WYOM-
ING, KENT COUNTY, MICHIGAN4018E 21 FT OF LOT 7 BLK 5 & W 26
2/3 FT LOT 8 BLK 5
POWERS PARIS ADDTHEREOF TH E ALONG S LINE OF N198227.35OAKDALE PARK ADDITION LINE OF LOT 1 SD ADDITION & SD LINE PRODUCED TO A PT 10 FT E NE COR SD LOT 1 TH N 43.6 FT TO LINE QUIGLEY BLVD TH W TO BEG BELLE PHILO ADDITION 1982 787.98 XTER BROTHERS ADDITION 29 LOTS 6 & 7 1982 422.02 198219821141.6419821982198219821982811930E 40 FT OF W 80 FT OF LOTS19821982887.031982887.034020N 69.92 FT OF LOT 1 BLK 34050LOT 20 BLK 21931A 153978LOT 2291982887.031982766.791982766.791982667.771982667.77198286.564021W 21 FT OF LOT 2 BLK 4 & E 194051LOT 6 BLK 2 ALSO N 1/2 OF V.11LOT 8 & N 34 1/2 FT OF LOT 213979LOT 14 & E 10 FT OF LOT 26POWERS PARIS ADD4051LOT 6 BLK 2 ALSO N 1/2 OF V.11LOT 8 & N 34 1/2 FT OF LOT 213979LOT 14 & E 10 FT OF LOT 26POWERS PARIS ADDADD TIONALLEY ADJ SD LOT ON THE S MERRITT ADDITION 1982 646.56 132 LOT 6 & N 24 1/2 FT OF LOT 23 MERRITT ADDITION 1979 499.84 1980 543.72 1981 606.89 1982 618.24 TOTAL 2268.69 1933 LOT 19 & E 20 FT OF LOT 18 KIRTLAND ADDITION 3983 LOT 1 307 LOT 1 3 34 LOT 31 RTLAND ADDITION 35 LOT 29 RTLAND ADDITION
 336
 LOT 42
 1982
 795.07

 J MERRITT ADDITION
 3986
 LOTS 43 & 44
 1982
 795.07

 37
 LOT 40
 1982
 766.79
 PATTERSON ADDITION
 1982
 1014.31
 36 LOT 42 O J MERRITT ADDITION 1982 79.50 3938 N 44.5 FT OF LOTS 24 & 25 LEVI BROTHERS ADDITION 1982 496.12 3939 LOT 21 LEVI BROTHERS ADDITION 1982 823.34 3940 E 45 FT OF LOT 7 LEVI BROTHERS ADDITION 1982 715.71 3941 LOT 26 LEVI BROTHERS ADDITION 1982 715.71 1982 715.71 1982 79.50 CITY OF GRAND RAPIDS TOWN 6 NORTH RANGE 11 WEST 3987 PART NW 1/4 COM 140.3 FT W ALONG N SEC LINE FROM NE COR OF W 29.2 A. OF N 1/2 NW 1/4 TH E ALONG N SEC LINE 140.3 FT TO NE COR OF W 29.2 A. TH W ALONG S LINE OF N 1/2 NW 1/4 493.35 FT TH NELY TO BEG EX S 223.04 FT OF W 150 FT OF E 284 FT & EX S 170.0 FT OF REMAINDER ALSO W 6.45 FT OF E 290.45 FT OF S MERRITT ADDITION **/I BROTHERS ADDITION** 1982 745.58 42 LOT 39 VI BROTHERS ADDITION 1982 703.12 943 S 120.53 FT OF LOT 17 STEWART WHITE S ADDITION 1982 134.49 1944 S 120.53 FT OF LOT 16 STEWART WHITE S ADDITION 1982 688.98 1945 N 88 FT OF LOT 47 EVI BROTHERS ADDITION 1982 354.64 946 N 80 FT OF LOT 32 STEWART WHITE S ADDITION
 T STEWART WHITE S ADDITION
 1982 653.61
 1982 1665.01

 3947 N 120.53 FT OF LOT 38
 3992 LOT 7 ALSO E 14 FT OF LOT 8
 HAMPSHIRE HIGHLANDS

 T STEWART WHITE S ADDITION
 1982 582.89
 1982 2050.58

 3948 N 120.53 FT OF LOT 42
 1982 582.89
 3993 LOT 147 ALSO S 18 FT OF LOTS

 T STEWART WHITE S ADDITION
 148 & 149
 I STEWART WHITE S ADDITION148 & 149LINE OF KALAMAZOO AVE1982533.37HAMPSHIRE HIGHLANDSNW LY LINE OF SD LOT 33949W 40 FT OF E 80 FT OF LOT 283994LOT 260ELSTON S SECOND ADDITIONHAMPSHIRE HIGHLANDS19821877.77

3950 LOT 10 & W 3 FT OF LOT 9 & E 3 FT OF LOT 11 ELSTON S SECOND ADDITION 3951 E 44 FT OF LOT 9 ELSTON S SECOND ADDITION 3952 LOT 11 BLK 1 CLYDE PARK ADDITION TO THE VILLAGE OF SOUTH GRAND RAPIDS 1982 512.17 3953 LOT 12 BLK 1 CLYPE PARK ADDITION 1982 512.17 3953 LOT 12 BLK 1 CLYPE PARK ADDITION 1982 512.17 3953 LOT 12 BLK 1 CLYPE PARK ADDITION 1982 512.17 1982 778.38 3953 LOT 12 BLK 1 CLYDE PARK ADDITION TO THE VILLAGE OF SOUTH GRAND THE VILLAGE OF SOUTH GRAND TH W 88 FT TO BEG EX N 95 FT RAPIDS 3954 LOT 10 VILLAGE OF SOUTH GRAND RAPIDS 1982 31.59 3955 LOT 66 VILLAGE OF SOUTH GRAND RAPIDS 1982 625.31 3956 S 35 FT OF LOT 107 1982625.316 PART OF NW 1/4 OF NW 1/4 OF SEC3956S 35 FT OF LOT 1074 T6N R11W COM ON S LINE HALL STVILLAGE OF SOUTH GRAND RAPIDS105 FT E OF NW COR LOT 7 UNDER-198233.33105 FT E OF NW COR LOT 7 UNDER-198233.33WOOD & JENKS ADD TH E ALONG S3957LOT 9 BLK 3LINE HALL ST 65 FT TH S AT RT ANG-CLYDE PARK ADDITIONLES 152.43 FT TO N LINE LOT 104TO THE VILLAGE OF SOUTH GRANDHIAWATHA HILLS TH SW LY ALONG NRAPIDSLINES OF LOTS 104, 103 & 102 SD VILLAGE OF SOUTH GRAND RAPIDS 3957 LOT 9 BLK 3 CLYDE PARK ADDITION RAPIDS 3958 LOT 75 WARD HOMESTEAD ADDITION TO THE VILLAGE OF SOUTH GRAND 4001 E 1/2 OF LOT 8 BAPIDS HILL TOP ADDITION RAPIDS 1982 221.22 3959 LOT 73 WARD HOMESTEAD ADDITION TO THE VILLAGE OF SOUTH GRAND RAPIDS 1982 646.56 3960 LOT 68 & E 14 FT OF LOT 69 TO THE VILLAGE OF SOUTH GRAND RAPIDS
 1982
 689.40
 1982
 33.64

 LOTS 4 & 5
 4005
 LOT 275
 EX S 15.82
 FT

 ARDNER
 BURTON
 1982
 23.93
 1982
 23.93

 N
 1982
 731.40
 FT OF N 173
 FT OF NW 1/4 OF SW 1/4

 IRDNER
 BURTON
 0F
 0F
 0F
 3961 N 45 FT OF LOTS 4 & 5 STAFFORD & GARDNER BURTON HEIGHTS ADDITION 3962 LOT 198 STAFFORD & GARDNER BURTON HEIGHTS ADDITION 3963 LOT 210 STAFFORD & GARDNER BURTON HEIGHTS ADDITION 1982 943.61 96 & W 33 FT OF LOT 97 CHAMBERLAIN S PLYMO 1982 91.35 STAFFORD & GARDNER BURTON HEIGHTS ADDITION 1982 188.39 4009 LOT 143 3965 LOT 259 STAFFORD & GARDNER BURTON HEIGHTS ADDITION 1982 780.94 3966 S 154 FT OF LOT 11 S H REMINGTON S ADDITION 3967 LOT 131 STAFFORD & GARDNER BURTON POWERS PARIS ADD HEIGHTS ADDITION 3968 LOT 133 STAFFORD & GARDNER BURTON HEIGHTS ADDITION 1982 816.28 POWERS PARIS ADDITION 3971 LOT 55 4015 S 35 FT OF LOT 1 BLK 7 BELLE PHILO ADDITION POWERS PARIS ADDITION 1982 660.70 POWERS PARIS ADDITION 3973 LOT 49 & W 1/2 OF LOT 48 75.72 MERRITT S SUBDIVISION 4017 S 41 64 FT OF LOT 7 B 1982 75.72 MERRITT S SUBDIVISION
 3975
 LOT 6
 4019
 PART OF LOT 9
 BLK 3 COM 40

 BELLE PHILO ADDITION
 FT S OF NW COR SD LOT 9 TH E 89 FT

 3976
 1982
 100.16
 N 15.6 FT E 22.25 FT N 24.4 PT TO N
 S976 LOT 46 KIRTLAND S SECOND ADDITION 1982 908.22 Second ADDITION 1982 908.22 LINE SD LOT TH W 114.29 FT TO NW COR SD LOT TH S 40 FT TO BEG POWERS PARIS ADDITION ALBERT ADDITION 1982 837.52 4022 N 1/2 OF LOT 7 BLK 9 POWERS PARIS ADDITION 1982 1982 KIRTLAND S SECOND ADDITION 4023 LOT 0 3981 LOT 31 1982 802.15 5 BLK 9 POWERS PA MOORE S BANNER ADDITION 1982 611.19 3982 LOT 33 MOORE S BANNER ADDITION 1982 611.19 4024 PART OF LOT 1 BLK 12 COM ON SW LY LINE OF SD LOT AT A PT 89.4 FT SE LY FROM NW COR OF SD LOT MOORE S BANNER ADDITION DITION 1982 349.50 TION 1982 568.73 DITION 1982 568.73 DITION D ALSO W 6.45 FT OF E 290.45 FT OF S 170.0 FT OF W 29.2 A. OF N 1/2 NW 1/4 ALSO N 17 FT OF S 170.0 FT OF E 134 FT OF W 29.2 A. OF N 1/2 NW 1/4 SEC2 6.66 A. 1982 93.77 3988 LOT 98 PARIS HIGHLANDS 1982 2075.94 3989 LOT 112
 PARIS HIGHLANDS
 1982
 1495.25
 4027
 SE LY 23 FT OF LOT 3 & NW LY
 SILVER CREEK PARK ADDITION

 3990
 LOT 181
 1982
 1495.25
 1982
 1982
 1982
 1982
 1982
 1982
 1982
 1982
 1982
 1982
 1982
 1982
 1982
 1982
 1982
 1982
 1982
 1982
 1982
 1982
 1982
 1982
 1982
 1982
 1982
 1982
 1982
 1982
 1982
 1982
 1982
 1982
 1982
 1982
 1982
 1982
 1982
 1982
 1982
 1982
 1982
 1982
 1982
 1982
 1982
 1982
 1982
 1982
 1982
 1982
 1982
 1982
 1982
 1982
 1982
 1982
 1982
 1982
 1982
 1982
 1982
 1982
 1982
 1982
 1982
 1982
 1982
 1982
 1982
 1982
 1982
 1982
 1982
 1982
 1982
 1982
 1982
 1982
 19 PARIS HIGHLANDS 1982 1870.13 3991 LOT 188 PARIS HIGHLANDS 1982 1665.01

CITY OF GRAND RAPIDS TOWN 6 NORTH RANGE 11 WEST

3995 LOT 217 HAMPSHIRE HIGHLANDS 1982 162.08 1982 872.88 3996 LOT 216 HAMPSHIRE HIGHLANDS

1982 162.08 1982 1127.50 3997 LOT 215 HAMPSHIRE HIGHLANDS 1982 169,14

FIRST COURSE 250 FT TO S SEC LINE SEC3 0.36A. 1982 1622.59 1982 87.79 3999 S 78 FT OF LOT 79 & N 24 FT OF LOT 80 MAPLEVALE PLAT NO 2

1982 1242.27 4000 PART OF LOTS 6 & 7 UNDERWOOD & JENKS ADDITION & PART OF NW 1/4 OF NW 1/4 OF SEC LINES OF LOTS 104, 103 & 102 SD 1982 879.94 HIAWATHA HILLS, 75.78 FT TH N 191 FT TO BEG 1982 1595.29

ILL TOP ADDITION	982	1198.21
4002 \$ 1/2 OF LOT 27		
HILL TOP ADDITION	1982	1277.00
4003 LOT 277	TOUL	
BOSMA ADDITION NO 6	1982	33.64
terrorist in the second second second	1005	00-0-

4004 LOT 276 **BOSMA ADDITION NO 6** 1982 33.64

SEC 4 T6N R11W 1982 780.94 4007 LOT 220 1982 745.58 PLYMOUTH HEIGHTS PLAT NO 1 1982 1679.16 4008 S 17 FT OF LOT 95, ALL OF LOT CHAMBERLAIN S PLYMOUTH ROAD PLAT 1982 1812.63 PLYMOUTH HEIGHTS PLAT NO 1 1982 500.17 4010 W 17 FT OF LOT 3 BLK 1 & E 25

FT OF LOT 4 BLK 1 POWERS PARIS ADD 1982 646.56 1982 1035.55 4011 E 35 FT OF LOT 13 BLK 1 & W 5 FT OF LOT 14 BLK 1 1982 731.40 4012 W 1/2 OF LOT 6 BLK 6 POWERS PARIS ADDITION 4013 E 1/2 OF LOT 6 BLK 6

 IBDIVISION
 4017
 S 41.64
 FT OF LOT 7 BLK 2 EX

 1982
 830.43
 CEPT THE E 44.75 FT
 POWERS PARIS ADD

 SUBDIVISION
 TS SUBDIVISION
 POWERS PARIS ADD
 Image: Comparison of the second sec

4022 N 1/2 OF LOT 7 BLK 9

1982 858.73 4023 LOT 6 BLK 9 & W 21 FT OF LOT 5 BLK 9 POWERS PARIS ADDITION

LOT TH NE LY ALONG SE LY LINE OF SD LOT TO NE COR OF SD LOT TH W ALONG N LINE OF SD LOT TO A PT 119.2 FT E OF NW COR OF SD LOT TH SW LY 74.85 FT TO BEG

POWERS PARIS ADDITION 4025 PART OF LOT 2 BLK 12 COM ON N LY LINE KALAMAZOO AVE 9 FT SE LY FROM SW COR SD LOT TH NE LY PAR W LY LINE SD LOT 68 FT SE LY AT RT ANGLES TO LAST LINE 17 FT TH SW LY PAR W LY LINE SD LOT 67.7 FT TO N LY LINE KALAMAZOO AVE AT A PT 26 FT SE LY FROM SW COR SD

LOT TH NW LY 17 FT TO BEG POWERS PARIS ADDITION 1982 314.12 4026 PART OF LOT 2 BLK 12 COM AT SELY COR THEREOF TH NELY ALONG E LY LINE SD LOT 77.9 FT TH NW LY PAR E LY LINE KALAMAZOO AVE 35 FT TH SW LY PAR 1ST COURSE 77.9 FT TH SE LY 35 FT TO BEG POWERS PARIS ADDITION

1982 554.61 N LY 121 FT OF SD PARCELS ALSO PART 4058 LOT 9 BLK 5 OF LOT 3 BLK 12 COM AT NW LY COR OF SD LOT 3 TH E LY ALONG S LINE OF HALL ST 32 FT TH SE LY ALONG W 4059 LOT 65 LY LINE OF LOT 14 OF LAMB & TOREN WATSON & KUIPER ADDITION S EAST SIDE ADD 14.5 FT TH SW LY PAR WITH SE LY LINE OF SD LOT 3 & 23 FT DISTANT NW LY THEREFROM 103.05 FT TH NW LY PAR WITH E LY LINE OF KALAMAZOO AVE 38 FT TO W LY TO SW COR SD LOT 2 TH E S EAST SIDE ADD 14.5 FT TH SW LY NW LY LINE OF SD LOT 3 TH NE LY TO SE COR SD LOT 2 TH N TO B 88.55 FT TO BEG VENEMA PLAT

ELSTON S SECOND ADDITION 3994 LOT 260 1982 349.50 HAMPSHIRE HIGHLANDS ALSO LOT 14 OF LAMB & TOREN S 4061 LOT 28 EXCEPT N 1 FT OF V EAST SIDE ADDITION FT THEREOF

TO	CITY OF GI		
	107.10	. 19	8
	LOT 13 & TOREN	S EAST	s
120	LOT 11	19	8
	& TOREN	S EAST	S
130	LOT 10	19	8
MB	& TOREN	S EAST	s

4045 E 17 FT OF LOT 24 BLK 8 18 FT OF LOT 25 BLK 8 OAKDALE PARK ADDITION 4046 W 40.08 FT OF LOTS 1 & 2 8 & W 40.08 FT OF N 19 FT OF LC 1982 793.46 OAKDALE PARK ADDITION 4047 LOTS 6, 7, 8, 9 & 10 BLK 9 1982 413.14 OAKDALE PARK ADDITION ALSO LOT 3 OF WESTON & ME

or parcel of taxes of Totals of Taxes, of Taxes, st and es Due d Years

CITY OF GRAND RAPIDS

	CITY OF GRAND RAPIDS TOWN 6 NORTH RANGE 11 WEST	CITY OF GRAND RAPIDS TOWN 6 NORTH RANGE 11	
	1982 936.53 4028 LOT 13 LAMB & TOREN S EAST SIDE ADDI-	1982 1495.25 4062 LOT 30	
	TION 1982 476.82 4029 LOT 11 LAMB & TOREN S EAST SIDE ADDI-	DR ROSS ADDITION 1982 1056.77 4063 LOT 21 OAKFIELD PLAT 1982 179.75	
	TION 1982 112.24 4030 LOT 10	4064 LOT 10 DR ROSS ADDITION 1982 1877.20	
	LAMB & TOREN S EAST SIDE ADDI- TION 1982 936.53 4031 LOT 9	4065 LOT 8 DR ROSS ADDITION 1982 1580.13 4066 LOTS 18, 19 & 20	(
	LAMB & TOREN S EAST SIDE ADDI- TION 1982 710.19	WESTON & MEIGS FOURTH ADDITION 1982 759.71 4067 W 55 FT OF E 60 FT OF LOT 3	
	4032 E 11 FT OF LOT 5 BLK 10 & W 39 FT OF LOT 6 BLK 10 POWERS PARIS ADD	WORKMAN S ADDITION 1982 1488.20 4068 E 5 FT OF LOT 3 & W 39 FT OF LOT 4	
	1982 773.85 4033 PART OF NW 1/4 OF SEC 5 T6N R11W COM ON S LINE TEMPLE ST 233.8 FT W OF W LINE FULLER AVE TH W 44.2 FT S 113.6 FT E 44.2 FT TH N 113.6 FT TO BEG	WORKMAN S ADDITION 1982 1615.52 4069 E 7 FT OF LOT 12 & W 33 FT OF LOT 13 WORKMAN S ADDITION	
	1982 894.10 4034 LOT 35 THE SUNNY SIDE ADDITION 1982 865.82	1982 1268.94 4070 E 1 FT OF LOT 14 & W 39 FT OF LOT 15	
	4035 LOT 10 BLK 6 OAKDALE PARK ADDITION 1982 803.39	WORKMAN S ADDITION 1982 1028,49 4071 LOT 6 STEKETEE HOME SITES	١,
	4036 W 40 FT OF LOTS 15& 16 BLK 1 OAKDALE PARK ADDITION 1982 625.31	1982 178.89 4072 LOT 20 STEKETEE HOME SITES	1
	4037 LOT 20 BLK 1 OAKDALE PARK ADDITION 1982 671.45 4038 LOT 22 BLK 1	4073 LOT 13 SEYMOUR 1982 1085.04 4074 LOT 146	
	OAKDALE PARK ADDITION 1982 915.31 4039 W 40 FT OF N 98.06 FT OF LOT	SEYMOUR 1982 29.06 4075 LOT 44 HOYT & HOOKER S ADDITION	
	11 BLK 7 OAKDALE PARK ADDITION 1982 780.94 4040 S 27 FT OF W 40 FT OF LOT 11	4076 LOT 43 HOYT & HOOKER S ADDITION	
	BLK 7 OAKDALE PARK ADDITION 1982 193.89	1982 639.47 4077 LOT 8 THE EASTLAND ADDITION	
	4041 LOT 24 BLK 7 OAKDALE PARK ADDITION 1982 595.44	1982 823.34 4078 E 44 FT OF LOTS 13 & 14 & E 44 FT OF N 6 FT OF LOT 12 PICKETTS BURTON STREET ADDI-	1
	4042 S 25 FT OF W 39 FT OF LOT 10 BLK 7 ALSO E 12 FT OF LOT 11 BLK 7 EX N 100 FT OF E 6 FT OAKDALE PARK ADDITION	TION 1982 1021.40 4079 LOT 63 THE EASTLAND ADDITION	
	1982 41.90 4043 LOT 17 BLK 8 OAKDALE PARK ADDITION	1982 1007.25 4080 LOTS 65 & 66 EXCEPT N 50 FT OF SD LOTS ALSO LOT 26 EXCEPT W	
	1982 575.82 4044 LOT 23 BLK 8 OAKDALE PARK ADDITION 1982 780.94	8 FT OF N 50 FT OF SD LOT 26 SANTA MARIE PARK 1982 3709.03	
	4045 E 17 FT OF LOT 24 BLK 8 & W 18 FT OF LOT 25 BLK 8 OAKDALE PARK ADDITION	4081 LOT 27 SANTA MARIE PARK 1982 1268.94 4082 LOT 25	
	1982 618.24 4046 W 40.08 FT OF LOTS 1 & 2 BLK 8 & W 40.08 FT OF N 19 FT OF LOT 3	SANTA MARIE PARK 1982 1933.77 4083 LOT 56	
	BLK 8 OAKDALE PARK ADDITION 1982 589.98 4047 LOTS 6, 7, 8, 9 & 10 BLK 9	SANTA MARIE PARK 4084 LOT 65 5540 100 100 100 100 100 100 100 100 100 1	1
	OAKDALE PARK ADDITION ALSO LOT 3 OF WESTON & MEIGS FOURTH ADDITION EXCEPT COM AT	SEYMOUR 1982 198.49 4085 LOT 22 OAKLEY 1982 599.29 4086 LOT 15	
	SW COR OF SD LOT 3 TH N ALONG W LINE OF SD LOT 3, 18 FT TH SE LY TO A PT ON E LINE OF SD LOT 3 WHICH	OAKLEY 1982 448.52 4087 PART OF LOTS 6 & 7 OAKLEY	
2	IS 1 FT N OF SE COR OF SD LOT 3 TH S 1 FT TH W LY ALONG S LINE OF SD LOT 3 TO BEG 1982 3114.93	COM AT NW COR SD LOT 6 TH SE LY 65.3 FT TO A PT WHICH IS 5.7 FT E OF W LINE SD LOT 6 TH SE LY TO A PT ON S LINE SD LOT 6 WHICH IS 8.4 FT	
	4048 ALL OF LOT 5 BLK 4 & THAT PART OF LOTS 3 & 4 BLK 4 COM AT SW COR OF SD LOT 4 TH E ALONG S	E OF SW COR SD LOT 6 TH W 40 FT TH N LY TO NW COR SD LOT 7 TH E 40 FT TO BEG	
	LINE OF SD LOT 4 TO SE COR OF SD LOT 4 TH N ALONG E LINE OF SD LOTS 4 & 3 TO A PT 10 FT N OF SE COR OF SD LOT 3 TH SW LY TO BEG ALSO E	4088 LOTS 1 & 2 WHEELER S ADDITION	
	30 FT OF THAT PART OF LOT 10 BLK 4 DESCRIBED AS COM AT A PT ON W LINE OF SD LOT 10 WHICH IS 34 FT S	1982 1000.19 4089 LOTS 6 & 7 & PART OF LOT 5 COM ON N LINE GRIGGS ST 115 FT E OF SW COR SD LOT 5 TH N AT RT ANG-	1
	OF NW COR OF SD LOT 10 TH S ALONG W LINE OF SD LOT 10 TO SW COR THEREOF TH E ALONG S LINE OF SD LOT 10 TO SE COR THEREOF TH N TO	LES TO N LINE GRIGGS ST 9.1 FT TH SE LY 10.34 FT TO SE COR SD LOT 5 TH W TO BEG	
	NE COR THEREOF TH SW LY TO BEG ALL IN OAKDALE PARK ADDITION	DE GRAFF ADDITION ALSO PART OF NW 1/4 OF SE 1/4 OF SEC 5 T6N R11W COM AT SE COR LOT 5 DE GRAFF ADD TH NW LY ALONG E	
	ALSO ALL OF LOT 8 & E 30 FT OF LOT 7 OF WESTON & MEIGS FOURTH ADDI- TION 1982 239.87	LY LINE SD LOT 5, 10.34 FT TH N LY AT RT ANGLES TO N LINE GRIGGS ST 31.02 FT TO W LY LINE OF LOT 6 DE	
	4049 LOT 26 BLK 1 OAKDALE PARK SECOND ADDITION 1982 858.73	GRAFF ADD TH SE LY ALONG W LY LINE SD LOT 6, 45.83 FT TO N LINE GRIGGS ST TH W 17.13 FT TO BEG 1982 908.22	
	4050 LOT 20 BLK 2 OAKDALE PARK SECOND ADDITION 1982 179.26 4051 LOT 6 BLK 2 ALSO N 1/2 OF VAC	4090 LOT 98 POWERS PINE ADDITION 1982 1537.71	
	ALLEY ADJ SD LOT ON THE S OAKDALE PARK SECOND ADDITION 1982 77.59	4091 PART SE 1/4 COM AT SW COR OF SYLVAN AVE /66 FT WIDE/ & BOS- TON ST /66 FT WIDE/ TH W 47 FT TH SWLY TO A PT 50 FT W & 68 FT S FROM	4
	4052 LOTS 6, 7 & 8 BLK 3 & W 31 FT OF LOT 5 BLK 3 ALSO W 175 FT OF LOT 9 BLK 3 OAKDALE PARK SECOND ADDITION	SW COR OF SD SYLVAN AVE & BOS- TON ST TH S 39 FT TH E 50 FT TH N 107 FT TO BEG	
	& PART OF SE 1/4 OF NW 1/4 OF SEC 5 T6N R11W COM AT SW COR SD LOT 8 BLK 3 OAKDALE PARK SECOND ADD	SEC 5 0.121 A. 1981 410.35 4092 LOT 1 BLK 3 GROVE PARK ADDITION	
	TH E 175 FT S 18 FT W 175 FT TH N 18 FT TO BEG 1982 8214.36	1982 690.08 4093 LOT 14 G LEPPINK S SUBDIVISION OF LOTS 3, 4, 5 & 6 BLK 3 & ALL OF	
	4053 LOT 78 UNDERWOOD \$ ADDITION 1982 35.72 4054 LOT 39	BLK 8 & THE VACATED DYK AVE OF GROVE PARK ADDITION 1982 1247.73	
	UNDERWOOD S ADDITION 1982 1191.15 4055 LOT 147	KOSTER & VAN DYKE ADDITION 1982 823.34	ġ
	CUTCHEON & UNDERWOOD ADDI- TION ALSO PART OF LOT 1 UNDERWOOD & JENKS ADDITION & PART OF NE 1/4	R W BROWN S ADDITION 1982 130.24 4096 LOT 95	Ē
	OF SEC 5 T6N R11W COM AT NE COR OF SD LOT 147 TH SW LY 134.7 FT TO SW COR OF SD LOT 147 TH W 5 43 FT	R W BROWN S ADDITION ALSO LOT 115 R W BROWN S ADDI- TION NO 1 EXCEPT E 15 FT OF SD LOT 115 & EXCEPT S 120 FT OF SD LOT 115	
	TH N 59.5 FT TH E 125 FT TO BEG 1982 2563.25 4056 PART OF LOT 3 UNDERWOOD & JENKS ADDITION	4097 LOT 70 BELVEDERE HEIGHTS	
	& PART OF SEC 5 T6N R11W & PART OF VACATED SPRINGBROOK ST COM ON W LINE OF SYLVAN AVE AT A PT	4098 LOT 98 BELVEDERE HEIGHTS 1982 1410.40	
	29 FT S OF NE COR OF SD LOT 3 TH S ALONG W LINE OF SYLVAN AVE 55 FT TH W LY PAR WITH S LINE OF	4099 LOT 3 DAVIS, TURNER & CARROLL S ADDI- TION	
	NOBLE ST EXTENDED E LY, TO A PT 125 FT E LY FROM E LINE OF PHILADELPHIA AVE TH N PAR WITH E LINE OF PHILADELPHIA AVE 55 FT TH	4100 LOT 21 DAVIS, TURNER & CARROLL S ADDI- TION	e
	E LY TO BEG 1982 328.70 4057 W 26 FT OF LOT 15 & E 13 FT	4101 LOT 31 DAVIS, TURNER & CARROLL S ADDI-	
	OF LOT 16 BLK 6 ALSO S 1/2 OF VAC- ATED ALLEY ADJ SD PARCEL ON THE N SILVER CREEK PARK ADDITION	TION 1982 257.55 4102 LOT 33 DAVIS, TURNER & CARROLL S ADDI-	
	1982 986.03 4058 LOT 9 BLK 5 SILVER CREEK PARK ADDITION	1982 101.96 1982 101.96	
	1982 1360.89 4059 LOT 65 WATSON & KUIPER ADDITION 1982 1186.07	DAVIS, TURNER & CARROLL S ADDI- TION 1982 28.17 4104 LOT 37	
	4060 LOTS 1 & 2 EXCEPT THAT PART OF LOT 2 COM ON E LINE OF SD LOT 2, 6.8 FT N OF SE COR THEREOF TH	DAVIS, TURNER & CARROLL S ADDI- TION 1982 271 70	
	W LY TO SW COR SD LOT 2 TH E LY TO SE COR SD LOT 2 TH N TO BEG VENEMA PLAT 1982 2641.05	DAVIS, TURNER & CARROLL S ADDI-	C
	4061 LOT 28 EXCEPT N 1 FT OF W 35 FT THEREOF	1981 179.48 1982 250.46 TOTAL 429.94	

& PART OF LOT 44 1/2 DAVIS, TURNER & CARROLL S ADD COM AT NE COR EUCLID AVE & HOME ST TH E 39.25 FT N TO N LINE SD LOT 44 1/2 W TO E LINE EUCLID AVE S TO BEG 4108 PART OF LOT 1 BLK 2 SCRANTON S ADDITION & PART OF LOT 44 1/2 DAVIS, TURNER 4149 LOT 27 & CARROLL S ADD COM 39 1/4 FT E OF NE COR EUCLID AVE & HOME ST TH E 39.5 FT N LY 70 FT W 39.5 FT S LY 72.22 FT TO BEG 1982 328.27 4109 PART OF LOT 1 BLK 2 SCRANTONS ADDITION & PART OF LOT 44 1/2 DAVIS TURNER & CARROLLS ADD COM AT NE COR OF SD LOT 44 1/2 TH W 39.75 FT TH S TO N LINE OF HOME W 39.75 FT TH S TO N LINE OF HOME W 39.75 FT TH S TO N LINE OF HOME ST TH E 39.75 FT TH N TO BEG 1982 328.27 4110 LOTS 16 & 17 & S 3 FT OF LOT 15 BLK 5 & W 1/2 OF VACATED ALLEY TION ADJ SD PARCEL ON THE EAST SCRANTON S ADDITION 1982 646.56 4111 N 112 FT OF LOT 13 BLK 5 & W 1/2 OF VACATED ALLEY ADJ ON THE E SCRANTON S ADDITION 1982 363.64 4112 S 88 FT OF LOT 13 BLK 5 & W 1/2 OF VACATED ALLEY ADJON THEE SCRANTON S ADDITION 1982 455 59 4113 PART OF LOTS 11 & 12 BLK 5 COM 37 FT W OF NE COR SD LOT 11 TH S 99.18 FT W 38 FT N 99.5 FT E 38 FT TO BEG SCRANTON S ADDITION 1982 370.71 4114 E 1/2 OF N 150 FT OF LOT 10 BLK 5 SCRANTON S ADDITION 1982 377.77 4115 W 30 FT OF LOT 5 BLK 1 CENTENNIAL PLAT 1982 305.51 4116 LOT 4 BLK 1 **GENTENNIAL PLAT** 1982 35.02 4117 E 1/2 OF LOT 3 BLK 1 ALSO W 1/2 OF VACATED ALLEY ADJ SD PAR-CEL ON THE EAST CENTENNIAL PLAT 1982 175.26 4118 E 80 FT OF LOT 2 BLK 1 CENTENNIAL PLAT 1982 264.63 4119 LOT 204 HOUSEMAN S FAIR GROUND ADDI- TION 1982 217.48 4120 LOT 206 HOUSEMAN S FAIR GROUND ADDI-TION 1982 328.27 HOUSEMAN S FAIR GROUND ADDI- TION 1982 236.33 4163 PART OF LOTS 22 & 23 COM AT 4122 LOT 216 A PT 16.71 FT N OF SE COR OF SD HOUSEMAN S FAIR GROUND ADDI LOT 23 TH W 116 FT TO A PT 13.4 FT TION 1982 455.59 4123 LOT 193 1982 4123 LOT 193 HOUSEMAN S FAIR GROUND ADDI-N 30 FT TO BEG HOUSEMAN S FAIR GROUND ADDI-4124 LOT 187 1982 110.98 4124LOT 18719621962236.33HOUSEMAN S FAIR GROUND ADDI-
TION198228.174164PART OF LOTS 21 & 22 COM AT
A PT 27.71 FT N OF SE COR SD LOT
22 TH W 116 FT TO A PT ON W LOT
LINE 24.4 FT N OF SW COR SD LOT 22
TH S 30 FT E TO A PT ON E LINE OF
LOT 21, 30 FT S OF PT OF BEG TH N
TO BEG
HOUSEMAN S FAIR GROUND ADDI-
TION 1982 229.24 TION 4126 LOT 175 HOUSEMAN S FAIR GROUND ADDI- 4165 PART OF LOT 21 COM AT A PT HOUSEMAN S FAIR GROUND ADDI-1982 257.554127 N 1 FT OF LOT 171 & S 39 FT8.71 FT N OF SE COR SD LOT 21 TH N4127 N 1 FT OF LOT 171 & S 39 FT30 FT W 116 FT TO A PT ON W LINEOF LOT 172OF SD LOT 5.6 FT S OF NW COR SDHOUSEMAN S FAIR GROUND ADDI-1982 122.59 4128 N 1 FT OF LOT 182 ALSO LOT 183 ALSO S 1/2 OF LOT 184 HOUSEMANS FAIR GROUND ADDI-TION GOR SD COT 21 TH WLY 116 FT TO A PT 5.4 FT N OF SW COR SD LOT ST SW COR SD LOT 21 FT WLY 116 FT TO A PT 5.4 FT N OF SW COR SD LOT ST SW COR SD LOT 21 FT WLY 116 FT TO A PT 5.4 FT N OF SW COR SD LOT ST SW COR SD LOT 21 FT WLY 116 FT TO A ST COR SD LOT 22 FT TO ST COR SD LOT 22 FT TH WLY 116 FT TO A ST COR SD LOT 22 FT TH WLY 116 FT TO A ST COR SD LOT 22 FT TH WLY 116 FT TO A ST COR SD LOT 22 FT TH WLY 116 FT TO A ST COR SD LOT 22 FT TH WLY 116 FT TO A ST COR SD LOT 25 FT LE SD COT ST COR SD LOT 25 FT LE SD COT ST COR SD LOT 25 FT LE SD COT ST COR SD LOT 25 FT LE SD COT ST COR SD LOT 25 FT LE SD COT ST COR SD LOT 25 FT LE SD COT ST COR SD COR SD LOT 25 FT LE SD COT ST COR SD COR SD LOT 25 FT LE SD COT ST COR SD COR SD LOT 25 FT LE SD COT ST COR SD COR SD LOT 25 FT LE SD COT ST COR SD HOUSEMANS FAIR GROUND ADDI-4130 LOT 160 1982 175.32 4134 LOT 126 HOUSEMAN S FAIR GROUND ADDI-1982 173.89 W TO BEG 4135 LOT 117 HOUSEMAN S FAIR GROUND ADDI- TION 1982 271.70 4170 W LY 1/2 OF LOT 5 FTS 105 FTE 45 FT INNE CHORE 4136 LOT 116 JED MINER S ADDITION JED MINER S ADDITION HOUSEMAN S FAIR GROUND ADDI 4171 ELY 1/2 OF LOT 5 JED MINER S ADDITION TION 1982 278.77 1982 406.07 HOUSEMAN S FAIR GROUND ADDI 4171 ELY 1/2 OF LOT 5 4220 N 70 FT OF LOT 63 TION EATON S ADDITION JED MINER S ADDITION JED MINER S ADDITION 1982 No. 1982 271.70 470 WLV 1/2 OF LOUTS 1982 470.80 LOT 1/2 1982 470.80 1982 480.40 1982 480.40 1982 480.40 1982 480.40 1982 480.40 1982 1982 1982 <

4145 LOT 98

Totals of Taxes, Interest and Charges Due In Sald Years

1982 335.33

Sale M Description or Parc Sec. or Acres Years Which Delingu

CITY OF GRAND RAPIDS TOWN 6 NORTH RANGE 11 WEST

DAVIS, TURNER & CARROLL S ADDI-

4107 PART OF LOT 1 BLK 2

SCRANTON S ADDITION

Totals of Taxes, Interest and Charges Due In Said Years CITY OF GRAND RAPIDS TOWN 6 NORTH RANGE 11 WEST HOUSEMAN S FAIR GROUND ADDI-1982 62.36 4146 LOT 112 HOUSEMAN S FAIR GROUND ADDI-1982 285.84
 1982
 285.84
 1982
 200.97

 4147
 LOT 25
 4183
 W 37 FT OF LOTS 2 & 3 BLK 2

 STUART, MINER & MORMAN ADDI WESTON & MEIGS ADDITION
 TION 4148 LOT 26 1982 413.14 STUART, MINER & MORMAN ADDI-STUART, MINER & MORMAN ADDI-1982 392.55 4150 LOT 28 STUART, MINER & MORMAN ADDI-1982 315.56 1982 547.54 4152 LOT 79 HOUSEMAN S FAIR GROUND ADDI-1982 455.59 4153 LOT 65 HOUSEMAN S FAIR GROUND ADDI-TION 1982 202.61 4154 LOT 63 HOUSEMAN S FAIR GROUND ADDI-TION 1982 292.05 4155 LOT 62 HOUSEMAN S FAIR GROUND ADDI- WESTON & MEIGS ADDITION TION 1982 192.94 4156 LOT 61 HOUSEMAN S FAIR GROUND ADDI-TION 1982 140.24 4157 LOT 35 HOUSEMAN S FAIR GROUND ADDI-TION 1982 448.52 4158 LOT 43 HOUSEMAN S FAIR GROUND ADDI-1982 808.16 4159 LOT 49 HOUSEMAN S FAIR GROUND ADDI-TION 1982 285.84 4160 LOT 9 STUART, MINER & MORMAN ADDI-TION 4161 N 1 FT OF LOT 24 & S 21 FT OF LOT 25 HOUSEMAN S FAIR GROUND ADDI-4162 PART OF LOTS 23 & 24 COM AT A PT 18 FT N OF SE COR SD LOT 24 TH W 116 FT S 45.6 FT E LY 116 FT TO A PT 42.29 FT S OF BEG N 42.29 FT TO 1982 236.33 HOUSEMAN S FAIR GROUND ADDI-1982 193.89 4166 N 36 FT OF LOT 20 & PART OF LOT 21 COM AT A PT 8.71 FT N OF SE COR SD LOT 21 TH W LY 116 FT TO A PT 5.4 FT N OF SW COR SD LOT S TO OF SD LOT 55 AT A PT 145.7 FT E OF
SW COR OF SD LOT 52 TH E ALONG
S LINE OF SD LOT 55 TO SE COR OF
SD LOT 55 TO NE COR OF SD
LOT 55 TO NE COR OF SD LOT 55 TH4217 LOT 1 BLK 1
REYNOLDS & FRANKLIN S ADDITION
1982 85.82J F TROUT S ADDITION
1982 993.104218 LOT 2 BLK 1
REYNOLDS & FRANKLIN S ADDITION
1982 993.101982 993.101982 993.104218 LOT 2 BLK 1
REYNOLDS & FRANKLIN S ADDITION
1982 993.101982 993.101982 993.10
 1982
 993.10

 STUART MINER & MORMAN ADDITION
 4219
 PART OF LOTS 56 & 57 COM 12

 1982
 13.89
 FT E OF NW COR SD LOT 57 TH W 53

 4170
 W LY 1/2 OF LOT 5
 FT S 105 FT E 43 FT THNELY TO BEG

 JED MINER S ADDITION
 JED MINER S ADDITION

CITY OF GRAND RAPIDS TOWN 6 NORTH RANGE 11

L K RATHBUN S SUBDIVISION

Totals of Taxes,

Interest and

Charges Due in Said Years

Sale No. Descriptio or Parcel Sec. or Bil Acres Years for Which Which

OF LOT 23 BLK 2 WESTON & MEIGS 1982 28.17 4182 LOT 10 BLK 2 WESTON & MEIGS ADDITION 1982 200.97 1982 272.83 4184 LOTS 3 & 4 L K RATHBUNS SUBDIVISION 4185 LOT 8 BLK 2 1982 224.69 WESTON & MEIGS ADDITION 4186 LOT 3 BLK 1 1982 28.17 WESTON & MEIGS ADDITION 1982 214.82 4187 LOT.4 BLK 1 WESTON & MEIGS ADDITION 1982 28.17 4188 W 52.54 FT OF LOTS 5 & 6 BLK 1 WESTON & MEIGS ADDITION 1982 257.55 4189 LOT 4 BLK 4 WESTON & MEIGS ADDITION 1982 300.82 4190 LOT 3 BLK 4 WESTON & MEIGS ADDITION 1982 186.83 4191 LOT 2 BLK 4 WESTON & MEIGS ADDITION 1982 250.46 4192 ALL OF BLKS 7 & 8 WESTON & MEIGS ADDITION & ALL OF VAC PARIS AVE LYING BE TWEEN SD BLKS 4193 LOTS 4, 5 & 6 BLK 11 & W 1/2 OF VAC ALLEY ADJ SD LOTS ON THE E 4194 S 42 1/2 FT OF LOT 16 BLK 15 OAKDALE PARK ADDITION 1982 28.17 4195 LOT 17 BLK 15 OAKDALE PARK ADDITION 1982 257.55 4196 LOT 7 BLK 15 OAKDALE PARK ADDITION 1982 158.54 4197 LOT 18 BLK 15 OAKDALE PARK ADDITION 1982 193.89 4198 LOT 12 BLK 11 OAKDALE PARK ADDITION 1982 250.46 4199 LOT 24 BLK 11 OAKDALE PARK ADDITION 4200 LOT 27 BLK 11 OAKDALE PARK ADDITION 4201 S 10 FT OF LOT 14 BLK 16 & N 35 FT OF LOT 15 BLK 16 OAKDALE PARK ADDITION 4202 LOT 7 & THAT PART OF LOT 6 LYING W OF THE FOLLOWING DESC LINE: COM AT A PT ON S LINE OF EVERGREEN ST 201.15 FT W FROM CL OF VAC LINDEN AVE TH S 0D 59M E 56.46 FT TO N LINE OF THE C & O RY CO S RT OF WAY & PT OF ENDING ALL IN BLK 17 OF OAKDALE PARK ADDITION 1982 404.42 4203 N 22 FT OF LOT 47 & S 14 FT OF E 120 FT OF VACATED AMELIA ST ADJ ON THE N EXCEPT THE W 8 FT OF N22 FT OF SDLOT 47 FOR ALLEY DAVIS, TURNER & CARROLL SECOND ADDITION 1982 50.95 4204 LOT 45 HARVEY ADDITION 1982 964.82 4205 LOT 25 HARVEY ADDITION 4206 LOT 27 & N 6 FT OF W 54 FT OF LOT 28 HARVEY ADDITION 1982 105.48 4256 LOT 9 & W 4207 W 54 FT OF LOTS 29 & 30 & W VAN ANDEN ADDIT 54 FT OF S 36 FT OF LOT 28 4208 LOT 36 1982 181.35 HARVEY ADDITION 4208 LOT 36 STOW S ADDITION 1982 389.02 PARK VIEW ADDIT/ 4260 LOT 14 4209 W 42 FT OF LOTS 41 & 42 4260 W 42 FT OF LOTS 4T a 42 STOW S ADDITION 1982 787.98 4210 W 43 FT OF E 86 FT OF LOTS 4260 LOT 14 PARK VIEW ADDITION 1982 830.43 4261 LOT 10 BLK 1 WESTON & MEIGS REPLATTED SEC-41 & 42 STOW S ADDITION 1982 993.10 1982 717.28

CITY OF GRAND RAPIDS TOWN 6 NORTH RANGE 11 WEST

REYNOLDS & FRANKLIN S ADDITION 4233 LOTS 14 & 15 BLK 2 EX N 40 FT THEREOF REYNOLDS & FRANKLIN ADDITION

1982 642.70 4234 N 40 FT OF LOT 63 EXCEPT E 38 FT THEREOF H E THOMPSON S ADDITION

 IBDIVISION
 1982
 611.19

 1982
 215.10
 OF A LINE DRAWN FROM A PT ON S

 DDITION
 OF NE COR OF SD LOT TO A PT ON S

 1982
 28.17
 LINE OF SD LOT WHICH IS 86.15 FT W

 VIDITION
 OF SE COR SD LOT
 427

 VIDITION
 REYNOLDS & FRANKLIN S 400
 427

1982 773.85 4236 ALL OF LOTS 27 & 28 ALSO PART OF LOTS 25 & 26 COM AT NW COR SD LOT 26 TH S TO A PT 3 FT S OF NW COR SD LOT 25 E LY TO A PT 3 FT N OF SE COR SD LOT 26 TH N TO NE COR SD LOT 26 W TO BEG HORTON & KIRTLAND SUBD N OF LOTS A, B & F OF REYNOLD S & FRANKLIN S FOURTH ADD N

1982 2124.74 4237 LOTS 14 & 15 HORTON & KIRTLAND SUBDIVISION OF LOTS A, B & F RANKLIN S FOURT 4238 LOT 13 **R H STEVENS ADDI**

4239 LOT 12 **R H STEVENS ADDI** 4240 LOTS 10 & 1 R H STEVENS ADD 4241 LOTS 8 & 9 **R H STEVENS ADD** 4242 N 20 FT OF **R H STEVENS ADDI**

1243 S 21 FT OF R H STEVENS ADD 1244 LOT 15 R H STEVENS ADD 4245 LOT 44 HORTON & KIRTLA

OF LOTS A, B & FRANKLIN S FOUR 1982 115.59 4246 LOT 20 **REYNOLDS & FRA** ADDITION

4247 LOT 37

R H STEVENS ADD 4248 LOT 7 **REYNOLDS & FRA** ADDITION 4249 LOT 46

R H STEVENS ADD 4250 S 40 FT OF **COLLINS ADDITION** 4251 LOT 1120 DORAN S ASSESSO 4252 LOT 1123 DORAN S ASSESS 4253 LOT 5 EXC FOR STREET COLLINS ADDITION 4254 LOT 17 KINSEY & BUYS AD 4255 LOT 17 COLLINS ADDITION

4257 LOT 50 PARK VIEW ADDIT 4258 LOT 17 PARK VIEW ADDIT 4260 LOT 14 PARK VIEW ADDITION 1982 830.43

THE N WESTON & MEIGS THIRD ADDITION 1982 1488 20 4267 PART OF LOTS 25 & 26 BLK 8 COM 41 FT E OF SW COA SD LOT 26 TH E 38 FT TH N LY 10.85 FT TO A PT 45.89 FT W OF E LINE SD LOT 26 TH

4181 LOT 19 REYNOLDS & FRANKLIN S ADDITION OF BLK 1 STOW & PARRISH ADDITION ALONG SD AVE LINE FROM NW COR 1982 247.92

Supplement To The Grand Valley Ledger - Wednesday, February 6, 13, 20, 1985 - Page 29

uanhuisn	Totals of Taxes, Interest and Charges Due in Said Years Dollars Cents	Sale No.	Description or Parcel	Sec. or Blk.	Acres Years for Which Delinquent	Totals of Taxes, Interest and Charges Due In Said Years Dollars Cents	Sale No.	Description or Parcel	Sec. or Blk.	Acres	Years for Which Delinquent	Totals of Taxes, Interest and Charges Due in Said Years Dollars Cents	
----------	---	----------	--------------------------	--------------	---	---	----------	--------------------------	--------------	-------	----------------------------------	---	--

F OF	REYNO DDITIO	DLDS & N 2648.12
NITION		
25.5	1982	243.39
NOITION	1982	172.67
DITION	1982	681.91 LOT 7
NOITION	4	
LOT 6	1962 & S 40	000.19 FT OF
NOITION	1982	377.77
LOT	5	
	1982	681.91
DITIO	1982	818.26
AND S F OF ATH A		ISION OLDS &
		1028.49
ANKLI	IN S F	OURTH
		901.15
DITIO	1982	858.73
ANKL	IN S F	OURTH
	1982	498.87
DITIO	1982	971.90
LOT	43	
	1982	1516.10
SORS	PLAT 1982	NO 34 1035.55
SOR S	PLAT	NO 34
CEPT	PART	971.90 TAKEN
N	1982	936.53
DDIT	ON	
	1982	864.60
N	1982	809.22
17.11 TION	FT OF 1982	809.22 LOT 8 439.32
		752.64
		802.15
NOI	1982	876.6

	1982	653.61
S RE	PLATTE	D SEC-
	1979	166.62
	1981	141 32

TOWN 6 NORTH RANGE 11 WEST 4275 LOT 40

CITY OF GRAND RAPIDS

ALFRED HANNAH ADDITION 1982 1622.59 4276 LOT 4 FREDERICK O CUTTER S SUBDIVI-

OF BLOCK 3 STOW & PARISH ADD 1982 993.10 FREDERICK O CUTTER S SUBDIVI-

OF BLOCK 3 STOW & PARISH ADD 1982 1134.56

HOME OWNERS ADDITION 1982 208.00 4279 THAT PART OF LOTS 13, 30 & 31 LYING SLY OF A LINE DESCR AS: COM AT A PT ON E LINE OF SD LOT 1 WHICH IS 3 FT S OF NE COR OF SD LOT 31 TH WLY ON A STRAIGHT LINE. PART OF WHICH LINE IS THE CENTER LINE OF A 1 FT BRICK WALL 73.63 FT TO A PT WHICH IS 10.72 FT E OF W LINE OF SD LOT 30 TH NLY ALONG THE FACE OF ANOTHER WALL 8.48 FT TO AN ANGLE IN A BUILDING. HWLY ALONG THE FACE OF A BRICK WALL, 3.85 FT TH NLY 16.4 FT ALONG THE FACE OF A BRICK WALL TO AN ANGLE IN SD WALL TH W ALONG THE S FACE OF ANOTHER WALL 10.8 FT TO W TERMINUS OF SD WALL, TH CONTINUING WLY 25.62 FT ON AN EX-TENSION OF S LINE OF SD LAST MEN-TIONED WALL TO W LINE OF SD LOT 13 & A PT OF ENDING EX S 63 FT OF SD LOTS 30 & 31 ALSO EX E 10 FT OF ENTIRE PARCEL FOR STREET

HOME OWNERS ADDITION 1982 1558.92 4280 LOT 22 BLK 1 & S 6.2 INCHES OF LOT 23 BLK 1

KENWOOD ADD - REPLATTED 1982 851.66 4281 LOT 14 BLK 6 KENWOOD ADDITION REPLATTED

1982 787.98 4282 LOT 13 BLK 6 EXCEPT AN EASE-MENT TO STATE HIGHWAY COMMIS SIONER OVER & UNDER W LY 13 FT THEREOF ALSO PART OF LOT 12 BLK 6 COM AT NW COR OF SD LOT 12 TH S ALONG W LINE OF SD LOT 12, 18 INCHES TH E LY TO NE COR OF LOT 12 TH W ALONG N LINE OF SD OT 12 TO BEG **KENWOOD ADDITION - REPLATTED** 1982 667.77

4283 LOT 7 BLK 6 **KENWOOD ADDITION - REPLATTED** 1982 217.48

4284 LOT 1165 DORAN S ASSESSOR S PLAT NO 37 1982 943.61

4285 LOT 9 BLK 4 **KENWOOD ADDITION - REPLATTED** & PART OF NW 1/4 OF SEC 7 T6N R11W COM AT SE COR SD LOT 9 TH E 15 FT N 42.5 FT W 15 FT S TO BEG

1982 1226.52 4286 LOT 1 BLK 9 **KENWOOD ADDITION - REPLATTED** & PART OF NW 1/4 OF SEC 7 T6N R11W COM AT SE COR SD LOT 1 TH E 15 FT N 42 FT W 15 FT S TO BEG

1982 1177.01 4287 LOT 2 BLK 9 KENWOOD ADDITION - REPLATTED

& PART OF NW 1/4 OF SEC 7 T6N R11W COM AT SE COR SD LOT 2 TH E 15 FT N 42 FT W 15 FT S TO BEG

1982 978.95 4288 LOT 11 & PART OF LOT 9 COM AT SW COR SD LOT 11 TH W TO W LINE SD LOT 9 TH N 140.06 FT E 163.8 FT TO W LINE LOT 10 SD SUB TH S LY ALONG W LY LINE SD LOTS 10 & 11 TO BEG ALSO PART OF LOT 10 COM 50 FT E OF SW COR THEREOF TH W 50 FT TH NE LY ALONG W LY LINE SD LOT 10 FT TH SE LY TO BEG

BURTON FARM SUBDIVISION 1982 120.21 4289 LOT 10 BLK 12

KENWOOD ADDITION - REPLATTED 1982 703.12 4290 LOT 24

PLAYGROUND HEIGHTS 1982 2202.54 4291 S 27 FT OF LOT 67 BLK 3 & N 14 FT OF LOT 68 BLK 3

UNION BOULEVARD ADDITION 1982 1120.41 4292 PART OF LOTS 34, 35 & 36 BLK 3 COM 4 FT S OF NW COR SD LOT 34 TH N 48 FT TH E LY TO E LINE SD LOT

36 TO A PT WHICH IS 4 FT N OF S LINE

4295 LOT 13 BLK 7	1000	Constantine 1
UNION BOULEVARD A	ODITIO	11
UNION BOULEVAND A		and the second se
	1982	1846.24
4296 LOT 31		
COLLEGE AVE PLAT	1082	1877 20
4297 LOT 37 BLK 4	1002	19/1.60
	-	
UNION BOULEVARD A	DDITIO	N
	1982	1544.80
4298 LOT 47		
HANNAH SPARK	1082	1629.65
	1992	1020.00
4299 LOT 49	1000	24.25
DEMING ADDITION	1982	53.53
4300 LOT 75		
DEMING ADDITION	1982	1092.13
4301 LOT 165	1006	1006-10
JENESEN ADDITION	1982	504.91
4302 LOTS 25 & 26		1
DATTICS DADK & DOL	II EVAD	D ADDI.

A Se De	Dollars Cents
CITY OF GRA	NO RAPIDS
TOWN 6 NORT	
LINE OF SD LOT	W LY TO A PT IN S 89 WHICH IS 20 FT LY LOT LINE FROM F 89

SW COR OF SD LOT 89		
ALGER PARK NO 2		2393.24
4310 LOT 96		
FAIRFAX ADDITION	1982	1177.00
4311 LOT 79	1	
SUNRISE ADDITION	1982	872.88
4312 LOT 106	diam'r.	
SUNRISE ADDITION	1982	639.47
4313 LOT 42		
FAIRFAX ADDITION	1982	412.19
4314 LOTS 53 & 54		FOF 00
FAIRFAX ADDITION	1982	535.99
4315 LOT 176 FAIRFAX ADDITION	1982	260.04
4316 LOT 158	1905	200.04
FAIRFAX ADDITION	1982	667.77
4317 LOT 272	1006	001.11
FAIRFAX ADDITION	1982	377.24
4318 LOT 303	1996	977 Mare
FAIRFAX ADDITION	1982	1247.73
4319 LOT 282 & W 1/2		
FAIRFAX ADDITION	1982	901.15
4320 LOT 209		
BOSMA ADDITION NO 4	1982	1368.80
4321 LOT 94		
BURTON-KALAMAZOO		
	1982	99.25
4322 LOT 76		
BURTON-KALAMAZOO		
		809.22
4323 E 53.6 FT OF S 1	TOPT	OF N 150
FT OF W 3/4 OF NE 1/4 N SEC 8	1082	1290.16
4324 LOT 53	1905	1290.10
MAPLE ROW PLAT	1082	1495.25
4325 E 47.4 FT OF W 5		
4325 E 47.4 FT OF # :	20.41	

1244 EXCEPT N 160 FT THEREOF DORAN S ASSESSOR S PLAT NO 44 1982 92.68 4326 LOT 1

JAMES FRIAR S ADDITION 1982 943.61 4327 LOT 161

BAXTER BROTHERS ADDITION NO 1 1982 1721.62 4328 LOT 225

BAXTER BROTHERS ADDITION NO 1 1982 1283.08 4329 PART OF LOT 1 H M GUILD PLAT

& PART OF SE 1/4 OF SW 1/4 OF SEC 8 T6N R11W COM AT SE COR OF SC LOT 1 TH N LY ALONG E LINE OF SO LOT 1 TO A PT 161 FT S OF NE COF OF SD LOT 1 TH W LY PAR WITH S LINE OF BAXTER BROTHERS ADD N NO 1 TO A PT 88 FT W LY OF W LINE OF SD LOT 1 TH S LY PAR WITH W INE OF SD LOT 1, 40 FT MORE OR LESS TO CENTER LINE OF KEN-O-SHA CREEK TH WLY ALONG CENTERLINE OF SD CREEK TO A PT 192.56 FT S OF LINE OF BAXTER BROTHERS ADDI-TION NO 1 & 610 FT E OF W LINE OF SD SE 1/4 OF SW 1/4 OF SEC 8 TH S 65D 37M W 10.95 FT TO A PT 600 FT E OF W LINE OF SD SE 1/4 OF SW 1/4 OF SEC 8 TH S PAR WITH W LINE OF SD SE 1/4 OF SW 1/4 OF SEC 8 TO N LINE OF 28TH STREET TH ELY ALONG N LINE OF 28TH STREET 181.41 FT MORE OR LESS TO BEG

1982 358.4 4330 LOT 2 INDIAN VILLAGE PARK 1982 723.16 4331 LOT 226

INDIAN VILLAGE NO 4 1982 2938.08 4332 PART S 1/2 OF SEC COM AT CEN OF SEC TH S 87D 13M 31S E ALONG EAW 1/4 LINE 656.53 FT TH S 0D 00M 37S E 1322.22 FT TH N 87D 02M 50S W 655.26 FT TO BEG OF THIS DESC - TH S 0D 03M 54S E 188.72 FT TO NLY LINE OF C&O RR R/W /100 FT WIDE/ TH N 46D 37M 30S W 927.28 FT ALONG SD RR R/W TH N 42D 08M 30S E 317.40 FT TH S 47D 51M 30S E 290.98 FT TH S 11D 11M 30S E 53.59 FT TH S 47D 51M 30S E 312.0 FT TH S 23D 33M 30S E 80.27 FT TO A LINE BEARING N 15D 08M 30S E FROM BEG TH S 15D 08M 30S W 148.74 FT TO BEG SEC9 5.50 A. 1982

4333 PART NW 1/4 COM 420 FT E ALONG N LINE OF INVERNESS DR /60 FT WIDE/ FROM SE COR OF LOT 166 OF RIDGEMOOR COUNTRY CLUB ES-TATES NO.3 TH W ALONG N LINE OF SD DR 420 FT TO E LINE OF SD PLAT TH N ALONG E LINE OF SD PLAT TO N SEC LINE TH E ALONG N SEC LINE 642.61 FT TH S PAR WITH W 1/8 LINE 440 FT TH SWLY TO BEG SEC 10 8.68 A. 1982

SEC 10 8.68 A.	1982	22933.10
1001 107 10	- ° , 3	22933.10
4334 LOT 42 RIDGEMOOR COUNTR TATES	Y CL	UB ES-
	1982	3433.18
4335 LOT 43 RIDGEMOOR COUNTR TATES	RY CL	UB ES-
	1982	533.37
4336 LOT 34 EXC N 2.5		
KNOLLCREST VISTA		
TOWN AND COUNTRY 4338 LOT 63		
RIDGEMOOR GOLF RID	1982	3051.26
4339 LOT 2		
LAKE EASTBROOK PAR	R	
and the second second in	1982	49.15
4340 S 338 FT OF E 10 SE 1/4 ALSO S 338 FT 0 EX E 1300 FT	OFE 1	OF W 1/2 /2 SE 1/4
SEC11 0.93 A.	1982	6050.10
4341 N 310 FT OF W 8 FT OF E 1/2 OF NW 1/4 SEC 15 T6N R11W	OF OF	OF E 255
EXC RT-OF-WAY FOR I	HWY .	57 A.
	1982	4951.29
4342 LOT 4		
WOODLANDS PLAT 4343 LOT 6		2556.17
ENGELWOOD TERRAC	E	
	1982	480.35
4344 LOT 4		1 N.
ENGELWOOD TERRAC		
	1982	370.71
1345 LOT 3		
ENGELWOOD TERRAC	E	
	1982	370.71
4346 LOT 2		
ENGELWOOD TERRAC	E	
	1982	370.71
4347 LOT 1	1.19	
ENGELWOOD TERRAC	E	
		370.71
4348 LOT 13		
JOHN NEWHOF PLAT	1982	26.00

JOHN NEWHOF PLAT 1982 26.00 4349 LOT 65 BROOKSIDE ESTATES 1982 1940.86 RATHBUN BROOKSIDE ESTATE

4351 PART OF LOT 122 COM 5 FT W LY ALONG S LY LOT LINE FROM SE COR THEREOF TH W LY 105.38 FT TO SW COR OF SD LOT TH N LY ALONG W LOT LINE 70 FT TH SE LY PAR WITH S LY LOT LINE 90.02 FT TH S LY 72.85 BROOKSIDE ESTATES 1982 1572.50 1352 LOT 7

VINELAND PLAT 1982 858.73 4353 N 500 FT OF W 220 FT OF E 1 2 NE 1/4 ALSO S 150 FT OF N 500 FT OF E 175 FT OF W 395 FT OF NE 1 4 NE 1 4 SEC 17 T6N R11W 3.13 A

> 1982 16964 53 TOTAL 20683.69

Sale No. Description or Parcel Sec. or Bik Acres Which Delinquent Delinquent Sale No. Sale No. Sale No. Description or Parcel Sale No. Sale No. Description Acres Sale No. Description	Totals of Taxes, Interest and Charges Due in Said Years Dollars Cents	Sale No. Description or Parcel Sec. or Blk. Acres Years for Which Delinquent	Totals of Taxes, Interest and Charges Due in Said Years Dollars Cents	Sale No. Description or Parcel Sec. or Bik. Acres Years for Which Delinquent	Totals of Taxes, Interest and Charges Due in Said Yesrs Dollars Cents	Sale No. Description or Parcel Sec. or Bik. Acres Years for Which Delinqueet	Totals of Interest a Charges in Said Yo Dollars C
---	---	---	---	---	---	---	---

CITY OF GRAND RAPIDS TOWN 6 NORTH RANGE 11 WEST

KEN-O-SHA HEIGHTS NO 2 1686.23 4355 LOT 42 KEN-O-SHA HEIGHTS NO 1 1982 1778.16 4356 LOTS 18 & 19 KEN-O-SHAHEIGHTS 1982 2520.82 4357 LOT 9 MILLBROOK GARDENS 1982 444.08 4358 W 1/2 OF FOL DESC - S 137 FT OF N 792 FT OF W 1/2 OF SW 1/4 EX W 200 FT & EX E 870 FT SEC 17 0.395 A. 1982 1313.76 4359 LOT 108 HICKORY RIDGE 1982 2039.86 4360 LOT 54 HICKORY RIDGE 1982 985.40

4361 LOT 86 HICKORY RIDGE 1982 374.10 4362 LOT 1 HANNA CENTENNIAL PLAT 1982 194.68 4363 LOT 9 GROOTERS PLAT 1982 220.18

4364 LOT 20 GROOTER SPLAT NO 1 1982 25.84 4365 N 100 FT OF LOT 148 LANGDON PLAT NO 1 1982 1625.14 4366 E 120 FT OF LOT 8 LANGDON PLAT 1982 1536.63 4367 LOT 4 EXC THE W 179 FT AND

W 30 FT OF LOT 3 LANGDON PLAT 1982 2797.78 4368 SELY 30 FT OF LOT 105 ALSO PARTLOT 106 COM AT MOST NLY COR OF SD LOT TH S 41D 58M E 235.0 FT LONG NELY LINE OF SD LOT 9D 00M W 176.07 FT TH S 48D 02M W 2.79 FT TH S 41D 58M E 12.0 FT TH 48D 02M W 40.0 FT TH S 41D 58M E 5.0 FT TH S 48D 02M W 22.0 FT TH N 41D 58M W 20.0 FT TH S 89D 57M W 15.0 FT TO W LINE OF SD LOT TH N D 03M W 190.0 FT ALONG SD W LINE

LANGDON PLAT NO.1 1982 91.87 4369 LOT 106 EX COM AT MOST NLY COR THEREOF TH S 41D 58M E 235.0 T ALONG NELY LINE OF SD LOT TH S 79D 00M W 176.07 FT TH S 48D 02M W 52.79 FT TH S 41D 58M E 12.0 FT TH S 48D 02M W 40.0 FT TH S 41D 58M E 15.0 FT TH S 48D 02M W 22.0 FT TH N 41D 58M W 20.0 FT TH S 89D 57M W 15.0 FT TO W LINE OF SD LOT TH N D 03M W 190.0 FT ALONG SD W LINE

ANGDON PLAT NO.1 ALSO N 141.75 FT OF S 191.75 FT OF W 20.0 FT OF E 337.46 FT OF SE 1/4 SEC 20 0.06 A. 1982 88.05 4370 E 6 FT OF LOT 274 & W 70 FT

BROOKSIDE ESTATES NO 2

1982 2039.86 4371 PART NE 1/4 COM 1402.96 FT N 89D 13M 11S W ALONG N SEC LINE FROM NE COR OF SEC TH N 89D 13M 11S W ALONG N SEC LINE TO A PT 203.31 FT ELY ALONG N SEC LINE ROM N 1/4 COR TH S 14D 22M E 11.28 FT TH S 62D 20M W TO N&S 1/4 LINE TH S ALONG N&S 1/4 LINE TO SW COR OF N 1/2 NE 1/4 TH E ALONG N 1/8 LINE TO A PT 1095.0 FT N 89D 14M 32S W ONG N 1.8 LINE FROM F SEC LINE TH N 17D 20M 00S E 258 0 FT TH N 5D 10M 00S W 713.0 FT TH N 64D 00M 00S W 390.0 FT TH N 1D 31M 42S W 196.92

4372 LOT 13

4373 PART E 1/2 SW 1/4 COM 827.59 FT N 2D 05M 01S W ALONG N&S 1/4 INE FROM S 1/4 COR TH S 89D 13M 31S W 204.01 FT TH N 0D 46M 29S W 251.08 FT TH N 3D 39M 01S W 389.58 FT TH N 2D 23M 17S W 132.25 FT TH N 81D 34M 49S E 210.86 FT TO N&S 1.4 LINE TH S 2D 05M 01S E 800.63 FT

SEC 21 3.68 A. 1982 3947.80 4374 PART SE 1/4 COM 827.59 FT N IVANREST ADD. 2D 05M 01S W ALONG N&S 1/4 LINE & 5.31 FT N 89D 13M 31S E FROM S 1 4 COR SD PT BEING INT OF WLY LINE OF EASTCASTLE DR & NLY LINE OF 43RD ST TH S 89D 13M 31S W 35.31 FT TH N 2D 05M 01S W ALONG N&S 1 4 LINE 800.63 FT TH N 81D 34M 49S E 54.52 FT TH NELY 223.88 FT ALONG A 413.0 FT RAD CURVE RT /LONG CHORD BEARS N 48D 28M 15S E 221.15 FT TH N 64D 00M 00S E 135.0 T TH NELY 339.43 FT ALONG A 478.0 T RAD CURVE RT LONG CHORD BEARS N 77D 00M 00S E 336.53 FT/ TH N 0D 00M 00S 160.0 FT TH NELY 99.01 FT ALONG A 183.0 FT RAD CURVE RT LONG CHORD BEARS N 15D 30M 00S E 97.81 FT/ TH N 32D 00M 00S W 305.0 FT TH N 79D 00M 00S E 150.0 FT TH N 34D 00M 00S E 212 32 FT TO E&W 1/4 S 8 A. OF SE 1/4 SW 1/4 LINE TH N 89D 53M 33S E ALONG E&W 1 4 LINE 478.65 FT TO NE COR OF W 4397 LOT 130 EX N 48 FT ALSO LOT 1 2 SE 1 4 TH S 2D 01M 56S E ALONG E 1 8 LINE 1121.86 FT TO A PT 1517.40 FT N 2D 01M 56S W ALONG E 1/8 LINE FROM S SEC LINE TH NWLY 148.50 FT ALONG A 390.0 FT RAD CURVE RT / LONG CHORD BEARS N 56D 54M 31S W 147.61 FT. TH N 46D 00M 00S W 280.0
 FT
 TH
 NWLY
 258.50
 FT
 ALONG
 A

 336.61
 FT
 RAD
 CURVE
 LT
 LONG
 4399
 LOTS 38 & 39 N OF FORMER GR

 CHORD
 BEARS
 N
 68D
 00M
 00S
 W

 252.19
 FT
 TH
 90D
 00M
 00S
 W
 90.0
 FT

 TH
 S
 00D
 00M
 00S
 W
 90.0
 FT

 TH
 S
 00D
 00M
 00S
 90.0
 FT
 ALLEY
 AU
 THERETO
 ON
 THE N

 11M
 30S
 W
 358.05
 FT
 TH
 S
 18D
 45M
 GRANDVILLE
 IMPROVEMENT
 CO'S
 11M 30S W 358.05 FT TH S 18D 45M 00S E 300.57 FT TH N 71D 15M 00S E 40.0 FT TH S 18D 45M 00S E 230.0 FT TH N 71D 15M 00S E 135.0 FT TH S 18D 45M 00S E 293.50 FT TO N LINE OF TH N 71D 15M 00S E 135.0 FT TH S 18D 45M 00S E 293.50 FT TO N LINE OF 43RD ST 66 FT WIDE/ TH WLY ALONG N LINE OF SD ST TO BEG SEC 21 25.66 A. 1982 9283.77 H400 CDT 36T EX THAT PART LYING E OF A LINE EXT FROM A PT 1.34 FT 1.357 FT W OF SE COR OF SD LOT TO A PT 1.357 FT W OF SE COR OF SD LOT GRANDVILLE IMPROVEMENT CO'S PLAT LINE TO BEG & EX THAT PART OF RE-MAINDER LYING SLY OF NLY LINE OF RELOCATED 44TH ST SEC 20 14.07 A. 1982 1923.44 CALVIN CREST NO.1 1982 2536.30

CITY OF GRANDVILLE

TOWN 6 NORTH RANGE 12 WEST 4375 PART OF NW 1/4 COM AT N 1/4 COR TH W 1062 6 FT TH S 68D 43M W 526 FT TH S 55D 48M W 826 FT TH S 31D 23M W 323 FT TH S 4D 42M E 379 FT TH S 10D 17M E 592 FT TH S 502 FT TH S 7D 45M W 366 FT TO E&W 1/4 LINE TH E ALONG EAW 1/4 LINE TO NWLY LINE OF STL M21 RELOCATED TH NELY ALONG SD NWLY LINE TO N&S 1/4 LINE TH N TO BEG

SEC8 114.70 A. 1982 1276.56 4376 PART OF SW 1/4 COM ON E&W 1/4 LINE 2429 FT W OF CEN OF SEC TH S 11D 15M W 734 FT TO W SEC LINE TH S ALONG W SEC LINE TO NWLY LINE OF STL M21 RELOCATED TH ELY ALONG SD NWLY LINE TO E&W 1/4 LINE TH W TO BEG

SEC8 12.75A 1982 214.29 4377 S 300 FT OF E 100 FT OF W 600 FT OF SE 1/4 SW 1/4 ALSO PART SE 4 SW 1/4 COM 517.32 FT W ALONG S SEC LINE FROM S 1/4 COR TH N PAR WITH N&S 1/4 LINE 292.84 FT TH W PAR WITH CL OF 28TH ST 182.18 FT TO A PT 600 FT E FROM W 1/8 LINE TH S PAR WITH W 1/8 LINE 293.83 FT TO S SEC LINE THE 180.33 FT TO BEG SEC 8 T6N R12W 1.91 A.

1982 6043.17 MANWARING PARK 1982 1085.90 4379 PART OF LOT 97 OF MANWAR-

CITY OF GRANDVILLE TOWN 6 NORTH RANGE 12 WEST

PART OF SE 1/4 OF SEC 8 T6N R12W DESC AS - COM AT SW COR OF SD LOT TH E ALONG S LOT LINE 268 FT TH NLY TO A PT ON S LINE OF VIA DUCT ST 200 FT S 89D 40M E FROM NW COR OF SD LOT 97 TH N 89D 40M W 200 FT TO SD NW COR TH S ALONG W LOT LINE TO BEG EX THAT PART LYING SLY OF A LINE 80 FT NLY FROM A PAR WITH CL OF 28TH ST ALSO LOTS 98 TO 103 INCL EX THAT PART LYING SLY OF A LINE 80 FT NLY FROM & PAR WITH CL OF 28TH ST ALSO LOTS 105 TO 109 INCL

MANWARING PARK 1982 12015.04 4380 THAT PART OF LOT 25 LYING SELY OF A LINE WHICH IS PAR WITH & 50 FT SELY OF /MEAS PERP TO/ CL OF STL M21 BLK 3

IVANREST ADD. 1982 24.22 4381 THAT PART OF LOTS 22 & 23 & 24 LYING SELY OF SELY LINE OF HWY BLK 3 ALSO N 1/2 OF THAT PART OF VAC PORTION OF ALLEY ADJ THERETO ON THE S VANRESTADD. 1982 773.02 4382 LOTS 27 & 28 BLK 4 ALSO N 1/2

THAT PART OF VACATED ALLEY ADJ THERETO ON THE S IVANREST ADD 198 1982 399.08 4383 LOTS 43 TO 46 INCL BLK 4 ALSO S 1/2 OF THAT PART OF VAC ALLEY

ADJ THERETO ON THE N IVANREST ADD. 1982 1365.45 4384 LOTS 28 29 & 30 BLK 9 ALSO S 1/2 OF THAT PART OF VAC ALLEY ADJ

HERETO ON THE N IVANREST ADD. 4385 LOTS 47 & 48 BLK 5 ALSO S 1/2 OF THAT PART OF VAC ALLEY ADJ THERETO ON THE N ALSO W 1/2 OF THAT PART OF VAC ALLEY ADJ THERETO ON THE E

VANREST ADD. 1982 1104.78 4386 THAT PART OF LOTS 42 43 & 44 VANRESTADD. LYING NELY OF NELY LINE OF HWY ALSO S 1/2 OF THAT PART OF VAC ALLEY ADJ THERETO ON THE N BLK

IVANREST ADD. 1982 44.06 4387 LOTS 15 16 & 17 BLK 6 ALSO N 1/2 OF THAT PART OF VAC ALLEY ADJ THERETO ON THE S

IVANRESTADD. 1982 1265.3 4388 PART OF BLK 11 & PART OF VAC PORTIONS OF ALLEYS IN BLK 11 DESC AS - COM AT NE COR OF LO 21 OF SD BLK TH W ALONG N LINE OF LOTS 21 22 & 23 TO CL OF VAC ALLEY H S ALONG SD CL TO CL OF VAC E&W ALLEY TH W ALONG SD CL TO E LINE OF LOT 28 OF SD BLK EXT S TH N ALONG SD E LINE TO NE COR OF SD OT 28 TH W ALONG N LINE OF LOTS 28 TO 32 INCL TO SELY LINE OF CHICAGO DR /100 FT WIDE/ TH SWLY ALONG SELY LINE OF SD DR TO N LINE OF 28TH ST /SD PT BEING 95 FT N FROM S SEC LINE/ TH E ALONG N LINE OF SD ST TO E LINE OF LOT 49 OF SD BLK TH S ALONG SD E LOT LINE TO N LINE OF 28TH ST SD PT BEING 75 FT N FROM S SEC LINE THE ALONG N LINE OF SD ST TO E LINE OF LOT 54 OF SD BLK TH N ALONG SD E LINE TO CL OF E&W ALLEY TH E ALONG SD O E LINE OF LOT 21 OF SD BLK

SEC 21 44 16 A 1982 1061.91 OF THAT PART OF VAC ALLEY ADJ

MUNSHAW PLAT NO 1 1982 2967.41 IVANREST ADD. 1982 180.24

ADJ THERETO ON THE S ALSO LOTS 66 TO 70 INCL BLK 11 EX S 17 FT & EX COM 17 FT N & 5 FT E FROM SW COR OF LOT 70 TH E 20 FT TH N 83 FT TO NE COR OF LOT 70 TH W 10 FT TH S 73 FT TH SWLY 13.94 FT TO BEG ALSO S 1/2 OF THAT PART OF VAC ALLEY ADJ THERETO ON THE N IVANREST ADD. 1982 6516.41 4391 COM 237.5 FT S OF NW COR OF S 1/4 SW 1/4 TH E 843.1 FT TH SWLY

TO A PT 422 FT E & 221.5 FT N OF SW COR OF SEC TH W 422 FT TH N TO BEG EX S 90 FT OF W 203 FT SEC 9 2.50 A. 1982 833.00 4392 LOTS 236 & 237 HOMEWOOD PARK PLAT

1982 961.56 4393 LOT 238 HOMEWOOD PARK PLAT 1982 530.62

4394 LOT 250 HOMEWOOD PARK PLAT

1982 50.86 4396 E 426.05 FT OF W 710.05 FT OF SEC16 2.65A. 1982 3006.16

PLAT 1982 1335.62 4400 LOT 361 EX THAT PART LYING

1982 2802.71

4401 N 1/2 OF LOTS 27 & 28 EVERSE PLAT 1982 1188.03 4402 LOTS 1 & 2 EX N 42 FT FOR HWY ALSO LOT 3 EX N 77 FT ALSO E 25 FT

OF VAC PORTION OF EARLE AVE LYING W OF & ADJ TO SD LOT 1 CLOSTERHOUSE & WILSON 1ST ADD. TO HAMILTON PARK 1982 2733.78

8 LYING S OF STL M21 CLOSTERHOUSE & WILSON 1ST ADD. TO HAMILTON PARK 1982 4606.38 212 4404 THAT PART OF LOT 4 LYING S FT

OF A LINE COM ON E LINE OF SD LOT 185 FT S FROM NE COR OF SD LOT 4 & EXT TH SWLY TO W LINE OF SD LOT AT A PT 5 FT N FROM SW COR OF SD LOT 4 EX W 180.6 FT CLOSTERHOUSE & WILSON 1ST ADD.

TO HAMILTON PARK 1982 1795.07 4405 N 84.4 FT OF LOT 29 CLOSTERHOUSE & WILSON 1ST ADD. TO HAMILTON PARK 1982 1506.17

4406 W 68 FT OF S 1/2 E 1/2 OF LOT CLOSTERHOUSE & WILSON PLAT OF HAMILTON PARK 1982 1355.50

4407 LOT 5 CARLETON PARK 1982 1215.27 4408 LOT 11

CITY OF GRANDVILLE TOWN 6 NORTH RANGE 12 WEST

CARLETON PARK 1982 1276.56 4410 PART OF SW 1/4 COM 1899.5 FT S OF W 1/4 COR TH E AT RT ANGLES 230 FT TH N 75 FT TH W 230 FT TH S 75 FT TO BEG

SEC 17 0.39 A. 1982 1644.27 4411 S 1/2 S 1/2 OF LOT 15 WHALEN'S ADD. TO HAMILTON PARK 1982 1644.27 4412 W 69 FT OF LOT 3 ALSO E 90 FT OF LOT 4

WHALEN'S ADD TO HAMILTON PARK 1982 1803.83 4413 LOT 8

WYOMINGESTATES 1982 2810.00 4414 W 1/2 OF LOTS 70 & 75 ALSO E 1/2 OF THAT PART OF VAC PORTION OF FAYETTE ST ADJ THERETO ON

VILLAGE OF GRANDVILLE 1962 1085.90 4415 E 1/2 OF LOTS 70 & 75 ALSO W 15 FT OF LOTS 69 & 78 VILLAGE OF GRANDVILLE

1982 1024.62 4416 N 1/2 LOTS 225 & E 36 FT OF N 1/2 LOT 226 VILLAGE OF GRANDVILLE

1982 1705.57 4417 LOT 236 ALSO THAT PART OF LOTS 235 245 & 246 COM AT NE COR OF LOT 245 TH W TO NW COR OF SD

LOT TH N TO A PT 58.9 FT S OF NE COR OF LOT 235 TH W TO A PT 117 FT E OF W LINE OF LOT 235 TH S 24.6 FT TH E 147 FT TO A PT 88 FT N OF SE COR OF LOT 245 TH N TO BEG ALSOE 15 FT OF N 58.9 FT OF LOT 235 VILLAGE OF GRANDVILLE

1982 1194.85 4418 LOT 249 VILLAGE OF GRANDVILLE

1982 1034.92 4419 PART SW 1/4 COM 368.75 FT S & 165 FT W OF CEN OF SEC TH E 165 FT TH N TO S LINE STL M21 TH SWLY ON SD HWY LINE TO A PT N OF BEG TH S TO BEG SEC 18 0.88 A. 1982 5014.93

4420 LOT 10 FRANKLIN DEVENDORF ADD.

1982 1174.41 4421 PART OF SE 1/4 COM ON N&S 1/4 LINE AT A PT 924 FT S FROM E&W 1/4 LINE TH E TO CL OF BUCK CREEK TH SLY & WLY ALONG SD CL TO N&S 1/4 LINE TH N TO BEG SEC 18 0.20 A. 1982 740.90

4422 PART SE 1/4 COM 813,3 FT S 0D ALONG W LINE OF CHESTNUT ST /66 FT WIDE/ & SD W LINE EXT FROM S LINE OF WESTERN ADD TH N 53D W LINE OF WESTERN ADD TH N 53D W 314 FT TH N 29D 30M E 124.9 FT TH N 82D 24M W 201.5 FT TH S 29D 30M W 22.7 FT TH N 43D 48M W 32.7 FT TH N 82D 24M W 110 FT M/L TO CL OF BUCK CREEK TH ELY ALONG CL OF SD CREEK TO W LINE OF SD ST EXT S TH N ALONG EXT W LINE OF SD ST TO BEG

SEC 18 0.58 A. 1982 50.86 4423 PART SE 1/4 COM AT SW COR OF LOT 26 OF DOUGLAS ADD TH S 0D 00M 80.0 FT TH N 85D 24M 00S E 60.19 FT TH N OD 00M 55.17 FT TH ELY TO SE COR OF LOT 27 OF SD PLAT TH N 66D 10M W 163.85 FT TH S 74D 40M W TO BEG EX THAT PART LYING E OF

CLIDE CINE OF LOT 21 OF SD BLKEXT S TH N TO BEGTO BEG EX THAT PART LYING E OFEXT S TH N TO BEG1982 2814.61VANREST ADDITION1982 2814.614389 LOTS 9 & 10 BLK 11 ALSO N 1/24424 PART SE 1/4 COM 210.0 FT S 0DOF THAT PART OF VAC ALLEY ADJ00M ALONG E LINE OF DIVISION AVEFROM SW COR OF LOT 26 OF DOUG-THERETO ON THE SIVANREST ADD.1982 180.244390 LOTS 1 TO 8 INCL BLK 11 ALSON 1/2 OF THAT PART OF VAC ALLEYN 1/2 OF THAT PART OF VAC ALLEYADJ THERETO ON THE S ALSO LOTSWLY ALONG SD LINE FROM SE COR WLY ALONG SD LINE FROM SE COR SD LOT 27 TH SLY TO A PT ON W LINE OF LOT 28 SD PLAT WHICH IS 117.0 FT SWLY FROM NW COR SD LOT 28 TH S 38D W 53.0 FT TH S 85D 23M 00S W 189.0 FT TO BEG EX S 129.58 FT /PERP MEAS/ THEREOF

SEC 18 0.14 A. 1982 24.22 4425 S 2 FT OF N 50 FT OF LOTS 34

DOUGLAS ADD. 1982 17.61 4426 PART SE 1/4 /BEING INDIAN SPRING LAKE/ COM AT MOST ELY COR OF LOT 82 OF SUNNY ACRES NO.3 TH N 70D 00M W ALONG NLY LINE OF SD LOT 173.27 FT TH N 38D 29M W 323.02 FT TH S 3D 35M E 5 FT M/L TO NLY SHORE OF INDIAN SPRING LAKE TH ELY SLY WLY NLY & ELY ALONG NLY ELY SLY WLY & NLY SHORE OF SD LAKE TO BEG SEC 18 5.75 A. 1982 282.38

 HOMEWOOD PARK PLAT
 4427
 S 200 FT OF E 82.5 FT OF W 165

 4395
 1982
 78.10
 FT OF E 1/2 SE 1/4 SW 1/4 NE 1/4

 HOMEWOOD PARK PLAT
 SEC 19
 0.38 A.
 1982
 440.21

FRANK BOUMA PLAT	1982	1592.30	
WYOMING RANCHES	NO.1 1982	1855.36	
4430 LOT 116 EX W WYOMING RANCHES	50 FT	1800.00	

States and a second sec	1006	1102'95
4431 OUTLOT A		
	A	
WYOMING RANCHES	NO 3	
		and a second

4433 E 860 FT OF S 3/8 SE 1/4 EX N 165 FT OF E 180 FT & EX COM AT SE COR OF SEC TH N 0D 00M ALONG E SEC LINE 450.84 FT TH 90D 00M W 478.80 FT TH S 0D 00M TO S SEC LINE TH S 88D 32M 25S E ALONG S SEC LINE TO BEG & EX THAT PART OF RE-

CALVIN CREST NO.1 1982 2536.30

4435 LOT 121 PINE GROVE ESTATES NO.4 1982 338.16 4436 N 101 FT OF S 645.5 FT OF W

200 FT OF NW 1/4 SW 1/4 SEC 21 0.46 A. 1982 1766.83 4437 THAT PART OF N 1181.06 FT OF S 2225.06 FT OF E 1/2 SW 1/4 LYING W OF A LINE EXT SWLY FROM A PT ON FAULT ALLINE FUNCTION OF T 4403 E 150 FT OF THAT PART OF LOT E FROM NW COR OF E 1/2 SW 1/4 TO A PT ON S SEC LINE WHICH IS 631.4 FT E FROM SW COR OF E 1/2 SW 1/4 EX W 180 FT ALSO W 180 FT OF S 2126.76 FT OF E 1/2 SW 1/4 EX S 1044

SEC 21 T6N R12W 19.66 A.

1982	11334.4
CITY OF KENTWOOD TOWN 6 NORTH RANGE 11 4438 LOT 31	Concernance and the second
	222.7
4439 LOT 26 EASTMONT GARDENS NO.2 1982	201 6
4440 LOT 10 EASTMONT GARDENS NO.2	201.0
4441 LOT 12 1982	242.3
EASTMONT GARDENS NO.2 1982 4442 LOT 13	209.6
EASTMONT GARDENS NO.2 1982	212.9
4443 LOT 16	

CITY OF KENTWOOD TOWN'S NORTH RANGE 11 WEST

1982 222.70 4444 LOT 17 EASTMONT GARDENS NO.2

1982 324.18 4445 PART OF N 40 A. OF E 1/2 NE 1/4 COM AT NW COR THEREOF TH S 3D 16M E ALONG E 1/8 LINE 640.0 F TH N 86D 44M E PERP TO E 1/8 LINE 168.0 FT TH S 3D 16M E 140.0 FT 1 BEG OF THIS DESC - TH N 86D 44M E 65.0 FT TH S 70D 49M E 411.48 FT TH N 35D 30M E 90.0 FT TH N 63D 30M E 330.0 FT TH S 1D 07M W 260.36 FT TH 90D 00M E 365.0 FT TO A PT ON E SEC LINE WHICH IS 380.62 FT N 3D 16M W ALONG E SEC LINE FROM SE COR OF N 40 A. OF E 1/2 NE 1/4 TH S 3D 16M E 380.62 FT TO SE COR OF N 40 A. OF 1/2 NE 1/4 TH 90D 00M W ALONG S INE OF N 40 A. OF E 1/2 NE 1/4 1319.55 FT TO SW COR OF N 40 A. OF E 1/2 NE 1/4 TH N 3D 16M W ALONG E 1/8 LINE 382.60 FT TO A PT 940 FT S ALONG E 1/8 LINE FROM NW COR OF E 1/2 NE 1/4 TH N 86D 44M E 168.0 FT TH N 3D 16M W 160.0 FT TO BEG

SEC1 14.08 A. 1982 1296.45 4446 PART SE 1/4 COM AT A PT ON S LINE OF FOREST HILL MEADOWS WHICH IS 444.67 FT S 2D 34M 30S I ALONG N&S 1/4 LINE & 203.55 FT N 73D 14M E ALONG S LINE OF SD PLAT FROM CEN OF SEC TH N 73D 14M E ALONG S LINE OF SD PLAT 140.49 FT TO SE COR OF LOT 17 OF SD PLAT TH S 64D 25M E 185.54 FT TO SE COR OF LOT 19 OF SD PLAT TH S 30D 10M E 237.7 FT TO CL OF FOREST HILL AVE TH S 47D 15M W ALONG CL OF SD AVE 283.54 FT TO A LINE BEARING S 25D

58M E FROM BEG TH N 25D 58M W 486.67 FT TO BEG 480.07 FT TO BEG SEC1 2.34A. 1982 403.47 4447 N85FTOFE430 FT OFLOT 30 ENGLE HEIGHTS 1982 1133.04 4448 LOT 30 EX N 85 FT OF E 430 FT & EX S 86 FT OF E 227 FT ENGLE HEIGHTS 1982 403.47 4449 THAT PART OF S 2/5 N 5/8 NE 1/4 LYING ELY OF ELY LINE OF STL

US16 RELOCATED SEC 12 4.77 A. 1982 272.33 4450 THAT PART OF S 2/5 N 5/8 NE

1/4 LYING WLY OF WLY LINE OF STL US16 RELOCATED EX N 234 FT OF W SEC 12 26.36 A. 1982 1374.03

4451 SW 1/4 SW 1/4 EX COM AT SW COR OF SEC TH E ALONG S SEC LINE TO W 1/8 LINE TH N ALONG W 1/8 LINE TO N LINE OF S 450 FT OF SW 1/4 TH N ALONG SD N LINE TO W LINE OF E 720 FT OF SW 1/4 SW 1/4 TH N 69 F TH W 200 FT TO NW COR OF S 519 FT OF E 920 FT TH N 15 FT TO N LINE OF S 534 FT OF SW 1/4 TH W ALONG SD LINE 136 FT TO E LINE OF W 264 FT OF SW 1/4 TH N PAR WITH W SEC LINE TO N LINE OF S 684 FT OF SW 1/4 TH N ALONG SD N LINE TO W SEC LINE

W ALONG SD N LINE TO W SEC LINE TH S TO BEG SEC 12 T6N R11W 24.51 A. 1982 5984.38 4452 S 363 FT OF W 245 FT OF E 600 ET OF SW 1/4 SE 1/4 EX E 20 A. S 50 FT OF REMAINDER SEC 22 19.24 A. 1982 422 4484 N 315 FT OF THAT PART OF 1/4 NE 1/4 LYING WLY OF STL MS

FT OF SW 1/4 SE 1/4 SEC 12 2.04 A. 1982 5086.84 4453 S 200 FT OF N 1388 FT OF W 1/2 NW 1/4 EX W 710 FT

SEC 14 2.80 A. 1982 2817.99 4454 S 85.0 FT OF N 410.0 FT OF W 183.0 FT OF NW 1/4 SEC 14 0.36 A. 1982 2207.27

4455 LOT 29 29TH STREET COMMERCIAL PARK 1982 2793.14 4456 LOT 27 29TH STREET COMMERCIAL PARK

1982 7573.26

4457 PART NE 174 COM 985:71 FT S OD 08M 56S W ALONG W LINE OF E 7/16 OF NE 1/4 FROM N SEC LINE TO NLY LINE OF 29TH ST /80 FT WIDE/ TH NELY ALONG NLY LINE OF SD ST 44.77 FT ON A 899.01 FT RAD CURVE TO LT LONG CHORD BEARS N 60D 33M 45S E 44.56 FT/ TH N 59D 08M 44S E ALONG NLY LINE OF SD ST 275.39 FT TO BEG OF THIS DESC - TH N OD 08M 20S E 268.56 FT TO A PT 550 FT S FROM CL OF 28TH ST TH ELY PAR WITH SD CL 200 FT TH N PAR WITH E 1/8 LINE 50 FT TH E PAR WITH SD CL 210 FT TH S PAR WITH E 1/8 LINE TO A PT 540 FT S FROM N SEC LINE TH E PAR WITH N SEC LINE TO NW COR OF LOT 9 OF EAST PARIS HOMESITES TH S ALONG W LINE OF SD PLAT 141.4 FT TH W 40 FT TH N 10 FT TO NLY LINE OF SD 29TH ST TH SWLY ALONG NLY LINE OF SD ST TO BEG

SEC14 2.02 A. 1982 8606.35 4458 PART NE 1/4 COM AT INT OF N SEC LINE & E 1/8 LINE TH E ALONG N SEC LINE 640.0 FT TH S PAR WITH E 1/8 LINE 410.83 FT TO A PT 420.0 FT S FROM CL OF 28TH ST TO BEG OF THIS DESC - TH S PAR WITH E 1/8 LINE

4397LOT 130 EX N 48 FT ALSO LOT
131 EX S 1.5 FT
GRANDVILLE IMPROVEMENT COS
PLAT4430LOT 116 EX W 50 FT
19821982 1153.99THIS DESC - TH S PAR WITH E 1/8 LINE
80 FT TH E PAR WITH C 1/8 LINE 70
1982 1153.994398LOT 220
GRANDVILLE IMPROVEMENT CO'S
PLAT1982 813.52
4398 LOT 220
GRANDVILLE IMPROVEMENT CO'S
PLAT4430LOT 116 EX W 50 FT
1982 1153.9980 FT TH E PAR WITH C 1/8 LINE 70
FT H WLY 212 FT TO BEG
1982 24.224398LOT 220
GRANDVILLE IMPROVEMENT CO'S
PLAT1982 1306.72
1982 1306.721982 24.22
1979 782.091982 24.22
1979 782.0924.33 E 860 FT OF S 3/8 SE 1/4 EX NCOM AT SE COR OF LOT 9 TH 90D 00M
9 TH N 0D 00M 135.82 FT PAR WITH W
UNE OF LOT 8 TO N UNE OF LOT 8 TO N
UNE OF LOT 8 TO N UNE OF LOT 8 TO N
UNE OF LOT 8 TO N UNE OF LOT 8 TO N
UNE OF LOT 8 TO N UNE OF LOT 8 TO N
UNE OF LOT 8 TO N UNE OF LOT 8 TO N
UNE OF LOT 8 TO N
UNE OF LOT 8 TO N UNE OF LOT 8 TO N
UNE OF LOT 8 TO N UNE OF LOT 8 TO N
UNE OF LOT 8 TO N
UNE OF LOT 8 TO N UNE OF LOT 8 TO N
UNE OF LOT 8 TO N UNE OF LOT 8 TO N LINE OF LOT 8 TO N LINE OF LOT 8 TH N 87D 33M W 49.25 FT TO NW COR OF LOT 8 TH S 0D OOM 137.98 FT TO BEG

EAST PARIS HOMESITES 1982 1415.37 4460 S 290 FT OF N 540 FT OF E 1/2 NE 1/4 EX W 850 FT & EX E 264 FT OF S 92.5 FT & EX N 140 FT OF E 183 FT ALSO N 250 FT OF E 110 FT OF W 960 FT OF E 1/2 NE 1/4 SEC 14 2.61 A. 1982

4461 LOT 13 ALSO LOT 14 EX S 65 FT EAST PARIS HOMESITES 1982 642.03

EAST PARIS HOMESITES 1982 642.03 4462 PART NE 1/4 COM AT INT OF W LINE OF E 7/16 OF NE 1/4 & SLY LINE OF 29TH ST /80 FT WIDE/ TH NELY ALONG SLY LINE OF SD ST 723.04 FT TO A PT 10 FT W FROM W LINE OF EAST PARIS HOMESITES TH S PAR WITH W LINE OF SD PLAT 80 FT TO S LINE OF LOT 10 OF SD PLAT 80 FT TO S LINE OF LOT 10 OF SD PLAT 85 FT TH SWLY ALONG WLY LINE OF SD PLAT 182 FT TO MOST NLY COR OF LOT 17 OF SD PLAT TH SWLY ALONG NWLY LINE OF LOT 17 OF SD PLAT 70 MOST NLY COR OF LOT 18 OF SD PLAT TH SWLY ALONG WLY LINE OF SD PLAT 182 FT TO MOST NLY COR OF LOT 17 OF SD PLAT TH SWLY ALONG NWLY LINE OF LOT 17 OF SD PLAT TO MOST NLY COR OF LOT 18 OF SD PLAT TH SWLY ALONG WLY LINE OF SD PLAT & WLY LINE OF SD PLAT EXT SWLY 519.61 FT TO A PT 1010 FT N FROM E&W 1/4 LINE TH W 158.80 FT PAR WITH E&W 1/4 LINE TO W LINE OF E 7/16 OF NE 1/4 TH N ALONG SD W LINE 552.38 FT TO BEG SEC 14 7.39A. 1982 9563.35 4463 PART OF E 1/2 SW 1/4 COM ON S SEC LINE 357 FT W FROM S 1/4 COR TH W 410 FT TH NLY 397 FT TO A PT 775 FT W FROM N&S 1/4 LINE THE 410 ET W SI Y 397 FT TO PEG

775 FT W FROM N&S 1/4 LINE TH E 410 4504 SELY 5 FT OF LOT 54 ALSO

FT TH SLY 397 FT TO BEG 55 SEC 14 3.74A. 1982 1514.41 4464 PART SE 1/4 SW 1/4 COM 767 1982 FT W ALONG S SEC LINE FROM S 1/4 COR TH NLY 397 FT TO A PT 775 FT W FROM N&S 1/4 LINE TH W PAR WITH 1982
 4379
 PART OF LOT 97 OF MANWAR-ING PARK & PART OF THAT PORTION
 4408
 LOT 11
 1982
 212.90
 COR TH NLY 397 FT TO A PT 775 FT
 OLD FARM ESTATES NO. 4

 OF VACATED HARDWOOD AVE &
 4409
 LOTS 23 & 24 EX W 40 FT
 4443
 LOT 16
 W FROM N&S 1/4 LINE TR W PAR WITH S SEC LINE TO A PT 200 FT E FROM
 1982
 281

Totals of Taxes, f Taxes. Interest and Charges Due in Sald Years and s Due Years Cents A creation of the second secon

_		
	CITY OF KENTWOOD TOWN 6 NORTH RANGE 11 WEST	CITY OF KENTWOOD TOWN 6 NORTH RANGE 11 WEST
0	W 1/8 LINE TH S PAR WITH W 1/8 LINE 397 FT TO S SEC LINE TH E TO BEG	RANCH HOMESITES NO.4 1982 2200.62
5	SEC 14 3.28 A. 1982 1311.32 4465 PART W 1/2 NE 1/4 COM 336.61	4507 LOT 121 LINDA PLAT NO.1 1982 547.70
	FT S ALONG W LINE OF E 350 FT OF W 1/2 NE 1/4 FROM S LINE OF 29TH	4508 LOT 120 LINDA PLAT NO.1 1982 302.10
ľ	ST /60 FT WIDE/ TH W 181.90 FT TO A PT 257.0 FT E FROM E LINE OF W 533	4509 LOT 119 LINDAPLATNO.1 1982 315.35
	FT OF W 1/2 NE 1/4 TH N PAR WITH E 1/8 LINE 306.40 FT TO S LINE OF SD ST TH ELY ALONG S LINE OF SD ST	4510 LOT 80 EASTERN HEIGHTS NO.2 1982 1463.76
	184.64 FT TO W LINE OF E 350 FT OF W 1/2 NE 1/4 TH S 336.61 FT TO BEG	4511 LOT 186 EASTERN HEIGHTS NO.5
1	SEC 15 1.34 A. 1982 2589.74 4466 LOT 11	1982 1510.23 4512 LOT 230
	STEVENS SUPERVISOR PLAT 1982 2117.59	EASTERN HEIGHTS NO.7 1982 225.93
	4467 W 125 FT OF E 232 FT OF S 200 FT OF SW 1/4 NE 1/4 SEC 15 0.57 A. 1982 1848.79	4513 LOT 78 EASTERN HEIGHTS NO.2
	SEC15 0.57 A. 1982 1848.79 4468 LOT 4 HOME ACRES 1982 1065.15	1982 1357.57 4514 LOT 28 SKY AND MEADOWS PLAT NO.1
	4469 LOT 34 HOME ACRES 1982 1119.56	1982 1629.73 4515 LOT 44
1	4470 LOT 36 HOME ACRES 1981 994.16	SKY AND MEADOWS PLAT NO.1 1982 1689.47
1	1982 1094.45 TOTAL	4516 S 67 FT OF N 1056 FT OF W 330 FT OF NW 1/4 SW 1/4
	4471 LOT 30 HOME ACRES 1982 101.94	SEC 29 0.51 A. 1982 256.37 4517 S 68 FT OF N 455 FT OF W 165 FT OF E 1089 FT OF SW 1/4
	4472 LOT 84 HOME ACRES 1982 839.02	SEC29 0.25 A. 1982 853.05 4518 LOT 43
	4473 LOT 83 HOME ACRES 1982 110.49	BRINKS PLAT NO.1 1982 1423.93
	4474 LOT 176 HOME ACRES 1982 110.49 4475 LOT 175	4519 W 82.5 FT OF E 330 FT OF S 278 FT OF SW 1/4
	HOME ACRES 1982 1033.72 4476 LOT 56	SEC 29 0.53 A. 1982 1042.69 4520 LOT 167 PINE MEADOWS NO.6
	HOME ACRES 1982 196.32 4477 LOTS 52 & 53	1982 2187.33 4521 E 52.5 FT OF LOT 22 BLK 2
	HOME ACRES 1982 561.71 4478 LOT 11	L.M. CONRAD'S SUB. 1982 1146.78
1	POTTER PLAT 1982 1894.15 4479 UNIT NO.15	4522 LOT 14 BLK 3 L.M. CONRAD'S SUB.
	WALNUT HILLS CONDOMINIUM NO.2 KENT COUNTY CONDOMINIUM SUB- DIVISION PLAN NO.58 LIBER 2325	1982 945.80 4523 LOT 9 BLK 6 L.M. CONRAD'S SUB.
	PAGE 1273 1982 142.46	4524 THAT PART OF NW 1/4 LYING
	4480 UNIT NO.16 WALNUT HILLS CONDOMINIUM NO.2	BETWEEN E LINE OF L.M. CONRAD'S SUB. & W LINE OF MADISON AVE & N
	KENT COUNTY CONDOMINIUM SUB- DIVISION PLAN NO.58 LIBER 2325	OF N LINE OF LOT 71 OF SUN GARDEN HOMESITES
	PAGE 1273 4481 UNIT NO.17 1982 142.46	SEC 30 0.58 A. 1982 25.60 4525 LOT 13 BLK 4 L.M. CONRAD'S SUB.
	WALNUT HILLS CONDOMINIUM NO.2 KENT COUNTY CONDOMINIUM SUB-	4526 LOT 19 1982 625.51
	DIVISION PLAN NO.58 LIBER 2325 PAGE 1273	COOPER'S SUB 1982 1081.71 4527 LOT 13
	4482 UNIT NO.18 1982 142.46	COOPER'S SUB. 1982 231.37 4528 LOT 2
	WALNUT HILLS CONDOMINIUM NO.2 KENT COUNTY CONDOMINIUM SUB- DIVISION PLAN NO.58 LIBER 2325	W.C. HARPER PLAT 1982 1127.94 4529 LOT 10
	PAGE 1273 1982 142.46	W.C. HARPER PLAT 1982 517.14 4530 LOT 11 W.C. HARPER PLAT 1982 91.65
	4483 SW 1/4 SE 1/4 EX E 20 A. & EX S 50 FT OF REMAINDER	W.C. HARPER PLAT 1982 91.65 4531 LOT 13 W.C. HARPER PLAT 1982 1171.90
	SEC 22 19.24 A. 1982 4221.37 4484 N 315 FT OF THAT PART OF NW	4532 S 150 FT OF LOT 1 EX W 100 FT KENTWOOD INDUSTRIAL PARK
	1/4 NE 1/4 LYING WLY OF STL M37 SEC 23 0.75A. 1982 2366.58	1982 4393.80 4533 THAT PART OF E 1/2 NW 1/4 NE
	4485 PART OF NE 1/4 COM 515.0 FT S 4D 09M 30S E ALONG N&S 1/4 LINE FROM N 1/4 COR TH N 87D 51M 30S E	1/4 LYING S OF S LINE OF KENTWOOD INDUSTRIAL PARK & E OF CL OF ROGER B CHAFFEE MEMORIAL DR
	PAR WITH N SEC LINE 375.83 FT TO WLY LINE OF BROADMOOR AVE	EXT S EX N 110 FT SEC30 2.91 A. 1982 5518.01
	WHICH IS 105.0 FT SWLY FROM /MEAS PERP TO/ CL OF SD AVE TH S 32D 14M	4534 PART OF LOT 73 COM AT NE COR THEREOF TH W ALONG N LOT
	30S E ALONG WLY LINE OF SD AVE 148.97 FT TH S 57D 45M 30S W 505.21	LINE 238 FT TH SELY TO A POINT 171 FT W & 67 FT S FROM NE COR OF SD
	FT TO N&S 1/4 LINE TH N 4D 09M 30S W 382.47 FT TO BEG SEC 23 2.57 A. 1982 1291.17	LOT TH S 80 FT TH E 87 FT TO A POINT 147 FT S & 84 FT W FROM NE COR OF SD LOT TH SELY TO A POINT 214 FT
	4486 N 5 FT OF S 330 FT OF W 205 FT OF N 3/8 SW 1/4	S & 17 FT W FROM NE COR OF SD LOT TH N 67 FT TH E 17 FT TH N 147 FT TO
	SEC 23 0.02 A. 1982 17.45 4487 THAT PART OF SE 1/4 LYING	BEG EX N 17.0 FT PINE HILL 1982 2691.78
	NELY OF CL OF BROADMOOR AVE EX N 1419 FT	4535 W 1/2 OF LOT 9 PINE HILL 1982 499.89
	SEC 23 0.46 A. 1982 76.40 4488 PART NW 1/4 COM 700.70 FT S 32D 14M 30S E ALONG CL OF BROAD-	4536 E 1/2 OF LOT 8 PINE HILL 1982 1307.49 4537 LOT 6 PINE HILL 1982 769.95
	MOOR AVE FROM N LINE OF S 1/2 NW 1/4 TH N 32D 14M 30S W ALONG SD	PINE HILL 1982 769.95 4538 W 60 FT OF E 145.50 FT OF LOT
	CL 86.0 FT TH N 57D 45M 30S E PERP TO SD CL 60.0 FT TH ELY 190.25 FT	1 EX N 155 FT PINE HILL 1982 656.90
	ALONG A 357.79 FT RAD CURVE TO RT /LONG CHORD BEARS N 72D 59M	4539 E 150 FT OF LOT 10 PINE HILL 1982 522.11
	30S E 188.02 FT/ TH S 32D 14M 30S E 69.61 FT TH S 71D 24M 15S W 324.68 FT TO BEG	4540 LOT 10 EX E 150 FT PINE HILL 1982 154.45
	SEC 25 0.58 A. 1982 135.84 4489 S 115 FT OF N 165 FT OF W 66	4541 LOT 37 PINE HILL 1982 926.39 4542 LOT 40
	FT OF NW 1/4 SEC 26 0.17 A. 1982 129 52	4543 LOT 45
	4490 \$ 365 FT OF N 2088 FT OF E 11/20 OF NW 1/4 EX W 825 FT	PINE HILL 1982 1153.06 4544 LOT 21
	SEC 27 5.28 A. 1982 1005.74 4491 PART NE 1/4 COM 2139.51 FT S 3D 04M E ALONG E SEC LINE FROM	KELLOGGSVILLE HEIGHTS 1979 464.19 1980 1192.97
	NE COR OF SEC TH S 3D 04M E 65.0 FT TO A PT 436.72 FT N ALONG E SEC	TOTAL 1657 18
	LINE FROM E 1/4 COR TH S 86D 57M W 140.75 FT TO E LINE OF MOR-	4545 LOT 14 FLORAPLAT 1982 520.31
	NINGSIDE DR /60 FT WIDE/ EXT S TH N 3D 03M W 65.0 FT ALONG SD E LINE TH N 86D 57M E 140.73 FT TO BEG	4546 PART NE 1/4 SW 1/4 COM AT NW COR OF S 546.7 FT OF NE 1/4 SW
	SEC 27 0.21 A. 1962 229.07 4492 E 160 FT OF S 1/2 SE 1/4	1/4 TH E ALONG N LINE OF S 546.7 FT OF NE 1/4 SW 1/4 107.5 FT TH S PAR
	SEC 27 4.85 A. 1982 541.05 4493 LOT 31	WITH W 1/8 LINE 130.0 FT TH SELY 44.9 FT TO SE COR OF N 174.45 FT OF \$ 546.7 FT OF W 112.5 FT OF NE 1/4
	KENTWOOD MALL PLAT 1982 1321 83	DESC 112.5 FT TO VI 1/8 LINE TH N
	4494 LOT 30 KENTWOOD MALL PLAT 1982 2154.15	174.45 FT TO BEG SEC30 0.43 A. 1982 2258 42
1	4495 LOT 25 KENTWOOD MALL PLAT	4547 COM 257.05 FT S OF SW COR LOT 29 M SLUYTER'S PLAT TH N 48.8
	1982 1266.09 4496 LOT 29 EX THAT PART LYING E	FT TH E 232 FT TH S 44.25 FT TH WLY 232 FT TO BEG SEC 30 0.25 A. 1982 90.96
	OF A LINE EXT S 2D 03M 16S E FROM A PT ON N LINE OF SD LOT WHICH IS	4548 COM 305.85 FT S OF SW COR OF LOT 29 OF M SLUYTER'S PLAT TH
ŧ.,	200.0 FT S 89D 36M 49S W ALONG N LINES OF LOTS 28 & 29 FROM NE COR OF LOT 28	N 48.8 FT TH E 232 FT TH S 44.25 FT TH WLY 232 FT TO BEG
	KENTWOOD MALL PLAT 1982 1238.09	SEC 30 0.25 A. 1982 90.96 4549 E 73 FT OF W 400 FT OF N 168 FT OF NE 1/4 NW 1/4 SE 1/4
	4497 LOT 26 EX THAT PART LYING N OF A LINE EXT S 89D 36M 49S W FROM	SEC 30 0.28 A. 1982 1347.48 4550 LOT 17
	A PT ON E LINE OF SD LOT WHICH IS 300.0 FT S 2D 03M 16S E ALONG E	HIGHTREE PLAT NO.1 1981 1066.29
	LINES OF LOTS 28 27 & 26 FROM NE COR OF LOT 28 KENTWOOD MALL PLAT	1982 1266.10 TOTAL
	KENTWOOD MALL PLAT 1982 481.33 4498 LOT 24	4551 LOT 12 BENJAMIN KUIPHOF PLAT
	KENTWOOD MALL PLAT 1982 1847.05	4552 E 50 FT OF W 725 FT OF N 775
	4499 LOT 23 KENTWOOD MALL PLAT	SEC31 0.42 A 1982 730 76
	1982 1155.25 4500 LOT 10 OLD FARM ESTATES NO.2	PINE CREEK PLAT NO.2
1	4501 W 100 FT OF E 410.05 FT OF N	4554 LOT 140 PINE CREEK PLAT NO.5
E	183 FT OF W 3/4 N 1/2 NE 1/4 SEC 28 0.42 A. 1982 1404.03	4555 LOT 141 1982 248.15
	4502 N 550 FT OF E 639 FT OF W 3/4 N 1/2 NE 1/4 EX N 183 FT OF E 144 FT	PINE CREEK PLAT NO.5
5	& EX N 183 FT OF W 200 FT OF E 410.05 FT SEC 28 6.62 A. 1982 5227.65	4556 LOT 144 PINE CREEK PLAT NO.5
	4503 LOT 11 DILLEY ACRES 1982 2306 81	4557 LOT 14 1982 248.15
-	4504 SELY 5 FT OF LOT 54 ALSO LOT 55	4558 LOT 109 PINE CREEK PLAT NO.4
	OLD FARM ESTATES NO. 3 1982 2247.10	4559 LOT 102 1982 74.97
	4505 LOT 100 OLD FARM ESTATES NO. 4 1982 2618.82	PINE CREEK PLAT NO.3 4560 S 75 ET OF F 1982 236.03
F	4506 LOT 97	4560 S 75 FT OF E 183.36 FT OF N 243 FT OF N 2/3 S 3/4 SE 1/4 NE 1/4

H	
Ш	4564 LOT 75 GARDEN PARK 1982 1013.92
1	4565 PART OF SW 1/4 COM 260 FT N
£	OF NW COR OF LOT 19 BLK 2 OF HON- EYWELL GARDENS TH N TO SW COR
1	OF GARDEN PARK PLAT TH E 200 FT
ł	TO THE EXT W LINE OF LOT 18 BLK 2 OF HONEYWELL GARDENS TH S TO A
ł	PT 140 FT N OF NW COR OF SD LOT
1	18 TH W 200 FT TO BEG SEC 31 T6N R11W 0.41 A.
1	1982 1423.04
1	4566 LOT 161 GARDEN PARK 1982 1040.52
	4567 LOTS 167 & 168 GARDEN PARK 1982 1539.11
t	4568 COM AT NW COR OF LOT 19
ł	BLK 2 OF HONEYWELL GARDENS PLAT TH E 200 FT TH N 150 FT TH W
1	200 FT TH S 150 FT TO BEG
1	SEC31 0.86A. 1982 2081.62 4569 LOT 6 BLK 2
ł	HONEYWELL GARDENS
1	4570 LOT 34 BLK 2
1	HONEYWELL GARDENS
1	4571 LOTS 28 & 29
ł	GARDEN PARK 1980 712.23 4572 LOT 34
ł	GARDEN PARK 1982 349.61
1	4573 E 1/2 OF LOT 42 GARDEN PARK 1982 239.06
1	4574 LOT 63 GARDEN PARK 1982 364.31
1	4575 LOT 55
1	GARDEN PARK 1982 920.99 4576 LOT 148
1	GARDEN PARK 1982 1013.92
ł	4577 LOT 134 GARDEN PARK 1982 947.53
1	4578 LOT 4 ALSO W 1/2 OF LOT 3 BLK
1	HONEYWELL GARDENS
1	1982 1345.93
	4579 LOT 11 BLK 6 HONEYWELL GARDENS
	4580 LOT 10 BLK 6
	HONEYWELL GARDENS
	1982 349.61 4581 LOT 9 BLK 6
	HONEYWELL GARDENS
	4582 LOT 8 BLK 6
	HONEYWELL GARDENS 1982 349.61
	4583 LOTS 6 & 7 BLK 6
	HONEYWELL GARDENS 1982 550.23
1	4584 LOT 6 FISHER HOMESITES 1982 286.69
	4585 LOT 4 BLK 4
1	HONEYWELL GARDENS
1	4586 LOT 31 BLK 4
1	HONEYWELL GARDENS 1982 342.95
1	4587 LOT 32 BLK 4 HONEYWELL GARDENS
3	1982 330.17
1	4588 LOT 39 & W 10 FT OF LOT 40 BLK 4
1	HONEYWELL GARDENS 1982 1115.77
1	4589 LOT 27 EX N 10 FT ALSO W 1/2
	OF LOT 28 EX N 10 FT BLK 4 HONEYWELL GARDENS
3	1981 1366.75
	1982 1270.01
1	TOTAL
	2636.76
	4590 LOT 8 BLK 5 HONEYWELL GARDENS
	4590 LOT 8 BLK 5 HONEYWELL GARDENS 1982 330.17 4591 LOT 7 BLK 5
and the second se	4590 LOT 8 BLK 5 HONEYWELL GARDENS 1982 330.17 4591 LOT 7 BLK 5 HONEYWELL GARDENS
and the second se	2636.76 4590 LOT 8 BLK 5 HONEYWELL GARDENS 1982 330.17 4591 LOT 7 BLK 5 HONEYWELL GARDENS 1982 330.17 4592 LOTS 1 & 2 BLK 5
States of Street, States of Street, St	2636.76 4590 LOT 8 BLK 5 HONEYWELL GARDENS 1982 330.17 4591 LOT 7 BLK 5 HONEYWELL GARDENS 1982 330.17
NAMES OF TAXABLE PARTY.	2636.76 4590 LOT 8 BLK 5 HONEYWELL GARDENS 1982 330.17 4591 LOT 7 BLK 5 HONEYWELL GARDENS 1982 330.17 4592 LOTS 1 & 2 BLK 5 HONEYWELL GARDENS 1982 291.73 4593 LOT 21
Statement of the local division of the local	2636.76 4590 LOT 8 BLK 5 HONEYWELL GARDENS 1982 330.17 4591 LOT 7 BLK 5 HONEYWELL GARDENS 1982 330.17 4592 LOTS 1 & 2 BLK 5 HONEYWELL GARDENS 1982 291.73 4593 LOT 21 FISHER HOMESITES 1982 1327.00 4594 UNIT NO.17
State of the state	2636.76 4590 LOT 8 BLK 5 HONEYWELL GARDENS 1982 330.17 4591 LOT 7 BLK 5 HONEYWELL GARDENS 1982 330.17 4592 LOTS 1 & 2 BLK 5 HONEYWELL GARDENS 1982 291.73 4593 LOT 21 FISHER HOMESITES 1982 1327.00 4594 UNIT NO.17 LEISURE SOUTH CONDOMINIUMS
NAMES OF A DESCRIPTION	2636.76 4590 LOT 8 BLK 5 HONEYWELL GARDENS 1982 330.17 4591 LOT 7 BLK 5 HONEYWELL GARDENS 1982 330.17 4592 LOTS 1 & 2 BLK 5 HONEYWELL GARDENS 1982 291.73 4593 LOT 21 FISHER HOMESITES 1982 1327.00 4594 UNIT NO.17 LEISURE SOUTH CONDOMINIUMS KENT COUNTY CONDOMINIUMS SUB- DIVISION PLAN NO.51 LIBER 2294
the second	2636.76 4590 LOT 8 BLK 5 HONEYWELL GARDENS 1982 330.17 4591 LOT 7 BLK 5 HONEYWELL GARDENS 1982 330.17 4592 LOTS 1 & 2 BLK 5 HONEYWELL GARDENS 1982 291.73 4593 LOT 21 FISHER HOMESITES 1982 1327.00 4594 UNIT NO.17 LEISURE SOUTH CONDOMINIUMS KENT COUNTY CONDOMINIUMS SUB- DIVISION PLAN NO.51 LIBER 2294 PAGE 976 AS AMENDED BY LIBER 2295 PAGE 275 & AS AMENDED BY LIBER
Statements of the statement of the state	2636.76 4590 LOT 8 BLK 5 HONEYWELL GARDENS 1982 330.17 4591 LOT 7 BLK 5 HONEYWELL GARDENS 1982 330.17 4592 LOTS 1 & 2 BLK 5 HONEYWELL GARDENS 1982 291.73 4593 LOT 21 FISHER HOMESITES 1982 1327.00 4594 UNIT NO.17 LEISURE SOUTH CONDOMINIUMS KENT COUNTY CONDOMINIUMS KENT COUNTY CONDOMINIUMS KENT COUNTY CONDOMINIUMS KENT COUNTY CONDOMINIUMS HONE 976 AS AMENDED BY LIBER 2295 PAGE 275 & AS AMENDED BY RE- PLAT NO.1 OF KENT COUNTY CON-
Statement of the statem	4590 LOT 8 BLK 5 HONEYWELL GARDENS 1982 330.17 4591 LOT 7 BLK 5 HONEYWELL GARDENS 1982 330.17 4592 LOTS 1 & 2 BLK 5 HONEYWELL GARDENS 1982 291.73 4593 LOT 21 FISHER HOMESITES 1982 1327.00 4594 UNIT NO.17 LEISURE SOUTH CONDOMINIUMS KENT COUNTY CONDOMINIUM SUB- DIVISION PLAN NO.51 LIBER 2294 PAGE 976 AS AMENDED BY LIBER 2295 PAGE 275 & AS AMENDED BY RE- PLAT NO.1 OF KENT COUNTY CON- DOMINIUM SUBDIVISION PLAN NO.51 LIBER 2317 PAGE 956 & AS AMENDED
the second s	2636.76 4590 LOT 8 BLK 5 HONEYWELL GARDENS 1982 330.17 4591 LOT 7 BLK 5 HONEYWELL GARDENS 1982 330.17 4592 LOTS 1 & 2 BLK 5 HONEYWELL GARDENS 1982 291.73 4593 LOT 21 FISHER HOMESITES 1982 1327.00 4594 UNIT NO.17 LEISURE SOUTH CONDOMINIUMS KENT COUNTY CONDOMINIUMS SUB- DIVISION PLAN NO.51 LIBER 2294 PAGE 976 AS AMENDED BY LIBER 2295 PAGE 275 & AS AMENDED BY RE- PLAT NO.1 OF KENT COUNTY CON- DOMINIUM SUBDIVISION PLAN NO.51 LIBER 2317 PAGE 956 & AS AMENDED BY REPLAT NO.2 OF KENT COUNTY
the second	2636.76 4590 LOT 8 BLK 5 HONEYWELL GARDENS 1982 330.17 1981 LOT 7 BLK 5 HONEYWELL GARDENS 1982 330.17 1982 330.17 4591 LOT 7 BLK 5 HONEYWELL GARDENS 1982 291.73 1982 291.73 4593 LOT 21 FISHER HOMESITES 1982 1327.00 4594 UNIT NO.17 LEISURE SOUTH CONDOMINIUMS KENT COUNTY CONDOMINIUMS KENT COUNTY CONDOMINIUMS BUVISION PLAN NO.51 LIBER 2294 PAGE 976 AS AMENDED BY LIBER 2295 PAGE 275 & AS AMENDED BY RE- PLAT NO.1 OF KENT COUNTY CON- DOMINIUM SUBDIVISION PLAN NO.51 LIBER 2317 PAGE 956 & AS AMENDED BY REPLAT NO.2 OF KENT COUNTY CONDOMINIUM SUBDIVISION PLAN NO.51 LIBER 2345 PAGE 1227 & AS
the second s	2636.76 4590 LOT 8 BLK 5 HONEYWELL GARDENS 1982 330.17 4591 LOT 7 BLK 5 HONEYWELL GARDENS 1982 330.17 4592 LOTS 1 & 2 BLK 5 HONEYWELL GARDENS 1982 291.73 4593 LOT 21 FISHER HOMESITES 1982 1327.00 4594 UNIT NO.17 LEISURE SOUTH CONDOMINIUMS KENT COUNTY CONDOMINIUMS SUB- DIVISION PLAN NO.51 LIBER 2294 PAGE 976 AS AMENDED BY LIBER 295 PAGE 275 & AS AMENDED BY RE- PLAT NO.1 OF KENT COUNTY CON- DOMINIUM SUBDIVISION PLAN NO.51 LIBER 2317 PAGE 956 & AS AMENDED BY REPLAT NO.2 OF KENT COUNTY CONDOMINIUM SUBDIVISION PLAN NO.51 LIBER 2345 PAGE 1227 & AS AMENDED BY REPLAT NO.3 OF KENT COUNTY CONDOMINIUM SUBDIVISION PLAN
And the second se	2636.76 4590 LOT 8 BLK 5 HONEYWELL GARDENS 1982 330.17 4591 LOT 7 BLK 5 HONEYWELL GARDENS 1982 330.17 4592 LOTS 1 & 2 BLK 5 HONEYWELL GARDENS 1982 291.73 4593 LOT 21 FISHER HOMESITES 1982 1327.00 4594 UNIT NO.17 LEISURE SOUTH CONDOMINIUMS KENT COUNTY CONDOMINIUMS SUB- DIVISION PLAN NO.51 LIBER 2956 PAGE 275 & AS AMENDED BY RE- PLAT NO.1 OF KENT COUNTY CON- DOMINIUM SUBDIVISION PLAN NO.51 LIBER 2317 PAGE 956 & AS AMENDED BY REPLAT NO.2 OF KENT COUNTY CONDOMINIUM SUBDIVISION PLAN NO.51 LIBER 2345 PAGE 1227 & AS AMENDED BY REPLAT NO.3 OF KENT COUNTY CONDOMINIUM SUBDIVI- SION PLAN NO.51 LIBER 2389 PAGE
And the second se	 AS90 LOT 8 BLK 5 HONEYWELL GARDENS 1982 330.17 AS91 LOT 7 BLK 5 HONEYWELL GARDENS 1982 330.17 AS91 LOT 7 BLK 5 HONEYWELL GARDENS 1982 291.73 AS93 LOT 21 FISHER HOMESITES 1982 1327.00 AS93 LOT 21 FISHER HOMESITES 1982 1327.00 AS93 LOT 21 FISHER MOMESITES 1982 1327.00 AS94 UNIT NO.17 LEISURE SOUTH CONDOMINIUMS SUB- DIVISION PLAN NO.51 LIBER 2294 PAGE 976 AS AMENDED BY RE- PLAT NO.1 OF KENT COUNTY CON- DOMINIUM SUBDIVISION PLAN NO.51 LIBER 2317 PAGE 956 & AS AMENDED BY REPLAT NO.2 OF KENT COUNTY CONDOMINIUM SUBDIVISION PLAN NO.51 LIBER 2345 PAGE 1227 & AS AMENDED BY REPLAT NO.3 OF KENT COUNTY CONDOMINIUM SUBDIVI- SION PLAN NO.51 LIBER 2389 PAGE 1247 & AS AMENDED BY REPLAT NO.4 OF KENT COUNTY CONDOMINIUM
A REAL PROPERTY AND A REAL PROPERTY A REAL	ASSA AS AMENDED BY REPLAT NO.3 OF KENT COUNTY CONDOMINIUM SUBDIVISION PLAN NO.51 LIBER 2345 PAGE 1227 & AS AMENDED BY REPLAT NO.3 OF KENT COUNTY CONDOMINIUM SUBDIVISION PLAN NO.51 LIBER 2345 PAGE 1227 & AS AMENDED BY REPLAT NO.3 OF KENT COUNTY CONDOMINIUM SUBDIVISION PLAN NO.51 LIBER 2345 PAGE 1227 & AS AMENDED BY REPLAT NO.3 OF KENT COUNTY CONDOMINIUM SUBDIVISION PLAN NO.51 LIBER 2345 PAGE 1227 & AS AMENDED BY REPLAT NO.3 OF KENT COUNTY CONDOMINIUM SUBDIVISION PLAN NO.51 LIBER 2345 PAGE 1227 & AS AMENDED BY REPLAT NO.3 OF KENT COUNTY CONDOMINIUM SUBDIVISION PLAN NO.51 LIBER 2345 PAGE 1227 & AS AMENDED BY REPLAT NO.3 OF KENT COUNTY CONDOMINIUM SUBDIVISION PLAN NO.51 LIBER 2345 PAGE 1227 & AS AMENDED BY REPLAT NO.3 OF KENT COUNTY CONDOMINIUM SUBDIVISION PLAN NO.51 LIBER 2345 PAGE 1227 & AS AMENDED BY REPLAT NO.3 OF KENT COUNTY CONDOMINIUM SUBDIVISION PLAN NO.51 LIBER 2345 PAGE 1227 & AS AMENDED BY REPLAT NO.3 OF KENT COUNTY CONDOMINIUM SUBDIVISION PLAN NO.51 LIBER 2345 PAGE 1227 & AS AMENDED BY REPLAT NO.3 OF KENT COUNTY CONDOMINIUM SUBDIVISION PLAN NO.51 LIBER 2345 PAGE 1227 & AS AMENDED BY REPLAT NO.3 OF KENT COUNTY CONDOMINIUM SUBDIVISION PLAN NO.51 LIBER 2345 PAGE 1227 & AS AMENDED BY REPLAT NO.3 OF KENT COUNTY CONDOMINIUM SUBDIVISION PLAN NO.51 LIBER 2345 PAGE 1227 & AS AMENDED BY REPLAT NO.3 OF KENT COUNTY CONDOMINIUM SUBDIVISION PLAN NO.51 LIBER 2345 PAGE 1227 & AS AMENDED BY REPLAT NO.3 OF KENT COUNTY CONDOMINIUM SUBDIVISION PLAN NO.51 LIBER 2345 PAGE 1227 & AS AMENDED BY REPLAT NO.3 OF KENT COUNTY CONDOMINIUM SUBDIVISION PLAN NO.51 LIBER 2345 PAGE 1227 & AS AMENDED BY REPLAT NO.3 OF KENT COUNTY CONDOMINIUM SUBDIVISION PLAN NO.51 LIBER 2345 PAGE 1247 & AS AMENDED BY REPLAT NO.51 LIBER 2444 PAGE 947
And the second se	 AS90 LOT 8 BLK 5 HONEYWELL GARDENS 1982 330.17 AS91 LOT 7 BLK 5 HONEYWELL GARDENS 1982 330.17 AS91 LOT 7 BLK 5 HONEYWELL GARDENS 1982 291.73 AS93 LOT 21 FISHER HOMESITES 1982 1327.00 AS93 LOT 21 FISHER HOMESITES 1982 1327.00 AS93 LOT 21 FISHER MOMESITES 1982 1327.00 AS94 UNIT NO.17 LEISURE SOUTH CONDOMINIUMS KENT COUNTY CONDOMINIUM SUB- DIVISION PLAN NO.51 LIBER 2294 PAGE 976 AS AMENDED BY RE- PLAT NO.1 OF KENT COUNTY CON- DOMINIUM SUBDIVISION PLAN NO.51 LIBER 2317 PAGE 956 & AS AMENDED BY REPLAT NO.2 OF KENT COUNTY CONDOMINIUM SUBDIVISION PLAN NO.51 LIBER 2345 PAGE 1227 & AS AMENDED BY REPLAT NO.3 OF KENT CONDOMINIUM SUBDIVISION PLAN NO.51 LIBER 2345 PAGE 1227 & AS AMENDED BY REPLAT NO.3 OF KENT CONDOMINIUM SUBDIVISION PLAN NO.51 LIBER 2345 PAGE 1227 & AS AMENDED BY REPLAT NO.3 OF KENT CONDOMINIUM SUBDIVISION PLAN NO.51 LIBER 2345 PAGE 1227 & AS AMENDED BY REPLAT NO.3 OF KENT CONDOMINIUM SUBDIVISION PLAN NO.51 LIBER 2345 PAGE 1227 & AS AMENDED BY REPLAT NO.3 OF KENT CONDOMINIUM SUBDIVISION PLAN NO.51 LIBER 2345 PAGE 1227 & AS AMENDED BY REPLAT NO.3 OF KENT CONDOMINIUM SUBDIVISION PLAN NO.51 LIBER 2345 PAGE 1227 & AS
And the second	ASSA DE LOS ABLAS S HONEYWELL GARDENS 1982 330.17 ASSI LOT 7 BLKS HONEYWELL GARDENS 1982 330.17 ASSI LOT 7 BLKS HONEYWELL GARDENS 1982 201.73 ASSI LOT 1 FISHER HOMESITES 1982 1327.00 ASSI LOT 21 FISHER HOMESITES 1982 1327.00 ASSI LOT 21 FISHER MOMESITES 1982 1327.00 ASSI LOT 21 FISHER MOMESITES 1982 1327.00 ASSI LOT 21 FISHER SOUTH CONDOMINIUMS BUNISION PLAN NO.51 LIBER 2284 PAGE 976 AS AMENDED BY LIBER 2955 PAGE 275 & AS AMENDED BY REP LAT NO.1 OF KENT COUNTY CON- DOMINIUM SUBDIVISION PLAN NO.51 LIBER 2317 PAGE 956 & AS AMENDED BY REPLAT NO.2 OF KENT COUNTY CONDOMINIUM SUBDIVISION PLAN NO.51 LIBER 2345 PAGE 1227 & AS AMENDED BY REPLAT NO.3 OF KENT COUNTY CONDOMINIUM SUBDIVISION PLAN NO.51 LIBER 2345 PAGE 1227 & AS AMENDED BY REPLAT NO.3 OF KENT COUNTY CONDOMINIUM SUBDIVISION PLAN NO.51 LIBER 2345 PAGE 1227 BAS AMENDED BY REPLAT NO.3 OF KENT COUNTY CONDOMINIUM SUBDIVISION PLAN NO.51 LIBER 2345 PAGE 1227 & AS AMENDED BY REPLAT NO.3 OF KENT COUNTY CONDOMINIUM SUBDIVISION PLAN NO.51 LIBER 2345 PAGE 1227 BAS AMENDED BY REPLAT NO.3 OF KENT COUNTY CONDOMINIUM SUBDIVISION PLAN NO.51 LIBER 2345 PAGE 1227 BAS AMENDED BY REPLAT NO.3 OF KENT COUNTY CONDOMINIUM SUBDIVISION PLAN NO.51 LIBER 2345 PAGE 1227 BAS AMENDED BY REPLAT NO.3 OF KENT COUNTY CONDOMINIUM SUBDIVISION PLAN NO.51 LIBER 2365 PAGE 275 BAS AMENDED BY REPLAT NO.4 OF KENT COUNTY CONDOMINIUM SUBDIVISION PLAN NO.51 LIBER 2389 PAGE 147 & AS AMENDED BY REPLAT NO.3 OF KENT COUNTY CONDOMINIUM SUBDIVISION PLAN NO.51 LIBER 2389 PAGE 147 & AS AMENDED BY REPLAT NO.4 OF KENT COUNTY CONDOMINIUM SUBDIVISION PLAN NO.51 LIBER 2389 PAGE 147 & AS AMENDED BY REPLAT NO.51 LIBER 2389 PAGE 147 & AS AMENDED BY REPLAT NO.51 LIBER 2389 PAGE 147 & AS AMENDED BY REPLAT NO.51 LIBER 2389 PAGE 147 & AS AMENDED BY REPLAT NO.51 LIBER 2389 PAGE 147 & AS AMENDED BY REPLAT NO.51 LIBER 2389 PAGE 147 & AS AMENDED BY REPLAT NO.51 LIBER 2389 PAGE 147 & AS AMENDED BY REPLAT NO.51 LIBER 2389 PAGE 147 & AS AMENDED BY REPLAT NO.51 LIBER 2389 PAGE 147 & AS AMENDED BY REPLAT NO.51 LIBER 2389 PAGE 147 & A
A REAL OF A	 ASSA LOT & BLK S HONEYWELL GARDENS 1962 330.17 ASSA LOT 7 BLK S HONEYWELL GARDENS 1962 330.17 ASSA LOT 7 BLK S HONEYWELL GARDENS 1962 30.17 ASSA LOT S 1 & 2 BLK S HONEYWELL GARDENS 1962 201.73 ASSA LOT 21 FISHER HOMESITES 1962 1327.00 ASSA LOT 21 FISHER MOMESITES 1962 1327.00 ASSA LOT 21 FISHER SOUTH CONDOMINIUMS SUB- DIVISION PLAN NO.51 LIBER 2294 PAGE 976 AS AMENDED BY LEFR 2355 PAGE 275 & AS AMENDED BY REF PLAT NO.1 OF KENT COUNTY CON- DOMINIUM SUBDIVISION PLAN NO.51 LIBER 2317 PAGE 956 & AS AMENDED BY REF PLAT NO.1 OF KENT COUNTY CON- DOMINIUM SUBDIVISION PLAN NO.51 LIBER 2317 PAGE 956 & AS AMENDED BY REF PLAT NO.1 OF KENT COUNTY CON- DOMINIUM SUBDIVISION PLAN NO.51 LIBER 2317 PAGE 956 & AS AMENDED BY REPLAT NO.2 OF KENT COUNTY CONDOMINIUM SUBDIVISION PLAN NO.51 LIBER 2317 PAGE 956 & AS AMENDED BY REPLAT NO.3 OF KENT COUNTY CONDOMINIUM SUBDIVISION PLAN NO.51 LIBER 2317 PAGE 956 & AS AMENDED BY REPLAT NO.3 OF KENT COUNTY CONDOMINIUM SUBDIVISION PLAN NO.51 LIBER 2317 PAGE 956 & AS AMENDED BY REPLAT NO.3 OF KENT COUNTY CONDOMINIUM SUBDIVISION PLAN NO.51 LIBER 2317 PAGE 956 & AS AMENDED BY REPLAT NO.3 OF KENT COUNTY CONDOMINIUM SUBDIVISION PLAN NO.51 LIBER 2317 PAGE 956 & AS AMENDED BY REPLAT NO.3 OF KENT COUNTY CONDOMINIUM SUBDIVISION PLAN NO.51 LIBER 2317 PAGE 956 & AS AMENDED BY REPLAT NO.3 OF KENT COUNTY CONDOMINIUM SUBDIVISION PLAN NO.51 LIBER 2317 PAGE 956 & AS AMENDED BY REPLAT NO.3 OF KENT COUNTY CONDOMINIUM SUBDIVISION PLAN NO.51 LIBER 2317 PAGE 956 & AS AMENDED BY REPLAT NO.3 OF KENT COUNTY CONDOMINIUM SUBDIVISION PLAN NO.51 LIBER 236 PAGE 127 A S AMENDED BY REPLAT NO.3 OF KENT COUNTY CONDOMINIUM SUBDIVISION PLAN NO.51 LIBER 236 PAGE 127 A S AMENDED BY REPLAT NO.3 OF KENT COUNTY CONDOMINIUM SUBDIVISION SUBDIVISION PLAN NO.51 LIBER 2389 PAGE 127 A S AMENDED BY REPLAT NO.4 FOR A S AMENDED BY REPLAT NO.51 LIBER 230 A S AMENDED BY REPLAT NO.51 LIBER 230 A S AMENDED
And the second	 Assa LOT & BLK S HONEYWELL GARDENS 1982 330.17 Assa LOT 7 BLK S HONEYWELL GARDENS 1982 330.17 Assa LOT 7 BLK S HONEYWELL GARDENS 1982 30.17 Assa LOT 8 LA 2 BLK S HONEYWELL GARDENS 1982 201.73 Assa LOT 1 FISHER HOMESITES 1982 1327.00 Assa LOT 21 FISHER SOUTH CONDOMINIUMS KINT COUNTY CONDOMINIUMS HONEY CONDOMINIUM SUBDIVISION PLAN NO.51 LIBER 2317 PAGE 9568 & AS AMENDED BY REP PLAT NO.2 OF KENT COUNTY CON- DOMINIUM SUBDIVISION PLAN NO.51 BER 2317 PAGE 9568 & AS AMENDED BY REP LAT NO.2 OF KENT COUNTY CON- DOMINIUM SUBDIVISION PLAN NO.51 BER 2317 PAGE 9568 & AS AMENDED BY REP AGE 976 AS AMENDED BY REP AGE 976 AS AMENDED BY REPLAT NO.3 OF KENT COUNTY CONDOMINIUM SUBDIVISION PLAN NO.51 LIBER 2345 PAGE 1227 & AS AMENDED BY REPLAT NO.3 OF KENT COUNTY CONDOMINIUM SUBDIVISION PLAN NO.51 LIBER 2345 PAGE 1227 & AS AMENDED BY REPLAT NO.3 OF KENT COUNTY CONDOMINIUM SUBDIVISION PLAN NO.51 LIBER 2345 PAGE 1227 & AS AMENDED BY REPLAT NO.3 OF KENT COUNTY CONDOMINIUM SUBDIVISION PLAN NO.51 LIBER 2345 PAGE 1227 & AS AMENDED BY REPLAT NO.3 OF KENT COUNTY CONDOMINIUM SUBDIVISION PLAN NO.51 LIBER 2345 PAGE 1227 & AS AMENDED BY REPLAT NO.3 OF KENT COUNTY CONDOMINIUM SUBDIVISION PLAN NO.51 LIBER 2345 PAGE 1227 & AS AMENDED BY REPLAT NO.3 OF KENT COUNTY CONDOMINIUM SUBDIVISION PLAN NO.51 LIBER 2345 PAGE 1227 & AS MANNO AND NO.51 LIBER 2389 PAGE 1247 & AS AMENDED BY REPLAT NO.4 OF KENT COUNTY CONDOMINIUM SUBDIVISION PLAN NO.51 LIBER 2389 PAGE 1247 & AS AMENDED BY REPLAT NO.3 OF KENT COUNTY CONDOMINIUM SUBDIVISION PLAN NO.51 LIBER 2345 PAGE 1227 & AS
And the second	 ASSA LOT & BLK S HONEYWELL GARDENS 1982 330.17 ASSA LOT 7 BLK S HONEYWELL GARDENS 1982 30.17 ASSA LOT 7 BLK S HONEYWELL GARDENS 1982 01.17 ASSA LOT S 1 & 2 BLK S HONEYWELL GARDENS 1982 01.17 ASSA LOT S 1 ASSA LOT S HONEYWELL GARDENS 1982 01.17 ASSA LOT S HONEYWELL GARDENS 1982 10.17 ASSA MENDED BY REPLATINO.3 OF KENT COUNTY CONDOMINIUM SUBDIVISION PLAN NO.51 LIBER 23.45 PAGE 1227 & ASS MENDED BY REPLATINO.3 OF KENT COUNTY CONDOMINIUM SUBDIVISION PLAN NO.51 LIBER 23.45 PAGE 1227 & ASS MENDED BY REPLATINO.3 OF KENT COUNTY CONDOMINIUM SUBDIVISION PLAN NO.51 LIBER 23.45 PAGE 1227 & ASS MENDED BY REPLATINO.3 OF KENT COUNTY CONDOMINIUM SUBDIVISION PLAN NO.51 LIBER 23.45 PAGE 1227 & ASS MENDED BY REPLATINO.3 OF KENT COUNTY CONDOMINIUM SUBDIVISION PLAN NO.51 LIBER 23.45 PAGE 1227 & ASS MENDED BY REPLATINO.3 OF KENT COUNTY CONDOMINIUM SUBDIVISION PLAN NO.51 LIBER 23.45 PAGE 1227 & ASS MENDED BY REPLATINO.3 OF KENT COUNTY CONDOMINIUM SUBDIVISION PLAN NO.51 LIBER 23.45 PAGE 1227 & ASS MENDED BY REPLATINO.3 OF KENT COUNTY CONDOMINIUM SUBDIVISION PLAN NO.51 LIBER 23.45 PAGE 1227 & ASS MENDEN SUBDIVISION PLAN NO.51 LIBER 23.45 PAGE 1227 & ASS MENDEN SUBDIVISION PLAN NO.51 LIBER 23.45 PAGE 1227 & ASS MENDEN SUBDIVISION PLAN NO.51 LIBER 23.45 PAGE 1227 & ASS
	 ASSA DE LOT S BLKS HONEYWELL GARDENS 1982 330.17 ASSA LOT 7 BLKS HONEYWELL GARDENS 1982 30.17 ASSA LOT 7 BLKS HONEYWELL GARDENS 1982 10TS 1 & 2 BLKS HONEYWELL GARDENS 1982 10TS 1 & 1982 1327.00 ASSA LOT 21 FISHER HOMESITES 1982 1327.00 ASSA UNIT NO.17 LISURE SOUTH CONDOMINIUMS SUB- DIVISION PLAN NO.51 LIBER 2294 PAGE 976 AS AMENDED BY LIBER 2955 PAGE 2756 AS AMENDED BY REP- LAT NO.1 OF KENT COUNTY CONDOMINIUM SUBDIVISION PLAN NO.51 LIBER 2345 PAGE 1227 & AS AMENDED BY REPLAT NO.3 OF KENT CONDOMINIUM SUBDIVISION PLAN NO.51 LIBER 2345 PAGE 1227 & AS AMENDED BY REPLAT NO.3 OF KENT CONDOMINIUM SUBDIVISION PLAN NO.51 LIBER 2345 PAGE 1227 & AS AMENDED BY REPLAT NO.3 OF KENT CONDOMINIUM SUBDIVISION PLAN NO.51 LIBER 2345 PAGE 1227 & AS AMENDED BY REPLAT NO.3 OF KENT CONDOMINIUM SUBDIVISION PLAN NO.51 LIBER 2345 PAGE 1227 & AS AMENDED BY REPLAT NO.3 OF KENT CONDOMINIUM SUBDIVISION PLAN NO.51 LIBER 2345 PAGE 1227 & AS AMENDED BY REPLAT NO.3 OF KENT CONDOMINIUM SUBDIVISION PLAN NO.51 LIBER 2345 PAGE 1227 & AS AMENDED BY REPLAT NO.3 OF KENT CONDOMINIUM SUBDIVISION PLAN NO.51 LIBER 2345 PAGE 1227 & AS AMENDED BY REPLAT NO.3 OF KENT CONDOMINIUM SUBDIVISION PLAN NO.51 LIBER 2345 PAGE 1227 & AS AMENDED BY REPLAT NO.3 OF KENT CONDOMINIUM SUBDIVISION PLAN NO.51 LIBER 2345 PAGE 1227 & AS AMENDED BY REPLAT NO.3 OF KENT CONDOMINIUM SUBDIVISION PLAN NO.51 LIBER 2345 PAGE 1227 & AS AMENDED BY REPLAT NO.3 OF KENT CONDOMINIUM SUBDIVISION PLAN NO.51 LIBER 235 PAGE 1227 & AS AMENDED BY REPLAT NO.3 OF KENT CONDOMINIUM SUBDIVISION PLAN NO.51 LIBER 235 PAGE 1227 & AS AMENDED BY REPLAT NO.3 OF KENT SEC 10 TO TO
	 ASSA LOT & BLK S HONEYWELL GARDENS 1982 330.17 ASSA LOT 7 BLK S HONEYWELL GARDENS 1982 30.17 ASSA LOT 7 BLK S HONEYWELL GARDENS 1982 201.7 ASSA LOT S 1 & 2 BLK S HONEYWELL GARDENS 1982 201.7 ASSA LOT S 1 HER HOMESITES 1982 1327.00 ASSA LOT S HISHER SOUTH CONDOMINIUMS HONEY CONDOMINIUM SUBDIVISION PLAN HONEY CONDOMINIUM SUBDIVISION HER 2317 PAGE 956 & AS AMENDED BY REPLAT NO.2 OF KENT COUNTY CONDOMINIUM SUBDIVISION PLAN HO.51 HER PLAT NO.2 OF KENT COUNTY HONEY CONDOMINIUM SUBDIVISION HER PLAT NO.2 OF KENT COUNTY HER PLAT NO.2 OF KENT COUNTY
· · · · · · · · · · · · · · · · · · ·	 ASOA LOTA B BLK 5 HONEYWELL GARDENS 1962 30.17 ASOA LOTA B LK 5 HONEYWELL GARDENS 1962 30.17 ASOA LOTA B LK 5 HONEYWELL GARDENS 1962 30.17 ASOA LOTA B LK 2 BLK 5 HONEYWELL GARDENS 1962 20.13 ASOA LOTA 1 HONEYWELL GARDENS 1962 20.13 ASOA MENDED BY LIBER 234 AGE 976 AS AMENDED BY LIBER 234 PAGE 976 AS AMENDED BY LIBER 234 PAGE 976 AS AMENDED BY LIBER 234 PAREN NO.1 OF KENT COUNTY CONDOMINIUM SUBDIVISION PLAN NO.51 LIBER 2317 PAGE 9568 A SA AMENDED BY REPLAT NO.2 OF KENT COUNTY CONDOMINIUM SUBDIVISION PLAN NO.51 LIBER 2317 PAGE 9568 A SA AMENDED BY REPLAT NO.2 OF KENT COUNTY CONDOMINIUM SUBDIVISION PLAN NO.51 LIBER 2345 PAGE 1227 A AS AMENDED BY REPLAT NO.3 OF KENT COUNTY CONDOMINIUM SUBDIVISION PLAN NO.51 LIBER 2345 PAGE 1227 A AS MENDED BY REPLAT NO.51 LIBER 2389 PAGE 147 & AS A MENDED BY REPLAT NO.4 OF KENT COUNTY CONDOMINIUM SUBDIVISION PLAN NO.51 LIBER 2380 PAGE MENDED BY REPLAT NO.51 LIBER 2380 MENDED BY REPLAT NO.51 LIBER 2380 MENDED BY REPLAT NO.51 LIBER 2380 MENDED BY REPLAT NO.51 LIB
	 ASSA DE LOTA BELKAS HOMEYWELL GARDENS 1962 330.17 ASSA LOTA BLKAS HOMEYWELL GARDENS 1962 330.17 ASSA LOTA BLKAS HOMEYWELL GARDENS 1962 330.17 ASSA LOTS I & 2 BLKAS HOMEYWELL GARDENS 1962 31.07 ASSA LOTS I & 2 BLKAS HOMEYWELL GARDENS 1962 1327.00 ASSA LOTA I FISHER HOMESITES 1962 1327.00 ASSA LOTA I FISHER MOMESITES 1962 1327.00 ASSA LOTA I FISHER MOMESITES 1962 1327.00 ASSA LOTA I FISHER SOUTH CONDOMINIUMS SUB- DIVISION PLAN NO.51 LIBER 2294 PAGE 575 & AS AMENDED BY LIBER 295 PAGE 275 & AS AMENDED BY LIBER 296 PAGE 275 & AS AMENDED BY REPLATINO.3 OF KENT COUNTY CONDOMINIUM SUBDIVISION PLAN NO.51 LIBER 2345 PAGE 1227 & AS AMENDED BY REPLATINO.3 OF KENT COUNTY CONDOMINIUM SUBDIVISION PLAN NO.51 LIBER 2345 PAGE 1227 & AS MENDED BY REPLATINO.3 OF KENT COUNTY CONDOMINIUM SUBDIVISION PLAN NO.51 LIBER 2345 PAGE 1227 & AS MENDED BY REPLATINO.3 OF KENT COUNTY CONDOMINIUM SUBDIVISION PLAN NO.51 LIBER 2345 PAGE 1227 & AS MENDED BY REPLATINO.3 OF KENT COUNTY CONDOMINIUM SUBDIVISION PLAN NO.51 LIBER 2345 PAGE 1227 & AS MENDED BY REPLATINO.3 OF KENT COUNTY CONDOMINIUM SUBDIVISION PLAN NO.51 LIBER 2345 PAGE 1227 & AS MENDED SUBLY SUBJUSION PLAN NO.51 LIBER 2345 PAGE 1227 & AS MENDED SUBJUSION PLAN NO.51 LIBER 2345 PAGE 1227 & AS MENDED SUBJUSION PLAN NO.51 LIBER 2345 PA
	 ASA ALA DATA DATA DATA DATA DATA DATA DATA
	 Base of the series of the serie
	 ASMA DUT DE BLAK 5 MONEYWELL GARDENS 1902 330.17 ASMA DUT 7 BLAK 5 MONEYWELL GARDENS 1902 330.17 ASMA DUT 7 BLAK 5 MONEYWELL GARDENS 1902 300.17 ASMA DUT 1 AL DUT A DUT A DUT A SPACE 1000 10000000000000000000000000000000
	 ASSO LOTA BLIK 5 HONEYWELL GARDENS 1922 30.17 ASSO LOTA BLIK 5 HONEYWELL GARDENS 1922 30.17 ASSO LOTA BLIK 5 HONEYWELL GARDENS 1922 00.17 ASSO LOTA LA PELKS HONEYWELL GARDENS HILL PELKS AS AMENDED BY HEPLAT NO.30 FKENT OONDOMINIUM SUBDIVISION PLAN NO.51 HEFE 2317 PAGE 958 & AS AMENDED BY HEP PAKEN NO.10 CKENT COUNTY ONDOMINIUM SUBDIVISION PLAN NO.51 HEFE 2317 PAGE 958 & AS AMENDED BY REPLAT NO.20 CKENT COUNTY ONDOMINIUM SUBDIVISION PLAN NO.51 HEFE 2317 PAGE 958 & AS AMENDED BY REPLAT NO.30 FKENT OONDOMINIUM SUBDIVISION PLAN NO.51 HEFE 2317 PAGE 958 & AS AMENDED BY REPLAT NO.30 FKENT OONDOMINIUM SUBDIVISION PLAN NO.51 HEFE 2317 PAGE 958 & AS AMENDED BY REPLAT NO.30 FKENT OONDOMINIUM SUBDIVISION NO.51 LIBER 2345 PAGE 1227 Å AS AMENDED BY REPLAT NO.30 FKENT OONDOMINIUM SUBDIVISION NO.51 LIBER 2345 PAGE 1227 Å AS ASSO MARCHED BY REPLAT NO.30 FKENT OONDOMINIUM SUBDIVISION NO.51 LIBER 2345 PAGE 1227 Å ASSO MARCHED BY REPLAT NO.30 FKENT ON PLAN NO.51 LIBER 2345 HONEY CONDOMINIUM SUBDIVISION PLAN NO.
	 ASOA LOTA BLIK S MONEYWELL GARDENS 1922 30.17 ASOA LOTA BLIK S MONEYWELL GARDENS 1922 30.17 ASOA LOTA BLIK S MONEYWELL GARDENS 1922 30.17 ASOA LOTS 1 & 2 BLIK S MONEYWELL GARDENS 1922 20173 ASOA LOTS 1 & 2 BLIK S MONEYWELL GARDENS 1922 20173 ASOA LOTS 1 & 2 BLIK S MONEYWELL GARDENS 1922 20173 ASOA LOTS 1 & 2 BLIK S MONEYWELL GARDENS 1922 20173 ASOA LOTS 1 & 2 BLIK S MONEYWELL GARDENS 1922 20173 ASOA LOTS 1 & 1922 10170 ASOA MUNITANO, SI HERNER SOUTH CONDOMINIUM SUB DIVISION PLAN NO.51 LIBER 2004 PAGE 976 AS AMENDED BY LIBER 2956 PAGE 275 A AS AMENDED BY REPLAT NO.51 LIBER 2345 PAGE 1227 A AS AMENDED BY REPLAT NO.51 LIBER 2389 PAGE 1000 FOR 200 FOR SIZ AS 5 FTO AS 2000 FOR 302 A LOSS 5 FTO AS 2000 FOR 302 A LOSS 5 S FTO AS 2000 FOR 302 A LOSS AS 5 FTO AS 2000 FOR 302 A LOSS AS A MENDENS 2000 FOR 302 A LOSS A S AND AS 2000 FOR 302 A LOSS AS A MENDENS 2000 FOR 302 A LOSS AS A MENDENS
	 ASSO LOT B BLK S MONEYWELL GARDENS MAR 2 30.17 ASSO LOT S BLK S MONEYWELL GARDENS MAR 2 30.17 ASSO LOT S I A 2 BLK S MONEYWELL GARDENS MAR 2 10.17 ASSO LOT S I A 2 BLK S MONEYWELL GARDENS MAR 2 10.17 ASSO LOT S I A 2 BLK S MONEYWELL GARDENS MAR 2 10.17 ASSO LOT S I BER 3 LOT OF MONEYWELL GARDENS MAR 2 10.17 ASSO LOT S I BER 3 LOT OF MONEYWELL GARDENS MAR 2 10.17 ASSO LOT S I BER 3 LOT OF MONEYMELT MONEYWELL GARDENS MAR 2 10.17 ASSO LOT S I BER 3 LOT S I BER 3 LOT OF MONEY CONDOMINIUM SUBDIVISION PLAN MOL OF KENT COUNTY CON- MONEY CONDOMINIUM SUBDIVISION PLAN MOL SUBDIVISION PLAN MOL 2 OF KENT COUNTY CONDOMINIUM SUBDIVISION PLAN MOL SUBDIVISION PLAN MOL 2 OF KENT COUNTY CONDOMINIUM SUBDIVISION PLAN MOL SUBDIVISION PLAN MOL 2 OF KENT COUNTY CONDOMINIUM SUBDIVISION PLAN MOL SUBDIVISION PLAN MOL 2 OF KENT COUNTY CONDOMINIUM SUBDIVISION PLAN MOL SUBDIVISION PLAN MOL 2 OF KENT COUNTY CONDOMINIUM SUBDIVISION PLAN MOL SUBDIVISION PLAN MOL 2 OF KENT COUNTY CONDOMINIUM SUBDIVISION PLAN MOL SUBDIVISION PLAN MOL 2 OF KENT COUNTY CONDOMINIUM SUBDIVISION PLAN MOL SUBDIVISION PLAN MOL 2 OF KENT COUNTY CONDOMINIUM SUBDIVISION PLAN MOL SUBDIVISION PLAN MOL 2 OF KENT COUNTY CONT CONDOMINIUM SUBDIVISION PLAN MOL OF FOLDENSC - N 165 FT SUB AN 10 OF FOLDENSC - N 165 FT SUB AN 10 OF FOLDENSC - N 165 FT SUB AN 10 OF TO SUB ALS AND TO SUBDIVISION PLAN MOL 2 OF TO FOLDENSC MOL OF AND AL TO FOLDENSC - N 165 FT SUB AND TO FOLDENSC - N 165 FT SUB AND AND FOLDENSC - N 160 FT SU
	 ASSO LOTA BLIKS MONEYWELL GARDENS MONEY CONDOMINIUM SUBDIVISION PLAN MOSS LIBER 2317 PAGE 255 & AS AMENDED BY HEPLAT NO.2 OF KENT COUNTY CONDOMINIUM SUBDIVISION PLAN MOSS LIBER 2317 PAGE 956 & AS AMENDED BY REPLAT NO.2 OF KENT COUNTY CONDOMINIUM SUBDIVISION PLAN MOSS LIBER 2317 PAGE 956 & AS AMENDED BY REPLAT NO.2 OF KENT COUNTY CONDOMINIUM SUBDIVISION PLAN MOSS LIBER 2317 PAGE 956 & AS AMENDED BY REPLAT NO.2 OF KENT COUNTY CONDOMINUM SUBDIVISION PLAN MOSS LIBER 2317 PAGE 956 & AS AMENDED BY REPLAT NO.2 OF KENT COUNTY CONDOMINUM SUBDIVISION PLAN MOSS LIBER 2317 PAGE 956 & AS AMENDED BY REPLAT NO.2 OF KENT COUNTY CONDOMINUM SUBDIVISION PLAN NO.5 LIBER 2317 PAGE 956 & AS AMENDED BY REPLAT NO.2 OF KENT COUNTY CONDOMINUM SUBDIVISION PLAN NO.5 LIBER 2300 MONEY AND MOSS LIBER 230 MOR MOSS PAGE 950 MONEY MONEY MONEY MONEY AND MONEY MONEY
	 ASSO LOT B BLK 5 INC. 30.17 ASSO LOT B BLK 5 INC. 30.17 ASSO LOT B BLK 5 INC. 30.17 ASSO LOT A BLK 5 INC. 30.17 ASSO LOT A BLK 5 INC. 30.17 ASSO LOT A LA CALLER A SSO LOT A LA CALLER A SSO LOT A LA CALLER A ASSO LOT A
	 ASA ALA ALA ALA ALA ALA ALA ALA ALA ALA
	Base of the second s

526.47 4605 LOT 132 BEASECKER PLAT NO.3
 BEASECKEN PLAT NO.3
 CHAPIN & BOOTH'S ADD.
 DOW LINE OF AMILY ST TH SET TO
 R11W 0.17 A. ALSO LOT

 4606
 PART NE 1/4 SE 1/4 COM 462.0
 1982 459.02
 SEC 2 0.60 A.
 1982 307.68
 DERHILLS ADD NO.1

 FT N 0D 19M E ALONG E SEC LINE &
 4637 E 4 FT OF LOT 5 BLK 4 ALSO
 4658 LOT 8 BLK 7
 DERHILLS ADD NO.1

CITY OF KENTWOOD TOWN 6 NORTH RANGE 11 WEST

Sale No. Or pacciption of pacces of

CITY OF KENTWOOD

SEC 31 T6N R11W 0.31 A.

4561 LOT 9

GARDEN PARK

GARDEN PARK

4563 LOT 86

GARDEN PARK

4562 LOTS 90 & 91

TOWN 6 NORTH RANGE 11 WEST

1982 969.77

1982 1159.97

1982

1982

162,43 FT N 88D 10M W PAR WITH 9 1/8 LINE FROM SE COR OF NE 1/4 SE 1/4 TH N 88D 10M W 218.0 FT TH S 1D 50M W 134.95 FT TO N LINE OF CHRIS-TIE DR /60 FT WIDE/ TH S 88D 10M E ALONG N LINE OF SD DR 219.0 FT TH N 1D 24M E 134.95 FT TO BEG SEC32 0.67A. 1982 4258.47 4607 LOT 26 BROOKSHIRE PLACE 1982 381.67 4608 S 330 FT OF E 330 FT OF SE 1/4

EX COM 42.29 FT N 87D 21M W & 33.02 FT N 0D 53M E FROM SE COR OF SEC TH N 0D 53M E 221.96 FT TH N 87D 21M W 174.97 FT TH S 0D 53M W 221.98 FTTH S 87D 21M E 174.97 FT TO BEG SEC 32 1.61 A. 1982 752.40 4609 E 1/2 SE 1/4 SE 1/4 EX E 396 FT ALSO W 66 FT OF E 396 FT OF S 514 FT OF SE 1/4 SE 1/4 SEC32 4.61 A. 1982 1211.53 4610 LOT 225 PRINCETON ESTATES NO.3 1982 288.81 4611 LOT 227 PRINCETON ESTATES NO.3 1982 288.81 PRINCETON ESTATES NO.3 1982 448.13 PRINCETON ESTATES NO.2 1982 2711.74 RINCETON ESTATES 1982 169.34 PRINCETON ESTATES 1982 169.34

4616 LOT 68 PRINCETON ESTATES 1982 89.66 4617 LOT 69 PRINCETON ESTATES 1982 195.89

4618 LOT 65 EX N 30 FT PRINCETON ESTATES 1982 109.59 4619 THAT PART SW 1/4 NW 1/4 LYING SELY OF SELY LINE OF PRINCETON ESTATES ALSO PART NW 1/4 COM AT MOST ELY COR OF LOT 88 OF PRINCETON ESTATES NO.1 TH N 19D 45M W 145.0 FT TO NE COR OF SD LOT TH N 45D 20M E 362.52 FT TH N 20D 24M E 124.77 FT TH S 69D 36M E 141.61 FT TH S 20D 24M W 294.60 FT TH S 26D 15M W 126.33 FT TO BEG OF THIS DESC - TH S 64D 01M E 355.10 FT TH S 88D 31M E 70.0 FT TH S 0D 01M E 330.0 FT TH S 68D 31M E TO NW COR OF LOT 295 OF PRINCETON ES-TATES NO.6 TH SLY ALONG W LINE OF SD PLAT 330.41 FT TO E&W 1/4 LINE TH W ALONG E&W 1/4 LINE TO SW COR OF E 1/2 NW 1/4 TH N ALONG

W 1/8 LINE TO SELY LINE OF PRINCE-ON ESTATES NO.1 TH NELY ALONG ELY LINE OF SD PLAT TO SWLY COR OF LOT 222 OF PRINCETON ESTATES NO.2 TH NELY ALONG S LINE OF SD PLAT TO BEG SEC 33 T6N R11W 17.95 A

4620 LOT 295

4622 PART E 1/2 NW 1/4 & PART W 1/2 NE 1/4 COM AT N 1/4 COR TH N 86D 41M W ALONG N SEC LINE 585.82 T TH S 1D 19M W 185.0 FT TH SLY 95.22 FT ON A 433.0 FT RAD CURVE RT /LONG CHORD BEARS S 7D 3M W 95.03 FT/ TH S 76D 05M E 148.97 FT TH S 52D 36M E 172.55 FT TO BEG OF HIS DESC - TH N 58D 31M E 93.58 FT TH S 29D 58M E 135.37 FT TH NELY TH S 29D 56M E 135.37 FT TH NELT 237.25 FT ON A 930.0 FT RAD CURVE RT /LONG CHORD BEARS N 67D 20M 30S E 236.61 FT/TH N 74D 39M E 57.80 FT TH N 15D 21M W 121.69 FT TH N 1D 19M E 249.22 FT TO N SEC LINE TH 19M E 249.22 FT TO N SEC LINE TH 19M E 249.22 FT TO N SEC LINE TH ELY ALONG N SEC LINE TO W LINE OF E 420 FT OF W 1/2 NE 1/4 TH S TO SW COR OF W 100 FT OF E 420 FT OF N 200 FT OF W 1/2 NE 1/4 TH E TO SE COR OF W 100 FT OF E 420 FT OF N 200 FT OF W 1/2 NE 1/4 TH N ALONG E LINE OF SD DESC TO N SEC LINE TH E ALONG N SEC LINE TO NE COR OF W 1/2 NE 1/4 TH S ALONG E 1/8 LINE TO SE COR OF W 1/2 NE 1/4 TH W ALONG E&W 1/4 LINE TO SE COR OF LOT 329 OF PRINCETON ESTATES OF LOT 329 OF PRINCETON ESTATES NO.6 TH N 1D 30M E ALONG E LINE OF SD LOT 135.0 FT TH N 37D 28M E ALONG E LINE OF SD PLAT 74.13 FT TO SE COR OF LOT 328 OF SD PLAT TH N 00D 01M W ALONG E LINE OF SD PLAT 299.47 FT TH N 8D 59M E 238.37 FT TH N 75D 59M E 168.32 FT TH N 67D 09M E 485.37 FT TH N 22D 51M W 330.0 FT TO S LINE OF LOT 286 OF PRINCE-TON ESTATES NO.5 TH N 67D 09M E ALONG S LINE OF SD PLAT 18.74 FT TO MOST ELY COR OF LOT 286 OF SD PLAT TH N 34D 01M W ALONG NELY LINE OF SD PLAT 203.01 FT TH N 42D 1M W 228.29 FT TH N 43D 59M E 62.04 T TH N 46D 01M W 605.91 FT TH S 73D 59M W 196.96 FT TH S 32D 21M W 80.0 FT TH N 72D 46M W 71.82 FT TO MOST ELY COR OF LOT 237 OF PRINCETON ESTATES NO.3 TH N 32D 00M W 322.22 FT TO BEG SEC 33 63.06 A. 1982 4995.32 4623 LOT 301

PRINCETON ESTATES NO.6 1982 408.29 4624 LOT 297 PRINCETON ESTATES NO.6

1982 507.88 4625 LOT 326 PRINCETON ESTATES NO.6 1982 421.59

4626 LOT 7 PINE BLUFF HOMESITES 1982 360.28 4626 LOT 7

4627 LOT 73 PINE BLUFF HOMESITES NO.1 1982 1921.80 DARTMOUTHFARMS 1982 2240.45

4629 LOT 106 DARTMOUTH FARMS NO.1 1982 1437.20 4630 LOT 33

BENTBROOK ESTATES NO.2 1982 1952.43 4631 LOT 268 DARTMOUTH FARMS NO.5

1982 106.04 4632 S 5/8 W 1/2 NW 1/4 EX S 1259.9 SEC36 11.82A. 1982 1842.16

TOWN 6 NORTH RANGE 9 WEST 4633 N 28 A. OF NE 1/4 NW 1/4 EX S 268.5 FT OF W 264 FT & EX E 431 FT

& EX N 490 FT OF REMAINDER SEC 1 7.18 A. 1982 1276.80 4634 N 165 FT OF E 132 FT OF W 264 FT OF SW 1/4 NW 1/4 SEC 1 0.50 A. 1982 1179.86 E 161.75 FT OF W 425.75 FT OF 4635 N 264 FT OF SW 1/4 NW 1/4 SEC 1 0.98 A. 1982 411.51 4636 W 30 FT OF LOT 1 BLK 3

CITY OF LOWELL TOWN 6 NORTH RANGE 9 WEST

Totals of Taxes,

Interest and Charges Due in Sald Years Dollars Cents

LOT 6 BLK 4 CHAPIN & BOOTHS ADD

1982 148.45 4638 PART OF BLK 4 & PART OF VA-CATED RAILROAD ST DESC AS - COM AT A PT ON SLY LINE OF LOT 8 OF SD BLK WHICH IS 180.18 FT NELY ALONG BLR WHICH IS 180.18 FT NELY ALONG SLY LINE OF SD LOT FROM SWLY COR THEREOF TH NLY TO A PT ON NLY LINE OF SD LOT 8 WHICH IS 161.7 FT NELY FROM NWLY COR OF SD LOT 8 TH SWLY ALONG NLY LINE OF SD LOT 161.7 FT TO ELY LINE OF DIVISION ST /66 FT WIDE / TH N ALONG ELY LINE OF SD ST TO SLY LINE OF FULTON ST /66 FT WIDE/ TH NELY ALONG SLY LINE OF SD ST 171 & FT TO WLY LINE LINE OF SD ST 171.2 FT TO WLY LINE OF E 4 FT OF LOT 5 OF SD BLK TH SELY ALONG SD WLY LINE TO NLY LINE OF LOT 2 OF SD BLK TH NELY ALONG NLY LINE OF SD LOT 2 TO WLY LINE OF LOT 1 OF SD BLK TH SLY ALONG SD WLY LOT LINE & SD LINE EXT SLY TO CL OF VACATED RAIL-ROAD ST TH SWLY ALONG SD CL TO APT SLY FROM BEG TH NLY TO BEG CHAPIN & BOOTHS ADDITION

1982 1814.58 4639 PART OF LOTS 1 & 7 BLK 4 & PART OF VACATED PORTION OF HORATIO ST DESC AS - COM AT INTS OF CL OF VACATED HORATIO ST & SLY LINE OF FULTON ST /66 FT WIDE/ TH SWLY ALONG SLY LINE OF FUL-TON ST TO NW COR OF SD LOT 7 TH SELY ALONG WLY LINE OF SD LOT TO SW COR OF SD LOT 7 TH NEL ALONG SLY LINE OF SD LOT 7 TO PT 33 FT SWLY ALONG SLY LINE C SD LOT FROM SE COR OF SD LOT TH SLY PAR WITH ELY LINE OF SD LOT 1 33 FT TH NELY PAR WITH NLY LINE OF SD LOT 1 TO CL OF SD VAC ST TH NWLY TO BEG

CHAPIN & BOOTH'S ADDITION 1982 293.21 4640 WLY 70 FT OF LOT 1 BLK 4 ALSO WLY 66 FT OF ELY 132 FT OF LOT 8 BLK 4 ALSO NLY 1/2 OF THAT PART OF VAC RAILROAD ST ADJ ON THE S CHAPIN & BOOTHS ADDITION

1982 237.92 4641 LOT 7 & E 1/2 LOT 3 BLK 5 CHAPIN & BOOTH'S ADD

4642 GOVT LOT 3 EX W 415 FT & EX E 660 FT & EX N 150 FT OF W 50 FT OF REMAINDER

SEC1 2.73 A. 1982 155.37 4643 W 260 FT OF E 660 FT OF GOVT LOT 3 SEC 1 2.92 A. 1982 162.30

4644 LOT 3 BIRCHWOOD MANOR NO.1

1982 2813.51 4645 PART OF NW 1/4 NW 1/4 & PART OF GOVT LOT 5 COM ON W LINE OF LINCOLN LAKE AVE /66 FT WIDE/ 295.78 FT SLY ALONG SD ST LINE FROM N SEC LINE TH W 132 FT TH SLY PAR WITH SD ST LINE 122 FT TH E 132 FT TH NLY ALONG SD ST LINE 122 FT TO BEG SEC 2 TEN ROW 0.37 A. ALSO

1982 1496.97 LOT 1 BLK 5 OF FOX ADD 1982 3724.86
 4620
 LOT 295
 1982
 3724.86

 PRINCETON ESTATES NO.6
 4646
 PART OF BLKS 7 & 8 COM 99 FT

 4621
 W 100 FT OF E 430 FT OF N 200
 W OF NE COR OF BLK 7 TH W ON N

 4621
 W 100 FT OF E 430 FT OF N 200
 LINE OF BLKS 7 & 8 130 FT TH S PAR

 FT OF W 1/2 NE 1/4
 WITH E LINE OF BLK 7 186 FT TH E 130

 SEC 33
 0.46A.
 1982
 846.42
 1982 945.97 FOX ADD. 4647 W 115 FT OF LOT 2 BLK 4 1982 1648.66 FOX ADD. 4648 S 1/2 OF LOTS 14 & 15 & E 39 1/2 LINKS OF S 4 RODS OF LOT 16 BLK FOX ADD.

1981 1230.09 1982 1136.23 TOTAL

4649" LOT 13 BLK 1 2366.32 1982 1470.60 FOX ADD. 4650 LOTS 89 90 91 & 104 ALSO THAT PART OF LOTS 84 92 & 105 LYING E OF A LINE WHICH IS 310 FT W OF & PAR WITH E LINE OF SEC 2 T6N R9W ELSWORTH'S ADD. 1982 3346.55 4651 PART OF NE 1/4 NE 1/4 COM ON E LINE OF JEFFERSON ST 597.3 FT N OF N 1/8 LINE TH E 367.25 FT TH N TO S LINE OF ELSWORTH'S ADD. TH W TO E LINE OF SD ST TH S TO BEG SEC2 0.76A. 1982 526.00 4652 PART OF NE 1/4 COM ON E LINE OF JEFFERSON AVE 346.5 FT N OF N 1/8 LINE TH N 250.8 FT TH E 367.25 FT

1/8 LINE TH N 250.8 FT TH E 367.25 FT TH S 250.8 FT TH W 367.25 FT TO BEG SEC 2 2.10 A. 1982 1152.18 4653 PART OF NE 1/4 NE 1/4 COM 346.5 FT N & 142 FT W OF SE COR THEREOF TH E 142 FT TH N 470.5 FT TO S LINE OF ELSWORTH'S ADD. TH W ALONG SD S LINE 310 FT TH S TO A LINE BEARING N 31D 03M W FROM BEG TH S 31D 03M E TO BEG EX S 110 FT SEC 2 2.42A 1982 404.56

SEC 2 2.42 A. 1982 404.56 4654 LOT 6 BLK 6 KING & AMPHLETT'S ADD.

1982 1199.60 4655 N 1/2 OF LOTS 9 & 10 BLK 30 AVERY'S PLAT 1982 804.58 4656 S 1/2 OF LOTS 9 & 10 BLK 31 AVERY'S PLAT 1982 1905.66 4657 S 1/2 OF LOTS 16 17 & 18 BLK 33 ALSO N 1/2 OF THAT PART OF VAC

 4657
 S 1/2 OF LOTS 16 17 & 18 BLK
 4695
 H 115 FT OF LOT 54 EX W 22.58
 47

 33 ALSO N 1/2 OF THAT PART OF VAC
 FT ALSON 115 FT OF LOT 54 EX W 22.58
 47

 S3 ALSO N 1/2 OF THAT PART OF VAC
 FT ALSON 115 FT OF LOT 54 EX W 22.58
 47

 S3 ALSO N 1/2 OF THAT PART OF VAC
 FT ALSON 115 FT OF LOT 54 EX W 22.58
 47

 S3 ALSO N 1/2 OF THAT PART OF VAC
 FT ALSON 115 FT OF LOT 54 EX W 22.58
 47

 S3 ALSO N 1/2 OF THAT PART OF VAC
 1982 1069.12
 1982 1455.73
 OA

 4656
 LOT 6 BLK 25
 1982 748.37
 1982 748.37
 VILLAGE OF ROCKFORD
 47

 4659
 LOT 3 ALSO WLY 22 FT OF THAT
 1982 748.37
 1982 335.32
 0/

 4659
 LOT 3 ALSO WLY 22 FT OF THAT
 1982 335.32
 0/
 1982 335.32
 0/

 PART OF LOT 4 LYING N OF A LINE
 4697
 E 1/2 LOT 109 & E 1/2 S 1/2 LOT
 0/

 EXT EROM SE COR OF LOT 6 TO A TO A PT
 108
 0/
 0/

 EXT FROM SE COR OF LOT 6 TO A PT ON W LINE OF LOT 4 34 FT NLY FROM VILLAGE OF ROCKFORD SW COR OF LOT 4 BLK 23 AVERY'S PLAT 1982 529.17 4660 LOTS 43 & 44 YOUNG ADDITION 1982 1627.24 4661 LOT 3 BLK 25 RICHARDS & WICKHAM'S PLAT 1982 419.51 4662 LOT 1 BLK 23

RICHARDS & WICKHAM'S PLAT 1982 1001.83 4663 LOT 8 BLK 22 RICHARDS & WICKHAM'S PLAT

1982 266.02 4664 S 1/2 OF LOTS 6 & 7 & W 10 FT OF N 1/2 OF LOT 6 BLK 17 RICHARDS & WICKHAM'S PLAT 1982 1001.83 4665 S 48 FT OF LOTS 1 & 2 ALSO

LOTS 3 & 4 BLK 19 RICHARDS & WICKHAM'S PLAT 1982 4974.45

4666 LOT 76 SWEET & SMITH'S ADD. 1982 842.22 4667 THAT PART OF LOTS 3 & 4 BLK 38 LYING SWLY OF SLY LINE OF C&O

RR R/W /100 FT WIDE/ RICHARDS & WICKHAM'S PLAT ALSO PART OF GOVT LOT NO.8 COM AT NW COR OF AMITY ST /49.5 FT WIDE/ & OTTAWA ST /66 FT WIDE/ TH WLY ALONG N LINE OF OTTAWA ST 232 FT TH N 16D W TO S LINE OF RICHARD'S & WICKHAM'S PLAT TH ELY ALONG S LINE OF SD PLAT TO SLY LINE OF C&O RR R/W /100 FT WIDE/ TH ELY ALONG SD RR R/W LINE TO W LINE OF AMITY ST TH SLY TO

1982 1368.96 4703 LOT 50 SOWERBY ADDITION NO.2 1982 1025.95 4704 LOT 49 SOWERBY ADDITION NO.2 4705 LOT 51 1982 1499.12 RICHARDSON'S GARDENS NO.2

NWFRL 1/4

4706 THAT PART OF NWFRL 1/4 NEFRL 1/4 LVING W OF NWFRL 1/4 NEFRL 1/4 LYING W OF W LINE OF MAIN ST /66 FT WIDE/ & LYING E OF E LINE OF ROGUE RIVER & LYING N
 E LINE OF ROGUE RIVER & LYING N
 4739
 198

 OF EXT N LINE OF LOT 56 OF C A UN LANES SUB
 198

 DERHILLS ADD NO.1 EX LOT 55 OF SD
 4740
 LOTS 24 25 & 26

 PLAT & EX N 1190.07 FT SEC 1 T8N
 LANES SUB
 198

 R11W 0.17 A. ALSO LOT 55 OF C A UN LANES SUB
 198

 DERHILLS ADD NO.1
 190.07 FT SEC 1 T8N
 198

 No LANES SUB
 198
 198

 AT41
 LOTS 12 & 13
 198

 DERHILLS ADD NO.1
 198
 198

BLK 3

BLK 3

AVERY'S PLAT

4678 LOT 87

4679 LOT 27

VALLEY VISTA

NELY TO BEG

4688 LOT 30

HWY

Sale No Descrip or Parc Sec. or Acres Years Which

Totals of Taxes,

Interest and Charges Due in Said Years

Delinquent	Totals of Taxes, Interest and Charges Due In Said Years Dollars Cents	Sale No.	Description or Parcel	Sec. or Blk.	Acres	Years for Which Delinquent	Totals of Taxes, Interest and Charges Due in Said Years Dollars Cants	Sale No.	Description or Parcel	Sec. or Blk.	Acres	Years for Which Delinquent	Totals of Taxes, Interest and Charges Due in Said Years Dollars Cents
------------	---	----------	--------------------------	--------------	-------	----------------------------------	---	----------	--------------------------	--------------	-------	----------------------------------	---

CITY OF LOWELL TOWN 6 NORTH RANGE 9 WEST

MRS SNELL'S ADD 1982 857.85 4669 W 46 FT OF LOT 11 EX N 12 FT

AG70 E 17 FT OF LOT 10 W 5 FT LOT 9 EX N 12 FT THEREOF FOR ALLEY

BLK 3 RICHARDS & WICKHAM'S PLAT 1982 658.91 4671 PART OF GOVT LOT 7 COM 37.87 FTN 73D 58M E ALONG NLY LINE OF MAIN ST /66 FT WIDE/ FROM ELY LINE OF RIVERSIDE ST /66 FT WIDE/ TH N 15D JAM W 45 92 FT TH N 740 LINE OF HIVEHSIDE ST /86 FT WIDE/ TH N 15D 44M W 45.32 FT TH N 74D 54M E 15.93 FT TH S 16D 07M E 45.06 FT TO NLY LINE OF MAIN ST TH S 73D 58M W 16.23 FT TO BEG

SEC 2 0.02 A. 1982 231.58 4672 COM 19.4 FT ELY OF ELY LINE OF W WATER ST ON SLY LINE OF MAIN ST TH ELY ON SLY LINE OF MAIN ST 22 FT TH SLY AT RT ANGLES TO MAIN ST 100 FT TH WLY PAR TO MAIN ST

22 FT TH NLY 100 FT TO BEG SEC 2 0.05A. 1962 168.27 4673 42 FT OFF W SIDE OF LOT 7 & 24 FT OFF E SIDE OF LOT 8 BLK 6 AVERY'S PLAT 1982 612.25 AVERY'S PLAT 1982 612.25 4674 LOT 2 & W 28 FT OF LOT 3 BLK 1982 1027 59

4675 N 1/2 OF LOTS 5 6 & 7 BLK 14 AVERY'S PLAT 1982 785.31 4676 N 1/2 LOTS 9 & 10 BLK 16 AVERY'S PLAT 1982 785.31 4677 1982 98 10 BLK 16 4677 LOT 97 VALLEY VISTA NO.5

1982 1179.86 VALLEY VISTA NO 4

1982 2820.46 1982 1117.58

4680 PART OF GOVT LOT 3 COM 1929.6 FT E OF NW COR OF SEC TH S 325 FT TH E 100 FT TH N 325 FT TH W 100 FT TO BEG

SEC 10 0.75 A. 4681 PART OF GOVT LOT 1 COM ON SEC LINE 1130 FT S OF NE COR OF SEC TH W 1193 FT TH S 63 FT M/L TO N BANK OF GRAND RIVER TH ELY ALONG SD RIVER BANK TO E SEC LINE TH N TO BEG

SEC 10 9.78 A. 1982 169.23 4682 PART OF GOVT LOT 3 COM 679 FT S & 387 FT E OF NW COR OF SEC TH N 200 FT TH E 530.5 FT TH S TO N BANK OF GRAND RIVER TH WLY ALONG SD RIVER BANK TO W SEC LINE TH N ALONG W SEC LINE TO A PT 1130 FT S OF NW COR OF SEC TH

SEC 11 28.30 A. 1982 **CITY OF ROCKFORD TOWN 9 NORTH RANGE 11 WEST**

4683 W 174.24 FT OF E 607.24 FT OF S 250 FT OF SE 1/4 SEC 35 1.00 A. 1982 1455.73 4684 S 231 FT OF E 66 FT OF W 264 FT OF SE 1/4 NW 1/4 EX S 66 FT FOR 1982 1455.73

SEC 36 0.25 A. 1982 69.30 4685 COM ON E LINE OF MONROE ST 124.25 FT N OF E&W 1/4 LINE TH E

217.5 FT TH N 66 FT TH W 219.1 FT TH S 66 FT TO BEG

SEC36 0.33A.	1982	993.11	
4686 LOTS 27 & 28 WATKINS ADDITION	1982	208.63	
4687 LOTS 31 & 32 WATKINS ADDITION	1982	15.05	

WOLVERINE PLAT 1982 855.76 4689 COM ON W LINE OF PROSPECT ST 668.25 FT S OF E&W 1/4 LINE TH W TO A PT 380.43 FT E OF W 1/8 LINE TH

S 132 FT TH E TO W LINE OF PROS-PECT ST TH N 132 FT TO BEG SEC 36 0.45 Å. 1982 689.50 4690 PART SW 1/4 SW 1/4 COM 835.25 FT 90D 00M E ALONG S SEC LINE FROM SW COR OF SEC TH N 1D 15M 20S E PAR WITH W SEC LINE 128.0 FT TH 90D 00M W 2.0 FT TH N 1D 15M 20S E 499.0 FT TH 90D 00M W 503.25 FT TH N 1D 15M 20S E 698.83 FT TO S 1/8 LINE TH S 89D 34M 52S E ALONG S 1/8 LINE 285.36 FT TO A PT 740.3 FT N 89D 34M 52S W FROM NE COR OF SW 1/4 SW 1/4 TH S 1D 14M 18S W PAR WITH W 1/8 LINE 381.0 FT TH S 48D 09M 34S E 325.02 FT TH S 1D 14M 18S W 105.0 FT TH S 89D 34M 52S E 147.5 FT TH S 1D 15M 20S W 619.8 FT TO S SEC LINE TH 90D 00M W 174.75 FT TO

SEC 36 8.26 A. 1982 978.65 4691 COM ON S LINE BRIDGE ST 611 FT E OF W 1/8 LINE TH W 66 FT TH S 132 FT TH E 66 FT TH N 132 FT TO BEG SEC 36 0.20 A. 1982 1094.28 4692 N 100 FT OF LOT 53

VILLAGE OF ROCKFORD 1982 899.12 4695 N 115 FT OF LOT 54 EX W 22.58

1982 16.00 4698 LOT 94 & S 33 FT OF LOT 93 VILLAGE OF ROCKFORD 1982 1332.84 4699 LOT 202 & N 1/2 LOT 203

1982 769.02

CITY OF ROCKFORD TOWN 9 NORTH RANGE 10 WEST 4701 S 140 FT OF W 318 FT OF

SEC 31 1.02 A. 1982 3038.79 CITY OF ROCKFORD

TOWN & NORTH RANGE 11 WEST 4702 LOT 54 SOWERBY ADDITION NO.2

1982 2807.50

CITY OF WALKER TOWN 7 NORTH RANGE 12 WEST

4707 PART OF NW 1/4 COM AT NW COR OF SEC TH E 212 FT TH S 230 FT TH W 212.5 FT TH N 230 FT TO BEG EX STL M37 1981 5512.72 1982 5262.09 TOTAL SEC1 0.81 A.

10774.81

4708 E 190.3 FT OF LOT 4 ALSO N 298.7 FT OF W 240 FT OF LOT 5 CLOSTERHOUSE & WOOLSTON'S

CLOSTEHHOUSE & WOOLSTOWS PLAT OF THE HIGHLANDS 1982 381.90 4709 PART OF LOT 5 COM 250 FT SELY ALONG NELY LINE OF BAY-BERRY DR /50 FT WIDE/ FROM SW COR OF LOT 5 TH E 55.4 FT M/L TO E LINE OF W 240 FT OF LOT 5 TH N PAR WITH W LOT LINE 191.5 FT TO A PT 503.5 FT S OF N LOT LINE TH E PAR WITH N LOT LINE 121.4 FT TO E LOT LINE TH S ALONG E LOT LINE 188 FT TO SW COR OF LOT 6 TH SWLY TO NELY LINE OF SD DR AT A PT 40 FT SELY ALONG NELY LINE OF SD DR FROM BEG TH NWLY ALONG NELY LINE OF SD DR 40 FT TO BEG CLOSTERHOUSE & WOOLSTON'S PLAT OF THE HIGHLANDS 1982 221.61 4710 THAT PART OF N 586.66 FT OF COR OF LOT 5 TH E 55.4 FT M/L TO E

4710 THAT PART OF N 586.66 FT OF NW 1/4 SW 1/4 LYING S OF S LINE OF GT RR R/W EX E 99 FT ALSO THAT PART OF SW 1/4 NW 1/4 LYING S OF

SLINE OF GT RR R/W SEC 5 16.51 A. 1982 10955.06

10955.06 4711 THAT PART OF W 1/2 W 1/2 SE 1/4 LYING SWLY OF A LINE 150 FT SWLY OF /MEAS PERP TO/ CL OF EAST BOUND LANE OF RELOCATED STL US16 & NELY OF NELY LINE OF FORMER PENN RR R/W /100 FT WIDE/ EX COM ON E LINE THEREOF & NELY LINE OF SD RR R/W TH NWLY ALONG SD R/W LINE TO CL OF SAND CREEK TH NELY PERP TO SD R/W LINE 33 FT TH SELY PAR WITH SD R/W LINE TO E LINE THEREOF TH S TO BEG & EX W 100 FT

SEC6 20.00 A. 1982 478.35 4712 THAT PART OF W 1/2 W 1/2 SE 1/4 LYING SLY OF SWLY LINE OF FORMER PENN RR R/W /100 FT WIDE/

FORMER PENN HH H/W /100 FT WIDE/ EX W 100 FT & EX S 264 FT OF W 165 FT OF E 330 FT & EX E 165 FT & EX NLY 100 FT OF REMAINDER SEC6 6.90 A. 1982 2814.33 4713 PART NW 1/4 COM 192.75 FT NWLY ALONG SWLY LINE OF REMEM-BRANCE RD /100 FT WIDE/ FROM A PT FO FT W FROM MASS 1/4 LINE TH S 400 50 FT W FROM N&S 1/4 LINE TH S 49D 21M W TO E&W 1/4 LINE TH W ALONG E&W 1/4 LINE TO W 1/8 LINE TH N ALONG W 1/8 LINE 686.8 FT TH N 75D 03M E 574.25 FT TO SWLY LINE OF SD RD TH SELY ALONG SD RD TO BEG SEC7 16.52 A. 1982

16801.09 4714 E 125 FT OF N 298 FT OF W 1/2 W 1/2 NE 1/4

SEC7 0.85A. 1982 1164.70 4715 PART OF E 1/2 W 1/2 NE 1/4 COM AT NW COR OF E 1/2 W 1/2 NE 1/4 TH E ALONG N SEC LINE 164.5 FT TH S PERP TO N SEC LINE 298 FT TH W PAR WITH N SEC LINE TO W LINE OF E 1/2 W 1/2 NE 1/4 TH N TO BEG

SEC7 1.12 A. 1982 2595.16 4716 LOT 4 & E 1/2 LOT 3 JOHN NOLAN PLAT 1982 1808.10 4717 COM ON S LINE OF PENN RR R/W & W SEC LINE TH S 254 FT TH E TO SD R/W LINE TH NWLY TO BEG SEC 8 1.25 A. 1982 1259.33 4718 S 206 FT OF E 115 FT OF W 464

FT OF E 1/2 SE 1/4 SEC8 0.54 A. 1982 992.16 4719 N 200 FT OF E 100 FT OF LOT 5 WALKER VIEW INDUSTRIAL PARK

1982 1408.17 4720 N 1500 FT OF E 5/8 E 1/2 NW 1/4 EX W 165 FT & EX S 225 FT OF E 360 FT & EX N 600 FT OF E 384 FT

SEC 9 15.57 A. 1982 2252.34 4721 PART OF E 1/2 NE 1/4 OF SEC 9 & PART OF W 1/2 NW 1/4 OF SEC 10 COM ON E LINE OF SEC 9 1303.3 FT N OF E 1/4 COR TH W TO E 1/8 LINE TH S 687 FT TH E TO A PT 616.3 FT N OF SD E 1/4 COR TH N 297 FT TH E TO G.T. RR R/W IN SEC 10 TH NWLY ALONG SD R/W TO W LINE OF SEC 10 AT A PT 70.1 FT N OF BEG TH S TO BEG SEC'S9&10 T7NR12W23.30A.

1982 1156.88 4722 PART N 1/2 OF SEC COM AT CEN OF SEC TH S 04D 04M E ALONG N&S 1/4 LINE 181.50 FT TO CL OF EL MRIDGE DR TH N 45D 15M W ALONG SD CL 317.67 FT TO BEG OF THIS DESC - TH N 44D 45M E 33.0 FT TO NELY LINE OF ELMRIDGE DR /66 FT WIDE/ TH S 61D 02M E 103.63 FT TH N 24D 43M E 92.35 FT TH N 16D 00M E 4693LOT 12 EX N 30 FT19821144.9048.20 FT TH S 80D 56M 20S E 210.0 FT4693LOT 12 EX N 30 FTTH N 16D 00M E 44.63 FT TO SLY LINE4693LOT 12 EX N 30 FTOF PENN RR R/W /100 FT WIDE/ THVILLAGE OF ROCKFORD1982994.094694COM AT SE COR LOT 47 TH N198223 FT TH W 90 FT TH S 23 FT TH E TOSEC91414BEGSEC91414

00.06 10.060		
SEC9 1.41 A.	1982	1180.88
4723 LOT 145		
OAKWOOD HEIGHTS	1982	22.79
4724 LOT 144		
OAKWOOD HEIGHTS	1982	22.79
4725 LOTS 148 & 147		
	1982	773.62
4726 LOT 148		
OAKWOOD HEIGHTS	1000	28.66
4727 LOT 149	1302	20.00
OAKWOOD HEIGHTS	1002	34.55
4728 LOT 150	1905	34.00
OAKWOOD HEIGHTS	1082	28.66
4729 LOT 151	1902	20.00
OAKWOOD HEIGHTS	1982	28.66
4730 LOTS 129 130 &		20.00
OAKWOOD HEIGHTS		470 62
4731 LOT 397		410.06
ALDINE COTATEC NO 1		

 4731
 LOT 397

 VILLAGE OF ROCKFORD
 1982

 4700
 LOTS 181 & 182

 VILLAGE OF ROCKFORD
 1982

 4700
 LOTS 181 & 182

 VILLAGE OF ROCKFORD
 4732

 LOT 62 EX N 10 FT

 ALPINE HILLS

 1982

 1982

ALPINE HILLS 1982 616.05 4733 LOT 45 4733 LOT 45 ALPINE HILLS 1982 785.73 4734 THAT PART OF \$ 462 FT OF N 726 FT OF E 1/2 NE 1/4 LYING E OF ELY LINE OF ALPINE HILLS EX N 162 FT OF E 200 FT THEREOF & EX COM 426 FT \$ ALONG E SEC LINE FROM NE COR OF SEC TH N 85D 49M W 258.12 FT PAR WITH N SEC LINE TH S 4D 11M W 299.20 FT TO S LINE OF N 726 F OF SD E 1/2 NE 1/4 TH S 85D 49M E 280.0 FT ALONG S LINE OF N 726 FT OF E 1/2 NE 1/4 TO E SEC LINE TH N SEC11 6.18 A. 1982 3361.39 4735 LOTS 59 & 60

ALPINE HILLS 1982 167.59 4736 LOTS 11 12 & 13 ALPINE HILLS 1982 955.46 4737 LOT 70 1982 688.50

4738 LOT 14 ALSON 15 FT OF LOT 15 LANES SUB 1982 58.0 4739 LOT 15 EX N 15 FT ALSO LOT 16 1982 76.07 4741 LOTS 12 & 13 LANES SUB

CITY OF WALKER **TOWN 7 NORTH RANGE 12 WEST**

4742 LOT 9

1982 646.48 LANES SUB 4743 E 60 FT OF LOTS 11 & 12 BLK 2 A.JONES SUB. 1982 706.97 4744 S312 FT OF W 50 FT OF LOT 5 JONES ADDITION 1982 179.69 4745 LOT 28 **GLENGARRY ADDITION**

1982 363.26 4746 E 96 FT OF W 462 FT OF THAT PART OF NE 1/4 NW 1/4 LYING S OF FERRIS ST

SEC 12 0.70 A. 1982 579.68 4747 PART OF NW 1/4 COM AT INT OF WLY LINE OF WEST RIVER DR & CL OF TURNER AVE TH NWLY ALONG SD CL 578.69 FT TO CL OF HILLSIDE DR TH NELY ALONG CL OF HILLSIDE DR 630.13 FT TO A PT 50.04 FT N 55D 55M 30S W FROM A PT ON ELY LINE OF HILLSIDE DR WHICH IS 194, 15 FT N 36D 25M E ALONG SD ELY LINE FROM N 1/8 LINE TH S 55D 55M 30S E 493.9 FT TH S 88D 06M E 27.82 FT TO WLY LINE OF WEST RIVER DR TH SWLY ALONG SD WLY LINE 645.97 FT TO BEG

SEC 12 8.00 A. 1982 23342.47 4748 COM AT SW COR OF E 1/2 NW 1/4 TH E TO W LINE OF PENN RR R/W TH NLY ON SD R/W TO CL OF TURNER AVE TH NWLY ON SD CL TO CL OF HILLSIDE DR TH SWLY ON SD CL TO W 1/8 LINE TH S TO BEG SEC 12 16.17 A. 1982 7427.84

4749 LOTS 12 & 13 PHEASANT HILLS 1982 1038.38 4750 LOT 2

NOLAN BROTHERS' PLAT 1982 1937.25 4751 E 118 FT OF LOT 22 ALSO E 118 FT OF N 20 FT OF LOT 21 NOLAN BROTHERS' PLAT

1982 1670.42 4752 PART OF E 1/2 NW 1/4 COM 430 FT S 43D 35M E ALONG N LINE OF RE-MEMBRANCE RD FROM W LINE OF E /2 E 1/2 NW 1/4 TH S 43D 35M E ALONG HWY LINE 191.6 FT TO W LINE OF MAPLEROW AVE TH N OD 48M W 210.69 FT ALONG SD AVE LINE TH M 89D 13M W 25 FT TH N 33D 13M W 20.54 FT TH S 46D 25M W 129.68 FT O BEG SEC 17 0.35 A. 1982 570.82

4753 LOT 29 MAPLEWOOD ADDITION 1982 874.57

754 THAT PART OF E 25 A. OF W 50 A. OF W 1/2 SE 1/4 LYING N OF CL OF STL US16 SEC 17 7.46 A. 1982 1987.40

4755 LOT 13 CLIFFORD WEBSTER PLAT ALSO THAT PART OF W 1/2 SE 1/4 COM AT NW COR OF LOT 13 OF CLIFFORD EBSTER PLAT TH N 58D 02M E 94.53 TO NW COR OF LOT 9 OF SD PLAT

TH S OD 52M E ALONG W LINE OF LO 9 OF SD PLAT 100.0 FT TO NE COR OF LOT 13 OF SD PLAT TH N 58D 43M W ALONG NELY LINE OF LOT 13 OF SD PLAT 95.25 FT TO BEG SEC 17 0.09 A. 1982 1131. 4756 LOT 1 BLK 2

LEONARD GARDEN HOMESITES 1982 291.81 4757 LOTS 2 & 3 BLK 2

LEONARD GARDEN HOMESITES 1982 1585.45 4758 LOT 1 BLK 3

LEONARD GARDEN HOMESITES 1982 276.50 4759 S 60 FT OF LOT 9 BLK 3

LEONARD GARDEN HO	DMESITE	S
	1982	
4760 LOT 8 BLK B		
FAIRVIEW PARK	1982	16.83
4761 LOT 20 BLK E		1.012.0
FAIRVIEW PARK	1982	16.83
4762 LOT 1 BLK F		
FAIRVIEW PARK	1982	16.83
4763 LOT 7 BLK F		
FAIRVIEW PARK	1982	16.83
4764 LOT 10 BLK F		1.2.2.2
FAIRVIEW PARK	1982	16.83
4765 LOT 9 BLK F		
FAIRVIEW PARK	1982	16.83
4766 LOTS 2 & 3 BLK	G	
FAIRVIEW PARK	1982	22.69
4767 LOT 1 BLK I		
FAIRVIEW PARK	1982	16.83
4768 LOT 4 BLK I	0.0.0	Process of
FAIRVIEW PARK	1982	16.83
4769 LOT 6 BLK I		
FAIRVIEW PARK	1982	16.83
4770 LOT 13 BLK J		
FAIRVIEW PARK	1982	16.83
4771 LOT 10 BLK J		
FAIRVIEW PARK	1982	16.83
4772 LOT 2 BLK L	1000	10.00
FAIRVIEW PARK	1982	16.83
4773 LOT 3 BLK L		10.00
FAIRVIEW PARK	1982	16.83
4774 LOT 11 BLK L	1000	10.00
FAIRVIEW PARK	1982	16.83
4775 LOT 9 BLK L	1005	10.00
FAIRVIEW PARK	1982	16.83
4776 LOT 3 BLK O	1000	10.00
FAIRVIEW PARK	1982	16.83
4777 LOT 6 BLK O	1005	10.00
FAIRVIEW PARK	1982	16.83
4778 E 1/2 OF LOT 2		10.00
FAIRVIEW PARK	1982	16.83
4779 LOT 19 BLK O	1005	10.00
FAIRVIEW PARK	1982	16.83
4780 LOT 9 BLK P		10.00
FAIRVIEW PARK	1982	16.83
	1946	10.00

4781 LOT 9 ALSO LOT 10 EX W 110 FT SHAW'S PLAT OF WALKER 1982 1076.65

4782 SE 1/4 SE 1/4 EX W 396 FT & EX E462 FT & EX S660 FT OF REMAINDER SEC 18 7.00 A. 1982 148.11 4783 W 132 FT OF E 462 FT OF S 1/2 SE 1/4 SE 1/4 EX S 330 FT SEC 18 100 A 1982 24.23

SE 1/4 SE 1/4 EX S 330 FT SEC 18 1.00 A. 1982 34.33 4784 PART OF NE 1/4 COM 1213 FT N & 50 FT E OF CEN OF SEC TH S 88D 10M E 300 FT TH N PAR WITH N&S 1/4 LINE 127 FT TH N 88D 10M W 300 FT TH S PAR WITH N&S 1/4 LINE 127 FT TO BEG

TO BEG SEC 19 0.87 A. 1982 1252.91 4785 N 410 FT OF W 126 FT OF E 1711.9 FT OF NE 1/4 SEC 19 1.18A. 1981 1268.29 1982 1481.09 TOTAL

10174	
	2749.38
4786 LOTS 723 724 & 725 CHESTERFIELD HEIGHTS	
4787 LOTS 645 TO 649 INCL	78.75
The second se	147.50
4788 LOTS 654 & 655 CHESTERFIELD HEIGHTS	
4789 LOTS 656 & 657	66.25
CHESTERFIELD HEIGHTS	66.25
4790 LOT 662 & S 1/2 OF LO CHESTERFIELD HEIGHTS	
4791 LOTS 629 & 630	35.26
CHESTERFIELD HEIGHTS	60.00
4792 LOTS 610 TO 613 INCL	
CHESTERFIELD HEIGHTS 1982	116.25
4793 LOTS 617 TO 621 INCL CHESTERFIELD HEIGHTS	
1982	153.73

or parcel in totals of Taxes, or parcel in Sald Years pollars Cents of Charges Due in Sald Years Dollars Cents	Sale No. Description or Parcel Sec. or Bik. Acres Years for Which Delinquent	Totals of Taxes, Interest and Charges Due in Said Years Dollars Cents	Sale No. Description or Parcel Sec. or Bik. Acres Years for Which Delinquent	Totals of Taxes, Interest and Charges Due in Said Years Dollars Cents	Sale No. Deacription or Parcel Sec. or Bik. Acres Years for Which Delinquent	Totals of Taxes, Interest and Charges Due In Said Years Dollars Cents	Sale No. Description or Parcel Sec. or Bik. Acres Years for Which Delinquent	Totals of Interest a Charges In Seld Y Dollars C
---	---	---	---	---	---	---	---	--

CITY OF WALKER

TOWN 7 NORTH RANGE 12 WEST
4794 LOTS 607 & 608 CHESTERFIELD HEIGHTS
1982 60.00 4795 LOTS 603 & 604 CHESTERFIELD HEIGHTS
1982 78.75 4796 LOT 600 CHESTERFIELD HEIGHTS
1982 47.51 4797 LOTS 762 TO 767 INCL CHESTERFIELD HEIGHTS
1982 78.75 4798 LOT 761 CHESTERFIELD HEIGHTS
1982 722.49 4799 LOTS 583 TO 594 INCL CHESTERFIELD HEIGHTS
4800 LOT 525
CHESTERFIELD HEIGHTS 1982 1206.08 4801 LOT 518 ALSO E 5 FT OF LOT
539 CHESTERFIELD HEIGHTS
1982 1405.69 4802 LOT 497 CHESTERFIELD HEIGHTS
1982 72.52 4803 LOT 495 CHESTERFIELD HEIGHTS
1982 251.14 4804 LOTS 499 TO 503 INCL CHESTERFIELD HEIGHTS
1982 266.25 4805 LOTS 1 TO 28 INCL CHESTERFIELD HEIGHTS
1982 208.21 4806 LOTS 38 TO 42 INCL CHESTERFIELD HEIGHTS
1982 140.08 4807 LOTS 43 TO 52 INCL CHESTERFIELD HEIGHTS
1982 263.96 4808 LOTS 53 54 & 55
CHESTERFIELD HEIGHTS 1982 116.25 4809 LOTS 56 & 57
CHESTERFIELD HEIGHTS 1982 147.50
4810 LOTS 76 TO 78 INCL CHESTERFIELD HEIGHTS 1982 122.52
4811 LOTS 61 TO 68 INCL CHESTERFIELD HEIGHTS 1982 178.74
4812 LOTS 87 & 88 CHESTERFIELD HEIGHTS
1982 66.25 4813 LOTS 79 & 80 CHESTERFIELD HEIGHTS
1982 78.75 4814 LOTS 91 TO 104 INCL CHESTERFIELD HEIGHTS
1982 428.73 4815 LOTS 108 109 & 110 CHESTERFIELD HEIGHTS
1982 128.76 4816 LOTS 81 & 82 CHESTERFIELD HEIGHTS
1982 65.57 4817 LOTS 124 TO 127 INCL CHESTERFIELD HEIGHTS
1982 110.01 4818 LOTS 116 TO 120 INCL CHESTERFIELD HEIGHTS
4819 LOTS 111 & 112 1982 153.73
CHESTERFIELD HEIGHTS 1982 78.75 4820 LOTS 144 145 & 146
CHESTERFIELD HEIGHTS 1982 228.75 4821 LOT 156 ALSO N 9 FT OF LOT
155 CHESTERFIELD HEIGHTS 1982 1308.14
4822 PART OF SE 1/4 SW 1/4 COM ON N LINE OF STL M50 /100 FT WIDE/
573 FT E OF E LINE OF FERNDALE AVE 60 FT WIDE/ TH NLY PERP TO SD HWY
LINE 120 FT TH W PAR WITH SD HWY LINE 40 FT TH NLY PERP TO SD HWY
LINE TO S LINE OF WARRINGTON ST TH ELY ALONG SD ST LINE TO A PT
190 FT WLY ALONG SD ST LINE FROM
W LINE OF STL M114 /100 FT WIDE/ TH SWLY TO A PT ON N LINE OF STL M50
WHICH IS N 87D 48M W 335 FT FROM N&S 1/4 LINE TH W ALONG SD HWY
LINE TO BEG SEC 19 1.10 A. 1982 740.71 4823 LOTS 791 TO 795 INCL
CHESTERFIELD HEIGHTS 1982 216.25 4824 LOT 848 ALSO S 1/2 OF LOT 847
CHESTERFIELD HEIGHTS 1982 1828.48 4825 N 1/8 E 2/5 N 2/5 S 5/8 E 1/2 SE
1/4 SEC 19 1.00 A. 1982 143.35 4826 LOT 276
CHESTERFIELD HEIGHTS 1982 916.23
4827 E 250 FT OF S 1/2 N 1/2 SE 1/4 SE 1/4 EX N 245 FT
SEC 19 0.48 A. 1982 991.79 4828 LOT 24 UM KPACT PLAT NO 1

.79 4828 LOT 24 JIM KRAGT PLAT NO.1 1982 786.65 4829 E 1 FT OF N 680.03 FT OF E 1/2 E 1/2 NW 1/4 SEC 20 0.02 A. 1982 280.22 4830 S 1/2 OF LOT 18 ALSO LOT 19 WEBSTER & BRENNER'S HOME-STEADS 1982 1354 59 4831 S 1/2 OF LOT 23 ALSO N 1/2 OF LOT 24 WEBSTER & BRENNER'S HOME-STEADS 1982 212.48 4832 LOT 8 EDINBORO ACRES 1982 962.93 4833 W 495 FT OF N 77 FT OF S 430 FT OF SW 1/4 SEC 28 0.87 A. 1982 1335.48 4834 LOT 31 1982 1450.26 STANDALE 4835 LOT 84 SUNSET HILLS SUB 1982 373.77 4836 N 264 FT OF W 82.5 FT OF E 577.5 FT OF NW 1/4 NE 1/4 SEC 30 0.50 A. 1982 280.76 486 4837 N 150 FT OF E 165 FT OF NW SHO 1/4 NE 1/4 SEC 30 0.57 A. 1982 883.05 4838 LOTS7&8ALSON1/20FLOT9 STANDALE 1982 2796.83 4839 LOT 35 1982 184.22 STANDALE 4840 LOT 3 1982 1725.50 CUMMINGS PLAT 4841 N 264 FT OF S 858 FT OF W 1/2 E 1/2 SE 1/4 EX S 66 FT OF E 330 FT & EX N 100 FT OF W 330 FT SEC 30 2.74 A. 1982 812.21 4842 N 297 FT OF S 594 FT OF E 617 FT OF W 1/2 NE 1/4 SEC 31 4.20 A. 1982 101.74 4843 E 132 FT OF W 627 FT OF SE 1/4 SW 1/4 SEC 31 4.00 A. 1982 1527.47 4844 PART SE 1/4 COM 283 FT N & 368 FT W FROM SE COR OF SEC TH E 368 FT TH S 283 FT TO SE COR OF SEC TH W TO SW COR OF S 408 FT OF E 493 FT OF SE 1/4 TH N 408 FT TO NW COR OF S 408 FT OF E 493 FT OF

SE 1/4 TH SELY 178.41 FT TO BEG SEC 31 3.38 A. 1982 44.24 4845 PART W 1/2 NW 1/4 COM 648.0 FT 90D 00M E ALONG N SEC LINE FROM NW COR OF SEC TH 90D 00M E ALONG N SEC LINE 192.0 FT TH S 00D

the local sector in the sector was set

CITY OF WALKER TOWN 7 NORTH RANGE 12 WEST

SEC32 1.15A. 1982 686.95 4846 PART W 1/2 NE 1/4 COM 856.69 FT N 89D 46M 30S E ALONG N SEC LINE FROM N 1/4 COR TH N 89D 46M 30S E 338.80 FT TH S 1D 17M 00S E 687.60 FT TH S 89D 46M 30S W 190.0 FT TH N 1D 50M 25S E 100.0 FT TH S 88D 26M 12S W 154.25 FT TH N 1D 17M 00S W PAR WITH N&S 1/4 LINE 591.26

O BEG SEC 32 5.01 A. 1982 2041.55 4847 COM AT NE COR OF W 1/2 SE 1/4 TH W 366.5 FT TH S 1600 FT TH S 23D 42M E 456 FT TO CL OF BUTTER-WORTH RD TH NELY ON SD CL TO E 1/8 LINE TH N TO BEG EX N 590 FT SEC 32 9.90 A. 1982 666.55 4848 PART SE 1/4 COM AT S 1/4 COR TH E ALONG S SEC LINE 596.1 FT TH N 22D E 294 FT TH N 73D W 60.3 FT TH N 24D 50M E 94.05 FT TO BEG OF THIS DESC - TH N 24D 50M E 130.7 FT TH S 52D 19M E 235.85 FT TO CL OF TTERWORTH DR TH SWLY ALONG SD CL 55.6 FT TO A LINE BEARING S 70D 51M E FROM BEG TH N 70D 51M W 232.0 FT TO BEG

SEC 32 0.50 A. 1982 125.87 4849 PART OF NW 1/4 NW 1/4 COM 673.3 FT E OF NW COR OF SEC AT A PT 140.4 FT W OF CL OF MAYNARD AVE TH W 133.1 FT TH S 455.59 FT TH E TO A PT 140.4 FT W OF SD CL TH NWLY 460 FT TO BEG SEC 33 1.69 A. 1982 127.69

4850 N 3/4 W 1/2 E 1/2 NE 1/4 SEC 33 30.00 A. 1982 1874.33 4851 PART OF SW 1/4 COM 315.6 FT S & 413.4 FT N 80D 45M E FROM W 1/4 COR TH S 80D 45M W 125 FT TH S 10D 01M E 129.35 FT TH N 82D 58M E 2.6 FT TH S 7D 02M E 48.3 FT TH S 10D 01M E 117.39 FT TO CL OF BUTTER-WORTH DR TH NELY ON SD CL TO A PT 303.13 FT S 10D 55M E FROM BEG TH N 10D 55M W TO BEG

SEC 33 0.90 A. 1982 505.50 4852 PART OF SW 1/4 COM AT A PT IN CL OF BUTTERWORTH RD WHICH PT IS 707 FT S ALONG W SEC LINE & N 63D 13M E 285 FT & N 81D 31M E 70 FT FROM W 1/4 COR TH S 10D 59M E 660.5 FT TH N 58D 30M E 53.55 FT TH S 85D 20M E 93.27 FT TH N 10D 59M W 660.1 FT TO SD CL TH WLY ALONG SD CL 137 FT TO BEG SEC33 2.10 A. 1982 629.38

4853 PART OF SW 1/4 COM 865.1 FT S 89D 12M W FROM A PT ON N&S 1/4 LINE 1598.1 FT N OF S 1/4 COR TH S 89D 12M W 170 FT TH N 0D 48M W 87 FT TH N 18D 55M E 658.8 FT TO CL OF JUTTERWORTH RD TH SELY ALONG SD CL 190 FT TH SWLY TO BEG SEC 33 2.95 A. 1982 858.56 4854 COM 774.8 FT W OF S 1/4 COR

TH N 251 FT TH W 892 FT TH SELY 138 FT TO A PT 439 FT E & 136 FT N OF NW COR OF SEC 4 T6N R12W TH S 136 FT TH E TO BEG SEC 33 4.90 A. 1982 146.26

4855 E 1/4 W 1/2 NW 1/4 SEC 34 20.00 A. 1982 530.29 CITY OF WALKER

TOWN 6 NORTH RANGE 12 WEST 4856 COM AT NW COR OF SEC TH S
 52.6 FT TH E 1249.25 FT TH N TO N
 1982
 891.86

 C LINE 1259.7 FT E OF NW COR OF
 1982
 891.86

 C TH W TO BEG
 1982
 1688.53

 SEC4
 36.00 A.
 1982
 1688.53

 57
 PART OF NE 1/4 COM 1136.15
 OF ALLEY ADJ LOTS 58 & 61 ON THE W

 S OF NE COR OF SEC TH W PAR
 KROODSMA & DE HOOP ADD.
 1252.6 FT TH E 1249.25 FT TH N TO N SEC LINE 1259.7 FT E OF NW COR OF SEC TH W TO BEG

4857 PART OF NE 1/4 COM 1136.15 FT S OF NE COR OF SEC TH W PAR WITH E&W 1/4 LINE 218 FT TH N PAR FT S OF NE COR OF SEC TH W PAR WITH E&W 1/4 LINE 218 FT TH N PAR WITH E SEC LINE 194 FT TH E 218 FT WITH E SEC LINE 194 FT TH E 218 FT KROODSMA & DE HOOP ADD.

DESC - TH N 1D 52M W TO E&W 1/4 LINE TH S 86D 57M W 33 FT TH S 1D 52M E 938.65 FT TH N 88D 08M E 233 FT TH N 1D 52M W 800.8 FT TO CL OF SD DR TH NWLY TO BEG EX THAT PART LYING NLY OF CL OF OF RIVER BEND DR

1982 288.72 SEC5 4.20 A. 4859 N 198 FT OF E 1/2 SW 1/4 SE 1/4 EX THAT PART LYING W OF A LINE COM 90.37 FT E FROM NW COR THEREOF & EXT TH SLY TO SW COR OF E 1/2 SW 1/4 SE 1/4

1860

SEC6 2.64A. 1982 1638.97 CITY OF WYOMING TOWN 6 NORTH RANGE 12 WEST

anne seeles

KRAGTPLAT 4861 LOT 9	1982	122.64	49
KRAGT PLAT	1982	1195.56	P/ CC
4862 LOT 11 KRAGTPLAT	1982	1269.05	SU
4863 COM AT NW CO AVE & MARQUETTE ST	OR OF	NAGEL	49
TH N 251 FT TH E 160	FT TO	W LINE	AN
OF SD ST TH S 251 FT SEC 2 0.93 A.			45
4864 LOT 150 EX E 1.5 OF THAT PART OF V	FT AL	SO S 1/2	JC
TION OF ALLEY ADJ LC			49 BI
FT ON THE N SHOPDALE FIRST ADD	1.1.1		V
	1982	1013.59	J
4865 W 1.5 FT OF LOT THAT PART OF VACA	TED P	ORTION	49
OF ALLEY ADJ SD PARC LOT 149 & S 1/2 OF 1	CEL ON	ART OF	-45
VACATED PORTION OF LOT ON N ALSO E 1.5	ALLEY	ADJSD	H 49
& S 1/2 OF THAT PART	T OF V	ACATED	H 49
PORTION OF ALLEY A	DJ SD	PARCEL	N
SHOPDALE FIRST ADD		000 ++	45
4866 LOT 43	1982	986.11	A
SHOPDALE FIRST ADD		1657.62	41
4867 LOT 46 SHOPDALE FIRST ADD		1001.00	A
SHUPDALE FIRST ADD		1098.33	41 A
4868 LOT 18 SHOPDALE FIRST ADD			
	1982	987.39	4 F
4869 LOT 93 RATHBONE'S SECOND			/1 W
4870 LOT 65	1982	217.18	S
RATHBONE'S 2ND. AD		1010 11	R
4871 LOT 104 ALSO	N 1/2 (L 8
PART OF VACATED ALLEY ADJ LOT 104 O			H
RATHBONE'S SECOND	DOA C	T	F
4872 LOT 2 & E 8 FT	OF LO	935.93 T 3	7 N
RATHBONE'S 2ND ADI	1982	21.45	Ť
4873 LOT 30			4
RATHBONE'S ADDITIO	1982	92.32	¥
4874 LOT 45 RATHBONE'S ADDITIO	N		s
		1215.18	6
4875 LOT 5 RATHBONE'S ADDITIO)N		
4876 LOT 95	1982	833.06	
GODFREY'S THIRD AD		000 00	T
4877 LOT 3	1982	980.03	3
GODFREY'S SECOND	ADD. 1982	1356.30	À
4878 LOT 75	- arsets	1000.00	- 2

4878 LOT 75

CITY OF WYOMING TOWN 6 NORTH RANGE 12 WEST

4879 LOT 70 EX E 20 FT ALSO LOTS 71 8 72

GODFREY'S SECON	D ADD	
	1981	3065.98 3463.92
	ioin	6529.90
4880 LOT 37 GODFREY'S SECON	0.400	
GOUTHET S SECON		1161.54
4881 LOT 39	TOUL	1101.04
GODFREY'S SECON		
	1982	1024.13
4882 COM ON NL FREY AVE N 52D E 1	Y LINE C	OF GOD-
LINE TH N 52D E 40	FT ON SC	AVE TH
N 38D W 120 FT TH		
S 38D E 120 FT TO E	BEG	
SEC2 0.11 A.	1982	612.59
4883 LOTS 29 & 30	BLK 5	
CLOSTERHOUSE &	WILSON	S PLAT
or ererientententen	1982	588.39
4884 LOT 1		
MARYLYNCHADD	1982	1251.93
4885 LOT 18 MARTIN C. NAGEL'S	400	
MARTIN C. NAGEL S		459.07
4886 LOT 39	1902	408.07
HENRY LEXO'S ADD	1982	19.48
4887 LOT 3		

4887 JOHN C. NAGEL'S ADDITION 1982 1038.82 4888 LOT 37 JOHN C. NAGEL'S FIRST ADD. 1982 1288.68

4889 LOT 6 JOHN C. NAGEL'S ADDITION 1982 1149.07 4890 LOT 50 KROODSMA& VAN KOEVERING PLAT 1982 255.46

4891 LOT 1 KROODSMA& VAN KOEVERING PLAT 1982 1104.97 4892 LOTS 34 & 35 BLK 8

CLOSTERHOUSE & WILSON'S PLAT OF BURLINGAME 1982 668.49 4893 LOT 19 BLK 7

CLOSTERHOUSE & WILSON'S PLAT OF BURLINGAME 1982 142.27

4894 LOTS 20 & 21 BLK 7 CLOSTERHOUSE & WILSON'S PLAT OF BURLINGAME 1982 1200.49 4895 LOT 9 & S 1/2 LOT 8 BLK 6

CLOSTERHOUSE & WILSON'S PLAT OF BURLINGAME 1982 658.03

4896 LOT 13 & N 10 FT OF LOT 14 BLK 6 CLOSTERHOUSE & WILSON'S PLAT OF BURLINGAME

4897 LOTS 2 & 3 EX THAT PART LYING S OF A LINE EXT FROM A PT 47 FT N OF SE COR OF LOT 3 TO A PT 40 FT N OF SW COR OF LOT 2 BLK 14 CLOSTERHOUSE & WILSON'S PLAT

OF BURLINGAME 1982 1104.97 4898 LOT 19 GALEWOOD PARK 1982 264.34

4899 LOT 40 KROODSMA & DE HOOP ADD.

TH S 194 FT TO BEG1982 629.38SEC 50.97 A.1982 629.384902 LOT 59 ALSO THAT PART OF4858PART SW 1/4 COM AT W 1/4VAC PORTION OF 14 FT ALLEY ADJCOR TH N 86D 57M E ALONG E&W 1/4SD LOT ON THE ELINE 281 FT TH S 1D 52M E TO CL OFKROODDSMA & DEHOOP ADD.RIVER BEND DR TO BEG OF THIS1000

4903 S 10 FT LOT 1 & LOT 2 EX E 3 1/4 FT OF N 108.5 FT RICHTER'S ADD RICHTER'S ADD 1982 263.93 4904 LOT 50

RICHTER'S ADDITION 1982 722.86 4905 LOT 7 ALSO ELY 1/2 OF VAC PORTION OF ALLEY LYING BETWEEN LOTS 6 & 7 & BEING ADJ TO WLY LINE OF LOT 7

WHALEN'S INTERURBAN PLAT 1982 1193.17 4906 LOT 26 WHALEN'S 2ND INTERURBAN PLAT

1982 1187.88 4907 LOT 7 NICHOLAS DRIEBORG'S 2ND ADD. 1982 1274.02 1908 LOT 11 ALSO S 1/2 OF THAT PART OF VACATED PORTION OF

OOLIDGE CT LYING N OF & ADJ TO CALLY PLAT 1982 475.85 909 LOT 2 NDREW WHALEN'S ADD. 1982 1408.34 1910 LOT 1 BLK 1

OHN DRIEBORG'S ADD. 1982 746.97 4911 W 1/2 E 2/3 OF LOTS 13 14 & 15 BLK 2 ALSO N 1/2 OF THAT PART OF AC ALLEY ADJ ON THE S

IOHN DRIEBORGS ADD. 1982 371.29 1912 LOT 2 BLK 1 1982 1200.49 UDSON'S ADD. 913 LOT 11 BLK 2 1982 26.79 UDSON'S ADD. 1914 LOT 3 BLK 2 1982 1207.85 UDSON'S ADD. 915 LOT 2 ICHOLAS DRIEBORG'S FIRST ADD.

1982 1461.01 916 LOT 126 ALABASTINE CO'S SECOND ADD. 1982 228.55

1917 LOT 89 LABASTINE CO'S SECOND ADD.

1982 1332.75 918 LOT 15 ALABASTINE CO'S SECOND ADD.

1982 788.98 4919 PART OF E 1/2 OF SEC COM 936 SWLY ALONG N LINE OF STL M21 100 FT WIDE/ FROM A PT 693.75 FT W OF E SEC LINE TH N PAR WITH E EC LINE 813.58 FT TO S LINE OF C&O R MAIN-LINE R/W TH SWLY ALONG D R/W LINE 205.75 FT TO INT OF A INE WHICH IS PAR WITH E SEC LINE PASSING THRU A PT ON CL OF SD IWY 1292.7 FT NELY ALONG SD CI ROM CL OF C&O ELY SPUR TRACK OF SD SEC TH S PAR WITH E SEC LINE 787.04 FT TO N LINE OF SD HWY TH IELY ALONG SD HWY LINE 193.85 FT O BEG

SEC3 3.29 A. 1982 2345.74 1920 PART OF E 1/2 NE 1/4 COM ON W LINE OF E 693.29 FT OF E 1/2 NI 1/4 AT A PT 552.0 FT N PAR WITH I SEC LINE FROM A PT ON N LINE OF HICAGO DR /100 FT WIDE/ WHICH IS 94.35 FT WLY ALONG N LINE OF SC OR FROM E SEC LINE TH N OD OON PAR WITH E SEC LINE 391.13 FT TO A PT 117.0 FT SELY FROM /MEAS PERF TO/ CL OF MAIN TRACK OF C&O RR TH N 60D 39M E PAR WITH SD RF 310.82 FT TO WLY LINE OF C&O SPUF TRACK R/W /18 FT WIDE/ TH SLY ALONG WLY LINE OF SD RR R/W 400.06 FT ON A 513.31 FT RAD CURVE

CITY OF WYOMING TOWN 6 NORTH RANGE 12 WEST

FROM N LINE OF SD DR TH WLY PAR WITH N LINE OF SD DR 318.75 FT TO

SEC 32.77 A. 1980 2457.13 1921 PART OF NE 1/4 COM 437.85 FT N OF E 1/4 COR TH N 300 FT TH W 362.45 FT TO ELY LINE OF PM RR SPUR TRACK R/W TH SELY ALONG SD R/W 327.4 FT TO A PT W OF BEG TH E 250.75 FT TO BEG

SEC3 2.17A. 1980 4208.43 4922 LOTS 108 & 109 GRAPEWOOD PARK ADD. 1982 1153.91

4923 LOT 48 GRAPEWOOD PARK ADD.

1982 910.78 4924 PART S 1/2 OF SEC COM AT INT OF CL OF CHICAGO DR /HWY M21/ & ELY LINE OF CAO RR R/W SD PT BEING 2420.4 FT N 63D 14M E ALONG CL OF SD DR FROM W SEC LINE TH N 63D 14M E ALONG SD CL 118 FT TH S 26D 46M E 300 FT TH N 63D 14M E 165 FT TH S 26D 46M E TO A LINE EXT FROM NE COR OF SW 1/4 SE 1/4 TO A PT ON N&S 1/4 LINE WHICH IS 198 FT N FROM S 1/4 COR TH SWLY ALONG SD EXT LINE TO A PT 300 FT E FROM N&S 1/4 LINE TH N PAR WITH N&S 1/4 LINE 215 FT M/L TO A PT 675 FT N FROM S SEC LINE TH W PAR WITH S SEC LINE 300 FT TO N&S 1/4 LINE TH S ALONG N&S 1/4 LINE TO ELY LINE

OF SD RR R/W TH NWLY ALONG SD RR R/W LINE TO BEG SEC3 7.47 A. 1982 2528.28 4925 THAT PART OF LOTS 16 & 17 LYING S OF A LINE EXT FROM A PT 2 FT N OF SE COR OF LOT 16 TO A PT 2 FT S OF NW COR OF LOT 17 CLOSTERHOUSE & WILSON'S FIRST ADD. TO BURLINGAME 1982 544.18 4926 LOT 29 CLOSTERHOUSE & WILSON'S FIRST

ADD. TO BURLINGAME 1982 803.67 4927 LOT 39 & N 1/2 OF LOT 40 CLOSTERHOUSE & WILSON'S 1ST ADD. TO BURLINGAME 1982 752.11

4928 LOT 92 ELM BROOK PARK ADD. 1982 758.58 4929 ELY 100 FT OF LOT 43 EAST GRANDVILLE ESTATES NO.3

4930 LOT 44 EX W 110 FT EAST GRANDVILLE ESTATES NO.3

EAST GHANDVILLE ESTATES NO.3 1982 91.06
4931 LOT 66 ELM BROOK PARK ADD.
1982 1263.50
4932 LOT 61 AVONDALE PLAT 1982 175.44 4933 PART OF SW 1/4 SE 1/4 COM 627.1 FT E ALONG S SEC LINE FROM S 1/4 COR TH E ALONG S SEC LINE 165 FT TH N PERP TO S SEC LINE 450 FT TH W PAR WITH S SEC LINE 165 FT
TH S 450 FT TO BEG SEC9 1.71A. 1982 5734.92
4934 LOT 13 WILSON & CHALMERS' 4TH ADD. 1982 750.09
4935 LOT 89 WILSON & CHALMERS' 3RD ADD. 1982 181.25
4936 LOT 90 WILSON & CHALMERS' 3RD ADD. 1982 1181.30
4937 LOT 96 WILSON & CHALMERS' 3RD ADD. 1982 818.96
4938 LOT 25 WILSON & CHALMERS' 3RD ADD.
4939 LOT 28 1982 1318.59
BROWN'S ADD. 1982 927.86 4940 LOTS 40 41 & 42 EX N 50 FT WILSON & CHALMERS' 4TH ADD. 1982 502.29
4941 S 10 FT OF LOT 46 ALSO THAT PART OF LOTS 44 & 45 LYING ELY OF FOL DESC LINE - COM ON SLY LINE OF LOT 45 AT A PT 0.10 FT NELY FROM SW COR OF LOT 45 TH NLY TO A PT 0.73 FT W OF NE COR OF LOT 44 WILSON & CHALMERS' 4TH ADD.
1982 648.60 4942 W 40 FT OF LOT 117
WILSON & CHALMERS' 3RD ADD. 1982 1284.05
4943 LOTS 49 & 50 WILSON & CHALMERS' 3RD ADD. 1982 398.52
4944 LOT 29 WILSON & CHALMERS' 3RD ADD. 1982 1243.24
4945 LOTS 4 5 6 & 7 VANDER LAAN PLAT 1982 2838.87 4946 LOT 24 BEVERLEY ADDITION
4947 LOT 25 BEVERLEY ADDITION
1982 1356.01
4948 LOT 73 BEVERLEY ADDITION 1982 1286.00
4949 LOT 87. BEVERLEY ADDITION
1982 655.12 4950 LOT 88.
BEVERLEY ADDITION 1982 65.12
4951 LOT 17 ASSESSOR'S PLAT OF SEC 10
1982 688.13 4952 LOT 1 ALSO N 8 FT OF W 65 FT OF LOT 6
WYOMING PARK 2ND ADD.
1982 1263.50 4953 N 183 FT OF E 131 FT OF NE 1/4 SW 1/4
SEC 10 0.55 A. 1982 3359.45 4954 LOT 23
WILSON & CHALMERS' ADD. 1982 291.44 4955 LOT 60
WILSON & CHALMERS' ADD. 1982 1421.40
4956 N 1/2 OF LOTS 130 & 131 WILSON & CHALMERS' BLVD. ADD. 1982 984.34 4957 LOT 80
WILSON & CHALMERS' BLVD. ADD. 1982 716.32
4958 LOT 13 & S 1/2 OF LOT 12 MEYERADD 1982 720.76
4959 PART OF SE 1/4 CCM 540 FT E
& 914.12 FT N OF S 1/4 COR TH N 51.75 FT TH E 155 FT TH S 51.75 FT TH W 155 FT TO BEG
SEC 10 0.18 A. 1982 859.33
4960 LOTS 30 & 31 MEYERADD. 1982 1443.20 4961 LOT 32
MEVED ADD 1000 000 00

4961 LOT 32	1004	1449.69
MEYER ADD.	1982	295.00
4962 PART OF SE 1/4		
HAGUE AVE 970.2 FT		
OF E 1/4 COR TH S ON		
TH W PAR WITH E&W		
FT TH N 52.7 FT TO A		.45 FT W
OF BEG TH E TO BEG		
SEC 10 0.26 A.	1982	1002.94
4963 LOT 30 WESTDORP PLAT	1000	859.34
4964 LOT 23	1902	008.04
WESTDORP PLAT	1982	184.14
4965 LOTS 9 & 10	1005	1947.14
WESTDORP PLAT	1982	1462.11
4966 S 300 FT OF W	152.36	FT OF E
the second		

40M W 260.0 FT TH 90D 00M W 192.0 FT TH N 00D 40M E 260.0 FT TO BEG GODFREY'S SECOND ADD. 1982 406.82 20S E 390.01 FT/ TH S 13D 38M 50S E 174.73 FT TO A PT 552.0 FT N 0D 00M SEC 1.05 A. 1982 3743.78

CITY OF WYOMING TOWN 8 NORTH RANGE 12 WE

4967 LOT 5 ALSO PART OF COM AT NE COR OF LOT 5 152.82 FT M/L TO A PT ON E L OT 10 BEING 106.76 FT SLY FI COR OF LOT 10 TH SLY ALONG OF LOT 10 65 FT TH WLY 153.52 COR OF LOT 5 TH NLY 65 DREYER PLAT

4968 LOTS 47 48 & 49 ALSO PORTION OF VAC 10 FT ALLEY W OF & ADJ TO LOTS 48 & 49 THOMAS WHALEN'S ADD. 4969 LOT 59 ALSO THAT POL OF VAC 10 FT ALLEY LYING W

ADJ THERETO THOMAS WHALEN'S ADD. 4970 LOT 70 ALSO W 1/2 OF PART OF VAC ALLEY ADJ THEI ON THE E

EDMUND WHALEN'S ADD. 4971 LOT 74 ALSO W 1/2 OF

PART OF VAC ALLEY ADJ THE EDMUND WHALEN'S ADD. 1982 4972 LOT 82 ALSO W 1/2 OF

PART OF VAC ALLEY ADJ THE ON THE E EDMUND WHALEN'S ADD.

4973 LOT 53 ALSO E 1/2 OF PART OF VAC ALLEY ADJ THEN ON THE W EDMUND WHALEN'S ADD. 4974 LOT 51 ALSO E 1/2 OF PART OF VACATED ALLEY

THERETO ON THE W EDMUND WHALEN'S ADD.

4975 LOTS 46 & 47 ALSO E 1 THAT PART OF VAC ALLEY THERETO ON THE W EDMUND WHALEN'S ADD.

4976 LOT 3 EX S 28 FT OF E 5 EDMUND WHALEN'S ADD.

1982 4977 LOTS 6 & 7 EDMUND WHALEN'S ADD.

1982 4978 LOT 19 EDMUND WHALEN'S ADD.

4979 LOT 14 MAREK PRIEST PLAT

1983 4980 PART NE 1/4 COM 314.4 OF N 1/4 COR TH S 153 FT TH E M/L TO W LINE OF NANNIN SETSMA ADD TH N ALONG W LI SD PLAT TO N SEC LINE TH W M/L TO BEG SEC 11 0.04 A. 1982 4981 LOT 2 JACK AND MARY PLAT 4982 PART OF NW 1/4 NE 1/4 326.43 FT E & 480.5 FT S OF N 1/

TH S 43 FT TH E 49 FT TH N 3 E83 FT THN 40 FT THW 132 FT T SEC11 0.13A. 1982 4983 LOT 18 HUIZEN & HOOGTERP ADD. 1982 4984 LOT 46 HUIZEN & HOOGTERP ADD. 4985 LOT 44 HUIZEN & HOOGTERP ADD. 1982 4986 LOT 39

HUIZEN & HOOGTERP ADD. 198 1982 TOTAL

> 4987 LOT 38 HUIZEN & HOOGTERP ADD. 4988 N 30 FT OF W 20 FT OF M.F. POWERS' ADDITION 1982 4989 LOT 2 J.A. MOHRHARDT'S ADDITION 4990 LOT 46 EX S 9.4 FT ALSO FT OF LOT 47 DIETZ ADD 4991 LOT 28 & E 1/2 OF LOT NANNINGA & MULDER ADD. 1982

4992 LOT 37 NANNINGA & MULDER ADD. 4993 LOT 26 NANNINGA & MULDER ADD. 4994 LOT 20 NANNINGA & MULDER ADD. 4995 LOT 9 DEVRIES' 2ND ADD. 1982 4996 LOT 16 DEVRIES' 2ND ADD. 1982 4997 LOT 1 DEVRIES' 2ND ADD. 1982 1998 LOT 3 DEVRIES' 2ND ADD. 1999 LOT 4

DEVRIES' 2ND ADD. 5000 LOT 5 DEVRIES' 2ND ADD. 5001 LOT 24 MARY A. WHALEN'S PLAT 5002 LOT 33

HUIZEN & HOOGTERP ADD 5003 LOTS 60 61 & 62 & THA OF LOT 59 LYING E OF E LI CLYDE PARK HILLSIDES NO. THAT PART OF VAC ALLE THERETO ON THE S GROVELAND ADD. 1982 5004 LOTS 1 TO 3 INCL

WOODLAND ADDITION 1982 5005 LOT 142 SHERWOOD FOREST NO.2 5006 LOTS 11 & 12 ALSO THA

OF VAC ALLEY ADJ ON THE N CAMPBELL & BREEZE'S ADD.

5007 LOTS 120 & 121 CLYDEPARKHILLS 1982 5008 LOT 119 CLYDE PARK HILLS 1982 5009 LOTS 68 & 69 EX S 17 FT E 100 FT OF LOT 71 CLYDE PARK HILLS 1982 5010 LOTS 94 TO 97 INCL TIXKOKOB ADDITION 1982 5011 LOTS 10 11 & 12 ALSO W THAT PART OF VAC PORTIC ALLEY ADJ THERETO ON THE XCANTUL ADDITION 1982 5012 LOTS 1 2 & 3 & W 1/2 OF PART OF VAC PORTION OF ALL SD LOT 3 ON E GRAND VIEW ADD 5013 LOT 38 EX N 16 FT ALSO FT OF LOT 39 ALSO E 1/2 OF PART OF VAC PORTION OF ALL ON THE W PARK RIDGE ADD 1982 5014 LOT 50 EX N 2 FT ALSO OF LOT 51 ALSO E 1/2 OF THAT OF VAC PORTION OF ALLEY A

THE W PARK RIDGE ADD

	and the second se	
Taxes, nd Due bars ents	Sale No. Description or Parcel Sec. or Bik. Acres Acre	
EST LOT 10 H ELY INE OF OM NE E LINE FT TO	CITY OF WYOMING TOWN 6 NORTH RANGE 12 WEST 5015 LOT 3 & N 26 FT OF LOT 4 ALSO W 1/2 OF VAC ALLEY ADJ THERETO ON THE E ALTAMONT ADDITION 1982 1167.57 5016 LOTS 5 6 & S 14 FT OF LOT 4 ALSO W 1/2 OF THAT PART OF VAC	
FT TO 213.07 THAT LYING	PORTION OF ALLEY ADJ SD LOTS ON THE E ALTAMONT ADDITION 1982 1105.91 5017 LOT 16 "ASSESSOR'S PLAT OF LONG- STREET'S UNRECORDED PLAT" 1982 818.28	
926.31 RTION V OF &	5018 S 40 FT OF LOT 79 ALSO N 1/2 OF LOT 80 WYOMING HILLS 1982 1263.50 5019 LOT 23 THE SOUTH VIEW ADD. 1982 1010.07	Ĩ
606.36	5020 THAT PART OF NE 1/4 SE 1/4 LYING SWLY OF SWLY LINE OF NYC RR R/W /100 FT WIDE/ SEC 12 0.66 A. 1982 1893.66 5021 LOT 22	
203.41	WALTER LANG ADD. 1982 1297.72 5022 LOT 37 1982 567.59 5023 LOT 5 BLK 3 3 BEALS BRACE & WIGHTS ADD 1982 567.59	
ERETO	1982 530.57 5024 LOTS 12 & 13 BLK 3 BEALS BRACE & WIGHTS ADD. 1982 722.35 5025 LOT 22 BLK 3	
038.82 THAT ERETO	BEALS BRACE & WIGHTS ADD 1982 146.99 5026 LOT 23 BLK 3 BEALS BRACE & WIGHTS ADD	l,
888.94 THAT ADJ	1982 1284.05 5027 LOT 283 EPPINGTOWN 1982 280.03 5028 LOT 261	
808.16 1/2 OF	S029 COT 201 EPPINGTOWN 1982 859.34 5029 LOT 39 HAZENHEIGHTS 1982 1182.47 5030 LOT 40 & W 1/2 OF LOT 41	
Y ADJ 230.24	HAZEN HEIGHTS 1982 1112.81 5031 LOT 51 HAZEN HEIGHTS 1982 74.92	
5 FT 140.78	5032 LOT 123 HAZENHEIGHTS 1982 1172.27 5033 PART OF SW 1/4 NE 1/4 COM ON W LINE OF BUCHANAN AVE 453 FT	۲
273.47 218.78	S OF N 1/8 LINE TH W 159.20 FT TH S 32D 45M E 45.06 FT TH SELY ON A 5779.85 FT RAD CURVE TO RT 276 FT TO W LINE OF SD HWY TH N 271 FT TO BEG SEC 13 0.50 A. 1982 410.45	
188.84 3 FT E	5034 LOT 50 RAMSDELL PLAT NO.1 1982 1202.56	
I2 FT NGA & INE OF 12 FT	5035 LOT 72 RAMSDELL PLAT NO.2 5036 LOT 64 RAMSDELL PLAT NO.2	
14.76	RAMSDELL PLAT NO.2 1982 1186.97 5037 LOTS 35 & 36 ALSO W 1/2 OF THAT PART OF VAC PORTION OF	
399.18 4 COM /4 COR /7 TH O BEG 568.51	WOODWARD AVE ADJ SD LOTS ON THE E KOOISTRA & BRACE ADD 1982 232.05 5038 LOT 34 ALSO W 1/2 OF THAT PART OF VAC PORTION OF WOOD-	9L
120.25	WARD AVE ADJ ON THE E KOOISTRA & BRACE ADD 1982 136.88 5039 LOT 33 ALSO W 1/2 OF THAT	10
965.32	PART OF VAC PORTION OF WOOD WARD AVE ADJ ON THE E KOOISTRA & BRACE ADD 1982 136.88	hik Nit
663.85 322.36 759.57	5040 LOT 32 ALSO W 1/2 OF THAT PART OF VAC PORTION OF WOOD- WARD AVE ADJ ON THE E ALSO THAT PART OF VAC PORTION OF 34TH ST ADJ ON TH S	<u></u>
081.93	KOOISTRA & BRACE ADD 1982 1113.76 5041 LOT 17 KOOISTRA & BRACE ADD.	0
855.13 LOT 6 83.47	1982 136.88 5042 LOTS 13 TO 28 INCL ALSO ALL OF VAC ELDRIDGE DR EXT FROM N LINE OF SD LOT 13 TO S LINE OF SD PLAT ALSO THAT PART OF VAC POR- TION OF 34TH ST ADJ SD LOT 28 ON	
595.20 S 18.8	THE S HAZEL DALE PLAT 1982 568.23 5043 LOTS 27 TO 31 INCL ALSO THAT PART OF VAC PORTION OF ALLEY ADJ	
155.21 29 755.89	SD LOTS ON THE E ALSO THAT PART OF VAC PORTION OF 34TH ST ADJ LOT 31 ON THE S ALSO E 1/2 OF THAT PART OF VAC PORTION OF WOOD-	
994.72	WARD AVE ADJ SD LOTS ON THE W KOOISTRA & BRACE ADD 1982 644.38 5044 S 55 FT OF N 693 FT OF E 82.5	
1160.25	FT OF NW 1/4 SW 1/4 ALSO N 31 FT OF S 665 FT OF E 1/8 NW 1/4 SW 1/4 EX E 82.5 FT	۲
1947.32 310.75	5045 LOT 18 KEISER PLAT 1982 796.58 5046 LOT 32	
509.37 1153.08	KEISER PLAT NO.1 1982 136.88 5047 E 82.5 FT OF NW 1/4 SW 1/4 EX N 1023 FT ALSO S 304 FT OF E 1/8 OF NW 1/4 SW 1/4 EX E 82.5 FT	S.
897.83 231.00	SEC 13 1.12 A. 1982 7098.30 5048 THAT PART OF E 2/3 W 3/4 N 1/4 S 1/2 SW 1/4 LYING W OF W LINE OF HWY US131 EX COM AT INT OF S	
258.16 107.39	LINE OF BUIST PLAT & W LINE OF SD HWY TH W ALONG SD S LINE 528 FT TH S PERP TO SD S LINE 333.84 FT TH E ALONG S LINE OF N 1/4 S 1/2 SW 1/4 TO W LINE OF SD HWY TH NLY ALONG	45
862.46 T PART INE OF	SD W LINE 334.50 FT TO BEG SEC 13 5.77 A. 1982 1088.39 5049 E 60 FT OF W 433.86 FT OF N 138.19 FT OF S 751 FT SW 1/4	
943.32	SEC 13 0.19 A. 1982 232.31 5050 S 177 FT OF E 53 FT OF W 203 FT OF SW 1/4 SEC 13 0.21 A. 1982 955.18	
730.17	5051 S 177 FT OF E 50 FT OF W 253 FT OF SW 1/4 SEC 13 0.20 A. 1982 663.40 5052 S 177 FT OF E 40 FT OF W 293 FT OF SW 1/4 SW 1/4	
1427.89 T PART	SEC 13 0.15 A. 1982 606.98 5053 LOT 116 CARMAN PLATINO 2 1982 304 37	
1359.40 1564.88		45
316.31 T ALSO	HOME ACRES NO.2 1982 1113.76 5056 W 56.2 FT OF E 73.2 FT OF LOT 723	U
598.09 11/2 OF	HOME ACRES NO. 2 1982 1024.52 5057 S 25 FT OF LOT 726 EX E 17 FT ALSO THAT PART OF LOT 727 COM AT NE COR OF LOT 727 TH W 37 FT TH S	
ON OF E 1181.30 F THAT	1.5 FT TH NELY TO BEG EX E 17 FT HOME ACRES NO.2 1982 955.18 5058 LOT 728 EX E 17 FT HOME ACRES NO.2 1980 646.34	
703.49 0 N 20	1981 587.14 1982 529.12 TOTAL	
F THAT EY ADJ 1201.84 N 6 FT	5059 LOT 727 EX COM AT NE COR OF SD LOT TH W ALONG N LOT LINE 37 FT TH S PAR WITH E LOT LINE 1.5 FT TH NELY TO BEG & EX E 17 FT OF REMAINDER	400
T PART ADJ ON 551.38	HOMEACRESNO.2 1980 3459.42 1981 3325.47 1982 2970 80	

Sale No. Description or Parcel Sec. or Bik. Acres. Years for Which Delinquent	Totals of Taxes, Interest and Charges Due in Said Years Dollars Cents	Sale No. Description or Parcel Sec. or Bik. Acres Years for Which Delinquent	Totals of Taxes, Interest and Charges Due in Seld Years Dollars Cents	Sale No.
And the second sec	WYOMING RANGE 12 WEST	CITY OF WY TOWN 6 NORTH R		
5060 \$ 72 FT OF I		30M W 35.54 FT/ THI	OF SD LOT TH N	500
SEC 14 TON P	112W 0.06 A. 1982 14.51	190.24 FT TH NELY NLY LINE OF SD LC	67.37 FT ALONG OT ON A 650.0 FT	10 00
5061 S 75.5 FT O 219 FT OF SW 1/4 SEC 14 0.38 A		RAD CURVE TO L BEARS N 63D 22M 1 N 60D 24M E 20.82	0S E 67.34 FT/ TH	
5062 LOT 33 EARDLEY RANCH		ROOSIEN ADDITION		
5063 LOT 3 CJSTEKETEE PLAT	1982 2140.26	5118 LOT 62 A & B PLAT NO. 2	1982 223.31	A survey
5064 W 50 FT OF FT OF NE 1/4		5119 LOT 44 A & B PLAT NO.1	1902 220.01	
SEC 14 0.18 A 5065 LOT 61	and a straight of the state	5120 E 80.38 FT O S 433 FT OF SW 1/4		A Lane
WHALEN EARDLE	Y RANCH SITES 1982 1934.76	_SEC15 0.79A. 5121 LOT 29	1982 1174.44	and
5066 LOT 114 SUNSET PARK	1982 51.11	COLONIAL ACRES 5122 LOTS 4 & 5	1982 110.97	
5067 LOT 94 EX I FT OF LOT 93 SUNSET PARK	1982 1313.92	A&BPLAT 5123 LOT 129 KAMP'SPARK	1982 2266.42 1982 266.57	
5068 LOT 62 SUNSET PARK	1982 301.90	5124 LOT 6 RODAL PLAT ALSO	THAT PART OF N	-
5069 LOT 61 SUNSET PARK	1982 311.64 50 EX S 10 FT OF	75 FT OF S 461.2 F SE 1/4 LYING BETV LOT7& ELINE OF LO	VEEN W LINE OF	
LOT 50 SUNSET PARK	1982 1524.22	SEC 15 5125 LOT 1 ALSO	1982 248.21 PART OF LOT 2	1
5071 LOT 21 PARKWOOD PLAT	1982 671.32	COM AT NW COR O ALONG NLY LOT LIN LOT 2 TH S ALONG	NE TO NE COR OF	
5072 LOT 31 PARKWOOD PLAT 5073 N 90 FT OF	1982 1591.79 S 485 FT OF E 1/4 E	TH SWLY TO A PT O	ON W LINE OF SD	1
1/2 SW 1/4 SW 1/4	1982 1398.65	FROM NW COR OF ALONG W LOT LINE	SD LOT TH NWLY	
5074 LOTS 133 8 SUNSET PARK	1982 550.88	PLAS ADDITION 5126 LOT 107 KAMP'S PARK	1982 1660.77 1982 13.04	
5075 LOTS 125 8 SUNSET PARK 5076 LOT 167	126 1982 1304.54	5127 E 50 FT OF V FT OF SE 1/4	V 410 FT OF S 199	Ì
SUNSET PARK 5077 LOT 150	1982 328.33	5128 LOT 87	1982 266.06	
SUNSET PARK 5078 LOT 303		KAMP'S PARK 5129 LOT 51 LILAC ACRES	1982 525.45 1982 306.41	1.00
SUNSET PARK 5079 LOTS 260 8 SUNSET PARK	1982 627.39 261 1982 1078.18	5130 LOT 38 GLENDALE PLAT N	0.1	
5080 LOT 252 SUNSET PARK	1982 996.32	5131 LOT 43	1982 180.08	
	OF N 759 FT OF E 156.6 FT OF NW 1/4	GLENDALE PLAT N 5132 LOT 17	1982 198.13	
SEC 14 0.50/ 5082 LOT 98		ISENHOFF AND OS	1982 1345.71	
KENTFIELD PARK	1982 1777.61	5133 S 62.5 FT OF FT OF SE 1/4 SE 1/4 SEC 16 0 40 A	N 125 FT OF E 283 4 1982 719.76	
5083 LOT 31 SOUTHKENT PLAT		5134 S 62.5 FT OI 283 FT OP SE 1/4 S	F N 237.5 FT OF E	
5084 LOT 72 KENTFIELD PARK	The second stands	SEC 16 0.40 A. 5135 PART OF NE	1/4 COM 788.46 FT	
	1982 216.32	S OF NE COR OF SI S 76 FT M/L TO N LI 3/4 E 1/2 NE 1/4 NE	INE OF S 2 A. OF N	
5086 LOT 2 ALBERT-REALTOP	S WYOMING PLAT	E SEC LINE TH N 7 SEC 21 0.38 A	6 FT M/L TO BEG	
, FTOFN 165 FTOF	E 150 FT OF S 135 E 1/4 SW 1/4 SE 1/4	FT & EX W 127 FT		
	A. 1982 298.71 HAT PART OF W 1/2 L OF W 1/2 E 1/2 SW	SEC 21 0.77 A 5137 PART SW 1 ET S ALONG NAS	. 1982 2292.61 /4 NE 1/4 COM 408 1/4 LINE FROM NW	
1/4 SE 1/4 LYING SEC 14 0.02/	S OF 35TH ST	COR OF SW 1/4 N M/L TO A PT 150 FT	E 1/4 TH E 400 FT	
1/4 SW 1/4 SE 1/4	F N 811.6 FT OF E EX E 245 FT	/100 FT WIDE/ TH \$	NE OF NYC RR R/W SWLY PAR WITH SD CK CREEK TH NELY	
5090 N 195 FT C	A. 1982 701.44 OF E 1/2 SW 1/4 SW 102.5 FT & EX THAT	ALONG SD CL TO	SD RR R/W TH SLY O E&W 1/4 LINE TH	
PART LYING N OI 120 FT S OF & PA	F A LINE WHICH IS AR WITH S LINE OF	1/4 LINE TO SE C	OR OF LOT 119 OF	
35TH ST SEC 14 0.26/	the set of	58M E 125 FT M/L	TO WATERS EDGE	
OF N 7 A. OF W	T OF W 1/2 OF S 2 A. 1/2 E 1/2 SW 1/4 SE 5TH ST EX N 120 FT	WATERS EDGE TO TO BEG EX \$355.0	5 FT OF W 225 FT	
& EX E 8 FT SEC 14 0.44	A. 1982 41.79	SEC 21 T6N 1 5138 LOT 53	R12W 7.19 A. 1982 2106.00	
OF W 1/2 E 1/2 SV	OF N 2 A. OF S 5 A. V 1/4 SE 1/4 EX THAT IF A LINE WHICH IS	BROOKSIDE FORE	EST NO.2 1982 352.50	
120 FT S OF S LI SEC 14 0.21	NE OF 35TH ST A. 1982 23.34	5139 LOT 53 WESTWOOD PLAT 5140 LOT 21	1982 277.30	
1/4 EX E 176 FT C	V 1/2 E 1/2 SW 1/4 SE OF S 253 FT A. 1982 1469.00	WESTWOOD PLAT	1982 1277.18	
5094 LOT 26 AL	SO W 1/2 OF LOT 27 1982 537.64	5141 LOT 89	TOTAL 1453.49	
5095 W 1/2 OF L A RODENHOUSE	PLAT NO.1	AL KREMERS PLA	T NO.2 1982 169.04	
5096 LOT 55 GMPLAT	1982 896.15 1982 905.07	FAIRVIEW HOMES		
5097 E 1/2 OF L A RODENHOUSE	OT 43 PLAT NO.1	5143 N 66 FT OF	1982 127.91 LOT 16 1982 208.98	
5098 W 1/2 OF L		5144 S66 FT OF M BROAD ACRES	132 FT OF LOT 24 1982 1430.07	
5099 LOT 5	1982 1175.55	BHUADAGHEO	LOT 24 1982 1393.40 \$ 132 FT OF LOT 26	
LYNN JOHNSON	PLAT 1982 1496.42	BROAD ACRES	1982 437.38 S 198 FT OF LOT 32	
5100 LOT 4 CAROL'SPLAT 5101 LOT 5	1982 1644.43	BROAD ACRES 5148 N66 FT OF S	1982 1154.26 S 134 FT OF LOT 51	
CAROL'SPLAT 5102 LOT 3	1982 1720.00	BROAD ACRES 5149 S 72 FT OF BROAD ACRES	1982 208.98 LOT 53 1982 1984.77	
	1982 2268.29 O S 13 FT OF LOT 6 1982 2268.29	5150 S94FTOFI	N 154 FT OF LOT 54 1982 818.28	
CAROL'S PLAT 5104 LOT 26 A RODENHOUSE		BROAD ACRES	S 80 FT OF LOT 65 1982 14.51	
5105 W 30 FT 0	1982 1587.89 F S 202 FT OF SE 1/4	BHOAD ACHES	1982 1387.53 W 253 FT OF N 378.5	
	A. 1982 29.50 OF E 97 FT OF W	FT OF S 808.5 FT SEC 22 0.60	OF NW 1/4 A. 1982 1250.72	
1048.1 FT OF NV	V 1/4 ALSO N 415 FT /4 EX W 1048.1 FT 8	S ALONG W LOT I	OT 2 COM 225.12 FT LINE FROM NW COR ALONG W LOT LINE	
EX E 257.9 FT SEC 15 0.94	A. 1982 1088.74	225.12 FT TO NW	COR THEREOF THE E 195 FT TO NE COR	
1/4 NW 1/4 EX N SEC 15 0.76	OF E 257.9 FT OF NW 400 FT OF E 183 FT 3A. 1982 493.46	230.13 FT TH WL	ALONG E LOT LINE Y 194.7 FT TO BEG	
5108 W 15 FT C	OF N 350 FT OF NE 1/4 83 FT OF N 400 FT OF	DER	W 70 FT OF REMAIN-	
NW 1/4 NW 1/4 SEC 15 1.8	0 A. 1982 7600.9	PLAT	1982 847.22	
5109 E 45 FT C E 1/2 W 1/2 E 1/2 SEC 15 0.2		PARKWOOD PLA		
5110 LOT 16 KATY PLAT	1982 1360.7	5156 LOT 96 AL	1982 1283.79 SO N 1/2 OF LOT 97 1982 559.66	
5111 W 205 FT NW 1/4 EX S 85	OF N 1/2 S 1/4 SW 1/4 FT	4 5157 LOT 95 EX FT OF LOT 96	W 25 FT ALSO W 45	
FT N ALONG W	1/4 NW 1/4 COM 50.0 SEC LINE FROM W 1/	6 5158 LOT 117 E	T 1982 241.64 K N 70 FT ALSO THAT LCREST ST DESC AS	
COR TH E PAR 587.35 FT TH N	WITH E&W 1/4 LIN 280.61 FT TO N LIN	COM AT INT OF	CL OF SD ST & NLY AY DR TH NLY ON A	
OF S 1/4 SW 1/4 SD N LINE 382.3	NW 1/4 TH W ALONG	STRAIGHT LINE	TO INT OF SD CL & 128 EXT WLY TH NLY	
PAR WITH W SE E&W 1/4 LINE T	LINE THE S 165.34 F C LINE THE 13 FT PAI H S 80 FT PAR W SE	LINE OF LOT 11	O A PT 70 FT S OF N 7 EXT E TH W PAR TO ELY LINE OF SD	
LINE TH W 218 TH S 34,94 FT T	FT PAR E&W 1/4 LIN O BEG	E LOT TH SLY ALO	TO ELY LINE OF SD ING SD ELY LINE TO LLIDAY DR TH SELY	
SEC 15 2.0 5113 LOT 23	11 A. 1982 20634.1	4 ON SD NLY LINE	TO BEG AT	
5114 LOT 19	1982 107.5 YOMING TOWNSHI	0 5159 PART OF	1982 698.41 LOT 230 & PART OF ION OF TROJAN DR	
PLAT	1982 1263.5	DESC AS - COM	AT SE COR OF LOT 98 FT ALONG A LINE	
FT OF SW 1/4 N	OF N 95 FT OF W 18	5 WHICH EXT WO	ULD INT NE COR OF	
5116 LOT 6 PRAIRIE PARKW	8 A. 1982 1674.5 /AY 1982 195.2	6 SELY ALONG EX	IG A LINE WHICH EXT COR OF LOT 229 TH (T SLY LINE OF LOT	
	T OR COM AT NE CO	WHAT THUTTED	ALL	

or Parcel Sec. or Bik. Acres Years for Which Delinquent	Totals of Interest a Charges I in Said Ye Dollars Co	nd Due Hars	Page 1	Cr.	Which Delinquent	Totals o Interest Charges in Said 1 Dollars	bue fears	
CITY OF WYO		T	TOW			OMING NGE 12 V	IFST	
W 35.54 FT/ TH N	87D 37M W	10.45	5161 L	OT 16	BLK 8		e 107	
ALONG S LINE O .24 FT TH NELY (' LINE OF SD LOT	37.37 FT A	LONG	SUNSET	OTS 4	27 & 2	8 BLK 2	1034.76	
CURVE TO LT	/LONG CI	GROH	5163 L	OT 13	BLK 1	1982	389.67	
DD 24M E 20.82 FT DSIEN ADDITION I	TO BEG		5164 L SUNSET	OT 17	BLK 1		333.60	1
8 LOT 62	1982 2	49.75	5165 L SUNSET	OT 1 E	BLK 12 DENS	1982	982.54	
B PLAT NO. 2 9 LOT 44	1982 2	23.31	SUNSE	TGAR	DENS	1982	1212.26	
B PLAT NO.1	1982 16	92.44	5167 L SUNSET	TGAR	DENS	1982 4 ALSO 8	99.07	
0 E 80.38 FT OF 33 FT OF SW 1/4	W 408.38	FT OF	THAT POF ARIE	PART (OF VAC	SDLOTO	ORTION	4
SEC 15 0.79 A. LOT 29	1982 11	74.44 10.97 *	SUNSE 5169 L	OT 87		1982	99.07	
ONIAL ACRES 2 LOTS 4 & 5 BPLAT	1982 1 1982 22	-0.1	HIPARK 5170 L	OT 17	9	110.00	1036.30	
3 LOT 129 MP'SPARK	1982 2	1.1.1	HIPARK 5171 L	OT 18	0	1982	656.43 247.86	
4 LOT 6 DAL PLAT ALSO T			5172 L	OT 23	5	1982	1075.70	
T OF S 461.2 FT 1/4 LYING BETWI	EEN W LIN	E OF	5173 L	(1982	961.5	
7& ELINE OF LOT SEC 15	1982 2	48.21	5174 L HIPARK	(1982	1237.75	5
5 LOT 1 ALSO F M AT NW COR OF	LOT 2 TH	NELY	S175 L	PARK	NOOD	S 1982	1652.30	
2 TH S ALONG E SWLY TO A PT O	LOT LINE	30 FT	PART	OF V	ACATE	D PORT	ION OF	
2 FT SELY ALO	NG W LOT	LINE	HIPARI 5177 L	LOT 51	ALSO	1982 S 1/2 OF	1018.63 LOT 52	
NG W LOT LINE T	1982 16	60.77	HIPARI 5178	LOT 5		1982 1982	1063.04	•
6 LOT 107 MP'S PARK 7 E 50 FT OF W	1982 410 ET OF	13.04 S 199	5179 1	LOT 2	EX W 2	0 FT	1571.6	8
OF SE 1/4 SEC 15 0.23 A.			BF.			1982 2 OF LOT	483.1	9
8 LOT 87		525.45	TAYLO	R'S AD	DITION			9
9 LOT 51 ACACRES	1982 3	306.41	5181 L MAUZY	PLAT		1982		
O LOT 38 ENDALE PLAT NO.	1		FT OF	NE 1/4	SW 1/4			
ILOT 43	1982		5183	N 40 F	0.45 A. T OF L	OT 1	1278.5	9
LOT 17	1982	198.13	5184			RAZIER I	249.3	0
NHOFF AND OSB	1982 13	345.71	NORM/	AN W	ESLEY	FRAZIE	R PLA	T
3 S 62.5 FT OF N OF SE 1/4 SE 1/4			5185	LOT 80		1982	213.4	2
SEC 16 0.40 A. 4 S 62.5 FT OF		0F E	OAK KI	NOLLS	PLAT	1981	1534.7	
SEC 16 0.40 A. SEC 16 0.40 A. S PART OF NE 1	1982	653.86			2.00	1982 TOTA		
OF NE COR OF SEC	C TH W 220	FTTH				E 330 FT	3331.8 OF S 1/	
E 1/2 NE 1/4 NE 1/ SEC LINE TH N 76	4 TH E 220 FT M/L TO	FTTO	SE 5187	C23	2.31 A.	1982	2279.8	6
SEC 21 0.38 A. 36 S 1/4 NE 1/4	1982	294.48	URBAN			1982	213.5	3
& EX W 127 FT SEC21 0.77 A.	1982 2	292.61	5188 VILLAC			1.1		
37 PART SW 1/4 S ALONG N&S 1/	4 LINE FR	OM NW	5189			1982	236.3	14
DR OF SW 1/4 NE L TO A PT 150 FT	WLY FROM	/MEAS			ARS P		1167.6	8
ERP TO/ WLY LINE 00 FT WIDE/ TH SV W TO CL OF BUCK	NLY PAR W	ITH SD		LOT 1	ARS P	LAT 1982	1397.2	29
ONG SD CL TO S	D RR R/W	TH SLY		LOT 5		LAT NO.1		
TO CEN OF SEC 4 LINE TO SE CO	TH N ALON	IG NAS		LOT 4			239.5	52
NE GROVE ESTAT IM E 125 FT M/L T	O WATERS	EDGE			T NO.		1085.2	25
F BUCK CREEK TH ATERS EDGE TO I DBEG EX \$355.05	N&S 1/4 LIN	IE TH N	URBAN	LOT 1 NA PLA	T	1982	1058.7	71
SEC 21 TON R	12W 7.19 A		URBAI		T NO.		1131.7	73
38 LOT 53 ROOKSIDE FORES			5195	LOT 2	03 T NO.	4		
39 LOT 53	1982	352.50					1061.	
ESTWOOD PLAT	1982	277.30	5106	N 199	ET O	TOT/ 5 944.8	1531.3	
ESTWOODPLAT	the second se	1277.18	380 F1	T OF S	E 1/4	1982		
141 LOT 89		1453.49	5197	LOT 8		1982		
L KREMERS PLAT	NO.2 1982	169.04		LOT 4	AT NO	The second se	1.5	
AIRVIEW HOMESIT		107.01		LOT		1982		11.
143 N 66 FT OF L		127.91	5200	LOT		1982	741.	09
144 S 66 FT OF N ROAD ACRES	132 FT OF L				1.12		1012.	
145 S 66 FT OF L ROAD ACRES	1982	1393.40	ALSO FT OF	W 108	FT OF	LOT 25 AL	SOW1 FE96	08 FT
146 N66FTOFS ROAD ACRES 147 N66FTOFS	1982	437.38	ALSO	LOT 2	8	12 FT 0	FLOT	27
ROAD ACRES	1982	1154.26			DERS P		2 5078.	
ROAD ACRES	1982	208.98	FT OF		26 ALS	0 E 96 FT		
ROAD ACRES	154 FT OFL				DERS	PARK 198	485.	78
ROAD ACRES	8 80 FT OF			E BUIL	63 DERS I			-
ROAD ACRES 152 N 77 FT OF S ROAD ACRES	1982 5 1/2 OF LC 1982			LOT	64 PLAT	198	2 771	22
153 E 70 FT OF W	253 FT OF		1.1.1.1.1.1.1	LOT		198	2 660	.46
SEC 22 0.60 A. 154 PART OF LO	1982 T 2 COM 2	25.12 FT		ERE'S		198	2 1204	.73
ALONG W LOT LI	LONG W L	OT LINE		LOT	56 PLAT	198	2 852	.98
25.12 FT TO NW C	195 FT TO	NE COR	SUN		ARK	198	2 960	.03
0F SD LOT TH S A 30.13 FT TH WLY X N 125 FT & EX W	194.7 FT	TO BEG	SUN	LOT GLOP	ARK	198	2 846	.71
ER SSESSOR'S PLAT			SUN	GLOP/	ARK	198	2 1008	.48
LAT		847.22	SUN	GLOP/	ARK	198 LOTS 26		
155 LOT 52 ARKWOOD PLAT		1000 75	7 FT SUN	OF LO	T 26 ARK	198	2 601	.29
156 LOT 96 ALS	O N 1/2 OF	1283.79 LOT 97 559.66	OFL	OT 65		F LOT 64	& E 29	FT
157 LOT 95 EX V	V 25 FT AL		mo u	LOT	1000	E PARK 198	2 32	.03
REEN PARK PLAT	N 70 FT ALS	SO THAT	SUN 5214	GLOP/	ARK	198	2 920	.98
COM AT INT OF C	CREST ST I	DESCAS	SUN 5215	GLOP	62	198	2 796	.58
TRAIGHT LINE T	O INT OF	SD CL &	SOU	TH GA	RDEN	PARK 198	2 288	.05
LY LINE OF LOT 1 LONG SD CL TO INE OF LOT 117	A PT 70 FT	SOFN	SOU	LOT TH GA	63 RDEN		0 074	50
NITH SD N LINE T	O ELY LIN	E OF SD	5217	LOT		198 HTES PLA	1.148	.50
NLY LINE OF HOL	O BEG		5218	LOT	149	198	2 751	.66
BREEN PARK PLA	1982	698.41				SITES PL/	12 19	9.53
ACATED PORTIC	IN OF TRO	JAN DR	80		79 ALS	SO W 32.9	FIOF	UT
DESC AS - GOM A				- GA	- WEN		12 807	7.01

SOUTH GARDEN PARK 1982 807.01 5220 S 1/2 OF LOTS 166 & 167 EX W 7 FT OF LOT 166

5116 LOT 6 PRAIRIE PARKWAY 1982 195.26 5117 PART LOT 26 COM AT NE COR THEREOF TH S 0D 10M E 205.80 FT ALONG E LINE OF SD LOT TH SWLY 38.04 FT ALONG A 30.0 FT RAD CURVE TO LT /LONG CHORD BEARS S S3D

5240 LOT 361 HOME ACRES NO 5241 LOT 338 HOME ACRES NO 5242 LOT 518 HOMEACRESNO 5243 LOT 10 ELWELL PLAT 5244 THAT PAR LYING S OF A LIP N OF & PAR WIT ALSO THAT PAR E OF THE EXT O HOME ACRES N 5245 LOT 472 HOME ACRES NO 5248 LOT 414 HOME ACRES NO 5247 LOTS 349 HOME ACRES NO 5248 LOTS 30 3 ELWELL PLAT A T OF S 614.25 F SEC 25 249 LOT 51 ELWELL PLAT 250 LOT 44 HOLLYWOOD P/ 5251 LOT 61 HOLLYWOOD PA 5252 LOT 64 HOLLYWOOD PA 253 LOT 12 **BOSMA AND STE** 5254 LOT 73

HOLLYWOODPA 5255 LOT 2 EX HOLLYWOOD PA 5256 LOT 109 HOLLYWOOD P/ 5257 LOT 160 HOLLYWOODP 258 E 330 FT T OF SE 1/4 SEC25 0.96 259 LOT 130 OAKLAWN PLAT 5260 LOT 133 OAKLAWN PLAT 5261 LOT 18 OAKLAWN PLAT 5262 LOT 24 OAKLAWN PLAT 5263 S 100 FT PART OF SW SEC 25 0.64

OAKLAWN PLAT 5264 S 355 FT FT OF E 495 FT SEC 26 TO 5265 THAT PA 165 FT OF E 11 1/4 EX S 50 F OF SLINE OF R

SEC 26 1.8 5266 S 605 FT FT OF E 660 FT SEC 26 TEM

5267 LOT 5 JELSEMA PLAT 5268 LOT 3 WYOMING INDU 5269 PART NE OF LOT 15 OF ALONG N LINE OF SD PLAT SD PLAT TO S USTRIAL

LONG SD EXT

PLAT TO E 1/81

INE TO E&W

E&W 1/4 LINE SW COR OF SD W LINE OF SD OBEG SEC 26 T6 5270 PART NE LOT 39 JELSEM SE COR SD LO OT THE TON TH S TO SW C W LINE OF JE LINE LOT 5 S 105.11 FT ALC 5 TH S PAR E WYOMING INF SEC 26

LONG SD N I BEG TH N 210 5271 LOT 9 JELSEMA PLAT 5272 LOT 10 JELSEMA PLAT 5273 PARTL DUSTRIAL **ELSEMA PLA**

Sale No. Descript or Parce Sec. or I Acres Vecres

CITY OF W

COR OF SD LOT

FROM NE COR O

ALSO E 1/2 OF

PORTION OF ALL

THAT PART (

ALSO LOT 187 EX

ALLEY ADJ ON T

POPULAR HOMES

5222 LOT 97 SOUTH GARDEN I

5223 PART NW

4D 16M E ALONO

NW COR OF SEC

FT TH S 4D 16M

44M W 293.0 FT

5224 LOT 611

5225 LOT 81

OSTER PLAT

OSTER PLAT

27 LOT 38

STERPLAT

HOME ACRES NO

HOME ACRES NO.

5228 LOT 603

5229 LOT 592

5230 LOT 641

HOME ACRES NO

5231 LOTS 104 8

FOSTERPLAT

5232 LOT 638

ALONG E LOT L

SD LOT TH W TO

H S ALONG W L

HOME ACRES NO

5233 LOT 13

FOSTERPLAT

5234 LOT 21

FOSTERPLAT

5235 LOT 695

HOMEACRESNO

5236 LOTS 658

HOMEACRESNO

HOMEACRESNO

5238 LOT 426

HOME ACRES NO

HOME ACRES NO

5239 LOT 400

5237 LOT 427

BEG ALSO LO

HOME ACRES NO

226 LOTS 45 &

FT ALONG W SEC

SEC 25 1.28

No		and the second
Totals of Taxes, Interest and Charges Due In Said Years Dollare Cents	Sale No. Description or Parcel Sec. or Bit, Acres Totals of Taxes, interest and Charges Due in Sald Years Dollars Cents Dollars Cents	on perceiption of the second s
TYONING	CITY OF WYOMING	CITY OF WYOMING TOWN 6 NORTH RANGE 12 WEST
RANGE 12 WEST	EXT TH N 2D 35M W 360.0 FT TH N 87D	SEC 36 4.31 A. 1982 1730.95
SD LOT EX E 17 FT HAT PART OF VAC EY ADJ ON THE W	25M E TO BEG 1982 23141.34	5317 N 1/2 OF LOT 144 ALSO S 1/2 OF LOT 145 LAMAR EXTENSION PLAT
E 17 FT ALSO E 1/2 VAC PORTION OF E W	5274 LOT 11 EX COM 95 FT N ALONG E LOT LINE FROM SE COR OF SD LOT TH S ALONG E LINE OF SD LOT 95 FT	1982 560.94 5318 S 1/2 OF LOT 144 LAMAR EXTENSION PLAT
TES PLAT 1982 3169.41	TO SE COR OF SD LOT TH W ALONG S LINE OF SD LOT 164.89 FT TO SW	1982 339.45 5319 N 1/2 OF LOT 143
ARK 1982 886.13	COR OF SD LOT TH N ALONG W LOT LINE 101 FT TH ELY 185 FT TO BEG JELSEMA PLAT 1982 17.48	LAMAR EXTENSION PLAT 1982 350.47 5320 LOT 121
/4 COM 760.0 FT S W SEC LINE FROM H N 85D 44M E 293.0	5275 W 230 FT OF S 200 FT OF SW 1/4 SW 1/4 SEC 26 1.06 A. 1982 249.75	LAMAR EXTENSION PLAT 1982 529.82 5321 LOT 100
190.0 FT TH S 85D I N 4D 16M W 190.0 LINE TO BEG	5276 W 175 FT OF N 1/2 SW 1/4 SW 1/4 EX S 235 FT & EX N 359 FT	LAMAR EXTENSION PLAT 1982 1164.74 5322 S 1/2 OF LOT 76
. 1982 4262.66	SEC 26 0.20 A. 1982 181.25 5277 LOT 84 JAMESTOWN SOUTH NO.3	LAMAR EXTENSION PLAT 1982 182.49
1 1982 962.06 1982 360.79	1982 420.97 5278 LOT 83 JAMESTOWN SOUTH NO.3	5323 N 64 FT OF LOT 77 LAMAR EXTENSION PLAT 1982 100.92
46 1982 1675.38	1982 420.97 5279 LOT 78 JAMESTOWN SOUTH NO.3	5324 LOT 77 EX N 64 FT LAMAR EXTENSION PLAT 1982 93.92
1982 337.35 1 1982 859.59	1982 420.97 5280 LOT 70	5325 N 1/2 OF LOT 28 LAMAR EXTENSION PLAT 1982 199.89
1 1982 1005.09	JAMESTOWN SOUTH NO.3 1982 420.97 5281 LOT 46	5326 N 1/2 OF LOT 23 LAMAR EXTENSION PLAT
1 1982 799.87 105	JAMESTOWN SOUTH 1982 393.59 5282 LOT 45 ALSO W 10 FT OF LOT 44 JAMESTOWN SOUTH 1982 393.59	1982 232.72 5327 LOT 26 EX E 80 FT LAMAR EXTENSION PLAT
1982 1624.78 EX COM 14 FT S NE FROM NE COR	5283 PART OF NW 1/4 COM ON W SEC LINE 307.7 FT N OF W 1/4 COR TH	1982 1184.83 5328 LOT 13 EX E 33 FT LAMAR EXTENSION PLAT
FT TO NE COR OF NW COR OF SD LOT	S ALONG W SEC LINE 142.70 FT TH S 86D 49M 37S E 434.55 FT TH N PAR WITH W SEC LINE 155.8 FT TH N 86D	1982 1526.57 5329 PART OF SE 1/4 COM 544.5 FT S OF E 1/4 COR TH N 214.5 FT TH W
T LINE 11 FT TH ELY T 639 1 1982 208.15	49M 37S W 201.2 FT TH W 233 FT TO BEG SEC 27 1.48 A. 1982 1013.18	869.2 FT TH S 214.5 FT TO A PT 872.12 FT W OF BEG TH E TO BEG ALSO E
1982 766.64	5284 N 750 FT OF W 2/3 N 3/4 W 1/2 NE 1/4 EX N 180 FT OF W 290 FT & EX S 195 FT OF N 375 FT OF W 220 FT &	595 FT OF S 50 FT OF N 330 FT OF NE 1/4 SE 1/4 SEC 36 4.98 A. 1982 2128.89
1982 1158.29 1 1982 719.38	EX W 20 FT OF REMAINDER SEC 27 12.82 A. 1982 3696.42	5330 N 30 FT OF THAT PART OF NE 1/4 SE 1/4 DESC AS - COM 990 FT S OF E 1/4 COR TH N 445.5 FT TH W
1 1982 719.38 659 1 1982 1071.97	5285 N 1/4 SE 1/4 EX CHATEAU ES- TATES NO.4 5 & 6 SEC27 26.89 A. 1982 2749.83	872.12 FT TH S 445.5 FT TO A PT 878.2 FT W OF BEG TH E TO BEG SEC 36 0.60 A. 1982 100.95
1 1982 366.69 W 9 FT OF LOT 399	5286 PART SE 1/4 COM AT SE COR OF W 688 FT OF SE 1/4 SD PT BEING 1925.06 FT N 87D 11M 14S W ALONG	CITY OF WYOMING TOWN 6 NORTH RANGE 11 WEST
1 1982 385.82 1 1982 554.79	S SEC LINE FROM SE COR OF SEC TH N 00D 28M 27S W ALONG E LINE OF	5331 LOT 16 BLK 3 PENNELL PARK 1982 144.67
1 1982 726.85	W 688 FT OF SE 1/4 1678.07 FT TO BEG OF THIS DESC - TH N 46D 05M 30S E 314.51 FT TO A PT 100 FT S FROM N	5332 LOT 21 BLK 4 PENNELL PARK 1982 923.45 5333 LOT 15 BLK 10
CE 17 FT 1 1982 945.90	LINE OF S 1/2 N 1/2 SE 1/4 TH S 87D 20M 26S E 1715.0 FT TO E SEC LINE TH N 00D 05M 36S E ALONG E SEC	PENNELL PARK 1982 980.55 5334 LOT 41 BLK 10
1 1982 1084.82 1982 209.14	LINE 100 FT TO N LINE OF S 1/2 N 1/2 SE 1/4 TH N 87D 20M 26S W ALONG	PENNELL PARK 1982 1224.52 5335 LOT 30 BLK 10 PENNELL PARK 1982 15.62
FOF LOTS 500 & 501 NE WHICH IS 106 FT	SD N LINE TO E LINE OF CHATEAU ESTATES NO.5 TH SLY ALONG E LINE OF SD PLAT TO SE COR OF LOT 202	5336 LOT 17 BLK 5 PENNELL PARK 1982 1234.30 5337 LOTS 32 & 33 BLK 11
S LINE OF LOT 501 OF LOT 502 LYING WALTON AVE	OF SD PLAT TH E ALONG N LINES OF LOTS 192 & 193 OF SD PLAT TO A LINE BEARING S 00D 28M 27S E FROM BEG	PENNELL PARK 1982 1697.38 5338 LOTS 9 & 10 ALSO S 1/2 OF THAT PART OF VACATED PORTION
1 1982 594.10 .1 1982 1045.45	TH N 00D 28M 27S W TO BEG SEC 27 9.09A. 1982 1071.71 5287 LOT 192	OF ALLEY ADJ LOTS 9 & 10 ON THE N PENNELL FAIR GROUND ADD
1 1982 888.13 8 350 EX E 17 FT	CHATEAU ESTATES NO.5 1982 4270.45	1982 1120.13 5339 S 230 FT OF E 45 FT OF W 1134.4 FT OF NE 1/4
.1 1982 1669.35 1 & 32	5288 LOT 39 WYOMING WOODS 1982 33.51 5289 LOT 17	SEC 18 0.24 A. 1982 543.52 5340 E 50 FT OF W 219 FT OF S 175 FT OF SE 1/4 NE 1/4
SO E 166 FT OF N 92 T OF NE 1/4 1982 5439.38	WYOMING HIGHLANDS 1982 2207.10 5290 PART SE 1/4 SW 1/4 COM 718.59	SEC 18 0.20 A. 1982 1304.06 5341 LOT 30
1982 127.70	FT N 0D 00M ALONG W 1/8 LINE FROM S SEC LINE TH S 87D 56M E 980.10 FT TH N 0D 00M 600.0 FT TO S 1/8 LINE	CLEMENTS BOULEVARD ADD. 1982 304.58 5342 LOT 53
RK 1982 1172.77	TH ELY ALONG S 1/8 LINE TO N&S 1/4 LINE TH S ALONG N&S 1/4 LINE TO S	CLEMENTS BOULEVARD ADD. 1982 885.41 5343 LOT 107 & THAT PART OF LOT
RK 1982 265.18 RK 1982 642.56	LINE OF N 1120 FT OF SE 1/4 SW 1/4 TH W PAR WITH S 1/8 LINE TO E LINE OF W 845 FT OF SE 1/4 SW 1/4 TH N	106 COM AT SW COR OF SD LOT TH E TO SE COR OF SD LOT TH N 4.98 FT TH SWLY TO BEG EX W 17 FT
RK PLAT 1982 1164.90	PAR WITH W 1/8 LINE 400 FT TO N LINE OF S 400 FT OF N 1120 FT OF SE 1/4 SW 1/4 TH W PAR WITH S 1/8 LINE 845	CLEMENTS BOULEVARD ADD. 1982 513.95
RK 1982 833.03	FT TO W 1/8 LINE TH N TO BEG SEC 31 13.29 A. 1982 812.55 5291 \$ 205.09 FT OF N 1120 FT OF W	5344 LOT 108 EX W 17 FT CLEMENTS BOULEVARD ADD. 1982 925.55
E 17 FT RK 1982 959.24	586.08 FT OF SE 1/4 SW 1/4 ALSO SE 1/4 SW 1/4 EX N 1120 FT	5345 LOT 102 CLEMENTS BOULEVARD ADD. 1982 1001.67
RK 1982 887.26 E 29 FT OF LOT 130 RK 1982 1540.98	SEC 31 8.21 A. 1982 752.40 5292 S 165 FT OF N 365 FT OF W 275 FT OF SW 1/4 SW 1/4	5346 LOT 10 VAN HOUTEN'S SUPERVISOR PLAT 1982 752.19
FS 127 FT OF N 662.5	SEC 32 1.04 A. 1982 108.69 5293 S 1/2 SW 1/4 EX N 365 FT OF W 275 FT	5347 LOT 22 WALNUT ACRES 1982 595.93
1982 360.42	SEC 32 77.70 A. 1982 7948.58 5294 LOT 14 PLEASANT VALLEY FARMS	5349 LOT 12
1982 84.43	1982 411.27 5295 LOT 15	KENT INDUSTRIAL CENTER 1982 9601.28 5350 LOT 8 ALSO W 1/2 OF LOT 7
1982 786.61 1982 753.38	PLEASANT VALLEY FARMS 1982 411.27 5296 LOT 21	LIBERTY ADD. 1982 462.42 5351 LOT 42
OF N 617 FT OF THAT SE 1/4 LYING E OF	PLEASANT VALLEY FARMS 1982 411.27 5297 LOT 27	5352 LOT 46 LIBERTY ADD. 1982 1263.57
A. 1982 1071.97 DF N 655 FT OF W 165	PLEASANT VALLEY FARMS 1982 411.27	5353 LOT 47 LIBERTY ADD. 1982 1157.34 5354 LOT 48
OF NW 1/4 NW 1/4 N R12W 1.34 A. 1982 7165.12	5298 SW 1/4 NE 1/4 EX COM 1532.15 FT W ALONG E&W 1/4 LINE FROM E 1/4 COR TH W ALONG E&W 1/4 LINE	LIBERTY ADD. 1982 2072.49 5355 LOT 13 ALSO THAT PART OF LOT 14 COM AT NE COR OF LOT 14 TH
AT OF N 555 FT OF W 55 FT OF NW 1/4 NW OF W 80 FT LYING S	120.0 FT TH N 203.0 FT TH E 120.0 FT TH S 203.0 FT TO BEG SEC 33 39.44 A. 1982 1788.99	S 2 FT TH SWLY TO A PT 10 FT S OF NW COR OF SD LOT TH N 10 FT TH E
ELOCATED 44TH ST 7 A. 1982	5299 E 5 A. OF N 1/2 NE 1/4 NE 1/4 EX N 200 FT & EX S 150 FT OF N 350 FT OF W 103 FT ALSO S 212.75 FT OF	KEYES BUCK PLAT 1982 871.41 5356 LOT 17
12607.78 OF N 655 FT OF W 165 OF NW 1/4 NW 1/4	FOL DESC - NE 1/4 NE 1/4 NE 1/4 EX W 130.46 FT & EX E 5 A.	KEYESBUCKPLAT 1982 847.33 5357 LOT 23 KEYESBUCKPLAT 1982 910.78
N R12W 2.29 A. 1982 7171.76	SEC 33 4.28 A. 1982 648.12 5300 N 5/8 W 1/2 SE 1/4 EX E 20 5/8 A. SEC 33 29.38 A. 1982 1875.96	5358 LOT 14 BLK 1 SOUTHLAWN PARK 1982 988.06
1982 846.32	FOR E LO DE MA EV N DATE ET OF	GODWIN HEIGHTS ADDITION 1982 1136.66
ISTRIAL SQUARE 1982 9999.31 1/4 COM AT NW COR	SEC 33 127.62 A. 1982 4965.78 5302 E 1/2 OF FOL DESC - N 70 A. OF	1982 1088.39
JELSEMA PLAT TH E OF SD LOT TO W LINE I N ALONG W LINE OF	NW 1/4 EX W 2342.5 FT SEC 34 3.58 A. 1982 1106.20	5361 LOTS 15 & 16 EX N 15 FT OF
LINE OF WYOMING IN- UARE EXT E TH W	FT E ALONG N SEC LINE FROM NW COR OF SEC TH E ALONG N SEC LINE	5362 LOTS 24 & 25 NIXON PLAT 1982 1012.29
LINE & S LINE OF SD INE TH S ALONG E 1/8 1/4 LINE TH E ALONG	FT TH W PAR WITH N SEC LINE 90 FT TH N 272.25 FT TO BEG	SOUTH LAWN PARK 1982 105.18 5364 LOT 8 BLK 14
O A PT 25 FT W FROM LOT 15 TH N PAR WITH LOT 200 FT TH E 25 FT	5304 PART NE 1/4 COM 749.6 FT W	SOUTH LAWN PARK 1982 523.86 5365 LOTS 21 & 22 BLK 2
IN R12W 5.76 A. 1982	FT TH N OD 45M W 200 FT TH E PAR WITH N 1/8 LINE 53.5 FT TH SLY TO	5366 LOT 23 BLK 2
19059.32 1/4 COM AT SW COR	5305 LOTS 96 & 97	LOT 4 BLK 3 SOUTH LAWN PARK 1982 1970.73
IA PLAT NO.1 TH E TO T TH N TO NE COR SD N COR LOT 40 SD PLAT	0 LAMAR PLAT 1982 1246.22 0 5306 LOT 95 1 LAMAR PLAT 1982 661.71	5368 LOT 23 BLK 4 SOUTH LAWN PARK 1982 772.79 5369 LOT 24 BLK 4
OR SD LOT 40 TH E TO SEMA PLAT TH S TO S JELSEMA PLAT TH W	5307 LOT 93 & 94 LAMAR PLAT 1982 3557.92	SOUTHLAWN PARK 1982 195.05
IG EXT S LINE SD LOT	LAMAR PLAT 1982 1296.53 5309 LOT 89	5371 LOT 2 BLK 5 SOUTHLAWN PARK 1982 870.88
JSTRIAL SQUARE THW INE TO A PT S FROM FT TO BEG	5310 LOT 90 LAMAR PLAT 1982 615.63	SOUTH LAWN PARK 1982 620.54 5373 LOT 62 BLK 13
33 A. 1982 1085.25 1982 766.64	5 5311 LOT 63 LAMAR PLAT 1982 580.83	SOUTH LAWN PARK 1982 585.22
1982 766.64	LAMAR PLAT 1982 1550.09 5313 LOT 10 ALSO LOT 11 EX S 30 FT	5375 LOT 49 BLK 13 SOUTH LAWN PARK 1982 384.29
DT 10 OF WYOMING IN NARE & PART OF & PART OF NE 1/4 OF	5314 LOT 7	SOUTHLAWN PARK 1982 789.30

Sale No. Description or Parcel Sec. or Bit. Acres Parcel Sec. or Bit. Acres Parcel Delinquent Delinquent	Sala No. Sala No. Description or Parcel Sec. or Bik. Acrea Years for Which Delinquent	Totals of Taxes, Interest and Charges Due in Said Years Dollars Cents	Sale No. Description or Parcel Sec. or Bik. Acres Years for Which Delinquent	Totals of Taxes, interest and Charges Due in Said Years Dollars Cents
--	---	---	---	---

CITY OF WYOMING TOWN 6 NORTH RANGE 11 WEST

FROM NE COR THEREOF TH WLY LONG CL OF VAC HIMES ST /66 FT TO E LINE OF KENT INDUS TRIAL CENTER NO.2 TH S ALONG SD LINE 143.52 FT TH ELY TO A PT ON LINE OF LOT 35 WHICH IS 10.3 FT S FROM NE COR SD LOT 35 TH N 133.0

FT TO BEG **ALLEN FARM** 1982 2135.07 5381 PART LOTS 8 9 10 13 14 & 15 COM AT SW COR OF SD LOT 13 TH S 89D 40M E 313.5 FT ALONG S LINE LOT 3 TH N 2D 58M W 66.68 FT ALONG E INE LOT 13 TH S 89D 33M E 27.17 FT TH N 2D 49M W 166.46 FT TH S 89D 33M E 14.5 FT TH N 0D 27M E 167.50 T TO N LINE OF LOT 8 TH 90D W 227.25 FT ALONG N LINE OF LOTS 8 & TO A PT WHICH IS 90D E 138.95 FT FROM NW COR OF LOT 15 TH'S 1D 2M E 123.0 FT TH S 84D 04M W 135.0 T TO A PT ON W LINE LOT 14 WHICH S S 3D 08M E 137.10 FT FROM NW COR LOT 15 TH S 3D 08M E 261.12 FT

1982

10514 75

ALLEN FARM

		10514.75	
5382 LOT 23 BLK 6			
SOUTHLAWNPARK	1982	1012.29	
5383 LOT 43 BLK 6	1006	1016.60	
SOUTHLAWNPARK	1982	384.29	
5384 LOT 38 BLK 6	TODA	304.60	
SOUTHLAWNPARK	1982	361.47	
5385 LOTS 34 & 35 B		391.41	
SOUTHLAWNPARK	1982	891.76	
5386 LOTS 45 & 46 B		001.70	
SOUTHLAWN PARK	1982	764.88	
5387 LOT 14	1906	104.00	
	1082	1074.94	
5388 LOT 52 BLK 10	1305	10/4.34	
SOUTHLAWN PARK	1002	492.11	
5389 LOTS 33 & 34 B	1902	492.11	
SOUTHLAWN PARK		724.58	
5390 LOT 528 W 1/20	ISOL	724.30	
SOUTHLAWNPARK		723.43	
5391 LOT 1 & W 1/2			
SOUTHLAWNPARK	1982	1268.86	
5392 LOT 24 BLK 8			
SOUTHLAWNPARK			
5393 S 100 FT OF N	199 -1 0	OF LOTS	
32 & 33	dana.		
GARDEN FARM ADD.	1982	474.09	
5394 W 1/2 OF LOT 4			
GARDEN FARM ADD.		330.96	
5395 W 180 FT OF L			
N 6 FT OF W 180 FT C			
GARDEN FARM ADD.	1982	179.71	
5396 E 1/2 OF LOT 4			
GARDEN FARM ADD.	1982	693.05	
5397 S 100 FT OF LC)T 32		
GARDEN FARM ADD	1982	1253.32	
5398 LOT 50			
GARDEN FARM ADD.	1982	1664.63	
5399 LOT 48			
GARDEN FARM ADD.	1982	1097.76	
5400 LOT 47			
GARDEN FARM ADD.	1982	1388.52	
5401 LOT 66 EX E 17	0 FT		
KENT INDUSTRIAL CE	NTER N	10.2	
		282.79	
THE CARD AND AND AND	-		

VILLAGE OF CALEDONIA OWN 5 NORTH RANGE 10 WEST

/4 COM 606.41 FT 9D 48M W ALONG N SEC LINE FROM E COR OF SEC TH S 0D 00M 914.25 TH S 89D 48M W TO SHORE OF EM-ONS LAKE TH NLY & WLY ALONG IORE OF SD LAKE TO E 1/8 LINE TH ALONG E 1/8 LINE TO N SEC LINE BEG ALSO COM AT N 1/4 COP ALONG N&S 1/4 LINE 595 FT TH 80D 25M E 882 FT TO SHORE OF MONS LAKE TH NELY ALONG ORE OF SD LAKE TO E 1/8 LINE TH ALONG E 1/8 LINE TO N SEC LINE SEC 29 32.05 A.

5403 LOT 4 BLK 3 VILLAGE OF CALEDONIA 1982 836.39

5404 LOT 3 BLK 3 VILLAGE OF CALEDONIA 836.39

1982 1 5405 N 81 FT OF LOT 2 BLK 3 **/ILLAGE OF CALEDONIA**

5406 LOT 4 EX W 192 FT BLK 1 ILLAGE OF CALEDONIA 5407 W 54 FT OF LOT 7 ALSO S 12

FT OF W 32 FT OF LOT 6 BLK 5 ILLAGE OF CALEDONIA 982 3089.8

LOTS 6 & 7 EX E 22 2/3 FT & EX W 80 FT ALSO E 30 FT OF W 80 FT OF 38 FT OF LOT 6 BLK 5 **ILLAGE OF CALEDONIA**

1982 2012.52 5409 LOTS 3 & 4 EX S 58 FT OF LOT VILLAGE OF CALEDONIA

1982 1308.96 5410 LOT 3 EX N 56 FT OF E 25 FT ALSO N 16 FT OF LOT 4 EX E 48 FT BLK B VILLAGE OF CALEDONIA

411 PART SE 1/4 SE 1/4 COM 170 F OF NE COR THEREOF TH S 330 F H N 66D W ALONG CL OF A SE W DITCH TO JUNCTION WITH CL OF S TO N DITCH TH NLY ALONG CL O D S TO N DITCH TO A PT ON SD C HICH IS 170 FT S OF S 1/8 LINE IEAS PAR WITH E SEC LINE THE PAR VITH S 1/8 LINE TO BEG

C29 1.90 A. 1982 1934.5 VILLAGE OF CASNOVIA TOWN 10 NORTH RANGE 12 WEST T S 1/2 SW 1/4 LYING N OF THE EXT INE OF GRAND ST & SLY OF PM RR

SEC 19 0.90 A. 1982 769.08 413 PART SW 1/4 COM 578 FT E OF E COR OF LOT 10 KIES ADD TH N TO M RR R/W TH SELY ALONG SD R/W INT WITH N LINE OF GRAND ST T

1982 1078.40 5414 LOT 48 & S 5 FT OF LOT 47 KIES ADDITION 1982 986.10 5415 W 62 FT OF E 95 FT OF LOT 27 & W 62 FT OF E 95 FT OF LOT 26

ILLAGE OF CASNOVIA 1982 879.93 416 LOTS 10 11 12 & 13

SW 1/4 COM AT INT OF E INE EAST ST & WLY LINE PM RR R/W 1 S 314 FT TH E 135 FT TH S 275 FT H W 25 FT TH S 25 FT TH W 110 FT H S 80 FT TO S LINE OF SEC TH I FT TO SD R/W TH NWLY ALONG D R/W TO BEG 1982 SEC19 4.50 A. 5418 LOT 1 EX E 35 FT

ILLAGE OF CASNOVIA 1982 VILLAGE OF KENT CITY

WN 10 NORTH RANGE 12 WEST LOTS 11 & 12 ALSO S 15 FT OF OT 13 ALSO E 1/2 OF LOTS 25 & 26 LSOS15FTOFE1/20FLOT24BLK4 LARKE'S ADDITION 1982 1003.92 H BROTT'S ADDITION

982 1030.68 1982 815.95
 5422
 E 82.5 FT OF W 502.5 FT OF N
 5465
 S 132 FT OF W 72 FT OF LOT 4

 412.5 FT OF NE 1/4 ALSO E 75 FT OF
 BLK 1
 VILLAGE OF SPARTA

 YILLAGE OF SPARTA
 1982 2137.90

VILLAGE OF KENT CITY **TOWN 10 NORTH RANGE 12 WEST**

5423 LOT 5 & N 1/4 OF LOT 4 THOMPSON'S ADDITION 1982 716.02 5424 LOT 12 EX N 33 FT

VILLAGE OF KENT CITY 5425 PART SE 1/4 NE 1/4 COM AT NW COR THEREOF TH E 987.1 FT ALONG 1/8 LINE TO W LINE OF KENT CIT PLAT SD PT BEING 330 FT W FROM E SEC LINE TH S ALONG W LINE OF SD PLAT 966.5 FT TH E PAR WITH S LINE OF SD PLAT TO A PT 75 FT W FROM E SECLINE TH'S PAR WITH E SECLINE O NLY LINE OF STL M37 RELOCATED

TH NWLY ALONG SD NLY LINE TO E 1/8 LINE TH N TO BEG SEC 32 T10N R12W 16.88 A. ALSO N 88 FT OF LOT 4 SEC 32 ALSO LOT 5 SEC 32

VILLAGE OF KENT CITY 5426 LOT 45 EX W 50 FT 741.35 VILLAGE OF KENT CITY

5427 PT LOT 26 COM AT A PT 80.5 FT S OF NW COR OF PLATTED LOT 26 SD PT BEING THE INTERS OF W LINE SD OT & S LINE STL M37 TH SELY ALONG SD HWY 130 FT TH S 150 FT TH NWLY PAR SD HWY 130 FT TO W LINE SD LOT TH N 150 FT TO BEG VILLAGE OF KENT CITY

1982 1893.70

VILLAGE OF SAND LAKE TOWN 10 NORTH RANGE 10 WEST 5428 LOTS 3 TO 9 INCL BLK 2

1982 1093.09 E WARES ADD 5429 LOT 12 BLK 2 1982 580.58 E WARES ADD 5430 LOT 1 BLK 1 1982 882.54 E WARES ADD

5431 COM AT SW COR OF NW 1/4 NWFRL 1/4 TH E 1700 FT M/L TO CL OF HWY TH NWLY ALONG CL TO S LINE OF E WARES ADD TO VILLAGE OF SAND LAKE TH W TO A PT 445.5 FT E OF W SEC LINE TH S 198 FT TH W TO W SECLINE TH S 360 FT TO BEG SEC 4 13.00 A. 1982 380.75 5432 LOTS 10 11 & 12 BLK 5 ALSO W

5433 LOTS 13 & 14 EX E 66 FT OF LOT 13 BLK 23 VILLAGE OF SAND LAKE

1982 1027.74 5434 LOTS 2 TO 11 INCL BLK 24 STONE AND SEELEYS ADD

1982 555.22 5435 LOT 17 BLK 23 VILLAGE OF SAND LAKE 1982 518.87 5436 LOT 3 EX E 20 FT OF N 1/2 ALSO LOT 4 ALSO LOT 5 EX W 45 FT BLK 25

STONE & SEELEYS ADD 1982 911.41 5437 LOTS 5 & 6 EX W 45 FT OF LOT

VILLAGE OF SAND LAKE 1982 853.26

VILLAGE OF SAND LAKE 403.71 1982 5439 S 1/2 OF LOTS 1 & 2 BLK 25 STONE & SEELEYS ADD

1982 664,18 5440 LOTS 2 & 3 BLK 16 VILLAGE OF SAND LAKE 1982 528.52

5441 LOT 8 BLK 16 VILLAGE OF SAND LAKE 1982 613.70 5442 LOT 1 BLK 8

VILLAGE OF SAND LAKE 796.10 5443 LOT 12 BLK 8

VILLAGE OF SAND LAKE 1982 1478.35 5444 LOT 13 EX W 45 FT BLK 8 ALSO LOT 14 BLK 8 ALSO LOT 15 EX E 25 FT

VILLAGE OF SAND LAKE 1982 3978.44 5445 LOTS 4 & 5 EX E 26.2 FT OF LOT 4 BLK 13 ALSO EX HWY US131

VILLAGE OF SAND LAKE 1982 1637.03 5446 N 200 FT OF S 660 FT OF THAT PART OF SW 1/4 NE 1/4 LYING E OF

SEC 5 1.08 A. 1982 569.76 5447 S 165 FT OF N 330 FT OF E 264 FT OF SE 1/4 NE 1/4 SEC 5 1.00 A. 1982 606.09 5448 S 165 FT OF N 495 FT OF E 264

FT OF SE 1/4 NE 1/4 1982 790.78 SEC5 1.00 A. VILLAGE OF SPARTA

IOWN 3 NUNITI NA	NUE 12	MESI
5449 PT SW 1/4 COI	M 546 F	T W OF
NW COR OF UNION 8	MARK	STS TH
W 50 FT TH N 113.27	FT TO	RR R/W
TH ELY ALONG SD RA	N 50.68	FT TH S
106.08 FT TO BEG		
SEC14 0.11A.	1982	1200.78
5450 LOT 38		
ISRAEL SMITHS ADD	1982	1151.47
5451 LOT 41		

5452 LOT 39
ISRAEL SMITHS ADD 1982 402.38
5453 W 25 FT OF LOT 22 & E 25 FT
OF LOT 24
ISRAEL SMITHS ADD 1982 1088.04
5454 LOT 5 LESS E 1 1/2 RDS BLK 4
VILLAGE OF SPARTA 1982 1088.04
5455 LOT 25 & E 1/2 OF LOT 24
BLASS ADDITION 1982 890.77
5456 LOT 23
BLASS ADDITION 1982 129.98
5457 LOT 5 ALSO LOT 6 EX E 60 FT

ISFAEL SMITHS ADD 1982 851.52

CLIFFORD & SAURS ADD 1982 890.77 CLIFFORD & SAURS ADD

5459 W 42 1/2 FT OF LOT 5 & E 20 FT OF LOTS 6 8 9 & 10 SRAEL SMITHS 2ND ADD

1982 989.40 5460 LOT 8 EX E 20 FT ISRAEL SMITH'S 2ND ADD

5461 LOT 9 EX E 20 FT SRAEL SMITH'S 2ND ADD 29 ALSO THAT PT LOT 34

THAT PT OF GROVE ST AS PLATTED COM AT SW COR LOT 29 TH W 33 F TO SLY LINE GROVE ST AS OC CUPIED TH SELY ALONG SD ST LINE O A PT N OF NE COR LOT 29 TH S O SD NE COR TH W TO NW COR LOT 29 TH S TO BEG BLK 1 VILLAGE OF SPARTA

982 651.21 5463 W 70 FT OF LOT 25 BLK 1 VILLAGE OF SPARTA

1982 1419.20 OF LOT 1 ALSO THAT STATE ST AT NW COR OF SD LOT TH N 73 FT TH E 66.4 FT PAR WITH N LINE OF LOT 1 TH S 14D 28M E TO A 93.6 FT S OF NW COR OF LOT 33 TH S 38.4 FT TO NE COR OF LOT 1 TH W 198 FT TO BEG BLK VILLAGE OF SPARTA

OF NE 1/4 SEC 32 1.15 A. 1982 633.78 5466 S 132 FT OF E 27 FT OF LOT 4

VILLAGE OF SPARTA TOWN 9 NORTH RANGE 12 WEST

&S 132 FT OF W 46 FT OF LOT 5 BLK 1 VILLAGE OF SPARTA 1982 1539.00 5467 LOT 11 BLK 2

VILLAGE OF SPARTA 1982 587.78 5468 LOT 5 WILLIAM I OLMSTEDS SUB 1982 890.77 5469 LOT 26

CHENEY & STEBBINS ADD 1982 658.22 5470 E 115 FT OF W 298.5 FT OF S 390 FT OF SE 1/4

SEC 15 1.00 A. 1982 854.53 5471 E 115 FT OF W 413.5 FT OF N 171 FT OF S 390 FT OF SE 1/4 ALSO N 270 FT OF S 660 FT OF E 230 FT OF W 528 5 FT OF SE 1/4 528.5 FT OF SE 1/4

SEC 15 1.87 A. 1982 256.61 5472 PART SW 1/4 SE 1/4 COM 640 FT N & 225 FT E FROM S 1/4 COR TH E 35 FT TH S 6 FT TH E 38.5 FT TH S 124 FT TH W 248.5 FT TH N 120 FT TH E 175 FT TH N 10 FT TO BEG SEC 15 0.69 A. 1982 1239.54 5473 E 128 FT OF N 198 FT OF W 1/2

NW 1/4 NE 1/4 SEC22 0.58 A. 1982 1303.86 5474 LOT 4 IMPERIAL PARK ADDITION

1982 928.24 5475 LOT 13 & N 4 FT LOT 12 PAINE & ANDERSON'S ADD

5476 LOT 2 ALSO N 20 FT OF LOT 3 THOMAS ADDITION 1982 512.08 5477 LOT 2 HINMAN'S 2ND ADD 1982 1010.53

5478 E 60 FT OF W 270.47 FT OF THAT PT E 1/2 SW 1/4 NE 1/4 NE 1/4 LYING S OF S LINE OF SOUTH ST EX THAT PT LYING S OF PRODUCED N LINE OF AMELIA AVE & EX N 215 FT SEC 22 0.23 A. 1982 1151.47 5479 E 200 FT OF S 82.5 FT OF N 1090 FT OF NE 1/4 SEC22 0.38 A. 1982 1228.96

5480 LOT 22 EX W 17 FT ALSO W 33 FT OF LOT 23 SPARTA HEIGHTS HOME ADD

1981 1423.06 1982 1299.43 TOTAL

2722.49 5481 PART SW 1/4 COM AT CEN OF SEC TH W 15 FT TH S 140 FT TH E 15 FT TH N 140 FT TO BEG SEC 22 0.04 A NELSON SAUR ADDITION

1982 1616.49 5483 LOT 25 EX W 16 FT ALSO LOT 26 5483 LOT 25 EA W 101 NELSON SAUR ADDITION 1982 697.95

NELSON SAUR ADDITION 1982 1701.04 5485 LOT 26 NASH'S 2ND ADD

5484 LOT 29

NASH'S 2ND ADD 1982 1123.27 5486 LOT 27 ALSON 2 FT OF LOT 30 NASH'S 2ND ADD 5487 S 77.5 FT OF LOT 11 EX E 124 FT BLK 3 VILLAGE OF SPARTA

ATKINSON'S ADD 489 LOT 19 TKINSON'S ADD 1982 1102. LOT 13 SON'S ADD 1982 LOT 60 LESS W 33 FT TKINSON'S ADD 250.31 556.78 NASH'S 2ND ADD LAND COM 100 FT E OF SE COR F LOT 7 BLK 8 NASH'S FIRST ADD TH

100 FT E 50 FT S 100 FT W 50 FT TO SEC 23 0.11 A. 1982 517.32 LOT 5 BLK 16 ASH'S FIRST ADD 1982 566.65 5494 LOT7& ADJ 18 FT ON E BLK 11 NASH'S FIRST ADD NASH'S FIRST ADD 1982 792.12 5495 N 50 FT OF LOT 14 BLK 14

NASH'S FIRST ADD 1982 870.77 5496 LOT 47 JOHNSON & AVERILL'S ADD 1982 1313.51 5497 LOT 5 BLK 1

GARDNER'S ADD 1982 482.10 5498 E 181 FT OF S 180 FT OF N 743 FT OF S 1/2 NW 1/4 SEC 23 0.74 A. 1982 1172.59 5499 PART OF NW 1/4 COM AT NE COR OF S 1/2 NW 1/4 TH S 0D 00M ALONG N&S 1/4 LINE 563.0 FT TH N 8D 45M W PAR WITH N 1/8 LINE 521. TH N 0D 12M W 75.57 FT TO BE THIS DESC - TH S 0D 12M E 288 TH N 88D 45M W 21.70 FT TO E LI C&O BB B/W /60 FT WIDE/ TH NW 1.35 FT ALONG E LINE OF SD R/W ON A 2262.0 FT RAD CURVE 1 RT /LONG CHORD BEARS N 26D 37N V 131.28 FT/ TH N 0D 12M W 170.1 TH N 89D 48M E 80.10 FT TO BEC SEC 34 0.45 A. 1962 1553.08 5500 E 132 FT OF LOT 14 ALSO LOTS


15 TO 20 INCL C A JOHNSON'S SUBURBAN ADD 1982 1665.8

6501 LOT 41 C A JOHNSON'S SUBURBAN ADD 1982 605.51 5502 LOT 1 COUNTRY MEADOWS 1982 933.03

OUNTRY MEADOWS 1982 1539.00 504 E 100 FT OF W 660 FT OF S 330 FT OF SW 1/4 SEC 23 0.75 A. 1982 1482.62 **/ILLOW PARK ADDITION**

5506 PT SW 1/4 COM 100 FT N 0D 05M FROM NW COR OF LOT 1 OF SOUTH PARTA HEIGHTS TH N OD 05M W 100 FT TH S 89D 10M E 155 FT TH S 0 05M E 100 FT TH N 89D 10M W 155 FT

SEC 23 0.35 A. 1982 1517.01



A PUBLIC SERVICE MESSAGE FROM THE INTERNAL REVENUE SERVICE

Job-Related Studies May Be Deductible If Required by Job

vice says.

mandatory for continuance in one's ity. current employment status-for examto retain a teaching position. If not, the plies, laboratory fees, similar items, course must be helpful in maintaining and certain travel and transportation or improving skills which are required costs. Educational expenses other than in one's present employment-for in- travel and transportation are itemized stance, a television repairman taking a deductions and should be listed on course to keep up with the latest Schedule A (Form 1040) as miscellachanges

tional expenses are not deductible. Ex- income using Form 2106. penses for education that prepares one for a new trade or business-such as a tional expenses appears in the free IRS journalist studying law-may not be Publication 508, Educational Expenses, deducted, even if the education is re- available by using the mail order form quired or beneficial in the taxpayer's in the tax package or calling the IRS.

How to Avoid Most Common Errors On Form 1040

trouble spots with federal income tax forms, according to the Internal Revenue Service. These are areas where large numbers of taxpayers make incorrect entries and thereby slow the processing of tax forms.

These trouble spots fall into two broad categories: problems that recur each year, such as taxpayers selecting the incorrect figure from the tax tables; and problems that stem from changes in the tax laws and forms from one year to the next, such as the addition of a new line to a form or the shift of an existing line to a new position on the

Not surprisingly, the largest percentage of errors are made on Form 1040. the so-called long form. To assist filers of this form, IRS has compiled the following list of problem areas to dou-

Medical Deductions. This item is not entered on Form 1040, but on a related schedule. Because Schedule A was redesigned last year, this item will probably lead the list of last year's most common errors. Due to rule changes on medical deductions, IRS expects problems again this year. Be sure to check the limitation on medical expenses.

- Figure from Tax Table. Because of the number of pages and figures involved, this item is always high on the list of most common errors for all tax forms. Double check the figure from the tax table for your filing status and enter on line 38. Check the box for Tax Table.
- Unemployment Compensation. Due to changes in the tax law last year, this item moved into the list of most common errors. Doublecheck your figures on the worksheet in the tax instruction booklet (page 10), and make appropriate entries on lines 20a and 20b.
- . Child Care Credit. Read instructions carefully and double-check your computations on Form 2441, Credit for Child and Disabled Dependent Care Expenses. Enter the figure on line 41 and attach Form 2441 to your return.

Expenses for education relevant to a present employment. Similarly, the extaxpayer's current employment may be pense for study to help meet the minideductible, the Internal Revenue Ser- mum educational requirements for a current position is not an allowable To qualify, the expenses must meet deduction-for example, a full-time at least one of two specific guidelines. engineering student who has a part-Taking the course of study must be time job in a minor engineering capac-Educational expenses include ple, a teacher required to take a course amounts spent on tuition, books, sup-

neous deductions. Travel and transpor-However, the cost of other educa- tation are deducted as adjustments to

Additional information on educa-

e

Each year there are some predictable 5. Balance Due/Refund. This important item usually makes the list of most common errors. If your total tax (line 56) is larger than your total payments made (line 64), enter the difference on line 68, Amount You Owe. Follow the instructions for remitting payment. If the reverse is true, enter the difference on line 65, Overpaid. Enter on line 66, Refunded to You, the portion of the line 65 overpayment that you want refunded to

> 6. Earned Income Credit (EIC) Not Claimed. If you are a working parent and have at least one child living with you, and if your adjusted gross income (line 32) is less than \$10,000, you probably qualify. See page 16 of the instructions.

7. EIC Error or Not Qualified. Make sure you are qualified. Certain limitations must be met and you must have a dependent child living with you and you must have worked during the year. Follow the instructions carefully and enter on line 59.

8. Dividends. You must complete and attach Schedule B if you have \$400 or more in dividend income. Enter your total dividends on line 9a; your exclusion (up to \$100 for individual filers, up to \$200 for married filing jointly) on line 9b; and enter the difference (subtract line 9b from 9a) on line 9c.

9. Income Computation. This is an outgrowth of item 8, since the taxpayers who miscompute their dividend income will have an error on line 23, total income. Doublecheck these figures.

10. Income Averaging. Schedule G, Income Averaging, is one of the most complicated and intimidating forms for individual filers, due to the number of tax years covered on the form. You should have copies of your returns for the preceding three years in order to accurately complete this form. Read and follow instructions carefully and double-check all figures.

			SUI
	 News/Sports/Weather Livewire Livewire S:30 D [HBO] Coming Attractions Seccer: 1985 MISL All-Star Game from Cleveland, OH Newsmaker Sunday EVENING 6:00 D 3 D 6 0 3 0 10 News ABC News (CC) T Voyagers ABC News (CC) Star Search Star Search S Wild America (CC) S Wild America (CC) C 3 Great Performances HBO! MOVIE: 'C.H.O.M.P.S' Hitchcock Hour MOVIE: 'Unknown Wilderness' A story of two teenage boys searching for treasure. News/Sports/Weather Mr. Wizard's World 6:30 D 3 D 6 CBS News 	 (1) Taking Advantage (2) (1) NBC News (3) Congress: We/ People (CC) (1) ABC News (CC) (2) Wild World of Animals (2) Still the Beaver (2) Pat Hurley's Video Comedy Hour (2) Inside Business (3) (3) (3) (4) (4) (4) (4) (4) (4) (4) (4) (4) (4	 Cover Story Wonderful Warld of I News Update Reggie Jackson's Wesports 7:15 Sports Sunday 7:30 Time Standay Time Standay Time Standay Time Standay Time Standay Newton's Apple IHBO) Freggie Rock Virginian NOVIE: The Kid Wester Halo' A 12-year-orward angel is sent to earth the is worthy of heaven. Goman, Robert Guillaume, Stanford Brown. 1982. SportsCenter Sports Center Stanford Brown. 1982. SportsCenter T:45 DTV B:00 Time Wrath of Khan' (miral James T, Kirk and the standard the standard
		S MOVIES	the Starship Enterprise pu vengeful Khan. William Shi cardo Montalban, Leonard
	SUND		1982. (17) World Cup Skii
	2/24/		Championship (1) MOVIE: 'The C
	6:00AM (- 'Boy Who Never Was		Report" A psychologist
	6:30AM (HBO] - 'The Buddy	System'	staff conduct a scientific s on a group of 'typical'
	7:00AM [] [MAX] — 'A Family U 8:30AM [] [HBO] — 'C.H.O.M.P.'		suburban wives. Efrem Jr., Shelley Winters, Jan
	8:30AM () [HBO] — 'C.H.O.M.P.' 9:00AM () [MAX] — 'Watership		1962. (1) (1) (1) Bo
	10:00AM (5) (17) - 'Rie Grande'		Lampoons Television "
-	[HBO] - 'Wonder of	It All'	(1) (3) (1) (3) (1) (3) (1) (3) (1) (1) (1) (1) (1) (1) (1) (1) (1) (1
	10:30AM D - 'Gold Rush'		Begins Again' (CC) MOVIE: 'The
	11:00AM ([MAX] - 'Friendly Po	rrsuasion'	Command' A Kansa
	12:00PM (5) (17) - 'Under the Yun		teacher becomes the fam chief, Quantrell, and figh
	(HBO] — 'Metalstorm 1:00PM (MAX) — 'Mother Lo		during Civil War raids in I
	1:00PM (I) [MAX] — 'Mother Lo		 territory. John Wayne Pidgeon, Claire Trevor.
	- 'Charlie Chan At Tre	asure Island'	B MOVIE: 'So Dear
	2:00PM 5 (17) - 'My Six Loves'		Heart' Say Goodbye Aga
	(13) — To Be Announce (20) — 'Toughest Man in A		College Baseball 'S at Arizona State
	2:30PM (47) — 'Toughest Man in A 2:30PM (47) — 'Dark Victory'	rizona	Wews/Sports/Weather Sports/Weather Sports/Weathe
-	(HBO] - 'The Buddy	/ System'	B:30 B Roger Doesn't Live
	3:00PM (MAX) - 'Adventure		9:00 3 3 6 Crazy L 9:00 9:00 17 Puttin' on the
	3:00PM ([MAX] — 'Adventure () — 'Lots of Luck'		(1) (1) (1) Evergra (1) (1) (1) Evergra (1) (1) (1) (1) (1) (1) (1) (1) (1) (1)
	3:30PM 🖲 🖲 - 'Green Berets'		Theatre (CC)
	4:30PM (- Stowaway to the A		(MAX) MOVIE: 'A
	5:00PM ([MAX] — 'The Sting — 'From Disney with I		In Touch Week In Review
	2 - 'Song of Arizona'		Hot Shoe Show
	6:00PM (HBO] - 'C.H.O.M.I		9:30 🚯 (17) John Ankerbe B Disney Family Al
	7:00PM (MAX) — 'A Family		In Search of War Babies
	7:30PM (- 'The Kid With the		10:00 (3) (6) Trapper
	8:00PM (4) (1) (13 - 'Stor	r Trek II: The Wrath of Khan' (CC)	(1) Children Bet and Death
	7 (47) — 'The Chapman		(1) (47) INN News (1) (35) To the Manor
	(HBO) — 'Finnegan (HBO) — 'The Dark Comman		23 All Creatures
	- 'So Dear to my He		Small [HBO] MOVIE:
	9:00PM (MAX) - 'Angel'		(CC)
	10:00PM (B [HBO] - 'Lossiter' 10:30PM (B [MAX] - 'Purple H	(CC)	Seeing Stars
	11:00PM (- 'That Night in Rio		EPCOT Magazin Changed Lives
	11:30PM (6) - 'Murder with	Mirrors	News News/Sports/W
18	11:45PM (1) [HBO] - 'The Bud 12:30AM (3) (8) - 'Any Wednes		10:30 (1) (1) (1) Foul-U Blunders
	12:30AM () (a) — Any weater		(A) Hitchcock
	1:30AM (B [HBO] - 'Metalsto	em'	Day of Discover
1	(MAX] - 'The Stir	ng II'	IMAX] MOV
12	2:00AM 1 - 'The Eternal Sea' 3:00AM 1 [MAX] - 'Friendly	Persuasion'	Haze'
1000			2 Rock Church Pro
	4:00AM (- 'Someone at the 4:15AM ((HBO] - 'Lassiter'	top or me annas	(B) Dentist



If so, choosing your invitations from the fine selection available at The Grand Valley Ledger should be one of the first items on your agenda. We offer top quality thermographed invitations from Carlson Craft, National Artcrafts and Regency. Always prompt service and resonable prices, and you may check our catalogs out overnight.

105 North Broadway

SUNDAY CONT.

lorid of

rewster (CC)

Nith the old wayto prove ary Cole-, Georg

itar Trek (CC) Ade crew of oursue the atner, Rird Nimoy. ling: U.S.

t and his sex survey American Zimbalist, ne Fonda.

'85 (CC) Finnegan

Dark as school ed guerilla hts a sheriff the Kansas e, Walter 1940. ar to my

'85: Texa:

e Here Like a Fox Hits reen (CC) asterpiec

r John, MD

tween Life

Are You Planning A Wedding???

4:00 🚯 Kung Fu Theatre: 'Kung Fu 3:00 (HBO) Day to Day Affairs (MAX) MOVIE: 'Friendly Surgsat
 MOVIE: 'Someone at the Persuasion' D Play Your Best Golf Top Of the Stairs' Two American 0 dd Couple girls rent a room in a Victorian man-(15) Firing Line (23) Michigan Outdoors RadSat INN News sion only to discover that death is a College Basketball: Wake fellow tenant. Danna Mills, Judy Jerry Falwell Carne, Francis Wallis, 1973. Forest at Maryland Get Rich with Real Estate News/Sports/Weather D News Update MOVIE: 'That Night in Rio' 4:15 (D [HBO] MOVIE: "Lassiter **Baltimore Lampson** Tales from the Darkside Tennis Magazine D SportsCenter D Inside Business Rat Patrol **CMEsat Special** Puttin' on the Hits Showbiz Week **Baltimore Lampoon** 4:30 🕲 AnesthSat 11:15 3 News Crossfire Big Story O Vega\$
 MOVIE: 'Murder with Rising Damp CROSSWORD Mirrors' Miss Marple comes to he aid of a dear friend who's ancestral home is the scene of a murder. Bette Davis, Helen Hayes, Leo McKern, 1984. D 47 Jack Benny Show (B) Fame (B) (D) Switch 23 Off the Record 12 (13) Lifestyles of the Rich and Famous Contact D Lou Grant Sports Tonight Rising Damp B (HBO) MOVIE: 'The Buddy System' 12:00 (1) (1) Entertainment This (17) INN News (7) (47) Legal Briefs (1) (35) Maintenance Shop Blues D Open Up 35 36 37 Larry Jones Ministry 30 31 32 D Soccer: 1985 MISL All-Stor Game from Cleveland, OH News/Sports/Weather Open All Hours
 12:30
 D
 Mission: Impossible (47) Wall Street Journal MOVIE: 'Any Wednesday' Six days a week a model husband stays home, but on Wednesdays he visits his mistress in his tax-exempt executive suite. Jane Fonda, Jason Robards, Dean Jones. 1966. [MAX] Eros America B Animals of South America By DANIEL M. MARVIN 2 John Osteen AOVIE: The Fighting Kentuckian' In 1810, a farmer 35 Nautica 16 Tina -48 Heiden or ACROSS combats land-grabbers and courts 36 Role for 20 Willie -Scott 1 Songstress a French aristocrat's daughter. Lavin 22 Japanese 49 Vacation Lane John Wayne, Vera Raiston, Oliver 37 Bosley or drama 5 Actor Zmed place Hardy, 1949. Laughlin 23 Speech D Style With Elsa Klensch 50 Late actor 11 Unadorned 39 Equals hesitation Lewis ---Roger Doesn't Live Here 12 Role for 25 Nero's 101 40 Long-legged 51 Most Newhart bird 26 Common (47) From the Editor's Desk **13 Philippine** immoral 42 Sound of article Christian Children's Fund 52 Actor tree 27 April - Paris revelry Conversations w/Fred Enriquez 14 Feather-29 Exclamation 44 Head: Fr. DOWN shaped 1 - Hitchcock 30 Olivia -45 Short-range Small World 15 Mike --booster News Update 2 Puppeteer Bil Havilland 17 Ultimate Hot Shoe Shov 3 Liver (degree) 13 News/Sign Off 46 Oolong, to secretion 18 Lop **Health Week** example 32 Actor James 19 Mrs. Chaplin 4 Half an em 6 Benny Hill Show 47 Nippon Ti 5 Actress 21 - Life to [HBO] MOVIE: 'Metalstorm & Tel. 34 Auction sign: MacGraw [MAX] MOVIE: 'The Sting II' Live 50 Senior: abb 2 wds. 6 Fargo or Mills 24 Food fish Wrestling TNT 25 Attractive 7 Stunted Newsmaker Sunday animal 26 Hebrew lyre War Babies 8 Large MOVIE: 'The Eternal Sea' 27 Three, in old Devotion to the U.S. Navy is the potatoe Pompeii AEE 9 Of the age: driving force in Admiral John Hos-28 Actor Chaney kin's heroic fight to retain active abbr. 30 - Cannon duty status after being crippled in 10 Dir. of Ft. 33 Wide belt World War II. Sterling Hayden, Al Lauderdale 35 Pad exis Smith, Dean Jagger, 1954. from Miami 38 Wander To Be Announce 11 Musical 39 Mexican **SportsCenter** instrument money unit 1 3 8 8 8 V HIN Money Week 40 Nimbus

B (8) News Tales of the Unexpected At The Movies

B Sports Latenight

THE GRAND VALLEY LEDGER

Phone 897-9261

Lowell, Michigan 49331

14 Story skeletor

41 Born

43 Meanwhile

45 Connie -

15 Fed. Safety Council

Grand Valley Ledger - Wednesday February 20, 1985 - Page 35

		MO	NDAY	
	Bodyguard' 100 B MOVIE: 'Ski Party' Two col- lege athletes dress up in girls'	11:00 (HBO) MOVIE: 'South Pacific'	7:00 (3) Joker's Wild (3) Entertainment Tanight (3) (17) Dallas	Playhouse (CC) MOVIE: 'Ski Ala Carta 20 700 Club
2/25/85 MORNING	clothes and go on a ski party to find out about the opposite sex. Frankie	AFTERNOON 12:00 (ID [MAX] MOVIE: 'Rottle of a	(6) News (7) Sale of the Century	Lifestyles of the Rich Famous
0 🖾 Mazda SportsLook 0 🐨 [MAX] MOVIE: 'Watership	Avalon, Dwayne Hickman, De- borah Walley. 1965.	Simple Man' MOVIE: 'Reward' Fear of not	(8) (9) (USFL Football: Mempl San Antonio Breeman Reports
Down' 11 @ Aerobics-Bedies in Motion	0:00 (HBO) Willie Nelson's Texas Party	getting their share of a \$50,000 reward gradually destroys a 5-man	our	9:30 B 3 B 6 Newhart
(HBO) MOVIE: 'Det and the Kangaree'	[MAX] MOVIE: 'The Beastmaster' MOVIE: 'Hans Christian	posse which captured a murderer in Mexico. Max Von Sydow, Yvette Mimieu, Efrem Zimbalist, Jr. 1965.	(HBO) Braingames (B) Little House on the Prairie	10:00 🗐 ③ 🕲 ⑥ Cagney Lacey 🞯 ④ INN News
Harvesi' (HBO) MOVIE: 'Savage (HBO) MOVIE: 'Hammett'	MOVIE: 'Hans Christian Andersen' College Basketball: Purdue	MOVIE: 'North Avenue Irregulars'	Radia 1990 MOVIE: 'Take Down' Mere Come the Brides	D News
(MAX) MOVIE: 'My	at Indiana	Aerobics-Bodies in Motion 12:30 BESPN's Ringside Review 1:00 MOVIE: 'The Love God?' A	Barney Miller College Basketball:	The Old Men at the 2 10:15 (MAX) MOVIE: 'France
MONDAY'S	MOVIES	man cons the meek publisher of a nature magazine into leaving the	The Moneyline	10:30 (3) (17) INN News (3) (27) Love That Bob (3) (3) William Grant
MONDAY 2/25/85		country, then turns the magazine into a girlie journal. Don Knotts, Anne Francis, Edmond O'Brien.	7:30 🖲 🗊 🗊 🗊 Jeepardy	(HBO) America Under Sexual Abuse of Children
AM (MAX) - 'Watership Dow		1969. MOVIE: 'One Embezziement	Taxi (1) (1) Tic Tac Dough	Dragnet Dragnet Alaskan Eskimo Dragether: Baanes
AM (1) [HBO] — "Det and the Ka AM (1) [MAX] — "Savage Harves		and Two Margaritas' C USFL '85	 (3) Name That Tune (3) Wild World of Animals (3) PM Magazine 	10:45 (D) MOVIE: 'Ghest of Zo descendant of Zorro adop
M 13 [HBO] — 'Hammett' M 19 [MAX] — 'My Bodyguard	and the second second	1:30 (I) (HBO) MOVIE: 'Crackers' College Basketball: Georgia Tech at Duke	(HBO) Fraggle Rock (I) NHL Hockey: Winnipeg at	same disguise to combat o who are destroying telegrap
M 1 - 'Ski Party' AM 1 [MAX] - 'The Beastmast	•*	2:00 (MAX) MOVIE: 'A Hero Ain't Nothing But A Sandwich'	E Generaliza	Clayton Moore, Pamela Steve Clark. 1959. 11:00 (3) (3) (6) (6) (8) (10)
- 'Hans Christian Anderser		MOVIE: 'Miracle of the White Stallion' 3:00 (HBO) MOVIE: 'Hammett'	8:00 () () () () () () () () () () () () ()	13 News 13 M*A*S*H
OPM 😰 [MAX] — 'Rattle of a Sim	nple Man'	3:30 College Basketball: North Carolina State at Virginia	an an an (13 margarane a	(1) Seep (1) (1) Seep (1) (2) Odd Couple (1) (3) (1) (2) Adam S
🙆 — 'North Avenue Irregulars		4:00 (MAX) MOVIE: 'Savage Harvest'	Walter Go to New York' Two un-	Monay World Gong Show
PM 1 - 'The Love God?' - 'One Embezzlement and	Two Margaritas'	5:30 (B) (MAX) Maxtrax (B) Mazda SportsLook	successful vaudevillians turn to thievery and wind up in jail where	Bill Cosby Show
PM (1) [HBO] — 'Crockers' PM (1) [MAX] — 'A Hero Ain't N	lothing But A Sandwich'	EVENING 6:00 (3) (3) (6) (3) (10)	they meet a master safe cracker. James Caan, Elliott Gould, Diane	WKRP in Cincinnati Moneyline Onedin Line
M (HBO) - 'Hammett'		13 News (1) (1) M*A*S*H	Keaton. 1976. (47) MOVIE: 'The Mechanic' A hired assassin devises 100 ways	11:30 🔁 3 🔁 6 Simon & S 🔁 41 Taxi
PM (D) [MAX] — 'Savage Harves PM (D) [MAX] — 'The Beastmast		Prairie (37) Little House on the Prairie	to eliminate his victims. Charles Bronson, Jan-Michael Vincent,	 Starsky and Hutch Market Bill Market Bill Bill Bill Best of Ca
PM 23 - 'Take Down' PM 5 (17) - 'Harry and Walter G		47 Love Connection 39 MocNeil/Lehrer Newshour	Keenan Wynn. 1972. (1) (1) (1) (1) TV's Bloopers & Practical Jakes	America 23 Late
(47) — 'The Mechanic' (15) [HBO] — 'South Pacific'		 Personal Finance (HBO) Willie Nelson's Texas 	(CC)	(B) (Barney Miller (B) (HBO) MOVIE: 'B
Gunfight at the OK Corr MAX] — 'Under Fire'	ral'	Party Beverly Hillbillies (MAX) MOVIE: 'The	[HBO] MOVIE: 'South Pacific' MOVIE: 'Gunfight at the OK	Escape' B Make Me Laugh Bast of Groucho
PM 🙆 (41) 🚯 (13) — 'A Bunny's	s Tale' (CC)	Beastmaster'	Corral" Wyatt Earp and Doc Holli- day form an alliance to pursue the	Love Boat Sports Tonight
5PM (19) [MAX] — 'Frances'		 New! Animal World Hot Potato Jeffersons 	notorious Clanton Gang. Burt Lan- caster, Kirk Douglas, Rhonda Flem-	12:00 (1) ABC News Night (1) Hogan's Herces (1) Radio 1990
PM 1 - 'Ghost of Zorro' PM 2 - 'Child of Glass'		College Basketball Report	ing. 1957. (MAX) MOVIE: 'Under Fire'	Burns & Allen
DPM () [HBO] — 'Brady's Escape' DAM () [MAX] — 'Slayground'		6:30 D 3 B 6 CBS News	 Cisco Kid Greatest American Hero Prime News 	Newsnight Nanny
(D) - 'Imitation of Life'		(3) (4) (19) (13) ABC News (CC) (7) (47) People's Court (3) (8) (10) NBC News	Nanny 8:30 B Mousterpiece Theater	12:15 TP Pertrait of America: 12:30 (2) (3) (3) (6) McMillan & (6) (4) Eye on Hollywood
AM 1 - 'Breakfast At Tiffany's' AM 1 [MAX] - 'Little Darlings'		23 Nightly Business Report Gomer Pyle	9:00 (3) (5) (6) Kate & Allie (1) (1) (1) (13) MOVIE: 'A Bunny's Tale' (CC) Gloria Stein-	17 Flash Gordon 19 17 Name Of The Ga
5AM 🚯 [HBO] — 'Betrayal'	**************************************	 EPCOT Magazine Rifleman Alice 	am's 1963 exploration of life as a Playboy bunny is dramatized. Kir-	 B (1) (1) Late Nigh David Letterman B (1) ABC News Night
0AM 10 — 'Cyborg 2087' ISAM 19 [MAX] — 'Under Fire'		SportsCenter Showbiz Today	stie Alley. 1984.	[MAX] MOVIE: 'Slayg Seeing Stars
00AM 25 — 'Wyoming Outlaw' 30AM 15 [HBO] — 'Hammett'		D NICK ROCKS: Video to Go	00 03 02 03 American	Short Feature
		TUE	SDAY	
		worker at the local settlemen		Gong Show
TUESDAY 2/26/85	MOVIE: 'From Disney with Love' College Basketball:	house. Glenn Ford, Evelyn Keyes John Ireland. 1949.	Crossfire Dangermouse	MOVIE: 'Lots of Luck Bill Cosby Show
MORNING -	Connecticut at Boston College	2:00 B MOVIE: 'Boomerang, Dog o Many Talents' 2:30 B [HBO] MOVIE: 'Metalstorm	Grammy Awards Show	Moneyline
Aerobics-Bodies in Motion	AFTERNOON 12:00 ([MAX] MOVIE: 'Superman	2:30 (E) [HBO] MOVIE: 'Metalstorm (E) [MAX] MOVIE: 'Westerner (C) Tennis: Davis Cu	(CC)	11:30 🔁 (3) (6) Fall Guy (1) (4) Taxi (5) (17) Starsky and Hute
Somebody' [HBO] Berenstain Bears	III' (CC) MOVIE: "Where the	Championship 1984 3:30 🕲 USFL Football: Memphis a	nightmarish situation develops when, by mistake, a SAC plane is	1 47 Hawaii Five-O (3 (8) (1) Tonight SI
(CC) (HBO) MOVIE: 'Metalstorm'	Sidewalk Ends' A detective be- comes involved with a girl during a murder case and accidentally com-	San Antonio 4:00 🖽 [HBO] Berenstain Bear		America
(MAX) MOVIE: 'Up in Arms' MOVIE: 'The Savage Bees'		(CC)	Matthau. 1964.	Addition of the second s
	mits a murder himself. Dana An- drews, Gene Tierney, Gary Merrill.	4:30 (MAX) MOVIE: 'My Favorit Year'	Watching' A killer holds hostages	(13) Barney Miller MOVIE: The Stone K hard-beaded cop tries to
A swarm of African killer bees causes terror in New Orleans dur- ing Mardi Gras. Ben Johnson, Mi-	drews, Gene Tierney, Gary Merrill. 1950. D Aerobics-Bodies in Motion		Watching' A killer holds hostages in the tunnels under New York's Grand Central Station. Rip Torn,	MOVIE: 'The Stone K hard-headed cop tries to an elaborate plot to use h veterans to stage an under
A swarm of African killer bees causes terror in New Orleans dur- ing Mardi Gras. Ben Johnson, Mi- chael Parks, Horst Buchholz. 1976.	drews, Gene Tierney, Gary Merrill. 1950. Derobics-Bodies in Motion 12:30 D [HBO] MOVIE: 'Tough Enough'	Year' 5:30 (D [HBO] MOVIE: 'Kidco' EVENING 6:00 (D (3) (D (6) (B (8) (D (10)))	Watching' A killer holds hostages in the tunnels under New York's Grand Central Station. Rip Torn, Kate Mulgrew, James Naughton. 1982.	MOVIE: The Stone K hard-headed cop tries to an elaborate plot to use N veterans to stage an und massacre. Charles Bronson, Balsam, Norman Fell. 1973
A swarm of African killer bees causes terror in New Orleans dur- ing Mardi Gras. Ben Johnson, Mi- chael Parks, Harst Buchholz. 1976. SportsCenter College Basketball Report O 15 [HBO] MOVIE: 'Kidco'	drews, Gene Tierney, Gary Merrill. 1950. Aerobics-Bodies in Motion 12:30 10 [HBO] MOVIE: 'Tough	Year' 5:30 (1) [HBO] MOVIE: 'Kidco' EVENING 6:00 (1) (3) (3) (3) (3) (3) (1) (1) (4) M*A*S*H	Watching' A killer holds hostages in the tunnels under New York's Grand Central Station. Rip Torn, Kate Mulgrew, James Naughton. 1982. (3) (8) (10) A-Team (CC) (10) (35) (23) Nova (CC)	MOVIE: The Stone K hard-headed cop tries to an elaborate plot to use N veterans to stage an und massacre. Charles Bronson, Balsam, Norman Fell. 1973 Make Me Laugh Esst of Groucho
A swarm of African killer bees causes terror in New Orleans dur- ing Mardi Gras. Ben Johnson, Mi- chael Parks, Horst Buchholz. 1976. SportsCenter College Basketball Report (19) (19) (HBO) MOVIE: 'Kidco'	drews, Gene Tierney, Gary Merrill. 1950. Aerobics-Bodies in Motion 12:30 [] (HBO] MOVIE: 'Tough Enough' [] Soccer: 1985 MISL All-Star Game from Cleveland, OH	Year' 5:30 (1) [HBO] MOVIE: 'Kidco' EVENING 6:00 (1) (3) (6) (3) (8) (1) (1) (1) News	Watching' A killer holds hostages in the tunnels under New York's Grand Central Station. Rip Torn, Kate Mulgrew, James Naughton. 1982. (3) (3) (1) A-Team (CC) (1) (3) (2) Nova (CC) (1) (3) (2) Nova (CC) (2) MOVIE: 'Once Upon a Time in the West' Gunslingers fight to	MOVIE: The Stone K hard-headed cop tries to an elaborate plot to use N veterans to stage an under massacre. Charles Bronson, Balsam, Norman Fell. 1973 Make Me Laugh Best of Groucho Love Boat SportsCenter
A swarm of African killer bees causes terror in New Orleans dur- ing Mardi Gras. Ben Johnson, Mi- chael Parks, Horst Buchholz. 1976. SportsCenter College Basketball Report GIS [HBO] MOVIE: 'Kidco' (MAX] MOVIE: Mountain	drews, Gene Tierney, Gary Merrill. 1950. Derobics-Bodies in Motion 12:30 D [HBO] MOVIE: 'Tough Enough' Soccer: 1985 MISL All-Star Game from Cleveland, OH 1:00 D MOVIE: 'Mr. Soft Touch' A gambler gets involved with a social	Year' 5:30 (D [HBO] MOVIE: 'Kidco' EVENING 6:00 (B) (3) (C) (C) (B) (10) (B) (13) News (C)	Watching' A killer holds hostages in the tunnels under New York's Grand Central Station. Rip Torn, Kate Mulgrew, James Naughton. 1982. (3) (8) (1) A-Team (CC) (1) (3) (2) Nova (CC) (1) (3) (2) Nova (CC) (1) (3) (2) Nova (CC) (2) MOVIE: 'Once Upon a Time in the West' Gunslingers fight to acquire a tract of land along the route of a new transcontinental rail-	MOVIE: The Stone K hard-headed cop tries to an elaborate plot to use N veterans to stage an und massacre. Charles Bronson, Balsam, Norman Fell. 1973 Make Me Laugh Best of Groucho El Love Beat SportsCenter Sports Tonight 11:45 (D) (MAX) MOVIE: " Birthday to Me"
A swarm of African killer bees causes terror in New Orleans dur- ing Mardi Gras. Ben Johnson, Mi- chael Parks, Horst Buchholz. 1976. SportsCenter O College Basketball Report O College Basketball Report	drews, Gene Tierney, Gary Merrill. 1950. Aerobics-Badies in Motion 12:30 B (HBO) MOVIE: 'Tough Enough' Soccer: 1985 MISL All-Star Game from Cleveland, OH 1:00 MOVIE: 'Mr. Soft Touch' A gambler gets involved with a social SMOVIES	Year' 5:30 (D [HBO] MOVIE: 'Kidco' EVENING 6:00 (G)	Watching' A killer holds hostages in the tunnels under New York's Grand Central Station. Rip Torn, Kate Mulgrew, James Naughton. 1982. B B D D A-Team (CC) B B P 23 Nova (CC) B (HBO) MOVIE: 'Entity' MOVIE: 'Once Upon a Time in the West' Gunslingers fight to acquire a tract of land along the route of a new transcontinental rail- road. Henry Fonda, Claudia Cardi- nale, Jason Robards Jr. 1969.	MOVIE: The Stone K hard-headed cop tries to an elaborate plot to use N veterans to stage an und massacre. Charles Bronson, Balsam, Norman Fell. 1973 Make Me Laugh Best of Groucho Best of Groucho Best of Groucho Best of Groucho SportsCenter SportsCenter Birthday to Me' 12:00 (1) (1) ABC News Night (1) Hogan's Herces
A swarm of African killer bees causes terror in New Orleans dur- ing Mardi Gras. Ben Johnson, Mi- chael Parks, Horst Buchholz. 1976. SportsCenter College Basketball Report College Basketball Report (MAX) MOVIE: Mountain Family Robinson' TUESDAY S TUESDAY 2/26/85	drews, Gene Tierney, Gary Merrill. 1950. Aerobics-Badies in Motion 12:30 B (HBO) MOVIE: 'Tough Enough' Soccer: 1985 MISL All-Star Game from Cleveland, OH 1:00 D MOVIE: 'Mr. Soft Touch' A gambler gets involved with a social SMOVIES	Year' 5:30 (D [HBO] MOVIE: 'Kidco' EVENING 6:00 (D (3) (B (5) (B) (D) (D) (D) (3) News. (D) (1) News. (D)	Watching' A killer holds hostages in the tunnels under New York's Grand Central Station. Rip Torn, Kate Mulgrew, James Naughton. 1982. G B D D A-Team (CC) D S D 23 Nova (CC) D MOVIE: 'Once Upon a Time in the West' Gunslingers fight to acquire a tract of land along the route of a new transcontinental rail- road. Henry Fonda, Claudia Cardi- nale, Jason Robards Jr. 1969. S' ID [MAX] MOVIE: 'Superman III' (CC) D Prime Time Wrestling	MOVIE: The Stone K hard-headed cop tries to an elaborate plot to use N veterans to stage an und massacre. Charles Bronson, Balsam, Norman Fell. 1973 Make Me Laugh Best of Groucho Best of Groucho Eleve Boat SportsCenter SportsCenter Sports Tonight 11:45 (1) (MAX) MOVIE: " Birthday to Me" 12:00 (1) ABC News Night
A swarm of African killer bees causes terror in New Orleans dur- ing Mardi Gras. Ben Johnson, Mi- chael Parks, Horst Buchholz. 1976. SportsCenter College Basketball Report College Basketball Report MAX] MOVIE: 'Kidco' MAX] MOVIE: Mountain Family Robinson' TUESDAY 2/26/85 DOAM (P) [MAX] — 'Say Amen, Sa	drews, Gene Tierney, Gary Merrill. 1950. Aerobics-Badies in Motion 12:30 B (HBO) MOVIE: 'Tough Enough' Soccer: 1985 MISL All-Star Game from Cleveland, OH 1:00 D MOVIE: 'Mr. Soft Touch' A gambler gets involved with a social SMOVIES	Year' 5:30 (D [HBO] MOVIE: 'Kidco' EVENING 6:00 (D (3) (D (0) (D) (D) (D) (D) (D) (D) (D) (D) (D) (D	Watching' A killer holds hostages in the tunnels under New York's Grand Central Station. Rip Torn, Kate Mulgrew, James Naughton. 1982. G B B D A-Team (CC) B B B 23 Nova (CC) B MOVIE: 'Once Upon a Time in the West' Gunslingers fight to acquire a tract of land along the route of a new transcontinental rail- road. Henry Fonda, Claudia Cardi- nale, Jason Robards Jr. 1969. S' B [MAX] MOVIE: 'Superman III' (CC) Prime Time Wrestling C Gentle Ben C Odd Couple	 MOVIE: The Stone K hard-headed cop tries to an elaborate plot to use N veterans to stage an undi massacre. Charles Bronson, Balsam, Norman Fell. 1973 Make Me Laugh Best of Groucho Best of Groucho Love Beat Sports Center Sports Tonight 11:45 (D) (MAX) MOVIE: " Birthday to Me' 12:00 (D) (G) ABC News Night Madio 1990 Burns & Allen College Basi Pittsburgh at Syracuse Newsnight
A swarm of African killer bees causes terror in New Orleans dur- ing Mardi Gras. Ben Jahnson, Mi- chael Parks, Horst Buchholz. 1976. SportsCenter College Basketball Report College Basketball Report MAX] MOVIE: 'Kidco' MAX] MOVIE: Mountain Family Robinson' TUESDAY 2/26/85 DOAM (P) [MAX] — 'Say Amen, Sa DOAM (P) [MAX] — 'Say Amen, Sa DOAM (P) [MAX] — 'Say Amen, Sa	drews, Gene Tierney, Gary Merrill. 1950. Aerobics-Badies in Motion 12:30 B (HBO) MOVIE: 'Tough Enough' Soccer: 1985 MISL All-Star Game from Cleveland, OH 1:00 D MOVIE: 'Mr. Soft Touch' A gambler gets involved with a social SMOVIES	Year' 5:30 (D [HBO] MOVIE: 'Kidco' EVENING 6:00 (D (3) (D (D) (D) (D) (D) (D) (D) (D) (D) (D)	Watching' A killer holds hostages in the tunnels under New York's Grand Central Station. Rip Torn, Kate Mulgrew, James Naughton. 1982. B B B D A-Team (CC) B B B D A-Team (CC) B MOVIE: 'Once Upon a Time in the West' Gunslingers fight to acquire a tract of land along the route of a new transcontinental rail- road. Henry Fonda, Claudia Cardi- nale, Jason Robards Jr. 1969. B (MAX) MOVIE: 'Superman III' (CC) B Prime Time Wrestling B Odd Couple D College Basketball: Pittsburgh at Syracuse	 MOVIE: The Stone K hard-headed cop tries to an elaborate plot to use N veterans to stage an undi massacre. Charles Bronson, Balsam, Norman Fell. 1973 Make Me Laugh Best of Groucho Best of Groucho Love Beat Sports Center Sports Center Sports Tonight 11:45 (D) (MAX) MOVIE: " Birthday to Me' 12:00 (D) (G) ABC News Night (G) Magan's Herces (G) Radio 1990 (G) Burns & Allen (G) College Basi Pittsburgh at Syracuse (G) Newsnight (G) (G) (G) (G) (G) (G) (G) (G) (G) (G)
A swarm of African killer bees causes terror in New Orleans dur- ing Mardi Gras. Ben Johnson, Mi- chael Parks, Horst Buchholz. 1976. SportsCenter O C College Basketball Report O B [HBO] MOVIE: 'Kidco' (MAX) MOVIE: Mountain Family Robinson' TUESDAY 2/26/85 OAM (D [MAX] — 'Say Amen, Sa OAM (D [HBO] — 'Metalstorm' (D [MAX] — 'Up in Arms' OAM (D — 'The Savage Bees' OOAM (D [HBO] — 'Kidco'	drews, Gene Tierney, Gary Merrill. 1950. December 2015 Aerobics-Bodies in Motion 12:30 B [HBO] MOVIE: 'Tough Enough' D Soccer: 1985 MISL All-Star Game from Cleveland, OH 1:00 D MOVIE: 'Mr. Soft Touch' A gambler gets involved with a social SMOVIES somebody'	Year' 5:30 (D [HBO] MOVIE: 'Kidco' EVENING 6:00 (D (3) (D (0) (D) (D) (D) (D) (D) (D) (D) (D) (D) (D	Watching' A killer holds hostages in the tunnels under New York's Grand Central Station. Rip Torn, Kate Mulgrew, James Naughton. 1982. B B B B A-Team (CC) B MOVIE: 'Once Upon a Time in the West' Gunslingers fight to acquire a tract of land along the route of a new transcontinental rail- road. Henry Fonda, Claudia Cardi- nale, Jason Robards Jr. 1969. B' MAXI MOVIE: 'Superman III' (CC) B Prime Time Wrestling B Odd Couple C College Basketball: Pittsburgh at Syracuse Prime News	 MOVIE: The Stone K hard-headed cop tries to an elaborate plot to use N veterans to stage an undi massacre. Charles Bronson, Balsam, Norman Fell. 1973 Make Me Laugh Best ef Groucho Love Beat Sports Center Sports Center Sports Tonight 11:45 (D) [MAX] MOVIE: " Birthday to Me' 12:00 (D) (G) ABC News Night (B) (G) ABC News Night (B) (G) Mogan's Herces (D) Radio 1990 Burns & Allen College Basis Pittsburgh at Syracuse Newsnight Stage: The Misanthr 12:30 (D) (G) (G) (G) (G) (G) (G) (G) (G) (G) (G
A swarm of African killer bees causes terror in New Orleans dur- ing Mardi Gras. Ben Johnson, Mi- chael Parks, Horst Buchholz. 1976. SportsCenter College Basketball Report HBOI MOVIE: 'Kidco' (D) [HBOI MOVIE: 'Kidco' (D) [MAX] MOVIE: Mountain Family Robinson' TUESDAY 2/26/85 DOAM (D) [MAX] — 'Say Amen, Sa DOAM (D) [MAX] — 'Say Amen, Sa DOAM (D) [MAX] — 'Say Amen, Sa DOAM (D) [MAX] — 'Up in Arms' DOAM (D) — 'The Savage Bees' HBO] — 'Kidco' (D) [MAX] — Mountain Fam	drews, Gene Tierney, Gary Merrill. 1950. December 2015 1950.	Year' 5:30 (D [HBO] MOVIE: 'Kidco' EVENING 6:00 (D (3) (D	Watching' A killer holds hostages in the tunnels under New York's Grand Central Station. Rip Torn, Kate Mulgrew, James Naughton. 1982. B B B B A-Team (CC) B S B 23 Nova (CC) B (HBO) MOVIE: 'Entity' MOVIE: 'Once Upon a Time in the West' Gunslingers fight to acquire a tract of land along the route of a new transcontinental rail- road. Henry Fonda, Claudia Cardi- nale, Jason Robards Jr. 1969. B' (MAX) MOVIE: 'Superman III' (CC) B Prime Time Wrestling B Odd Couple D College Basketball: Pittsburgh at Syracuse Prime News C) B Stage: The Misanthrope 8:30 (1) (1) (1) (1) Who's the Boss? (CC)	 MOVIE: The Stone K hard-headed cop tries to an elaborate plot to use N veterans to stage an und massacre. Charles Bronson, Balsam, Norman Fell. 1973 Make Me Laugh Best of Groucho Best of Groucho Sports Center Sports Center Sports Center Sports Tonight 11:45 (D) (MAX) MOVIE: " Birthday to Me" 12:00 (D) (E) ABC News Night (E) Bass & Allen (E) College Bass Pittsburgh at Syracuse (E) Newsnight (E) Stage: The Misanthr 12:30 (E) (E) Christian Chi Fund (E) (E) Thash Gordon (E) (E) Thash Gordon (E) (E) (E) College Bass
A swarm of African killer bees causes terror in New Orleans dur- ing Mardi Gras. Ben Johnson, Mi- chael Parks, Horst Buchholz. 1976. (3) SportsCenter (0) (3) College Basketball Report (0) (3) [HBO] MOVIE: 'Kidco' (3) [MAX] MOVIE: Mountain Family Robinson' TUESDAY (4) [MAX] — 'Say Amen, Sa (4) (4) [MAX] — 'Yup in Arms' (4) [MAX] — 'Up in Arms' (4) (4) [MAX] — 'Kidco' (5) [MAX] — Mountain Fam (4) [MAX] — Mountain Fam (4) [MAX] — 'Superman III'	drews, Gene Tierney, Gary Merrill. 1950. December 2015 Aerobics-Bodies in Motion 12:30 B (HBO) MOVIE: 'Tough Enough' D Soccer: 1985 MISL All-Star Game from Cleveland, OH 1:00 D MOVIE: 'Mr. Soft Touch' A gambler gets involved with a social S MOVIES somebody' ily Robinson' (CC)	Year' 5:30 (D [HBO] MOVIE: 'Kidco' EVENING 6:00 (D (3) (D (2) (B) (D) (D) (D) (3) News. (D) (4) M*A*S*H (D) (7) Little House on the Prairie (D) (7) Little House on the Prairie (D) (7) Love Connection (D) (3) MacNeil/Lehrer Newsl our (D) (2) Earth Explored (D) Beverly Hillbillies (D) (D) (C) (D) (D) (D) (D) (2) Earth Explored (D) Beverly Hillbillies (D) (D) MacNeil/Lehrer Newsl our (D) (2) Earth Explored (D) Beverly Hillbillies (D) (D) Maximal World (D) Maximal World (D) Mr. Wizard's World (D) (D) Mr. Wizard's World (D) (D) MBC News (D) (Watching' A killer holds hostages in the tunnels under New York's Grand Central Station. Rip Torn, Kate Mulgrew, James Naughton. 1982. B B B B A-Team (CC) B S B 23 Nova (CC) B (HBO) MOVIE: 'Entity' MOVIE: 'Once Upon a Time in the West' Gunslingers fight to ocquire a tract of land along the route of a new transcontinental rail- road. Henry Fonda, Claudia Cardi- nale, Jason Robards Jr. 1969. B' MAXI MOVIE: 'Superman III' (CC) B Prime Time Wrestling B Odd Couple D College Basketball: Pittsburgh at Syracuse Prime News Stage: The Misanthrope 8:30 B (1) B (1) Who's the Boss? (CC)	 MOVIE: The Stone K hard-headed cop tries to an elaborate plot to use N veterans to stage an und massacre. Charles Bronson, Balsam, Norman Fell. 1973 Make Me Laugh Best of Groucho Best of Groucho SportsCenter SportsCenter SportsCenter SportsCenter SportsCenter SportsCenter SportsCenter SportsCenter SportsCenter Birthday to Me' 12:00 ABC News Night Barns & Allen College Basis Pittsburgh at Syracuse Newsnight Stage: The Misanthr Max Stage: The Misanthr Max Stage: The Misanthr Stage: The Misanthr Stage: The Misanthr Max Stage: The Misanthr Stage: The Misanthr Max Stage: The Misanthr Max Stage: The Misanthr Stage: The Misanthr Max Stage: The Misanthr Stage: The Misanthr
A swarm of African killer bees causes terror in New Orleans dur- ing Mardi Gras. Ben Johnson, Mi- chael Parks, Horst Buchholz. 1976. SportsCenter O College Basketball Report O G G [MAX] — 'Say Amen, Sa O AM G [HBO] — 'Kidco' G [MAX] — Mountain Fam Q G — 'From Disney with Love' O O M G [MAX] — 'Superman III' Q — 'Where the Sidewalk En SOPM G [HBO] — 'Tough Enough	drews, Gene Tierney, Gary Merrill. 1950. December 2015 1950. December 2015 December 2015 D	Year' 5:30 (D [HBO] MOVIE: 'Kidco' EVENING 6:00 (D (3) (D (5) (B) (D) (D) (D) (3) News. (D) (4) M*A*S*H (D) (7) Little House on the Prairie (D) (7) Love Connection (D) (3) MacNeil/Lehrer News! our (D) (2) Earth Explored (D) Beverly Hillbillies (D) (MAX) MOVIE: 'Up in Arm (D) Cartoon Express (D) New! Animal World (D) Hot Potato (D) Jeffersons (D) Mr. Wizard's World (D) Mr. Wizard's World (D) (D) MBC News (D) (1) NBC News (D) (2) Nightly Business Repo (D) Gomer Pyle (2) EPCOT Magazine (2) Alice	Watching' A killer holds hostages in the tunnels under New York's Grand Central Station. Rip Torn, Kate Mulgrew, James Naughton. 1982. G B B B G A-Team (CC) G B B B G A-Team (CC) G B B B G A-Team (CC) G A-Team (CC) A-Team (CC) G A-Team (CC) A-Team (CC) A-Team (CC) A-Team (CC) G A-Team (CC) A-Team (CC) A-Te	 MOVIE: The Stone K hard-headed cop tries to an elaborate plot to use N veterans to stage an und massacre. Charles Bronson, Balsam, Norman Fell. 1973 Make Me Laugh Best of Groucho Best of Groucho SportsCenter Bethday to Me' 12:00 Stoge: The Misanthr Stoge: The Misant
A swarm of African killer bees causes terror in New Orleans dur- ing Mardi Gras. Ben Johnson, Mi- chael Parks, Horst Buchholz, 1976. SportsCenter O College Basketball Report D College Bas	drews, Gene Tierney, Gary Merrill. 1950. December 2010 12:30 D [HBO] MOVIE: 'Tough Enough' D Soccer: 1985 MISL All-Star Game from Cleveland, OH 1:00 D MOVIE: 'Mr. Soft Touch' A gambler gets involved with a social SMOVIES (CC) nds'	Year' 5:30 (D [HBO] MOVIE: 'Kidco' EVENING 6:00 (D (3) (D (2) (B) (D) (D) (D) (3) News (D) (1) News (D) (1) News (D) (1) Little House on the Prairie (D) (1) Little House on the Prairie (D) (2) Earth Explored (D) Beverly Hillbillies (D) MacNeil/Lehrer Newsl our (D) (2) Earth Explored (D) Beverly Hillbillies (D) (MAX) MOVIE: 'Up in Arm (D) Cartoon Express (D) New! Animal World (D) Beverly Hillbillies (D) (MAX) MOVIE: 'Up in Arm (D) Cartoon Express (D) New! Animal World (D) Beverly Hillbillies (D) (D) Arm (D) Cartoon Express (D) Animal World (D) D) ID NBC News (D) (D) NBC N	Watching' A killer holds hostages in the tunnels under New York's Grand Central Station. Rip Torn, Kate Mulgrew, James Naughton. 1982. G B B B B A-Team (CC) B B B B B A-Team (CC) B B B B MOVIE: 'Anterna (CC) B MOVIE: 'Once Upon a Time in the West' Gunslingers fight to acquire a tract of land along the route of a new transcontinental rail- road. Henry Fonda, Claudia Cardi- nale, Jason Robards Jr. 1969. S' B (MAX) MOVIE: 'Superman III' (CC) B Prime Time Wrestling C Gentle Ben C Odd Couple D College Basketball: Pittsburgh at Syracuse Prime News C Stage: The Misanthrope 8:30 B (B B B Mousterpiece Theater C Pro Soccer: Minnesota at Wichita 9:00 A 1 B 13 MacGruder and Loud (CC) en B MOVIE: 'Smith!'	 MOVIE: The Stone K hard-headed cop tries to an elaborate plot to use N veterans to stage an und massacre. Charles Bronson, Balsam, Norman Fell. 1973 Make Me Laugh Best of Groucho Love Boat SportsCenter SportsCenter SportsCenter SportsCenter SportsCenter Sherthday to Me' 12:00 ABC News Night ABC News Night Burns & Allen College Bast Pittsburgh at Syracuse Newsnight Stage: The Misanthr Stage: Th
A swarm of African killer bees causes terror in New Orleans dur- ing Mardi Gras. Ben Johnson, Mi- chael Parks, Horst Buchholz. 1976. SportsCenter O College Basketball Report DO II (HBO] MOVIE: 'Kidco' II (HBO] MOVIE: Mountain Family Robinson' TUESDAY 2/26/85 OAM II (MAX) - 'Say Amen, Sa OAM II (HBO) - 'Metalstorm' II (MAX) - 'Up in Arms' OAM II (HBO) - 'Kidco' II (MAX) - 'Up in Arms' OAM II - 'The Savage Bees' OAM II (HBO) - 'Kidco' II (MAX) - Mountain Fam 23 - 'From Disney with Love' OOPM II (MAX) - 'Superman III' 24 - 'Where the Sidewalk En 30PM II (HBO) - 'Tough Enough OPM II - 'Mr. Saft Touch' OPM II - 'Boomerang, Dog of Ma	drews, Gene Tierney, Gary Merrill. 1950. December 2010 12:30 D [HBO] MOVIE: 'Tough Enough' D Soccer: 1985 MISL All-Star Game from Cleveland, OH 1:00 D MOVIE: 'Mr. Soft Touch' A gambler gets involved with a social SMOVIES (CC) nds'	Year' 5:30 (D [HBO] MOVIE: 'Kidco' EVENING 6:00 (D (3) (D (2) (B) (D) (D) (D) (3) News (D) (1) News (D) (1) News (D) (1) Little House on the Prairie (D) (1) Little House on the Prairie (D) (2) Love Connection (D) (3) MacNeil/Lehrer Newsl our (D) (2) Earth Explored (D) Beverly Hillbillies (D) (D) (2) Earth Explored (D) Beverly Hillbillies (D) (D) (2) Earth Explored (D) Beverly Hillbillies (D) (1) Arm (D) Cartoon Express (D) New! Animal World (D) Hot Potato (D) Jeffersons (D) Animal World (D) Mr. Wizard's World (D) (D) NBC News (D) (D) NB	Watching' A killer holds hostages in the tunnels under New York's Grand Central Station. Rip Torn, Kate Mulgrew, James Naughton. 1982. G B B B B A-Team (CC) D S B 23 Neva (CC) D HBO MOVIE: 'Conce Upon a Time in the West' Gunslingers fight to acquire a tract of land along the route of a new transcontinental rail- road. Henry Fonda, Claudia Cardi- nale, Jason Robards Jr. 1969. S' B IMAXI MOVIE: 'Superman III' (CC) D Prime Time Wrestling C Gentle Ben D Odd Couple D College Basketball: Pittsburgh at Syracuse Prime News C Stage: The Misanthrope 8:30 B A B B A Who's the Bass? (CC) Mousterpiece Theater D Pro Soccer: Minnesota at Wichita 9:00 A A B B A MacGruder and Loud (CC) en B MOVIE: 'Smith!' MOVIE: 'Smith!' MOVIE: 'Smith!' MOVIE: 'Smith!' Movie the Bents C MOVIE: 'Smith!' Mousterpiece Theater C MOVIE: 'Smith!' Movies 'Smith!' MOVIE: 'Smith!' MOVIE: 'Smith!' Movies 'Smith!' Movies the Bosts	 MOVIE: The Stone K hard-headed cop tries to an elaborate plot to use N veterans to stage an undi- massacre. Charles Bronson, Balsam, Norman Fell. 1973 Make Me Laugh Best of Groucho Boorts Center Sports Center Sports Center Sports Center Sports Center Sports Maxil MOVIE: "Birthday to Me" 12:00 G1 ABC News Night G2 Burns & Allen G2 College Basil Pittsburgh at Syracuse Newsnight G2 Stage: The Misanthr 12:30 G2 College Basil Pittsburgh at Syracuse Newsnight G2 Stage: The Misanthr 12:30 G2 College Basil Pittsburgh at Syracuse Newsnight G3 College Columbo G3 C1 Christian Ch Fund G1 Christian Ch Fund G1 Christian Ch Fund G2 Scheme of Things G2 Love That Bob G2 MOVIE: 'Desiree' The Napoleon and his thwar Napoleon and his thwar
A swarm of African killer bees causes terror in New Orleans dur- ing Mardi Gras. Ben Johnson, Mi- chael Parks, Horst Buchholz. 1976. SportsCenter 0 G3 College Basketball Report 00 G3 (HBO) MOVIE: 'Kidco' (G) (MAX) MOVIE: Mountain Family Robinson' TUESDAY 2/26/85 00AM (G) (MAX) - 'Say Amen, Sa 00AM (G) (MAX) - 'Say Amen, Sa 00AM (G) (MAX) - 'You in Arms' 00AM (G) - 'The Savage Bees' 00AM (G) - 'The Savage Bees' 00AM (G) (MAX) - 'Up in Arms' 00AM (G) - 'The Savage Bees' 00AM (G) - 'The Savage Bees' 00AM (G) - 'From Disney with Love' (OPM (G) - 'From Disney with Love' 00PM (G) - 'Where the Sidewalk En 30PM (G) (HBO) - 'Tough Enough 00PM (G) - 'Boomerang, Dog of Ma 30PM (G) (MAX) - 'Westerner' (MAX) - 'Westerner' 30PM (G) (MAX) - 'Westerner' 30PM (G) (MAX) - 'Westerner' 30PM (G) (MAX) - 'Westerner' 30PM (G) (MAX) - 'My Favorite Y	drews, Gene Tierney, Gary Merrill. 1950. December 2015 1985 Aerobics-Bodies in Motion 12:30 D [HBO] MOVIE: 'Tough Enough' CD Soccer: 1985 MISL All-Star Game from Cleveland, OH 1:00 D MOVIE: 'Mr. Soft Touch' A gambler gets involved with a social S MOVIES somebody' hily Robinson' (CC) nds' ''' my Talents'	Year' 5:30 D [HBO] MOVIE: 'Kidco' EVENING 6:00 D 3 D 2 D 10 D 13 News D 41 M*A*S*H D 17 Little House on the Prairie D 47 Love Connection D 35 MacNeil/Lehrer Newsl our D 23 Earth Explored D Beverly Hillbillies D (MAX) MOVIE: 'Up in Arm D Cartoon Express D New! Animal World D Hot Potato D S Mew! Animal World D Hot Potato D S Mew! Animal World D Hot Potato D S MacNeil/Lehrer Newsl OUT D Cartoon Express D New! Animal World D Mr. Wizard's World D Mr. Wizard's World D 10 NBC News D 23 Nightly Business Repo D 23 Nightly Business Repo D Gomer Pyle D 23 Nightly Business Repo D Gomer Pyle D S Alice D Alice D NICK ROCKS: Video to D 7:00 D 3 Joker's Wild D 10 Dallas D 10 Dallas D 10 Dallas D 10 Dallas D 10 Dallas D 10 Dallas D 10 Dallas	Watching' A killer holds hostoges in the tunnels under New York's Grand Central Station. Rip Torn, Kate Mulgrew, James Naughton. 1982. G B B B B A-Team (CC) D S B 23 Neva (CC) D MOVIE: 'Once Upon a Time in the West' Gunslingers fight to ocquire a tract of land along the route of a new transcontinental rail- road. Henry Fonda, Claudia Cardi- nale, Jason Robards Jr. 1969. S' B (MAX) MOVIE: 'Superman III' (CC) D Prime Time Wrestling C Gentle Ben C Odd Couple D College Basketball: Pittsburgh at Syracuse Prime News C Stage: The Misanthrope 8:30 B (B) B (B) Who's the Boss? (CC) Mousterpiece Theater C Pro Soccer: Minnesota at Wichita 9:00 A (B) B (B) MacGruder and Loud (CC) en B (B) D (D Evergreen (CC) D (B) A (B) B (B) (B) Setting the Last Lough	 MOVIE: The Stone K hard-headed cop tries to an elaborate plot to use N veterans to stage an und massacre. Charles Bronson, Balsam, Norman Fell. 1973 Make Me Laugh Best of Groucho Best of Groucho Best of Groucho Boorts Center Sports Center Sports Tonight 11:45 IMAXJ MOVIE: Birthday to Me' 12:00 ABC News Night ABC News Night ABC News Night College Bast Pittsburgh at Syracuse Newsnight Stage: The Misanthr 12:30 College Bast Pittsburgh at Syracuse Newsnight Stage: The Misanthr Stage: The Misanthr 12:30 College Misanthr Stage: The Misanthr Movie (Bash Gordon Movie (Bash Gordon Movie: Meta Novie (Bash Gordon Movie: Meta Napoleon and his thwar Napoleon and his thwar
A swarm of African killer bees causes terror in New Orleans dur- ing Mardi Gras. Ben Johnson, Mi- chael Parks, Horst Buchholz, 1976. (2) SportsCenter 20 (2) College Basketball Report 20 (2) IMBOI MOVIE: 'Kidco' (2) IMAXI MOVIE: Mountain Family Robinson' TUESDAY 2/26/85 20AM (1) [MAX] — 'Say Amen, Sa 20AM (1) [MAX] — 'Say Amen, Sa 20AM (1) [MAX] — 'Yop in Arms' 20AM (1) [MAX] — 'Up in Arms' 20AM (1) [MAX] — 'Up in Arms' 20AM (1) [MAX] — Mountain Fam (2) — 'The Savage Bees' 20AM (1) [MAX] — Mountain Fam (2) — 'From Disney with Love' 20AM (1) [MAX] — Mountain Fam (2) — 'Where the Sidewalk En (20PM (1) [MAX] — 'Superman III' (2) — 'Where the Sidewalk En (30PM (1) [HBO] — 'Tough Enough 20PM (1) [MAX] — 'Superman III' (2) — 'Where the Sidewalk En (30PM (1) [MAX] — 'Westerner' 30PM (1) [MAX] — 'Up in Arms'	drews, Gene Tierney, Gary Merrill. 1950. December 2015 1985 Aerobics-Bodies in Motion 12:30 D [HBO] MOVIE: 'Tough Enough' CD Soccer: 1985 MISL All-Star Game from Cleveland, OH 1:00 D MOVIE: 'Mr. Soft Touch' A gambler gets involved with a social S MOVIES somebody' hily Robinson' (CC) nds' ''' my Talents'	Year' 5:30 D [HBO] MOVIE: 'Kidco' EVENING 6:00 D 3 D 2 D 10 D 13 News D 13 News D 17 Little House on the Prairie D 17 Little House on the Prairie D 23 Earth Explored D 35 MacNeil/Lehrer Newsl our D 23 Earth Explored D 40 Cortoon Express D 10 AXI MOVIE: 'Up in Arm D Cartoon Express D 10 Cartoon Express D 10 More Nord D 3 D 3 C 6 CBS News D 3 C 10 NBC News D 23 Nightly Business Report D 3 Mightly Business Report D 3 Mightly Business Report D 3 Mightly Business Report D 3 Alice D 10 NBC News D 3 Joker's Wild D 41 Entertainment Tonigh D 17 Dallas D 6 Three's Company D 42 Sale of the Century D 3 C 6 D 10 Wheel of Fortu	Watching' A killer holds hostoges in the tunnels under New York's Grand Central Station. Rip Torn, Kate Mulgrew, James Naughton. 1982. G B B B B G A-Team (CC) G S B B 23 Nova (CC) G S B B 23 Nova (CC) G MOVIE: 'Once Upon a Time in the West' Gunslingers fight to ocquire a tract of land along the route of a new transcontinental rail- road. Henry Fonda, Claudia Cardi- nale, Jason Robards Jr. 1969. S' G IMAXI MOVIE: 'Superman III' (CC) Prime Time Wrestling G Gentle Ben G Odd Couple G College Basketball: Pittsburgh at Syracuse Prime News C) Stage: The Misanthrope 8:30 G 41 B 13 Who's the Boss? (CC) ort B Mausterpiece Theater G Pro Soccer: Minnesota at Wichita 9:00 G 41 G 13 MacGruder and Loud (CC) en G MOVIE: 'Smith! C MOV	MOVIE: The Stone K hard-headed cop tries to an elaborate plot to use N veterans to stage an under massacre. Charles Bronson, Balsam, Norman Fell. 1973 Make Me Laugh Best of Groucho Best
A swarm of African killer bees causes terror in New Orleans dur- ing Mardi Gras. Ben Johnson, Mi- chael Parks, Horst Buchholz. 1976. (3) SportsCenter (0) (3) College Basketball Report (0) (3) [HBO] MOVIE: 'Kidco' (3) [MAX] MOVIE: Mountain Family Robinson' TUESDAY 2/26/85 00AM (19) [MAX] — 'Say Amen, Sa 00AM (19) [MAX] — 'Say Amen, Sa 00AM (19) [MAX] — 'You in Arms' 00AM (19) [MAX] — 'Up in Arms' 00AM (19) — 'The Savage Bees' 00AM (19) [MAX] — Wup in Arms' 00AM (19) [MAX] — Wup in Arms' 00AM (19) — 'The Savage Bees' 00AM (19) [MAX] — Mountain Fam (20) — 'From Disney with Love' (00PM (19) [MAX] — 'Superman III' (21) — 'Where the Sidewalk En (30PM (19) [HBO] — 'Tough Enough 00PM (19) [MAX] — 'Superman III' (21) — 'Where the Sidewalk En (30PM (19) [MAX] — 'Superman III' (30PM (19) [MAX] — 'Westerner' 30PM	drews, Gene Tierney, Gary Merrill. 1950. December Society in Motion 12:30 B [HBO] MOVIE: 'Tough Enough' D Soccer: 1985 MISL All-Star Game from Cleveland, OH 1:00 MOVIE: 'Mr. Soft Touch' A gambler gets involved with a social S MOVIES involved with a social mebody' (CC) nds' 'may Talents'	Year' 5:30 D [HBO] MOVIE: 'Kidco' EVENING 6:00 D 3 D 0 0 0 0 0 D 3 News. D 41 M*A*S*H D 17 Little House on the Prairie D 47 Love Connection D 35 MacNeil/Lehrer News! our D 23 Earth Explored D Beveriy Hillbillies D [MAX] MOVIE: 'Up in Arm D Cartoon Express D New! Animal World D Hot Potato D Jeffersons D Prog Cont'd D Mr. Wizard's World 6:30 D 3 D 6 CBS News D 41 D 13 ABC News (CU D 47 People's Court D 60 10 NBC News D 23 Nightly Business Repo D 60 10 NBC News D 23 Nightly Business Repo D 60 10 NBC News D 61 D 10 N	Watching' A killer holds hastages in the tunnels under New York's Grand Central Station. Rip Torn, Kate Mulgrew, James Naughton. 1982. G & D & D & A-Team (CC) G & A-Team (CC) G & MOVIE: 'Once Upon a Time in the West' Gunslingers fight to ocquire a tract of land along the route of a new transcontinental rail- road. Henry Fonda, Claudia Cardi- nale, Jason Robards Jr. 1969. G & MAXI MOVIE: 'Superman III' (CC) G & Frime Time Wrestling G & Gentle Ben G & Odd Couple G & College Basketball: Pittsburgh at Syracuse G Prime News C) & G & G & D & G & Mousterpiece Theater G & Mouster 'Smith!' G & Mousterpiece Theater G & Mous	 MOVIE: The Stone K hard-headed cop tries to an elaborate plot to use N veterans to stage an undi- massacre. Charles Bronson, Balsam, Norman Fell. 1973 Make Me Laugh Best of Groucho Love Boat SportsCenter SportsCenter SportsCenter Sports Tonight 11:45 (D) (MAX) MOVIE: Birthday to Me' 12:00 (D) (I) ABC News Night (I) Hogan's Herces (I) Radio 1990 (I) Burns & Allen (I) College Bast Pittsburgh at Syracuse (I) Newsnight (I) Stage: The Misanthr 12:30 (S) (I) (I) Christian Chi Fund (I) Flash Gorden (I) Plash Gorden (I) Plash Gorden (I) Rabc News Night (I) Stage: The Misanthr (I) Bol MOVIE: Meter (I) Plash Gorden (I) ABC News Night (I) HBOI MOVIE: 'Meter (I) ABC News Night (I) HBOI MOVIE: 'Meter (I) ABC News Night (I) A
A swarm of African killer bees causes terror in New Orleans dur- ing Mardi Gras. Ben Johnson, Mi- chael Parks, Horst Buchholz. 1976. 3 SportsCenter 0 3 College Basketball Report 0 19 [HBO] MOVIE: 'Kidco' 19 [MAX] MOVIE: Mountain Family Robinson' TUESDAY 2/26/85 0AM 19 [MAX] — 'Say Amen, Sa 0AM 19 [MAX] — 'Yup in Arms' 0AM 19 [MAX] — 'Up in Arms' 0AM 19 [MAX] — 'Up in Arms' 0AM 19 [MAX] — 'Yup in Arms' 0AM 19 [MAX] — 'Kidco' 19 [MAX] — Mountain Fam 23 — 'From Disney with Love' 00PM 19 [MAX] — 'Superman III' 24 — 'Where the Sidewalk En 30PM 19 [HBO] — 'Tough Enough 0PM 19 [MAX] — 'Superman III' 24 — 'Where the Sidewalk En 30PM 19 [HBO] — 'Tough Enough 0PM 19 [HBO] — 'Metalstorm' 19 [MAX] — Westerner' 19 [MAX] — Westerner' 19 [MAX] — 'Westerner' 19 [MAX] — 'Westerner' 19 [MAX] — 'Westerner' 19 [MAX] — 'Westerner' 19 [MAX] — 'My Favorite Y 0PM 19 [MAX] — 'My Favorite Y 0PM 19 [MAX] — 'Westerner' 19 [MAX] — 'Up in Arms' 19 [MAX] — 'Up in Arms' 10 [HBO] — 'Kidco' 11 [HBO] — 'Kidco' 12 [HBO] — 'Kidco' 13 [HBO] — 'Kidco' 14 [HBO] — 'Kidco' 15 [HBO] — 'Kidco' 16 [HBO] — 'Kidco' 17 [HBO] — 'Astranger is Wath 15 [HBO] — 'Entity'	drews, Gene Tierney, Gary Merrill. 1950. December 2015 All-Star Game from Cleveland, OH 1:00 De MOVIE: 'Mr. Soft Touch' A gambler gets involved with a social BACOVIES somebody' ily Robinson' (CC) nds' 's nuy Talents' fear'	Year' 5:30 D [HBO] MOVIE: 'Kidco' EVENING 6:00 D 3 D 2 D 10 D 13 News D 13 News D 10 M*A*S*H D 17 Little House on the Prairie D 47 Love Connection D 35 MacNeil/Lehrer Newsl our D 23 Earth Explored D Beverly Hillbillies D 10 AXI MOVIE: 'Up in Arm D Cartoon Express D New! Animal World D Hot Potato D S Jeffersons D Mr. Wizard's World D Mr. Wizard's World D 10 NBC News D 23 Nightly Business Repo D 3 Joker's Wild D 10 NBC News D 23 Nightly Business Repo D 3 Joker's Wild D 10 D 10 NBC News D 23 Nightly Business Repo D 3 Joker's Wild D 10 D 10 NBC News D 10 D 10 NBC New	Watching' A killer holds hastages in the tunnels under New York's Grand Central Station. Rip Torn, Kate Mulgrew, James Naughton. 1982. G & O & O A-Team (CC) G & S & O & A-Team (CC) G & MOVIE: 'Once Upon a Time in the West' Gunslingers fight to ocquire a tract of land along the route of a new transcontinental rail- road. Henry Fonda, Claudia Cardi- nale, Jason Robards Jr. 1969. G & MAXI MOVIE: 'Superman III' (CC) G Prime Time Wrestling G & Gentle Ben G O Od Couple G College Basketball: Pittsburgh at Syracuse G Prime News C) S: G & O & O & O & O Fitsburgh at Syracuse G Prime News C) S: G & O & O & O G & O & O & O G & O G & O & O G & O	 MOVIE: The Stone K hard-headed cop tries to an elaborate plot to use N veterans to stage an undi- massacre. Charles Bronson, Balsam, Norman Fell. 1973 Make Me Laugh Best of Groucho Love Boat SportsCenter SportsCenter SportsCenter Sports Tonight 11:45 (D) (MAX) MOVIE: Birthday to Me' 12:00 (D) (I) ABC News Night (I) Hogan's Herces (I) Radio 1990 (I) Burns & Allen (I) College Bast Pittsburgh at Syracuse (I) Newsnight (I) Stage: The Misanthr 12:30 (S) (I) (I) Christian Chi Fund (I) Flash Gorden (I) Plash Gorden (I) Plash Gorden (I) Rabc News Night (I) Stage: The Misanthr (I) Bol MOVIE: Meter (I) Plash Gorden (I) ABC News Night (I) HBOI MOVIE: 'Meter (I) ABC News Night (I) HBOI MOVIE: 'Meter (I) ABC News Night (I) A
A swarm of African killer bees causes terror in New Orleans dur- ing Mardi Gras. Ben Johnson, Mi- chael Parks, Horst Buchholz. 1976. (2) SportsCenter 0 (2) College Basketball Report 00 (1) [HBO] MOVIE: 'Kidco' (1) [MAX] MOVIE: Mountain Family Robinson' TUESDAY 2/26/85 0AM (1) [MAX] — 'Say Amen, Sa 0AM (1) [MAX] — 'Say Amen, Sa 0AM (1) [MAX] — 'Say Amen, Sa 0AM (1) [MAX] — 'Up in Arms' 0AM (1) — 'The Savage Bees' 0AM (1) [MAX] — 'Superman III' (2) — 'Where the Sidewalk En 30PM (1) [MAX] — 'Superman III' (2) — 'Where the Sidewalk En 30PM (1) [HBO] — 'Taugh Enaugh 10PM (2) — 'Boomerang, Dag of Ma 10PM (2) — 'Boomerang, Dag of Ma 10PM (2) [MAX] — 'Westerner' 10PM (2) [MAX] — 'Westerner' 10PM (2) [MAX] — 'Westerner' 10PM (2) [MAX] — 'Westerner' 10PM (2) [MAX] — 'Up in Arms' 10PM (2) [MAX] — 'Up in Arms' 10PM (2) [MAX] — 'Up in Arms' 10PM (2) [HBO] — 'Entity' (1) — 'Once Upan a Time in t (1) [MAX] — 'Superman III' (1) [MAX] — 'Superman III'	drews, Gene Tierney, Gary Merrill. 1950. Aerobics-Badies in Motion 12:30 (1) [HBO] MOVIE: 'Tough Enough' (3) Soccer: 1985 MISL All-Star Game from Cleveland, OH 1:00 (1) MOVIE: 'Mr. Soft Touch' A gambler gets involved with a social S MOVIES (3) smebody' hily Robinson' (CC) nds' ' ' the West'	Year' 5:30 (1) [HBO] MOVIE: 'Kidco' EVENING 6:00 (1) (3) (3) (3) (3) (1) (1) (1) (3) News. (2) (4) M*A*S*H (2) (1) Little House on the Prairie (1) (2) Earth Explored (1) Severly Hillbillies (1) (MAX] MOVIE: 'Up in Arm (2) Cartoon Express (2) New! Animal World (2) Hot Potato (2) Jeffersons (2) Mr. Wizard's World (2) Mr. Wizard's World (3) (3) (6) (6) CBS News (4) (1) (1) (3) ABC News (4) (1) (1) (3) ABC News (4) (1) (1) ABC News (2) (2) Nightly Business Repo (3) (3) (3) (6) CBS News (4) (1) (1) ABC News (2) (2) Nightly Business Repo (3) (2) (3) Nightly Business Repo (4) Revco's World Class Wom (2) Showbiz Today (2) NICK ROCKS: Video to (0) 7:00 (3) Joker's Wild (4) (1) Entertainment Tonigh (5) (5) Three's Company (4) (2) Sole of the Century (3) (3) (1) Wheel of Fortu (3) S Nightly Business Repo (4) (2) Mightly Business Repo (3) Sole of the Century (3) (3) Ner's Wild (4) Entertainment Tonigh (5) (5) Three's Company (4) (2) Showhiz Today (2) NICK ROCKS: Video to (0) 7:00 (3) Joker's Wild (4) Entertainment Tonigh (5) (5) Three's Company (4) (2) Showhiz Today (2) Nick ROCKS: Video to (0) 7:00 (3) Joker's Wild (4) Entertainment Tonigh (5) (5) Three's Company (4) (2) Showhiz Today (2) Nick ROCKS: Video to (0) 7:00 (3) Joker's Wild (4) Entertainment Tonigh (5) (5) Three's Company (4) (2) Showhiz Today (2) Nick ROCKS: Video to (0) 7:00 (3) Joker's Wild (4) Entertainment Tonigh (5) (5) Three's Company (4) (2) Showhiz Today (5) (6) Three's Company (4) (2) Showhiz Today (5) (6) Three's Company (6) (7) (6) (7) Wheel of Fortu (7) (7) (7) (7) (7) (7) (7) (7) (7) (7)	Watching' A killer holds hostages in the tunnels under New York's Grand Central Station. Rip Torn, Kate Mulgrew, James Naughton. 1982. G B B G G A-Team (CC) G S B 23 Nova (CC) MOVIE: 'Once Upon a Time in the West' Gunslingers fight to acquire a tract of land along the route of a new transcontinental rail- road. Henry Fonda, Claudio Cardi- nale, Jason Robards Jr. 1969. S' G IMAXI MOVIE: 'Superman III' (CC) G Prime Time Wrestling G Gentle Ben G Odd Couple G College Basketball: Pittsburgh at Syracuse Prime News C) G Stage: The Misanthrope 8:30 G G G G G G Movies the Boss? (CC) Mousterpiece Theater G Pro Soccer: Minnesota at Wichita 9:00 G G G G G G Sector and Loud (CC) In G G G G G G G Sector and Loud (CC) In G G G G G G G Sector and Loud (CC) In G G G G G G G Sector and Loud (CC) In G G G G G G G G Sector and Loud (CC) In G G G G G G G Sector and Loud (CC) In G G G G G G G G Sector and Loud (CC) In G G G G G G G G Sector and Loud (CC) In G G G G G G G Sector and Loud (CC) In G S G G G G G Sector and Loud (CC) In G G G G G G G Sector and Loud (CC) In G G G G G G G G Sector and In G G G G G G G Sector and In G G G G G G G Sector and In G G G G G G G Sector and In G G G G G G G G Sector and In G G G G G G G G Sector and In G G G G G G G Sector and In G G G G G G G Sector and In G G G G G G G G Sector and In G G G G G G G G Sector and In G G G G G G G G Sector and In G G G G G G G G Sector and In G G G G G G G G Sector and In G G G G G G G G Sector and In G G G G G G G G G Sector and In G G G G G G G G Sector and In G G G G G G G G Sector and In G G G G G G G G Sector and In G G G G G G G G G Sector and In G G G G G G G G G Sector and In G G G G G G G G G G G Sector and In G G G G G G G G G G G G G G G G G G G	 MOVIE: The Stone K hard-headed cop tries to an elaborate plot to use A veterans to stage an under massacre. Charles Bronson, Balsam, Norman Fell. 1973 Make Me Laugh Best of Groucho Love Boat SportsCenter SportsCenter Sports Tonight 11:45 (D) IMAXJ MOVIE: Birthday to Me' 12:00 (D) (I) ABC News Night (I) College Bash Pittsburgh at Syracuse (I) Newsnight (I) Stage: The Misanthr (I) Stage: The Misanthr (I) Stage: The Misanthr (I) College Misanthr (I) College Bash (I) Plash Gordon (I) Play Your Best Golf (I) ABC News Night (I) Love That Bob (I) MOVIE: 'Meter (I) Play Your Best Golf (I) Scheme of Things (I) Love That Bob (I) MOVIE: 'Desiree' The Napoleon and his thwar love, the daughter of a schant, and how their later change the course of histo ion Brando, Jean Simmon Overon, Michael Rennie. (I) (II) II) Late Night (I) Married Joan (I) AII American Wrest (I) Married Joan (I) Crossfire (I) (I) II) News
A swarm of African killer bees causes terror in New Orleans dur- ing Mardi Gras. Ben Johnson, Mi- chael Parks, Horst Buchholz. 1976. SportsCenter 0 3 College Basketball Report 0 19 [HBO] MOVIE: 'Kidco' 19 [MAX] MOVIE: Mountain Family Robinson' TUESDAY 2/26/85 0AM 19 [MAX] — 'Say Amen, Sa 0AM 19 [MAX] — 'Up in Arms' 0AM 19 [MAX] — 'Superman III' 21 — 'The Savage Bees' 00AM 19 [MAX] — 'Superman III' 22 — 'From Disney with Love' 00PM 19 [MAX] — 'Superman III' 23 — 'From Disney with Love' 00PM 19 [MAX] — 'Superman III' 24 — 'Where the Sidewalk En 30PM 19 [MAX] — 'Superman III' 25 — 'Boomerang, Dog of Ma 10PM 19 [MAX] — 'Westerner' 19 [MAX] — 'Westerner' 19 [MAX] — 'Westerner' 19 [MAX] — 'Westerner' 19 [MAX] — 'Westerner' 10PM 19 [MAX] — 'Up in Arms' 10PM 19 [MAX] — 'Westerner' 10PM 19 [MAX] — 'Up in Arms' 10PM 19 [MAX] — 'Superman III' 10PM 19 [MAX] — 'Superman III' 10PM 19 [MAX] — 'Westerner'	drews, Gene Tierney, Gary Merrill. 1950. Aerobics-Bodies in Motion 12:30 II (HBO) MOVIE: 'Tough Enough' Soccer: 1985 MISL All-Star Game from Cleveland, OH 1:00 II MOVIE: 'Mr. Soft Touch' A gambler gets involved with a social SMOVIES 's omebody' (CC) nds' 's my Talents' /ear' ching' the West' (CC)	Year' 5:30 (1) [HBO] MOVIE: 'Kidco' EVENING 6:00 (1) (3) (2) (2) (3) (1) (1) (1) (1) News. (2) (4) M*A*S*H (2) (1) Little House on the Prairie (1) (2) Love Connection (1) (3) MacNeil/Lehrer Newsl our (2) (2) Earth Explored (1) Beverly Hillbillies (2) MAXI MOVIE: 'Up in Arm (2) Cartoon Express (2) New! Animal World (2) Hot Potato (2) Jeffersons (2) Prog Cont'd (2) Mr. Wizard's World (3) (1) (2) (3) (3) (2) (3) (4) (2) (3) (3) (2) (3) (4) (2) (3) (3) (2) (3) (5) (3) (3) (3) (2) (3) (5) (2) Nightly Business Repo (1) Gomer Pyle (2) EPCOT Magazine (2) Rifleman (2) Alice (3) Joker's Wild (4) Entertainment Tonigh (5) (7) 0 (3) Joker's Wild (4) Entertainment Tonigh (5) (7) Dallas (5) (6) Three's Company (4) Sale of the Century (3) Singhtly Business Repo (4) Sale of the Century (3) (3) Family Feud (4) Little House on the Prair (4) Radio 1990 (4) Carnival of Animals (5) Here Come the Brides (4) Barney Miller	Watching' A killer holds hostages in the tunnels under New York's Grand Central Station. Rip Torn, Kate Mulgrew, James Naughton. 1982. G G D TO A-Team (CC) D SS D 23 Nova (CC) MOVIE: 'Once Upon e Time in the West' Gunslingers fight to acquire a tract of land along the route of a new transcontinental rail- road. Henry Fonda, Claudia Cardi- nale, Jason Robards Jr. 1969. S' D [MAX] MOVIE: 'Superman III' (CC) G Prime Time Wrestling G Gentle Ben G Odd Couple D College Basketball: Pittsburgh at Syracuse Prime News C) Stage: The Misanthrope 8:30 G G D D Stage: The Misanthrope 8:30 G G D Stage: The Misanthrope 9:00 G G D D The Misanthrope 9:00 G G D D The Mischiker 10:00 G G D D The Mischiker 10:00 G G D D The Mischiker 10:00 G S D D The Mischiker 10:00 G C D D The Mischiker 10:00 G S D D The Mischiker 10:00 G C D D The Mischiker 10:00 C D D The Mischiker 10:00 C D D The Mischiker 10:00 C D D D The Mischiker 10:00 C	 MOVIE: The Stone K hard-headed cop tries to an elaborate plot to use A veterans to stage an under massacre. Charles Bronson, Balsam, Norman Fell. 1973 Make Me Laugh Best of Groucho Love Boat SportsCenter SportsCenter Sports Tonight 11:45 (D) IMAXJ MOVIE: Birthday to Me' 12:00 (D) (I) ABC News Night (I) College Bash Pittsburgh at Syracuse (I) Newsnight (I) Stage: The Misanthr (I) Stage: The Misanthr (I) Stage: The Misanthr (I) College Misanthr (I) College Bash (I) Plash Gordon (I) Play Your Best Golf (I) ABC News Night (I) Love That Bob (I) MOVIE: 'Meter (I) Play Your Best Golf (I) Scheme of Things (I) Love That Bob (I) MOVIE: 'Desiree' The Napoleon and his thwar love, the daughter of a schant, and how their later change the course of histo ion Brando, Jean Simmon Overon, Michael Rennie. (I) (II) II) Late Night (I) Married Joan (I) AII American Wrest (I) Married Joan (I) Crossfire (I) (I) II) News
A swarm of African killer bees causes terror in New Orleans dur- ing Mardi Gras. Ben Johnson, Mi- chael Parks, Horst Buchholz. 1976. B SportsCenter College Basketball Report College IMAX] MOVIE: Mountain Family Robinson' College Basketball Report College Basketball College Basketball Report College Basketball Report College College Basketball College Basketball Report College Basketball Report College Basketball Report College Basketball Report College College Basketball Report College Basketball Report College	drews, Gene Tierney, Gary Merrill. 1950. Aerobics-Bodies in Motion 12:30 II (HBO) MOVIE: 'Tough Enough' Soccer: 1985 MISL All-Star Game from Cleveland, OH 1:00 II MOVIE: 'Mr. Soft Touch' A gambler gets involved with a social SMOVIES 's omebody' (CC) nds' 's my Talents' /ear' ching' the West' (CC)	Year' 5:30 D [HBO] MOVIE: 'Kidco' EVENING 6:00 D 3 D 0 D 10 D 13 News. D 11 M*A*S*H D 17 Little House on the Prairie D 23 Earth Explored D Beverly Hillbillies OUT D 23 Earth Explored D Beverly Hillbillies D IMAXI MOVIE: 'Up in Arm D Cartoon Express D New! Animal World D Hot Potato D Jeffersons D Prog Cont'd D Mr. Wizard's World D Mr. Wizard's World D 10 NBC News D 23 Nightly Business Repo D 23 Nightly Business Repo D 23 Nightly Business Repo D Gomer Pyle D EPCOT Magazine D Revco's World Class Wom D Showbiz Today D NICK ROCKS: Video to D 7:00 D 3 Joker's Wild D 10 NBC News D 23 Nightly Business Repo D Gomer Pyle D EPCOT Magazine D Showbiz Today D NICK ROCKS: Video to D 7:00 D 3 Joker's Wild D 10 NBC News D 23 Nightly Business Repo D Gomer Pyle D EPCOT Magazine D Showbiz Today D NICK ROCKS: Video to D 7:00 D 3 Joker's Wild D 10 Wheel of Fortu D 35 Nightly Business Repo D 10 Wheel of Fortu D 35 Nightly Business Repo D 23 MacNeil/Lehrer News OUT D 35 Nightly Business Repo D 23 MacNeil/Lehrer News OUT D 35 Nightly Business Repo D 35 Nightly Business Repo	Watching' A killer holds hostages in the tunnels under New York's Grand Central Station. Rip Torn, Kate Mulgrew, James Naughton. 1982. G B D D A-Team (CC) G B D D A-Team (CC) G B D D MOVIE: 'Entity' MOVIE: 'Once Upon a Time in the West' Gunslingers fight to acquire a tract of land along the route of a new transcontinental rail- road. Henry Fonda, Claudia Cardi- nale, Jason Robards Jr. 1969. S' D IMAXI MOVIE: 'Superman III' (CC) G Prime Time Wrestling G Gentle Ben G Odd Couple G College Basketball: Pittsburgh at Syracuse Prime News C) S Stage: The Misanthrope 8:30 G A D D D Who's the Bass? (CC) Mousterpiece Theater G Pro Saccer: Minnesota at Wichita 9:00 G A D D D D Evergreen (CC) G B D D D Evergreen (CC) H D D The Mitchiker 10:00 G A D B D D Getting the Last Lough G 20 Club f D D Club f D D S Vietnam: A Television ort History th- D 23 Austin City Limits (D AAXI MOVIE: 'Westerner' D 23 Austin City Limits CD Club f D D D The Mitchhiker D D D D Evergreen D D D Club H D D The Mitchhiker D D D D The Mitchhiker D D D D The Mitchhiker D D D The Mitchhiker D D D D D D D D D D D D D D D D D D D	 MOVIE: The Stone K hard-headed cop tries to an elaborate plot to use A veterans to stage an under massacre. Charles Bronson, Balsam, Norman Fell. 1973 Make Me Laugh Best of Groucho Love Boat SportsCenter SportsCenter Sports Tonight 11:45 (D) IMAXJ MOVIE: Birthday to Me' 12:00 (D) (I) ABC News Night (I) College Bash Pittsburgh at Syracuse (I) Newsnight (I) Stage: The Misanthr (I) Stage: The Misanthr (I) Stage: The Misanthr (I) College Misanthr (I) College Bash (I) Plash Gordon (I) Play Your Best Golf (I) ABC News Night (I) Love That Bob (I) MOVIE: 'Meter (I) Play Your Best Golf (I) Scheme of Things (I) Love That Bob (I) MOVIE: 'Desiree' The Napoleon and his thwar love, the daughter of a schant, and how their later change the course of histo ion Brando, Jean Simmon Overon, Michael Rennie. (I) (I) II Sey on Hollywo (II) All American Wrest (I) Married Joan (I) Crossfire (I) (I) (I) II) News
A swarm of African killer bees causes terror in New Orleans dur- ing Mardi Gras. Ben Johnson, Mi- choel Parks, Horst Buchholz. 1976. 30 G2 College Basketball Report 400 G2 College Basketball Report 500 College Basketball Report 500 College	drews, Gene Tierney, Gary Merrill. 1950. B Aerobics-Bodies in Motion 12:30 B [HBO] MOVIE: 'Tough Enough' C Soccer: 1985 MISL All-Stor Game from Cleveland, OH 1:00 D MOVIE: 'Mr. Soft Touch' A gambler gets involved with a social B MOVIES (CC) nds' ' my Talents' // ching' the West' (CC) //	Year' 5:30 D [HBO] MOVIE: 'Kidco' EVENING 6:00 D 3 D 0 D 10 D 13 News. D 11 M*A*S*H D 17 Little House on the Prairie D 23 Earth Explored D 23 New! Animal World D 10 NAX! MOVIE: 'Up in Arm D 24 Forg Cont'd D 10 NBC News D 23 Nightly Business Repo D 23 Nock ROCKS: Video to D 7:00 D 3 Joker's Wild D 41 Entertainment Tonigh D 17 Dallas D 6 Three's Company D 17 Dallas D 10 Wheel of Fortu D 35 Nightly Business Repo D 10 Wheel of Fortu D 35 Nightly Business Repo D 10 Wheel of Fortu D 35 Nightly Business Repo D 13 Family Feud D 10 Wheel of Fortu D 35 Nightly Business Repo D 13 Family Feud D 10 Wheel of Fortu D 35 Nightly Business Repo D 23 MacNeil/Lehrer News our D 13 Family Feud D 13 Family Feud D 14 Here Come the Brides D 15 Here Come the Brides D 15 Here Come the Brides D 16 Here Come the Brides D 17 Dallas D 16 Here Come the Brides D 17 Dallas D 17 Dallas D 19 Wheel of Fortu D 13 Family Feud D 14 Here Come the Brides D 15 Here Come the Brides D 15 Here Come the Brides D 16 Here Come the Brides D 16 Here Come the Brides D 16 Here Come the Brides D 17 Dallas D 16 Here Come the Brides D 17 Dallas D 16 Here Come the Brides D 17 Here Douse on the Prain D 18 Here Come the Brides D 19 Here Come the Brides D 19 Here Come the Brides D 19 Here Come the Brides D 10 Here Douse on the Prain D 10 Here D 10 He	Watching' A killer holds hostages in the tunnels under New York's Grand Central Station. Rip Torn, Kate Mulgrew, James Naughton. 1982. B B D D A-Team (CC) D B S D 23 Nova (CC) D B S D 23 Nova (CC) D MOVIE: 'Once Upon a Time in the West' Gunslingers fight to acquire a tract of land along the route of a new transcontinental rail- road. Henry Fonda, Claudia Cardi- nale, Jason Robards Jr. 1969. S' B (MAX) MOVIE: 'Superman III' (CC) D Prime Time Wrestling D Odd Couple D Odd Couple D Odd Couple D Prime News C) ES Stage: The Misanthrope 8:30 B AT D T Who's the Boss? (CC) D Frime News C) ES Stage: The Misanthrope 8:30 B AT D T Movies the Boss? (CC) D T ES Mousterpiece Theater ES Pro Saccer: Minnesota at Wichita 9:00 B T D E College MOVIE: 'Smith! C) AT D T Stracture D Too Club t D:00 B T D T Evergreen (CC) D T ES MOVIE: 'Smith! C) TOO Club t D:00 B T D T Evergreen (CC) D T D Club t D:00 B T D T Evergreen (CC) D T D Club t D:00 B T D T Evergreen (CC) D T Evergreen (CC) D	 MOVIE: The Stone K hard-headed cop tries to an elaborate plot to use A veterans to stage an under massacre. Charles Bronson, Balsam, Norman Fell. 1973 Make Me Laugh Best of Groucho Love Boat SportsCenter SportsCenter Sports Tonight 11:45 (D) IMAXJ MOVIE: Birthday to Me' 12:00 (D) (I) ABC News Night (I) College Bash Pittsburgh at Syracuse (I) Newsnight (I) Stage: The Misanthr (I) Stage: The Misanthr (I) Stage: The Misanthr (I) College Misanthr (I) College Bash (I) Plash Gordon (I) Play Your Best Golf (I) ABC News Night (I) Love That Bob (I) MOVIE: 'Meter (I) Play Your Best Golf (I) Scheme of Things (I) Love That Bob (I) MOVIE: 'Desiree' The Napoleon and his thwar love, the daughter of a schant, and how their later change the course of histo ion Brando, Jean Simmon Overon, Michael Rennie. (I) (I) II Sey on Hollywo (II) All American Wrest (I) Married Joan (I) Crossfire (I) (I) (I) II) News
A swarm of African killer bees causes terror in New Orleans dur- ing Mardi Gras. Ben Johnson, Mi- choel Parks, Horst Buchholz. 1976. 3 SportsCenter 30 3 College Basketball Report 30 10 [HBO] MOVIE: 'Kidco' 10 [MAX] MOVIE: Mountain Family Robinson' TUESDAY 2/26/85 30AM 19 [MAX] — 'Say Amen, Sa 30AM 19 [MAX] — 'Say Amen, Sa 30AM 19 [MAX] — 'Yo in Arms' 30AM 19 [MAX] — 'Up in Arms' 30AM 19 [MAX] — 'Up in Arms' 30AM 19 [MAX] — 'Up in Arms' 30AM 19 [MAX] — 'Wo in Arms' 30AM 19 [MAX] — 'Kidco' 19 [MAX] — Mountain Fam 43 — 'From Disney with Lave' 400PM 19 [MAX] — 'Superman III' 41 — 'Where the Sidewalk En 430PM 19 [MAX] — 'Superman III' 41 — 'Where the Sidewalk En 430PM 19 [MAX] — 'Superman III' 430PM 19 [MAX] — 'Westerner' 30PM 19 [MAX] — 'Yesterner' 30PM 19 [MAX] — 'Yesterner' 30PM 19 [MAX] — 'Westerner' 30PM 19 [MAX] — 'Superman III' 9 [MAX] — 'Mesalstorm' 19 [MAX] — 'Mesalstorm'	drews, Gene Tierney, Gary Merrill. 1950. B Aerobics-Bodies in Motion 12:30 B [HBO] MOVIE: 'Tough Enough' C Soccer: 1985 MISL All-Stor Game from Cleveland, OH 1:00 D MOVIE: 'Mr. Soft Touch' A gambler gets involved with a social B MOVIES (CC) nds' ' my Talents' // ching' the West' (CC) //	Year' 5:30 (D [HBO] MOVIE: 'Kidco' EVENING 6:00 (D 3) (D	Watching' A killer holds hostages in the tunnels under New York's Grand Central Station. Rip Torn, Kate Mulgrew, James Naughton. 1982. G G G G G A-Team (CC) G G G G G A-Team (CC) G G G G G G S Nova (CC) G G G G G G S Nova (CC) G G G G G G G S Nova (CC) G G G G G G G G S S G G G Novel E 'Once Upon a Time in the West' Gunslingers fight to acquire a tract of land along the route of a new transcontinental rail- road. Henry Fonda, Claudia Cardi- nale, Jason Robards Jr. 1969. S' G IMAXI MOVIE: 'Superman III' (CC) G Prime Time Wrestling G Gentle Ben G Odd Couple G College Basketball: Pittsburgh at Syracuse Prime News C) G Stage: The Misanthrope 8:30 G G G G G G Mousterpiece Theater G Mausterpiece Theater G Mousterpiece Theater G Mousterpiece Theater G Mousterpiece Theater G Mousterpiece Theater G MoVIE: 'Smith! G 700 C G G G G G G G G G MoVIE: 'Smith! G 700 C G G G G G G G G Keview G Freeman Reports 10:00 G G G G G G G G G Keview G S Austin City Limits I MAXI MOVIE: 'Westerner' I MAX	 MOVIE: The Stone K hard-headed cop tries to an elaborate plot to use A veterans to stage an under massacre. Charles Bronson, Balsam, Norman Fell. 1973 Make Me Laugh Best of Groucho Love Boat SportsCenter SportsCenter Sports Tonight 11:45 (D) IMAXJ MOVIE: Birthday to Me' 12:00 (D) (I) ABC News Night (I) College Bash Pittsburgh at Syracuse (I) Newsnight (I) Stage: The Misanthr (I) Stage: The Misanthr (I) Stage: The Misanthr (I) College Misanthr (I) College Bash (I) Plash Gordon (I) Play Your Best Golf (I) ABC News Night (I) Love That Bob (I) MOVIE: 'Meter (I) Play Your Best Golf (I) Scheme of Things (I) Love That Bob (I) MOVIE: 'Desiree' The Napoleon and his thwar love, the daughter of a schant, and how their later change the course of histo ion Brando, Jean Simmon Overon, Michael Rennie. (I) (I) II Sey on Hollywo (II) All American Wrest (I) Married Joan (I) Crossfire (I) (I) (I) II) News
A swarm of African killer bees causes terror in New Orleans dur- ing Mardi Gras. Ben Johnson, Mi- chael Parks, Horst Buchholz. 1976. (1) SportsCenter 30 (2) College Basketball Report 100 (1) [HBO] MOVIE: 'Kidco' (1) [MAX] MOVIE: Mountain Family Robinson' TUESDAY 2/26/85 00AM (1) [MAX] — 'Say Amen, So 00AM (1) [MBO] — 'Metalstorm' (1) [MAX] — 'Up in Arms' 00AM (1) — 'The Savage Bees' 00AM (1) [MAX] — 'Superman III' (2) — 'Where the Sidewalk En 2:30PM (1) [MAX] — 'Superman III' (2) — 'Where the Sidewalk En 2:30PM (1) [HBO] — 'Tough Enough 00PM (1) — 'Mr. Soft Touch' 00PM (2) — 'Boomerang, Dog of Ma 30PM (1) [MAX] — 'Westerner' 30PM (1) [MAX] — 'Westerner' 30PM (1) [MAX] — 'Westerner' 30PM (1) [MAX] — 'Westerner' 30PM (1) [MAX] — 'Up in Arms' 00PM (2) [MAX] — 'Up in Arms' 00PM (3) [MAX] —	drews, Gene Tierney, Gary Merrill. 1950. B Aerobics-Bodies in Motion 12:30 B (HBO) MOVIE: 'Tough Enough' Enough' Came from Cleveland, OH 1:00 B MOVIE: 'Mr. Soft Touch' A gambler gets involved with a social B MOVIES somebody' (CC) nds' t' fear' ching' the West' (CC) 1' ay to Me'	Year' 5:30 (D [HBO] MOVIE: 'Kidco' EVENING 6:00 (D 3) (D	Watching' A killer holds hostages in the tunnels under New York's Grand Central Station. Rip Torn, Kate Mulgrew, James Naughton. 1982. G B D TO A-Team (CC) TO 35 EP 23 Neva (CC) TO 40 MOVIE: 'Entity' MOVIE: 'Once Upon a Time in the West' Gunslingers fight to acquire a tract of land along the route of a new transcontinental rail- road. Henry Fonda, Claudia Cardi- nale, Jason Robards Jr. 1969. TO 10 CO 10 Prime Time Wrestling 29 Gentle Ben 29 Odd Couple 20 College Basketball: Pittsburgh at Syracuse 29 Prime News C) C B Stoge: The Misanthrope 8:30 E G D TO 10 Evergreen (CC) 20 C C D TO 20 Frontline (CC) 20 C D TO 20 Frontline (CC) 21 S D TO 23 Frontline (CC) 22 Stoget The Reports 10:00 E G D TO 23 Frontline (CC) 29 MOVIE: 'Smith!' 20 700 Club 41 CD 700 Club 51 CD 23 Austin City Limits 10:00 E G D TO 13 Getting the Last Lough 23 Austin City Limits 10:00 E G TO INN News 29 Portrait With Scenes Edward Albee 10:30 E TO INN News 29 Portrait With Scenes Edward Albee 10:30 E TO INN News 29 Portrait With Scenes Edward Albee 10:30 E TO INN News 20 Forenait With Scenes Edward Albee 10:30 E TO INN News 29 Portrait With Scenes Edward Albee 10:30 E TO INN News 20 Super Bouts of the 80's 10:45 ED DTV 11:00 E C MAX Aveent	 MOVIE: The Stone K hard-headed cop tries to an elaborate plot to use A veterans to stage an under massacre. Charles Bronson, Balsam, Norman Fell. 1973 Make Me Laugh Best of Groucho Love Boat SportsCenter SportsCenter Sports Tonight 11:45 (D) IMAXJ MOVIE: Birthday to Me' 12:00 (D) (I) ABC News Night (I) College Bash Pittsburgh at Syracuse (I) Newsnight (I) Stage: The Misanthr (I) Stage: The Misanthr (I) Stage: The Misanthr (I) College Misanthr (I) College Bash (I) Plash Gordon (I) Play Your Best Golf (I) ABC News Night (I) Love That Bob (I) MOVIE: 'Meter (I) Play Your Best Golf (I) Scheme of Things (I) Love That Bob (I) MOVIE: 'Desiree' The Napoleon and his thwar love, the daughter of a schant, and how their later change the course of histo ion Brando, Jean Simmon Overon, Michael Rennie. (I) (I) II Sey on Hollywo (II) All American Wrest (I) Married Joan (I) Crossfire (I) (I) (I) II) News

Dragnet

Benson

E Steve Allen's Comedy Room

Browl'

3:30AM 2 - The Bottom of the Bottle

3:45AM (B [HBO] - 'Tough Enough'

4:00AM (MAX) - 'Deadly Force'

1 47 Odd Couple 5 Tony Brown's Journal 23 Computer Chronicles PH. (616) 897-5880 (HBO] MOVIE: 'The Big

(2) Love That Bob AOVIE: 'Imitation of Life' Ala Carte' The friendship and problems of two women, one black and one white, the Rich and who go into business together. Lana Turner, John Gavin, Juanita II: Momphis at Moore, 1959. 63 USFL Football: Memphis at I: Tenko an Antonio 1:00 (13 Eye on Hollywood iewhart (HBO) MOVIE: 'Dector Cogney and B Gat Rich with Real Estate A | Married Joan Crossfire World War II: Tenko n at the Zoo B MOVIE: 'Breakfast IE: 'Frances' 1:15 Tiffony's' A young girl lives by her wits and charm and chases the blues by visiting Tiffany's. Audrey Hepburn, George Peppard, Patrica Undercover: f Children in Neol, 1961. 1:30 (B) (B) News 13 News/Sign Off Dobie Gillis Newsnight Update A 'orroz to tao (3) CBS News Nightwatch orro adopts the Milestones of Progress combat outlaws (8) More Real People g telegraph lines. Pamela Blake, **Bachelor** Father The Old Men at the Zoo 00 (8) (8) (8) (MAX) MOVIE: 'Little 2:15 Darlings' 2:30 Sports Latenight (HBO] MOVIE: "Betrayal" 2:45 Adam Smith's 3:00 Pro Tennis: BMW Championships 2 700 Club ild of Glass' B INN News Freeman Reports ncinnati Onedin Line MOVIE: 'Cyberg 2087' 3:30 small ruling class dominates a world Simon & Simon consisting of beings who are part man and part machine. Michael and Hutch Rennie, Wendell Corey, Eduard Fronz, 1967. lest of Carson D Zane Grey Theatre D College Basketball Report (23) Latenight 3:45 [MAX] MOVIE: 'Under Fire 4:00 B MOVIE: 'Wyoming Outlaw 'Brady's The Bodmen ride down innocen victims. John Wayne, Ray Hutton. 1939. Aczda SportsLook News Overnight 4:30 (HBO] MOVIE: 'Hommett' ws Nightline D Ross Begley D Numero Uno: Track & Field

The earliest known contract for fire insurance was America: Utah signed by 101 people in AcMillon & Wife Hamburg, Germany, in 1591. There were no preof The Game miums, but the signers Late Night with promised to pay up to 10 thalers to any fellow ws Nightline member who suffered fire /IE: 'Slayground' damage.

			15
v ots of Luck'		13 News/Sign Off MOVIE: 'The Lost Command'	
Show		A dedicated military man, involved in the French-Algerian conflict,	
Fall Gun		clashes with his superiors. Anthony Quinn, Alain Delon, Claudia Cardi-	di.
Fall Guy		nale. 1966.	
y and Hutch Five-O	1.45	D Newsnight Update	
Tonight Show 23 Latenight	1:45 2:00	[MAX] Assaulted Nuts [MAX] Assaulted Nuts [] ③ CBS News Nightwatch [] ⑧ More Real People	
Miller		(HBO) MOVIE: 'Escape from New York'	
he Stone Killer' A op tries to unravel		Wrestling TNT Bachelor Father	
lot to use Vietnam ge an underworld		1 Winning Golf	
les Bronson, Martin n Fell. 1973.		Portrait With Scenes: Edward Albee	
Laugh	2:30	D [MAX] MOVIE: 'Now and Forever'	
oucho		Blondie	
ter sight		SportsCenter Sports Latenight	
MOVIE: 'Happy	3:00		
le' lews Nightline		2 700 Club	
's Heroes		Top Rank Boxing from	
llen		Atlantic City, NJ Freeman Reports	
je Basketball: Syracuse		1 Citadel	
t e Misanthrope	3:30	Bottle' The alcoholic brother of a	
) Columbo		social-climbing Southerner enrages	
istian Children's		the town. Van Johnson, Joseph Cotton, Ruth Roman. 1956.	
Gordon Of The Game	3:45	(HBO) MOVIE: 'Tough Enough'	
Late Night with	4:00	D (MAX) MOVIE: 'Deadly	۲
lews Nightline		2 News Overnight	
VIE: 'Metalstorm' Best Golf	4:15 4:30		
f Things Bob	4:45		
esiree' The story of			
his thwarted first ther of a silk mer-			
their later meetings urse of history. Mar-			
ean Simmons, Merle cel Rennie. 1954		V	
n Hollywood	-		
ican Wrestling Joan		faucet with its nozzle	
		ent downward is called a bcock.	A
			10
			1
		WEDDING PHOTOGRAPHY	
		PORTRAITS	
) aintra		Deala	-
lainbo	W	MOTO	
PETE AND LO			
97-5880		10977 WOODBUSHE	Ø
		LOWELL, MI 49331	
9.14.9.10			4
			SI N
			and the second second

3:30AM 2 - 'Panic in the City' 4:00AM 1 [MAX] - 'Cuje'



(6) Three's Company 47 Sale of the Century
 B B B B Wheel of Fortune (1) (3) Nightly Business Report (2) MacNeil/Lehrer Newsh-[HBO] Day to Day Affairs D Little House on the Prairie MOVIE: 'Miracle of the Here Come the Brides You Can't Do That On TV (3) (1) (1) Jeopardy (1) Anything for Money B Name That Tune
 B Wild World of Animals NBA Basketball: Chicago at D Inside the PGA Tour

Basketball: Northwestern at Michigan State (1) (47) MOVIE: 'A Fistful of Dollars' Rival gangs fight for control of a Mexican border town and the money to be made there. Clint Eastwood, Marianne Koch, W. Lukschy. 1967. Heaven (CC) (1) (3) (2) (2) Survival Special

[HBO] MOVIE: 'Finnegan

Vanderbilt at Mississippi (MAX) MOVIE: 'Eddie

 Flipper
 MFL's Greatest Moments: **Best-Ever Quarterbacks**

(P) (23) Great Performances Live From Lincoln Center D NHL Hockey: Buffalo at St.

Mousterpiece Theater Year of the French (3) MOVIE: "Still of Night' A psychiatrist is drawn into

patients. Meryl Streep, Roy Scheider, Josef Sommer. 1982. (1) (1) (1) Facts of Life (CC) (2) (2) Skating 1 35 1 23 Skating

Spectacular 1985

(1) (1) Sale of the Century (1) (1) (1) Wheel of Fortune

(1) (35) Nightly Business Report (2) 23 MacNeil/Lehrer Newsh-D Little House on the Prairie B MOVIE: 'Lots of Luck' Here Come the Brides You Can't Do That On TV 3 10 10 Jeopardy

(47) Tic Tac Dough

35 Wild World of Animals
 13 PM Magazine

ESPN's Speedweek

Dangermouse 3 3 6 Magnum, P.I. 4 1 1 MOVIE: "Neighbors' (CC) A conservative businessman finds his life coming unglued when a troublemaker moves in next door. John Belushi,

(17) MOVIE: 'Alien Attack' Martin Landau, Barbara Bain. (47) MOVIE: 'Off the Minnesota Strip' After hustling on the streets of New York City, a runaway girl returns home to find her

new beginning rather strange. Hal Holbrook, Michael Learned, Mare Winningham, 1980. (3) (3) (10) Cosby Show (11) (35) Undersea World of

HBO MOVIE: 'C.H.O.M.P.S' Portrait of America: Utah (MAX) MOVIE: 'Big Chill' College Basketball:

Circus MOVIE: 'The Big Sleep' Detective Phillip Marlowe is embroiled in blackmail, murder and under-

Sarah Miles, James Stewart. 1978.

23 M.S.U. Magazine B Mousterpiece Theater

(8) (8) (10 Cheers

35 Mystery! (CC) B 23 Living Planet B NBA Basketball: Los

Angeles Lakers at Phoenix B Wonderful World of Disney

Top Rank Boxing from Las

Vegas, NV Freeman Reports

College Basketball: Georgetown at St. John's Freeman Reports B B D TO Sara 9:30 (MAX) Album Flash: Crystal 10:00 (1 (1) (13) Arthur Hailey's Hotel (CC) (6) Charles in Charge 47 INN News
 3 0 10 St. Elsewhere 0 35 0 23 My Heart, Your Heart (CC) (HBO) MOVIE: 'Lonely Guy' Black History Month Sp. (MAX) MOVIE: 'Richard Pryor: Here and Now' News Evening News 10:15 @ To Be Announced 10:30 INN News 5) E/R 47 Love That Bob **Defense that Defends** 2 At the Met 10:45 DTV 11:00 3 3 6 6 8 8 10 10 3 News 1) M*A*S*H 17) Seep 47) Odd Couple 35 Star Performance 23 Presentel B MOVIE: 'Too Late the Hero' Two soldiers out to capture a Japanese-occupied island engage in a battle of wits with the enemy. Michael Caine, Cliff Robertson, Henry Fonda, 1970. B MOVIE: 'Gold Rush' Bill Cosby Show WKRP in Cincinnati D College Basketball: North Carolina at Georgia Tech Moneyline **Romantic Spirit** (3) (3) (6) Magnum, P.I. (41) Taxi **2** Starsky and Hutch 7 47 Hawaii Five-O 3 8 10 10 Tonight Show 1 35 19 23 Latenight America 13 Barney Miller [HBO] MOVIE: 'D.C. Cab' D (MAX) MOVIE: 'First Blood' Aake Me Laugh Best of Groucho D Love Boat

Sports Tonight 12:00 (1) ABC News Nightline 13 Hogan's Heroes Radio 1990 Burns & Allen Newsnight Now Get Out of That 12:15 @ Pay Day

12:30 C (3) C (6) MOVIE: 'Passage An American family is lead on a perilous escape from Nazioccupied France by the underground. Anthony Quinn, James Mason, Patricia Neal. 1979. (1) Eve on Hollywood

(17) Flash Gordon A7 Name Of The Game
 B
 D
 D
 Late Night with David Letterman B 13 ABC News Nightline D Seeing Stors D Love That Bob MOVIE: 'The Laughing Policeman' A police detective breaks all the rules to find the man who murdered his partner and eight other people on a San Francisco bus. Walter Matthau, Bruce Dern. 1973. D Year of the French (13) Eye on Hollywood Make it Microwave 1 Married Joan College Basketball: Northwestern at Michigan D Crossfire E Freud 1:15 (HBO] MOVIE: 'Bod Boys' [MAX] MOVIE: 'Fiona' 1:30 (8) News B 13 News/Sign Off Japan Today
 Dobie Gillis B Newsnight Update 1:45 D MOVIE: 'The World of Susie Wong' An American artist in Hong Kong falls for a beautiful girl. William Holden, Nancy Kwan, Laurence Naismith, 1961. 2:00 🕑 (3) CBS News Nightwatch B More Real People NHL Hockey: Buffalo at St. Louis Bachelor Father 2:15 To Be Announced 2:30 (MAX) MOVIE: 'Nightmares 9 Blondie Sports Latenigh E At the Met 3:00 2 700 Club TO INN News 3 SportsCenter Freeman Reports Romantic Spirit 3:15 (HBO) MOVIE: 'Timerider' 3:30 A MOVIE: 'Go West, Young Man' A movie star's adventures, while on a personal appearance tour, are portrayed. Mae West, Warren William, Randolph Scott 1936. Mazda SportsLook 2 Inside the PGA Tour 4-00 2 News Overnight 4:30 D That Girl (MAX) MOVIE: '10 to Midnight' Ross Bagley Bianchi Cup VI The Astro Dome in Houston is kept at a constant 74 degrees F. by an air-conditioning system. If on a humid day this system were turned off and warm air were allowed to enter.

it would rain in the stadium.

9:30 (B) (B) (D) (D) Night Court	17 Flash Gordon
(HBO) Coming Attractions	(47) Name Of The Game (3) (3) (10) Late Night with
10:00 🖲 🕄 🗊 🙆 Knot's Landing	David Letterman
(CC)	(1) ABC News Nightline
(1) (1) (13 20/20 (CC)	Sports Camera Int'l
17 Jeffersons 47 INN News	Carnival of Animals
(B) (D) (10 Hill Street Blues	D Love That Bob
(D) 35 Sportsweek	MOVIE: 'High Velocity'
(P) 23 Undersea World of	When a top executive with a global
Jacques Cousteau	corporation is kidnapped, a Viet-
(HBO) MOVIE: 'Betrayal'	nam veteran is recruited to bring the hostage back alive. Britt Ek-
(MAX) MOVIE: 'Dracula'	land, Keenan Wynn.
Sports Camera Int'l	12:45 D MOVIE: 'Legend of the Lost'
Five Mile Creek News	Two men and a girl search for trea-
D Evening News	sure and a lost city in the Sahara
10:30 (1) INN News	desert. John Wayne, Sophia Loren,
47 Love That Bob	Rossano Brazzi. 1957.
(1) (35) Michigan Outdoors	Poets/Writers
Motoworld	1:00 (13) Eye on Hollywood (2) Tennis Magazine
Superstar	I Married Joan
11:00 1 3 1 6 1 8 1 10	@ Crossfire
(1) M*A*S*H	🕲 Verdi 'Manzoni' Requiem
D 12 Seep	1:30 🚯 🚯 News
1 Odd Couple	13 News/Sign Off
(1) (35) Every Child a Wanted	C Motoworld
Child	C Dobie Gillis
(2) American Interests	1:45 (HBO) Willie Nelson's Texas
Gong Show	Party
MOVIE: 'North Avenue	(MAX) MOVIE: 'Sensuous
Firegulars'	Nurse'
Bill Cosby Show WKRP in Cincinnati	2:00 🗐 ઉ CBS News Nightwatch
Moneyline	(B) More Real People
Philobolus	D. Putnam Outdoors
11:15 Breaking the Spell: A U.S.	Bachelor Father
Soviet Dialogue	2:30 D Conversations w/Fred
11:30 📵 🗿 🙆 🙆 Night Heat	Lewis
(1) Taxi	2 Blondie
(17) Starsky and Hutch (17) Hawaii Five-O	2 SportsCenter
(B) (D) (D) Tonight Show	Sports Latenight
(D) 35 (D) 23 Latenight	2:45 (B [HBO] MOVIE: 'South
America	Pacific'
(13) Barney Miller	MoviE: 'The Flim-Flam Man' A con artist gives a young
(HBO] MOVIE: 'Yenti' (CC)	man who is AWOL a course in flim-
Make Me Laugh	flamming. George C. Scott, Sue
Best of Groucho	Lyon, Michael Sarrazin, 1967.
Love Boat SportsCenter	3:00 🗐 College Basketball:
B Sports Tonight	Tennessee at Kentucky
12:00 (1) ABC News Nightline	@ 700 Club
(B) (13) Hogan's Heroes	INN News
IMAXI MOVIE: 'Lone Wolf	ESPN's Horse Racing
McQuade'	Weekly
(3) Radio 1990	Freeman Reports Philobolus
Burns & Allen	3:15 (MAX) Eros America
College Basketball: USC at UCLA	3:30 B MOVIE: 'Panic in the City' A
2 Newsnight	National Bureau of Investigation
D Performers' Showcase	agent discovers a conspiracy to
12:30 3 3 6 MOVIE: 'Cry	start World War III. Howard Duff,
Rope' An examination of rape	Linda Cristal, Anne Jeffries. 1968.
from varying points of view. An-	College Basketball: USC at UCLA
drea Marcovicci, Peter Coffield.	4:00 (MAX) MOVIE: 'Cujo'
1973.	News Overnight
(1) (1) Christian Children's	4:30 B Ross Bogley
Fund	

The Chinese claim to have invented the toothbrush in 1498-and it appears to be basically the same as the modern brush.

	S SPORTS AT	
FRIDAY 2/22/85	10:00AM 🕢 — College Basketball: Purdue at Indiana 12:00PM 🕖 — Aerobics-Bodies in Motion	11:30PM 🕢 — SportsCenter 12:00AM 🙆 — College Basketball: USC at UCLA
30AM 2 - Aerobics-Bodies in Motion	12:30PM I - ESPN's Ringside Review 1:00PM I - USFL '85	2:00AM 2 - ESPN's Speedweek
00AM 😰 — SportsCenter 30AM 🙆 — Revco's World Class Women	1:30PM 👜 — College Basketball: Georgia Tech at Duke	3:00AM (- College Basketball: Tennessee at Kentucky
200AM 🕢 — PKA Full Contact Karate- World Light Heavyweight Cham- pionship	5:30PM @ - Mazda SportsLook	3:30AM (D) — College Basketball: USC at UCLA
30AM 2 - ESPN's Horse Racing Weekly	6:00PM 🙆 — College Basketball Report 6:30PM 🙆 — SportsCenter	
BOPM 2 - ESPN's Speedweek	7:00PM 2 - College Basketball: Connecticut at Boston College	
IPM I — College Basketball: UCLA at California	9:00PM 2 - USFL Football: Memphis at San Antonio	DAYTIME
PM 2 - Top Rank Boxing from Atlantic City, NJ	12:00AM 🙆 — SportsCenter 12:30AM 🙆 — USFL Football: Memphis at San Antonio	
IPM I — Mazda SportsLook IPM I — NBA Basketball: Detroit at Philadelphia	3:00AM (- Pro Tennis: BMW Championships	
Co - SportsCenter	3:30AM 🙆 — College Basketball Report 4:00AM 🐵 — Mazda SportsLook	MORNING AFTERNOON 5:00 (B) Happy Days Again 12:00 (B) (3) Accent
- USFL '85	4:30AM 🙆 — Numero Uno: Track & Field	D Varied Programs D (1) Ryan's Hope
PM I - Wrestling TNT - Action Sports of the 80's	TUESDAY 2/26/85	5:30 🚯 🕕 Laverne & Shirley & Co. 👘 🚯 🚯 🔃
PM 2 - Skiing: 1985 World Freestyle Invitational from Breckinridge,		19 Jim Bakker News Jimmy Swaggart 23 @ Varied Pro
PM 🕘 — Friday Night Boxing	9:00AM 2 - SportsCenter	6:00 (CBS Early Morning News (CS) (CS) (CS) (CS) (CS) (CS) (CS) (CS)
PM I - USA Mabil Indoor Track and Field Championships PM - Caesar's Tahoe Billiards Classic	9:30AM 2 — College Basketball Report 10:00AM 2 — College Basketball: Connecticut at Boston College	O 41 Morning Stretch O Movie O 0 20 Minute Workout O Ben Casey
PM 2 - SportsCenter	12:00PM 2 - Aerobics-Bodies in Motion	47 700 Club B Family B NBC News at Sunrise B Take 2
DAM 🕢 — Top Rank Boxing from Atlantic City, NJ AM 🕐 — SportsCenter	12:30PM 2 - Soccer: 1985 MISL All-Star Game from Cleveland, OH 2:30PM 2 - Tennis: Davis Cup Championship 1984	12:30 (13) Jimmy Swaggart 12:30 (13) (13) (13) (15) (15) (15) (15) (15) (15) (15) (15
M 🕢 — Mazda SportsLook	3:30PM (- USFL Football: Memphis at San Antonio	(MAX) All-Day Movies (1) (1) Loving (2) (2) Leave It to Ber
M C — Fitness Magazine M C — ESPN's Speedweek	6:30PM C — Revco's World Class Women 7:00PM C — SportsCenter	Good Morning Mickey! Good Morning Mic
M 🙆 — Caesar's Tahoe Billiards Classic	7:3CPM 2 - Winning Golf	Abbott and Costello Tomorrow Business Times on ESPN 1:00 1
SATURDAY 2/23/85	8:00PM D — Prime Time Wrestling College Basketball: Pittsburgh at Syracuse	6:30 (3) (5) (6) CBS Early (7) Trapper John,
	8:30PM 🖾 — Pro Soccer: Minnesota at Wichita	Morning News CD (1) ABC News This CD (1) Days of CD (1) Days of CD (1) ABC News This CD (1) Days of CD (1) Days
M 🙆 — College Baseball '85: Florida at Miami M 🙆 — SportsCenter	10:30PM 2 - Super Bouts of the 80's	Morning (CC) (2) CBN Theater (2) (8) News (2) News
M 10 — Championship Wrestling from Georgia AM 15 (17) — Championship Wrestling	11:30PM 2 - SportsCenter 12:00AM 2 - College Basketball: Pittsburgh at Syracuse	130 10 News at Sunrise 1:30 10 3 10 6 As the second
- ESPN's Horse Racing Weekly	1:00AM (- All American Wrestling	Aerobics (1) Gilligan's Islan SuperStation Funtime (2) Varied Programs
AM 🙆 — ESPN's Speedweek AM 🙆 — Tennis: Davis Cup Championship 1984	2:00AM D - Wrestling TNT	Mickey Mouse Club 2:00 41 4
PM @ - Best Kicks of '84 - PKA Full Contact Karate	2:30AM 2 - SportsCenter	Faith 20 Gath 20
M B B D 10 — College Basketball: Oklahoma at Kansas M B B 6 — College Basketball: St. John's at Syracuse or	3:00AM I — Pro Tennis: BMW Championships I — Top Rank Boxing from Atlantic City, NJ	7:00 (3) (6) CBS Morning (23 Latenight Ame
Virginia at Memphis State	WEDNESDAY	(1) (1) Good Morning (2) Movie
 College Basketball: Georgia Tech at Duke (17) — U.S. National Ski Championships 	2/27/85	D 17 1 35 19 23 Varied Burnett and
D - College Basketball: LaSalle at DePaul	5:30AM 2 - Aerobics-Bodies in Motion	Programs 22 News Day 22 Today's Special
5 (17) - College Basketball: Ferris State at Grand Valley State	9:00AM 2 - SportsCenter 9:30AM 2 - Soccer: 1985 MISL All-Star Game from Cleveland OH	(1) (1) (1) Today 2:30 (1) (1) (2) (1) (2)
10 – SportsWorld	11:30AM @ - Mazda SportsLook	Good Morning Mickey! Andy Griffith Superbook Good Adventures of Blace
 4 — Pro Tennis: La Quinta Men's Semi-finals A 3 — PGA Golf: Doral Open 	12:00PM 🕢 — Aerobics-Bodies in Motion 12:30PM 🕢 — College Baseball `85: Texas at Arizona State	Adventures of Black Beauty 3:00 (3) (5) (6) Guiding (2) Adventures of Black Beauty (2) (1) (2) (3) (6) Guiding (2) (1) (2) (3) (6) (6) (6) (6) (6) (6) (6) (6) (6) (6
 USFL '85 G G - College Basketball: Purdue at Indiana 	3:30PM 2 - PKA Full Contact Karate- World Light Heavyweight Cham-	7:30 (17) Fat Albert (17) Heathcliff (17) Underdog (17) Scooby Doo
- College Basketball: Brigham Young at Notre Dame	5:00PM (Revco's World Class Women)	35 To Life! 35 To Life! 37 Weather 37 Used ther 38 Used ther 39 Used there 39 Used there 39 Used there 39 Used there
 26 — College Basketball: Purdue at Indiana M 3 3 — CBS Sports Saturday 	5:30PM (2) — ESPN's Ringside Review 6:30PM (2) — Mazda SportsLook	Mousercise Mousercise Meartlight City
(41) (13) — Wide World of Sports W (10) — World Championship Wrestling	7:00PM @ - SportsCenter	Terry Tunes I Dream of Jeanni
1 - College Basketball: Clemson at North Caroling	7:30PM 🙆 — NBA Basketball: Chicago at Detroit @ — Inside the PGA Tour	7:45 1 35 Weather Dassie
M (17) — High School Basketball Wild Card Playoff: Teams To Be Announced	8:00PM 5 (17) 6 6 — College Basketball: Northwestern at Michigan	8:00 🕢 (17) Inspector Gadget 👘 🕢 He-Man &
M 25 — SportsCenter M 25 — Mazda SportsLook	College Basketball: Vanderbilt at Mississippi	COMPARENT CONTRACTOR CONTRAC
M 5 17 6 6 - College Basketball: Michigan at Michigan	O — NFL's Greatest Moments: Best-Ever Quarterbacks 8:30PM O — NHL Hockey: Buffalo at St. Louis	Donald Duck Presents Waried Programs
State — College Basketball: Michigan at Michigan State	9:00PM 2 - College Basketball: Georgetown at St. John's	Cartoons Cartoons Scooby Doo Bozo Show Belle & Sebastian 4:00 Cartoons Control Cartoons
PM 2 - SportsCenter	11:00PM 🕢 — College Basketball: North Carolina at Georgia Tech 1:00AM 🙆 — College Basketball: Northwestern at Michigan State	8:15 12 23 Form Day
PM 🕝 — College Basketball: BYU at Notre Dame M 🕢 — USFL '85	2:00AM 🔄 — NHL Hockey: Buffalo at St. Louis	(1) (47) Inspector Gadget Universe
M 🙆 - SportsCenter	3:00AM 🙆 — SportsCenter 3:30AM 🙆 — Mazda SportsLook	D I Love Lucy Prairie
M 🕢 — World of Auto Racing: 1984's Dashes and Smashes M 🕢 — College Basketball: Michigan at Michigan State	4:00AM 2 - Inside the PGA Tour	1 Flipper (B) (B) Charlie's Ange
SUNDAY	4:30AM 🙆 — Bianchi Cup VI	9:00 🚯 🕄 Tic Tac Dough 🚯 🚯 🕄 Sesar
2/24/85	THURSDAY 2/28/85	17 Time Machine (B) (13 People's Court
M 🕢 — College Basketball: Clemson at North Carolina M 🕼 — SportsCenter	5:00AM 2 - ESPN's Ringside Review	GD Flintstones GD Room 222
M 2 - College Basketball: BYU at Notre Dame	5:30AM C - Aerobics-Bodies in Motion 9:00AM C - SportsCenter	(1) (35) Instructional Programs (2) Block Busters
AM 2 — Fly Fishing - Joe Humphreys PM 3 3 6 — NBA Basketball: Los Angeles Lakers at New	9:30AM 🙆 — Mazda SportsLook	B 23 Sesame Street (CC) B Superfriends Waltons Waltons
York	10:00AM C — College Basketball: Northwestern at Michigan State 12:00PM D — Aerobics-Bodies in Motion	Movie You Can't Do Tha Gilliope 4:30 Gilliope
B — Bowling — All American Wrestling	12:30PM 2 - Caesar's Tahoe Billiards Classic	You and Me, Kid Dobie Gillis O WKRP in Cinct
2 - SportsCenter Plus	1:30PM 🙆 — ESPN's Ringside Review 2:00PM 🙆 — College Basketball: North Carolina at Georgia Tech	SportsCenter Daywatch Daywatch SportsCenter Daywatch Daywa
PM 1 — NFL Superstars PM 1 — Racing: Richmond 400	4:00PM - College Basketball: Georgetown at St. John's	9:30 Body Language Candid Camera Mickey Mouse Cl
M (1) (1) - College Basketball: Georgia at Kentucky	6:00PM C — Fitness Magazine 6:30PM G — ESPN's Morse Racing Weekly	GO (17) Super Password GO Face the Music GO (47) Bultwinkle GO Heathcliff
M (41) — Sportsbeat	7:00PM @ - SportsCenter	Bachelor Father S:00 Sest of Dating
College Basketball: Wake Forest at Maryland M	8:00PM 🕘 — College Basketball: Tennessee at Kentucky	Beverly Hillbillies G 41 What's Happe Varied Programs G 17 Wonder Wom
M 3 3 6 6 - CBS Sports Sunday	9:00PM 1 - NBA Basketball: Los Angeles Lakers at Phoenix - Top Rank Boxing from Las Vegas, NV	10:00 (3) (3) (6) \$25,000 Pyramid (6) (6) Barney Miller (7) Jim Bakker (7) Alice
 (41) — USFL Football: New Jersey at Birmingham M (10) — College Basketball: Louisville at UCLA 	Top came coving nom cus vegas, ny	O 47 Dating Game O 8 Diff'rent Strok O 8 Sally Jessy Raphael O 9
Pro Tennis: La Quinta Men's Semifinals		D 10 Time Machine D 35 Mr. Rogers' Neighbor- hood C 3 Mr. Rogers' Neighbor-
M College Basketball: North Carolina State at Virginia M College Basketball: North Carolina State at Virginia	AV 1359 GOV	hood (23 3-2-1, Contact (13 Divorce Court (13 WKRP in Cinc)
M 🔟 — NBA Basketball: Boston at Indiana	A some the	[MAX] All-Day Movies [D Leave It to Beave Good Morning Weights
M Contraction - Soccer: 1985 MiSL All-Star Game from Cleveland, OH M Contraction - SportsCenter		Movie Donald Duck Pres
M 👩 (17) — World Cup Skiing: U.S. Championship	Among certain Indian tribes, warriors were allowed to	Waltons Dukes of Hazzard 10:30 (1) (1) (1) (1) (1) (1) (1) (1) (1) (1)
2 — College Baseball '85: Texas at Arizona State PM D — SportsCenter	drink only through a straw, not directly.	(1) (1) (1) Tattletales (2) Third Eye (3) (3) (1) Sale of the 5:15 (2) Going Great
DAM 2 - Soccer: 1985 MISL All-Star Game from Cleveland, OH	Your Business	Century 5:30 (3) Newlywed Ge (1) (23) 3-2-1, Contact (CC) (3) News
AM CD — Wrestling TNT AM CD — SportsCenter	Assistant	11:00 (13) Every Second Counts (13) (15) (16) (17) (17) (17) (17) (17) (17) (17) (17
AM 2 - College Basketball: Wake Forest at Maryland	ASSIStant Business Cards Announcements	(1) (1) (13 Trivia Trap (1) (1) Family (1) Family (1) Family Feud
WEEKDAYS 2/23/85-2/27/85	Letterheads	Waltons W
-	QUALITY BUSINESS STATIONERY REFLECTS GOOD TASTE AND CONFI-	Catlins Andy Griffith
M C - SportsCenter MONDAY	DENCE TO YOUR BUSINESS ASSOCI-	Big Valley Bin Tin Tin
2/25/85	ATES. CHOOSE FROM A LARGE	11:30 Card Sharks

15

SELECT ON OF PAPERS AND INKS IN

VARIOUS PRICE RANGES

The Grand Valley Ledger

5:00AM	20		Mazda SportsLool	
			Aerobics-Bodies in	Action
9:00AM	20	÷	SportsCenter	

Saranac High School Honor Roll

12th Grade All A's

6

rington, Denise Meyers, Stacy Sachen, Jill Sage, Kathleen Seiler.

A's and B's Denny, Bart Barbro

Johansson, Eric Jorgensen, Brenda Longwell, Eric Mac-Donald, Beth Mutschler, Mike Nystrom, Janet Ogle, Julie Hale, Penny Leslie, Stacie Pritchard, Maureen Simpson, Longwell, Carmen MacDonald Kelly Weeks, Peggy Willison. A's, B's and 1 C

Angie Burns, Dan Dalton, Don Darby, Steve Forwerck, Chris Gage. Patsy George, Colleen Jackson, Jess Mutschler, Colleen Rose, Jill Shoen.

11th Grade

All A's Marcia Davenport, Brian Hopkins, Stephanie Longwell. A's and B's

Susan Geiger, Clark Harrington, of three million Michigan people and financial institutions to com-Krista Keskey, Amy McLeod, expecting a refund. When a per- plete an accurate return, can save Christy Melle, Lyn Renwick, son waits until the last minute to time and money. Angie Smit.

A's, B's and 1 C Tammy Domine, Suzette Fluger, Bob Lake, Terry Sweet, Russ Tiejema, Bill Walker.

10th Grade All A's

Lyn Burton, Precia Emmons, Ann Tichelaar.

A's and B's Darcy Benjamin, Ann mary Hazzard, Liz Kimball, Ron Overbeck, Brenda Pipe, Kristine Sage, Karen Seiler, Steven Simpson, Eric Weeks.

Jennifer Berklich, Lisa Bird, Mark Bullen, Jackie Chipman,

Jon DeYoung, Beca Fawley, Cindie Hoskin, Lisa Hotchkiss Deb Fawley, Michelle Har- Simon Miller, Erin Wayman.

9th Grade All A's Macfarlane, Tracy Anne

Yaw. A's and B's

Shaun Barcelow, Beckie Benz, Ginger Biggs, Lara Coombs, Keith Grant, Ron Joy Potter, Jeff Wingard.

A's, B's and 1 C Roni Chadwick, Jill Denny,

IRS ask for taxpayers cooperation

waste, can be true when it in- trict Director. volves tax returns according to Filing a tax return now, prothe Internal Revenue Service. vided all the necessary records Brenda Clover, Doug Eddy, And it can be costly if you're one are available from employers file a tax return, errors can be The government, too, can opmade that delay efficient pro- erate more efficiently when taxcessing of a return. Any refund payers help save processing due to the taxpayer is also de- time. Reading the tax instruclayed when there are errors on a tions carefully can cut down on return.

> If you're an average Michigan The IRS offers free assistance taxpayer, your refund will be to help taxpayers prepare their over \$800 this year . . . not some- own returns. Contact the local thing an intelligent person wants IRS office for detials on the serto delay. To hlep cut down on vices available at 1-800-424costly mistakes to both the taxpayer and the government, individuals are urged to file their tax returns as early as possible.

8th Grade All A's

Tiffany Freeman, Brian Pow ell. A's and B's

Craig Bauman, Spencer Cooreman, Teresa Cox, Kenny Davenport, Brent Denny, William Driggs, Stacey Dupont, Bobbie Kietzman, Mark Lichte, Stacie Nead, Andrea Salka, Kyle the College Avenue Skills Cen-Thompson, Sarah Tiejema, ter. Becky VanVleck.

A's, B's and I C Becky Bowen, Todd Dawson, Amy Gould, Bruce Hopkins, Alec Knox.

The old adage, haste makes said Charles A. Parks, IRS Dis-

errors also, Parks said.

OFFICIAL PROCEEDINGS of the CITY COUNCIL of the **CITY OF LOWELL, MICHIGAN**

Regular Meeting of Monday, February 4, 1985.

The Meeting was called to order at 8:00 P.M. by Mayor Maatman. The Pledge of Allegiance was given and the Roll called.

Present: Councilmen Collins, Fonger, Thompson and Maat-

Absent: Councilman Schneider.

IT WAS MOVED by Councilman Fonger that Councilman Schneider's absence be excused due to illness, supported by Councilman Collins.

Carried.

IT WAS MOVED by Councilman Fonger that the Minutes of the January 21 Meeting be approved as written, supported by Councilman Thompson.

Carried.

IT WAS THEN MOVED by Councilman Collins that the Bills and Accounts Payable be allowed and warrants issued, supported by Councilman Fonger.

Yes: Councilmen Collins, Fonger, Thompson, and Maatman No : None.

Absent: Councilman Schneider

BILLS AND ACC	0	0	L	1	ſ	T	S	F	2	A	Y	A	E	31	.6	Ē
General Fund	ł	•														
Major Street Fund							•			,					*	*
Local Street Fund		•										t				
Sewer Fund		÷	Ļ	ŝ			į	•	ł		ł			ł		
Water Fund		*				,	÷	×	,			ļ	•	•	÷	į
Equipment Fund				•	*	÷	•	*		•	*			,		•
Building and Site Fund	ż	*	,		,	•	•	k				į				
Trust and Agency Fund			i		*		ł				į,		×	ž		
Current Tax Fund	,	*					*	ż	÷	٠	*	*	÷			į
Lee Fund								l								

The first item on the agenda was consideration of a resolution

 A) Ryan's Hope G (17 | Love Lucy G (5) (8) (8) (10) (13) (13) & Co. 47 Family Foud
 23 C Varied Programs Perry Mason USA Movie Movie Ben Casey Take 2 12:30 (3) (3) (6) Young and the Restless (17) Leave It to Beaver (67) Let's Make a Deal
 (8)
 (10)
 Search For 1:00 1 (1) (1) (1) All My Children 7) Brady Bunch 1 (1) Trapper John, M.D. (1) (1) Days of Our Lives s This Movie **CBN** Theater B News 6 As the World irise 1:30 d on Turns (17) Gilligan's Island 2:00 (1) (1) (1) (1) One Life to Live D 17 Popeye (7) (47) Hour Magazine (3) (3) (10) Another World 23 Latenight America Alive and Well! B Movie Pat Boone, USA **B** Carol Burnett and Friends News Day Today's Special (3) (6) Capitol 2:30 (17) Flintstones Andy Griffith Adventures of Black Beauty (3) (3) (6) Guiding Light (1) (1) General Hospital 3:00 Heathcliff 47 Scooby Doo
8 10 10 Santa Barbara
35 10 23 Varied Programs Bugs Bunny & Friends Heartlight City 20 700 Club 1 Dream of Jeannie B News Day E) Lassie 5 17 Superfriends 3:30 🕼 🖅 He-Man & Masters/ 🎆 23 Lilias, Yoga and You D Heckle and Jeckle B Varied Programs Scooby Doo
 Belle & Sebastian 3 Dukes of Hazzard 4:00 (41) Scooby Doo 17 He-Man & Masters/ () (6) Little House on the Prairie 47 Dallas
8 Charlie's Angels
10 10 Diff'rent Strokes
35 (2) 23 Sesame Street E 13 People's Court **Flintstones** D Room 222 Welcome to Pooh Corner Block Busters **Superfriends** News Day You Can't Do That On TV (1) Tom & Jerry 4:30 Voitron D (10 WKRP in Cincinnati B 13 Love Connection D Flintstones Candid Camera B Mickey Mouse Club 29 Face the Music Heathcliff Dangermouse (3) Best of Dating Game 5:00 (1) What's Happening Wonder Woman 6 Barney Miller Alice Diff'rent Strokes 10 10 Newlywed Game (D) (35) Mr. Rogers' Neighbor 12 23 3-2-1, Contact (CC) (13) WKRP in Cincinnati Leave It to Beaver Good Morning World Donald Duck Presents D Tic Tac Dough Dukes of Hazzard Luck Newswatch Third Eye f the 5:15 Going Great 5:30 (41) News 6 M*A*S*H (47) Jeffersons 8) Live at 5:30 10 Family Feud
 35 Polka Dot Door 1 23 Varied Programs B (1) Three's Company Andy Griffith Gong Show Rin-Tin-Tin bet Card Sharks 2 Powerhouse 3 Hooked on Aerobics "Economics is the very

foundation of social and moral well-being," Felix Frankfuter

11:30 (1) Family Foud (1) (1) Family Foud (1) (1) Scrabble

U Lucy Show

13 Ryan's Hope

Peyton Place

Varied Programs
 Another Life

12.20 by Roger Brown Is there no justice? For the past few days we have been subjected to the worst February snowstorm in west Michigan history, out of school kids driving us bonkers, ice build-ups on our roofs, the latest

gas bills and the due date on property taxes. The property taxes are something of an insult when you stop to realize that you are shelling out good money for the right to live in snow up to your armpits. Property taxes should only come due in July or August when you've got the use of your property. It's a little hard to justify paying taxes on a back yard that is under three feet of snow. Just try grilling your steaks and sipping your lemonade out there now.

As if this winter isn't tough enough to handle, we are constantly reminded of how nice it is in other places. All last week my stamina was repeatedly being tested. Just about every morning on the Today Show one of the advertisers is Greater Miami and its beaches. I'm sure you've seen the ad. It features shots of racy, colorful catamarans, water skiers, and lots and lots of Bikini clad girls strolling the beach. The ad ends with a quick shot of a colorful sailboat on the beach, then a pan to one of these young ladies walking toward the camera with the beach and the ocean in the background. I ask you, "How much is a man supposed to take?". I am to the point that when this commercial comes on I have to go to the window and look out at the blowing and drifting snow.

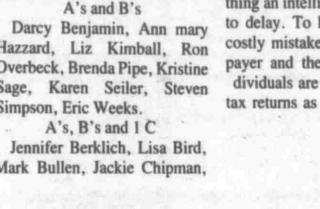
TV isn't the only offender. I got my Sports Illustrated in the mail last week, and instead of a logical February cover story like hockey or skiing, they did a cover story and twenty page pictorial on on the atest swimsuit fashions in Australia. In case you didn't know, it's mmertime "down under" now, and the landscapes in the photos were breathtaking. The swimsuits were okay too. That almost put ne over the brink, but I hurriedly stashed the Sports Illustrated at the bottom of a pile of magazines and started to thumb trhough something sensible, like my Ducks Unlimited and VFW magazines. was real close to checking my savings account book and calling a travel agent for a minute there. But, after reading an article on duck calls and another on Iwo Jima I finally came to my senses.

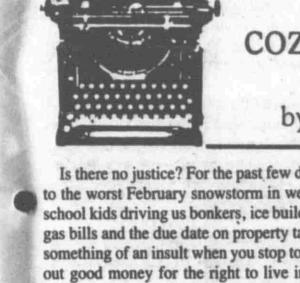
The radio doesn't offer much relief either. By far the most frequently played song on the top 40 stations right now is a re-make of he the old Beach Boys hit, "California Girls". I've caught myself driving in near blizzard conditions tapping time with my fingers on e steering wheel and signing along, "I dig a French Bikini on a...", then I come to my senses, slap myself a couple of times and stick my head out the window for awhile. I'm just afraid that one of these days I'm not going to come around, and find myself on the beach in Southern California with ice still melting out of my wheel

I'll bet we all suffer from the same malady about this time of year. And I'll also bet we'd all be better off if we were just left to our snow shovels, high heat bills and down parkas instead of being subjected to constant reminders of how gorgeous it is in other places. Take Hawaii for instance. My brother just came back from two weeks There. Sunny and 85 degrees every day, gorgeous beaches... a tropical paradise if there ever was one. He told about how beautiful all oh sorry, I guess I got carried away again. Just limber up that ice fishing rod, and forget you ever read this column. allowing Michigan Municipal Power Authority participating









Spotlight on the Kent Skills Center

what Kent Skill Center has to

WORD PROCESSING Word Processing, a one year

offer you.

operator.

class, is the latest addition to the Secretarial/Clerical Skill area at

When you look at the hardware (equipment), you might think of Pac-Man or Centipede. Actually the hardware is only a part of word processing. The concept of word prcessing has as its goal a better utilization of secretarial personnel by dividing them into typing and nontyping specialists. All correspondence becomes a responsibility of the word processing firms, and hospitals are in need career in word processing. of qualified, well-trained word processing operators. Therefore, students who successfully complete the Word Processing course at the College Avenue Skills Center can look forward to an interesting and challenging career as a Correspondence Specialist.

Students currently enrolled in our Word Processing program receiving training in are keyboarding, grammar, punctuation and spelling skills, as well as machine transcription and proofreading skills.

If you are a high school Junior, who has an aptitude for Rubber Stamps & Engraved typing and grammar skills, and if Signs made to order, 897you are presently typing 50 9261. words a minute, contact your

A continuing series of arti- Insurance and manufacturing school counselor or the Kent cles for high school students on compaines, as well as banks, law Skills Center, 364-8421 about a

	1	Π	r	E	N	T	1	0	N	1.1.1
NEEL	0	L	E	C	;	٩,	A	F	T	ERS
Stretch	1	BI	rl	B	8	r	s	F	0	r Sale
5x7				,						\$1.75
8x10 .	•			ŝ			•			\$2.25
12x16			•	,		,	•			\$2.50
16x20		•				,	•		÷	\$2.75
18x24				•		×				\$3.25
Spec	;i	a	1	S	i	26	31	81	m	ade to
order.	1	4	V	a	ik	a	b	le	۶.	at the
GRAN	D							1	11	ALLEY
LEDGE	2	R								

TOTALS

ALC: NO PORT & R 830.00 1,241.55 1,765.00 p.m. 377.50 51,978.60

cities to amend the Campbell 3 Power Sales Contract. Manager Quada explained that it would primarily affect the sellback of extra electricity to Consumers Power Co. He stated that to do so, all participating cities must agree to amend the contract.

THE FOLLOWING RESOLUTION was offered for adoption by Councilman Collins, supported by Councilman Thompson.

Manager Quada stated that he had received a call from the commumity of Hudson, near Hillsdale, asking if we would be interested in a Mayors Exchange Day with them this year during Michigan Week. He stated that in years past, the City had always participated, until the last two or three years. He asked if Council would be interested in participating again. Council concurred.

Manager Quada stated that the City could either participate in the drawing done by the State and be matched up with another community, if they prefer, or we can accept the invitation from Hudson.

Manager Quada then headed a discussion on several new procedures for formulation of the 1985-86 Budget. A notice will be published in the paper for citizen input and suggestions. Their comments will be noted for discussion by Council. He stated that there seems to be very little interest in the budget by the public. A public Hearing on Federal Revenue Sharing is mandatory, but no one ever attends to question its use. This year there will be a definite increase in the millage levy to support the parks development, a necessary increase.

There were no citizen suggestions.

Under Council Comments, Mayor Maatman quipped that the townspeople have such great confidence in the City Manager \$22,358.40 to prepare the budget, that's why no one attends the public 553.36 hearings for input on the process.

..... 677.27 There was no Manager's Report.

...... 2,974.05 IT WAS MOVED by Councilman Collins to adjourn at 8:17

Approved: February 18, 1985

James D. Maatman, Mayor

Ray E. Quada City Clerk Grand Valley Ledger - Wednesday, February 20, 1985 - Page 40 Krause supports balanced budget



men and women.

"The legislation, which I voted for in the Senate Finance Governor asks Committee and for which I will vote in favor of when the full for draft board Senate takes up the bills, provides tax fairness for the most volunteers people," 'Posthumus said. "It's designed to provide permanent Governor James J. Blanchard most, those being working service boards. families with low incomes."

state income tax back to the 1982 and although it takes an act of level of 4.6 percent on January 1, congress to activate the boards, 1986. Under current law, Gover- membership should be mainnor Blanchard's 38 percent in- tained to avoid any frustration in come tax hike wouldn't return to service selection in the event of a the 4.6 percent rate until October national emergency. 1. 1987.

exemption to the rate of infla- him:

"As an example, if inflation increased by four percent in a given year, the personal exemption would increase to \$1,820," Posthumus explained.

surpluses in fiscal years 1983 future. and 1984 and project surpluses for fiscal years 1985 and 1986.

"This income tax reform measure is one which the state can afford and will stimulate our

ment rolls for 1985.

CITY OF LOWELL

NOTICE

BOARD OF REVIEW MEETING

The Board of review will meet as provided by City

Charter to receive and review the various assess-

Tuesday, March 5, 1985

for the purpose of receiving from the Assessor, re-

viewing and correcting where necssary, said rolls.

The second meeting will be held to hear all persons

Forms on which to make appeals will be available at

City Hall and should be returned by March 4, 1985.

Personal appearance is not required at meeting

held to hear appeals, which dates and times are:

The first meeting will be held at 9 A.M.

having filed an appeal with said Board.

(R-Lowell) today announced Posthumus added. "When the when the resolution was consid- must be afraid that the resolution support for a family-oriented re- state unnecessarily takes more in ered by the state House last ses- would pass; otherwise why go to form of the state income tax taxes that it should, then those sion, debate reightfully took such lengths to have it buried?" which would save nearly \$1 bil- tax dollars should be returned to place in the House Constitutional Nationwide, 32 states have alwomen. That's tax fairness."

tax relief with the greatest bene- is asking for citizens to volunteer where it properly belongs, he has fit going to those who need it to serve on the state's selective

The boards are currently ex-Senate Bill 77 would roll the periencing vacancy problems,

People from all walks of life The second piece of bi-parti- participate on the boards. Memsan sponsored legislation is Sen- bers must be U.S. Citizens who ate Bill 59. It would increase the are at least 18 years of age. Govpersonal exemption on the state ernor Blanchard is encouraging income tax from the current all Michigan residents who are \$1,500 to \$1,750 and index the interested in serving to write to

> Governor James J. Blanchard Office of ther Governor State Capitol Building

Lansing, Michigan 48909 Applications will be reviewed by the Governor and appoint-

The state has had budget ments will be made in the near "Life consists not in hold-

ing good cards but in playing those you do hold Josh Billings

strongly supports the balanced his wishes." budget resolution being consid- Krause said that if the people red by the Michigan Legislature of Michigan want a balanced Thursday criticized House budget amendment, then Speaker Gary Owen for sending Speaker Owen should quit playthe matter to the House Appro- ing partisan politics and let the

priations Committee. State Representative Victor merits. State Senator Dick Posthumus economic comeback," Senator Krause (R-Rockford) said that the panel.

> or die," Krause said, "Rather measure, than letting the matter be debated in the Constitutional Revision and Women's Rights Committee

Where more T **Americans find** a bigger refund H&R BLOCK We can't promise everyone Found Mabel and this, but in a recent survey customers who got re-Howard Hajek funds. 3 out of 4 believe they got bigger refunds than if they did their own \$2447! taxes. 3 out of 4! What can we find for you? 120 W. Main St., Lowell Phone 897-8947 Appointment not neccessary Mon., Tue., Wed. . . . 10 A.M.-8 P.M.

Thur., Fri.	di j			8			1	10	A.M5	P.M
Saturday	÷	÷	•	•	•	÷	ŕ	10	A.M3	P.M
							1			

LOWELL TOWNSHIP NOTICE **BOARD OF REVIEW**

The Board of Review of Lowell Township will meet at the Lowell Township Hall, 2910 Alden Nash, SE

MONDAY, MARCH 11TH

between the hours of 9:00 A.M. to 12 Noon and from 1:00 P.M. to 4:00 P.M.: also on

TUESDAY, MARCH 12TH

between the hours of 3:00 P.M. to 5:30 P.M. and from 6:30 P.M. to 9:00 P.M. for the purpose of reviewing the tax roll and hearing all claims. You may appeal your assessed valuation one of two ways:

1) by letter addressed to the Lowell Township Supervisor and received by him prior to March 12th, 1985; or

2) by phoning the Township Hall (897-7600) for an appointment to appear in person.

The tentative Real Property assessment ratio and assessment multiplier required by P.A. 165 of 1971

Ratio - 50%

Carol L. Wells Lowell Township Clerk C14,15,16

Multiplier - 1.00



resolution stand on its own

"The Democratic leadership

work; in the midday, give

counsel; in the evening,

Proverb

pray."

Last week we began to discuss the age-old common problem of lion over the next two years for those who paid them in the first Revision and Women's Rights ready approved balanced budget dry skin (Xerosis). We highlighted the primary casues (many being more than four million working place, the working men and Committee. Krause was a mem- resolutions and only two more environmental ie, cold weather) and stressed that the gold standard ber of that committee last term states are needed to force a show-and was recently re-appointed to down on the investigation of the tapy is the skin moisturizer. Today, we'll touch on how to and was recenlty re-appointed to down on the issue. The resolu- select a good moisturizer and, more importantly, we'll outline for tion was narrowly defeated in a ' you some hints on the basics of good dry skin care.

"Obviously, the speaker Michigan House Committee last In the selection of skin moisturizer, cost and effectiveness are two wants the resolution to fade away fall. Krause voted in favor of the very important considerations. The moisturizer should also be cosmetically acceptable. A good moisturizer should contain at least one of the three emollients we discussed last week - petrolatum, laonlin, "In the morning of life, or mineral oil. Most effective moisturizers have similar ingredients, and, in spite of brand name or marketing hype, there is usually little relationship between efficiency and cost. A good bet is to consult your pharmacist, but make an informed purchase based partially on the product's ingredients.

If you have been plagued with dry skin in the past, you are aware of how uncomfortable it can be. While a good moisturizer can alleviate some of the symptoms of dry skin once it develops, attempts at prevention of dry skin are potentially the most rewarding. We hope the following guidelines for the care of dry skin will be helpful to you.

comfortable 65 degrees or below).

days is sufficient for most persons.

gion, and toes.

skin when washing with soap. the drying effect of soap.

8) You may add oils to the bath water, but with care, especially if you are at all unsteady when getting into or out of the tub. Bath oils are deposited on the tub as well as the skin, and can increase its slipperiness. If you are at special risk of falling, you had best avoid adding bath oil to the water. Instead, apply it directly to your skin after

9) Your doctor will recommend the safest product from among those found most effective and cosmetically suitable. Usually, you will need no more than one cleansing preparation and one emollient. We welcome any questions and/or comments you may have regarding our weekly column. Please send them to our office at 147 N. Center Street, Lowell, Michigan 49331.

The smallest bird is the Cuban bee hummingbird with a wingspan of about 1 inch, a length of 2.3 inches, and weighing about 0.07 ounces.



IN THE PROBATE COURT FOR THE **COUNTY OF KENT** PUBLICATION OF

CLAIMS NOTICE FILE NO. 141,706 Estate of EVELYN SPEERSTRA, Deceased.

TAKE NOTICE: Creditors of EVELYN SPEERSTRA, Deceased, of 4076 Murray View N.E., Lowell, MI 49331. who died on January 27, 1985 Social Security No. 368-03-9840 are notified that all claims against the decedent's estate are barred against the estate. the Personal Representative and the heirs and devisees of the decedent, unless the claims are presented either personally or by mail to the following Co-Personal Representatives on or before: June 15, 1985: Irene Osborne and Robert J. De-Boer, 1125 W. Main Street,

February 6, 1985 FREIHOFER. TERHOUSE & DE BOER,

Lowell, MI 49331.

Attorneys for Estate By: Robert J. DeBoer (P-

> 1125 W. Main Street Lowell, MI 49331 Phone: (616) 897-9218

OOS-

12598)

C14

Monday, March 11, 1985 - Tuesday, March 12, 1985 from 9 A.M. to 12 noon and 1:30 to 5 P.M. each day and Wednesday, March 13, 1985 from 6 to 8 P.M.

As required, the following ratio and multiplier information is published.

RATIO


50%

50%

PROPERTY Personal

MULTIPLIER 1.00 1.00

> Alex. J. Orlyk **City Assessor** Cert. No. 1265 C14,15,16



Dry Skin Part II: Prevention and Therapy

1) Use a huidifier to keep relative humidity about 40%. During the winter months, keep room temperature as low as is reasonably

2) Avoid excessive bathing: a warm water bath every two or three

3) Avoid too much exposure to soap, detergents, and solvents such as cleaning fluid or other compounds that cause drying of the

4) Use soap primarily to cleanse certain areas: those bearing apocrine (sweat) glands and those called intertrigiginous zones (areas likely to be rubbed). These include the armpits, gential re-

5) Avoid excessive scrubbing and too-vigorous massage of the

6) Use warm, not hot water, because very hot water can aggravate

7) Use emollients frequently, applying them when skin is moist. Always apply an emollient after bathing or showering.

LEGAL NOTICES

STATE OF MICHIGAN

JUVENILE DIVISION

County of Kent

Probate Court

STATE OF MICHIGAN

In The Matter Of: Termaine CUNNINGHAM Hearing: March 5, 1985, at 2:00 p.m.

TO: Michael CUNNINGHAM

A neglect temporary wardship petition has been filed in the above matter. A hearing the petition will be by the Court on conducted the date and time stated above in Kent County Juvenile Court, 1501 Cedar NE, Grand Rapids, Michigan. It is therefore ordered that you personally appear before the Court at the time and lace stated above. This hearing may result in a emporary or permanent loss your rights to the child(ren).

Dated: Pebruary 13, 1985 JOHN P. STEKETEE JUDGE OF PROBATE

6

Jm Call

The Colossus of Rhodes one of the Seven Wonders of the Ancient World, was 120 feet tall and stood at the entrance to the harbor. It was destroyed by an earthquake in 224 B.C.

"OUTDOORS"

with Jack Friesner

Kent County is a leader. Yes, we have much to be proud of. Amoung all the Counties of Michigan, we rank third, in pollution sites. We have been beaten in Group 1 Pollution Sites only by Muskegon and Kalamazoo Counties. Muskegon has 22, Kalamazoo 17, and we have 16.

Class 1 Sites are those locations which have been proven to contain chemical, or heavy metal contamination which have permeated the soils and contaminated ground waters and wells. These sites must be cleaned up and are now being done or are scheduled to be. We also have 15 Class II Sites which show contamination but the tate feels that they do not warrant detailed evaluation.

Think About It! on a land mass as small as Kent County we have sites, of which we know, have contaminated our subterranian water supplies and wells. With this number proven to exist in an area this small how far from your well can the nearest one be?

The State still issues waste water disposal permits to industries which allows them to dispose of waste water directly into our rivers and streams. Class 1 Waste matter which is composed of toxic and potentially lethal composition must be disposed of at a Class 1 dump site. Within this area it costs \$22 per gallon, not including transportation and labor, to properly dispose of these materials. I'am not accusing anyone of improper disposal, but as you can see the incentive certainly exists which would encourage illegal disposal. If I were operating a business which created a waste product of only 1000 gal. per month which would cost me \$25,000 to dispose of, I might be tempted to discharge, at least a portion of this into my authorized waste water discharge system. The waste water disposal permit holders are inspected by the State periodically to insure that they are not being used for this purpose. Like all Governmental Inspections, the system itself is rediculous. The inspection team notifies the facility to be inspected, three days to a week in advance, thus providing ample time for them to clean up and flush out their systems and tem-

porarily cease their illegal use of the system. I do not profess to know all the answers but I do have some ideas. always was better at questions than answers. The simple truth is that the problem does exist and will only compound if ignored. Like the oil filter advertisement says, "You can pay me now, or pay me later."

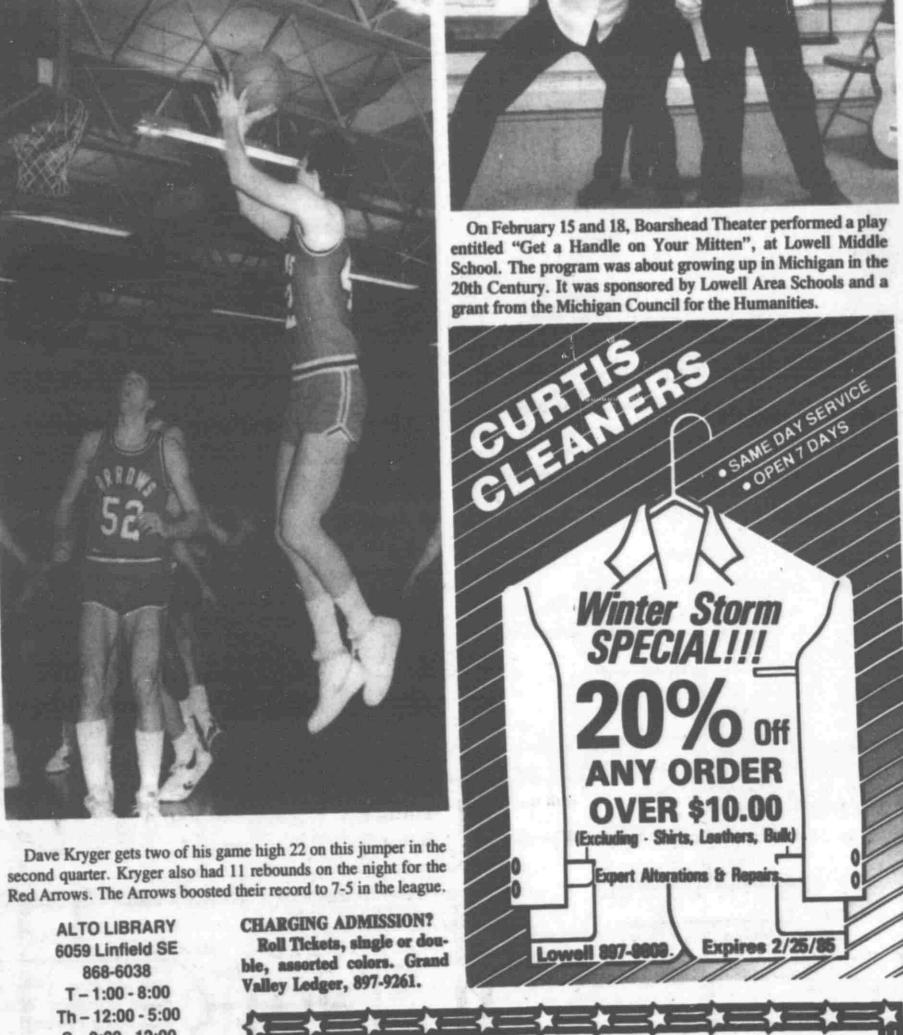
If your wells have not been tested within the past several years. I would reccommend that you have them tested this year and establish a regular testing schedule. The water pollution problem is being recognized as ever increasing and it would be adviseable to act accord-



Arrows Top Spartans

The Lowell Red Arrows put bounds. The Arrows went into away the Sparta Spartans in a 70- the locker room at halftime up 64 league contest Friday evening 30-22. Other Red Arrows in douto boost their league record to 7- ble figures were Pat Brown with 5. The Spartans hit 26 of 50 from 20 and Craig Potter with 12. the floor, bu the Red Arrows had Joe Allaben had 17 points to a significant edge in rebounding lead the Spartan scorers. Rich pulling down 41 to the Spartan's Schroeder dropped in 12 while

Dave Kryger paced the Ar- ers. The Spartans are 1 and 11 in rows with 22 points and 11 re- the league play.





Jim Averill scored 11 for the los-



Grand Valley Ledger - Wednesday, February 20, 1985 - Page 41



- 2.8 Liter V6 Air Conditioning
- Power Steering
- Power Brakes
- Special Wheels
- Trailer Hitch
- Running Boards
- 20 Gal. Fuel Tank Rear Defogger
- Folding Rear Seat
- Locking Differential
- Electronic AM/FM Stereo
- Luggage Rack
- Off Road Package

Call Kevin (After 3 P.M.) 897-5059

*_*_*_*_*_*_*_*_*_*_*_*

Grand Valley Ledger - Wednesday, February 20, 1985 - Page 42

New law clarifies taxability of fringe benefits

and FUTA.

fits, or for any de minimus be- ble, neftis except eating facilities In general, working condition provided by the employer. fringes such as free subscriptions

Benefits qualifying as pro- to business periodicals for emvided at no additional cost must ployees are excludable only to of the game! Advertising be offered for sale in the employ- the extent they would be deducti- book matches from the Led-

New specific rules will begin tained on a free exchange bases cost. Another working condition to clear some of the confusion with another business in the fringe is free or reduced-cost surrounding the taxability of same line. In order to avoid both parking for employees. Howfringe benefits, according to the direct and indirect costs, they ever, a special rule allows exclu-Internal Revenue Service. Four cannot be something the employ- sion for qualified demonstration areas have been identified by the ee would have purchased any- autos if available for full-time Tax Reform Act of 1984 as non- way, and cannot cause the em- salespersons only, and if the pertaxable. These are no-additional- ployer to lose revenue in any sonal use is limited. Example of thaus, Nancy Baerwalde, Jane Knottnerus, Michael Koning, Hall, Madonna Harrall, Tony

benefits, and de minimus bene- may apply to property other than prohibition on use of the car for Beachler, Ruth Blakeley, Malone, Charles Middaugh, Tony Huver, Jami Johnson, fits. All four of these categories investments or real estate, or to vacation trips or staorage of per- Danette Brown, Patrick Brown, Carmen Parsons, Grace Peters, Richard will be free of income tax, FICA services which the employer sonal items. sells in his business. They may Fringe benefits are also David Callen, Brian Carless, Ritzema, Mike Roskamp, * Michele Lindhout, Becky Luyk, The value of no-additional- be offered free or at discount, but excluded if the cost is so minimal Donna Conrad, Laura Crapser, Sehbaz Sabri, Colleen Stark, cost services, qualified employ- there are limitations on the that accounting for them would Christine Crawford, Jim Crosby, Tammy Stegehuis, Tonya Dianna Miller. ee discounts and eating facilities amount excludable. The tax free be impractical. Some examples Penny Desotell, Carl DeVries, Strouse, Amy Swift, David provided by an employer may benefit is limited to the gross of these low cost items include Kimberly DeVries, Jenny Dine, Teerling, Teresa Tidd, Darin Woudenberg. not be excluded from income if profit percentage for property, supper money when working Mollianne Doezema, Anthony VanderWal, Jodi Vanstee, Jill the plan discriminates in favor of and to 20 percent of the price of late, and certain holiday gifts of Dommer, Michele Doyle, Beth Webster, Laureen Wells, Sue highly paid employees. The ben- services, including insurance property with a low fair market Eggleston, Angela Eickhoff, Westcott. efits, however, may be provided policies. An important execption value, to only some classes of employ- to this exclusion is a loan given ees and not to others. There are by a financial institution to emno rules at all against discrimina- ployees at a discounted rate of intion in working condition bene- terest. This continues to be taxa-

acceptable personal use rules Baird, Susanne Bail, Jay Bar- Steve Kropf, Klaas Kwant, Todd Heykoop, Carolyn Bobbs, *Jenee discounts, working condition Qualified employee discounts would be limited mileage, and nhart, Michelle Barrett, Phyllis Lenneman, John Lipkea, Diane nifer Hoffman, Scott Hopkins,

NIFTY GIFT - Engraved personal stationery. Makes a great Christmas gift! Order now at the Grand Valley Ledger, 105 N. Broadway. **PROMOTION** — Is the name er's line of business or be ob- ble if the employee had paid the ger, 105 N. Broadway.

Lowell High School Honor Roll

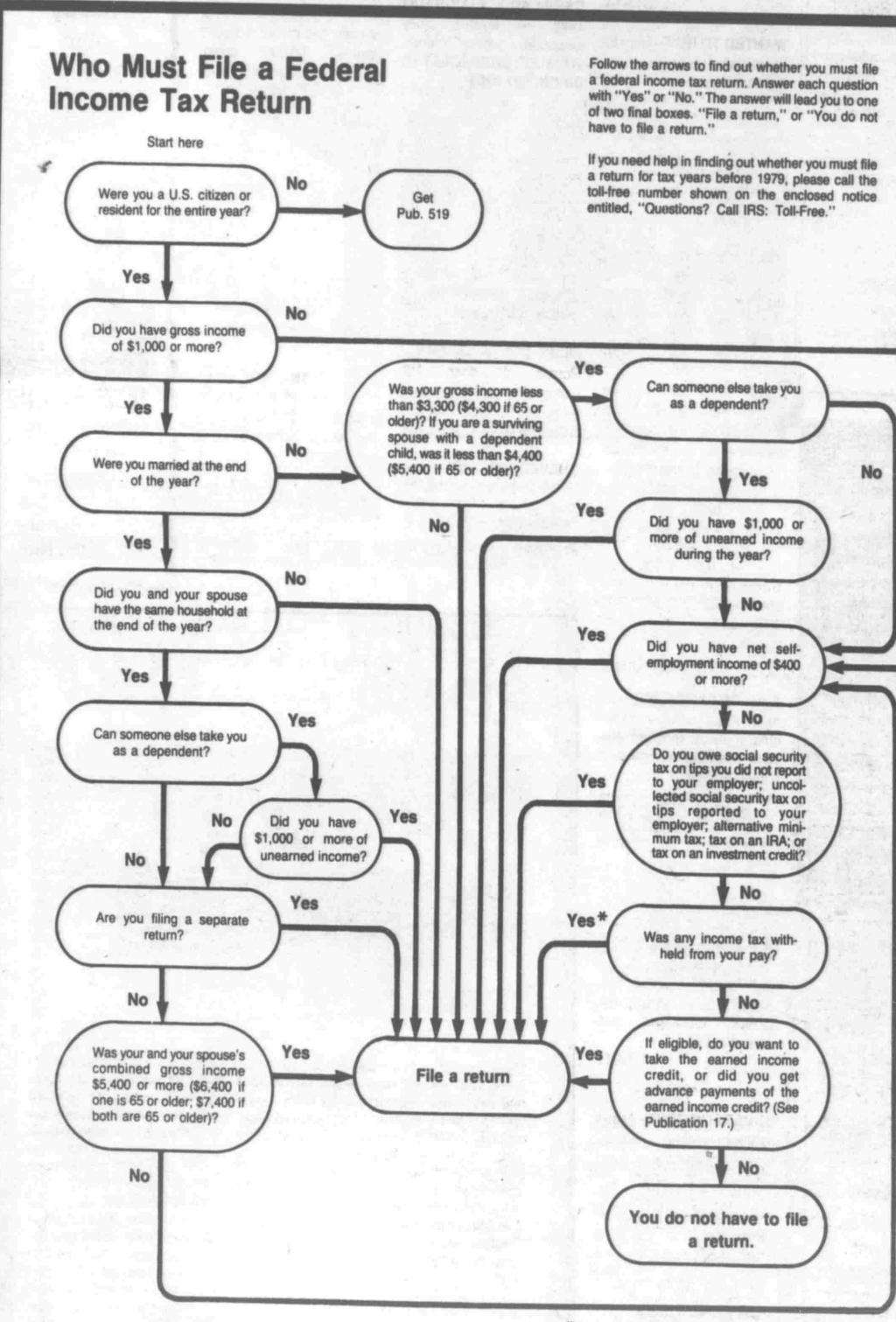
SENIORS *All A's

Steve Fedorowicz, Daivd Flanagan, *Stephen Ford, Jodi Foster, Brian Gessler, Sandy Gruizenga, Nancy Hansen, son, Steve Antcliff, Bill Briggs, Michelle Hawley, Tammie Hen- Charles Brown, Roxanne drick

Amy Hill, Angie Hyzer, Erin ler, Jeff Cloud, Jennifer Cos-Johnson, Randy Johnson, Terri grove, *Kimberly Cridler, Jones, Ken Kaminski, * Andrea DeLong, Daniel Dom-

JUNIORS

*All A's



* You are filing for a refund of tax.

Brian Adams, Chris Ander-Brown, Buster Burger, Lisa Butbak, Cindy Dumas, Lisa Duram,

Stephanie Kidder, Vicki Kidder, Pamela Durkee, Daniel Fegel, Robert King, Kristin Kinsey, Tricia Free, Connie Gibson, Ian Wendy Allison, *Jayne Al- Vicky Kissinger, Mark Haight, Michaele Hainse, Susan Johnson, Karen Robbin Burns, Mark Cain, Lynn Peterson, Alan Post, Maria Kauffman, *Brett Kirby, Lisa McDonough, April Merritt, Shannon Wolfe, Brett

SOPHOMORE All A's

Angela Abel, Vicki Able, Katherine Adamy, Heather Afton, Jami Andrews, *Mary Barley, Tony Beachler, Scott Behnke, Penny Bigelow, Kirk Blohm, Daniel Brinks, Belinda Burdette, Chantel Cosgrove Deborah Crawford, Jennifer Crosby, Amy Davis, Daniel Davis, Melinda Denman, *Rebecca Dine, David Dombak. David Douma, Michael Dumas, Mark Dumbeck, Jennifer Dykhuizen, Tricia Frey, Lisa Garcia, *Juanita Gerst, Laura Gilbert, James Goggins, Johanna Hamp, Sara Harper, Thomas Harrington, Kori Horstmanshof, Patrick Howard, Dawne King, Valerie Kuyt.

Ronald Miller, Brent Noskey, Gregg Peters, Kevin Petersen, Valerie Phillips, Theresa Powerll, Carl Pratt, Donald Reagan, *Julie Rittersdorf, *Jason Robertson, Marcia Ryder, Shelly Schmidt, Eric Schwamberger, *Michele Shick, Nita Smit, Ann Southland, Jennifer Speerstra, Penney Starks, Nancy Stencel, Erin Sullivan, Jef Tarak, *David Thaler, Melissa VanDyke, Amy Versluis, Cathy Wenger, Michele Woudenberg Michelle Zachowski FRESHMAN

*All A's

Deanna Anderson, Sandy Baker, Margaret Behnke, Dana Blohm, Curtis Bond, Kimberly Borg, Richard Brown, Wendy Bryant, Robert Burritt, Christing Bussell, *Dan Byrne, Michelle Carrier, Michael Cichon, Toby Czarnopis, Michele Denman, Jeff Depew, Michelle DeBries, Aaron Ebling, Mark Eldridge, Christine English, Lori Esch. Dennis Grzeskowiak, Kirsten Hawk, Ann Hildenbrand, Matt Howard, Robert Huver, Julie Idema, Greg Intrain, Marc Jansen, Brian Johnson, *William Johnson, Linda Keim, Douglas Kelly, Christine Kenny, *Nanc Kwant, Jeff Kyburz, Toda Laney.

Garth Lemere, Kathy McFall. Corey Merritt, Sam Miller, Mimi Mitchell, *Kenneth Mulder, *Matt Newhouse, *Tom Nugent, Melissa Ossewaarde. Marty Perdok, Catherine Pirok, Matthew Quada, Mike Ray, Robert Rice, Susan Rittersdorf, Ted Rittersdorf, Mike Rivers Glen Rozich, Patrick Scheiden Mark Silvis, Robin Sisson, Sara Swift, *Adam Thaler, Tracy Thuston, Bill Tichelaar, Missy Vandergalien, Ken Vanderwarf, Marty Vredenburg, Shawn Wenger, Todd Weststrate, Natalie Wieland, Jennifer Will, Richard Wingeier, Tricia Wittenbach.

aty

ers

Vas

an

at 🕘

Dardi McCombs, *Christina Nellon, Jay Messner, Becki Mitchell, Sonnie North, Ange Pastor, Amy Jo Petersen, Brock Quiggle, Edward Reagan, Sally Reed, Jack Reedy, Darcie Rickert, Jessica Rose, Nancy Saboo, Melissa Schwacha, Kristen Serne, Mari Shaler, Vicki Slone, *Garth Snyder, Denise Southland, *Richard Stegehuis, Stencel, Dawn Diane Thompson, Shaun Thompson, Geroge Trowbridge, Mich: Tschirhart, David Vander-Meulen, Elesha Wiese, Darin Zigterman, Greg Zimmerman.

5¢ additional words Call 897-9261 & Personal & BECAUSE I'VE TUNED PIANOS - for 25 years, I can marantee that the work I do

will please you, or it costs you nothing. The Tunning Charge is \$40.00 Call Harv Herrema - 538-0498. P11,12,13,14

PRIVATE ROOM AVAIL-ABLE - For man or lady in my Adult Foster Care Home. Country atmostphere, 2 miles N.E. of Lowell on Forest River Drive. Malfroid 897-5523. TEN

**** OWNER/OPERATORS Top pay quick settlements. Call Grand Rapids 530-2/13-4/17

JACKPOT BINGO Every Friday night, 7:30 P.M. Lowell VFW Hall, East Main St. Lowell. Early Bird Bingo at 6:45 P.M. PUBLIC WELCOME Bingo Monitors TEN

LEGION OF THE MOOSE Tuesdays **BINGO!!** Early Birds 6:00 P.M. Regular Bingo 7:00 P.M. 1320 E. Fulton

Jackpot BINGO Every Saturday Night 7:00 P.M. LOWELL MOOSE BINGO 1320 E. Fulton Early Bird Bingo 6 P.M.

TFN

TFN

OWELL VETERINARY LINIC - now has extending ning hours and new parding facilities. Now open es, and Thurs. evenings from 5-8 P.M. in addition to regular hours. Mon. thru Fri. 8-5 and Saturdays 8-12. Apcointments are necessary. Call 897-8484. C13,14,15,16

**** F CLEARING WORK DONE - Call 897-5197 or

897-6873.

C14

103 E. Main St.

Lowell

Ph. 897-6411

VILLAGE PRE-CHOOL - 7339 Bronson, ear Ada Covered Bridge, of-1, 2, or 3-day programs for the 3-year-old or 4-yearto enroll.



Dealer for Lowell & Surrounding areas, John & Lucille Erickson, 517 Avery St., Lowell, MI 49331. Phone

CIASSIFIE.

CASH FOR LAND CONTRACTS in Michigan — 24 Hou Call Free 1-800-292 1550 st National Acceptance Co

the leaks!! Have the snow and ice removed from your roof. Licensed and insured building. Ask for Bill 691-

WANTED TO BUY - Barn to be moved in the Lowell area.

C13,14,15,16

HELP WANTED - Chairside ental assisstant, 30 hours per week. Send Resume to THOMET CHEVROLET & R.E. Reagan, 207 W. Main, BUICK, 897-9294.

HELP WANTED - Nurse Aides, experienced, parttime position now open for experienced Nurse Aides. Starting hourly rate of \$3.60. Apply at Lowell Medical Care Center, 350 N. Center, Low-

HELP WANTED - Full time cook needed. Hours 10:30 A.M. to 7:00 P.M. Experienced preferred. Call Cumberland Manor - 897-8413.

FULL OR PART TIME - resident Aide needed every other weekend required. Age 18 or over. Call Cumberland

S FOR SALE S

MOBILE HOME - 1973 VIN-DALE 12 x 64 with 7 x 14 expando living room. 2 bedrooms, appliances, carpeting, drapes, partially furnished. Large porch with canopy. Cutlerville area

NCTF

HOUSE FOR RENT – Nice 4 bedroom walkout, located 1 block from downtown Lowell. \$400.00 per month plus utilities. References required. No pets, please. Inquire 897-5911 8-5 P.M. Christoff and Sons.

TEN

INCOME TAX PREPARED FOR SALE - 1979 Ford Cid child. Call 676-2166 - Individual/Business Attor- Mustang, 4 speed, good conweekday mornings, 9-11:30, ney Richard J. Heath, 1125 dition. 6,700 miles. W. Main Street, Lowell 897- Clarksville 693-2219. C14 9480 or 241-2292.

Grand Valley Ledger - Wednesday, February 20, 1985 - Page 43

CORVETTE 1984 - fully equipped, 2 to choose from, one demo, one trade, THOMET CHEVROLET & BUICK, 897-9294.

DELOREAN 1982 - 5 speed, well cared for, only 11,000 miles. THOMET CHEVROLET & BUICK. 897-9294.

CORVAIR 1965 - 2 door Monza, 4 speed, runs and looks very good. THOMET CHEVROLET & BUICK, 897-9294.

FORD FAIRMONT 1983 -Futura 4 door, air, stereo, L6, automatic, defogger. THOMET CHEVROLET & BUICK, 897-9294.

C13-14 CADILLAC ELDORADO 1982 - Biarritz, fully equipped, leather interior. THOMET CHEVROLET & BUICK, 897-9294. ****

> CUTLASS 1982-4 door Supreme, V6, air, stereo, cruise, just \$5,895. THOMET CHEVROLET & BUICK 897-9294.

BUICK RIVIERA 1979 - 350 gas, completely equipped, runs and looks excellent.

OLDS DELTA 88 1978 -Royale 4 door, V8, rustproofed, only 57,000 miles. THOMET CHEV-ROLET & BUICK, 897-9294.

CHEVROLET 1982 - C10. V8, automatic, Scottsdale THOMET rustproofed. CHEVROLET & BUICK, 897-9294.

CHEVROLET 1982 - C10, L6, 3 speed, cruise, HD springs, & shocks THOMET rustproofed. CHEVROLET & BUICK, 897-9294.

FORD 1978 - Ranchero GT, V8, automatic, cruise, stripes, sport mirrors. THOMET CHEVROLET & BUICK, 897-9294.

HOUSE FOR SALE - 3 bedroom, parcel two-story. Corner lot in city (East Side) reasonably offered \$37,500 for a limited time before listing goes to realitor. Call after 6 P.M. 897-8088.

C10,11,12,13,14,15

HOUSE FOR SALE ON MURRAY LAKE - 2 bedroom, newly redone. New drywall, plubming, wiring, furnace and carpet. \$35,000 approx. \$6,000 down, \$310.00 per month. 897-8484 days, 897-8760 nights. C13,14,15,16 ****

FOR SALE - Brittany-Springer Spainels, excellent hunting breed. 6 weeks old \$30 each. Call 868-6564.f C14

Thank You

THANK YOU

To Jim and Kathy Maatman. Thank you for clearing our walks and driveway of snow, especially this past week, also for looking after our welfare.

> God Bless Veronica Morse

THANK YOU

The Rush family would like to thank friends and relatives for their prayers and deepest sympathy upon the death of our mother. A special thanks to Pastor Ray Befus and Roth-Gerst Funeral Home. The Rush Family


THANK YOU

Thanks to all who helped in any way at the wrestling tournaments (Jan. 19 and Feb.

Sincerely

P14

Denise Dommer President, Lowell Area Schools Athletic Boosters C14



FOR SALE BY OWNER

Owner is offering this quality seven year old Lowell home for a limited time before listing. Buy now and save realtor commissions. This 2,100 sq. ft. two story home features 4 large bedrooms, 2-1/2 baths, large kitchen with custom oak cabinets, spacious family room with fireplace and wood stove insert, dining area with bay window, formal dining room, formal living room and attached two-stall garage. Extras include slate floor in foyer, hall and main floor bath, large redwood sauna with electric heater in full 8' poured basement, ceiling fans in dining area and master bedroom, 8' x 12' storage building and two 6' sliding glass doors to a 24' x 36' cement patio. The home is located on a large 100' x 265' lot at 920 Beech St. three blocks or less from Bushnell, St. Mary's, High School and Middle School. Nearly maintenance free with 4" lap aluminum siding and brick with Anderson vinyl clad windows. Thermopane windows, foam backed siding, 1 inch foam sheathing, 3-1/2 inch fiberglass in sidewalls and 12" cellulose in attic make this home as very efficient heater with gas forced air furnace. All city utilities include water, sewer, electric, natural gas and cable TV. Owner is anxious to move this home, buy now and save! Ph. 897-9261 days for Roger or 897-5381 evenings for an appointment.

Grand Valley Ledger - Wednesday, February 20, 1985 - Page 44



1984 Plymouth Reliant, 4 dr., red, 4 cylinder, AM/FM, cloth seats, cruise

1984 Plymouth Reliant, 4 dr., mink brown, 2.2 auto., PS, PS, AM/FM, stereo, deluxe wipers, rear defroster

1984 Dodge Aries St. Wagon. charcoal, 4 cyl., 4 spd., cruise, AM/FM stereo, cloth seats

1983 Chrysler Fifth Ave., dark blue, 318, auto., lux. pkg. leather seats.

1983 Dodge 400, two tone gray, air, cruise, auto, AM/FM stereo, 2 door

1983 Plymouth Reliant Red/White, 4 cyl., auto, air, tilt, cruise, stereo cassette

1983 Dodge Aries St. Wagon, white, auto, PS, PB, FM stereo, air, rear wiper & defrost.

1983 Plymouth Horizon, 4 dr., red, 4 cyl., 4 spd., PS, PB, air, AM/FM stereo, cloth seats, tinted glass.

1983 Dodge Omni, 4 dr., beige, 4 cyl., 4 spd., cloth seats

1983 Dodge Omni, 4 dr., red, 4 cyl., 4 spd., PS, PB, air, AM/FM stereo, cloth seats, tinted glass

1983 Ford Futura, 2 dr., two-tone brown, 6 cyl., auto., air, stereo, cloth, cruise.

1982 Olds Cutlass Sierra, 4 dr., dark blue, auto., air, tilt, cruise, FM stereo, cloth seats

1982 Dodge Omni, 4 dr., lt. blue, 4 cyl., 4 spd., AM radio, cloth seats

1982 Plymouth Horizon, 2 dr., ice blue, 4 cyl., 4 spd., stereo 1982 Chrysler Fifth Ave., 4 dr., dark blue, leather lux. pkg., loaded

1982 Plymouth Reliant 4 dr., navy, air, cruise, PS, PB 1982 Plymouth Reliant 4 dr., lt. blue, rear def. PS, air

Krause renews drive for a part-time legislature

Because state government needs to be restructured and its costs to taxpayers reduced, State Representative Victor Krause (R-Rockford) today announced that he will again start a petition drive to put the question of a part-time Legislature on the 1986 ballot.

Next week Krause will also introduce a joint resolution in the Michigan House calling for a constitutional amendment that would create a part-time Legislature. Senator Ed Fredricks (R-Holland) will sponsor a companion Senate bill.

Under the amendment, each regular session of the Legislature would begin no sooner than the second Monday in January and adjourn no later than the second Monday in May.

"A part-time Legislature would be an important first step in the long overdue efforts to streamline state government," Krause said. "The people of Michigan are questioning the necessity of a full-time Legislature. Because they are footing the bill, I think taxpayers should make the decision."

The resolution must be approved by a two-thirds vote of the House and Senate, Krause said. After its adoption, it would be placed on the November 1986 ballot and would take effect January 1, 1987, if approved by the voters.

Two of Krause's House colleagues, State Representatives Michael Nye (R-Litchfield) and Tom Power (R-Traverse City),

250,000 people.

"There are only six full-time legislatures in the United States. The remaining 44 are part time. It is time we joined the national trend," Krause said. Anyone interested in obtain-

being mailed to more than ing petitions or receiving additional information can contact Representative Krause at (517) 373-0218 or (616) 874-7863 or they can contact The Part Time-Legislature Committee, P.O. Box 20205, Lansing, MI, 48901, at (313) 227-1400.

Osmonds to entertain at Chesaning Showboat

on Michigan's entertainment calendar ... the popular Chesaning Showboat can be counted upon to 'round the bend of the Shiawassee River in Chesaning for six full nights from July 8th until July 13th, 1985. It's a most exciting fun-packed show business extravaganza that offers something for everyone as Showboat marks its 44th appearance.

During the past 43 years some of the nation's greatest performers have appeared in Chesaning during Showboat Week. But as usual, the "big names" play second fiddle to the most important element of the Showboat presentation. The audience, composed of some who return year after year, always comes first. Their desires for entertainers are given foremost consideration when the Chesaning Showboat Committee selects talents each year. With this in

As certain as July follows June ments as they excel on guitar, saxaphone , bass, banjo, trumpet, violin, trombone, drums, and more. They have perfected their dance routines and learned to "read" an audience in order to present the most versatile perfor mance possible. The Osmonds let go and have fun while performing and their audiences soon sense this joy in a show that is entertaining for all ages.

Accompanying the Osmonds from the professional field will be the 21st Century Steel Band of Trinidad. This fantastic group plays everything from the Hallelujah Chorus from "Handels' Messiah" to contemporary tunes. Dink Freeman will also be on hand to provide his special comedy routines which are always a favorite portion of any evening's entertainment. Chuck Robinette and His Orchestra will return to pace the evening as backup for both the show business names and the talented local mind...the 1985 Showboat people who serve in the capacity Committee; composed of Chair- of vocal chorus, energetic endmen and the gorgeous Bohat Dancers. The man who brings it all together will again be Captain Bob Rhode. And, you needn't wait for the big opening night on July 8th to join in the fun. As usual, the exciting Showboat Festival Parade will put everyone in the mood as they lead off the festivities at 1:30 P.M. on Sunday, July 7th. Tickets will go on sale Feb ruary 25th at the Chesaning Showboat Ticket Office, 123 W. Broad Street, Chesaning, 48616. Or, reserve your night of fun by calling (517) 845-3056 from 9:00 A.M. until 5:00 P.M. Monday through Saturday. For your added enjoyment, additional sections are now open with comfortable seating. All parking is free at Chesaning Showboat Park, where craft and art shows will be in progress all duri Showboat Week. "Tolerance is the only real test of civilization."

1981 Chevrolet Malibu 4 dr., maroon, PS, PB, auto, air, V6, stereo. 1981 Pontiac T1000, 4 dr., red, 4 cyl., 4 spd., stereo 1981 Ford Escort, 4 dr., St. Wag., silver, 4 cyl., 4 spd. 1981 Dodge 024, 2 dr., It. blue, 4 cyl., 4 spd., AM radio 1981 Dodge St. Wagon, dark blue, 4 cyl., auto., stereo, cruise, rear defrost.

1980 Dodge Omni, 4 dr., brown, 4 cyl., 4 spd, AM/FM, rear def. 1980 Ford T-Bird, 2 dr., silver, 8 cyl., auto, PS, PB, AM/FM 8 track.

1980 Dodge Aspen, 2 dr., dark blue, 6 cyl., auto, PS, AM/FM stereo, sunroof.

1980 Chevrolet Citation, 2 dr., green, PS, PB, air, stereo

1979 Chrysler Newport, 4 dr., yellow, V8, auto., PS, PB, air, AM radio

1979 Ford Granada, 2 dr., It. blue, auto, PS, PB, AM/FM stereo, buckets, console

1978 Plymouth 4 dr., green, auto, AM, PS, PB, air

-TRUCKS-

1984 Chevrolet El Camino Conquista, 2-tone maroon, auto, 8 cyl., tilt, cruise, AM/FM stereo, cloth seats

1983 Ford Ranger XLS, 4x4, 4 cyl., 4 spd., FM stereo, cap 1982 Chevrolet C10 brown, V8, auto, PS, PB, AM/FM stereo, step bumper, topper

1979 Dodge B100 Conversion Van., silver, V8, auto., FM Stereo, PS, PB

1979 Dodge B100, Window Van, silver, 6 cyl., 4 spd., AM radio, cruise

1979 Dodge Ramcharger, 4x4 V8, auto, 2-tone, brown, running boards, AM/FM, spoke wheels, new tires 1977 Dodge B200 Van, brown, cruise, auto.



Deer are the only animals with bones called antlers on their heads. Antlers are true

co-authored the resolution.

Krause said he favors the concept of a "citizen/legislator" and said that part-time legislators, working at other professions, have a better understanding of how government relates to business and society.

The representative added that a shorter session would also make for more effective lawmakers. "Part-time legislators would be more accessible to their constituents while not in session. I think it's very possible to get caught in a vacuum in Lansing, and lose perspective of what is happening around the state," he said. "Being in the state Legislature should be a public service, big country album was released not a career."

movement began in spring 1983. add country to their versatile re-Although a similar petition drive was unsuccessful in 1984, Krause said this time the supporters are better funded and better fessional in every facet of show organized. The new effort will business. They have mastered

man Pat O'Hare, Pat Yule, Martin Horger, and Charles Sadilek, takes pleasure in announcing the appearance of a group that has been requested by so many loyal fans...the famous Osmond Brothers.

It's been over twenty-five years since the group was spotted by Andy William's father during a summer appearance at Disneyland. The then tiny dynamos were soon regulars on the Andy Williams television show. During the years they have changed their image from squeaky clean to comfortable country. And, their music style has kept pace with their new look. Their first in 1982 and since then they re-The part-time Legislature ceive more and more requests to pertoire.

Those lovable "cute little kids" have grown into being probe launched soon, with petitions twenty-eight musical instru-

Sir Arthur Helps



bones, unlike horns. There are more than 60 kinds of deer...caribou, elk, moose, musk deer, reindeer and white tailed deer are just a few.

STOP IN OR CALL ... PHONE 897-6656 HOURS: Monday thru Thursday 9am - 6pm; Friday & Saturday 9am - 9pm