Agenda Item #:

PALM BEACH COUNTY BOARD OF COUNTY COMMISSIONERS AGENDA ITEM SUMMARY

meeting Date: April 15, 2	 2014	() Consent () Ordinance	(X) Regular () Public Hearing
Department Submitted By: Submitted For:	Environmental R Administration/E	Resources Manageme RM	<u>ent</u>
		:=====================================	ه هر هر ان او در دان در در در در در در در

I. EXECUTIVE BRIEF

Motion and Title: Staff recommends motion to:

- A) adopt the Southeast Florida Regional Climate Action Plan providing actionable recommendations in support of regionally coordinated strategies and efforts in the areas of climate change mitigation and adaptation planning and community resilience; and
- **B) authorize** County Administrator to implement the Southeast Florida Regional Climate Action Plan to the extent possible with current and future budgeted resources and to seek grants and partnerships to assist in further implementation.

Summary: The Southeast Florida Regional Climate Action Plan provides 110 adaptation and mitigation strategies for addressing sea level rise and other climate issues within the region. The plan has a 5-year implementation goal with a companion implementation guide. The plan is intended to be a framework for actions that can be implemented through existing local and regional agencies, processes and organizations. It was developed through a regional, four-county partnership agreement known as the Southeast Florida Regional Climate Change Compact. Upon approval of this item, Palm Beach County will be the last of the four Compact counties to adopt the plan. Countywide (SF)

Background and Justification: A September 24, 2013, Board of County Commissioners Workshop introduced the document as the most significant work product of the Southeast Florida Regional Climate Change Compact. Additionally, significant outreach efforts through individual and group presentations were conducted to engage the municipalities in Palm Beach County for the purposes of strengthening communication, enhancing overall coordination and the offering of assistance. In accordance with commitments made by the Compact Partners of Broward, Monroe, Miami-Dade, and Palm Beach Counties, this plan provides the foundation for building community resilience through concerted action in reducing greenhouse gas emissions and adapting to regional and local impacts of a changing climate. The recommendations presented within aim to accomplish these goals while serving to protect the assets of the region's unique quality of life and economy, guiding future investments, and fostering livable, sustainable and resilient communities. Broward, Monroe, and Miami-Dade Counties have adopted this plan.

Attachments:

- 1. Southeast Florida Regional Climate Action Plan PowerPoint
- 2. Southeast Florida Regional Climate Action Plan
- 3. Regional Climate Action Framework: Implementation Guide

	— — — — — — — — — — — — — — — — — — —	
Recommended	by: All Fills	3/24/14
•	Department Director	Date
Approved by:	My	unly
	County Administrator	Date

II. FISCAL IMPACT ANALYSIS

A.	Five Year Summary	y of Fiscal Ir	npact:			
Fisca	l Years	2014	2015	2016	2017	2018
Capit	al Expenditures		190000			
Opera	ating Costs					
Exter	nal Revenues					
Progr	ram Income (County	<u> </u>				ALIVES
	nd Match (County)					····
NET!	FISCAL IMPACT	_0_	<u></u>		And the second s	
	DITIONAL FTE TIONS (Cumulative)	ŀ				
ls Ite	m Included in Curre	nt Budget?	Yes	No		
Budg	jet Account No.:	Fund	Agency	_ Org	Object	
		Program C	ode		_	
В.	Recommended Sc	ources of Fu	nds/Summaı	ry of Fiscal Ir	npact	
C.	Department Fisca					
	There is no fiscal costs associated budget process.	with plan in	ociated with oplementatio	n will be add	the plan. Ar Iressed in the	ny future e normal
A.	OFMB Fiscal and	or Contract	t Administrat	or Comment	s:	
	OFMB3/25 CG	33/26/20	914	Contract A	deministrator	low 31311/1
B.	Legal Sufficiency	:				
	Assistant County	Attorney				
C.	Other Departmen	t Review:				
	Department Direc	tor				

ATTACHMENT!

Southeast Florida Regional Climate Action Plan


Jon Van Arnam, Assistant County Administrator
Palm Beach County
April 15, 2014



SE Florida Regional Climate Action Plan

- Completed October 2012
- 3 year public planning process
- 135 subject matter experts
- 110 recommendations
- 7 planning areas
- Includes Implementation Guide

Download at www.southeastfloridaclimatecompact.org



Action Strategies

Seven focal areas:

- Sustainable Communities and Transportation Planning
- Water Supply, Management, and Infrastructure
- Natural Systems
- Agriculture
- Energy and Fuel
- Risk Reduction and Emergency Management
- Outreach and Public Policy

Building Community Resiliency





Regional Climate Action Plan Objective

To **integrate** climate adaptation and mitigation into **existing** systems.

To **implement** through **existing** local and regional organizations.

Tropical Storm Isaac 2012



Municipal Outreach

- Goal: Build Lasting Support and Partnerships
- Regional Climate Action Plan Workshops held:











IPARC (Municipal Planners)

Managers

North County Various public and civic groups

Outreach

- Enhance county department engagement
- Continue Action Plan municipal outreach
- Expand business and public awareness
- Share Compact resources and tools




Next Steps

- Adopt Regional Climate Action Plan
- Adopt Comprehensive Plan Revisions
- Identify what is already being done
- Prioritize Action Items
- Track RCAP Implementation
- Continue to monitor revised sea level rise projections and evolving science














A Region Responds to a Changing Climate

Southeast Florida Regional Climate Change Compact Counties

Regional Climate Action Plan

October 2012





A Region Responds to a Changing Climate

Southeast Florida Regional Climate Change Compact Counties

Regional Climate Action Plan

October 2012

Contents

I.	Executive Summary	نا
II.	Introduction and Background: Southeast Florida Regional Climate Change Compact as Guidance for Regional Policy and Planning	}
III.	Compact Awards and Recognitions	2
IV.	Compace Work Completed	3
	a. Policy and Advocacy	3
	b. A Baseline of Greenhouse Gas Emissions for Southeast Florida	,
	c. Unified Sea Level Rise Projection	
	d. Inundation Mapping and Vulnerability Assessment of Areas at Risk by Sea Level Rise	8
V.	Southeast Florida Regional Climate Action Plan Planning Process	10
	Structure of the Regional Climate Action Plan	11
	 RCAP Regional and Municipal Government Collaboration and Shared Implementation 	12
VI.	Regional Plan Recommendations	13
	Suscainable Communities and Transportation Planning	13
	Water Supply, Management and Infrastructure	26
	Natural Systems	31
	Agriculture	35
	Energy and Fuel	36
	Risk Reduction and Emergency Management	
	Outreach and Public Policy	42
VII.	Condusions	48
	The Significance of the Southeast Florida Regional Climate Change Compact	48
	Next Steps	49
ЛШ.	Appendices	A -1
	A. Southeast Florida Regional Climate Change Compact	A- 1
	B. Work Group Recommendations	B -l
	C. Contributing Technical and Staff Experts	C-1
	D. Regional Transportation Network	D-1
IX.	Supporting Documents	80
	A. Regional Climate Action Plan Implementation Guide	
	B. Compact Councies' Policy and Advocacy Implementation Report	
	C. Regional Greenhouse Gas Emissions Inventory Baseline Period: 2005 - 2009	
	D. A Unified Sea Level Rise Projection for Southeast Florida	
	E. Analysis of the Vulnerability of Southeast Florida to Sea Level Rise	
	F. Adaptation Action Areas (Florida Department of Economic Opportunity White Paper)	
	1 1 /	

ACKNOWLEDGEMENTS

This Regional Climate Action Plan is the result of true collaboration — this document and its many supporting publications are the product of existing staff and resources from the various cooperating agencies. No additional public dollars were dedicated to this effort. The Southeast Florida Regional Climate Change Compact was forged during the most difficult national economy since the Great Depression. We came together with purpose and quickly realized the value of sharing resources, expertise and information. Competitors became collaborators. Challenges became successes. At a moment when local government is pressed to achieve maximum efficiency, the Compact enabled a level of intergovernmental cooperation unprecedented in Southeast Florida's history. Many have contributed to the Compact process, including more than 90 members of the public that took the time to submit comments to a previously published draft. While several individuals are recognized here, Appendix C contains a full list of the people and organizations that helped bring this Regional Climate Action Plan to fruition.

Staff Steering Committee

- Mr. Jon Van Arnam, Palm Beach County
- Ms. Carrise LeJeune, City of Boynton Beach (Palm Beach County)
- Dr. Jennifer Jurado, Broward County
- Ms. Patti Webster, Broward County
- Ms. Susanne Torriente, City of Fort Lauderdale (Broward County)
- Ms. Nichole Hefty, Miami-Dade County
- Mr. Mark Woerner, Miami-Dade County
- Mr. Roman Gastesi, Monroe County
- Mr. Michael Roberts, Monroe County
- Ms. Alison Higgins, City of Key West (Monroe County)
- Mr. Rod Braun, South Florida Water Management District
- Ms. Kim Shugar, South Florida Water Management District (former)
- Mr. Jim Murley, South Florida Regional Planning Council (ex officio)
- Mr. Steve Adams, Institute for Sustainable Communities (staff)

Support and Technical Staff

- Ms. Bonnie Finneran, Palm Beach County
- Mr. John Reiser, Palm Beach County
- Dr. Nancy Gassman, Broward County
- Mr. Donald Burgess, Broward County
- Ms. Debbic Griner, Miami-Dade County
- Ms. Rhonda Haag, Monroe County
- Mr. Kevin Wilson, Monroe County
- Mr. Doug Gregory, Monroe County
- Ms. Diana Umpierre, South Florida Water Management District
- Dr. Jayantha Obeysekera, South Florida Water Management District
- Mr. Chris Bergh, The Nature Conservancy

Joint Policy Advisory Team

- Mr. Jon Van Arnam, Palm Beach County
- Mr. Todd Bonlarron, Palm Beach County
- Mr. Robert Robbins, Palm Beach County
- Ms. Bonnie Finneran, Palm Beach County
- Mr. Rich Walesky, Palm Beach County (former)
- Dr. Jennifer Jurado, Broward County
- Ms. Patti Webster, Broward County
- Ms. Susanne Torrienre, City of Fort Lauderdale
- Mr. Joe Rasco, Miami-Dade County
- Mr. Paul Voight, Miami-Dade County
- Mr. Roman Gastesi, Monroe County
- Mr. Michael Roberts, Monroe County
- Mr. Rod Braun, South Florida Water Management District
- Ms. Kim Shugar, South Florida Water Management District (former)

I. Executive Summary

Welcome to the first Southeast Florida Regional Climate Action Plan. The Southeast Florida Regional Climate Change Compact (Compact), a unique and collaborative effort among Palm Beach, Broward, Miami-Dade, Monroe Counties, their municipalities and partners, has worked over the past two years to develop this plan with an initial five-year horizon. The plan is a critical milestone of the Compact, entered into by Palm Beach, Broward, Miami-Dade, and Monroe Counties in January 2010. Much of the Compact's work up to this point has served to unite, organize, and assess our region through the lens of climate change in setting the stage for action. Specific accomplishments include the development of regionally-consistent methodologies for mapping sea-level rise impacts, assessing vulnerability, and understanding the sources of regional greenhouse gas emissions. Collectively, these work products provide the foundation for this Regional Climate Action Plan, which calls for concerted action in reducing greenhouse gas emissions and adapting to regional and local impacts of a changing climate. The recommendations presented here aim to accomplish those goals while also serving to protect the assets of the region's unique quality of life and economy, guiding future investments, and foscering livable, sustainable and resilient communities.

The Compact was established with a strong recognition of the region's diversity and its commonalities. It accepted the varying degrees of progress in the areas of climate change adaptation and mitigation in order to inform, to improve, and to advance regional planning efforts. rogether. This Regional Climate Action Plan too recognizes the diversity of Southeast Florida, yet provides the common framework for Sustainable Communities and Transportation Planning to be aligned across the region, as implemented. Inevitably this will occur at various stages and varying degrees, but with the benefit of working within a regional context. This is Southeast Florida, with all its uniqueness; the plan recognizes the need to protect and address our vulnerable Water Supply, Management and Infrastructure and preserve our fragile Natural Systems and Agricultural resources. The plan provides for steps to move toward resilience and reduce emissions through exploring alternatives and decreasing our use of Energy and Puel. The plan builds upon our strength as effective emergency responders and integrates climate change hazards in Risk Reduction and Emergency Management planning. Finally, the Regional Climate Action Plan creates a common vocabulary for Outreach and Public Policy development to effectively communicate the steps from risk to resilience with the general public, voters, elected officials and decision makers in Southeast Florida, the state and the nation.

The specific recommendations put forth in this plan were developed through a collaborative process involving nearly 100 subject matter experts from a host of professions representing the

Southeast
Florida is
considered one
of the most
vulnerable
areas to climate
change and sea
level rise.

public and private sectors, area universities, and not-for-profit organizations. These stakeholders brought to the table the knowledge of their "craft" as well as information on successful initiatives already underway locally or in other communities. Many of the recommendations build upon best practices sprinkled throughout our region, such as regional collaboration on transportation planning and land use criteria that foster walkable and healthy communities. Others delve into "new" frontiets in calling for the integration of climate change into planning and decision-making processes in ways that no local government has yet implemented.

The overall objective was and remains to integrate climate adaptation and mitigation into existing decision-making systems and to develop a plan that can be implemented through existing local and regional agencies, processes and organizations. It is in that spirit that this plan provides the

common integrated framework for a stronger and more resilient Southeast Florida starting today and for tomorrow.

The 110 action items detailed in the plan's seven goal areas are to be accomplished over the next five years with annual reports to mark progress. The policy recommendations will be implemented through several approaches including:

- existing legal structures, planning and decision-making processes;
- the development of new policy guiding documents by local and regional governing bodies; the development of operational guidance documents;
- the development of consistent goals and progress indicators throughout the various governments in the region;
- · a coordinated multi-disciplinary ontreach and education program; and
- processes for focused and prioritized investments

Every organization in the region has a role to play in making Southeast Florida a resilient and sustainable community of communities.



II. Introduction and Background: Southeast Florida Climate Change Compact Guidance for Regional Policy and Planning


Southeast Florida is considered one of the most vulnerable areas to climate change and sea level rise. In the spring of 2009, several Southeast Florida counties and cities were making the counds in the halls of Congress to advocate for climate policy. A great deal of work had been invested individually by each jurisdiction; however, each had slightly different baseline emissions figures at different points of time and different sea level rise planning scenarios. The need for regional coordination became quite evident. With 5.6 million residents within the geographic boundaries of the four counties as of the 2010 Census, exceeding the population of 30 states and representing 30 percent of Florida's population and Gross Domestic Product, there is an obvious and unique strength in the region's size and in numbers. That realization paved the way for a unique arrangement – the Compact – a voluntary and cooperative partnership among governing bodies to tackle one of, if not the most important issue facing our generation. This targeted and focused collaborative is the vision and framework for regional resilience. It respects the diversity of the region and the autonomy of the many governing bodies.

The Compact began with a commitment among elected officials representing each of the four counties to return to Southeast Florida and to coordinate in the hosting of a regional climate summit. The Summit would serve as a platform for broader discussion among county and municipal elected officials and the community as to the pressures and challenges that climate change poses for Southeast Florida with a call for unified action. Just four months later, their vision began to take shape when the four County Commissions jointly held the 2009 Regional Climate Leadership Summit. This first Regional Summit led to the ratification of the Southeast Florida Regional Climate Change Compact by January 2010, with unanimous votes within each County Commission (Appendix A). Since adoption, the Counties have assigned existing staff resources to support implementation of the Compact under the direction of a Compact Staff Steering Committee.

The Compact Staff Steering Committee is comprised of two staff members from each county, one municipal representative from each county and a non-voting member from the South Florida Water Management District who was invited to participate. Municipal members represent the cities of Fort Lauderdale, Key West and Boynton Beach. The Compact Staff Steering Committee is a small, core group of professional staff engaged in this process since 2009.

The Compact commitments include:

- Joint legislative policy development;
- Development of a regional greenhouse gas (GHG) baseline;
- Development of regionally consistent sea level rise projections for the coming decades;
- Development of Preliminary Inundation Mapping;
- Development of a Regional Climate Action Plan; and
- · Coordination of Annual Leadership Summits.



The Compact paved the way for early work in 2010 to develop the unified regional baseline and sea level rise planning scenarios. Summaries of these work products are provided in Section IV. This early work served as the foundation for the development of this regional framework through three Work Groups: Built Environment, Transportation, and Land and Natural Systems. These Work Groups were chaired by Staff Steering Committee members and expanded to include local and regional experts from the public and private sectors and academia.

III. Compact Awards and Recognitions

Since adoption, the Compact has won recognition through awards from ICLEI and the National Association of Counties, a requested white paper from the White House Domestic Policy Council, a request to host a listening session for the White House Council on Environmental Quality's (CEQ) Interagency Adaptation Task Force, and specific references within the Task Force's Final Report to the president. Subsequent federal agency engagement in the Compact has been highlighted in CEQ reports to the president, including the most recent Task Force report submitted in October 2011.

IV. Compact Work Completed

The adoption of the Compact initiated an ambitious schedule requiring the completion of a robust body of work leading to this Regional Climate Action Plan. Since Compact adoption in January 2010, the four Compact Counties have completed the following:

a. Policy and Advocacy

Sections 1 – 4 of the Compact Resolution commit the Compact Counties to develop joint climate and energy-related policy positions and advocacy strategies to influence state and federal legislation. Specifically, provisions of the Compact call for urging Congress to pass legislation that: recognizes the unique vulnerabilities of Southeast Florida to climate change impacts, especially sea level rise; allocates federal climate change funding based on vulnerabilities; designates areas of Southeast Florida as uniquely vulnerable and of federal interest for the purpose of securing enhanced levels of federal participation in regional adaptation projects; and supports strengthening policies relating to global climate change.

Since the ratification of the Compact, the Compact partners have advanced policy and advocacy goals through joint positions, resolutions, letters and funding proposals and advocacy in Tallahassee and Washington, D.C. In addition, during the 111th and 112th sessions of the United States Congress, the Compact partners collaborated in the submittal of a joint Climate Adaptation Pilot Project Proposal, a funding request to support regional hydrologic modeling needed to guide adaptation planning in response to projected sea level rise. In May 2010, elected officials and other leaders representing the Compact Counties jointly advocated in Washington, D.C. to highlight the region's vulnerabilities and needs related to climate change impacts, to seek support for greater recognition of adaptation strategies in federal climate policies and for the appropriations of projects such as the regional Pilot Project.

On June 24, 2010, in response to the Deepwater Horizon Oil Spill that threatened the region's environment and economy, the Compact Counties conducted a well-attended conference calling for comprehensive federal energy policy and protection of Florida's state and federal waters from the impact of oil drilling. In concert with local municipalities and Leagues of Cities, the event produced the Southeast Florida Response to Deepwater Horizon Oil Spill Letter to President Obama and resolutions in support for comprehensive climate legislation, restoration of damages due to the oil spill and for a ban on oil drilling within Florida's Territorial Waters.

As a centerpiece of the Compact Counties' commitment to developing regional legislative policies and advocacy strategies, the Compact Counties adopted the 2011 and 2012 Southeast Florida State and Federal Energy and Climate Legislative Programs and utilized these programs as the basis of joint advocacy to Congress and the Florida Legislature. The 2011/12 State and Federal Legislative Programs include support for:

- the Southeast Florida Climate Adaptation Pilot Project Proposal;
- providing a definition of "Adaptation Action Areas (AAA)" in state
 law:
- · greater recognition of adaptation as a critical climate strategy;
- adopting a State Renewable Energy Portfolio Standard of 20 percent renewable energy by 2020;
- federal legislation to create and fund new infrastructure programs to assist local governments in adapting to the impacts of sea level rise;
- federal recognition of AAA's for the purpose of funding infrastructure vulnerable to sea level rise
- removing federal barriers to Property Assessed Clean Energy (PACE) and PACE-like programs, posed by the Federal Housing Finance Agency, to encourage energy efficiency and renewable energy improvements for residential homes and commercial buildings; and
- opposing oil drilling in federal waters on Florida's Outer Continental Shelf and the Everglades.



Utilizing the Compact Counties' Legislative Programs as guidance during the 2011 Florida Legislative Session, the Compact Counties were successful in helping to amend state law to reflect priority policy goals. The regional partners helped draft and led efforts to provide for a designation of "Adaptation Action Areas"

in Florida's growth management laws, thus creating a new tool for local governments to identify areas vulnerable to coastal flooding resulting from the impacts of sea level rise and to prioritize infrastructure improvements and funding for improved resilience. Immediately following changes to

The plan is a critical milestone of the Compact ...

... a vision and framework for regional resilience. state law, a Members Letter was signed by several members of Florida's Congressional Delegation requesting support for defining AAA in federal law. Subsequent to the Members Letter, the Compact Counties' lobbyists and Delegation Members have requested the inclusion of language enabling at-risk, multi county regions impacted by sea level rise to qualify for 2012 Energy and Water Appropriations. During the 2012 Florida Legislative Session the Compact Counties were successful in helping to amend the Florida Energy Act to provide for commercial buildings to qualify for energy efficiency program funding through the Local Option Sales Tax.

The Regional Climate Action Plan contains actionable recommendations related to public policy and outreach in recognition of the fact that a continued commitment to collaborate with local, state and federal policy makers, as well as the non-profit and private sectors, is fundamental to long-term success of the Compact. Additionally, the continued and enhanced role of policy advocacy through regional collaboration, especially during tumultuous economic and political times, are important to ensure that current efforts are not undermined and the Compact Counties' future efforts related to sustainability are achieved.

b. A Baseline of Greenhouse Gas Emissions for Southeast Florida

Prior to the Compact, many jurisdictions within Southeast Florida had completed emission inventories using a variety of baseline years. The Compact called for the identification and quantification of Greenhouse Gas (GHG) emissions across Southeast Florida "with a particular focus on emissions from inter-county travel and commerce." Consistent with this charge, staff estimated GHG emissions resulting from an inventory of select sectors — transportation and the built environment divided into residential, commercial and industrial subsectors — using the ICLEI International Local Government Emissions Analysis Protocol (IEAP) within the ICLEI Clean Air and Climate Protection 2009 (CACP 2009) software. "Non-regional" emissions such as the waste sector (including landfill and wastewater treatment) and local government operations were not included as they were deemed to be primarily under the control of individual jurisdictions. Other sectors such as natural areas and agriculture (including their carbon sequestration or "sink" capacity) were not included here due to lack of local information.

As emissions track closely with economic output and as this analysis was initiated during the most significant economic downturn since the 1930s, staff decided to inventory annual emissions for each year from 2005 through 2009 (five full years) and average the results for each sector over those five years for use as a future baseline. By doing so, the inventory averages contain years of both high growth and contraction. The full Regional Inventory report is included as a supporting document to the Regional Climate Action Plan process.



Southeast Florida peaked in total GHG emissions in 2006 and declined in the following three years, consistent with the performance of the national economy during this period (Table 1). The relative emissions contribution of each County to the aggregated regional emissions reflects population and size.

Table 1: Regional Emissions by County (MMTCO,e)

County	2005	2006	2007	2008	2009
Broward	22,655,421	22,657,880	21,921,832	21,216,712	20,810,719
Miami-Dade	28,715,847	29,058,677	27,832,307	27,057,988	26,859,326
Monroe	1,504,047	1,532,500	1,465,634	1,408,288	1,417,206
Palm Beach	16,588,536	16,658,369	15,920,070	15,785,752	15,675,174
Regional Sources	254,537	250,984	237,691	222,113	155,359
Totals	69,718,390	70,158,412	67,377,537	65,690,854	64,917,785

Regional emissions, across all sectors examined, were approximately 64.9 million metric tonnes of carbon dioxide equivalent (MMTCO₂e) in 2009, down from 69.7 MMTCO₂e in 2005. The five-year average of emissions (67.6 MMTCO₂e) shows that the transportation sector is the largest single source of regional emissions. The Residential and Commercial buildings sectors jointly contribute 54 percent to regional emission (Table 2).

Table 2: Regional Emissions by Sector (MMTCO.e)

Sector	2005	2006	2007	2008	2009	Five Yr Avg
Residential	19,963,638	19,989,441	18,685,833	18,186,886	18,237,990	19,012,757
Commercial	17,884,892	18,212,352	17,356,620	17,314,930	17,083,809	17,570,521
Industrial	1,075,979	1,103,572	961,883	888,111	811,016	968,112
Transportation	30,793,879	30,853,046	30,373,200	29,300,926	28,784,969	30,021,204
Totals	69,718,390	70,158,412	67,377,537	65,690,854	64,917,785	67,572,596

c. Unified Sea Level Rise Projection

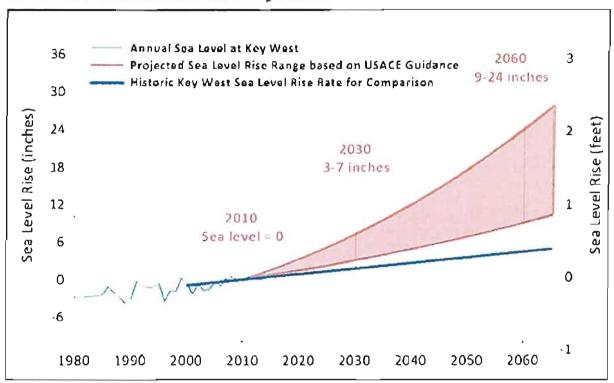


Figure 1: Unified Southeast Florida Sea Level Rise Projection for Regional Planning Purposes. This projection uses historic tidal information from Key West and was calculated by Kristopher Esterson from the United States Army Corps of Engineers using USACE Guidance (USACE 2009) intermediate and high curves to represent the lower and upper bound for projected sea level rise in Southeast Florida. Sea level measured in Key West over the past several decades is shown. The rate of sea level rise from Key West over the period of 1913 to 1999 is extrapolated to show how the historic rate compares to projected rates. Methods are described in a supporting document, "A Unified Sea Level Rise Projection for Southeast Florida" available online at: southeastfloridaclimatecompact.org.

At the first Regional Climate Leadership Summit, the local diversity in sea level rise (SLR) projections was highlighted as a concern, and a barrier, to achieving regionally consistent adaptation policies and demonstrating a coordinated local effort to higher decision-making levels. Following the summit, the Compact Staff Steering Committee recognized the critical need to unify the existing local SLR projections to create a single regional SLR projection. Key participants in developing the existing projections and other local scientists specializing in the areas of sea level rise and climate change were invited to participate as the Regional Climate Change Compact Technical Ad hoc Work Group (Work Group). Their objective was to work toward developing a unified SLR projection for the Southeast Florida region for use by the Compact Counties and partners for planning purposes to aid in understanding potential vulnerabilities and to provide a basis for outlining adaptation strategies for the region.

Through a series of facilitated discussions, the Work Group reviewed the existing projections and the current scientific literature related to SLR with particular emphasis on the impact of accelerating ice melt on projections. The Work Group recommended that the SLR projection be based on the United States Army Corp of Engineers (USACE) July 2009 Guidance Document until more definitive information on future SLR is available. The projection uses Key West tidal data from 1913-1999 as the foundation of the calculation and references the year 2010 as the starting date of the projection. Two key planning horizons are highlighted: 2030 when SLR is projected to be 3-7 inches and 2060 when SLR is projected to be

Mapping
different SLR
inundation
scenarios helps
to identify areas
at potential
risk and aids
in planning
for adaptation
strategies.

9-24 inches. Based on the projection, a SLR of one foot is projected to occur between 2040 and 2070 with sea level continuing to rise into the future. Due to the rapidly changing body of scientific literature on this topic, the Work Group recommended that the projection be reviewed and possibly revised four years from final approval by the Compact Staff Steering Committee and after the release of United Nations Intergovernmental Panel on Climate Change Fifth Assessment Report. "A Unified Sea Level Rise Projection for Southeast Florida" White Paper is available as a supporting document to this Regional Climate Action Plan.

d. Inundation Mapping and Vulnerability Assessment of Areas at Risk by Sea Level Rise

Southeast Florida is highly vulnerable to SLR due to its peninsular geography and low topography. Mapping different SLR inundation scenarios helps to identify areas at potential risk and aids in planning for adaptation strategies. The Compact Inundation Mapping and Vulnerability Assessment Work Group was formed to perform a regional vulnerability assessment. Geographic Information System (GIS)



practitioners, representing the Compact Counties as well as the South Florida Water Management District (SFWMD), local universities and federal agencies, worked with National Oceanographic and Atmospheric Administration (NOAA) Coastal Services Center (CSC) experts to understand inundation mapping methodologies, define the local challenges, review available ropographic

source data and create a consensus ser of methods and criteria for inundation mapping. Additional discussions, surveys and workshops were used to develop planning parameters that would be part of the regional SLR vulnerability assessment. Using these commonly agreed-to parameters and data sources, the SFWMD produced inundation layers to represent areas potentially vulnerable to one-, two- and three-foot SLR scenarios. These layers were used by each of the four Compact Counties to perform a vulnerability assessment for their jurisdiction. See the supporting publication for the County level assessments and detailed methods for inundation mapping and the vulnerability analyses.

This
understanding
of a likely future
allows us to
take action
now to protect
assets and invest
wisely.

All of the Compact Counties are vulnerable to SLR However, the degree and extent of potential impacts vary across the region due to differences in land elevation and geomorphology. The southernmost counties are expected to experience the greatest direct impacts, with lessening impacts as one travels northward. Nearly 80 percent of the lands potentially affected regionally in the one-foot scenario are conservation lands, especially coastal wetlands. Low lying natural systems made up of buttonwood, mangrove, scrub mangrove, and herbaceous coastal saline and freshwater wetlands are significantly impacted in all SLR scenarios. The upper estimate of curtent taxable property values in Monroe, Broward, and Palm Beach Counties vulnerable in the one-foot scenario is \$4 billion with values rising to more than \$31 billion at the three-foot scenario. The greater values reflected in the financial impacts are coastal residential properties with ocean access and high taxable value.

In terms of the critical infrastructure reviewed, projected inundation is often confined to marginal areas of the properties or impacting existing drainage infrastructure on site. This is generally true for the region's ports, airports, schools, landfills and hospitals. Montoe County is the exception with predicted building and infrastructure damage to these critical resources especially at the two

Taxable property value vulnerable in the one-foot SLR scenario is \$4 billion ...



with values rising to more than \$31 billion at the three-foot SLR scenario. and three-foot SLR scenarios. Three of Monroe's four hospitals, 65 percent of schools and 71 percent of emergency shelters are located on property at elevations below sea level at the one-foot scenario. Power plant properties in Miami-Dade and Broward as well as energy transmission facilities in Monroe begin to become inundated at the one-foot scenario. While railroads are negligibly impacted, more than 81 miles of roadway from Miami-Dade through Palm Beach are impacted at the one-foot scenario, increasing to more than 893 miles at the three-foot scenario.

The intent of the GIS-based analysis conducted by the Compact Work Group was to provide a preliminary assessment of sea level rise vulnerabilities for regional planning and policymaking purposes. This analysis did not include other possible impacts associated with sea level rise that require more complex modeling efforts, or indirect impacts, such as delineating what properties may become less accessible due to inundated roadways. Despite these limitations, the GIS-based vulnerability assessment conducted by the Compact Work Group serves to identify areas of potential concern for regional planning of adaptation strategies. It also highlights the need for continued mitigation of greenhouse gas emissions as a means to reduce future sea level rise impacts.

To prepare Southeast Florida for the likely impacts of sea level rise estimated by the vulnerability assessment, cooperation is vital, not only among the Compact Counties, but also among the municipalities, local, regional, state and federal agencies serving the region. Strengthening this regional effort will be critical in order to coordinate public policies and adaptation measures that ensure the region's sustainability and economic growth

V. Southeast Florida Regional Climate Action Plan Planning Process

Members of the Compact Staff Steering Committee and representatives of numerous federal, state, and country agency partners met in February 2011 for a workshop to review the work completed ro date and plan a course of action going forward. Workshop participants brainstormed issues including the scope of the Regional Climate Action Plan, criteria to select priority issues, defining regional versus local efforts, areas of expertise needed in issue specific work groups and how best to separate issue areas to be examined into logical, workable groupings. Also discussed were the timeline for the planning process and how to incorporate feedback from the Compact Staff Steering Committee and other stakeholders.

The Compact Staff Steering Committee organized three work groups to develop specific recommendations for reducing GHG emissions and building climate resilience across the region.

The three work groups, Built Environment, Transportation, and Land and Natural Systems were designed to bring local experts with differing work experiences and areas of responsibility together to share knowledge and expertise. Each work group consisted of more than 30 individuals from all parts of the four-county region, listed in Appendix C. Work group participants included representatives of academia, non-profits, the private sector and all levels of government. After several work sessions, surveys and much correspondence, draft recommendations were presented to the Compact Staff Steering Committee at a July 2011 workshop. After review and comment, the Compact Staff Steering Committee provided guidance to the three

Every
organization
in the region
has a role to
play in making
Southeast
Florida a
resilient and
sustainable
community of
communities.

work groups in finalizing the strategies to be included in the Regional Climate Action Plan and convened a "Super Committee" to address three cross-cutting issues that emerged separately from the work groups. The full extent of recommendations from each work group is available as a supporting publication.

Structure of the Regional Climate Action Plan

To further review, consolidate, and categorize the numerous recommendations, the Super Committee was created consisting of key representatives from each Work Group, the Work Group chairs, and representative County staff. The Super Committee worked to consolidate the recommendations into seven categories, including:

- Sustainable Communities and Transportation Planning
- · Water Supply, Management and Infrastructure
- Natural Systems
- Agriculture
- Energy and Fuel
- · Risk Reduction and Emergency Management and
- Outreach and Public Policy

The definition of each category and the recommendations are detailed as the Regional Climate Action Plan.

The draft Regional Climate Action Plan was released at the third annual Regional Climate Leadership Summit held in Key Largo on December 8 and 9, 2011. The Compact Staff Steering Committee aggressively sought public input and feedback from December through March 2012.

During this time, many public presentations on the draft plan and the Regional Compact were delivered throughout the region. Officially, 105 distinct comments were received through the Compact website from 91 individuals. All comments were reviewed by the Compact Staff Steering Committee and the Work Group Chairs. Since many comments were focused on the details of implementation, those thoughts and ideas are captured in the Implementation Guide that is published as a companion resource to the Regional Climate Action Plan. This public comment period resulted in a more robust regional document.

RCAP ... Regional and Municipal Government Collaboration and Shared Implementation

The Southeast Florida Regional Climate Change Compact emerged in 2009 as a collaborative venture among Palm Beach, Broward, Miami-Dade and Monroe Counties and as such, served as the imperus for creating a common framework for climate change mitigation and adaptation strategies throughout the Southeast Florida region. This initial effort for the Compact Counties to collaborate on a regional scale, proved to be an important first step in gaining public and political support required for the advancement of this comprehensive planning initiative. Early on, municipal government engagement and commitment was also recognized as critically important to

the success of the Compact.

There are more than 100 local city governments in the region, each at varying stages of climate mitigation and adaptation planning and implementation. To formally begin collaborative efforts among local governments, the Compact Counties



mer jointly with municipal government representatives at the Second Annual Climate Leadership Summit in 2010. More recently, the Compact Staff Steering Committee membership was expanded with municipal representation to ensure involvement of cities in the drafting of the Regional Climate Action Plan. Successful implementation of the Regional Climate Action Plan strategies requires this continued collaboration.

In the forthcoming years, the Compact Counties expect to build coalitions with more municipalities, the various Leagues of Cities, special districts and other governmental entities, including the Treasure Coast counties participating in the Seven50 Suscainable Communities Initiative.

The Compact Counties and municipal partners are committed to the implementation of the Regional Climate Action Plan. Of course, implementation strategies must be sensitive to the different governance structures of counties and municipalities. Because of the variances in government structures, management policies, land use authorities, charters (where present), and the political environments of member counties and municipalities, implementation is expected to take on different forms. This Plan should be viewed as a framework to help guide policies and projects and implementation must be flexible to address specific local conditions.

It is also important to emphasize that the Regional Climate Action Plan does not provide a mandate for any country or municipal actions, but rather serves as a living document with options that each regional or local government may adopt and utilize based on their interests and vision for the future. Over time, this document will be enhanced as more data becomes available, scientific projections are refined, and best management practices are developed and tested.

The success of the planning efforts thus far is a testament to the political leadership and staff dedication to Southeast Florida. We recognize that by combining our efforts and resources, we are in a better position moving forward. The Compact is at an important turning point. As each partner continues to implement different initiatives, at its own pace and within the context of each individual entity, these individual steps will lead to collective results for a more resilient region. Join us, no step is too big or too small.

VI. Regional Plan Recommendations

The following recommendations are the result of much labor by many individuals and organizations dedicated to a more sustainable and resilient Southeast Florida. The 110 actionable recommendations presented here form the core of Southeast Florida's first Regional Climate Action Plan. These measures draw from and build upon the experience of each partner gained prior to regional collaboration. Some, therefore, are familiar requiring only additional partners for differing scales of implementation. Others are new and designed specifically to address the challenges that become evident through a regional perspective. The Compact Staff Steering Committee has produced a companion document, titled the Regional Climate Action Plan Implementation Guide, to provide further insight and guidance on how each of these recommendations can be put to work for Southeast Florida. The Regional Climate Action Plan Implementation Guide is available online at: southeastfloridaclimatecompact.org/.

Sustainable Communities and Transportation Planning

With the establishment of a Unified SLR Projection and the Preliminary Vulnerability Analysis, the picture of the likely future of our region is coming into focus. While the specific conditions at a given point in the future are impossible to predict, the range of potential future conditions has been defined based upon the best available science which includes an agreed upon level of uncertainty. This understanding of a likely future allows us to take action now to protect assets and invest wisely. As the science, monitoring, and modeling of impacts continue to be refined, this area of the plan recommends actions to integrate climate change consideration into existing and future policy decision making processes and municipal and county Comprehensive Plans with the goal to achieve resilience, reduce risk and further greenhouse gas emissions reductions.

As one of many tools available in the comprehensive planning process, this section includes several recommendations addressing the designation and implementation of Adaptation Action Areas which are expected to aid in focusing technical assistance and funding opportunities to areas most vulnerable to the impacts of sea level rise and coastal flooding. In 2011, the Florida Legislature amended state law to provide for Adaptation Action Areas as an optional designation in local comprehensive plans for those identified areas experiencing coastal flooding due to extreme high tides and storm surge and the related impacts of sea level rise. The law also provides for the development of adaptation policies and will maximize funding opportunities for infrastructure needs associated with Adaptation Action Areas. Subsequent to recent changes to state law,

members of Congress have since requested the definition of Adaptation Action Areas in federal law to provide for appropriations for adaptation planning and infrastructure needs in designated areas. It is realistic to believe that future funding opportunities will become available through federal and state appropriations and grants for Adaptation Action Areas or areas similarly designated for adaptation planning.



Sustainable Communities

GOAL: Reduce financial and physical losses in our building stock by reshaping where and how we build.

SP-1 Support implementation of the Regional Climate Action Plan by including

recommendations from the Plan into existing land use and policy decisions and related elements of the municipal and county Comprehensive Plans, as appropriate; and recognize the Plan as a basis for the development of new goals, objectives and policies through the appropriate local government Comprehensive Plans.

- SP-2 Develop policies, strategies and standards that will serve as guidance for climate change related planning efforts. Municipal and county planning authorities are encouraged to develop policies to improve resilience to coastal and inland flooding, salt water intrusion, and other related impacts of climate change and sea level rise in their Comprehensive Plans, Sustainability Action Plans, Vision Plans, Stormwater Master Plans, Transit Development Plans, Long Range Transportation Plans, Adaptation Action Area Plans, Climate Change Plans and other green planning efforts.
- SP-3 Incorporate "Adaption Action Area" definition (as provided for in Florida law) into municipal and/or county Comprehensive Plans, to provide a means to identify those areas deemed most vulnerable to sea level rise and other climate change impacts including but not limited to extreme high tides, heavy local rain events, and storm surge for the purpose of prioritized funding and adaptation planning.
- SP-4 Develop criteria in collaboracion with municipal and county planning authorities for the purpose of defining Adaptation Action Areas as well as other areas requiring adaptation improvements related to coastal flooding and sea level rise that may include, but not be limited to:
 - · Areas below, at, or near mean higher high water;
 - Areas which have a hydrological connection to coastal waters;
 - Areas designated as evacuation zones for storm surge; and/or
 - Other areas impacted by climate related drainage/flood control issues.



- SP-5 Conduct new or utilize existing vulnerability analysis and other technical tools as they are developed as a means for identifying Adaptation Action Areas as well as other areas requiring adaptation improvements related to coastal flooding and sea level rise, to provide guidance for adaptation planning efforts in areas especially at risk to sea level rise, tidal flooding and other related impacts of climate change.
- SP-6 Develop policies, as provided for in Florida law and in collaboration with the appropriate municipal and county planning authorities, related to areas designated as Adaptation Action Areas or similarly vulnerable areas to improve resilience to coastal flooding, sea level rise and other climate related vulnerabilities and provide guidance for other adaptation planning efforts.
- SP-7 Develop sea level rise scenario maps to be considered for inclusion in appropriate Comprehensive Plans and/or regional planning documents as determined by the appropriate local government to guide municipal and county government climate adaptation planning efforts and continue to update regional and local planning efforts as more data becomes available and scientific projections are refined.
- SP-8 Identify locations within Adaptation Action Areas or similarly vulnerable areas where targeted infrastructure improvements, new infrastructure, or modified land use and/or development practices could reduce vulnerability and/or improve community resilience.
- SP-9 Coordinate regionally across municipalities and county planning authorities on the development of projects and funding proposals to seek prioritized funding for identified infrastructure needs and specific adaptation improvements required within Adaptation Action Area or other related adaptation planning areas.
- SP-10 Work with appropriate local, regional and state authorities to revise building codes and land development regulations to discourage new development or post-disaster redevelopment in vulnerable areas to reduce future risk and economic losses associated with sea level rise and flooding. In these areas, require vulnerability reduction measures for all new construction, redevelopment and infrastructure such as additional hardening, higher floor elevations or incorporation of natural infrastructure for increased resilience.
- SP-11 Identify within Adaptation Action Areas and similarly impacted areas populations and communities most vulnerable or of special concern for the purpose of ensuring the

- proper consideration of individual needs and resources as part of local and regional planning activities.
- SP-12 Develop new community flood maps reflective of a 100-year storm event under future sea level rise scenarios and use this information, in conjunction with similarly updated storm surge models for revising required elevations for new and redevelopment, and in the permitting/licensing of transportation projects, water management systems, and public infrastructure.
- SP-13 Designate or otherwise recognize "Restoration Areas" to identify undeveloped areas that are vulnerable to climate change impacts for the purpose of environmental restoration, dune testoration, agriculture, conservation of natural resources or recreational open space, or as stormwater retention areas. Local governments and appropriate regional planning authorities should prioritize land acquisition in these areas. These areas could also be established or acquired through mitigation or transfer-of-development rights initiatives.
- SP-14 Designate or otherwise recognize "Growth Areas" as areas outside of Adaptation Action Areas, or other areas subject to adaptation planning efforts, where growth is encouraged due to higher topographic elevation and the presence of existing infrastructure, such as transportation and water and sewer infrastructure. Growth Areas should be developed with Urban Design guidelines that address character of urban place and provide a high quality pedestrian experience through landscaping and the creation of public space.
- SP-15 Modify or develop new design standards for transportation infrastructure located in identified vulnerable areas to include environmentally supportive road materials, bridge design, elevation, and stormwater management. Include different pitches combined with stormwater design to effectively remove water from the roadway; explore roadway materials that may be utilized in road construction that are more tolerant of extended periods of extreme temperatures.
- SP-16 Develop policies to address new transportation infrastructure development in light of anticipated future climate impacts, such as consideration of future floodplain conditions and vulnerable areas which could require the rerouting of roads because of potential flooding and related damage.

SP-17 Analyze potential blighted sites and develop an approach for converting underutilized or unused properties and structures, including properties in financial distress, into community gardens or farmers' markets. (i.e., Redfields to Greenfields)

Transportation Planning



More than 100 entities in the fourcounty region exercise governance over transportation planning, operation, and investment decisions.

The transportation sector contributes 45 percent of the region's greenhouse gas emissions, with the majority of trips taken for family and personal purposes in single occupancy vehicles. Reducing vehicle miles traveled (VMT), which reduces emissions, can be achieved by shifting trips taken in the personal vehicle to walking, biking, and public transportation, and shortening or avoiding trips altogether through community design and sustainable development strategies. Recent studies demonstrate the significant impact this approach

can have on avoiding greenhouse gas emissions - estimating that the five "Ds" of compact development - density, diversity, design, destination and distance to transit - are expected to reduce VMT by 12 to 18 percent (Urban Land Institute). Clearly, the success of this reduction is dependent on the extent and timing of implementation. While recommendations in this area call for increased funding for mobility solutions that achieve a reduction in greenhouse gas emissions and also increase the livability and economic strength of the region by reducing our dependence on the personal vehicle, others focus on more immediate strategic service improvements as well as initiatives to actract individuals who could drive their cars but who choose to ride transit or share a ride because of the conveniences and other benefits represented by these choices.

More than 100 entities in the four-county region, including municipalities, county and state governments, metropolitan planning organizations, and regional planning bodies, exercise governance over transportation planning, operation, and investment decisions. A continued and expanded collaborative approach to these activities will be a cornerstone to implementing these recommendations that not only serve to reduce greenhouse gas emissions but will realize crosscutting benefits of more livable and desirable communities within our region.

GOAL: Reduce greenhouse gas emissions by planning, designing, and prioritizing walkable, affordable communities supported by sustainable multimodal transportation options.

- SP-18 Identify means to effectively engage the multiple public and private sector entities with roles and responsibilities involving the provision and maintenance of transportation infrastructure and the delivery of transportation services in the region, in climate adaptation and mitigation initiatives. Document current and evolving coordination efforts among these entities.
- SP-19 Focus transportation investments and service expansions on projects and strategies contributing to greenhouse gas emissions reductions and enhancing resilience to climate change.
 - a. Continue to enhance and implement regionally coordinated transportation planning through the Regional Long Range Transportation Plan (RLRTP). Identify goals and objectives in the RLRTP which, as they are attained, reinforce the desired achievement of greenhouse gas emissions reductions and enhanced resilience to climate change. Articulate the supportive role of these goals and objectives for emissions reductions and climate resilience.
 - b. Give higher investment priority to and advocate for state and federal transportation infrastructure investments, programs and services that will reduce greenhouse gas emissions and enhance resilience and adaptability to climate change. Performance standards for climate and related metrics, such as reduced VMT and increased mode split, should be incorporated in transportation plans and programs.

 Transportation planning should include performance measures¹ in major decision-making phases such as land use visioning, long range transportation plans, corridor studies, programming, environmental review, and performance monitoring.
 - c. Incorporate evaluation criteria and processes to prioritize projects that meet RLRTP goals and objectives into local and regional planning and programming processes with an initial emphasis on evaluation criteria that reduce VMT and increase use of transportation modes other than the personal vehicle. Projects that enhance economic vitality should also be given priority, such as projects and service expansions along transit-oriented corridors and those that improve connections to major airports and seaports.
 - d. Prioritize studies funded through existing programs and other sources addressing effective climate adaptation and mitigation strategies, particularly those addressing barriers to adaptation and assisting in integrating land use and transportation planning.

- e. Improve coordination among economic development, land-use/housing, transportation and water resource planning activities. Review local and regional planning and decision making processes to ensure a complementary approach toward developing and maintaining a transportation network, including for purposes of reducing VMT and providing more transportation choices.
- SP-20 Require that new development and redevelopment in areas with existing and planned multimodal corridors that connect urban and other centers in the region be planned and designed to support walking, biking and transit use.
- SP-21 Support effective planning and implementation of transit oriented developments (TODs)², from both a local and regional scale, in coordination with effective planning and delivery of transit services, particularly transit stations³, to maximize ridership.
 - a. Recognize that planning for TOD requires consideration of transit and land use issues at the system, corridor and station levels, as well as evaluation of adequate infrastructure such as water and sewer mains.
 - b. Develop policies to streamline approval processes involving TODs.
 - c. Ensure equitable distribution of the benefits of TOD and premium type transit services.
- SP-22 Introduce a new activity-based regional travel demand forecast model to directly simulate individual trip making and mode choice behaviors. Simulations done using the model will allow for robust tests of the effectiveness of policy alternatives.
- SP-23 Consider regional implementation of rapid transit zones to maintain land use control around a station with multiple jurisdictions. Modify local land use plans and ordinances to support compact development patterns, creating more walkable and affordable communities.

One example of incorporating sustainable transportation performance measures into existing planning processes is: Environmental Protection Agency's Guide to Sustainable Transportation Performance Measures (EPA 231-K-10-004, August 2011).

²Transit oriented developments (TODs) are compact moderate to high intensity and density mixed use areas, within one-half mile of transit stations, designed to maximize walking trips and access to transit.

³A transit station in this context means one serving a premium type of transit including commuter rail, light rall, express bus service such as the 95 Express 8us, bus rapid transit service (as defined by the Federal Transit Authority), or a station that functions as a local bus hub or transfer station, serving a minimum of three fixed routes operating with headways of 21-30 minutes or less.

a. Identity potential future land use map and other comprehensive plan changes at the local level. Also address the subject in regional level plans.

Recommendation: Work regionally to improve safety for pedestrians and bicyclists.

- b. Adopt form-based codes that have physical form, bicyclists design of buildings and the public realm, and an emphasis on mixed and evolving land uses as organizing principles.
- c. Consider regional implementation of rapid transit zones or other such designations

to maintain land use control around transit stations, including ones with multiple jurisdictions.

SP-24 Consider the adoption of green neighborhood certification programs, such as LEED ND (Neighborhood Development) to guide decision making



and development and to provide an incentive for better location, design, and construction of new residential, commercial, and mixed-use developments with the goal of increasing transportation choices while reducing household transportation costs. Incorporate sustainable building and neighborhood ratings or national model green building codes, including but not limited to those defined in Section 255.253(7), Florida Scatutes, into municipal codes region-wide.

- SP-25 Adopt or creare a green rating system for roads to reduce emissions from construction, maintenance, and agency operations through practices such as using recycled materials, purchasing materials found or manufactured suscainably in the region, and requiring construction contractors to implement emissions reductions practices such as using alternative fueled vehicles and clean diesel practices.
- SP-26 Improve movement and safety for non-motorized modes through the adoption and implementation of best practice models including Complete Streets.
 - a. Develop policy, ordinances, guidelines, models and projects to accelerate implementation.

- b. Identify partners and resources to support maining and the research into new rechniques for transportation design and other professionals.
- SP-27 Complete, expand and connect networks of bicycle and pedestrian facilities, including supporting access to transit.
 - a. Prioritize implementation of planned bicycle and pedestrian networks. Improve overall coordination of local and regional agency planning and implementation efforts. Evaluate whether these facilities are connected regionally and on a local scale to major employment, education, and recreation centers.
 - b. Implement a roadway design project checklist that includes measures of pedestrian, bicycle, and transit (e.g. bus bay) accommodation.
 - c. Work regionally to improve safety for pedestrians and bicyclists.
 - d. Consider regional adoption of Transit, Pedestrian, and Biking programs that aim to improve access to transit.
 - e. Develop policies to increase designated bike parking facilities at office and retail developments.



SP-28 Continue to implement strategies aimed at maximizing the efficiency of the existing transportation network by all agencies across the region. Many of these strategies also result in greenhouse gas emissions reductions. There is a need for a toolbox of successful strategies that can be duplicated across the region. Agencies should make an effort to collect information that will allow for evaluation of the effectiveness of a strategy in reducing greenhouse gas emissions. Information collected by implementing agencies should include emissions reductions, fuel reductions, VMT impacts, or other performance measures as appropriate. Information collected should also include steps for implementation, costs, and lessons learned. Among the strategies to consider are use of roundabouts, real time operation of the traffic signal system, traffic signal prioritization and queue jumps for transit, interstate ramp metering, and employment


of a virtual freight network (freight network managed in real time using intelligent transportation systems).

- SP-29 Increase transit ridership by providing premium transit service⁴ on targeted regional corridors. Examples of successful routes include the I-95 Express bus service and "The Flyer" route from Miami International Airport to Miami Beach. The goal of these routes is to bring people who might otherwise drive to work (known as "choice riders") from residential areas to regional centers of employment. Agencies should review levels of service policies and service standards and modify as necessary to prioritize increasing services along corridors with dense land use. Improve quality of service by continuing to monitor and address safety and performance.
- SP-30 Increase the amenities and infrastructure available to transit riders, such as shade, shelters, kiosks utilizing solar power when feasible, and route and real time boarding information.
- SP-31 Provide seamless transitions to increase the use of low carbon modes for the movement of people and freight in the region.
 - a. Improve connections among Tri-Rail and county transit service, municipal trolley and community shuttle bus services which may include realignment of routes. District circulators, such as the Metro Mover in downtown Miami, which connects to Metro Rail, provide the last leg of a commute for transit riders and should have high frequency and ease of transfer.
 - b. Implement seamless regional transit fare and transfer media (traditional or virtual) across transit services in the region while improving walking and biking access to transit.
 - c. Develop planning strategies to address planning for the "First and Last Mile" of transit trips, which act as barriers for commuters who could potentially take transit but whose starting point or final destination cannot be conveniently accessed from

⁴ The term premium transit service in this context means rail, express bus service, or the Federal Transit Authority definition of Bus Rapid Transit service, which are routes predominantly on fixed guideways or high frequency bus service with the following elements: substantial transit stations, traffic signal priority or preemption, low-floor vehicles or level platform boarding, and separate branding of the service. High-frequency service is defined as 10-minute peak and 15-minute off-peak headways for at least 14 hours of service operations per day.

the nearest transit stop/station due to distance, terrain (street patterns), or real or perceived safety issues (traffic, crime).

- d. Partner to implement a Virtual Freight Network as part of the region's comprehensive Intelligent Transportation System/Transportation System Management and Operations Programs. Establish a software application to provide "load matching" for shippers and truckers to alleviate "deadheading" of empty crucks traveling back to destination.
- e. Incorporate climate adaptation strategies and greenhouse gas emissions inventories
 - into Seaport and Airport
 Master Plans and Regional
 Freight Plans. Plans should
 address the critical last mile to
 and from major seaports and
 airports in part by providing
 comprehensive plan land use
 designations, policies, and
 standards that protect that
 function of roadway segments
 connecting seaports and
 airports (hubs) to corridors,
 such as interstates.



- f. Establish performance measures including VMT reduction and emissions reductions monitoring for freight projects such as ship to rail projects which remove drayage truck operations.
- g. Support clustering of distribution facilities to promote intermodal centers and economic development.

^{5 &}quot;Orayage truck operations" refer to truck container pickup from or delivery to a seaport terminal with both the trip origin and destination in the same urban area.


- SP-32 Use and expand Transportation Demand Management (TDM) strategies, which reduce peak hour and single-occupant vehicle travel.
 - a. Vanpool and Carpool Programs Work with MPOs, South Florida Commuter Services and South Florida Vanpool to identify and pursue opportunities to more fully utilize and expand these programs.
 - b. Car and Bike Sharing Programs Work with companies providing these services and strategic partners (universities, municipalities, large employers, etc.) to establish zip car, bike sharing and personal vehicle sharing programs.
 - c. Employee Benefits Encourage sharing of information on and use of employee benefits that support use of walking, biking and transit modes for work commutes (e.g., pre-tax benefits and Emergency Ride Home program).
 - d. Commute Trip Reduction Programs Local governments should promote participation in programs such as the EPA Commuter Choice Program and explore the adoption of commute trip reduction ordinances.
- SP-33 Coordinate initiatives with those of the seven-county Southeast Florida Prosperity Plan, known as Seven50, to maximize the opportunities presented as Seven50 is developed (e.g., sharing data and analyses; participating in alternative future scenario planning; engaging a myriad of public, private and civic partners) and actively engage in Seven50 implementation efforts, designed to address the following Livability Principles:
 - · Provide more transportation choices
 - · Promote equitable, affordable housing
 - Enhance economic competitiveness
 - Support existing communities
 - Coordinate policies and leverage investment;
 - · Value communities and neighborhoods and
 - · Enhance community resilience to the impacts of Climate Change

Water Supply, Management and Infrastructure

Climate change presents serious challenges for water managers with impacts on the quality and abundance of water supplies, water and wastewater infrastructure, and drainage and flood control operations. An effective response will require the coordinated efforts of governmental agencies and service providers and a holistic approach that treats water supply, disposal and management as integrated systems.

Climate change presents serious challenges for water managers.

In Southeast Florida, climate change is predicted to influence precipitation patterns with both water supply and water management implications. Fewer storm events, drier winter and spring months, and an increase in local evapotranspiration rates (water lost to the atmosphere through evaporation and plant transpiration) will increase the frequency and sevency of droughts while less frequent but more intense storms will tax water management systems causing both inland and coastal flooding. Impacts will be compounded by sea level rise with the loss of coastal wellfields due to saltwater intrusion and constraints on water management operations due to increases in groundwater levels and reduced discharge potential at canal water control structures. Addressing the impacts of climate change will require: finding solutions to consistently maintain high quality and adequate water supplies for all local communities, strategies to reduce the cost and energy demands of alternative water supplies, consideration of future conditions with respect to the placement



of infrastructure, and investments in new and upgraded infrastructure to maintain essential drainage and flood control operations. Additionally, SLR from climate change is threatening the Florida Everglades, the backbone of our natural resource system, highlighting the urgent need for restoration of the Everglades with improved delivery and distribution of water flow to provide both natural resources and water supply benefits.

Given these challenges, it is essential to identify practical solutions today to help mitigate the impact of climate change on our future water supply. The Regional Climate Action Plan proposes recommendations to provide regionally coordinated water management plans that address

stormwater use and disposal, traditional and alternative water supplies, wastewater disposal and reuse, water conservation measures, and continued support for Everglades restoration efforts.

A unified effort among government, businesses, and consumers is needed to implement nearterm solutions and develop long-term strategies to mitigate adverse impacts of climate change on water supplies while developing new sources that add diversity to our water supplies. Efforts will require optimized use of all water resources, with conservation being paramount, along with development of new sources less vulnerable to changing climate conditions. The challenge will be to implement these necessary projects without marked increases in energy consumption, a difficulty that underscores the value of conservation as a priority strategy. Policy and regulatory changes, funding for infrastructure, development of alternative water supplies, and public education will all be necessary in order to make significant progress. The issues are vast and the investments to be great, with effective response requiring the collaboration of the public, financial participation of state and federal governments, and the exploration of new finance strategies.

GOAL: Advance water management strategies and infrastructure improvements needed to mitigate for adverse impacts of climate change and sea level rise on water supplies, water and wastewater infrastructure, and water management systems.

- WS-1 Develop local and, where appropriate, regional inventories of existing potable water supply delivery and collection systems, vulnerable wellfields, wastewater collection and/or treatment infrastructure, septic tanks/drainfields, and stormwater drainage and treatment facilities; assess the potential impact from climate change of each component; and develop different climate change scenarios and adaptation strategies for high-risk utilities and/or infrastructure which may require replacement, reinforcement, or relocation to ensure the long-term viability of the system (e.g., modified site, depth, elevation, materials, or connection requirements).
- WS-2 Develop a regional saltwater intrusion baseline and utilize saltwater intrusion models to identify wellfields and underground infrastructure at risk of contamination/ infiltration by saltwater with increases in sea level.
- WS-3 Utilize existing and refined inundation maps and stormwater management models to identify areas and infrastructure at increased risk of flooding and tidal inundation with increases in sea level, to be used as a basis for identifying and prioritizing adaptation needs and strategies.

WS-4 Evaluate the impacts of rising sea and groundwater levels on soil storage, infiltration rates and inflow to stormwater and wastewater collection and conveyance systems; consider longer-term influences on water quality; and develop strategies for implementing reclaimed water and



stormwater reuse projects that account for current and future conditions.

- WS-5 Develop and apply appropriate hydrologic and hydraulic models to further evaluate the efficacy of existing water management systems and flood control/ drainage infrastructure under variable climate conditions. Quantify the capacity and interconnectivity of the surface water control network and develop feasible adaptation strategies.
- WS-6 Coordinate with the South Florida Water Management District, Drainage/Water Control Districts, and utilities/public works officials to identify flood control and stormwater management infrastructure already operating below the design capacity. Further examine water control structures to ensure that they can provide for inland or upstream migration of riparian species as freshwater habitats become more saline.
- WS-7 Develop Integrated Water Management Plans that present a joint assessment and planning strategy involving local water utilities, wastewater service providers, water managers, and partners to the Southeast Florida Regional Climate Change Compact, for coordinated consideration of stormwater use and disposal, traditional and alternative water supplies, wastewater disposal and reuse, and water conservation measures for use by local leadership to guide planning decisions as well as amendments to applicable codes and regulations.
- WS-8 Develop and test water management and drainage system adaptation improvements needed to maintain existing levels of service relating to drainage, flood control, and water supply, and use cost-benefit analyses to prioritize potential improvements.

- WS-9 Incorporate and prioritize preferred climate adaptation improvement projects in capital improvement plans and pursue funding.
- WS-10 Encourage, foster, and support investigative work and scientific research that improves the understanding of local and regional climate change impacts specific to Southeast Florida, including:
 - Improved down-scaling of global climate models for representation of precipitation at the regional/local scales
 - Identification and targeting of gaps in monitoring to improve quantification of the hydrologic system and its response to climate change, such as evapotranspiration, groundwater levels, and precipitation, and local sea level
 - Development of risk-based decision support tools and processes
 for application in analysis of infrastructure design, water resource
 management, natural systems management, and hazard mitigation
 alternatives. Tools should provide for consideration of potential economic
 costs of comparative planning scenarios, management decisions, and
 infrastructure investments and the evaluation of potential tradeoffs.
- WS-11 Undertake efforts to fill identified data gaps through local program efforts, agency collaborations, and advocacy for additional state/federal resources, as needed.
- WS-12 Foster the development and exchange of new information, methods and technical capabilities to address key questions of concern related to climate variability and sea level rise to support management decisions:
 - Assess impacts of observed and predicted climate variability and sea level rise on the frequency, duration, and intensity of flooding as a result of extreme tidal excursions, storm surge, and 100-year storm events, and where impacts are likely to be greatest.
 - Examine the effects of climate change on water availability and groundwater vulnerability due to sea level rise, and predicted changes in precipitation and evapotranspiration patterns and rates.
 - Establish a venue for a periodic exchange of ideas between resource managers, policy makers, and researchers.

- WS-13 Develop agency capabilities to provide rapid deployment of resources in immediate response to intense precipitation and storm events through use of Next RAD technology.
- WS-14 Cultivate partnerships with federal and state agencies and professional associations with expertise in integrated water resource planning (such as the U.S. Army Corps of Engineers Institute for Water Resources, the United States Geological Survey, and Water



Recommendation: Mitigate climate change on water supplies, water and wastewater infrastructure, and water management systems.

Foundations) as sources of important research, reports, and information regarding climate change, and efforts being undertaken in other communities.

- WS-15 Monitor changes in rainfall patterns, temperature means and extremes and sea level rise through coordination with NOAA and other key organizations/partners to better predict future wet-season and dry-season rainfall. Monitor emerging science in order to assess the adequacy of regional climate models. Choose an annual conference or other venue at which such trends can be reviewed at regular intervals.
- WS-16 Manage water storage in the region's publicly-owned uplands and wetlands and in other land uses compatible with water storage, including wetland restoration, certain agricultural operations and certain renewable energy production facilities. This will further serve to protect high quality drinking water supply, increase aquifer recharge, and as a means for managing saltwater intrusion.
- WS-17 Support complete implementation and funding for the Comprehensive Everglades
 Restoration Plan (CERP) and its updated versions as fundamental to Everglades
 restoration, to include increased freshwater flows to the Everglades system, thereby
 improving water quality, maximizing regional freshwater storage and aquifer recharge,
 and providing potential to abate saltwater intrusion, which will become increasingly
 important under variable climate conditions and in the face of sea level rise.
- WS-18 Combine existing and develop new land acquisition priorities in a regional setting to protect high quality drinking water supply.

Natural Systems

Southeast Florida's natural communities exist within specific climate, water and salinity regimes; coral reefs and seagrasses grow in clear, shallow seawater with abundant sunlight and stable temperatures while mangroves thrive in the often brackish areas between the low and high tide lines. Freshwater-dependent hardwood hammocks and pine rockland forests support an abundance and diversity of rare plants and animals unrivaled in the United States. Similarly, Everglades tree islands depend upon wet and dry seasonal rainfall patterns that have existed for centuries. Climate change threatens many of the native plants and animals important to Southeast Florida's culture, economy and distinctive sense of place.

Changing weather parterns are not new to the native flora and fauna of Southeast Florida. Plants and animals are always living and competing on the edge of their limits. Wetland plants gain ground, moving up the slope in wet years and perhaps losing that same ground in dry years. But in many climate change scenarios, the speed and direction of such changes may be unprecedented. Climate change may exceed the capacity of native species to keep pace. By taking specific action now, we may be able to manage our native flora and fauna without losing species diversity and without introducing potentially harmful species.

Coral reefs are vital to local fisheries and the economy. Healthy oceans provide most of the oxygen in the air we breathe. Much research is already underway regarding the impact of climate change on the world's oceans. Locally, strategies are being developed to maintain our ocean in the face of climate change. In estuarine systems, mangroves and seagrasses are primary converters of sunlight energy to food energy. However, they are both limited



Climate change threatens many of the native plants and animals ...



... important to Southeast Florida's culture, economy and distinctive sense of place.

by water depth. As seas rise, they may not survive in their current locations. It will be incumbent on us to ensure that newly inundated areas are available for them to colonize. The fate of freshwater wetlands is currently harder to predict. Tide water may reach further inland and some freshwater sources may become more brackish. These 'lightly salty' estuaries can be biologically healthy habitats but we must ensure that other land uses, including drinking water supplies, are not threatened.

Most of the regions' freshwater wetlands and native uplands are supplied with rainwater. At this time, no one knows exactly what changes in rainfall patterns are in store for us. What we do know is that storage of freshwater is an important mitigation option whether rainfall is too much or too little – or both. Having freshwater storage options allows us to collect flood waters and hold them for later release during drought.

Given the opportunity, some species can adapt, migrate, or transition. Adaptation and migration or transition, necessary for sustaining natural plant and animal communities, will require careful and thoughtful planning. Land use planning and land acquisition programs will have to allow for such transitions. Hardened shorelines may be transformed to living shorelines. Open lands or vacant parcels may be suitable locations for habitat restoration.

The following strategies recommend ways in which all levels of government can share information necessary to plan for and implement the maintenance of natural areas, rare and endangered native species populations as well as the green industries necessary for our local economy.

GOAL: Implement monitoring, management, and conservation programs designed to protect natural systems and improve their capacity for climate adaptation.

NS-1 Develop a vital signs status and trends monitoring program for biological communities. Key parameters may include rate of sea level rise, saltwater intrusion boundary and monitoring wells, landscape-level vegetation patterns, percent coral cover and condition in offshore reef zones, water temperature and pH in areas, and occurrence and range of invasive exotic plants and animal species.

- NS-2 Promote collaborative federal, state and local government conservation land acquisition programs. Explore fee simple and less-than-fee approaches which reflect regional acquisition priorities and result in conserving a diversity of natural areas including hot spots of biological diversity, protecting open space and buffer areas to create or maintain resilience and adaptive capacity of existing natural areas to transition inland/upslope.
- NS-3 Support regional fire management coordination efforts emphasizing frequent, low intensity fire regimes in werland and pine forest systems to maximize habitat quality, resilience to change and carbon neutrality while preventing hazardous fuel load buildup that leads to major carbon releases.
- NS-4 Quantify monetary values of hazard mitigation and adaptation provided by natural systems using Ecosystem Services Valuation or comparable model. Create a



Goal: Implement monitoring, management, and conservation programs designed to protect natural systems and improve their capacity for climate adaptation.

sustainable funding mechanism for their protection and management.

- NS-5 Maintain or restore multiple areas of habitat and large-scale connectivity to facilitate native species population stability and habitat shifts resulting from climate change.
- NS-6 Coordinate and implement regional invasive exotic species prevention and control efforts to minimize the diversity and abundance of habitat-homogenizing exotic plants and animals by emphasizing prevention of new invasions and early detection/rapid response to nascent invasions.
- NS-7 Coordinate "living shorelines" objectives at regional scale to foster use of natural infrastructure (e.g. coral reefs, native vegetation and mangrove wedlands) instead of or in addition to grey infrastructure (e.g. bulkheads).
- NS-8 Leverage existing work of the Florida Reef Resilience Program's "Climate Change Action Plan for Florida's Coral Reef System 2010-2015" for protection of marine habitat.

- NS-9 Engage and cooperate with marine resource agencies to maintain coral reef (e.g., selective breeding) and mangrove ecotones as estuarine habitar and natural barriers to storm surge that also maintain coastal biodiversity.
- NS-10 Advocate for federal and state funding for applied monitoring and climate related science:
 - identify economic and physical linkages between marine systems (e.g. reefs and mangroves) and hazard risk/damage claim reduction

Sea level rise from climate change is threatening the Florida Everglades, the backbone of our natural resource system.

- monitor coastal and freshwater marsh vegetation tolerance to changing salinity, depth and other climate variables
- improve data on estuarine bathymetry and use appropriate models to help identify habitats at risk
- develop refined climate projections, hydrologic and ecological models to aid in planning
- NS-11 Support regulatory requirements that provide for ecologically beneficial uses of clean, dredged materials.
- NS-12 Develop long-term turtle-nesting beach preservation and management strategies to reduce nest vulnerability and mortality.
- NS-13 Compile information on rare plant species in threatened natural communities and develop adaptation plans that include, at a minimum, seed bank repository collection and assisted propagation.
- NS-14 Maincain/restore urban tree canopy.



Agriculture

Agriculture is consistently one of the three economic drivers to Florida's economy. When the economic impact of tourism, development and agriculture are reviewed over many years, agriculture tends to be the stabilizing component of the economy.

Southeast Florida is unlike any other growing area in the nation due to a 12-month growing season and ample local marker potential. More than 250 different and unique crops grow in Southeast Consideration of agricultural impacts is vital to any regional action plan.

Florida. These crops supply the entire east coast of the United States with winter vegetables, contributing to the food security of the nation. Many tropical and ethnic crops are also grown and marketed to the diverse population of the region.

Farmers are actively adapting Best Management Practices that efficiently utilize nutrient application (right time, right place) and conserve water resources. They are also evaluating alternative methods to utilize and retain water when it's not harmful to current or projected growing practices.

The agriculture community is committed to sustainability, and the economic viability of regional agriculture will allow farmers to remain on the land to grow food, fuel and fiber for area residents as well as the nation. Consideration of agricultural impacts is vital to any regional action plan which should include action plans to address flooding, salt-water intrusion, exotic pests and disease introduction and crop changes due to climate change.

GOAL: Ensure the continued viability of agriculture in Southeast Florida through policies which remove barriers to production, promote economic incentives, improve water reliability, and provide research on best management practices, thereby encouraging sustainable production in the face of a changing climate.

- AG-I Promote policies which preserve the economic viability of agriculture as the industry adapts in the face of climate change.
- AG-2 Develop and seek regional, state, and county-based funding for willing buyer/willing seller Agriculture Purchase of Development Rights Program to maintain agricultural land for its

- ability to lessen climate change impacts and provide for national food security.
- AG-3 Support academic research in the agriculture sector on best management practices for crops presently grown or new crops which may be grown as climate conditions change in Southeast Florida.
- AG-4 Provide incentives to growers/land owners to manage agricultural lands to lessen impacts of climate change regionally and provide environmental benefits (which may include,



More than 250 crops grow in Southeast Florida, contributing to the food security of the nation.

- but not be limited to: open space, water aquifer recharge and storage, carbon sequestration, wind farms, biofuels, and wildlife habitat).
- AG-5 Ensure availability of water supply, at reasonable cost, to meet the diversity of needs across Southeast Florida to include agricultural irrigation needs and crop freeze protection.
- AG-6 Identify and reduce obstacles for permitting agricultural practices (including growing and selling produce) in urban areas, in order to encourage urban farming and reduce greenhouse gas emissions related to the transport of farm produce.

Energy and Fuel


The vast majority of the energy consumed in the region is to fuel our vehicles and to generate electricity for our buildings. It is widely understood that the most accessible and cost-effective way to reduce energy consumption is through efficiency and conservation. The recommendations in this area address these important strategies and also take the next step by encouraging the use of alternative and renewable energy. They call for public-private partnerships and addressing barriers, including regulatory processes, which currently prevent the broad application of these technologies. Recommendations are comprehensive, ranging from setting regional goals, increasing renewable energy capacity to establishing a regional framework to deliver finance options. Recommendations also aim to reduce idling and prepare our region for the shift to plug-in electric vehicles.

GOAL: Increase renewable energy capacity and reduce consumption of electricity and fuel.

- EF-1 Undertake regional efforts to advance energy efficiencies, energy conservation and the deployment of alternative and/or renewable energy technologies in existing and proposed developments through local ordinance, incentives, education, and energy efficiency financing strategies.
- EF-2 Work roward the establishment of a regional for the shift to plug-in electric vehicles...

 Renewable Energy finance options, in addition to other local government initiatives and partnerships, to achieve regional greenhouse gas emissions reductions, the use of alternative and renewable energy technologies, in furtherance of green sector economic development.
- EF-3 Set a recurring five-year regional goal to increase renewable energy capacity and conservation which includes the co-benefits of economic development and job creation through revising building and zoning codes and architectural design guidelines to allow for, encourage, and integrate renewable energy sources into the power supply.
- EF-4 Seek amendments to existing land development regulations and development standards and revise or eliminate provisions that act as a bacrier to the installation and use of renewable energy systems pursuant to Section 163.04, F.S.
- EF-5 Develop policies to facilitate and streamline the deployment of energy efficient and renewable energy such as the installation of LEDs and use of solar power for public infrastructure such as street lighting, parks, and parking facilities.

 Survey counties, cities and regional agencies with lighting infrastructure to determine the



Recommendations aim to reduce

level of deployment and to gather best practice policies and implementation steps to facilitate the application of efficient, environmentally sensitive (sea turtles), and responsive lighting practices in additional infrastructure.

- EF-6 Support or facilitate development and distribution of *local* sources of sustainable fuels and availability of fueling infrastructure. Adopt policies to facilitate the development of *locally sourced* sustainable alternative fuels, those achieving a reduction in lifecycle greenhouse gas emissions when compared to conventional fossil fuels (including, but not limited to, waste-based bio-diesel and methane gas from sources like landfills). Include these policies in regional plans and Local Comprehensive Plans. Identify incentives and modify local code to encourage the establishment of a local alternative energy industry.
- EF-7 Establish a working group of public and private stakeholders to develop a strategy to promote the use of Plug-in Electric Vehicles in the region.
 - a. Establish locations where infrastructure and/or battery switching stations are needed. Solar charging and other renewable options should be designated a priority to maximize emission reduction benefits and to improve the community's emergency management preparedness in times of power outages.
 - b. Develop policies to provide incentives for the deployment of infrastructure to complement transit oriented corridors. Preferred and/or reduced parking fees should be a consideration for riders accessing transit facilities by electric or other alternative fuel vehicles. Transit facilities should develop plans to establish electric vehicle charging infrastructure.
 - c. Work with relevant stakeholders to streamline permitting processes associated with charging equipment to encourage the safe and expeditious installation on customer premises and elsewhere.
 - d. Coordinate monetary and non-monetary incentives available to the general public and organizations purchasing electric vehicles.
 - e. Support regional efforts to establish a framework for siting/locating public electric vehicle charging stations.
- EF-8 Develop a strategy to promote the development of truck packing with electrification facilities and the use of auxiliary power units to reduce extended idling by trucks.

- a. Survey state, local and regional transportation agencies for existing studies identifying trucking parterns and needs.
- b. Identify strategic locations for truck parking facilities and seek competitive funding opportunities as a region.

Risk Reduction and Emergency Management

The recommendations presented in this section of the Southeast Florida Regional Climate Action Plan provide a foundation for establishing a more predictable physical environment in the face of climate change through regulations, adaptation strategies, and emergency operations, with the goal of reducing future economic losses and threats to public safety. Southeast Florida is no stranger to the devastating effects of hurricanes and other severe weather. Our experience has made us experts in planning, preparedness, response, mitigation, and recovery. Our emergency managers are trained in an all risk-based, all hazards approach. Disaster can strike anytime, anywhere. It takes many forms — a hurricane, a tornado, a flood, a fire or a hazardous spill, an act of nature or an act of terrorism. In fact, in the aftermath of September 11, homeland security preparedness was easily incorporated into Southeast Florida's

Planning for more and possibly new weather-related threats needs to be incorporated into our emergency preparedness and hazard mitigation plans.

all hazards approach to emergency management. An emergency can build over days or weeks, or hit suddenly, without warning. Southeast Floridians are resilient and accustomed to this and can mitigate, prepare, respond, recover, and return to better than normal.

Climate change differs, however, with impacts that may not be immediately evident as the changing conditions are slower and occur over longer time scales. With climate change there is no

overnight return to "normal." Sea level rise does not appear on the on 6 o'clock news weather map moving towards the coast of Florida. It is that difference that makes it more difficult for the general public to understand and to react to climate change. Yet, we are already experiencing more extreme weather conditions — from extreme rain to extreme droughts, from unseasonable heat waves to early cold fronts. Climate



is changing. Adapting and planning for more and possibly new weather-related threats need to be incorporated into preparedness procedures, and one step further is to include climate change in our emergency preparedness and hazard mitigation plans.

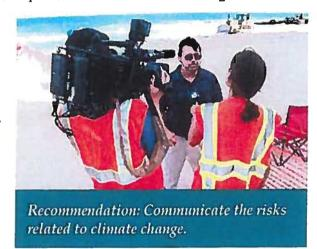
The collection of strategies and actions in this area is aimed at integrating climate change risk into all-hazards emergency management planning and response models. This approach provides support for the objectives of the Coastal Zone Management Act of 1972 which recognizes sea level rise as a threat to coastal communities and encourages strategies for improved protection of life and property, and builds upon requirements of Section 163.3178 and Chapter 252 F.S. relating to coastal and emergency management plans.

GOAL: Provide a more resilient natural and built physical environment in light of climate change.

- RR-1 Perform vulnerability analysis to identify and quantify the economic value of regional infrastructure at risk under various sea level rise scenarios and other climate change scenarios utilizing inundation mapping, modeling, and other appropriate tools. While the initial regional vulnerability assessment completed by the Compact Counties for use in this Regional Climate Action Plan has yielded important new insights on regional risk, additional and ongoing analysis is required to further refine our current understanding and to monitor changes in Southeast Florida's risk profile over time.
- RR-2 Evaluate and improve adaptation responses for communities at risk, to include:
 - Development and implementation of methodologies for the assessment and evaluation of evacuation and relocation options
 - Development of model evacuation policies and procedures for communities ar increased risk of flooding
 - · Development of model relocation policies for affected communities.
- RR-3 Incorporate climate change adaptation into the relevant Local Mitigation Strategy (LMS) to reduce or eliminate long-term risk to human life and property from disasters. Within the LMS, update local risk assessments to include climate change in the hazard analysis and vulnerability assessment section. Develop strategies for hazard mitigation and post-disaster redevelopment planning.

- RR-4 Identify transportation infrastructure at risk from climate change in the region, and determine whether, when, where, and to whom projected impacts from climate change might be significant. Employ inundation mapping, modeling and other appropriate tools to assess the vulnerability of transportation infrastructure to the projected impacts of climate change under various sea level rise and other climate change scenarios. At a minimum, assess the vulnerability of the following transportation infrastructure:
 - · local transportation networks of the Compact Counties
 - the Regional Transportation Network designated by the Southeast Florida
 Transportation Council composed of interconnected, strategic corridors (roadway, rail line, waterway), hubs (airports, seaports, intermodal terminals, freight terminals,

passenger rail and intercity bus terminals) and connectors critical to the mobility of people and freight and the region's economic competitiveness and quality of life (map included in Appendix D); and evacuation routes adopted under the Statewide Regional Evacuation Corridor Program.



- RR-5 Enforce Coastal Construction Control Line and build upon goals, objectives and policies related to Coastal High Hazard Area designations in Comprehensive Plans.
- RR-6 Adopt consistent plans at all levels of regional government that adequately address and integrate mitigation, sea level rise and climate change adaptation. The following plans must all be consistent: disaster recovery and redevelopment plans, comprehensive plans, long-range transportation plans, comprehensive emergency management plans, capital improvement plans, economic development plans, Local Mitigation Strategy, Climate Change Action Plan, and Future Land Use Plan.
- RR-7 Continue to implement and enforce strong building codes that require new construction and substantial improvements to existing structures to mitigate against the impacts of flooding, severe winds, and sea level rise, and which are consistent with Climate Change Adaptation policy.

Outreach and Public Policy

Outreach and Public Policy recommendations are combined in recognition of the fact that the best planning efforts in the world will not be implemented or reach their full potential without the support of the public, often through local government public outreach programs, and without the leadership of local, state and federal policy makers and private sector decision makers who are committed to a sustainable planet.

Public Outreach

Today's world is marked by instant communication, immediate information and multitasking behaviors. News and information related to climate change is difficult to communicate in a sound bite. It's relatively easy to communicate the threat of an imminent storm, tornado or other natural disaster, but much more difficult to mobilize the public to hazards that unfold over years and decades. The state of the current economy also makes a long-term discussion on climate change more difficult when many Americans are thinking about short-term housing, employment and other immediate needs. And, of course, the science of climate change is still contested by some.

The strategies and actions in this area aim to educate stakeholders in all sectors and at all levels – from the general public and voters to elected officials, professionals and other decision makers. These are initiatives to inform and create a common understanding of the benefits of energy independence, energy use reduction, water conservation, smart growth, and natural area protection that will create demand for a healthy, sustainable and resilient region.

GOAL: Communicate the risks related to climate change and the value of adapting policies and practices to achieve resilience throughout the region.

- PO-1 Provide outreach to residents, stakeholders and elected officials on the importance of addressing climate change adaptation and preparedness and develop a program to educate specific interest groups about the Compact, Regional Climate Action Plan, and the benefits of Adaptation Action Area. Consider utilizing the Academy concept to educate elected leaders, academic interests and other decision makers.
- PO-2 Collaborate among counties, municipalities and appropriate agencies to develop and carry out outreach/educational programs to increase public awareness about hazards

exacerbated by climate change, mitigation efforts, and adaptation strategies to minimize damage and risk associated with climate change.

PO-3 Provide education and improve communications on energy conservation and available technologies with a focus on both short-term and life-cycle economic benefits, and incentives available within the region.

Successful
implementation
of the Regional
Action Plan
strategies requires
continued
collaboration.

- PO-4 Modify existing and encourage new public outreach, education and messaging programs associated with natural areas including upland, wetland, marine, coastal and nearshore environments and the Everglades to include climate change mitigation and adaptation messaging and volunteer opportunities to create awareness about the impacts of climate change on the environment.
- PO-5 Initiate a regional public education campaign to educate residents, business owners, and policy makers on the merits of preserving open land as an "insurance policy" for adaptation to sea level rise in Southeast Florida.
- PO-6 Develop early warning systems and social media applications to both inform residents and visitors of extreme high-tide events and to raise overall awareness on sea level rise and climate change issues. Also consider roadway signage for tidal flooding zones.
- PO-7 Leverage resources for campaign and promotional advertisements by coordinating public transportation messaging in the region to attract non-transit-dependent (choice) riders.

 Messages should focus on making riding transit "cool."



- PO-8 Deploy social media applications, to facilitate use of transit including access to realtime information such as arrival times.
- PO-9 Develop strategies to promote fuel efficient driving habits, including anti-idling practices, and to raise awareness of tules and safety practices for sharing the road

with bicyclists and pedestrians. Conduct best practice research on existing campaigns and look for opportunities to integrate tools into existing high school, county and municipal driver education courses, traffic school curriculum, truck driver training, and fleet associations. Also include messaging on the benefits of purchasing fuel efficient vehicles.

- PO-10 Coordinate outreach efforts with states, regions and counties that are subject to the impacts of climate change with special emphasis on coastal entities experiencing sea level rise and coastal flooding to create a national Climate Adaptation Coalition for the purpose of impacting public policy and influencing appropriations requests.
- PO-11 Create a working group to expand marketing efforts such as Redland Raised to promote local organic and sustainable agriculture and economy by connecting farmers with local users such as restaurants, grocers, and farmers markets and encourage the establishment of farm-to-school initiatives and community supported agriculture programs.

Public Policy

Public policy development and advocacy are core components of the Compact and commitments that the Compact partners have fulfilled. Recent amendments to Florida law that provide for

Adaptation Action Area designation for areas vulnerable to the impacts of climate change, and the subsequent request by members of Congress to amend federal law to mirror this action are just a few examples of the Compact's success to influence policies. The Regional Climate Action Plan provides the next step to gain support for ordinances, regulations and state and federal policies on behalf of the region. The Public Policy goal complements numerous other recommendations noted in the Sustainable Communities and



On June 24, 2010, partners in the Southeast Florida Climate Compact convened a regional press event to respond to the Deepwater Horizon Oil Spill in an urgent call for comprehensive federal energy policy and a demand for a permanent ban on oil drilling and exploration in Florida's territorial waters and along Florida's outer continental shelf.

Transportation Planning sections of this Plan.

Additionally, the continuation of regional efforts to influence public policy is key to ensure that state and national policies considered during these uncertain times do not impede regional efforts already underway. Compact successes to date can easily be undermined without vigilance in monitoring policy developments on all levels of government.

GOAL: Guide and influence local, regional, state and federal climate change related policies and programs through collaboration and joint advocacy.

- PP-1 Compact Partners will continue the support for the core Compact policies and the role of joint advocacy as provided for in Sections 1 4 of the Compact calling for changes to federal law that better recognize the unique vulnerabilities of Southeast Florida to climate change and for providing appropriations based on vulnerabilities, with special attention to funding infrastructure projects to adapt to sea level rise.
- PP-2 Compact partners will continue to develop stare and federal legislative programs on a yearly basis that will serve as guidance for advocacy in Tallahassee and Washington, D.C. Regional programs will be considered for inclusion into Compact partners' legislative packages and joint advocacy in Tallahassee and Washington, D.C., is encouraged when appropriate.
- PP-3 Continue to seek the support of other municipal and country jurisdictions including the Leagues of Cities, Florida Association of Counties (FAC), etc. within Florida and the National Association of Counties (NACo) and other entities that influence national policy for the purpose of building coalitions, sharing resources, and influencing state and national policy on murual climate related issues through joint advocacy.
- PP-4 Counties, municipalities, regional agencies and other appropriate government and private sector partners should integrate consideration of climate change impacts and adaptation strategies into existing and future systemwide planning, operations, policies, and programs. The guiding principles developed by the Interagency Task Force on Climate Change Adaptation⁶ for federal agencies should be incorporated by entities when designing and implementing adaptation strategies:

⁶⁽ http://www.fedcenter.gov/programs/climate/quidingprinciples/)

- Prioritize the most vulnerable
- Use best-available science
- Build strong partnerships
- Apply risk-management methods and tools
- Apply ecosystem-based approaches
- Maximize murual benefits
- Continuously evaluate performance

We will continue to seek the support of entities that influence national policy for the purpose of building coalitions, ...

- PP-5 Advocate for new authorization of the federal surface transportation programs with increased priority for funding public transit and non-motorized travel and integrated regional and local planning as means to reduce the greenhouse gas emissions from the transportation sector. Such a federal program should explicitly incorporate climate change and shift priorities toward programs that encourage reinvestment in existing infrastructure and communities ("fix-it-first" programs), support public transportation and transit-oriented development, and address congestion management through means other than new road building.
- PP-6 Support federal actions to reform transportation models and enhance the National Environmental Policy Acr (NEPA) processes to integrate climate change analysis. The essential purpose of NEPA is to ensure that environmental factors are weighted equally when compared to other factors in the decision making process. NEPA processes are central to highway and transit project investment analysis.
- PP-7 Advocate for stronger Corporate Average Fuel Economy (CAFE) Standards and other initiatives to promote clean fuel alternatives and encourage more stringent vehicle emission standards in recognition of the value of these initiatives to mitigate the impacts of climate change by reducing greenhouse gas emissions.
- PP-8 Support and advocate for continued implementation and funding on the state and federal levels for the Comprehensive Everglades Restoration Plan (CERP) in recognition of the important role of CERP in climate adaptation planning and local water resource management related to regional water storage and aquifer recharge, important under variable climate conditions and sea level rise.
- PP-9 Advocate to interests in Tallahassee for the preservation of the authority and resource capacity of the Water Management Districts in support of their continued

participation in integrated water resource planning, particularly in Southeast Florida where climate change and sea level rise pose additional challenges to the complex issues of alternative water supply development, Everglades restoration, salt water abatement, and drainage and flood control operations.

... sharing resources, and influencing state and national policy on mutual climate related issues through joint advocacy.

- PP-10 Encourage federal support for research and investigations joint advocacy.


 of potential energy efficiencies in pumping and water

 treatment processes necessary for meeting energy

 reduction goals concurrent with a growing reliance on pumps and advanced treatment technologies for drainage and flood control, water production and wastewater operations.
- PP-11 Urge Congress to provide recognition of an "Adaptation Action Area" designation in federal law for the purpose of prioritizing funding for infrastructure needs and adaptation planning, with special attention to modifications in law that enhance funding opportunities through USACE and EPA appropriations processes, as requested by members of Congress.
- PP-12 Urge Congress to pass legislation that would create a permanent funding source to finance infrastructure projects to adapt to the impacts of climate change with emphasis on investments in areas such as water management, water supply, transportation and other projects that serve to reduce risks to urban infrastructure

from extreme weather events and rising sea levels.

PP-13 Urge Congress to pass legislation that removes federal barriers posed by the Federal Housing Finance Agency to Property Assessed Clean Energy (PACE) residential initiatives that are intended to assist property owners to finance energy efficiency and renewable energy improvements.



VII. Conclusions

This Regional Climate Action Plan provides the initial framework for an ongoing regional commitment to building resilience and sustainability as cornerstones of Southeast Florida's regional economic, social and ecological system. The five-year scope of this document is indicative of the fact that this is the beginning rather than the end of the Regional Compact process. The Compact Counties recognize that a given document is less important than the ongoing collaborative process of assessing progress over time, developing new policies and collaborations among the public, private and nonprofit sectors to adjust accordingly and incorporating new knowledge provided by ongoing scientific endeavors. While much can be learned about sustainability and resilience from past experience, new technologies, changes in the regional economy and changes in the historical climatic conditions within Southeast Florida require active learning over the decades to come. The Southeast Florida Regional Climate Change Compact has developed the institutional capacity to enable the collaborative learning required to meet these challenges over time.

The Significance of the Southeast Florida Regional Climate Change Compact

While providing direct benefits to the region, the Compact has provided a national model for state and federal agency engagement with local government around the specific issues of place. As the Compact is led by local government and further, as the Compact represents a significant aggregation of effort by four councies containing over 100 municipalities, it has become a highly efficient mechanism for state and federal agency engagement in the local process. Since its adoption in early 2010, the Compact has received extensive technical support from NOAA, the United States Geological Survey, the U.S. Army Corps of Engineers, EPA Region IV as well as the Florida Department of Transportation, the Florida Department of Economic Opportunity and

the South Florida Water Management District.

The regional scale of the Compact has enabled participants to develop resilience strategies that effectively integrate human and natural systems. The Regional Climate Action Plan has effectively connected resilience efforts within the urban core of Southeast Florida with broader ecosystem scale efforts including



comprehensive Everglades restoration, protection of the Southeast Florida coral reef tract, and regionally important threatened and endangered species and habitats. The ecosystem services provided to the human serdements of the region are evident in the nature of projected vulnerabilities such as salt water intrusion into local drinking water supplies and the increased exposure to storm surge impacts associated with the loss of natural barriers. And the strategies developed to enhance environmental and habitat quality fully recognize the benefits these strategies will have for the ongoing livability of the region.

The Compact has provided a national model for state and federal agency engagement with local government.

The Compact has enjoyed stable, bipartisan political support since its initiation in 2009 despite the swings in the political salience of global climate change observed over this time in state and federal political dynamics. This stability has remained despite the departure of early champions of the Regional Compact from County Commission seats and a change of administration within one of the four Compact Counties. The scope and extent of regional engagement made possible by the Regional Compact has served to foster on-going bipartisan support as the Compact continues to enjoy strong political leadership from each of the Compact Counties.

As an ongoing collaboration, the Compact provides a formal framework for policy development, implementation and evaluation that is so critical to enable learning over time. Implementation of this Regional Climate Action Plan will require the active participation of many actors, not least of which are the many municipalities within the four county region who have primacy in many cases for the decisions that will determine the shape of Southeast Florida in the years to come. The Regional Compact process has benefited greatly from the active participation of municipal representatives who have contributed much perspective and many insights thus far. As implementation progresses, this ongoing collaboration will be all the more critical for success.

Next Steps

The release of this Regional Climate Action Plan is the first of several subsequent steps to follow in the Regional Compact process. The following provides an overview of these subsequent next steps:

- · Upon completion of the final Regional Climate Action Plan, the Compact Staff Steering Committee will transmit the final plan to the four Boards of County Commissioners for the acceptance and/or approval of the final recommendations.
- The Compact Counties will continue development of a set of progress indicators for use in monitoring and evaluating the impact of implemented recommendations in building resilience and sustainability in Southeast Florida.
- The Compact Counties will continue to collaborate with the Southeast Florida Regional Sustainable Communities Initiative funded by the U.S. Department of Housing and
 - Urban Development in addressing a wide range of sustainability and livability considerations for Southeast Florida. The Compact Counties will continue to collaborate with the Southeast Florida Regional Partnership in addressing a wide range of sustainability and livability considerations for the region, including through development and implementation
- Annually, the Compact Policy Coordination Team will continue the Compact energy and climate policy coordination process for state and federal legislation and will continue to monitor legislative developments in both levels of government.

of the Seven50 Regional Vision and Blueprint for Economic Prosperity.

In early 2013, the Sea Level Rise Projection Technical Advisory Committee will reconvene following the December 31, 2012 publication deadline for peer-reviewed scientific literature to be used in the Fifth Assessment Report of the Intergovernmental Panel on Climate Change due in 2014. Members of the technical advisory committee have advised that they anticipate many new publications in 2012 that will have significant bearing on mid- to longer-terms rates of sea level rise as an issue of concern for Southeast Florida. At that time, the technical committee will provide regionally consistent sea level rise projections for use in the Compact process through 2100 while adjusting guidance provided for 2030 and 2060 as warranted by the science.

This first Regional Climate Action Plan recommends several first steps toward reducing emissions and building resilience to climatic impacts across Southeast Florida, but it isn't the final outcome of the Compact, Compact participants have the opportunity to learn from early implementation: what works and what doesn't, what are the implications of new science, and what are the

There are more than 100 local governments in the region, each at varying stages of climate mitigation and adaptation planning and implementation.



implications of changes in state and federal policy. Over the next few months, the Compact Counties will continue working with the Coastal Services Center at NOAA to develop a set of performance indicators for use in monitoring and evaluating progress made in implementing this first Regional Climate Action Plan. By implementing an ongoing set of performance metrics for this Regional Plan and by remaining engaged with leading practitioners of science and public policy, the Compact will be well positioned to capitalize on success, learn from challenges, and produce subsequent future iterations of this Regional Climate Action Plan as a means to securing a more prosperous Southeast Florida.

Join us on this journey and visit our website for more information, source documents and to view the Implementation Guide: southeastfloridaclimatecompact.org.

VIII. Appendices

Appendix A - Southeast Florida Regional Climate Change Compact









Southeast Florida Regional Climate Change Compact

WHEREAS, there is consensus among the world's leading scientists that global climate change is among the most significant problems facing the world today; and

WHEREAS, Florida is considered one of the most vulnerable areas in the country to the consequences of climate change with Southeast Florida on the front line to experience the impacts of climate change, especially sea level rise; and

WHEREAS, Broward, Miami-Dade, Palm Beach and Monroe Counties, herein the four counties that constitute the Southeast Florida Region, share in common a strong quality of life rooted in the region's rich cultural heritage, vigorous economy, and environmental resources of global significance; and

WHEREAS, the aforementioned four counties of Southeast Florida, which represent approximately 30% of the population of the State of Florida, are physically linked one to the other by the Atlantic Ocean coastline and share some of the world's most renowned natural resources such as the Everglades, our unique coral reefs, beautiful beaches, and fragile Keys ecosystem; and

WHEREAS, the four counties of Southeast Florida and their respective populations, totaling more than five million residents, are expected to share in disproportionately high risks associated with climate change due to low land elevations, rising sea level projections, and anticipated increases in tropical storm events; and

WHEREAS, rising sea levels could limit the effectiveness of critical drainage infrastructure, endanger beaches, and coastal natural resources and increase incidents of saltwater intrusion on the Biscayne Aquifer – putting at risk the drinking water supply for the entire population of Southeast Plorida; and

WHEREAS, local governments, and the region as a whole, must give significant consideration to adaptation strategies designed to protect public infrastructure, property, water resources, natural areas and native species, and basic quality of life; and

WHEREAS, the aforementioned four counties of Southeast Florida account for a combined Gross Domestic Product of more than \$2.5 billion annually and more than 37% of statewide economic output; and

WHEREAS, while the four counties of Southeast Florida have independently taken steps to address global climate change, all parties recognize that coordinated and collective action on this, the defining issue for Southeast Florida in the 21st Century, will best serve the citizens of the region;

NOW THEREFORE, BE IT RESOLVED BY THE BOARDS OF COUNTY COMMISSIONERS OF THE FOUR COUNTIES OF SOUTHEAST FLORIDA:

SECTION 1: That each county shall work in close collaboration with the aforementioned counties of Southeast Florida party to this compact to develop a joint policy position urging the United States Congress to pass legislation that recognizes the unique vulnerabilities of Southeast Florida to the impacts of climate change and to further a joint policy position that includes specific recommendations regarding the allocation of federal climate change funding based on vulnerability to climate change impacts. Such recommendations might include designation of areas of Southeast Florida as uniquely vulnerable and of federal interest for the purpose of securing enhanced levels of federal participation in regional adaptation projects.

SECTION 2: That each county shall work in close collaboration with the other counties party to this compact to develop additional legislative policy statements relating to global climate change and future legislation to be considered by the Congress of the United States for transmittal to the Congressional Delegation representing, in part or in whole, districts within the area covered by this compact.

SECTION 3: That each county shall work in close collaboration with other counties party to this compact in developing joint position statements on proposed State legislation and energy/climate policies including but not limited to issues such as the region's energy and climate security and a renewable energy portfolio standard that defines renewable energy sources as wind, solar, geothermal, biomass, landfill gas, qualified hydropower, and marine and hydrokinetic energy, and also including nuclear energy, and to collaborate on other emerging energy/climate issues that may be considered by the 2010 Florida Legislature for transmittal to the Legislative Delegation representing, in part or in whole, districts within the area covered by this compact.

SECTION 4: That each county shall work with other counties party to this compact in developing joint position statements for future State legislation that may be considered by the Florida Legislature for transmittal to the Legislative Delegation representing, in part or in whole, districts within the area covered by this compact.

SECTION 5: That each county shall commit appropriate staff resources and expertise, within budget constraints, to participate in a Regional Climate Team with other counties party to this compact toward the development of a Southeast Florida Regional Climate Change Action Plan.

SECTION 6: That each county shall work with other counties party to this compact in developing a Southeast Florida Regional Climate Change Action Plan, understanding that no county will work at cross-purposes with the other counties. The Action Plan could, at a minimum, include the following components:

- (a) A baseline of greenhouse gas emissions for Southeast Florida;
- (b) Strategies for coordinated emission reductions throughout the built environment to include the use of energy efficiency, energy conservation, and the use of demand-side renewable energy resources;
- (c) Strategies for coordinated emission reductions from the transportation sector to include increased reliance on public transit, emerging vehicle technologies, and advanced biofuels:
- (d) Strategies for coordinated emission reductions resulting from changes in local and regional land use;
- (e) Strategies for the coordinated regional preparation for and adaptation to a rapidly changing global environment based upon regional mapping of projected sea-level rise and any resulting amplification of localized impacts of tropical cyclone events. Such strategies shall incorporate climate preparation concerns for the regional economy, regional infrastructure and the built environment, social and cultural needs, and natural systems within the four counties party to this compact.

SECTION7: That each county shall commit to participating with other counties party to this compact in hosting the Second Southeast Florida Regional Climate Change Summit in October, 2010.



Adopted December 8, 2009



Adopted December 1, 2009



Adopted January 20, 201014



Adopted December 15, 2009

*City of Key West: Resolution of support for the Compact - December 15, 2009

Second adoption date following minor changes made by partnering Counties

Appendix B - Work Group Recommendations

The recommendations put forth in the Regional Climate Action Plan were developed through a collaborative process involving nearly 100 subject matter experts from a host of professions representing the public and private sectors, area universities, and not-for-profit organizations. These stakeholders brought to the table the knowledge of their "craft" as well as information on successful initiatives already underway locally or in other communities.

Many of the recommendations build upon best practices sprinkled throughout our region, such as regional collaboration on transportation planning and land use criteria that foster walkable and healthy communities. Others delve into "new" frontiers in calling for the integration of climate change into planning and decision-making processes in ways that no local government has yet implemented.

Below are the full set of recommendations, organized as focal areas and strategies, offered by each of the three working groups: Built Environment Working Group, Land and Natural Systems Working Group, and the Transportation Working Group, as they were submitted.

Built Environment Work Group

Focal Areas and Strategies

Final Draft August 15, 2011

Focal Area 1

Create Land Development Strategies for Climate Resilience, Sustainable Growth, Risk Reduction, and Emergency Preparedness

There is a demonstrated synergy between sustainable development practices and efforts to improve community resilience to climate change impacts. By promoting a "no regrets" approach, it is possible to affect positive outcomes that further regional climate change mitigation and adaptation goals while improving community livability, economic opportunities and resource sustainability. These adaptation strategies address: building design, elevation and hardening; transportation networks; other critical public infrastructure (potable water, wastewater, stormwater and energy/power); and green infrastructure.

Strategies

1) <u>Regional Planning</u>: Incorporate "Adaptation Action Area" designation, and other applicable provisions, into local Comprehensive Plans and regional planning documents to Identify those areas deemed most vulnerable to sea level rise and other climate change impacts including extreme high tides, heavy local rain events, storm surge, or inadequate drainage systems.

Action 1: Perform vulnerability analysis to identify and quantify the economic value of regions and infrastructure at risk under various sea level and other climate change scenarios utilizing inundation mapping, modeling, and other appropriate tools.

Action 2: Identify and designate "Adaptation Action Areas" (AAA) based on the results of vulnerability analyses. Inside AAA, local governments should identify "Adaptation Areas," "Restoration Areas," and "Growth Areas."

<u>Adaptation Areas</u> – designate areas within the AAA that include developed vulnerable land targeted for infrastructure improvements or modified land use and/or development practices in order to reduce risks and improve hazard mitigation. In these areas, the high cost of retrofitting, building and maintaining infrastructure is outweighed by the return in investment.

<u>Restoration Areas</u> - designate areas within the AAA that include vulnerable lands that may or may not be already developed and could include Coastal High Hazard area and high storm surge areas. Local governments should place priority on the acquisition of land in these areas for restoration, agriculture, or recreational open space.

<u>Growth Areas</u> – to consist of areas outside of the AAA where growth is encouraged due to higher topographic elevations and the presence of existing transportation infrastructure. These designated areas should be developed with Urban Design guidelines that address character of urban place and provide a high quality pedestrian experience through landscaping, and the creation of public space.

Action 3: Provide public outreach and education to better inform the community about the need for climate change planning, the provision in state law that provides for the designation of "Adaptation Action Areas," and the purpose and implications of such a designation.

- 2) <u>Local Planning and Zoning</u>: Develop policies, strategies, and standards that will serve to reduce future risk and economic losses associated with sea level rise and flooding in these designated areas through infrastructure improvements and by directing future development and redevelopment to areas outside AAA. This will also foster sustainable growth patterns, multi-modal transportation options, transit, mixed use development, and the use of sustainable building techniques.
- 3) <u>Building Code</u>: Revise building codes and require increased resiliency of buildings and infrastructure for new and redevelopment, particularly for those areas within Adaptation Action Areas.
- 4) <u>Emergency Preparedness</u>: Evaluate adaptation responses for communities at risk and enhance preparedness measures to address climate-related risks and hazards.

Action 1: Improve adaptation responses for communities at risk with the development and implementation of:

- Methodologies for the assessment and evaluation of evacuation and relocation options
- Model evacuation policies and procedures for communities at increased risk of flooding
- Model relocation policies for affected communities

Action 2: Incorporate climate change adaptation in the relevant Local Mitigation Strategy (LMS) to reduce or eliminate long-term risk to human life and property from disasters. Within the LMS, update local risk assessments to include climate change in the hazard analysis and vulnerability assessment section.

5) <u>Education</u>: Develop outreach programs to increase public awareness about hazards exacerbated by climate change and mitigation and adaptation strategies by the local government to minimize damage and risk.

Focal Area 2

Ensure the Long-term Adequacy of Surface Water Management Systems, Water Supplies and Wastewater Infrastructure

Climate change presents an array of challenges to future water supply planning and water management efforts. The combined influences of altered precipitation patterns, increased groundwater elevations, and sea level rises present complex hurdles to regional and local efforts in providing critical drainage and flood control; high quality, sustainable, and abundant water supplies; and effective management of stormwater and wastewater. By assuming an integrated approach to water resource management and climate adaptation planning, the influence of a changing climate on the quality and quantity of water resources and related infrastructure can be effectively addressed. Interrelationships between stormwater management, water supply, wastewater disposal and water reuse must be reviewed and actions implemented to ensure the beneficial supply and use of all available water resources in a manner that benefits the public, protects resources, accounts for future conditions, and provides for necessary levels-of- service.

Strategles

- 1) <u>Risk Assessments</u>: Inventory existing potable water, wastewater, and stormwater treatment, delivery and collection systems; assess the status of each component; determine the potential impact from climate change; and develop different climate change scenarios and adaptation strategies for high-risk utilities and/or infrastructure which may require replacement, reinforcement, or relocation to ensure the long term viability of the system.
 - Action 1: Identify and/or develop baseline hydrologic conditions to provide a measure for comparison in assessing the potential impacts of climate change on regional and local water resources and infrastructure, including the short-term the development of a saltwater intrusion baseline.
 - Action 2: Utilize inundation mapping, variable density models, and water management models to identify areas and infrastructure at risk.
 - Action 3: Identify and quantify vulnerable weilfields, water supply infrastructure, wastewater collection and/or treatment infrastructure, and drainage facilities, and devise strategies to protect or relocate, as needed.
- 2) Reuse and Aquifer Recharge: Identify opportunities to advance beneficial use of stormwater and reclaimed water to reduce potable water demands and provide aquifer recharge and implement as appropriate, as an alternative to disposal.
 - Action 1: Evaluate the impacts of rising sea and groundwater levels on soil storage, infiltration rates and inflow to stormwater and wastewater collection and conveyance systems; consider longer-term influences on water quality; and develop strategies for implementing reclaimed water and stormwater reuse projects that account for current and future conditions.
 - Action 2: Identify potential sites for use in providing stormwater storage and mechanisms to increase aquifer recharge as a means for managing saltwater intrusion and enhancing water supplies.
 - Action 3: Consider regional projects and opportunities to gain efficiencies through collaborative approaches and projects.

- 3) Integrated Water Resource Planning: Develop Integrated Water Management Plans that present a joint assessment and planning strategy involving local water utilities, wastewater service providers, water managers, and partners to the Southeast Florida Regional Climate Change Compact, for coordinated consideration of stormwater use and disposal, traditional and alternative water supplies, wastewater disposal and reuse, and water conservation measures for use by local leadership to guide planning decisions as well as amendments to applicable codes and regulations.
- 4) <u>Drainage and Flood Control</u>: Identify and pursue adaptation strategies to improve drainage and flood control in areas designated as "Adaptation Action Areas" and where changing hydrologic conditions are anticipated to impact surface water management.
 - Action 1: Coordinate with the South Florida Water Management District, Drainage/ Water Control Districts, and public works officials to identify flood control and stormwater management infrastructure already operating below the design capacity.
 - Action 2: Develop and apply appropriate hydrologic and hydraulic models to further evaluate the efficacy of existing water management systems and flood control/drainage infrastructure under variable climate conditions.
 - Action 3: Develop and test adaptation improvements needed to maintain existing levels of service and conduct a cost-benefit analysis to prioritize potential improvements, trade-off decisions, and any proposed land acquisitions.
 - Action 4: Incorporate and prioritize preferred improvement projects in capital improvement plans and pursue funding.
- 5) Everglades Restoration: Support and advocate for complete implementation and funding for the Comprehensive Everglades Restoration Plan as fundamental to Everglades restoration, but also the viability of local water resource management efforts given the overall contributions of the Everglades to regional water storage and aquifer recharge, which will become increasingly important under variable climate conditions and in the face of sea level rise.

Focal Area 3

Reduce Greenhouse Gas Emissions through Improved Regional Strategies for Energy Efficiency, Conservation & Renewable Energy

Climate change mitigation can be addressed through plans, incentives, and regulations which promote the efficient use of energy in buildings, transportation and industry; through the use of less carbon-intensive energy sources; and through the production and use of renewable energy. Regulatory barriers to alternative energy generation must be removed in order to allow these sources of energy to be tapped. Federal and state policies that promote alternative energy use, such as renewable energy portfolio standards for utilities and tax credits for home owners installing small-scale renewable systems must be developed.

Strategies

1) <u>Regional Coordination</u>: Undertake regional efforts to advance energy-efficiencies, energy conservation and the deployment of renewable and alternative energy technologies in existing and proposed developments through local ordinance, incentives, education, and energy efficiency financing.

- 2) <u>Green Building Code</u>: Incorporate sustainable building and neighborhood ratings or national model green building codes, including but not limited to those defined in Section 255.253(7), F.S., into municipal codes region-wide.
- 3) <u>Local Codes</u>: Develop and implement amendments to local and state building codes, land use regulations and laws to facilitate and encourage the installation of renewable energy systems. Examine existing zoning codes and development standards and revise and update provisions that act as a barrier to the installation and use of renewable energy systems.
- 4) <u>Finance</u>: Work collaboratively toward the establishment of regional framework to deliver Energy Efficiency and Renewable Energy finance options, in addition to other local government initiatives and partnerships, to advance regional greenhouse gas emissions goals, the use of alternative and renewable energy technologies, and in furtherance of green sector economic development.
- 5) <u>Goals</u>: Set recurring 5-year regional goals to increase renewable energy capacity which include the co-benefits of economic development and job creation through revision of building and zoning codes and architectural design guidelines to allow for, and encourage, integration of renewable energy sources and technologies.
- 6) <u>Measures</u>: Build upon established methodologies and mechanisms for Greenhouse Gas measurement, verification and validation to create quantifiable recordkeeping and reporting which conforms with accepted global standards.
- 7) <u>Education</u>: Provide education and improve communications on energy efficiency and available technologies with a focus on both short-term and life-cycle economic and energy gains, incentives available within the region (federal, state, local and commercial).

Land and Natural Systems Working Group

Priority Recommendations

Monitor Climate Change

- a. Establish coordination with NOAA regarding trends in rainfall patterns. Choose an annual conference or other venue at which such trends can be reviewed at regular intervals.
- b. Monitor changes in rainfall patterns to better predict future wet-season and dry- season rainfall as well as the salt content in the wells of agricultural lands.
- c. Develop a vital signs status and trends monitoring program for biological communities. Key parameters may include rate of sea-level rise; saltwater intrusion boundary and monitoring wells; landscape-level vegetation patterns; percent cover in offshore reef zones; water temperature and pH in areas; and occurrence and range of invasive exotic plants and animal species. Ensure Department of Health beach water quality monitoring continues and expand methods of notifying the public and tourism industry when exceedances are detected.

Water Storage

It is probable that climate change will also bring about changes in rainfall patterns, either by quantity, intensity in any given rain event or seasonality and perhaps all of these. Although the extent of such changes cannot be known, it is known that fresh water storage can ameliorate such changes.

- a. Identify lands to be used for water storage to ameliorate changes in rainfall patterns. Storage areas and methods should be planned and located to accommodate drinking water supply, agricultural consumption, accepting flood waters and to maintain hydroperiods on natural lands.
- b. Identify and promote other land uses compatible with water storage including wetland restoration, certain agricultural operations and certain renewable energy production facilities. Develop joint acquisition and management strategies with these other entities.
- c. Manage water storage in the region's publicly-owned uplands and wetlands.
- d. Encourage continued funding for the Comprehensive Everglades Restoration Plan (CERP).
- e. Support CERP Everglades Agricultural Area (EAA) flow-way plans that increase freshwater flows to the Everglades, maximize freshwater storage and provide opportunities to improve water quality by establishing marsh communities.

Resource Acquisition

Acquisition efforts should emphasize preserving existing species diversity as well as considering changing rainfall patterns and elevated saline waters, increasing the region's resiliency against he impacts of natural hazards.

- a. Develop acquisition priorities in a regional setting to:
 - 1. Ensure preservation of many habitat types and that those types will be represented in a changing climate.
 - 2. Protect high quality drinking water supply
 - 3. Identify hot spots of biological diversity and ensure those locations are either protected or are identified for future land acquisition.
 - 4. Identify and protect higher level lands to which mangrove and salt-marsh species might 'retreat'.
- b. Assess acquisition priorities in light of changing rainfall patterns, i.e., if rainfall is more, is the parcel still valuable for identified vulnerable species, if rainfall is less, is the parcel still valuable to other vulnerable species. Consider linkages and migration opportunities for vulnerable species.
- c. Incorporate "Adaptation Action Area" designation into local comprehensive plans and regional planning documents to identify those natural areas deemed most vulnerable to climate change impacts including changes in sea level and rainfall patterns.
- d. Share acquisition priorities among planning and regulatory agencies
- e. Promote federal, state and local government conservation land acquisition programs that including fee simple and less-than-fee approaches to conserve natural areas, protect open space and create or maintain resilience and adaptive capacity by maintaining or creating connectivity among natural areas from the coast to inland/upslope.
- f. Following the model set by Monroe County, link rate of new construction permit issuance to conservation land acquisition rate.
- g. Monetize ecological services provided by natural systems and create a sustainable funding mechanism for their protection and management.

Resource Management

Climate change will likely bring about more rapid introduction of exotics species. Some tools, such as prescribed fire, may become more difficult to implement. Management efforts may become more intense as lands are managed for certain vulnerable species. Regional cooperation among land management entities will become more essential.

- a. Coordinate regional invasive exotic species prevention and control efforts emphasizing prevention of new invasions and early detection/rapid response to nascent invasions.
- b. Coordinate regional fire management efforts emphasizing frequent, low intensity fire regimes in wetland and pine forest systems to maximize habitat quality, resilience to change and carbon neutrality while preventing fuel load build up that leads to major carbon releases.
- c. Coordinate "living shorelines" objectives at regional scale to foster use of green infrastructure (e.g. coral reefs and mangrove wetlands) instead of or in addition to grey infrastructure (e.g. bulkheads).
- d. Leverage existing work of the Florida Reef Resilience Program's "Climate Change Action Plan for Florida's Coral Reef System 2010-2015 for protection of marine habitat.
- e. Maintain natural resources critical to support the Region's Largest Economic

Sectors

Migration & Species Diversity

- a. Identify potential species and habitat vulnerabilities to extremes in precipitation, including extended drought and intense storms, combined with higher temperatures.
- b. Examine water control structures to ensure that they can provide for inland or upstream migration of riparian species as freshwater habitats become more saline.
- c. With the assistance of climate models, maintain or restore multiple areas of habitat and large-scale connectivity to facilitate population stability and habitat shifts resulting from climate change.
- d. Minimize diversity and abundance of habitat-homogenizing exotic plant and animal species by monitoring for introductions, colonization, establishment, and connections with other populations.
- e. Engage and cooperate with marine resource agencies to maintain coral reef (e.g., selective breeding) and mangrove ecotones as estuarine habitat and natural barriers to storm surge for maintaining coastal biodiversity.

Public Outreach

- a. Modify existing public outreach, education and engagement programs at natural areas (including upland, wetland, marine, coastal and nearshore environments) to include climate change mitigation and adaptation messaging and volunteer opportunities to enhance green infrastructure that will facilitate climate change resilience and adaptation.
- b. Initiate a regional public education campaign to educate residents, business owners, policy makers on the merits of preserving open land as an 'insurance policy' for adaptation to sea level rise in South Florida.

Agricultural Lands

Research

- a. Identify & secure research funding to include but not limited to:
 - Review and document freshwater marsh peat potential responses to saltwater intrusion.
 - ii) Monitor root-zone salinities and changes to vegetation communities. Adapt planning and management in response to surprises.
 - iii) Identify seagrass, mangrove, and coastal freshwater marsh environmental tolerances to changing factors such as salinity, water depth, substrate, and nutrients. Use this information with climate and hydrological modeling to aid management.
 - iv) Improve Florida Bay shallows bathymetry and use SLR and storm surge modeling to aid identification of habitats at risk.
 - v) Better identify linkages between marine system (e.g. coral reefs and mangrove wetlands) area/condition and hazard risk reduction.

Policy

- a. Develop regulatory requirements that compatible dredge material may be utilized in the restoration of previously existing or establishment of new seagrass beds.
- b. Ensure that zoning regulations allow for the ability of plant and animal species to migrate inland as sea levels rise (e.g., limit armoring.) Ensure that land acquisition priorities consider landscape features which may limit species ability to migrate in response to sea level rise and other impacts related to climate change.
- c. Enforce Coastal Construction Line and Coastal High Hazard Area designations.
- d. Develop policies and regulations that will serve to reduce future risk and economic losses associated with sea-level rise and flooding in these designated areas through infrastructure improvements, insurance subsidization of high- hazard development and by directing development and growth to non-vulnerable areas.

Protected and Vulnerable Species

In the coastal Everglades, higher elevation plant species may be at more of a risk from sea-level rise than the surrounding freshwater marsh because the marsh can migrate inland, but the upland berms are isolated and their dependent species have no path for migration. Twenty-one of the 43 critically imperiled species extant in Everglades National Park occur in the buttonwood forests coastal hammocks of the Everglades and Florida Keys. In all initiatives aimed at protecting the natural environment, first emphasize a broad ecosystem approach, then evaluate potential conflicts with specific protected resources. Where conflicts are recognized, attempt to resolve them with the least compromise to broad ecosystem values.

a. Identify those narrow beaches lacking natural dunes which might possess high turtlenesting density but which might also be prone to high nest mortality due to nest wash-out during more frequently expected storms and Identify more stable 'receiving' beaches to which nest may be relocated.

- b. Develop long-term turtle-nesting beach preservation strategies and methods in advance of anticipated coastal armoring which might result in loss of beach nesting habitat.
- c. Identify zoos, aquariums, herbariums and gardens that might be the repository for seed stock and captive breeding programs for those listed plants and animals under imminent threat of local extirpation due to sea-level rise.
- d. Compile species information for rare plant species in coastal hardwood hammocks and buttonwood forests and develop adaptation plans that Include, at a minimum, seed bank repository collection and assisted propagation.

Additional Language for Consideration:

During the five years of this initial Regional Action Plan, those areas within the Southeast Florida region that have been deemed most vulnerable to impacts associated with sea-level rise based upon LiDAR mapping and vulnerability assessments, will be monitored for impacts. These impacts may be from extreme high tides, heavy local rain events, storm surge, or inadequate drainage systems. Those areas most impacted by these events will be considered for inclusion into one or more of the "Adaptation Action Areas".

Climate change imposes long-term, continuous change on systems. Continuous changes make management goals a moving target and an observable systems response to actions under current conditions only a partial indicator of success. An adaptive management strategy must include preparation for long-term, often gradual changes with potential for large abrupt changes. Successful use of this strategy will require ecological and physical modeling to develop hypotheses and goals. Integration of directed research, management, and research-focused monitoring, risk assessment, and database management will be critical.

Transportation Working Group

Focal Areas and Strategies

The first focal area addresses adapting transportation infrastructure to the impacts of climate change as well as planning policies to guide prioritization and investment that take into account climate change Impacts and emissions reductions. Incorporating climate change considerations into planning and project programming processes would provide the opportunity for transportation professionals and decision makers to develop the most cost effective strategies to best address the impacts of climate change on transportation infrastructure.

The next focal areas are strategies to reduce emissions and are organized by the following categories: alternative fuels and vehicle efficiency, system operation efficiencies, and vehicle miles traveled. Each area is often referred to as a leg of a stool, recognizing the importance of addressing all areas to achieve a balance, a strong foundation to build upon. Clearly, there is no silver bullet approach to reducing emissions; it will take a variety of approaches to achieve emissions reductions. Strategies to reduce vehicle miles traveled and provide for multiple modes of travel should be emphasized because of their long-term emissions reductions benefits and health and social benefits. This approach addresses the three pillars of sustainability and aligns with the Federal Livability Principles developed in 2009 to help guide transportation and other planning conducted at the local and regional levels and federal investment decisions.

A final focal area is dedicated to funding issues and federal policies and programs critical to the success of local and regional efforts.

Focal Area 1

Develop strategies to evaluate risk, adapt the existing transportation infrastructure, and prioritize future investments that maximize resiliency and greenhouse gas (GHG) emissions reductions.

Strategies

- 1) Identify means to effectively engage the multiple public and private sector entitles with roles and responsibilities involving the provision and maintenance of transportation infrastructure and the delivery of transportation services in the region. Document current and evolving coordination efforts among these entitles.
- 2) Work together to identify transportation infrastructure at risk from climate change in the region; determine whether, when, where, and to whom projected impacts from climate change might be significant. Employ inundation mapping, modeling and other appropriate tools to assess the vulnerability of transportation infrastructure to the projected impacts of climate change under various sea level rise and other climate change scenarios. At a minimum, assess the vulnerability of the following transportation infrastructure:
 - a) Local transportation networks of the Compact Counties
 - b) The tri-county Regional Transportation Network' designated by the Southeast Florida Transportation Council (SEFTC), which includes facilities that provide the highest level of mobility, strategic transportation facilities that are critical to region's economy and quality of life, including corridors (roadway, rail, waterway), airports, seaports, freight rail terminals, passenger rail and intercity bus terminals, and evacuation routes.
- 3) Develop adaptation actions that prioritize the people, places, and infrastructure most vulnerable to the projected impacts on the transportation network. Use a risk-management approach to adapt the existing network including criteria such as timing, likelihood, intensity of anticipated risks as well as costs relative to action versus inaction (description in the Circular on Adapting Transportation to the Impacts of Climate Change State of the Practice 2011 http://onlinepubs.trb.org/onlinepubs/circulars/ec152.pdf. Best practices also available from NY, CA, and London.)
 - a) Develop regional priorities for short and long term maintenance and retention of the transportation network for a 50 year and a 100 year timeframe; evaluate the costs and benefits for maintenance and retention of existing transportation infrastructure, or construction, maintenance and retention of new infrastructure.
 - b) Address issues of inequality and environmental justice associated with climate change impacts and adaptation. Involve all parts of society in the development design and implementation of adaptation actions addressing the transportation network.
 - c) Identify those strategies that provide co-benefits, such as improving disaster preparedness, promoting sustainable resource management, and reducing GHG emissions including the development of cost-effective technologies.

¹SEFTC, Technical Memorondum #8: Regional Transportation Network, April 2010. This network for Miami-Dade, Braward and Palm Beach counties is composed of regional interstate and expressway facilities; major regional facilities (urban or rural principal arterial roadways and other raadways that cross county lines); regional cannection facilities, regional facility designation extensions, Strategic Intermodal System hubs, corridors and connectors designated by the Florida Department of Transportation; adopted physical extensions of current regional facilities; and the statewide regional evocuation network with termini determined by the South Florida and Treasure Coast Regional Planning Councils and the state legislature.

- 4) Integrate consideration of climate change impacts and adaptation into the planning, operations, policies, and programs of local and regional transportation agencies.
 - a) Develop policy statements to incorporate the consideration of climate adaptation into planning processes and investment decisions and adopt the U.S. Department of Transportation's Guiding Principles for Climate Change Adaptation
 - Adopt integrated approaches.
 - Prioritize the most vulnerable.
 - Use best-available science.
 - Build strong partnerships.
 - Apply risk-management methods and tools.
 - Apply ecosystem-based approaches.
 - Maximize mutual benefits.
 - Continuously evaluate performance.

(http://www.dot.gov/docs/climatepolicystatement.pdf)

- b) Develop policies to incorporate climate change adaptation strategies into hazard mitigation and post-disaster redevelopment planning.
- c) Develop policies to address new transportation infrastructure development to consider future floodplain conditions and vulnerable areas e.g. rerouting of roads because of potential flood damage.
- d) Modify or develop new design standards for transportation infrastructure located in identified vulnerable areas, e.g. asphalt concrete composition, bridge design, elevation, stormwater management. i.e. Include different pitches combined with stormwater design and/or use of more permeable surfaces to effectively remove water from the roadway; Explore roadway materials that may be utilized in road construction that are more tolerant to quick changes in hot or cold weather, or more tolerant of extended periods of extreme temperatures, in order to decrease repair costs, enhance safety, and increase longevity of road surfaces.
- e) Develop and require a training program to educate professionals in relevant fields (e.g., architecture, engineering, and construction management) to incorporate adaptation to climate change as a basis for establishing design criteria for new transportation infrastructure. Completion of such training to be a condition for relicensing. (FL Energy & Climate Action Plan Adaptation Strategies, pg. 8-7).
- f) Consider the adoption of a "Green" road design and construction sustainability rating system. (Best practice research: NYDOT, University of Washington)
- 5) Focus investments and service expansions on strategies contributing to greenhouse gas emissions reductions and enhancing resilience to climate change.
 - a) Continue and enhance regionally coordinated transportation planning through the Regional Long Range Transportation Plan (RLRTP). Identify goals and objectives in the

RLRTP whose ultimate attainment reinforces the desired achievement of GHG emission reductions and enhancing resilience to climate change. Articulate the supportive role each objective has with respect to emissions reductions.

- b) Transportation Investment Priorities. Give higher investment priority to transportation infrastructure, programs and services that will reduce greenhouse gas emissions. Performance standards for climate and related metrics, such as reduced VMT and increased mode split, should be incorporated in transportation and infrastructure programs.
 - i) Develop policies in local and regional planning processes to incorporate evaluation criteria and a process to rank and prioritize projects that meet plan goals and objectives, with an emphasis on those that reduce VMT and use of transportation modes other than the personal vehicle. Projects that enhance economic vitality should also be given priority, such as projects and service expansions along transit oriented corridors and those that improve connections to major airports and seaports. Develop performance measures related to climate change (i.e. VMT reduction) as a means to prioritize projects for funding.
- c) Prioritize the funding of studies addressing effective adaptation and mitigation strategies, particularly those addressing barriers and assisting in integrating land use and transportation planning approach towards developing a transportation network that reduces vehicle miles traveled by ensuring transportation choices other than the use of personal vehicles.
- e) Implement the recommendations in the RLRTP to incorporate/use modal prioritization tools.

6) Other

- a) Develop early warning systems and social media applications (apps) to both inform residents and visitors of high-tide events and to raise overall awareness.
- b) Identify incentives to encourage migration to less vulnerable areas.

Additional language for consideration:

Incorporate "Adaptation Action Area" designation into local comprehensive plans and the Regional Climate Change Action Plan for those areas within the Southeast Florida region that have been deemed most vulnerable to impacts associated with sea level rise. Within the "Adaptation Action Areas", special regulations will be established to reduce or eliminate the potential for damage from flooding. During the five years of this initial Regional Action Plan, those areas within the Southeast Florida region that have been deemed most vulnerable to impacts associated with sea level rise based upon LiDAR mapping and vulnerability assessments, will be monitored for impacts. These impacts may be from extreme high tides, heavy local rain events, storm surge, or inadequate drainage systems. Those areas most impacted by these events will be considered for inclusion into one or more of the "Adaptation Action Areas".

Focal Area 2

Develop strategies to reduce GHG emissions through use of alternative fuels, vehicle and system operation efficiencies, vehicle miles traveled (VMT) reduction, and provision of multiple transportation choices.

Strategies

Alternative Fuels & Vehicle Efficiency

1) Develop policles to create conditions for the development of alternative fuel (bio-diesel/ waste- based bio-diesel) and include these policies in regional plans and Local Comprehensive Plans. Incentivize and remove legislative, local code that may act as obstacle to stimulate the alternative energy industry.

(Example: Plan and program infrastructure improvements for Electric Vehicle Infrastructure (EVI) in collaboration with local utilities. Policies should be developed to incentivize private deployment of infrastructure. Solar charging for electric vehicles should be prioritized to improve the community's emergency management preparedness in times of power outages.)

- 2) Establish a working group of public and private stakeholders to develop a strategy to promote the use of Plug-in Electric Vehicles in the region.
 - a) Establish locations where infrastructure is needed. Solar charging options should be prioritized to maximize mitigation benefits and to improve the community's emergency management preparedness in times of power outages.
 - b) Develop policies to incentivize the deployment of infrastructure to complement transit oriented corridors. Reduced transit fares should be a consideration for riders accessing transit facilities by electric vehicles.
 - c) Work with relevant stakeholders to streamline permitting processes associated with charging equipment to encourage the safe and expeditious installation on customer premises and elsewhere.
 - d) Coordinate monetary and non-monetary incentives available to the general public and organizations purchasing electric vehicles.
- 3) Develop strategies to promote fuel efficient driving habits.
 - a) Conduct best practice research on existing campaigns and look for opportunities to Integrate tools into existing high school, county and municipal driver education courses, traffic school curriculum, truck driver training, and fleet associations. http://climatechange.transportation.org/qhg itigation/operations.aspx)

System Operation Efficiencies

1) Develop a toolbox of successful strategies to maximize the efficiency of the existing transportation network that have been used by partners in the region. When feasible information should include implementing steps, costs, and effectiveness of GHG emissions reductions. Some strategies to consider include the use of roundabouts, traffic signal prioritization for transit, queue jumps, etc.

- 2) Develop policies to facilitate and streamline the deployment of energy efficient and renewable energy such as the installation of LEDs and/or solar for public infrastructure such as street lighting, parks, parking facilities.
 - a) Survey counties and regional agencies with lighting infrastructure to determine the level of deployment and to gather best practice policies and implementation steps to facilitate the application of efficient lighting practices in additional infrastructure.
- 3) Develop a strategy for incentivizing the development of truck parking with electrification facilities and the use of auxiliary power units to reduce extended idling by trucks.
 - a) Survey transportation agencies (MPOs, FDOT, etc.) for existing studies identifying trucking patterns and needs.
 - b) Identify strategic locations for truck parking facilities and seek competitive funding opportunities as a region.
- 4) Develop policies to reduce the impact of transportation construction, maintenance, and agency operations such as substituting fly ash for cement, using warm-mix instead of hot-mix asphalt- on GHG emission reduction, and require construction contractors to implement emissions reductions practices. Incorporate actions that reduce GHG emissions during project development and implementation, such as using recycled materials, incorporating low carbon cement mixtures, utilizing alternatively fueled vehicles, and purchasing locally or regionally manufactured materials.
- 5) Provide seamless transitions between transportation modes to increase the use of low carbon modes for the movement of people and freight in the region.
 - a) Improve connections between Tri-Rail and county transit service, municipal trolley and community shuttle bus services (may include re-alignment of routes). District circulators (Metro Mover in downtown Miami connects to Metro Rail) provide the last leg of a commute for transit riders and should have high frequency and ease of transfer.
 - b) (Placeholder for regional freight strategies to integrate the many regional activities underway, e.g. periodic convening of regional freight summits providing opportunities to address that audience, development of a virtual freight network, studies exploring the potential for freight rail on a western corridor, etc.)
 - c) Improve the transfers between transportation modes and move towards the delivery of a seamless fare media across the region.
 - d) Develop planning strategies to address planning for the "First and Last Mile" of transit trips.

Reduce Vehicle Miles Traveled and Promote Multiple Modes

Local communities with mixed-use developments and streets designed to encourage non-motorized modes of transportation are expected to reduce personal automobile trips. There is a need to connect those communities to corridors that link to regional employment centers and other destinations through low-carbon transportation options. The policies in this area will be developed to support the Federal Livability Principles which among other things emphasize the reduction of household transportation costs for people of all ages, incomes, races and ethnicities through reliable access to employment centers, educational opportunities, services and other basic needs.

1) Land Use Approaches.

- a) Require new development and redevelopment projects in existing and planned multimodal corridors and urban centers to be planned and designed to promote transit oriented development and transit use, which mixes residential, retail, office, open space and public uses in a pedestrian-friendly environment that promotes the use of rapid transit services.
- b) Develop policies to plan Transit Oriented Developments (TOD) along Transit Oriented Corridors (TOC). Consider the Regional Transportation Network in the development of potential TOCs. Develop policies to streamline the approval process for TODs.
- c) Explore expansion of activity based transportation modeling to more accurately predict, inform, and utilize transit trip data.
- d) Develop policies to improve the movement of non-motorized modes through the adoption of best practice models including Complete Streets.
 - i) Develop guidelines, models, and implementation projects to accelerate implementation.
 - ii) Identify partners and resources to support training and the research into new techniques for transportation design professionals.
- e) Modify local land use ordinances to encourage compact development patterns.
 - i) Adopt form-based codes or hybrid codes that use physical form, rather than separation of land uses, as their organizing principle and that take into consideration the urban transect or context zones.
 - ii) Consider regional implementation of rapid transit zones to maintain land use control around a station with multiple jurisdictions.
- f) Consider the adoption of green neighborhood certification programs to guide decision making and development and to provide an incentive for better location, design, and construction of new residential, commercial, and mixed-use developments.

2) Transit Options - Transit

- a) Study increasing service frequency on key routes and developing targeted transit routes, in the model of I-95 express to bring people directly from residential areas to regional centers of employment. Another example is "The Flyer" route from MIA to Miami Beach. Utilize existing studies of direct routes to inform this process.
- b) Leverage limited resources for campaign and promotional advertisements by coordinating regional public transportation messaging to attract "choice" riders. Messages should focus on making riding transit cool.
- c) Deploy social media applications, (apps) to facilitate use of transit including access to real-time information such as arrival times.
- d) Increase the amenities available to transit passengers, such as shade, shelters, kiosks, and real time boarding information.

3) Transportation Demand Management

- a) Vanpool/Carpool programs Work with MPOs and South Florida Commuter Services to identify opportunities to expand these programs.
- b) Car & Bike Sharing Programs Work with companies providing these services and strategic partners (universities, municipalities, large employers, etc.) to establish zip car, bike sharing and personal vehicle sharing programs.

4) Bicycle Facilities

- a) Prioritize implementation of planned bicycle and pedestrian networks. Evaluate whether these facilities are connected regionally and on a local scale to major employment, education, and recreation centers.
- b) Implement roadway project checklist that includes measures of pedestrian and bicycle accommodation.
- c) Consider regional adoption of Transit and Biking programs that aim to improve access to transit.
- d) Develop policies to increase designated bike parking facilities at commercial and retail developments.

Focal Area 3

Federal Policies needed to support local and regional efforts

- 1) Federal Surface Transportation Authorization. Support new authorization of the federal surface transportation programs with increased priority for funding public transit and non-motorized travel and integrated regional and metropolitan planning as means to reduce the greenhouse gas emissions from the transportation sector. The federal program needs to explicitly incorporate climate change and shift priorities toward programs that encourage reinvestment in existing infrastructure and communities ("fix-it-first" programs), support public transportation and transit- oriented development, and address congestion management through means other than road building.
- 2) Reform Transportation Models and Enhance NEPA Processes. To recognize when shifts are taking place in the true costs of road and transit, the surface transportation authorization legislation should encourage the development of up-to-date models and tools that measure the relative shifts in auto and transit costs, both up-front and on an operating basis as well as costs related to climate impacts and performance. Further, the U.S. Department of Transportation should be directed to develop ways and means to enhance the NEPA process in this regard as NEPA is central to all highways and transit project investment analysis.
- 3) Increase CAFE Standards. Establish stronger Corporate Average Fuel Economy (CAFE) Standards and enforce their adoption.

Appendix C - Contributing Technical and Staff Experts

BUILT ENVIRONMENT WORK GROUP PARTICIPANTS

Steve Adams The Resource Innovation Group

Jerry Allen Palm Beach County

Olga Alvarez LEED Consulting & Green Practice Design

Ricardo Alvarez Florida Atlantic University
Valerie Amor Drawing Conclusions LLC

Glenn Amoruso Broward County
Miguel Ascarrunz Broward County

Steve Bassett Florida Energy and Climate Commission

Maria Batista Miami-Dade County Transit

Barbara Blake Boy Broward County

Gilberto Blanco Miami Dade Planning & Zoning

Marina Blanco-Pape Miami-Dade County

Department of Environmental Resource Management

Richard Blattner City of Hollywood

Fred Bloetscher Florida Atlantic University
Marc Bruner Palm Beach County
Donald Burgess Broward County

Natural Resources Planning and Management Division

Wayne Burns Broward County

Office of Economic and Small Business Development

Ken Caban Tetratech Consulting, South Florida Region
David Cabrera Broward County Facilities Maintenance Division

Bob Cambric South Florida Regional Planning Council

Al Carbon City of Fort Lauderdale

Tyler Chappell Chappell Group
David Chin University of Miami

Ronald L. Crone Lake Worth Drainage District

John Crouse Broward County
Bryan Davis Palm Beach County

Erin Deady Deady Law

Ann Margaret Esnard Florida Atlantic University
Bonnie Finneran Palm Beach County

Benjamin Franco Environmental Protection Agency
Bob Freeman Environmental Protection Agency

Tim Garling Broward County Transit

Nancy Gassman Broward County

Natural Resources Planning and Management Division

Luciana Gonzalez City of Miami

Debbie Griner Miami-Dade County

Department of Environmental Resource Management

Richard Grosso Nova Southeastern University
Kevin Hart South Broward Drainage District

Nichole Hefty Miami-Dade County

Department of Environmental Resource Management

Carlos Hernandez Miami-Dade County

Department of Environmental Resource Management

Jill Horwitz Broward County

Natural Resources Planning and Management Division

Jennifer Jurado Broward County

Natural Resources Planning and Management Division

Anne Keller

U.S. Environmental Protection Agency

Glenn Landers

U.S. Army Corps of Engineering

U.S. Green Building Council

Gianni Lodi Miami-Dade County
Barney McCoy Broward County Transit

Jason McDonald U.S. Environmental Protection Agency

Steve McGrew Palm Beach County

Peter Merritt Treasure Coast Regional Planning Council

Gaspar Miranda Miami-Dade County Public Works

Ray Misomali Miami-Dade County Office of Emergency Management

Ken Mitchell U.S. Environmental Protection Agency
Carole Morris South Florida Water Management District

Jim Murley Florida Atlantic University

Jayantha Obeysekera South Florida Water Management District
Danny Orlando U.S. Environmental Protection Agency

Albert Perez City of Hollywood Elizabeth Plater-Zyberk University of Miami

Alan Powell U.S. Environmental Protection Agency

Catherine Prince Miami Dade Planning & Zoning

John Ramos Broward County Transit Bob Renken U.S. Geological Survey

Jonathan Roberson Broward County Transportation
Hector Samario U.S. Green Building Council

Kim Shugar South Florida Water Management District

Henry Sniezek Broward County
Norm Taylor Broward County
Maurice Tobon Palm Beach County
Richard Tornese Broward County

Eduardo Vega Miami-Dade County Water and Sewer Department

Leonard Vialpando Broward County

Tom Walker Florida Keys Aqueduct Authority

Patti Webster Broward County

Natural Resources Planning and Management Division

Kevin Wilson Monroe County
Lisa Wilson Davis City of Boca Raton
Mike Zygnerski Broward County

Natural Resources Planning and Management Division

LAND AND NATURAL SYSTEMS WORK GROUP PARTICIPANTS

Lorenzo Aghemo Palm Beach County Planning, Zoning & Building

Albrey Arrington Loxahatchee River District

Ken Banks Broward County

Natural Resources Planning and Management Division

Chris Bergh The Nature Conservancy
Ronnie Best U.S. Geological Survey

Julie Bishop Palm Beach County Environmental Resources Management

Donald Burgess Broward County

Natural Resources Planning and Management Division

Billy Causey Natural Marine Sanctuaries

Nancy Craig Broward County Environmental Monitoring Laboratory

Chantal Collier Southeast Florida Coral Reef Initiative

Janice Duquesnel Florida Department of Environmental Protection

Sara Edge Florida Atlantic University

Bonnie Finneran Palm Beach County Environmental Resources Management

Bob Glazer Florida Fish and Wildlife Conservation Commission

Cynthia Guerra Miami-Dade County

Department of Environmental Resources Management

Katie Halloran Miami-Dade County Planning and Zoning

Isaac Hoyos Palm Beach County Department of Planning, Zoning and Building

Elizabeth Humple Broward County Environmental Monitoring Lab

Dan Kimball Everglades National Park
Thomas E. Lodge Ecological Advisors, Inc.

Peter Merritt Treasure Coast Regional Planning Council
Anne Morkill Florida Keys National Wildlife Refuge
Sean Morton Florida Keys National Marine Sanctuary

Jim Murley Florida Atlantic University

Eric Myers Broward County

Natural Resources Planning and Management Division

Mark Nelson Jonathan Dickenson State Park
Sylvia Pelizza Loxahatchee National Wildlife Refuge

Leonard Perlstine Everglades National Park
Ronald Rice Cooperative Extension Service

Robert Robbins Palm Beach County Environmental Resources Management

Michael Roberts Monroe County
Traci Romine Audubon of Florida
Barry Rosen U.S. Geological Survey

Winnie Said South Florida Water Management District

Hydrologic & Environmental Systems Modeling

Jim Schuette DuPuis Management Area

South Florida Water Management District South Florida Water Management District

Steve Traxler U.S. Fish & Wildlife Service

Katherine Tzadik Florida Department of Environmental Protection

Tom Van Lent Everglades Foundation
Richard Walesky Palm Beach County
Patti Webster Broward County

Fred Sklar

Natural Resources Planning and Management Division

TRANSPORTATION WORK GROUP PARTICIPANTS

Lorenzo Aghemo Palm Beach County Planning Frederick Bloetscher Florida Atlantic University

Donald Burgess Broward County

Natural Resources Planning and Management Division

Lois Bush Florida Department of Transportation – District 4

Rita Carbonell Miami-Dade Expressway Authority
Steve Carrier Engineering and Public Works
Monica Cejas Miami-Dade County Transit

Carla Coleman Urban Land Institute

Antonio Cotarelo Miami-Dade County Public Works

James Cromar Broward Metropolitan Planning Organization

William Cross South Florida Regional Transportation Authority - Tri Rail

Tim Garling Broward County Transit
Andrew Georgiadis Dover Kohl & Partners

Debbie Griner Miami-Dade County Department of

Environmental Resources Management Air Quality Management

Nichole Hefty Miami-Dade County

Department of Environmental Resources Management

Christine Heshmati South Florida Regional Planning Council

Becky Hope Miami-Dade County Seaport

John Morgan South Florida Water Management District

Catherine Prince Miami-Dade County Department of Planning and Zoning

Jarice Rodriguez Florida Atlantic University

Napolean Somoza Miami-Dade County Department of Planning and Zoning

Gregory Stuart Broward Metropolitan Planning Organization
Susanne Torriente Miami-Dade County Office of Sustainability
Paul Vitro Miami-Dade Emergency Management

Jeff Weidner Florida Department of Transportation – District 4

Lynda Westin Southeast Florida Regional Transportation
Enrique Zelaya Broward County Transportation Planning

Appendix D - Regional Transportation Network Martin Regional Transportation Network SEFTC, composed of representatives of the Miami-Dade, Broward and Palm Beach Metropolitan Planning Organizations, designates a regional transportation network for the tri-county area it covers using specific criteria. These criteria were applied to Monroe County to produce this four-county regional transportation network map. Source: Southeast Florida Transportation Council (SEFTC) Palm Beach Hendry Broward Collier ■ Airport Hub Freight Hub Passenger Hub Seaport Hub Waterways - Regional Rail Miami-Dade Regional Freeway Regional Arterial Monroe Monroe

IX. Supporting Documents

The following support documents from the Southeast Florida Regional Climate Change Compact are available on the Compact website at: southeastfloridaclimatecompact.org

- A. Regional Climate Action Plan Implementation Guide
- B. Compact Counties' Policy and Advocacy Implementation Report
- C. Regional Greenhouse Gas Emissions Inventory Baseline Period: 2005 2009
- D. A Unified Sea Level Rise Projection for Southeast Florida
- E. Analysis of the Vulnerability of Southeast Florida to Sea Level Rise

The White Paper on Adaptation Action Areas by the Florida Department of Economic Opportunity (Support Document F) is also available on the Compact website.

Photo Credits

Page 30:

Cover: Everglades image, provided by the South Florida Water Management District

Coastal development, provided by Broward County Seven mile bridge, provided by Monroe County

Scooter on flooded street, provided by Miami-Dade County

Inside Cover: Red Reef Beach, provided by Palm Beach County
Page iv: City with mangroves, provided by Miami-Dade County
Page 2: Living shoreline, provided by Palm Beach County
Page 4: Compact signing, provided by Broward County
Page 6: Air quality monitoring, provided by Broward County

Page 8: Connect the Dots 350 event, provided by Jeff Keating
Page 9: Beach erosion, provided by Broward County

Page 12: Sunrise over ocean, provided by Miami-Dade County

Page 14: Rain flooding, provided by Broward County
Page 15: Mola Avenue flood, provided by Broward County

Page 18: Roads, provided by Broward County

Page 21: People biking, provided by Miami-Dade County

Page 22: Port Everglades container ship, provided by Broward County
Page 24: Choice riders on bus, provided by Miami-Dade County
Page 28: Inundation at Keys Airport, provided by Monroe County

Page 31: Biscayne, provided by the South Florida Water Management District

Page 33: Coral monitoring, provided by Broward County

Page 34: Roseate Spoonbills, provided by the South Florida Water Management District

Storm sewer cleaning, provided by Miami-Dade County

Page 35: Parched sugar, provided by Palm Beach County
Page 36: Market, provided by Miami-Dade County
Page 37: Plug-in vehicle, provided by Miami-Dade County

Page 37: Children with solar array, provided by Mlaml-Dade County

Page 39: Hurricane aerial, provided by the South Florida Water Management District

Page 41: News reporter, provided by Miami-Dade County
Page 43: Children planting trees, provided by Broward County


Page 44: Compact press conference after BP spill, provided by Broward County

From left to right: Monroe County Commissioner George Neugent, Miami-Dade County Commissioner Katy Sorenson, Palm Beach County Commissioner Shelley Vana, and

Broward County Commissioner Kristin Jacobs.

Page 51: People exiting South Beach bus, provided by Miami-Dade County

Back Cover: Mom and son at beach, provided by Miami-Dade County














This document was produced by the Southeast Florida Regional Climate Change Compact, a regional collaborative including Broward, Miarni-Dade, Monroe and Palm Beach Counties, and promulgated at a cost of \$4,634 or \$6.62 per copy, for the purpose of providing information on climate change planning strategies relevant to Southeast Florida.







REGIONAL CLIMATE ACTION FRAMEWORK: IMPLEMENTATION GUIDE

HOW TO USE THIS GUIDE

The public and private entities that make up this region are all stakeholders in a resilient Southeast Florida. As such, each initiative in this guide has many potential implementars. The purpose of this guide is to provide guidance and suggestions for implementation. Recognizing that implementation can be a daunting task, the Compact Staff Steering Committee and the work group chairs have presented information here to facilitate the thought process involved in planning and decision making. This is not intended to be an exhaustive guide, but rather provide sufficient information to prompt discussion that can be tailored to the individual requirements and needs of the implementing jurisdiction(s). This is not a prescriptive guide. Local governments are encouraged to identify and create their own guide for implementation, with more detailed information. A similar format will be used to provide annual plan updates. Brief descriptions of the categories are provided below.

PLANNING HORIZON

Considering that this is a five year plan to begin to addresses a long term problem, all recommendations should be considered either: immediate, commencing now or within the first two years (0-2); or short, within the five-year horizon (0-5).

POTENTIAL PARTNERS

This is a partial list of volunteers and/or logical implementation partners.

POTENTIAL FUNDING SOURCES

Wherever possible, grants dollars should be pursued; however, we challenge implementers to consider using or redirecting existing local, state and federal funding sources where possible.

POLICY AND/OR LEGISLATION NEEDED

This category flags items that may require legislative changes at either the local, state and or federal level. This may vary from jurisdiction to jurisdiction.

ESTIMATED RESOURCES REQUIRED

Again, this will vary from government to government.

MILESTONES, PROGRESS AND/OR PERFORMANCE MEASURES

Standard milestones to track progress within the five-year timeframe are identified as suggestions on how to start a particular initiative. In some cases, performance measures to track progress have been suggested in addition to or in the place of milestones.







Action	RECOMMENDATION	PLANNING HORIZON	POTENTIAL PARTNERS	POTENTIAL FUNDING SOURCES	POLICY AND/OR LEGISLATION NEEDED	ESTINATED RESOURCES REQUIRED	MILESTONES PROGRESS
USTAIN	ABLE COMMUNITIES AND TRANSPORTATION P	LANNING (SP)	A CONTRACTOR OF THE PARTY OF TH				
SP-1	Support implementation of the Regional Climate Action Plan by including recommendations from the Plan into existing land use and policy decisions and related elements of the municipal and county Comprehensive Plans, as appropriate; and recognite the Plan as a basis for the development of new goals, objectives and policies through the appropriate local government Comprehensive Plans.	Immediate (0-2 years)	Regional Planning Councils, County and Municipal Agencies, FDE C. Compact	US EPA, NOAA, FDEO, RPC's	Yes	Existing staff resources FDSO Project of Special Marit	Finalization and Adoption of updated comp plan Develop and apply appropriate models to improve mapping Completion of FDEO Project of Special Merit Incorporate milestones of the locus croup and the grant.
5P-2	Develop polities, strategies and standards that will serve as guidance for climate change related planning efforts. Municipal and County planning authorities are encouraged to develop policies to improve resilience to cosstal and mland flooding, salt water intrusion, and other related impacts of climate change and sea level rise in their Comprehensive Plans, Sustainability Action Plans, Vision Plans, Stormwater Master Plans, Transit Development Plans, Long Renge Transportation Plans. Adeptation Action Area Plans, Climate Change Plans and other green planning efforts.	Immediate (0-2 years)	County and Municipal Agencies, Regional Planning Councis, Transportation Agencies, Compact	Existing program funding	Yes	Existing staff resources	Adoption of updated comp plan vision plans, water supply, transportation and other planning documents
5P-3	Incorporate "Adaption Action Area" definition (at provided for in Florida law) into municipal and/or county Comprehensive Plans, to provide a means to identify those areas deemed most vulnerable to sea level rise and other climate change impacts including but not limited to extreme high tides, heavy local rain events, and atom surge for the purpose of pricritized funding and adaptation planning.	immediate (0-2 years)	County and Municipal Planning Authorities Regional Planning Councils	USEPA, NOAA. FDEO	Yes	Existing Staff Resources	Adoption of amended Comprehensive Plans



Action g	RECOMMENDATION	PLANNING HORIZON	POTENTIAL PARTNERS	POTENTIAL FUNDING SOURCES	POLICY AND/OR LEGISLATION NEEDED	ESTIMATED RESOURCES REQUIRED	MILESTONES PROGRESS
SP-4	Develop criteria in collaboration with municipal and county planning authorities for the purpose of defining Adaptation Action Areas as well as other areas requiring adaptation improvements related to coastal flooding and sea level rise that may include, but not be limited to: Areas below, at, or near mean higher high water; Areas which have a hydrotogical connection to coastal waters; Areas designated as evacuation zones for storm surpe; and/or Other areas impacted by climate related drainage/flood control issues.	Immediate (0-2 years)	County and Municipal Ptenning Authorities, Regional Planning Councils,	USEPA, NOAA, FEMA, FDEM, FDEO	Yes	Existing Statt Resources	Conduct local workshops Prepare a Guldance Document Seek formal acceptance/use of guidance document and orderla by planning and governmental agencies.
5P-5	Conduct new or utilize existing vulnerability analyses and other technical tools as they are developed as a means for identifying Adaptation Action Areas as well as other areas requiring adaptation improvements related to coastal finoding and sea level rise, to provide guidance for adaptation planning efforts in areas especially at risk to sea level rise, tidal flooding and other related impacts of climate change.	Immediate (0-2 years)	County and Municipal Planning Authorities, Natural Resource Agencies	USEPA, NDAA, FEMA, USGS, FDEM, FDEO	No	Existing Staff Resources	Develop and apply digital elevation models to map potentially vulnerable areas. Develop and apply appropriate hydrologic/climate models to identify and map vulnerable areas. Model and update 100-year flood maps to integrate predicted sea level nee. Update community flood maps to reflect predicted increases in sea level integrate sea level rise in storm surge models.
SP-6	Develop policies, as provided for in Florida law and in collaboration with the appropriate municipal and county planning authorities, related to areas designated as Adaptation Action Areas or similarly vulnerable areas to	immediate (0-2 years)	County and Municipal Planning Authorities, Regional Planning Councils, Natural	USEPA, NOAA. FDEO	Yes	Existing Staff Resources	Identify and adopt updated atandards/criteria for development and/or redevelopment in designated areas.



Action	RECOMMENDATION	PLANNING HORIZON	POTENTIAL PARTNERS	POTENTIAL FUNDING SOURCES	POLICY AND/OR LEGISLATION NEEDED	ESTIMATED RESOURCES REQUIRED	MILESTONES PROGRESS
	improve resillence to coastal flooding, sea level rise and other climate related vulnorabilities and provide guidance for other adaptation planning efforts.		Resource Agencies				Develop and adopt appropriate tand use policies for such designated areas. Develop and adopt policies relating to retroft of vulnerable infrastructure in designated areas.
SP.7	Develop see level rise scenario maps to be considered for inclusion in appropriate Comprehensive Plans and/or regional planning documents as determined by the appropriate local government to guide municipal and county government climate adaptation planning efforts and continue to update regional and local planning efforts as more data becomes available and scientific projections are refined.	Immediate (0-2 years)	USACE, SFWMD, Academic Institutions, Regional Planning Councils, County and Municipal Planning Authorities	UŠEPA, NOAA. FDEO.	Yes	Existing Staff Resources	Coordinate regionally to present predicted sea level scenarios for use in local and regional planning efforts. Integrate and reference graphics showing the potential range and liming of predicted sea level for the region in Comprehensive Plans and other planning documents.
SP-8	Identify locations within Adaptation Action Ansas or similarly vulnerable areas where targeted infrastructure improvements, new infrastructure, or modified land use analor development practices could reduce vulnerability analor improve community resilience.	Immediale (0-2 years)	County and Municipal Planning Authorities, Regional Planning Councils, Natural Resource Agencies, Drainage/Water Control Districts	USEPA, NOAA, FDEO,	Yes	Existing Staff Resources	Conduct Assessment of vulnerable infrastructure based on realized impacts, vulnerability mapping and/or vulnerability modeling. Use models to test potential adeptation strategies Comprehensive plan amendments
5P-0	Coordinate regionally across municipalities and county planning authorities on the development of projects and funding proposals to seek prioritized funding for identified infrastructural needs and specific adaptation improvements	(0-2 years)	SFWMD, Regional Planning Councils, County and Municipal Planning Authorities.	USEPA, NOAA, USACE, FEMA, DOT FDEO, FDEP, FDOT, SFWMD	No	Existing Staff Resources	identify pilot project Prepare funds request Secure grant funds Advance adaptation project



Action	RECOMMENDATION	PLANNING HORIZON	POTENTIAL PARTNERS	POTENTIAL FUNDING SOURCES	POLICY AND/OR LEGISLATION NEEDED	ESTIMATED RESOURCES REQUIRED	MILESTONES PROGRESS
	required within Adaptation Action Area or other related adaptation planning areas.		Drainage/Water Control Districts				
≴₽-10	Work with appropriate local, regional and state authorities to revise building codes, and land development regulations to discourage new development or post-diseaser redevelopment in vulnerable ereas to reduce future risk and economic losses associated with assa level rise and flooding. In these areas, require vulnerability reduction measures for all new construction, redevelopment and infrastructure such as additional hardening, higher floor elevations or incorporation of natural infrastructure for increased reallience.	Short (0-5 years)	Regional Planning Councils, County and Municipal Planning Authorities, Local BORA's, Practitioners, Permitting Agencies	FEMA, US EPA, US HUD.	Yes	Existing staff resources	Define Issues Convene work groups Develop proposed standards Seek amendment to codo and other regulations
SP-11	identify within Adaptation Action Areas, and similarly impacted areas, populations and communities most vulnerable, or of special concern, for the purpose of ensuring the proper consideration of individual needs and resources as part of local and regional planning activities.	Short (0-5 years)	Regional Planning Councils, County and Municipal Planning Authorities	USEPA, NOAA, HUD, FDEO, Public Health Agencies	No	Existing Staff Resources	Conduct Assessment Identify and map vulnerable sites and populations
SP-12	Develop new community flood maps reflective of a 100-year storm event under future sea level rise scenarios and use this information, in conjunction with similarly updated storm surge models for revising required elevations for new and redevelopment, and in the permitting/licensing of transportation projects, water management systems, and public infrastructure.	Short (0-5 years)	FEMA, local governments	FEMA, FOEM	Yes	Oevelopment and application of appropriate models	Development, adoption, and application of revised maps.
SP-13	Designate or otherwise recognize "Restoration Areas" to identify undeveloped areas that are vulnerable to climate change impacts for the purpose of environmental restoration, dune restoration, agriculture, conservation of natural resources or repressional open space, or as retention areas. Local governments and	Immediate (0-2 years)	Regional Planning Councils, County and Municipal Planning Authorities, Natural Resource Agencies	US EPA, NOAA. PWC, FDEP	Yes	Existing staff resources	Conduct Assessment Identify and map proposed areas Adopt necessary protections under code ancifor land use amendments



Action	RECOMMENDATION	PLANNING HORIZON	POTENTIAL PARTNERS	POTENTIAL FUNDING SOURCES	POLICY AND/OR LEGISLATION NEEDED	ESTIMATED RESOURCES REQUIRED	MILESTONES PROGRESS
	appropriate regional planning authorities should prioritize land acquisition in these areas. These areas could also be established or acquired through mitigation or transfer-of-development rights initiatives.						
SP-14	Designate or otherwise recognize "Growth Areas" as areas outside of Adaptation Action Areas or other areas subject to adaptation planning efforts where growth is encouraged due to higher topographic elevation and the presence of existing infrastructure, such as transportation and water and sewer infrastructure. Growth Areas should be developed with Urban Design guidelines that address character of urban place and provide a high quality pedestrian experience through landscaping and the creation of public space.	Immediate (0-2 years)	Regional Planning Councils, County and Municipal Planning Authorities.	US EPA, HUD. NOAA, FDED,	Yes	Existing staff resources	Conduct Assessment Identify and map proposed areas Adopt necessary guidance as part of code or land use amendment.
5P-15	Modify or develop new design standards for transportation infrastructure located in identified vulnerable areas to include environmentally supportive road materials, bridge design, elevation, and stormwater management. Include different pitches combined with stormwater design to effectively remove water from the roadway explore roadway materials that may be utilized in road construction that are more tolerant of extended periods of extreme temperatures.	Short (0-5 years)	SFWMO Regional Planning Councits, County and Municipal Planning Authorities, Metropolitan Planning Organizations, SEFTC, FDOT State, Regional, and Local Yransportation Agencies, FEMA	NOAA, USACE, US DOT, US EPA, US HUD, FEMA SHWMD, FDEP, FOOT, FOEO Existing federal, state, and local transportation infrastructure funding sources, FEMA mitigation funds, and competitive grants. FDOT, FIND	Yes	Staff funds for model development, funds for infrastructure improvements. This work is contingent on SP-3 thru SP-12 identify vulnerabilities. Research Best Propose remedies	Develop and apply appropriate models and/or maps identify priority areas and specific vulnerabilities. Propose improvements Conduct cost-benefit assessment Prepare 5 to 10-year plan Budget Implement



Action	RECOMMENDATION	PEANNING HORIZON	POTENTIAL PARTNERS	POTENTIAL FUNDING SOUNCES	POLICY AND/OR LEGISLATION NEEDED	ESTIMATED RESOURCES REQUIRED	MILESTONES PROGRESS
						Finalize recommendations through policy and standards; and implement	
SP-15	Develop policies to address new transportation infrastructure development in light of enuclpated future climate impacts, such as consideration of future floodplain conditions and vulnerable areas which could require the rerouting of roads because of potential flooding and related damage.	Short (0-5 years)	State, Regional and Local Agencies, Metropolitan Planning Organizations,	N/A	Yes		This work is contingent on SP-3 thru SP-12 Propose remedies Finalize recommendations through policy and standards; and implement
BP-17	Analyze potential blighted sites and develop an approach for converting underutilized or unused properties and structures, including properties in financial distress, into community pardens or farmers' markets, (i.e., Rodfields to Greenfields)	Short (0-5 years)	Local Planning and Natural Resources Agencies		Yes	Existing Staff Resources	Conduct Assessment Identify and map proposed areas Code amendments
SP-18	identify means to effectively engage the multiple public and private sector entities with roles and responsibilities involving the provision and maintenance of transportation infrastructure and the delivery of transportation services in the region, in oftmate adaptation and mittigation injustives. Document current and evolving coordination efforts among these entities.	immediale (0-2 years)	State, Regional and Local Transportation Agencies	N/A	No		Documentation of afforts
8#-19	Focus transportation investments and service expansions on projects and strategies contributing to GHG emissions reductions and enhancing resilience to dimate change.	Short (0-5 years)	State, Regional, and Local Transportation Agencies, Metropolitan Planning Organizations	Existing federal, state and local transportation funding and competitive funding sources	Yes	Existing staff resources	Reporting of emissions and resitiency in regional and local transportation plans Policies, guidance documents including evaluation criteria for prioritizing projects that meet, local and regional long range plans.



Action #	RECOMMENDATION	PLANNING HORIZON	POTENTIAL PARTNERS	POTENTIAL FUNDING SOURCES	POLICY AND/OR LEGISLATION NEEDED	ESTIMATED RESOURCES REQUIRED	MILESTONES PROGRESS
SP-16a	Continue to enhance and implement regionally coordinated transportation plenning through the Regional Long Range Transportation Plan (RLRTP). Identify goals and objectives in the RLRTP which, as they are attained, reinforce the desired achievement of GHG emission reductions and enhanced resilience to climate change. Articulate the supportive role of these goals and objectives for emissions reductions and climate resiliency.	immediate (0-2 years)	Metropolitan Planning Organizations, State, Regional, and Local Transportation Agencies	N/A	No		Development of studies addressing effactive adaptation and mitigation strategies in transportation projects, planning and operations Documentation of linkages between economic, land use, housing, and transportation goels and objectives See milestones and performance measures listed for sub-elements of SP-19 Reporting of emissions and resiliency in the local and regional long range transportation plans
SP-196	Give higher investment priority to and advocate for state and federal transportation infrastructure investments, programs and services that will reduce GHG emissions and enhance resiliency and adaptability to climate change. Performance standards for climate and related metrics, such as reduced VMT and increased mode spit, should be incorporated in transportation plans and programs. Transportation plansing should include performance measures in major decision-making phases such as land use	immediale (0-2 years)	Metropolitan Planning Organizations, State, Regional, and Local Transportation Agencies,	Existing federal, state, and local transportation funding and competitive funding sources	Yes		Policies, guidance documents including availation criteria for prioritizing projects that meet local and regional long range plans



Action	RECOMMENDATION	PLANNING HORIZON	POTENTIAL PARTNERS	POTENTIAL FUNDING SOURCES	POLICY AND/OR LEGISLATION NEEDED	ESTIMATED RESOURCES REQUIRED	MILESTONES PROGRESS
	visioning, long-range transportation plans, conflor studies, programming, environmental review, and performance monitoring.						
SP-19c	Incorporate evaluation criteria and processas to prioritize projects that meet RLRTP goals and objectives, into local and regional planning and programming processes, with an initial emphasis on evaluation criteria that reduce VMT and increase use of transportation modes other than the personal vehicle. Projects that enhance economic vitality should also be given priority, such as projects and service expensions along transit-oriented corridors and those that improve connections to major airports and seaports.	immediate (0-2 years)	Metropolitan Planning Organizations, State, Regional, and Local Transportation Agencies,	Existing federal, state, and local funding and competitive funding sources	Yes		Number of TOD, Airport, Seaport, and traight related projects
SP-19d	Prioritize studies funded through existing programs and other sources addressing effective climate adaptation and mitigation strategies, particularly those addressing barriers to adaptation and assisting in integrating land use and transportation planning	Short (0-5 years)	State, Regional, and Local Agencies, Metropolitan Planning Organizations	Existing federal, state, and local funding and competitive funding sources, MPO Unified Planning Work Program funding	Yes		Number of studies addressing effective adaptation and mitigation strategies in transportation projects, planning and operations
SP-19e	improve coordination among economic development, land-userhousing, transportation and water resource planning activities. Review local and regional planning and decision maxing processes to ensure a complementary approach towards developing and maintaining a transportation network, including for purposes of reducing VMT and providing more transportation choices.	Short (0-5 years)	State, Regional, and Local Agencies, Metropolitan Pterning Organizations	N/A	Yes		Documentation of linkages between economic, land use, housing, and transportation goals and objectives
SP-20	Require that new development and redevelopment in areas with existing and planned multimodal corridors that connect urban and other centers in the region be planned and	(0-2 years)	State, Regional, and Local Agencies, Metropolitan Planning Organizations	NA	Yes		Research Best Practices and Tools, including the Walkability Workbook by the Livable Communities institute and EPA



Action	RECOMMENDATION	PLANNING HORIZON	POTENTIAL PARTNERS	POTENTIAL FUNDING SOURCES	POLICY AND/OR LEGISLATION NEEDED	ESTIMATED RESOURCES REQUIRED	MILESTONES PROGRESS
	designed to support walking, biking and transit use.						http://www.walkitvo.org/project/w alkebility-workbook/ Establish process to prioritize/integrate design standards
SP-21	Support effective planning and implementation of transit oriented developments (TOOs), from both a local and regional scale, in coordination with effective planning and delivery of transit services, particularly transit stations, to maximize ridership. a. Recognize that planning for TOO requires consideration of transit and land use issues at the system, corridor and station levels, as wall as evaluation of adequate infrastructure such as water and sewer mains. b. Develop policies to streamline approval processes involving TOOs. c. Ensure equitable distribution of the benefits of TOO and premium type transit services.	Short (0-5 years)	State, Regional, and Local Agencies, Regional Planning Councils, SEFTC, Metropolish Planning Organizations, Urban Land Institute, Public Private Partnerships	Existing local, state, and federal funding sources and competitive grants	Yes		Establish an interagency group (public/private) to evaluate TOD practices and processes Number of communities with policies/intilatives to streamline TOD
SP-22	Introduce a new activity-based regional travel demand forecast model to directly simulate individual trip making and mode choice behaviors. Simulations done using the model will allow for robust tests of the effectiveness of policy alternatives.	Immediale (0-2 years)	Regional Planning Councils, State, Regional, and Local Agencies, SEFTC, and Metropolitan Planning Organizations	N/A	Yes		Advocate the state enhance existing models to account for non-motorized trips. Model development by the State Local agencies implement use o model.
5P-23	Consider regional implementation of rapid transit zones to maintain tend use control around a station with multiple jurisdictions. Modify local tand use plans and ordinances to support compact development patterns, creating more walkable and affordable communities.	Short (0-5 years)	State, Regional and Local Agencies, Metropolitan Planning Organizations	N/A	Yes - local		Conduct research on strategies, such as those used in Miami- Dade County (rapid transit zoner and urban center planning) Increese in number of



Action	RECOMMENDATION	PLANNING HORIZON	POTENTIAL PARTNERS	POTENTIAL FUNDING SOURCES	POLICY AND/OR LEGISLATION NEEDED	ESTIMATED RESOURCES REQUIRED	MILESTONES PROGRESS
	Identity potential future land use map and other comprehensive plan changes at the local level. Also address the subject in regional level plans. Adopt form-based codes that have physical form, design of buildings and the public realm, and an emphasis on mixed and evolving land uses as organizing principles. Consider regional implementation of rapid transit zones or other such designations to maintain land use control around transit stations, including ones with multiple surisdictions.						transportation hubs designed to encourage wetking, bliking, and transit use (places like bus terminals, Metroral stations, park and ride facilities, etc.)
SP-24	Consider the adoption of green neighborhood certification programs, such as LEED ND (Neighborhood Development) to guide decision making and development and to provide an incentive for better location, design, and construction of new residential, commercial, and mixed-use developments with the goal of increasing transportation choices while reducing household transportation costs. Incorporate sustainable building and neighborhood ratings or national model green building codes, including but not limited to those defined in Section 255 253(7). Florida Statutes, into municipal codes region-wide.	Short (0-5 years)	Filoride State Building Cede Board, Local Boards of Rules and Appeals, Building and Zoning Code Agencies, USGBC State, Regional and Local Agencies, Metropolitan Planning Organizations, US Green Building Council, Builders Associations and Private Devalopers	US DOE, US EPA Existing local, stale, and federal funding sources and competitive grants, including US HUD Sustainable Communities funding	Yes - local	Existing agency resources	Adoption/integration of standards as part of local planning documents and guidelines Identification of codes for integrations Identification of appropriate whicle for local integration. Develop and implement process for adoption. Number of communities adopting green neighborhood certification of codes for integrations. Identification of codes for integrations Identification of appropriate vehicle for local integration. Develop and implement process for adoption.



Action	RECOMMENDATION	PLANNING HORIZON	POTENTIAL PARTNERS	POTENTIAL FUNDING SOURCES	POLICY AND/OR LEGISLATION NEEDED	ESTIMATED RESOURCES REQUIRED	MILESTONES PROGRESS
SP-25	Adopt or create a green rating system for roads to reduce emissions from construction, maintenance, and agency operations through practices such as using recycled materials, purchasing materials found or manufactured substantity in the region, and requiring construction contractors to implement emissions reductions practices such as using afternative fueled vehicles and clean diesel practices.	Short (0-5 years)	State, Regional and Local Agencies and Planning Authorities, Purchasing Departments, Sustainability Offices, Florida Gold Coast Clean Cises Coalition, EPA Southeast Diesel Collaborative	Possibly acquire funding through a competitive funding grant or Unified Planning Work Program to develop program/criteria Existing local, state, and federal funding sources and competitive grants, MPO Unified Planning Work Program, DOE Clean Cities, and EPA Diesel Emissions Reduction Act funding	Yes	fixisting staff resources	Development of a green rating system Number of communities with a green rating system
SP-26	Improve movement and safety for non- motorized modes through the adoption and implementation of best practice models including Complete Streets. a. Develop policy, ordinances, guidelines, models and projects to accelerate implementation. b. identify partners and resources to support training and the research into new techniques for transportation design and other professionals.	Short (0-5 years)	State. Regional and Local Agencies. Metropolitan Planning Ovgenizations, Regional Planning Councils, Builders Associations and Private Developers	N/A	Yes – local		Develop and implement Complete Street Policies/Ordinances Increase in number of sidewal and bicycle facilities in communities Reduction in number of non- motorized accidents



Action	RECOMMENDATION	PLANNING HORIZON	POTENTIAL PARTNERS	POTENTIAL FUNDING SOURCES	POLICY AND/OR LEGISLATION NEEDED	ESTIMATED RESOURCES REQUIRED	MILESTONES PROGRESS
							Number of communities with Complete Street Palicies/Ordinances
SP-27	Complete, expand and connect networks of bloycle and pedestrian facilities, including supporting access to transit. a. Prioritize implementation of planned bicycle and pedestrian networks. Improve overall coordination of local and regional agency planning and implementation efforts. Evaluate whether these facilities are connected regionally and on a local scale to major employment, education, and recreation centers. b. Implement a roadway design project checklist that includes measures of pedestrian, bicycle, and transit (e.g. bus bay) accommodation. c. Work regionally to improve safety for pedestrians and bicyclists d Consider regional adoption of Transit, Pedestrian, and Biking programs that aim to improve access to transit. e. Develop policies to increase designated bike parking facilities at office and retail developments.	Short (0-5 years)	State, Regional and Local Transportation Agencies, Metropolitan Planning Organizations, Water Management Districts Bicycling and Pedestrian Groups	Studies: Unified Planning Work Programs and competitive grants implementation: Existing transportation infrastructure funding sources	Yes - local	Existing staff resources	Results of connectivity evaluation Development of roadway design project checklist Increase in bike programs adopted by transit agencies in the region Increase in bike parking policies and ordinances Evaluate connectivity to determine complementary projects and arress to improve regional connectivity Local agencies prioritize projects with regional benefits Number of communities with roadway design project checklists Increase in bike programs adopted by agencies in the region Increase in bike parking policies and ordinances
SP-28	Agancies across the region continue to implement strategies aimed at maximizing the	(0-2 years)	State, Regional Local and Transportation	N/A	No	Existing staff resources	Strategy summaries and estimated benefits analysis.



Action #	RECOMMENDATION	PLANNING HORIZON	POTENTIAL PARTNERS	POTENTIAL FUNDING SOURCES	POLICY AND/OR LEGISLATION NEEDED	ESTIMATED RESOURCES REQUIRED	MILESTONES PROGRESS
	efficiency of the existing transportation network. Many of these strategies also result in GHG emissions reductions. There is a need for a toalbox of successful strategies that can be duplicated across the region. Agencies should make an effort to collect information that will allow for evaluation of the effectiveness of a strategy in reducing GHG emissions. Information collected by implementing agencies should include emissions reductions, fuel reductions, VMT impacts, or other performance measures as appropriate. Information collected should also include steps for implementation, costs, and lessons learned. Among the strategies to consider are use of roundabouts, real time operation of the traffic signal system, traffic signal prioritization and queue jumps for transit, interstate ramp metering, and employment of a vidual freight network (freight network managed in real time using intelligent transportation systems).		Agencies, Metropelitan Planning Organizations				including emissions reductions Number of communities with performance measures and evaluations for transportation projects to ensure net GHG emissions reductions (including performance measures such as VMT, VHT, etc.)
SP-29	Increase transit ridership by providing premium transit service on targeted regional corridors. Examples of successful routes include the I-95 Express bus service and "The Flyer" route from Miami International Airport to Miami Beach. The goal of these routes is to bring people who might otherwise drive to work (known as "choice riders") from residential areas to regional centers of employment. Agencies should review levels of service policies and service standards and modify as necessary to prioritize increasing services along corridors with dense land use. Improve quality of service by continuing to monitor and address safety and performance.	Short (0-5 years)	State, Regional, and Local Transportation Agencies and Metropolitan Planning Organizations	Studies: Unified Planning Work Programs and competitive grants implementation: Existing transportation infrastructure funding sources	Yes	Funding needed for studies and implementation	Development of targeted router Prioritize routes in planning processes Réview polices regarding network level of service standards for roadways and modify as necessary to prioritize increasing services along corridors with dense land uses



Action	RECOMMENDATION	PLANNING HORIZON	POTENTIAL PARTNERS	POTENTIAL FUNDING SOURCES	POLICY AND/OR LEGISLATION NEEDED	ESTIMATED RESOURCES REQUIRED	MILESTONES PROGRESS
SP-30	increase the amenities and infrastructure available to transit riders, such as shade, shelters, klosks utilizing solar power when feasible, and route and real time boarding information.	Immediate (0-2 years)	Local Transportation Agencies State, Regional and Local Agencies	Existing transportation infrastructure funding sources Existing local, state, and regional funding and competitive funding sources	No	Existing staff resources	increase in transit facilities and amenifies Estimate GHG emissions reductions by tracking ridership following new facilities and/or amenities
SP-31	Provide seamless transitions to increase the use of low carbon modes for the movement of people and freight in the region. e. Improve connections among Tri-Rail and county transit service, municipal trolley and community shuttle bus services which may include re-alignment of routes. District circulators, such as the Metro Mover in downtown Miami which connects to Metro Rail provide the last lag of a commute for transit riders and should have high frequency and ease of transfer. b. Implement seamless regional transit fare and transfer media (traditional or virtual) scross transit services in the region white improving walking and hiking access to transit. c. Develop planning strategies to address planning for the "First and Last Mile" of transit trips, which act as barriers for commuters who could potentially take transit but whose starting point or final destination cannot be conveniently accessed from the nearest transit stopistation due to distance, terrain (street patterns), or real or perceived safety issues	Short (0-5 years)	State, Regional and Local Agencies. Metropolitish Planning Organizations Airport and Seaports. FHWA, EPA Smartway Transport. EPA Southeast Diesel Collaborative, and private shipping industry partners	Existing transportetion funding sources and possibly competitive funding programs	Yes	Existing staff resources	Alignment of regional, local and municipal routes Adoption of transferable fare media and evaluation of rates Study access conditions for transit stations Development and adoption of First and Last Mile of Transit Strategies Virtual Freight Network Software and implementation Climate adaptation and mitigation addressed in Seapon. Airport. and Freight Master Plans Develop Freight Project Performance Measurement Evaluation Criteria



Action	RECOMMENDATION	PLANNING HORIZON	POTENTIAL PARTNERS	POTENTIAL FUNDING SOURCES	POLICY AND/OR LEGISLATION NEEDED	ESTIMATED RESOURCES REQUIRED	MILESTONES PROGRESS
	(traffic, crime). d. Partner to implement a Virtual Freight Network as part of the region's comprehensive intelligent Transportation System/ Transportation System Management and Operations Programs. Establish a software application to provide fload matching" for shippers and truckers to alleviate "deadheading" of empty trucks traveling back to destination. e. Incorporate climate adaptation strategies and GHG emissions inventories into Seaport and Aleport Mester Plans and Regional Freight Plans. Plans should address the critical last mile to and from major seaports and alreports in part by providing comprehensive plan land use designations, policies, and standards that protect that function of readway segments connecting seaports and eirports (hubs) to corridors, such as interstates. f. Establish performance measures including VMT reduction and emissions reductions monitoring for freight projects such as ship to rall projects which remove drayage truck operations g. Support clustering of distribution facilities to promote intermodal centers and economic development.						Development of a Freight Distribution Center Plan Evaluate, prioritize, and development is aligned regional, local and municipal routes. Adoption of transferable fare media and evaluation of rates and evaluation of rates. Study access conditions for transit stations. Number of communities adopting First and Last Mile of Transit Strategies, such as bid on trains, car sharing program and improving the safe non-motorized travel from transit to destination. Explore partnerships for implementation of Virtual Firsts Network Software and Implementation Decrease in empty truck trips integrating Climate adaptation and mitigation addressed in Seaport, Airport, and Freight Mester Plans Develop Freight Project Parformance Messurement



Action	RECOMMENDATION	PLANNING HORIZON	POTENTIAL PARTNERS	POTENTIAL FUNDING SOURCES	POLICY AND/OR LEGISLATION NEEDED	ESTIMATED RESOURCES REQUIRED	MILESTONES PROGRESS
							Evaluation Criteria Integrate consideration of greenhouse gas emissions in the developing clustering of freight distribution Centers
SP-32	Use and expand Transportation Demand Management (TDM) strategies, which reduce peak hour and single-occupant vehicle travet. a. Vanpoel and Carpoel Programs - Work with MPOs, South Florida Commuter Services and South Florida Vanpoel to identify and pursue opportunities to more fully utilize and expand these programs. b. Car and Bike Sharing Programs - Work with companies providing these services and atrategic partners (universities, municipalities, large employers, etc.) to establish zip car, bike sharing and personal vehicle sharing programs. c. Employee Benefits - Encourage sharing of information on and use of employee benefits that support use of walking, biking and transit modes for work commutes (e.g., pre-tax benefits and Emergency Ride Home program). d. Commute Trip Reduction Programs - Local governments should promote participation in programs such as the EPA Commuter Choice Program and explore the adoption of commute trip reduction ordinances.	immediale (0-2 years)	Metropolitan Planning Organizations. State, Regional, and Local Transportation Agencies, South Florida Regional Planning Council South Florida Commuter Services, BOMA, public private partnerships including large base employers	Existing local, state, and regional funding and competitive funding sources Public private partnerships	Yes (d.)	Existing staff resources	Research local options, resources and partners Identify incentives and conveniences for commuter and employer-based program participation Begin or expand implementing programs Increase in carpool and vanpool registrations Increase in car and bike sharing programs Commute Reduction Ordinances
SP-33	Coordinate initiatives with those of the seven- county Southeast Florida Prosperity Plan, known as Seven50, to maximize the apportunities presented as Seven50 is	Short (0-5 years)	Southeast Florida Regional Climate Compact and Southeast Florida Regional Partnership	HUD Sustainable Communities initiative Planning Grant	No	Existing Staff Resources, Institute for Sustainable Communities	Seven50 Summits Convening of workgroups Achieve expended regionar



Action	RECOMMENDATION	PLANNING HORIZON	POTENTIAL PARTNERS	POTENTIAL FUNDING SOURCES	POLICY AND/OR LEGISLATION NEEDED	ESTIMATED RESOURCES REQUIRED	MILESTONES PROGRESS
	developed (e.g., sharing data and analysis; participating in alternative future scenario planning, engaging a myried of public, private and civic partners) and actively engage in Seven50 implementation efforts, designed to address the following Uvability Principles: Provide more transportation choices Promote equitable, afforcable housing Enhance economic competitiveness Support existing communities Coordinate policies and leverage investment Value communities and neighborhoods Enhance community resiliency to the impacts of Climate Change			and seek additional funding for implementation dollars			support for the Action Plan Completion of grant milestones ton include Climate Resilience Elament Achievement of milestones in the Work Plan
WS-1	Develop local and, where appropriate, regional inventorios of existing potable water supply delivery and collection systems, vulnerable wellfields, wastewater collection and/or treatment infrastructure, septic tanks/drainfields, and stormwater drainage and breatment facilities; assess the potential impact from climate change of each component, and develop different olimate change scenarios and adaptation strategies for high-risk utilities and/or infrastructure which may require replacement, reinforcement, or relocation to ensure the long term viability of the system (e.g., modified site, depth, elevation, materials, or connection requirements).	Short (0-5 years)	SFWMD, County and Municipal Planning Authorities, Utilities, Drainage Districts	NOAA, FEMA, US EPA, USGS. FDEP, FDEO, SFWMD, AWWA,	Federat and state legislation provising funding for adaptation planning, review of climete adaptation potential and need in funding decisions.	Funds for water management and water supply intrastructure	Create and map an infrastructure inventory Develop and apply saltwater and hydrologic models identify and assess vulnerable infrastructure Prepare an infrastructure specific acaptation plan
WS-2	Develop a regional saltwater intrusion baseline and utilize saltwater intrusion models to identify	Short	SFWMD, County Agencies,	NGAA, USGS	No	Staff time and/or consultant	Creation of updated sallwater fine, and vulnerability analysis of



Action	RECOMMENDATION	PLANNING HORIZON	POTENTIAL PARTNERS	POTENTIAL FUNDING SOURCES	POLICY AND/OR LEGISLATION NEEDED	ESTIMATED RESOURCES REQUIRED	MILESTONES PROGRESS
	welffields and underground infrastructure at risk of contamination/infiltration by saltwater with increases in sea level.	(0-5 years)	Drainage/Water Control Districts, Water Utilities	TV-105-F-0		services	vulnerable surface and surface infrastructure.
WS-3	Utilize existing and refined inundation maps and stormwater management models to identify areas and infrastructure at increased risk of flouding and float inundation with increases in sea level, to be used as a basis for identifying and prioritizing adaptation needs and strategies.	Short (0-5 years)	NĈAA, USGS. Academic Institutions	NOAA, USGS	Na	Several tools already under development, new tools and tool refinements could range from \$100k's to more than \$1 M.	Creation of models, identification and prioritization of adaptation needs, creation and adoption of adaptation plan and funding strategy, identification of additional needs [e.g., monitoring stations, data collection, infrastructure improvements and priorities)
WS-4	Evaluate the impacts of rising sea and groundwater lavels on soil storage, infiltration rates and inflow to stormwater and wastewater collection and conveyance systems; consider longer-term influences on water quality; and develop strategies for implementing rectained water and stormwater reuse projects that account for current and future conditions.	Short (0-5 years)	County and municipal authorities, Utilities, FDEP, SFWMD, USGS, NCAA, EPA	USGS, NOAA, US EPA, SFWMD	No	Funds for hydrologic modeling, reuse studies and planning efforts, and update of stormwater master plans to consider climate change and sea level rise.	Develop and apply appropriate hydrologic models. Develop and/or update reuse, water and wastewater master plans to incorporate. Develop and/or apply appropriate water quality models to evaluate predicted influences of long-term urban discharges on receiving waters and downstream ecosystems. Identify and provides recommended projects.
W\$-5	Develop and apply appropriate hydrologic and hydraulic models to further evaluate the efficacy of existing water management systems and flood controlldrainage infrastructure under variable climate conditions. Quantify the capacity and interconnectivity of the surface water control network and develop feasible adaptation strategies.	Short (0-5 years)	Counties, SFWMD, Drainage/Water Cowtrol Districts	FEMA, USGS, NCAA	Na	Some projects already under development. Additional funds will improve assessments through more accurate representation of executing whitelnuckure and refined grid.	Model development and report of findings with recommendations



Action	RECOMMENDATION	PLANNING HORIZON	POTENTIAL PARTNERS	POTENTIAL FUNDING SOURCES	POLICY AND/OR LEGISLATION NEEDED	ESTIMATED RESOURCES REQUIRED	MILESTONES PROGRESS
WS-6	Coordinate with the South Florida Water Management District, Drainage/Water Control Districts, and utilities/public works officials to identify flood control and stormwater management infrastructure stready operating below the design capacity. Further examine water control structures to ensure that they can provide for inland or upstream migration of riparian species as freshwater habituts become more saline.	Short (0-5 years)	SFWMD, Water Managers, Drainage/Water Control Districts, County and Municipal Agencies	FEMA, NOAA	No	Existing agency resources. Field assessments and engineering reports	Completion of assessment report and presentation of findings. Prioritization of infrastructure for retrofit.
W9-7	Develop Integrated Water Management Plans that present a joint assessment and planning strategy involving local water utilities, wastewater service providers, water managers, and partners to the Southeast Florida Regional Climate Change Compact, for coordinated consideration of stormwater use and disposal, traditional and alternative water supplies, wastewater disposal and reuse, and water conservation measures for use by local leadership to guide planning decisions as well as amendments to applicable codes and regulations.	Short (0-5 years)	County and Municipal Agencies, Utilities Managers, SPWMO , Transportation Agencies	Traditional water, wastewater, transportation, and infrastructure funding sources.	Agency Policy	Funds for development of appropriate mode's and plan development	Policy changes Changes in plan review process and criteria. Require integration of water reuse and conservation as part of all (rejdevalopment and water management, projects. Coordinate regionally to develop and apply advanced hydrologic models to assess combined effects of climate influences on water management, water supply and wastewater systems. Identify operational and level of service issues. Propose and test mitigation and adaptation strategies, printitize recommendations Complete regional master plan(s) that reflect coordinated water resources planning and



Action	RECOMMENDATION	PLANNING HORIZON	POTENTIAL PARTNERS	POTENTIAL FUNDING SOURCES	POLICY AND/OR LEGISLATION NEEDED	ESTIMATED RESOURCES REQUIRED	MILESTONES PROGRESS
							climate change considerations across public works, transportation, water management, water supply and wastewater entities and projects. Implement priority strategies.
W5-8	Develop and test water management and drainage system adaptation improvements needed to maintain existing levels of service relating to drainage, flood control, and water supply, and use cost-benefit analyses to prioritize potential improvements.	Short (0-5 years)	Councy, SFWMD, Dramage/Water Control Districts, County and Municipal Agencies	FEMA, LISGS, NOAA	No	Funds for decision tool.	Presentation of cost-benefit analyses Listing of recommended improvements Development and use of communication tools in presenting findings
WS-9	Incorporate and prioritize preferred climate adaptation improvement projects in capital improvement plans and pursue funding.	Short (0-5 years)	County and Municipal Agencies, Utilities Oirectors	infrastructure Bank, Transportation Funds, NOAA, FEMA	Adaptation funding needed at state and federal levels	\$100s of Millions for capital projects	Adopted Capital Program and Budget that detail climate adaptation projects. Amendments to State and Federal Law providing for climate adaptation funding Advancement of priority projects.
W5-10	Encourage, foster, and support investigative work and scientific research that improves the uncerstanding of local and regional climate change impacts specific to south Florida including. Improved down-scaling of global dimete models for representation of precipitation at the regional/local scales. Identification and targeting of gaps in monitoring to improve quantification of the hydrologic system and its response to	Short (0-5 years)	NOAA, USGS, SFWMD, County and Municipal Agencies, Usity Directors, Drainage/Water Control Districts	USGS, NOAA. FEMA, NASA	No	Additional funds will improve assessments through more accurate representation of existing intrastructure and refined gnd	Enhancement of regional focal monitoring New and/or renewed support for tocal/regional research initiatives. Development of decision support tools and communication of results using appropriate



Action (RECOMMENDATION	PLANNING HORIZON	POTENTIAL PARTNERS	POTENTIAL FUNDING SOURCES	POLICY AND/OR LEGISLATION NEEDED	ESTIMATED RESOURCES REQUIRED	MILESTONES PROGRESS
	climate change, such as evapotranspiration, groundwater levels, and precipitation, and local sea level; Davelopment of risk-based decision support tools and processes for application in analysis of infrastructure design, water resource management, natural systems management, and hazard mitigation alternatives. Tools should provide for consideration of potential economic costs of comparative planning scenarios, management decisions, and infrastructure investments and the evaluation of potential tradeoffs.						visua(zalion fool).
WS-11	Undertake efforts to fill idertified data gaps through local program efforts, agency collaborations, and advocacy for additional state/federal resources, as needed.	Short {0-5 years}	SFWMD. County and Municipal Agencies, Drainage/Water Control Districts. Natural Resources Agencies	FEMA, USGS, NOAA, FDEP	No	Additional funds will improve assessments through more accurate representation of existing infrastructure and refined grid	Entrancement of local/regional monitoring efforts, stations, intrastructure, and networks.
WS-12	Foster the development and exchange of new information, methods and technical capabilities to address key questions of concern related to climate variability and sea level rise to support management decisions. - Assess impacts of observed and predicted climate variability and sea level rise on the frequency, duration, and intensity of flooding as a result of extreme tidal excursions, storm surge, and 100-year storm events, and where impacts are likely	Short (0-5 years)	SFWMD, County and Municipal Agencies, Drainsge/Water Control Districts. Academic Institutions	FEMA, USGS, NOAA	No	Funds may be needed to undertake/impro ve assessments, including advanced modeling, depending on the community	Development and application of improved hydrologic models with integration of sea level rise and other climate variables. Report and present findings. Coordinate regional climate/water workshops or



Action #	RECOMMENDATION	PLANNING HORIZON	POTENTIAL PARTNERS	POTENTIAL FUNDING SOURCES	POLICY AND/OR LEGISLATION NEEDED	ESTIMATED RESOURCES REQUIRED	MILESTONES PROGRESS
	to be greatest. Examine the effects of climate change on water availability and groundwater witnerability due to sea level rise, and predicted changes in precipitation and evapotranspiration patterns and rates. Establish a venue for a periodic exchange of ideas between resource managers, policy makers, and researchers.					through more accurate representation of existing infrastructure and refined grid.	conferences.
WS -13	Develop agency capabilities to provide rapid deployment of resources in immediate response to intense precipitation and storm events through use of Next RAD technology.	Short (0-5 years)	SEWMD, County and Municipal Agencies, DrainageWater Control Districts.	FEMA, USGS, NOAA, FDEM	No	Additional funds will improve assessments through more accurate representation of existing infrastructure and refined grid.	Model development and report of findings with recommendations.
WS-14	Cultivate partnerships with federal and state agencies, and professional associations with expertise in integrated water resource planning (such as the U.S. Army Corps of Engineers Institute for Water Resources, the United States Geological Survey, and Water Foundations) as yources of important research, reports and information regarding climate change, and efforts being undertaken in other communities.	Short (0-5 years)	SFWMD. Compact, USACE, USGS, Water Foundations	None required	No	None	Joint projects and collaborations with agencies and institutions.
W5-15	Monitor changes in rainfal patterns, temperature means and extremes and SLR through coordination with NCAA, and other key organizations/partners, to better predict future wet-season and dry-season rainfall. Monitor emerging science in order to assess the adequacy of regional climate models. Choose	Short (0-5 years)	Counties, USDA, NOAA, ENP Natural Resource Agencies	USDA, NCAA, USGS, ENP	No	Possibly additional monitoring sites and/or data enalysts	Establishment of Plan Regular reporting of data



Action	RECOMMENDATION	PLANNING HORIZON	POTENTIAL PARTNERS	POTENTIAL FUNDING SOURCES	POLICY AND/OR LEGISLATION NEEDED	ESTIMATED RESOURCES REQUIRED	MILESTONES PROGRESS
	an annual conference or other venue at which such trends can be reviewed at regular intervals.						
WS-16	Manage water storage in the region's publicly- owned uplands and wetlands and in other land uses competible with water storage, including wetland restoration, certain agricultural operations and certain renewable energy production facilities. This will further serve to protect high quality drinking water supply, increase aquifer recharge, and as a means for managing saltwater intrusion.	Short (0-5 years)	SFWMD, FDEP, Countes, NRCA, USDA, Municipalities USMies	N/A	Nα	Acquisition of undeveloped land	Establish coordination effort Identify publically owned lands in study area. Assess current and potential Uses. Quantify potential benefits Prioritize proposed projects and
WS-17	Support complete implementation and funding for the Comprehensive Everglades Restoration Plan (CERP) and its updated versions as fundamental to Everglades restoration, to include increased treshwater flows to the Everglades system, thereby improving water quality, maximizing regional treshwater storage and aquifer recharge, and providing potential to abote satiswater intrusion, which will become increasingly important under variable dimate conditions and in the face of sea level rise.	Immediate (0-2 years)	County Commissions, SPWMD , USACE	N/A	Congressional Action with WRDA bills for project authorization and allocation of funds	CERP is a \$12 Billion effort, advocacy can take many forms involving elected leaders and agency staff.	Funding and Advancement of 2" Generation CERP Projects and the Central Everglades Planning Project. Authorization and advancement of the Broward Water Preserve Area
WS-18	Combine existing and develop new land acquisition priorities in a regional setting to protect high quality drinking water supply.	Immediate (0-2 years)	SFWMD, Counties, Municipalities, Utilities,	NA	No	Existing staff resources	Development and implementation of Plan Detail of acquisition priorities Acreage acquired
ATURAL	SYSTEMS (NS)					and the same	MACHEN PARTY
NS-1	Develop a vital signs status and trends monitoring program for biological communities. Key parameters may include rate of sea-level	(0-2 years)	WWS USGS FDEP, Ports, Utilities	USEPA, NGAA; FDEP, SPWMD; ACADEMIC	No	interagency staffing To expand the	Enhance existing investments by evaluating data sets against For example, small scale coastal



Action	RECOMMENDATION	PLANNING HORIZON	POTENTIAL PARTNERS	POTENTIAL FUNDING SOURCES	POLICY AND/OR LEGISLATION NEEDED	ESTIMATED RESOURCES REQUIRED	MILESTONES PROGRESS
	rise, saltwater intrusion boundary and monitoring wells; landscape-level vegetation patierns; percent coral cover and condition in offshore reef zones; water temperature and pH in areas; and occurrence and range of invasive exotic plants and animal species.		Local Utilities	PARTNERS, Ports, Utilities		program, multi- perameter instruments and personnel would be required.	monitoring program water column near bottom for pH and temperature. Small scale monitoring of groundwater monitoring wate for satiwater intrusion indicator parameters: pH, temperature and chlorides.
NS-2	Promote collaborative faderal, state and local government conservation land acquisition programs. Explore fee simple and less-then-fee approaches which reflect regional acquisition priorities and result in conserving a diversity of natural areas including too spots of biological diversity, protecting open space and buffer areas to create or maintain resilience and adaptive capacity of existing natural areas to transition inland/upslope.	Short (0-5 years)	Natural Resource Agencies	OOI, USEPA, possible State funding? Voter referencium; Short-term sales tax; FCT; Farm Bill	Yes: Revise Form Bill to allow fee and less than fee acquisition by local governments	Agency staffing	Development of acquisition strategy, where needed.
NS-3	Support regionar fire management coordination efforts emphasizing frequent, low intensity fire regimes in welland and pine forest systems to maximize habital quality, resilience to change and carbon neutrality while preventing hazardous fuel load build up that leads to major carbon releases.	Short (0-5 years)	Natural Resource Agencies	DEP: SFWMD; Local Governments	Revise local development codes to encourage fire- wise communities and building slandards adjacent to urban natural areas	Agency staffing	Annual burn reports from participating agencies, where appropriate and needed.
NS-4	Quantify monetary values of hazard mitigation and adaptation provided by natural systems using Ecosystem Services Valuation or comparable model. Create a sustainable funding mechanism for their protection and management.	Short (0-5 years)	Natural Resource Agencies Economic development agencies	USEPA; USFWS	No	Agency staffing	Local government-prepared is of areas to be quantified



Action 4	RECOMMENDATION	PLANNING HORIZON	POTENTIAL PARTNERS	POTENTIAL FUNDING SOURCES	POLICY AND/OR LEGISLATION NEEDED	ESTIMATED HESOURCES HEQUIRED	MILESTONES PROGRESS
NS-5	Maintain or restore multiple areas of habitat and large-scale connectivity to facilitate native species population stability and habitat shifts resulting from climate change.	Immediate (0-2 years)	Natural Resource Agencies Parks and Recreation Agencies	USFWS, FPWCC	No	Agency slaffing	Map of existing habitat types followed by a plan showing proposed connective corridors linking habitat types
N5-6	Coordinate and implement regional invasive exotic species prevention and control efforts to minimize the diversity and abundance of habitat-homogenizing exotic plants and animats by amphasizing prevention of new invasions and early detection/rapid response to nascent invasions.	immediate (0-2 years)	Natural Resource Agencies IFAS, USDA Parks and Recreation Agencies	USDA, FFWCC	No	Agency scaffing	Create interagency Yasit Force
NS-7	Coordinate "living shorelines" objectives at regional scale to foster use of natural infrastructure (e.g. corsi reals, native vegetation and mangrove wattands) instead of or in addition to grey infrastructure (e.g. bulkheads).	Short (0-5 years)	Natural Resource Agencies, UF/IFAS Cooperative Extension Services	DEP, Local Governments, Riparlen land owners	Yes, General Permits and assurances that riparian over water views will be protected to the greatest extens practicable	Agency staffing	Develop documentation on recommended BMPs Limited opportunities in Broward County
NS-6	Leverage existing work of the Florida Reef Resilience Program's 'Climate Change Action Plan for Florida's Coral Reef System 2010- 2015' for protection of marine habitat.	Immediate (0-2 years)	FDEP, NOAA, SEFCRI, MARES, Counties, Municipalities, Ports, Fisheries, Recreational interests	NOAA, FOEP	Resolution to create interagency coastal ocean task force	Staff from multiple agencies	Creation of Regional Interagency Coastal Oceans Task Force; Preparation of Report detailing recommendations; Implementation of recommendations
NS-9	Engage and cooperate with marine resource agencies to maintain coral reef (e.g., selective	Short (0-5 years)	Natural Resource	DOI, NOAA (NMF5),	No		



Action	RECOMMENDATION	PLANNING HORIZON	POTENTIAL PARTNERS	POTENTIAL FUNDING SOURCES	PÓLICY AND/OR LEGISLATION NEEDED	ESTIMATED RESOURCES REQUIRED	MILESTONES PROGRESS
	breeding) and mangrove ecotones as estuarine habitat and natural barriers to storm surge that also maintain coastal biodiversity.		Agencies USACOE	USACOE			
NS-10	Advocate for federal and state funding for applied monitoring and crimate related science: • identify economic and physical linkages between marine systems (e.g. reefs and mangroves) and hazard risk/damage claim reduction • monitor coastal and freshwater marsh vegetation tolerance to changing salinity, depth and other climate variables • improve data on estuarine bathymetry and use appropriate models to help identify habitats at risk • develop refined crimate projections, hydrologic and ecological models to aid in planning	Short (0-5 years)	Natural Resource Agencies	NA	Yes: Hazard mitigation should be a scoring factor in competitive grant award processes	Agency staffing	Annual status reports
NS-11	Support regulatory requirements that provide for ecologically beneficial uses of clean, dredged materials.	Immediate (0-2 years)	Natural Resource Agencies USACDE	NA	Yes, revisions to DEP and Army Corps regulatory requirements	L Agency staffing	Model ordinance/legislation Federal participation in inlet Management plans Draft rule language
NS-12	Develop long-term turtle-nesting beach preservation and management strategies to reduce nest vulnerability and mortality.	(0-2 years)	Natural Resource Agencies	FFWCC	Yes; enhanced protection of lands potentially suitable for future nasting	Local sgency staffing	Proteinary identification of at risk nesting areas and areas which may serve as future nes sites include concepts in upcoming beach nounshiment plans



Action	RECOMMENDATION	PLANNING HORIZON	POTENTIAL PARTNERS	POTENTIAL FUNDING SOURCES	POLICY AND/DR LEGISLATION NEEDED	ESTIMATED RESOURCES REQUIRED	MILESTONES PROGRESS
NS-13	Compile species information for rare plant species in threatened natural communities and develop adaptation plans that include, at a minimum, seed bank repository collection and assisted propagation.	Short (0-5 years)	Natural Resource Agencies	USFWS; IFAS	No	Agency Staffing	Initial list of species in peril
NS-14	Meintainfrestore urban tree canopy.	Short (0-5 years)	Municipal Commissions, City Green Teams	USFWS	Yes; enhance building codes to maintain tree canopy	Agency staffing	Assessment of existing codes and ordinances
AGRICUL	TURE (AG)						
AG 1	Promote policies which preserve the economic visbility of agriculture as the industry adapts in the face of climate change.	Short (0-5 years)	UF/IFAS, FDACS, Farm Bureau, Ag Advisory Boards	N/A	Yes	Existing staff resources	Identification of policies Approval of policies
AG 2	Develop and seek regional, state, and usumly- based funding for willing buyer/willing setter Agriculture Purchase of Development Rights Program to maintain agricultural land for its ability to lessen climate change impacts and provide for national food security.	Short (0-5 years)	UF/IFAS, FDACS, Farm Bureau, Ag Advisory Boarda,	FDACS	Yes	Existing staff resources	Identification of funding Purchase of development rights
AG 3	Support academic research in the agriculture sector on best management practices for crops presently grown or new crops which may be grown as climate conditions change in southeast Florida.	Short (0 = 5 years)	UF/IFAS, Farm Bureau, Ag Advisory Boards	Academia	No	Research dollars	Initiation of research implementation of successful measures
AG 4	Provide incentives to growers/fund owner to manage agricultural lands to lessen impacts of climate change regionally, and provide environmental benefits which may include, but not be limited to: open space, water equifer recharge and storage, carbon sequestration, wind farms, biofuels, and wildlife habitat.	Short (0–5 years)	UF/IFAS, FDACS, Farm Bureau, Ag Advisory Boards, Natural Resource Agencies	FDACS, Developers	Yes	Existing staff resources	Determination of incentives implementation of incentives
AG-5	Ensure availability of water supply, at reasonable cost, to meet the diversity of needs across southeast Florida to include agricultural	Short (0-5 years)	UF/IFAS, Farm Bureau, Ag Advisory Boerds, SFWMD, Local Water Districts	ne/A	Yes	Existing staff resources	Determination of water supply needs Provision of water at



Action	RECOMMENDATION	PLANNING HORIZÓN	POTENTIAL PARTNERS	POTENTIAL FUNDING SOURCES	POLICY AND/OR LEGISLATION NEEDED	ESTIMATED RESOURCES REQUIRED	MILESTONES PROGRESS
	imgation needs and crop freeze protection.						reasonable costs
AQ 6	identify and reduce obstacles for permitting agricultural practices (including growing and selling produce) in urban areas, in order to encourage urban ferming and reduce GHG smissions related to the transport of farm produce.	Short (0-5 years)	UF/IFA5, Farm Sureau, Ag Advisory Boards, Code and Zaning, Commissions	N/A	Yes	Existing staff resources	Identification of obstacles implementation of revised codes to permit use
ENERGY	& FUEL (EF)						
EF-1	Undertake regional efforts to advance energy efficiencies, energy conservation and the deployment of alternative and/or renewable energy technologies in existing and proposed developments through local ordinance, incentives, education, and energy efficiency financing strategies.	immediale (0-2 years)	Regional Planning Agendes, Countes, Municipalities, UF/IFAS Cooperative Services Extension	US DOE, US EPA, US HUD, Public-Private Partnerships	Yes	Staff as wells as funds for marketing, planning, and potentially intrastructure.	Code amendments Legislative package Productors of Regional plans: Funds solicitations and awards: Coordinated and prominent outreach efforts
5F-2	Work toward the establishment of a regional framework to deliver Energy Efficiency and Renewable Energy finance options, in addition to other local government initiatives and partnerships, to achieve regional GHG emissions reduction, the use of alternative and ranewable energy technologies, in furtherance of green sector economic development.	Immediate (0-2 years)	Counties, Municipalities. Economic Development Agencies	US DOE, US EPA, US HUD, Public-Private Partnerships	Yes	Staff coordination, any finance program efforts are not expected to rely upon local government funding.	Advance RLI soliciting energy efficiency and finance services for a regional program; Approve agreement for said services; Launch program
EF-3	Set a recurring five—year repional goal to increase renewable energy capacity and conservation — which includes the co-benefits of economic development and job creation — through revising building and zoning codes and architectural design guidelines to allow for, encourage, and integrate renewable energy sources into the power supply.	Short (0-5 years)	Economic Development Agencies. Building and Zoning Code Agencies. Local Boards of Rules and Appeals	US DOE	Yes	Existing agency resources	Development of Goal Development of implementation strategy Implementation



Action ¢	RECOMMENDATION	PLANNING HORIZON	POTENTIAL PARTNERS	POTENTIAL FUNDING SOURCES	POLICY AND/OR LEGISLATION NEEDED	ESTIMATED RESOURCES REQUIRED	MILESTONES PROGRESS
EF-4	Seek amendments to existing fand development regulations and development standards and revise or eliminate provisions that act as a barrier to the installation and use of renewable energy systems pursuant to Section 163.04, F.S.	Short (0-5 years)	Building, Planning and Zoning Code Agencies	NIA	Yes	Existing staff resources	Development approval of amendments
EF-S	Develop policies to facilitate and streamline the deployment of energy efficient and renewable energy such as the installation of LEDs and use of solar power for public infrastructure such as street lighting, parks, and parking facilities. Survey counties, municipalities and regional agencies with lighting infrastructure to determine the level of deployment and to gather test practice policies and implementation steps to facilitate the application of officient, environmentally sensitive (see turties), responsive, lighting practices in additional infrastructure.	immediale (0-2 years)	Public Works, infrastructure, and Parks Departments, Sustainability Offices, Power Utilities State, Regional, and Local Agencies	N/A Existing federal, state, and local funding and competitive funding sources	Yes	Existing staff resources	Survey of deployment in municipalities and counties including information on policies, costs and funding sources Policies to promote additional infrastructure Code revisions as needed
EF-6	Support or facilitate development and clatribution of local sources of sustainable fuels and availability of fueling infrestructure. Adopt policies to facilitate the development of locally sourced sustainable alternative fuels, those echieving a reduction in lifecycle graenhouse gas emissions when compared to conventional fossil fuels (including but not limited to wastebased bio-diesel and methane gas from sources like landfills). Include these policies in regional plans and Local Comprehensive Plans. Identify incentives and modify local code to encourage the establishment of a local alternative energy industry.	Short (0-5 years)	State, Regional and Local Agencies, Transportation Agencies, Metropolitan Planning Organizations, Florida Gold Coast Clean Cities Coalition, the Southeast Diesel Collaborative, Local Economic Development Offices	DOE Clean Cities Grant Opportunities. EPA National Clean Diesel Funding. Economic Development Funding, and other opportunities	Yes	Planning activities within existing staff resources Funding needed for infrastructure	Establishment of locally sourced auatanable atternative fuels/companies Policies supporting and promoting sustainable atternative fuels Code revisions to streamline permitting of sustainable atternative fuels Evaluate the CHG emissions reductions associated with the various atternative fuels



Action	RECOMMENDATION	PLANNING HORIZON	POTENTIAL PARTNERS	POTENTIAL FUNDING SOURCES	POLICY AND/OR LEGISLATION NEEDED	ESTIMATED RESOURCES REQUIRED	MILESTONES PROGRESS
EF-7	Establish a working group of public and private stakeholders to develop a strategy to promote the use of Plug-in Electric Vehicles in the region. a. Establish locations where infrastructure and/or battery switching stations are needed. Solar charging and other renewable options should be designated a priority to maximize emission reduction benefits and to improve the community's emargency management preparedness in times of power outages. b. Develop policies to provide incentives for the deployment of lafrastructure to complement transit oriented corridors. Preferred and/or reduced parking fises should be a consideration for riders accessing fransit facilities by electric or other atternative fuel vehicles. Transit facilities should develop plans to establish electric vehicle charging infrastructure. c. Work with relevant stakeholders to streamline permitting processes associated with charging equipment to encourage the safe and expeditious installation on customer premises and elsewhere. d. Coordinate monetary and non-monetary incentives available to the general public and organizations purchasing electric vehicles. 8. Support regional efforts to establish a framework for silling/locating public electric vehicle charging stations.	Short (0-5 years)	State. Regional Local and Transportation Agencies, Florida Gold Coast Clean Cities Coalition	Existing DOE EV Infrastructure Planning Grant being implemented by the South Florida Regional Planning Council	Yes	Existing staff resources	EV infrastructure Plan Policies and incerdives Code revisions Number of EV Charging Parking Spaces Number of EVs sold in the region
EF-8	Develop a strategy to promote the development of truck parking with electrification facilities and the use of auxiliary power units to reduce	Short (0-5 years)	State, Regional and Local Agencies, Metropolitan Planning	Existing federal, state, and local funding and	No		Increase in number of electrifier truck parking spaces and auxiliary power units installed o



Action	RECOMMENDATION	PLANNING HORIZON	POTENTIAL PARTNERS	POTENTIAL FUNDING SOURCES	POLICY AND/OR LEGISLATION NEEDED	ESTIMATED RESOURCES REQUIRED	MILESTONES PROGRESS
	extended idling by trucks. a. Survey state, local and regional transportation agencies for existing studies stantifying trucking patterns and needs. b. identify strategic locations for truck parking facilities and seek competitive funding apportunities as a region.		Organizations, Florida Gold Goast Diean Cities Coellton, the Southeast Diesel Collaborative	competitive funding sources. MPO Unified Planning Work Program funding EPA National Clean Diesel Competitive Funding, DOE Clean Cities funding			irucks
SK RED	SUCTION & EMERGENCY MANAGEMENT (RR)						
RR-1	Perform vulnerability analysis to identify and quantify the economic value of regional infrastructure at risk under various sea level rise scenarios and other climate change scenarios utilizing inundation mapping, modeling, and other appropriate tools. While the initial regional vulnerability assessment completed by the Compact Counties for use in this Regional Climate Action Plan has yielded important new insights on regional risk, additional and ongoing analysis is required to further refine our current understanding and to monitor charges in Southeast Florida's risk profile over time.	Immediate (0-2 years)	Emergency Management Agencies, Regional Planning Agencies, NOAA, USGS, FDEM, UF	FEMA. NOAA Sea Grant	No	Existing staff resources	Complete inundation maps. Expand vulnerability analysis, Dovelop and apply inundation models; Consider storm surge assessments Report findings
RR-2	Evaluate and improve adaptation responses for communities at risk, to include: Development and implementation of methodologies for the assessment and evaluation of evacuation and relocation aptions; Development of model evacuation policies and procedures for communities at increased risk of flooding; and	Short (0-5 years)	Emergency Management Agencies, Regional Planning Agencies FDEM, County Attorney, MPO	FEMA, FHWA	Na	Existing Staff Resources	Development of model policies Advancement of policy through local and regional planning and depision documents.



Action 3	RECOMMENDATION	PLANNING HORIZON	POTENTIAL PARTNERS	POTENTIAL FUNDING SOURCES	POLICY AND/OR LEGISLATION NEEDED	ESTIMATED RESOURCES REQUIRED	MILESTONES PROGRESS
	 Development of model relocation policies for affected communities. 			Samuel Language			
RR-3	Incorporate climate change adaptation into the relevant Local Mitigation Strategy (LMS) to reduce or eliminate long-term risk to human life and property from disasters. Within the LMS, update local risk assessments to include climate change in the hazard energy and vulnerability assessment section. Develop strategies for hazard mitigation and post-disaster redevelopment planning.	Immediate (0-2 years)	Emergency Management Agencies	FEMA	Yes	Existing Resources	Updated Enhanced LMS that considers and presents strategies for responding to influences of climate change. Post-disaster Long Term Recovery Plans that include climate change as a factor.
RR-4	Identify transportation infrastructure at risk from climate change in the region; determine whether, when, where, and to whom projected impacts from climate change might be significant. Employ inundation mapping, modeling and other appropriate tools to assess the vulnerability of transportation infrastructure to the projected impacts of olimate change under various see level rise end other climate change scenarios. At a minimum, assess the vulnerability of the following transportation infrastructure: • local transportation networks of the Compact Counties • the Regional Transportation Network designated by the Southeast Florida Transportation Council composed of interconnected, strategic corridors (roadway, rail line, waterway), hubs (airports, seeports, intermodal terminals, freight terminals) and connectors critical to the mobility of people and freight and the region's economic competitiveness	Immediate (0-2 years)	State, Ragional and Local Agencies, Emergency Management Agencies, Transportation Agencies, County Agencies, Regional Planning Agencies. MPO, UF Sea Grant Project	US DOT, FEMA. FDOT, FHWA	No	Existing Resources and Projects	This work is contingent on SP., thru SP-12 Development of inundation maps. Assessment of intrastructure relative to maps under various SLR scenanos. Report on findings and recommendations.



Action (f	RECOMMENDATION	PLANNING HORIZON	POTENTIAL PARTNERS	POTENTIAL FUNDING SOURCES	POLICY AND/OR LEGISLATION NEEDED	ESTIMATED RESOURCES REQUIRED	MILESTONES PROGRESS
	and quality of life; and evacuation routes adopted under the Statewide Regional Evacuation Corridor Program.					4	
RR-5	Enforce Coastal Construction Line and build upon goals, objectives and policies related to Coastal High Hazard Area designations in Comprehensive Plans.	Immediate (0-2 years)	State Agencies, Counties, Local Building and Permitting Departments	FOEO	Yes	Existing Staff Resources	Addition of policies of Comprehensive Plans
RR-6	Adopt consistent plans at all levels of regional government that adequately address and integrate mitigation, see level rise and climate change adaptation. The following plans must all be consistent: Disaster recovery and redevelopment plans; Comprehensive plans; Long range transportation plans; Comprehensive emergency management plans; Comprehensive emergency management plans; Copital improvement plans; Economic development plans, Local Miligation Strategy, Climate Change Action Plan; Future Land Use Plan.	Short (0-5 years)	Emergency Management Agencies, Local, Regional and State Transportation Agencies, County Agencies, Regional Planning Agencies, FDEM, FDEO	FEMA	Yes	Existing Staff Resources	Updated plans with consistent language Consider the Regional Threat and Hazard Identification and Risk Assessment Plans and Economic Development Plans
RR-7	Continue to implement and enforce strong building codes that require new construction and substantial improvements to existing structures to mitigate against the impacts of flooding, severe winds, and sea level rise, and which are consistent with Climate Change Adaptation policy	Immediate (0-2 years)	Local Building Departments, Local Boards of Rules and Appeals, State Building Commission		Yes	Existing Staff Resources	Local Building Code Amendments FL Building code changes
UBLIC C	OUTREACH (PO)						
PO-1	Provide outreach to residents, stakeholders and elected officials on the importance of addressing climate change adaptation and preparedness and develop a program to educate specific interest groups about the Compact, Regional	Immediate (0-2 years)	Municipalities, Leagues of Clies, County partners, Public Information Officers and County	US EPA US DOI	No	Existing Staff Resources	Development of Communication Tools Development and implementation of outreed



Action #	RECOMMENDATION	PLANNING HORIZON	POTENTIAL PARTNERS	POTENTIAL FUNDING SOURCES	POLICY AND/DR LEGISLATION NEEDED	ESTIMATED RESOURCES REQUIRED	MILESTONES PROGRESS
	Climate Action Plan, and the benefits of Adaptation Action Area. Consider utilizing the Leadership Academy concept to educate elected leaders, academic interests and other decision makers.		Staff, UFAFAS Ceoperative Extension Services				program, Conduct Climute Leadership Academy
PO-2	Counties, municipalities and appropriate agencies will collaborate to develop and carry our outreachieducational programs to increase public awareness about hazards exacerbated by olimate change, mitigation efforts, and adaptation strategies to minimize damage and risk associated with climate change.	Immediate (0-2 years)	Public Information Officers, Emergency Management Agencies, Municipalities and Counties, UF/IFAS Cooperative Extension Services	FEMA, NOAA. US HUD, US EPA, US DOI	No	Existing staff resources	Creation of campaign implementation of campaign
PO-3	Provide education and improve communications on energy conservation and available technologies with a focus on both short-term and life-cycle economic benefits, and incentives available within the region.	immediate (0-2 years)	Counties, Municipalities, Public Information Officers . UF/IFAS Cooperative Extension Services and utility interests	US EPA. US DOI	No	Existing staff resources	Website content enhancement, Production of communication tools
P0-4	Modify existing and encourage new public outreach, education and messaging programs associated with natural areas including upland, welland, marine, coastal and nearthors environments and the Everglades to include climate change miligation and adaptation messaging and volunteer opportunities to create awareness about the impacts of climate change on the environment.	Short (0-5 years)	Public Information Officers, Natural Resource Agencies and NGOs such as Evenglades Foundation, 1000 Friends of Floride		Ma	Existing staff resources	Creation of campaign Implementation of campaign
PO-5	initiate a regional public education campaign to educate residents, business owners, policy makers on the merits of preserving open rand as an insurance policy for adaptation to see level rise in Southeast Florida.	Short (0-5 years)	Public Information Officers. Natural Resource Agencies and NGO		No	Existing staff resources	Creation of campaign Implementation of campaign



Action #	RECOMMENDATION	PLANNING HORIZON	POTENTIAL PARTNERS	POTENTIAL FUNDING SOURCES	POLICY AND/OR LEGISLATION NEEDED	ESTIMATED RESOURCES REQUIRED	MILESTONES PROGRESS
			such as The Nature Conservancy				
PO-6	Develop early warning systems and social media applications to both Inform residents and visitors of extreme nigh-lide events and to raise overall awareness on see level rise and climate change issues. Also consider readway signage for lidel flooding zones.	Immediate (0-2 years)	State, Regional Municipalities. Counties, Emergency management agencies, Public Information Officers, information Technology Agencies, and FDOY Media Partners	Existing federal, state, and local funding and competitive funding, excluding FEMA, NOAA, FDEP, FDEO	No	Existing staff resources	Research available programs and applications. Pursus partners and funding Production of communication tools and education programs. Survey for success
PO-7	Leverage resources for campaign and promotional advertisements by coordinating public transportation messaging in the region to attract non-transit-dependent (choice) riders. Messages should focus on making noing transit	immediata (0-2 years)	Public Information Officers, State, Regional, and Local Transportation Agencies, Metropolitan Planning Organizations, Sustainability Programs, and South Florida Commuter Services	Existing federal, state, and local funding and competitive funding, including USEPA, FHWA, CMAD	No	Existing staff resources	tritegrate climate change message into existing campaigns Coordinate local and regional branding and messaging Completed campaigns with survey follow-up for result
PO-8	Deploy social media applications, to facilitate use of transit including access to real-time information such as arrival times.	immediate (0-2 years)	Public Information Officers, State, Regional, and Local Information Technology Agencies, public private partnerships	Existing federal, state, and local funding and competitive funding, including	No	Existing staff resources	Recorded apps being used by Irans agencies within the region Research new apps available on the market Number of apps developed



Action	RECOMMENDATION	PLANNING HORIZON	POTENTIAL PARTNERS	POTENTIAL FUNDING SOURCES	POLICY AND/OR LEGISLATION NEEDED	ESTIMATED RESOURCES REQUIRED	MILESTONES PROGRESS
							Usage rate of apps and eurvey of upers
PO-9	Develop strategies to promote fuel efficient driving habits, including anti-iding practices, and to raise awareness of rules and safety practices for sharing the road with bicyclists and pedestrians. Conduct best practice research on existing campaigns and look for opportunities to integrate tools into existing high school, county and municipal driver education courses, treffic school curriculum, truck driver training, and fleet associations. Also include messaging on the benefits of purchasing fuel efficiency vehicles.	Immediate (0-2 years)	Public Information Officers, Sustainability Offices, School Boards, FDOT, Florida Gold Coast Clean Cities Coalition and FL Trailways and biking organizations State, Regional, and Local Agencies, Public and Private School Boards, Dream in Green, CLEO Institute, FOOT, Florida Gold Coast Clean Cities Coalition	Existing federal. Mate, and local funding and competitive funding, FDOT, DOE, competitive grants	No	Existing staff resources	Research best pracece and training resources Development of campaigns and "green driving" training materials
PO-10	Coordinate outreach afforts with states, regions and counties that are subject to the impacts of simale change with special emphasis on coastal entities experiencing sea level rise and coastal flooding to create a national Climate Adaptation Coalition for the purpose of impacting public policy and influencing appropriations requests.	Short (0-5 years)	Public information Officers, Sustainability Offices, policy makers, elected officials		No	Existing Staff resources	Development of list of participants Creation of adaptation coefficient Development of joint goals, policios and advocacy strategies Implementation of Adaptation Coalition Campaign
PO-11	Create a working group to expand marketing afforts such as Redland Raised to promote local organic and sustainable agriculture and	Short (0-5 years)	UF/IFAS, Farm Bureau, Ag Advisory Boards, PIO, School		No	Existing staff resources	Creation of working group Determination of marketing



Action	RECOMMENDATION	PLANNING HORIZON	POTENTIAL PARTNERS	POTENTIAL FUNDING SOURCES	POLICY AND/OR LEGISLATION NEEDED	ESTIMATED RESOURCES REQUIRED	MILESTONES PROGRESS
	economy by connecting farmers with local users such as restaurants, grocers, and farmers markets and encourage the establishment of farm-to-school initiatives and community supported agriculture programs		Boards				efforts Implementation of marketing efforts
PUBLIC P	OLICY (PP)						
PP-1	Compact Partners will continue the support for the core Compact policies and the role of joint advocacy as provided for in Sections 1 – 4 of the Compact calling for changes to lederal law that better recognize the unique waterabilities of Southeast Florida to climate change and for providing appropriations based on vulnerabilities, with special attention to funding infrastructure projects to adapt to see level rise.	Immediate (0-2 years)	County Commissions, Intergoverymental Relations Offices, SEWMD		Annual coordination of legislative packages: Congressional Action for Funding	Existing Staff Resources	Continue regional coordination, annual policy review and adoption of policies that urge federal action to address vulnerability and joint advocacy
PP-2	Compact partners will continue to develop State and Federal Legislative Programs on a yearty basis that will serve as guidance for advocacy in Tallahassee and DC. Regional programs will be considered for inclusion into Compact partners' legislative packages and joint advocacy in Tallahassee and DC is encouraged when appropriate.	Immediale (0-2 years)	Municipal and County Commissions, Intergovernmental Relations Offices, SPWMD		Annual coordination of legislative packages; Congressional Action for Funding	Existing Staff Resources	Development and adoption of annual State and Federal Legislative Programs Joint advocacy in Tallahassee and DC at events such as Broward Days and Climate events in DC
PP-3	Continue to seek the support of other municipal and county jurisdictions including the Leagues of Cities, Florida Association of Counties (FAC), etc. within Florida and the National Association of Counties (NACo) and other entities that influence national policy for the purpose of building coalitions, sharing resources, and influencing state and national policy on mutual climate related issues through joint advocacy.	Immediate (0-2 years)	County Commissions, Intergovernmental Retations Offices, SPWMD		Annual coordination of legislative packages, Congressional Action for Funding	Existing Staff Resources	Adoption of Compact Partners Legislative Policies by LOC. FAC and others. Joint advocacy in Tallahassee/DC



Action	RECOMMENDATION	PLANNING HORIZON	POTENTIAL PARTNERS	POTENTIAL FUNDING SOURCES	POLICY AND/OR LEGISLATION NEEDED	ESTIMATED RESOURCES REQUIRED	MILESTONES PROGRESS
PP-4	Counties, municipalities, regional agencies and other appropriate government and private sector partners should integrate consideration of climate change impacts and adaptation strategies into existing and future systemwide planning, operations, policies, and programs. The quiding principles developed by the thieragency Task Force on Climate Change Adaptation for federal agencies should be incorporated by entities when designing and implementing adaptation strategies: Adopt integrated approaches. Prioritize the most vulnerable. Use best-evaliable science. Build strong partnerships. Apply risk management methods and tools. Apply ecosystem-based approaches. Maximize mutual benefits. Continuously evaluate performance.	Short (0-5 years)	Municipal and County Commissions and Planning Agencies. regulatory entities, and State, Regional, and Local Transportation Agencies	N/A	Yes	None	Adoption of mitigation and adaptation policies, rules and regulations in comprehensive plans and other land use and system-wide planning documents. Number of policy statements. Number of municipaties adopting Mayor's Piedge.
PP-5	Federal Surface Transportation Authorization. Advocate for new authorization of the federal surface transportation programs with increased priority for funding public transit and non- motorized travel and integrated regional and local planning as means to reduce the greenhouse gas emissions from the transportation sector. Such a federal program should explicitly incorporate climate change and shift priprities toward programs that encourage reinvestment in existing infrastructure and communities ("fix-6-first" programs), support	irrmediate (0-2 years)	Intergovernmental Relations Offices. State. Regional and Local Transportation Agencies	N/A	Arnual coordination of legislative packages, Congressional Action for Funding	None	County adaption of policy position as part coordinated regional development of legislative program advancing, advocacy



Action	RECOMMENDATION	PLANNING HORIZON	POTENTIAL PARTNERS	POTENTIAL FUNDING SOURCES	POLICY AND/OR LEGISLATION NEEDED	ESTIMATED RESOURCES REQUIRED	MILESTONES PROGRESS
	public transportation and transit-oriented development, and address congestion management through means other than new road building.						
PP-6	Support federal actions to reform frensportation models and enhance the National Environmental Policy Act (NEPA) processes to integrate climate change analysis. The essential purpose of NEPA is to ensure that environmental factors are weighted equally witten compared to other factors in the decision making process. NEPA processes are central to highway and transit project investment analysis.	Immediate (0-2 years)	Intergovernmental Relations Offices, State, Regional and Local Transportation Agencies	N/A	Annual coordination of legistative packages, Congressional Action for Funding	None	County adoption of policy position as part coordinated regional development of legislative program advancing; advocacy
PP.7	Advocate for stronger Corporate Average Fuel Economy (CAFE) Standards and other initiatives to promote clean fuel atternatives and encourage more stringent vehicle emission standards in recognition of the value of these initiatives to mitigate the impacts of climate change by reducing preenhouse gas emissions.	Immediate (0-2 years)	Intergovernmental Relations Offices, Transportation Agencies State, Regional, and Local Agencies	NIA	Annual coordination of legislative packages. Congressional Action for Funding	None	County adoption of policy position as part coordinated regional development of legislative program advancing; advocacy
PP-8	Support and advocate for continued implementation and funding on the state and federal levels for the Comprehensive Everglades Restoration Plan (CERP) in recognition of the important role of CERP in climate adaptation planning and local water resource management related to regional water storage and aquifer recharge, important under variable dimate conditions and sea level rise.	Immediate (0-2 years)	County Commissions, Intergovernmental Relations Offices, SPWMD		Annual coordination of legislative packages. Congressional Action for Funding	Existing Staff Resources	Coordinated regional advocacy through legislative programs and actions; participation in outreach/education events; Staff participation in CERP/CEPP planning process; Passage of WRDA Everglades for Future Generations Act or other appropriate bills
PP-9	Advocate to interests in Tallahassee for the preservation of the authority and resource capacity of the Water Management Districts in	immediate (0-2 years)	County Commissions, Interpovernmental Relations Offices,		Annual coordination of legislative packages;	Existing Staff Resources	Coordinated regional advocacy through legislative programs and actions; participation in outreach/education events;



Action	RECOMMENDATION	PLANNING HORIZON	POTENTIAL PARTNERS	POTENTIAL FUNDING SOURCES	POLICY AND/OR LEGISLATION NEEDED	ESTIMATED RESOURCES REQUIRED	MILESTONES PROGRESS
	support of their confinued participation in integrated water resource planning, particularly in southeast Florida where climate change and sea leval rise pose additional challenges to the complex issues of alternative water aupply development, Everglades restoration, salt water abatement, and drainage and flood control operations.		SPWMD		Congressional Action for Funding		Staff participation in CERP planning process: Passage of WRDA or other appropriate bills; and collaborate with public interest coalilions with shared goals.
PP-10	Encourage federal support for research and investigations of potential energy efficiencies in pumping and water treatment processes necessary for meeting energy reduction goals concurrent with a growing reliance on pumps and advanced treatment technologies for drainage and flood coraro, water production and wastewater operations.	immediate (0-2 years)	County Commissions, Intergovernmental Relations Offices, SPWMO		Annual coordination of legislative packages, Congressional Action for Funding	Existing Staff Resources	Coordinated regional advocacy through legislative programs and actions:
PP-11	Urge Congress to provide recognition of an "Adaptation Action Area" designation in federal law for the purpose of prioritizing funding for infrastructure needs and adaptation planning, with special attention to modifications in law that enhance funding opportunities through USACE and EPA appropriations processes, as requested by members of Congress	Immediate (0-2 years)	County Commissions, Intergovernmental Relations Offices, Florida Federal Delegation and other Adaptation Coefficies		Yes, requires congress to establish funding sources to support infrastructure needed to improve resiliency of communities under changing offmate conditions.	Existing staff resources	County adoption of policy position as part of coordinated regional development of legislative program advancing advocacy Passage of implementing legislation
PP-12	Urge Congress to pass legislation that would create a permanent funding source to finance	Immediate (0-2 years)	County Commissions, Intergovernmental		Yes, requires congress to establish funding	Existing staff resources	County adoption of policy position as part of coordinated regional development of



Action	RECOMMENDATION	PLANNING HORIZON	POTENTIAL PARTNERS	POTENTIAL FUNDING SOURCES	POLICY AND/OR LEGISLATION NEEDED	ESTIMATED RESOURCES REQUIRED	MILESTONES PROGRESS
	infrastructure projects to adapt to the impacts of dimate change with emphasis on investments in areas such as water management, water supply, transportation and other projects that serve to reduce risks to urban infrastructure from extreme weather events and rising sea levels.		Relations Offices, SFWMD, Adaptation Coalitions and other coastal communities		sources to support infrastructure ingrove resiliency of communities under changing climate conditions.		legislative program advancing advocacy Passage of implementing legislation
PP-13	Urge Congress to pass legislation that removes lederal barriers posed by the Federal Housing Finance Agency to Property Assessed Clean Energy (PACE) residential initiatives that are intended to assist property owners to finance energy efficiency and renewable energy improvements.	Immediate (0-2 years)	FLOC, FAC, County Commissions, Intergovernmental Relations Offices		Yas, federal policy that removes FHFA barriers to PACE and PACE-like programs	Existing staff resources.	County adoption of policy position as part coordinated regional development of legislative program advancing advocacy Passage of implementing legislation

